# **Appendices**

# Appendix I Phase I Environmental Assessment

# Appendices

This page intentionally left blank.

# PHASE I ENVIRONMENTAL SITE ASSESSMENT 6501 THROUGH 6513 EAST SERRANO AVENUE, ANAHEIM, CALIFORNIA

# Prepared For:

# 6509 SERRANO L.P.

4040 MacArthur Boulevard, Suite 300 Newport Beach, California 92660

Project No. 11737.003

September 21, 2018



Leighton and Associates, Inc.

A LEIGHTON GROUP COMPANY



September 21, 2018

Project No. 11737.003

6509 Serrano L.P. 4040 MacArthur Boulevard, Suite 300 Newport Beach, California 92660

Attention: Mr. Robert Kim

Subject: Phase I Environmental Site Assessment

6501 through 6513 East Serrano Avenue

Anaheim, California

Leighton and Associates, Inc. (Leighton) is pleased to present this Phase I Environmental Site Assessment Report for the property located at 6501 through 6513 East Serrano Avenue in the city of Anaheim, California (subject site). Leighton declares that, to the best of our professional knowledge and belief, we meet the definition of Environmental Professional as defined in §312.10 of 40 Code of Federal Regulations (CFR) 312, and the ASTM International (ASTM) Standard E1527-13.

Leighton has the specific qualifications based on education, training, and experience to assess a property of the nature, history, and setting of the subject site. Leighton has developed and performed the all appropriate inquiries in conformance with the standards and practices set forth in 40 CFR Part 312.

If you have questions regarding this report, please contact us. We appreciate the opportunity to be of service to 6509 Serrano L.P.

Respectfully submitted,

LEIGHTON AND ASSOCIATES, INC.

Brynn McCulloch, PG 8798 Associate Geologist

BFM/gv

Distribution: (1 PDF) Addressee

# TABLE OF CONTENTS

Secti	<u>on</u>	<u>Pi</u>	<u>age</u>	
1.0	INTF	RODUCTION	1	
	1.1	Authorization	1	
	1.2	Purpose	1	
	1.3	Scope of Work	2	
	1.4	Significant Assumptions	2	
	1.5	Limitations and Exceptions	2	
	1.6	Special Terms and Conditions	3	
	1.7	User Reliance	4	
	1.8	Important Information about Geoenvironmental Reports	4	
2.0	SITE	DESCRIPTION	5	
	2.1	Location and Legal Description	5	
	2.2	Subject Site Vicinity General Characteristics		
	2.3	Current Use of the Subject Site		
	2.4	Descriptions of Structures, Roads and Other Improvements on the Property		
	2.5	Current Uses of Adjoining Properties		
3.0	USE	USER PROVIDED INFORMATION		
	3.1	Environmental Liens or Activity and Use Limitations	7	
	3.2	Specialized Knowledge		
	3.3	Commonly Known or Reasonably Ascertainable Information	7	
	3.4	Valuation Reduction for Environmental Issues	7	
	3.5	Owner, Property Manager, and Occupant Information	7	
	3.6	Reason for Performing Phase I ESA	8	
	3.7	Other	8	
4.0	REC	ORDS REVIEW	9	
	4.1	Physical Setting Source(s)	9	
		4.1.1 Topography	9	
		4.1.2 Surface Water	9	
		4.1.3 Geology and Soils	9	
		4.1.4 Hydrogeology		
		4.1.5 Oil and Gas Fields	. 11	
	42	Standard Environmental Record Sources	. 11	



# TABLE OF CONTENTS (Continued)

Section	<u>on</u>		<u>Page</u>
		4.2.1 Subject Site	11 12 12
	4.3	Historical Use Information on the Property	13
		<ul> <li>4.3.1 Aerial Photographs</li></ul>	14 15 15 16
5.0	SITE RECONNAISSANCE		
	5.1 5.2 5.3	Methodology and Limiting Conditions  General Property Setting  Exterior and Interior Observations	17
		5.3.1 Hazardous Substances, Drums, and Other Chemical Containers 5.3.2 Storage Tanks	18 18 18
		5.3.6 Pits, Ponds, Lagoons, Septic Systems, Wastewater, Drains, Cis and Sumps	18
		<ul><li>5.3.8 Staining, Discolored Soils, Corrosion.</li><li>5.3.9 Stressed Vegetation.</li><li>5.3.10 Unusual Odors.</li></ul>	19 19 19
		5.3.11 Onsite Wells	
6.0	INTE	RVIEWS	20
	6.1	Interview with Owner	20



# TABLE OF CONTENTS (Continued)

Section			<u>Page</u>
	6.2 6.3 6.4 6.5	Interview with Property Manager Interviews with Occupants Interviews with Local Government Officials Interviews with Others	20 20
7.0	FINDINGS		21
	7.1 7.2 7.3	Onsite Offsite Data Gaps	21
8.0 OPINION		NION	23
	8.1 8.2	Onsite	
9.0	CONCLUSIONS AND RECOMMENDATIONS2		24
10.0	DEVIATIONS2		25
11.0	ADDITIONAL SERVICES		26
12.0	QUA	LIFICATIONS OF ENVIRONMENTAL PROFESSIONALS	27
	12.2	CorporateIndividualEnvironmental Professional Statement	27
Figure	e 1 – S	mpanying Illustrations and Appendices Site Location Map Site Plan	
Appe Appe	ndix B ndix C	<ul> <li>References</li> <li>Site Reconnaissance Photos</li> <li>Interview Forms</li> <li>Environmental Lien and Activities and Use Limitations Search</li> </ul>	



Appendix E – Environmental Radius Report and Vapor Encroachment Screen

Appendix F – Historical Research Documentation Appendix G – GBA Geoenvironmental Report

#### 1.0 INTRODUCTION

#### 1.1 <u>Authorization</u>

Leighton and Associates, Inc. (Leighton) performed a Phase I Environmental Site Assessment (ESA) of the property located at 6501 through 6513 East Serrano Avenue in the city of Anaheim, Orange County, California (subject site – Figure 1) in accordance with the authorization of 6509 Serrano L.P.

#### 1.2 Purpose

The purpose of the Phase I ESA was to identify, to the extent feasible and pursuant to the processes prescribed in ASTM International (ASTM) E1527-13, recognized environmental conditions (RECs), historical RECs (HRECs), or controlled RECs (CRECs) in connection with the subject site.

RECs are defined, according to ASTM E1527-13 as "the presence or likely presence of any hazardous substances or petroleum products in, on, or at a property: (1) due to any release to the environment; (2) under conditions indicative of a release to the environment; or (3) under conditions that pose a material threat of a future release to the environment. De minimis conditions are not RECs."

HRECs are defined, according to ASTM E1527-13 as "a past release of any hazardous substances or petroleum products that has occurred in connection with the property and has been addressed to the satisfaction of the applicable regulatory authority or meeting unrestricted use criteria established by a regulatory authority, without subjecting the property to any required controls."

CRECs are defined, according to ASTM E1527-13 as "a REC resulting from a past release of hazardous substances or petroleum products that has been addressed to the satisfaction of the applicable regulatory authority, with hazardous substances or petroleum products allowed to remain in place subject to the implementation of required controls." (ASTM E1527-13, 2013).



#### 1.3 Scope of Work

The scope of work was performed in accordance with Leighton's proposal dated June 27, 2018 and included the following tasks:

- A reconnaissance-level visit of the subject site for evidence of the release(s)
  of hazardous materials and petroleum products and to assess the potential
  for onsite releases of hazardous materials and petroleum products;
- Records review (including review of previous environmental reports, selected governmental databases, and historical review);
- Interviews; and
- Preparation of this report presenting our findings.

#### 1.4 Significant Assumptions

Leighton assumes that the purpose of this Phase I ESA is to provide appropriate inquiry into the previous ownership and use of the subject site so that the Client may qualify for the Comprehensive Environmental Response, Compensation and Liability Act (CERCLA) landowner liability protections as defined in CERCLA, 42 USC §9601(35)(B). Leighton also assumes that the information provided by the Client and its agents, regulatory database provider, and regulatory agencies is true and reliable.

#### 1.5 Limitations and Exceptions

Leighton performed the Phase I ESA in conformance with the scope and limitations of ASTM E1527-13 of the subject site. Other than the non-scope items shown in Section 1.6 that were not applicable, there were no exceptions to, or deletions from, this practice.

Property specific activities performed by Leighton and information collected regarding these activities are summarized within this report. The findings of the Phase I ESA are presented in Section 7.0. Opinions, and conclusions drawn by Leighton, based on the information collected as part of the Phase I ESA, are presented in Sections 8.0 and 9.0, respectively. References are included as Appendix A. Subject site photographs are presented in Appendix B. Completed interview forms are included as Appendix C. An Environmental Lien and



Activities and Use Limitations (AUL) Search report is included in Appendix D. The Environmental Radius Report and Vapor Encroachment Screen are included as Appendix E. Historical documentation is provided in Appendix F.

This Phase I ESA was conducted in a manner consistent with the level of care and skill ordinarily exercised by members of the profession currently practicing in the same locality under similar conditions.

The observations and conclusions presented in this report are professional opinions based on the scope of activities, work schedule, and information obtained through the Phase I ESA described herein. Opinions presented herein apply to property conditions existing at the time of our study and cannot necessarily be taken to apply to property conditions or changes that we are not aware of or have not had the opportunity to evaluate. It must be recognized that conclusions drawn from these data are limited to the amount, type, distribution, and integrity of the information collected at the time of the investigation, the methods utilized to collect and evaluate the data, and that a full and complete determination of environmental risks cannot be made. Although Leighton has taken steps to obtain true copies of available information, we make no representation or warranty with respect to the accuracy or completeness of this information.

This practice does not address whether requirements in addition to all appropriate inquiry have been met in order to qualify for the landowner liability protections including the continuing obligation not to impede the integrity and effectiveness of activity and use limitations, or the duty to take reasonable steps to prevent releases, or the duty to comply with legally required release reporting obligations. Users should also be aware that there are likely to be other legal obligations with regard to hazardous substances or petroleum products discovered on the subject site that are not addressed in this practice and that may pose risks of civil and/or criminal sanctions for non-compliance.

#### 1.6 Special Terms and Conditions

The scope of work for this Phase I ESA did not include testing of electrical equipment for the presence of PCBs or collection of other environmental samples such as soil, groundwater, air, building materials, paint, or other media; assessment of natural hazards such as naturally occurring asbestos, radon gas or methane gas; assessment of the potential presence of radionuclides; or



assessment of nonchemical hazards such as the potential for damage from earthquakes or floods, or the presence of endangered species or wildlife habitats. This Phase I ESA also did not include an extensive assessment of the environmental compliance status of the subject site or of businesses operating at the subject site.

#### 1.7 User Reliance

This report is for the exclusive use of 6509 Serrano L.P. Use of this report by any other party shall be at such party's sole risk.

#### 1.8 <u>Important Information about Geoenvironmental Reports</u>

6509 Serrano L.P. is referred to Appendix G regarding important information provided by Geoprofessional Business Association (GBA) on geoenvironmental studies and reports.



Project No. 11737.003

#### 2.0 SITE DESCRIPTION

#### 2.1 Location and Legal Description

The subject site is located on the northeast corner of East Serrano Avenue and Nohl Ranch Road at the addresses of 6501 through 6513 East Serrano Avenue city of Anaheim, Orange County, California (Figure 1). The Orange County Assessor's office designated the subject site as Assessor Parcel Number (APN) 365-062-09. A legal description for the subject site is included in the Environmental Lien and AUL Report attached in Appendix D.

#### 2.2 <u>Subject Site Vicinity General Characteristics</u>

The subject site vicinity is generally developed for residential use. Anaheim Hills Elementary School is located southwest of the subject site.

#### 2.3 Current Use of the Subject Site

The subject site is comprised of approximately 3 acres of land currently occupied by a commercial center (Appendix B, Photos 1 through 8). The current tenant list includes, but is not limited to, the following: Orange County Performing Arts Academy, Kumon, a dentist office, several insurance offices, Bodies by Us (gym), a couple salons, a martial arts studio, Aqua Duks (swim school), Green Earth Cleaners, and Serrano Heights Academy.

#### 2.4 <u>Descriptions of Structures, Roads and Other Improvements on the Property</u>

The subject site is developed with seven one-story, multi-suite structures in the central portion of the subject site, surrounded by asphalt-paved surface parking. The subject site buildings were constructed circa 1980.

The following utilities will provide service to the subject site.

Natural Gas: Southern California Gas Company

Source of Potable Water: City of Anaheim
Electric: City of Anaheim
Sewage Disposal: City of Anaheim
Solid Waste Disposal: Republic Services



# 2.5 <u>Current Uses of Adjoining Properties</u>

The subject site is bordered to the north and east by residential properties; to the south by East Serrano Avenue, followed by residential properties; and to the west by Nohl Ranch Road, followed by a vacant lot.



Project No. 11737.003

#### 3.0 USER PROVIDED INFORMATION

The user of this Phase I ESA is identified as 6509 Serrano L.P. As a part of the ASTM E1527-13 process, Mr. Robert Kim, Project Manager for 6509 Serrano L.P., completed a questionnaire for the subject site. A copy of this questionnaire is provided in Appendix C.

#### 3.1 <u>Environmental Liens or Activity and Use Limitations</u>

Mr. Kim indicated that she was not aware of environmental liens or AULs filed or recorded for the subject site.

No environmental liens or AULs were identified in the Environmental Lien and AUL Search report provided by Environmental Data Resources, Inc. (EDR), dated July 10, 2018. A copy of the Environmental Lien and AUL Search report is included in Appendix D.

#### 3.2 <u>Specialized Knowledge</u>

Mr. Kim does not have any specialized knowledge or experience with the subject site or nearby properties.

# 3.3 Commonly Known or Reasonably Ascertainable Information

Mr. Kim was not aware of any commonly known or reasonably ascertainable information related to the subject site, except for the current and past use of the subject site as a commercial/retail center.

#### 3.4 Valuation Reduction for Environmental Issues

Mr. Kim indicated that the purchase price being paid for the subject site is based on fair market value.

#### 3.5 Owner, Property Manager, and Occupant Information

According to the Environmental Lien and AUL Search report, the subject site is currently owned by 401 Dyer L.P.; however, Mr. Kim indicated that the title is now vested in 6509 Serrano L.P. The subject site is currently managed by Ms. Kem Braswell and Ms. Monica McDonnell of Optima Asset Management Services, Inc. and occupied by several tenants.



# 3.6 Reason for Performing Phase I ESA

According to Mr. Kim, the reason for requesting this Phase I ESA is for the redevelopment of the subject site from commercial to multi-family residential use.

# 3.7 Other

No additional information was provided by 6509 Serrano L.P.



#### 4.0 RECORDS REVIEW

### 4.1 Physical Setting Source(s)

Leighton reviewed pertinent maps and readily available literature for information on the physiography and hydrogeology of the subject site. A summary of this information is presented in the following subsections.

#### 4.1.1 Topography

The subject site is located in Section 18 of Township 4 South, Range 8 West of the San Bernardino Baseline and Meridian. Topographic map coverage of the subject site vicinity is provided by the United States Geological Survey (USGS) Orange, California Quadrangle (2012). The elevation of the subject site is approximately 795 feet above mean sea level and topography slopes gently to the west-southwest.

#### 4.1.2 Surface Water

Surface water was not observed on the subject site. The Walnut Canyon Reservoir is located approximately 0.6 miles northeast of the subject site.

## 4.1.3 Geology and Soils

The subject site is located within the Peninsular Ranges geomorphic province of California along the eastern margins of the Los Angeles Basin. The Los Angeles Basin is bounded to the north by the east-west trending Transverse Ranges and to the east and southeast by the northwest trending Peninsular Ranges. The Los Angeles Basin is a large structural depression formed as the San Andreas Fault shifted eastward to its present location. The Basin has since been filled with sediments eroded from the surrounding highlands interpreted to have a maximum thickness of over 30,000 feet (Leighton, 2017).

The subject site is located in the Santa Ana Mountains in the eastern portion of the Peralta Hills. These low-lying hills extend westward from the Santa Ana Mountains toward the Los Angeles Basin and are primarily underlain by Tertiary age (between about 2.6 to 65 million years old) mostly marine sediments deposited in the Los Angeles Basin spanning the Miocene to Pliocene Epoch (about 2.6 to 23.3 million years ago). The



subject site is located in an area mapped to be underlain by Miocene age Puente Formation bedrock (Soquel and La Vida Members) primarily consisting of sandstone and siltstone (Leighton, 2017).

As interpreted from our previous geotechnical investigation of the subject site, the subject site is underlain by previously placed artificial fill overlying the Tertiary age sandstone and siltstone bedrock materials. previously placed artificial fill soil as encountered in our exploratory borings is on the order of less than a foot to over 76.5 feet thick across the subject site, consisting primarily of orange brown to gray brown, moist to very moist, medium dense to dense silty sand and clayey sand interlayered with medium stiff to very stiff clay, silty clay and sandy clay. Based on review of documents provided by the City of Anaheim, the artificial fill materials encountered at the subject site are associated with the previous mass/rough grading of the area. No report documenting the grading activities associated with the current subject site development was available for review; however, based on our understanding of the City's policy, it is reasonable to assume that previous grading activities associated with the subject site and its vicinity were permitted and performed under the observation and testing of geotechnical consultants (Leighton, 2017).

#### 4.1.4 Hydrogeology

The subject site is situated in the East Coastal Plain Hydrologic Sub-Area, within the Lower Santa Ana River Hydrologic Area of the Santa Ana River Hydrologic Unit (California Regional Water Quality Control Board, Santa Ana Region [SARWQCB], 1986). The beneficial uses of groundwater within the subject site vicinity are municipal, agricultural, and industrial service and supply (SARWQCB, 1986).

Groundwater was not encountered in our geotechnical investigation borings drilled at the subject site to a maximum depth of approximately 76.5 feet bgs. Groundwater in the subject site vicinity is estimated to be at least 200 feet bgs. Groundwater is expected to flow to the west-southwest following topography.



#### 4.1.5 Oil and Gas Fields

Leighton reviewed the California Department of Conservation, Division of Oil, Gas, and Geothermal Resources (DOGGR), Online Mapping System, on July 20, 2018. Evidence of oil wells or oil field-related facilities was not indicated on the subject site or within 0.25-miles of the subject site:

#### 4.2 Standard Environmental Record Sources

A search of selected government databases was conducted by Leighton using the EDR Radius Map™ Report with GeoCheck® environmental database report system. Details and descriptions of the database search are provided in the EDR database report. The database report meets the government records search requirements of ASTM E1527-13 Standard Practice for Environmental Site Assessments: Phase I Environmental Site Assessment Process. The database listings were reviewed within the specified radii established by the ASTM E1527-13. A copy of this report is included in Appendix E.

#### 4.2.1 Subject Site

The subject site was not identified in the EDR database report.

#### 4.2.2 Offsite

One offsite property (SAS Properties Inc.) was listed as a historic automotive service station in 2011 through 2013 at the address of 6540 East Carnegie Avenue, adjacent to the north of the subject site. Review of aerial photographs from 2009 through 2016 indicates that the address of 6540 East Carnegie Avenue is the location of a residence and not an automotive service station; therefore, this offsite listing is not considered a concern with potential to adversely impact the subject site.

**Unmapped Listings**: Orphan listings in the EDR report, are properties without a complete street address and therefore cannot be located on a map. The eight unmapped listings identified in the radius report were reviewed and not interpreted to represent an adverse effect to the subject site.

No offsite properties with potential to adversely impact the subject site were identified in the EDR database report.



#### 4.2.3 Vapor Encroachment

Leighton reviewed the Vapor Encroachment Screen (VES) produced using EDR's Vapor Encroachment Worksheet application that gathers regulatory database information from the accompanying Radius Report and allows the user to integrate groundwater information, regional geology, and other information to evaluate the concern for potential vapor encroachment from onsite activities and from adjacent properties. The VES application was designed by EDR to assist parties seeking to meet the search requirements of the ASTM Standard Practice for Assessment of Vapor Encroachment into Structures on Property Involved in Real Estate Transactions (E2600-10), also referred to as the Tier 1 VES, as defined by ASTM E2600-10.

Using the VES application, no offsite database listings with potential to negatively impact the subject site were identified near the subject site; therefore, vapor encroachment is not considered a REC. A copy of the VES report has been included as Appendix E.

#### 4.2.4 Regulatory Agency Contacts

On July 9, 2018, Leighton requested regulatory records for the addresses and APN associated with the subject site. The following agencies were contacted or their respective online databases were researched:

- DTSC (Cypress and Chatsworth offices);
- Santa Ana Regional Water Quality Control Board (SARWQCB);
- Anaheim Fire Department (AFD);
- Anaheim Public Utilities Department (APUC);
- Orange County Health Care Agency (OCHCA); and
- South Coast Air Quality Management District (SCAQMD).

Records were not found for the subject site at the DTSC, AFD, APUC, and SCAQMD. It should be noted that a response has not yet been received from the OCHCA. If records are identified at this agency that alters the findings and conclusions of this report, an addendum will be issued.



#### National Pipeline Mapping System (NPMS)

Leighton reviewed records posted on the National Pipeline Mapping System's NPMS Public Map Viewer on July 20, 2018. No pipelines were shown on or adjacent to the subject site (NPMS, 2017).

#### State of California Radon Survey

The State of California conducts ongoing radon monitoring in the state. The results of the survey indicate that of the 59 indoor air samples collected from zip code 92807, five samples contained radon concentrations greater than the U. S. Environmental Protection Agency (EPA) radon action level of 4 pCi/l of air. Therefore, the potential for elevated radon levels at the subject site appears to be low.

#### 4.2.5 Other Reports

No other reports were reviewed in preparation of this Phase I ESA.

#### 4.3 <u>Historical Use Information on the Property</u>

Leighton reviewed selected historical information on the subject site. These references were reviewed for evidence of activities, which would suggest the presence of hazardous substances at the subject site and to evaluate the potential for the subject site to be impacted by offsite sources of contamination. The following paragraphs are a chronological summary of the review.

#### 4.3.1 <u>Aerial Photographs</u>

Historical aerial photographs were reviewed for information regarding past subject site uses. Aerial photographs dated 1938, 1946, 1952, 1963, 1966, 1972, 1985, 1989, 1994, 2005, 2009, 2012, and 2016, provided by EDR, were reviewed. Copies of these photographs are included in Appendix F.

In the **1938**, **1946**, **1952**, **1963**, and **1966** aerial photographs, the subject site and surrounding properties are observed to be vacant, undeveloped land. Small dirt roads are observed transecting the western and eastern portions of the subject site.



In the **1972** aerial photograph, the subject site and surrounding properties are observed to be graded in preparation for the construction of the current developments.

In the **1985** aerial photograph, the present-day seven commercial structures and surrounding parking lot are observed on the subject site. The present-day residential properties are observed to the north and east of the subject site. East Serrano Avenue is observed to the south of the subject site followed by the present-day residential properties. Nohl Ranch Road is observed to the west of the subject site, followed by the present-day vacant lot.

In the **1989**, **1994**, **2005**, **2009**, **2012**, and **2016** aerial photograph, land use changes are not observed on the subject site and surrounding properties.

#### 4.3.2 Historical Topographic Maps

Historical topographic maps provided in the EDR Historical Topographic Map Report were reviewed for information regarding past subject site uses, and include the following quadrangles: Anaheim (1896, 1898, 1901, and 1942), Corona (1902), and Orange (1949, 1950, 1964, 1981, and 2012). Copies of these maps are provided in Appendix F.

**1896, 1898, 1901, 1902**, and **1942:** No structures, roads, tanks, or wells are depicted on the subject site and surrounding properties.

**1949, 1950,** and **1964:** No structures, roads, tanks, or wells are depicted on the subject site and surrounding properties. The Walnut Canyon Wash transects the subject site.

**1981:** The subject site and surrounding properties are located with a red-shaded area in which only landmark buildings are depicted, and typically represent an area of residential development. East Serrano Avenue is depicted to the south of the subject site and Nohl Ranch Road is depicted to the west of the subject site.

**2012:** Only landmark buildings are depicted on the topographic map. Structures are not depicted on the subject site and surrounding properties.



#### 4.3.3 Fire Insurance Maps

Fire insurance maps, or Sanborn® maps, are detailed city plans showing building footprints, construction details, use of structure, street address, etc. The maps were designed to assist fire insurance agents in determining the degree of hazard associated with a particular property. Sanborn Maps were produced from approximately 1867 to the present for commercial, industrial, and residential sections of approximately 12,000 cities and towns in the United States.

Sanborn<sup>®</sup> Fire Insurance Maps are not available for subject site and surrounding properties. A copy of this report has been provided in Appendix F.

#### 4.3.4 Historical City Directories

City Directories have been published for cities and towns across the US since the 1700s. Originally a list of residents, the City Directory developed into a tool for locating individuals and businesses in particular. For each street address listed, the directory recorded the name of the resident or business that operated from this addresses. While City Directory coverage is usually comprehensive for major cities, it may be sporadic for rural areas and small towns. The purpose of the City Directory research was to attempt to determine the businesses that were historically located at the subject site and adjacent addresses.

Leighton reviewed the EDR City Directory Abstract dated July 10, 2018 (Appendix F). Records were reviewed from 1920 to 2014 at approximate 5-year intervals. The subject site addresses were identified in the city directory search in 1980, 1986, 1991, and 1995 as the following businesses: Sigma Sales, Terry's Claws and Paws, Mitchell Mary Jane Acorn Realty, Anaheim Hills Community Church, Aqua Duks Swim School, various insurance agencies, Martial Arts Academy, Anaheim Hills Liquor, and other commercial office listings.

Surrounding property listings consisted primarily of residential listings and some commercial listings. No surrounding properties of concern were identified in the city directory report.



### 4.3.5 <u>Building Department Records</u>

Building permits for the subject site addresses were downloaded from the City of Anaheim Building Department online permit database. Permits of environmental concern were not noted for the subject site.

## 4.3.6 Other Historical Sources

Other historical sources were not reviewed as a part of this Phase I ESA.

# 4.3.7 Summary of Historical Land Use

Based on historical records, land usage is summarized as follows:

Time Period	Land Usage	Reference	
Prior to 1896	Unknown	None Available	
Approximately 1896 to 1980	Vacant, undeveloped land	Aerial Photographs Topographic Maps Building Permits	
Approximately 1980 to present	Commercial/Retail Center	Site Reconnaissance Aerial Photographs Building Permits	

#### 5.0 SITE RECONNAISSANCE

#### 5.1 Methodology and Limiting Conditions

On July 17, 2018, a representative of Leighton conducted a reconnaissance—level assessment of the subject site, which consisted of observing and documenting existing conditions of the subject site and nature of the neighboring development. Photographs of the subject site are presented in Appendix B and their view directions are noted on Figure 2. Items noted during the subject site reconnaissance are also depicted on Figure 2.

#### 5.2 General Property Setting

The subject site vicinity is generally developed for residential use. Anaheim Hills Elementary School is located southwest of the subject site.

The subject site is comprised of approximately 3 acres of land currently occupied by a commercial center (Appendix B, Photos 1 through 8). The current tenant list includes, but is not limited to, the following: Orange County Performing Arts Academy, Kumon, a dentist office, several insurance offices, Bodies by Us (gym), a couple salons, a martial arts studio, Aqua Duks (swim school), Green Earth Cleaners, and Serrano Heights Academy.

#### 5.3 Exterior and Interior Observations

#### 5.3.1 Hazardous Substances, Drums, and Other Chemical Containers

Several suites contained numerous bottles (less than 5 gallons in size) of general cleaning supplies. These cleaning supplies are not considered a REC associated with the subject site.

Pool chemicals and other disinfectants were stored outdoors adjacent to the north of the Aqua Duks suite, located in the northeast portion of the subject site. No excessive spills or leaks were observed on the concrete within the storage area. These chemicals are not considered a REC associated with the subject site.

Several containers of paint, 1-gallon to 5-gallon in size, were observed on the porch located on the western side of the 6501 Serrano Avenue



building located in the western portion of the subject site. No leaks or spills were observed on the wood beneath the paint containers. These paint containers are not considered a REC associated with the subject site.

No other hazardous substances, drums, or other chemical containers were observed onsite.

#### 5.3.2 Storage Tanks

Evidence of underground storage tanks (USTs) (such as vent lines, fill or overfill ports) and aboveground storage tanks (ASTs) was not observed on the subject site.

#### 5.3.3 Polychlorinated Biphenyls (PCBs)

Four pad-mounted transformers were observed onsite. No leaks or stains were observed on the concrete pads beneath the transformers. These transformers are not considered RECs associated with the subject site.

#### 5.3.4 Waste Disposal

General waste is stored within onsite dumpsters and regularly removed from the subject site by the Republic Services.

#### 5.3.5 Dumping

Evidence of active dumping was not observed on the subject site.

# 5.3.6 Pits, Ponds, Lagoons, Septic Systems, Wastewater, Drains, Cisterns, and Sumps

Evidence of pits, ponds, lagoons, septic systems, wastewater, cisterns, and sumps was not observed on the subject site.

Several floor drains and storm water drains were observed throughout the subject site. No oil or other debris was observed within the drains.

#### 5.3.7 Pesticide Use

Evidence of pesticide use was not observed on the subject site.



#### 5.3.8 Staining, Discolored Soils, Corrosion

Stained, discolored soil or evidence of corrosion was not observed on the subject site.

## 5.3.9 Stressed Vegetation

Evidence of stressed vegetation was not observed on the subject site.

#### 5.3.10 Unusual Odors

Unusual odors were not detected on the subject site.

#### 5.3.11 Onsite Wells

Oil, gas production, or water wells were not observed on the subject site.

#### 5.3.12 Other Observations

Green Earth Cleaners is located in the southeast corner of the 6509 Serrano Avenue building in the southeast portion of the subject site. According to the onsite manager interview during our site reconnaissance, cleaning activities are, and have been, conducted offsite and no hazardous chemicals are stored onsite with the Green Earth Cleaners suite.



#### 6.0 INTERVIEWS

Leighton conducted interviews with persons having knowledge of current or past subject site usage. Interviews were conducted either orally or in the form of a written questionnaire. Written responses, if any, are included as Appendix C.

#### 6.1 Interview with Owner

An Owner Questionnaire was forwarded to a representative of the current owner of the subject site on July 12, 2018. As of the date of this report, a completed interview form has not been returned to Leighton.

#### 6.2 Interview with Property Manager

Ms. Monica McDonnell of Optima Asset Management Services, Inc., the current property manager was interviewed during our subject site reconnaissance completed on July 17, 2018. Ms. McDonnell was not aware of any environmental concerns, USTs, or other hazardous chemicals stored onsite, with the exception of the pool chemicals located at the Agua Duk suite.

#### 6.3 Interviews with Occupants

The subject site is unoccupied; therefore, occupants were not interviewed as part of this Phase I ESA.

#### 6.4 Interviews with Local Government Officials

Leighton did not interview employees with local government agencies to request information regarding historic and current uses of the Site with the exception of those noted in Section 4.2.

#### 6.5 <u>Interviews with Others</u>

Leighton did not conduct additional interviews for this Phase I ESA.



#### 7.0 FINDINGS

Leighton performed a Phase I ESA of the property located at 6501 through 6513 East Serrano Avenue in the city of Anaheim, Orange County, California (subject site – Figure 1) in accordance with 6509 Serrano L.P.'s authorization.

#### 7.1 Onsite

Historically, the subject site was vacant, undeveloped until 1972 when the subject site was graded for the present-day commercial/retail center, which was constructed circa 1980.

Currently, the subject site is comprised of approximately 3 acres of land currently occupied by a commercial center (Appendix B, Photos 1 through 8). The current tenant list includes, but is not limited to, the following: Orange County Performing Arts Academy, Kumon, a dentist office, several insurance offices, Bodies by Us (gym), a couple salons, a martial arts studio, Aqua Duks (swim school), Green Earth Cleaners, and Serrano Heights Academy.

A search of selected government databases was conducted by Leighton using the EDR Radius Report environmental database report system. Details of the database search along with descriptions of each database researched are provided in the EDR report included in Appendix E. The report meets the government records search requirements of ASTM E1527-13 Standard Practice for Environmental site Assessments: Phase I Environmental Site Assessment Process. The database listings were reviewed within the specified radii established by the ASTM E1527-13. The subject site was not listed in the EDR report.

No onsite RECs were identified in preparation of this Phase I ESA.

#### 7.2 Offsite

Historically, the adjacent properties were vacant, undeveloped land until development began in the early 1970s.

Currently, the subject site is bordered to the north and east by residential properties; to the south by East Serrano Avenue, followed by residential properties; and to the west by Nohl Ranch Road, followed by a vacant lot.



Environmental concerns with potential to impact the subject site were not identified for the properties located in vicinity to the subject site.

## 7.3 Data Gaps

The following data gaps were identified by Leighton:

- Files have not been received from the OCHCA.
- A completed Owner Interview form has not been received by Leighton.

It is Leighton's opinion, based on other reasonably obtained data, that these data gaps are not significant to identifying RECs in connection with the subject site.



# 8.0 OPINION

# 8.1 Onsite

It is Leighton's opinion that no RECs, CRECs, or HRECs were identified for the subject site.

# 8.2 Offsite

No offsite RECs were identified that would negatively impact the subject site.



#### 9.0 CONCLUSIONS AND RECOMMENDATIONS

Leighton has performed a Phase I ESA in conformance with the scope and limitations of ASTM E1527-13 of the property located at 6501 through 6513 East Serrano Avenue in the city of Anaheim, Orange County, California. Any exceptions to, or deletions from, this practice are described in Section 1.5 of this report. This assessment has revealed no evidence of RECs, HRECs, or CRECs in connection with the subject site.

In general, observations should be made during future property development for areas of possible contamination such as, but not limited to, the presence of underground facilities, railroads, buried debris, waste drums, and tanks, stained soil or odorous soils. Should such materials be encountered, further investigation and analysis may be necessary at that time.



#### 10.0 DEVIATIONS

Leighton did not deviate from or alter the scope of work, as defined in Section 1.3 of this report. Significant data gaps were not identified that affect the ability of Leighton to identify RECs at the subject site.



# 11.0 ADDITIONAL SERVICES

Leighton did not perform work outside the scope of work as defined in Section 1.3 of this report.



#### 12.0 QUALIFICATIONS OF ENVIRONMENTAL PROFESSIONALS

#### 12.1 Corporate

Leighton is a California corporation, providing geotechnical and environmental consulting services throughout California. We are solely a consulting firm without interests in real property other than our office locations in Southern California. We provide professional environmental consulting services including application of science and engineering to environmental compliance, hazardous materials/waste assessment and cleanup, and management of hazardous, solid and industrial waste. Phase I Environmental Site Assessments are a part of this practice area and have been conducted by us.

#### 12.2 Individual

The qualifications of the Associate Geologist and the other Leighton environmental professionals involved in this Phase I ESA meet the Leighton corporate requirements for performing Phase I ESAs as specified by ASTM E1527-13. In addition, Ms. Brynn McCulloch is a Professional Geologist (PG).

#### 12.3 <u>Environmental Professional Statement</u>

I declare that, to the best of my professional knowledge and belief, I meet the definition of Environmental Professional, as defined by §312.10 of 40 CFR Part 312.

I have the specific qualifications based on education, training, and experience to assess a property of the nature, history, and setting of the Site. I have developed and performed all the appropriate inquiries in conformance with the standards and practices set forth in 40 CFR Part 312.

Brynn McCulloch, PG Associate Geologist









# **APPENDIX A**

Project No. 11737.003

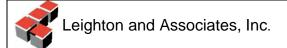
#### APPENDIX A

### References

- ASTM International, 2013, Standard Practice for Environmental Site Assessments: Phase I Environmental Site Assessment Process, Designation E1527-13, dated November 6, 2013
- California Department of Conservation, Division of Oil, Gas, and Geothermal Resources, Online Mapping System, Accessed July 20, 2018
- Department of Toxic Substances Control, Envirostor Online Database, Accessed July 20, 2018
- EDR Aerial Photo Decade Package, July 10, 2018
- EDR Building Permit Report, July 10, 2018
- EDR Certified Sanborn Map Report, July 9, 2018
- EDR City Directory Abstract, July 10, 2018
- EDR Environmental Lien and AUL Search Report, July 10, 2018
- EDR Historical Topographic Map Report, July 9, 2018
- EDR Radius Map Report with GeoCheck®, July 9, 2018
- Leighton and Associates, Inc., 2017, Geotechnical Exploration Report Proposed Residential Development 6501-6513 East Serrano Avenue Anaheim, California, dated October 9, 2017.
- State Water Resources Control Board, Geotracker Online Database, Accessed July 20, 2018



# **APPENDIX B**



Client Name: 6509 Serrano L.P.

Site Location: 6501 through 6513 East Serrano Avenue, Anaheim, California Project No. 11737.003

#### Photo No. 1

View of Direction of Photo:
Northwest

# Description:

View of the 6513 Serrano Avenue building located in eastern portion of the subject site.



# Photo No. 2

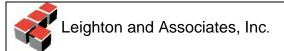
View of Direction of Photo:

Northwest

# Description:

View of the 6511 Serrano Avenue building located in the southeast portion of the subject site.





Client Name: 6509 Serrano L.P.

Site Location: 6501 through 6513 East Serrano Avenue, Anaheim, California

Project No. 11737.003

# Photo No. 3

View of Direction of Photo:
Northwest

# Description:

View of the 6501 Serrano Avenue building located in the western portion of the subject site.



# Photo No. 4


View of Direction of Photo:

East

# Description:

View of the southern parking lot.





Client Name: 6509 Serrano L.P.

Site Location: 6501 through 6513 East Serrano Avenue, Anaheim, California

Project No. 11737.003

# Photo No. 5

View of Direction of Photo:
West

### **Description**: View of the northern parking lot.



# Photo No. 6

View of Direction of Photo:
North

# Description:

View of the playground located along the eastern boundary of the subject site associated with the Serrano Heights Academy (preschool).



Client Name: 6509 Serrano L.P.

Site Location: 6501 through 6513 East Serrano Avenue, Anaheim, California

Project No. 11737.003

#### Photo No. 7

View of Direction of Photo:
Northeast

# Description:

View of pool equipment located along the north side of the Aqua Duks suite in the northwest portion of the subject site.



# Photo No. 8

View of Direction of Photo:

Southeast

# Description:

View of a padmounted transformer located in the northwest portion of the subject site.



# **APPENDIX C**



# **Phase I ESA Users Questionnaire**

Project Name: THE RESIDENCES AT NOHL RANCH

Complete and Correct Address(es) of the Property and APN(s):

6501-6513 SERRANO AVE., ANAHEIM, CA

User Company Name: User Name/Title:

6509 E. SERRANO L.P. Bob Kim / Project Manager

User Phone/Email: bobkim727@gmail.com

**Interviewee Name and Relationship to Project:** 

Bob Kim, project manager

Site Owner: 6509 E. Serrano L.P.

Reason Phase I is required:

convert the use from existing retail to a multi-family residential

Type of property:

Retail

Type of property transaction (e.g., Sale, purchase, exchange):

General Plan Amendment & Zone Change

Any scope of services beyond the ASTM Practice E 1527:

n/a

All Parties that will rely on the Phase I report:

ownership, the City of Anaheim, G.C. etc.

Name and Contact Information for Site Contact:

Bob Kim (email above)

Any special terms or conditions:

for residential use going forward

Any other pertinent knowledge or experience with the property (e.g., prior reports, documents, correspondence concerning the environmental conditions of the property):

n/a to best of our knowledge

(1). Environmental cleanup liens that are filed or recorded against the site (40 CFI	R 312.25).		
Did a search of recorded land title records (or judicial records where appropriate identify recorded against the property under federal, tribal, state or local law?	-		
If Yes, Describe:			
(2). Activity and land use limitations (AULs) that are in place on the site or that have registry (40 CFR 312.26).	ve been filed or recorded in a		
Did a search of recorded land title records (or judicial records where appropriate) identify controls, land use restrictions or institutional controls that are in place at the property and against the property under federal, tribal, state or local law? Yes   No If Yes, Describe:			
(3). Specialized knowledge or experience of the person seeking to qualify for the L Protections (LLP) (40 CFR 312.28).	andowners Liability		
Do you have any specialized knowledge or experience related to the property or the pro example, are you involved in the same line of business as the current or former occupar property so that you would have specialized knowledge of the chemicals and processes  Yes   No	nts of the property or an adjoining		
If Yes, Describe:			
(4). Relationship of the purchase price to the fair market value of the property if it DRF 312.29).	were not contaminated (40		
Does the purchase price being paid for this property reasonably reflect the fair market value of the property?			
Yes   No			
If you conclude that there is a difference, have you considered whether the lower purchase price is because			
contamination is known or believed to be present at the property?	No		
If Yes, Describe:			
(5). Commonly known or reasonable ascertainable information about the property	(40 CFR 312.30).		
Are you aware of commonly known or <i>reasonably ascertainable</i> information about the previous environmental professional to identify conditions indicative of releases or threatened releases.			
(a.) Do you know the past uses of the property?	Yes   No		
(b.) Do you know of specific chemicals that are present or once were present at the p	roperty?		
(c.) Do you know of spills or other chemical releases that have taken place at the pro-	perty? Yes   No		
(d.) Do you know of any environmental cleanups that have taken place at the property	y? Yes   No		
If Yes, Describe:			
(6). The degree of obviousness of the presence of likely presence of contaminatio ability to detect the contamination by appropriate investigation (40 CFR 312.31).	n at the property, and the		
Based on your knowledge and experience related to the <i>property</i> are there any <i>obvious</i>	indicators that point to the		
presence or likely presence of contamination at the <i>property?</i> Yes   No			
If Yes, Describe:			
10 rm	9/13/18		
Signature	Date		



# **APPENDIX D**

#### Serrano Anaheim

6501-6513 Serrano Avenue Anaheim, CA 92807

Inquiry Number: 5355743.7

July 10, 2018

# **EDR Environmental Lien and AUL Search**



#### **EDR Environmental Lien and AUL Search**

The EDR Environmental Lien and AUL Search Report provides results from a search of available current land title records for environmental cleanup liens and other activity and use limitations, such as engineering controls and institutional controls.

A network of professional, trained researchers, following established procedures, uses client supplied address information to:

- · search for parcel information and/or legal description;
- · search for ownership information;
- research official land title documents recorded at jurisdictional agencies such as recorders' offices, registries of deeds, county clerks' offices, etc.;
- access a copy of the deed;
- search for environmental encumbering instrument(s) associated with the deed;
- provide a copy of any environmental encumbrance(s) based upon a review of key words in the instrument(s) (title, parties involved, and description); and
- provide a copy of the deed or cite documents reviewed.

Thank you for your business.

Please contact EDR at 1-800-352-0050 with any questions or comments.

#### **Disclaimer - Copyright and Trademark Notice**

This Report contains certain information obtained from a variety of public and other sources reasonably available to Environmental Data Resources, Inc. It cannot be concluded from this Report that coverage information for the target and surrounding properties does not exist from other sources. NO WARRANTY EXPRESSED OR IMPLIED, IS MADE WHATSOEVER IN CONNECTION WITH THIS REPORT. ENVIRONMENTAL DATA RESOURCES, INC. SPECIFICALLY DISCLAIMS THE MAKING OF ANY SUCH WARRANTIES, INCLUDING WITHOUT LIMITATION, MERCHANTABILITY OR FITNESS FOR A PARTICULAR USE OR PURPOSE. ALL RISK IS ASSUMED BY THE USER. IN NO EVENT SHALL ENVIRONMENTAL DATA RESOURCES, INC. BE LIABLE TO ANYONE, WHETHER ARISING OUT OF ERRORS OR OMISSIONS, NEGLIGENCE, ACCIDENT OR ANY OTHER CAUSE, FOR ANY LOSS OR DAMAGE, INCLUDING, WITHOUT LIMITATION, SPECIAL, INCIDENTAL, CONSEQUENTIAL, OR EXEMPLARY DAMAGES. ANY LIABILITY ON THE PART OF ENVIRONMENTAL DATA RESOURCES, INC. IS STRICTLY LIMITED TO A REFUND OF THE AMOUNT PAID FOR THIS REPORT. Purchaser accepts this Report "AS IS". Any analyses, estimates, ratings, environmental risk levels or risk codes provided in this Report are provided for illustrative purposes only, and are not intended to provide, nor should they be interpreted as providing any facts regarding, or prediction orforecast of, any environmental risk for any property. Only a Phase I Environmental Site Assessment performed by an environmental professional can provide information regarding the environmental risk for any property. Additionally, the information provided in this Report is not to be construed as legal advice.

Copyright 2017 by Environmental Data Resources, Inc. All rights reserved. Reproduction in any media or format, in whole or in part, of any report or map of Environmental Data Resources, Inc. or its affiliates is prohibited without prior written permission.

EDR and its logos (including Sanborn and Sanborn Map) are trademarks of Environmental Data Resources, Inc. or its affiliates. All other trademarks used herein are the property of their respective owners.

# **EDR Environmental Lien and AUL Search**

#### **TARGET PROPERTY INFORMATION**

#### **ADDRESS**

6501-6513 Serrano Avenue Serrano Anaheim Anaheim, CA 92807

#### **RESEARCH SOURCE**

Source 1:

Orange Recorder Orange, CA

#### **PROPERTY INFORMATION**

#### Deed 1:

Type of Deed: deed Title is vested in: 401 Dyer LP Title received from: **CMC Nine** Deed Dated 8/17/2006 Deed Recorded: 9/19/2006 Book: NA Page: na Volume: na Instrument: na Docket: NA

Land Record Comments: Miscellaneous Comments:

Legal Description:See ExhibitLegal Current Owner:401 Dyer LP

Parcel # / Property Identifier: 365-062-09

Comments: See Exhibit

#### **ENVIRONMENTAL LIEN**

Environmental Lien: Found Not Found

# OTHER ACTIVITY AND USE LIMITATIONS (AULs)

AULs: Found ☐ Not Found ☑

**Deed Exhibit 1** 

Recorded in Official Records, Orange County

RECORDING REQUESTED BY: **LandAmerica Commercial Services** 

AND WHEN RECORDED MAIL TO:

401 Dver L.P. c/o Saunders Property Company Attn: John R. Saunders 4525 MacArthur Blvd., Suite A Newport Beach, CA 92660

Tom Daly, Clerk-Recorder

55.00

2006000623976 04:04pm 09/19/06

103 49 G02 4

THIS SPACE FOR RECORDER'S USE ONLY: Escrow No.: 7457036-DSC

Title Order No.: 09502530-88

**GRANT DEED** 

THE UNDERSIGNED GRANTOR(S) DECLARE(S)

In accordance with Section 11932 California Revenue & Taxation Code Grantor has declared Documentary Transfer Tax due by a separate statement not being recorded with this Grant Deed.

FOR A VALUABLE CONSIDERATION, receipt of which is hereby acknowledged,

CMC-Nine, a California general partnership

hereby GRANT(s) to:

401 Dyer L.P., a California limited partnership

the real property in the City of Anaheim, County of Orange, State of California, described as:

LEGAL DESCRIPTION ATTACHED HERETO AS EXHIBIT "A" AND MADE A PART HEREOF Also Known as: 6509 East Serrano Avenue, Anaheim, CA 92807

A.P. # 365-062-09

DATED: August 17, 2006

STATE OF CALIFORNIA

COUNTY OF SOS AND 11/2006 On AUGUNT Petra Deshousky

Before me,\_ A Notary Public in and for said State, personally appeared

MING-CHENG CHANG

Personally known to me (or proved to me on the basis of satisfactory evidence) to be the person(s) whose name(s) is/are subscribed to the within instrument and acknowledged to me that he/she/they executed the same in his/her/their suthorized capacity(ise), and that by his/her/their signeture(s) on the instrument the person(s), or the entity upon behalf of which the person(s) acted, executed the

WITNESS my hand and official seel.

CMC-Nine.

a California general partnership

PETRA OESTROVSKY Commission # 1628021 Notary Public - California Los Angeles County My Comm. Expires Dec 8, 2009

(This area for official notarial seal) Signature 7 08 0000 MAIL TAX STATEMENTS TO PARTY SHOWN BELOW; IF NO PARTY SHOWN, MAIL AS DIRECTED ABOVE:

# GOVERNMENT CODE 27361.7

I certify under penalty of perjury that the Notary Seal on the document to which this Statement is attached reads as follows:

NAME OF THE NOTARY: Petra destrovsky  DATE COMMISSION  EXPIRES: 12-8-2005  COUNTY WHERE BOND IS  FILED: Los Angeles  COMMISSION  NUMBER: 168021 VENDOR#: NWA
DATE COMMISSION
EXPIRES: 12-8-2007
COUNTY WHERE BOND IS
FILED: COS PROGRES
COMMISSION NUMBER 1(a580)21 VENDORE N/W/A
NUMBER. 14881 VENDOR#: 14101
I certify under penalty of perjury and the laws of the State of California that the illegible portion of this document to which this statement is attached reads as follows:
See attached Exhibit "B" for Clanty
,
* Personally know to me (or proved to me on the basis of satisfactory evidence) to be the person(s) is /are subscribed to the within instrument and acknowledged to me that he/she/they executed the same in his/her/their authorized capacity(ies), and that by his/her/their signature(s) on the instrument the person(s) or entity upon behalf of which the person(s)acted, executed the instrument.
PLACE OF CO. CO. CO.
EXECUTION: LOS ANGELES  DATE: 9-19-06
SIGNATURE:

File No: 09502530

### **EXHIBIT "A"**

All that certain real property situated in the County of Orange, State of California, described as follows:

That portion of Section 7 and 18, Township 4 South, Range 8 West, in the Rancho Santiago De Santa Ana, being also a portion of the land allotted to Paula Peralta De Dominguez, as described in the Final Decree of Partition of said Rancho, in the City of Anaheim, County of Orange, State of California, which was entered September 12, 1868 in Book "B" at Page 410 of Judgments of the District Court of the 17th Judicial District, in and for Los Angeles County, California, described as follows:

Beginning at the most Westerly corner of the land described in the Deed to Hallcraft Homes, recorded October 31, 1972 in Book 10403, Page 909 of Official Records; thence along the Northerly lines of the land of Hallcraft, North 58° 44′ 00″ East 157.71 feet to a tangent curve concave Southeasterly and having a radius of 1000.00 feet; thence Northeasterly along said curve, through a central angle of 17° 39′ 40″, an arc distance of 308.25 feet; thence tangent, North 76° 23′ 40″ East 49.04 feet to an angle point in the land described in the Deed to Woodbine Corporation, recorded October 27, 1972 in Book 10397, Page 868 of Official Records; thence along the lines of the land of Woodbine, North 13° 36′ 20″ West 280.00 feet; thence South 76° 23′ 40″ West 297.90 feet; thence South 58° 44′ 00″ West 277.92 feet to an angle point in said land of Woodbine; thence continuing South, 58° 44′ 00″ West 31.00 feet to a line which bears North 31° 16′ 00″ West from the point of beginning; thence South 31° 16′ 00″ East 295.17 feet to the point of beginning.

Assessor's Parcel Number: 365-062-09

Exhibit "B"

RECORDING REQUESTED BY: LandAmerica Commercial Services

AND WHEN RECORDED MAIL TO:

401 Dyer L.P. c/o Saunders Property Company Attn: John R. Saunders 4525 MacArthur Blvd., Suite A Newport Beach, CA 92660

	THIS SPACE FOR RECORDER'S USE ONLY:
Title Order No.: 09502530-68	Escrow No.: 7457036-DSC
THE UNDERSIGNED GRANTOR(S) DECLARE(S) In accordance with Section 11932 California Revenue	& Taxation Code Grantor has declared Documentary not being recorded with this Grant Deed.
FOR A VALUABLE CONSIDERATION, receipt of which is	s hereby acknowledged,
CMC-Nine, a California general partnership	
hereby GRANT(s) to:	
401 Dyer L.P., a California limited partnership	
the real property in the City of Anaheim, County of Orang	e, State of California, described as:
LEGAL DESCRIPTION ATTACHED HERETO AS <b>EXHIB</b> Also Known as: 6509 East Serrano Avenue, Anaheim, C A.P. # 365-062-09	
DATED: August 17, 2006	
STATE OF CALIFORNIA COUNTY OF On Before me, A Notary Public in and for said State, personally appeared	CMC-Nine, a California general partnership
Personally known to me (or proved to me on the basis of satisfactory evidence) to be the person(s) whose name(s) is/are subscribed to the within instrument and acknowledged to me that he/she/they executed the same in his/her/their authorized capacity(ies), and that by his/her/their signature(s) on the instrument the person(s), or the entity upon behalf of which the person(s) acted, executed the instrument.  WITNESS my hand and official seal.	By: Ming-Cheng Chang, General Partner
Signature MAIL TAX STATEMENTS TO PARTY SHOWN BELOW; IF NO PART	(This area for official notarial seal) TY SHOWN, MAIL AS DIRECTED ABOVE:

# **APPENDIX E**

# **Serrano Anaheim**

6501-6513 Serrano Avenue Anaheim, CA 92807

Inquiry Number: 5355743.2s

July 09, 2018

# The EDR Radius Map™ Report with GeoCheck®



6 Armstrong Road, 4th floor Shelton, CT 06484 Toll Free: 800.352.0050 www.edrnet.com

### **TABLE OF CONTENTS**

SECTION	PAGE
Executive Summary	ES1
Overview Map.	<b>2</b>
Detail Map.	<b></b>
Map Findings Summary.	4
Map Findings.	
Orphan Summary.	9
Government Records Searched/Data Currency Tracking.	GR-1
GEOCHECK ADDENDUM	
Physical Setting Source Addendum	A-1
Physical Setting Source Summary	A-2
Physical Setting SSURGO Soil Map	A-5
Physical Setting Source Map.	A-12
Physical Setting Source Map Findings.	A-14
Physical Setting Source Records Searched	PSGR-1

Thank you for your business.
Please contact EDR at 1-800-352-0050
with any questions or comments.

#### **Disclaimer - Copyright and Trademark Notice**

This Report contains certain information obtained from a variety of public and other sources reasonably available to Environmental Data Resources, Inc. It cannot be concluded from this Report that coverage information for the target and surrounding properties does not exist from other sources. NO WARRANTY EXPRESSED OR IMPLIED, IS MADE WHATSOEVER IN CONNECTION WITH THIS REPORT. ENVIRONMENTAL DATA RESOURCES, INC. SPECIFICALLY DISCLAIMS THE MAKING OF ANY SUCH WARRANTIES, INCLUDING WITHOUT LIMITATION, MERCHANTABILITY OR FITNESS FOR A PARTICULAR USE OR PURPOSE. ALL RISK IS ASSUMED BY THE USER. IN NO EVENT SHALL ENVIRONMENTAL DATA RESOURCES, INC. BE LIABLE TO ANYONE, WHETHER ARISING OUT OF ERRORS OR OMISSIONS, NEGLIGENCE, ACCIDENT OR ANY OTHER CAUSE, FOR ANY LOSS OF DAMAGE, INCLUDING, WITHOUT LIMITATION, SPECIAL, INCIDENTAL, CONSEQUENTIAL, OR EXEMPLARY DAMAGES. ANY LIABILITY ON THE PART OF ENVIRONMENTAL DATA RESOURCES, INC. IS STRICTLY LIMITED TO A REFUND OF THE AMOUNT PAID FOR THIS REPORT. Purchaser accepts this Report "AS IS". Any analyses, estimates, ratings, environmental risk levels or risk codes provided in this Report are provided for illustrative purposes only, and are not intended to provide, nor should they be interpreted as providing any facts regarding, or prediction or forecast of, any environmental risk for any property. Only a Phase I Environmental Site Assessment performed by an environmental professional can provide information regarding the environmental risk for any property. Additionally, the information provided in this Report is not to be construed as legal advice.

Copyright 2018 by Environmental Data Resources, Inc. All rights reserved. Reproduction in any media or format, in whole or in part, of any report or map of Environmental Data Resources, Inc., or its affiliates, is prohibited without prior written permission.

EDR and its logos (including Sanborn and Sanborn Map) are trademarks of Environmental Data Resources, Inc. or its affiliates. All other trademarks used herein are the property of their respective owners.

A search of available environmental records was conducted by Environmental Data Resources, Inc (EDR). The report was designed to assist parties seeking to meet the search requirements of EPA's Standards and Practices for All Appropriate Inquiries (40 CFR Part 312), the ASTM Standard Practice for Environmental Site Assessments (E 1527-13), the ASTM Standard Practice for Environmental Site Assessments for Forestland or Rural Property (E 2247-16), the ASTM Standard Practice for Limited Environmental Due Diligence: Transaction Screen Process (E 1528-14) or custom requirements developed for the evaluation of environmental risk associated with a parcel of real estate.

#### TARGET PROPERTY INFORMATION

#### **ADDRESS**

6501-6513 SERRANO AVENUE ANAHEIM, CA 92807

#### **COORDINATES**

Latitude (North): 33.8316770 - 33° 49' 54.03" Longitude (West): 117.7600870 - 117° 45' 36.31"

Universal Tranverse Mercator: Zone 11 UTM X (Meters): 429667.1 UTM Y (Meters): 3743558.8

Elevation: 796 ft. above sea level

#### USGS TOPOGRAPHIC MAP ASSOCIATED WITH TARGET PROPERTY

Target Property Map: 5641308 ORANGE, CA

Version Date: 2012

East Map: 5636465 BLACK STAR CANYON, CA

Version Date: 2012

#### **AERIAL PHOTOGRAPHY IN THIS REPORT**

Portions of Photo from: 20140515, 20140603

Source: USDA

# MAPPED SITES SUMMARY

Target Property Address: 6501-6513 SERRANO AVENUE ANAHEIM, CA 92807

Click on Map ID to see full detail.

MAP				RELATIVE	DIST (ft. & mi.)
ID	SITE NAME	ADDRESS	DATABASE ACRONYMS	ELEVATION	DIRECTION
1	SAS PROPERTIES INC	6540 E CARNEGIE AVE	EDR Hist Auto	Lower	61, 0.012, North

#### TARGET PROPERTY SEARCH RESULTS

The target property was not listed in any of the databases searched by EDR.

#### **DATABASES WITH NO MAPPED SITES**

No mapped sites were found in EDR's search of available ("reasonably ascertainable ") government records either on the target property or within the search radius around the target property for the following databases:

#### STANDARD ENVIRONMENTAL RECORDS

Federal NPL site	list
------------------	------

NPL	National Priority List
Proposed NPL	Proposed National Priority List Sites
NPL LIENS	Federal Superfund Liens

#### Federal Delisted NPL site list

#### Federal CERCLIS list

FEDERAL FACILITY	Federal Facility Site Information listing
SEMS	Superfund Enterprise Management System

#### Federal CERCLIS NFRAP site list

SEMS-ARCHIVE	Superfund Enter	prise Management	System Archive

#### Federal RCRA CORRACTS facilities list

CORRACTSCorre	ctive Action Report
---------------	---------------------

#### Federal RCRA non-CORRACTS TSD facilities list

RCRA-TSDF RCRA	<ul> <li>Treatment</li> </ul>	. Storage and	Disposal
----------------	-------------------------------	---------------	----------

#### Federal RCRA generators list

RCRA-LQG	RCRA - Large Quantity Generators
RCRA-SQG	RCRA - Small Quantity Generators
RCRA-CESQG	RCRA - Conditionally Exempt Small Quantity Generator

#### Federal institutional controls / engineering controls registries

LUCIS	Land Use Control Information System
US ENG CONTROLS	Engineering Controls Sites List

US INST CONTROL..... Sites with Institutional Controls

Federal ERNS list

ERNS..... Emergency Response Notification System

State- and tribal - equivalent NPL

RESPONSE...... State Response Sites

State- and tribal - equivalent CERCLIS

ENVIROSTOR..... EnviroStor Database

State and tribal landfill and/or solid waste disposal site lists

SWF/LF..... Solid Waste Information System

State and tribal leaking storage tank lists

LUST...... Geotracker's Leaking Underground Fuel Tank Report INDIAN LUST..... Leaking Underground Storage Tanks on Indian Land

CPS-SLIC..... Statewide SLIC Cases

State and tribal registered storage tank lists

FEMA UST\_\_\_\_\_ Underground Storage Tank Listing

UST..... Active UST Facilities

AST..... Aboveground Petroleum Storage Tank Facilities INDIAN UST...... Underground Storage Tanks on Indian Land

State and tribal voluntary cleanup sites

..... Voluntary Cleanup Program Properties INDIAN VCP..... Voluntary Cleanup Priority Listing

State and tribal Brownfields sites

BROWNFIELDS..... Considered Brownfieds Sites Listing

ADDITIONAL ENVIRONMENTAL RECORDS

Local Brownfield lists

US BROWNFIELDS..... A Listing of Brownfields Sites

Local Lists of Landfill / Solid Waste Disposal Sites

WMUDS/SWAT..... Waste Management Unit Database

SWRCY..... Recycler Database

HAULERS..... Registered Waste Tire Haulers Listing

INDIAN ODI...... Report on the Status of Open Dumps on Indian Lands DEBRIS REGION 9..... Torres Martinez Reservation Illegal Dump Site Locations

ODI..... Open Dump Inventory

IHS OPEN DUMPS..... Open Dumps on Indian Land

#### Local Lists of Hazardous waste / Contaminated Sites

US HIST CDL..... Delisted National Clandestine Laboratory Register

HIST Cal-Sites Database

SCH..... School Property Evaluation Program

US CDL...... National Clandestine Laboratory Register

CERS HAZ WASTE..... CERS HAZ WASTE

#### Local Lists of Registered Storage Tanks

SWEEPS UST Listing

HIST UST..... Hazardous Substance Storage Container Database

CA FID UST..... Facility Inventory Database

CERS TANKS...... California Environmental Reporting System (CERS) Tanks

#### Local Land Records

LIENS	Environmental Liens Listing
LIENS 2	CERCLA Lien Information
DEED	Deed Restriction Listing

#### Records of Emergency Release Reports

HMIRS	Hazardous Materials	Information Reporting Sy	stem
CHMIRS	. California Hazardous	Material Incident Report	System

LDS.......Land Disposal Sites Listing
MCS......Military Cleanup Sites Listing
Orange Co. Industrial Site....List of Industrial Site Cleanups
SPILLS 90.....SPILLS 90 data from FirstSearch

#### Other Ascertainable Records

RCRA NonGen / NLR RCRA - Non Generators / No Longer Regulated

FUDS Formerly Used Defense Sites DOD Department of Defense Sites

SCRD DRYCLEANERS...... State Coalition for Remediation of Drycleaners Listing

US FIN ASSUR..... Financial Assurance Information

EPA WATCH LIST..... EPA WATCH LIST

TRIS...... Toxic Chemical Release Inventory System

RAATS.......RCRA Administrative Action Tracking System

ICIS...... Integrated Compliance Information System

Act)/TSCA (Toxic Substances Control Act)

MLTS..... Material Licensing Tracking System

COAL ASH DOE..... Steam-Electric Plant Operation Data

COAL ASH EPA..... Coal Combustion Residues Surface Impoundments List

PCB TRANSFORMER\_\_\_\_\_PCB Transformer Registration Database

RADINFO...... Radiation Information Database

HIST FTTS..... FIFRA/TSCA Tracking System Administrative Case Listing

DOT OPS...... Incident and Accident Data

CONSENT..... Superfund (CERCLA) Consent Decrees

INDIAN RESERV..... Indian Reservations

FUSRAP..... Formerly Utilized Sites Remedial Action Program

UMTRA..... Uranium Mill Tailings Sites

LEAD SMELTERS..... Lead Smelter Sites

US AIRS...... Aerometric Information Retrieval System Facility Subsystem

US MINES..... Mines Master Index File

ABANDONED MINES..... Abandoned Mines

FINDS..... Facility Index System/Facility Registry System

UXO...... Unexploded Ordnance Sites

ECHO..... Enforcement & Compliance History Information DOCKET HWC..... Hazardous Waste Compliance Docket Listing

FUELS PROGRAM..... EPA Fuels Program Registered Listing

CA BOND EXP. PLAN..... Bond Expenditure Plan

Cortese "Cortese" Hazardous Waste & Substances Sites List

EMI\_\_\_\_\_ Emissions Inventory Data ENF\_\_\_\_\_ Enforcement Action Listing

Financial Assurance Information Listing

HAZNET\_\_\_\_\_ Facility and Manifest Data

ICE.....ICE

HIST CORTESE..... Hazardous Waste & Substance Site List HWP..... EnviroStor Permitted Facilities Listing

HWT...... Registered Hazardous Waste Transporter Database

MINES..... Mines Site Location Listing

MWMP..... Medical Waste Management Program Listing

NPDES...... NPDES Permits Listing

PEST LIC...... Pesticide Regulation Licenses Listing

PROC...... Certified Processors Database

Notify 65...... Proposition 65 Records

UIC\_\_\_\_\_UIC Listing

WASTEWATER PITS...... Oil Wastewater Pits Listing WDS...... Waste Discharge System

WIP..... Well Investigation Program Case List

PROJECT (GEOTRACKER)

MILITARY PRIV SITES...... MILITARY PRIV SITES (GEOTRACKER)
NON-CASE INFO....... NON-CASE INFO (GEOTRACKER)
OTHER OIL GAS....... OTHER OIL & GAS (GEOTRACKER)

CERS..... CERS

UIC GEO......UIC GEO (GEOTRACKER)

WELL STIM PROJ....... Well Stimulation Project (GEOTRACKER)
CIWQS....... California Integrated Water Quality System
PROD WATER PONDS..... PROD WATER PONDS (GEOTRACKER)
SAMPLING POINT...... SAMPLING POINT (GEOTRACKER)

#### **EDR HIGH RISK HISTORICAL RECORDS**

#### **EDR Exclusive Records**

EDR MGP..... EDR Proprietary Manufactured Gas Plants

EDR Hist Cleaner..... EDR Exclusive Historical Cleaners

#### **EDR RECOVERED GOVERNMENT ARCHIVES**

#### Exclusive Recovered Govt. Archives

#### **SURROUNDING SITES: SEARCH RESULTS**

Surrounding sites were identified in the following databases.

Elevations have been determined from the USGS Digital Elevation Model and should be evaluated on a relative (not an absolute) basis. Relative elevation information between sites of close proximity should be field verified. Sites with an elevation equal to or higher than the target property have been differentiated below from sites with an elevation lower than the target property.

Page numbers and map identification numbers refer to the EDR Radius Map report where detailed data on individual sites can be reviewed.

Sites listed in bold italics are in multiple databases.

Unmappable (orphan) sites are not considered in the foregoing analysis.

#### **EDR HIGH RISK HISTORICAL RECORDS**

#### **EDR Exclusive Records**

EDR Hist Auto: EDR has searched selected national collections of business directories and has collected listings of potential gas station/filling station/service station sites that were available to EDR researchers. EDR's review was limited to those categories of sources that might, in EDR's opinion, include gas station/filling station/service station establishments. The categories reviewed included, but were not limited to gas, gas station, gasoline station, filling station, auto, automobile repair, auto service station, service station, etc. This database falls within a category of information EDR classifies as "High Risk Historical Records", or HRHR. EDR's HRHR effort presents unique and sometimes proprietary data about past sites and operations that typically create environmental concerns, but may not show up in current government records searches.

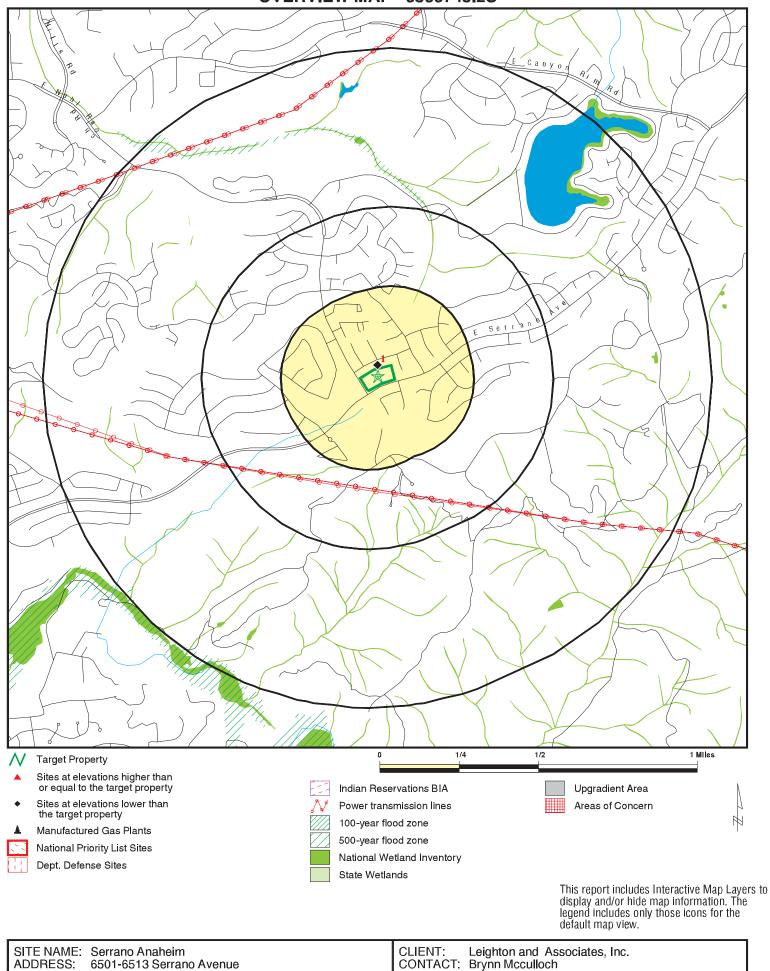
A review of the EDR Hist Auto list, as provided by EDR, has revealed that there is 1 EDR Hist Auto site within approximately 0.125 miles of the target property.

Lower Elevation	Address	<b>Direction / Distance</b>	Map ID	Page
SAS PROPERTIES INC	6540 E CARNEGIE AVE	N 0 - 1/8 (0.012 mi.)	1	8

Due to poor or inadequate address information, the following sites were not mapped. Count: 8 records.

Site Name	Database(s)
ANAHEIM HILLS RD NOHL RNCH RD	CIWQS
SERRANO AVE SUNSET RIDGE RD	CIWQS
ST ALBANS RIDGE SERRANO RIDGE	CIWQS
BELLA VISTA SERRANO HEIGHTS	CIWQS
BELLAGIO SERRANO HEIGHTS	CIWQS
ANAHEIM HILLS GOLF COURSE	RGA LUST
ANAHEIM FIRE STATION #09	RGA LUST
ANAHEIM PUBLIC UTILITIES SUMMIT PU	FINDS

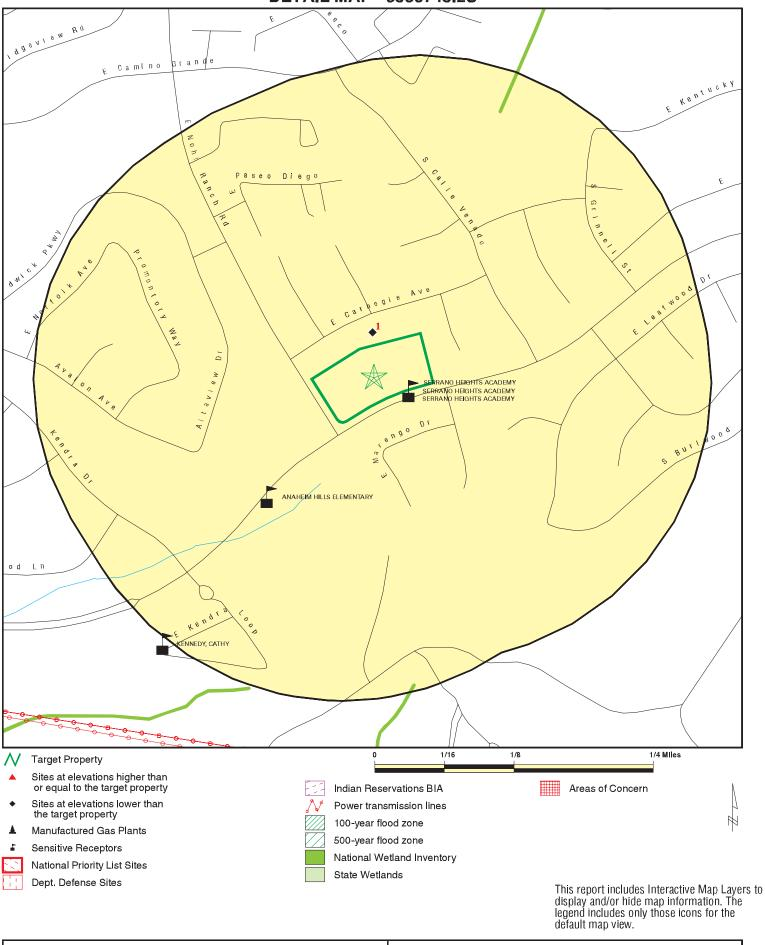
# **OVERVIEW MAP - 5355743.2S**



6501-6513 Serrano Avenue Anaheim CA 92807 ADDRESS:

LAT/LONG: 33.831677 / 117.760087 州QUIRY#: 5355743.2s DATE: July 09, 201 July 09, 2018 4:51 pm

# **DETAIL MAP - 5355743.2S**



SITE NAME: Serrano Anaheim

ADDRESS: 6501-6513 Serrano Avenue

Anaheim CA 92807 LAT/LONG: 33.831677 / 117.760087 CLIENT: Leighton and Ass CONTACT: Brynn Mcculloch Leighton and Associates, Inc.

I-68NQUIRY #: 5355743.2s DATE: July 09, 201

July 09, 2018 4:52 pm

Database	Search Distance (Miles)	Target Property	< 1/8	1/8 - 1/4	1/4 - 1/2	1/2 - 1	>1	Total Plotted	
STANDARD ENVIRONMENT	TAL RECORDS								
Federal NPL site list									
NPL Proposed NPL NPL LIENS	1.000 1.000 0.001		0 0 0	0 0 NR	0 0 NR	0 0 NR	NR NR NR	0 0 0	
Federal Delisted NPL sit	e list								
Delisted NPL	1.000		0	0	0	0	NR	0	
Federal CERCLIS list									
FEDERAL FACILITY SEMS	0.500 0.500		0 0	0 0	0 0	NR NR	NR NR	0 0	
Federal CERCLIS NFRA	P site list								
SEMS-ARCHIVE	0.500		0	0	0	NR	NR	0	
Federal RCRA CORRACTS facilities list									
CORRACTS	1.000		0	0	0	0	NR	0	
Federal RCRA non-COR	RACTS TSD f	acilities list							
RCRA-TSDF	0.500		0	0	0	NR	NR	0	
Federal RCRA generator	rs list								
RCRA-LQG RCRA-SQG RCRA-CESQG	0.250 0.250 0.250		0 0 0	0 0 0	NR NR NR	NR NR NR	NR NR NR	0 0 0	
Federal institutional con engineering controls reg									
LUCIS	0.500		0	0	0	NR	NR	0	
US ENG CONTROLS US INST CONTROL	0.500 0.500		0 0	0 0	0 0	NR NR	NR NR	0 0	
Federal ERNS list									
ERNS	0.001		0	NR	NR	NR	NR	0	
State- and tribal - equiva	alent NPL								
RESPONSE	1.000		0	0	0	0	NR	0	
State- and tribal - equiva	alent CERCLIS	3							
ENVIROSTOR	1.000		0	0	0	0	NR	0	
State and tribal landfill a solid waste disposal site									
SWF/LF	0.500		0	0	0	NR	NR	0	
State and tribal leaking	storage tank l	ists							
LUST	0.500		0	0	0	NR	NR	0	

Database	Search Distance (Miles)	Target Property	< 1/8	1/8 - 1/4	1/4 - 1/2	1/2 - 1	> 1	Total Plotted
INDIAN LUST CPS-SLIC	0.500 0.500		0	0	0	NR NR	NR NR	0
State and tribal registere	d storage tar	nk lists						
FEMA UST UST AST INDIAN UST	0.250 0.250 0.250 0.250		0 0 0 0	0 0 0 0	NR NR NR NR	NR NR NR NR	NR NR NR NR	0 0 0 0
State and tribal voluntary	cleanup site	es						
VCP INDIAN VCP	0.500 0.500		0 0	0 0	0 0	NR NR	NR NR	0 0
State and tribal Brownfie	lds sites							
BROWNFIELDS	0.500		0	0	0	NR	NR	0
ADDITIONAL ENVIRONMEN	TAL RECORDS	<u>s</u>						
Local Brownfield lists								
US BROWNFIELDS	0.500		0	0	0	NR	NR	0
Local Lists of Landfill / S Waste Disposal Sites	olid							
WMUDS/SWAT SWRCY HAULERS INDIAN ODI DEBRIS REGION 9 ODI IHS OPEN DUMPS	0.500 0.500 0.001 0.500 0.500 0.500 0.500		0 0 0 0 0	0 0 NR 0 0 0	0 0 NR 0 0 0	NR NR NR NR NR NR	NR NR NR NR NR NR	0 0 0 0 0 0
Local Lists of Hazardous Contaminated Sites	waste/							
US HIST CDL HIST Cal-Sites SCH CDL Toxic Pits US CDL CERS HAZ WASTE	0.001 1.000 0.250 0.001 1.000 0.001 0.250		0 0 0 0 0	NR 0 0 NR 0 NR 0	NR 0 NR NR 0 NR NR	NR 0 NR NR 0 NR	NR NR NR NR NR NR	0 0 0 0 0 0
Local Lists of Registered	Storage Tar	ıks						
SWEEPS UST HIST UST CA FID UST CERS TANKS	0.250 0.250 0.250 0.250		0 0 0 0	0 0 0 0	NR NR NR NR	NR NR NR NR	NR NR NR NR	0 0 0 0
Local Land Records								
LIENS LIENS 2	0.001 0.001		0 0	NR NR	NR NR	NR NR	NR NR	0 0

Database	Search Distance (Miles)	Target Property	< 1/8	1/8 - 1/4	1/4 - 1/2	1/2 - 1	> 1	Total Plotted
DEED	0.500		0	0	0	NR	NR	0
Records of Emergency Re	elease Repo	rts						
HMIRS CHMIRS LDS MCS Orange Co. Industrial Site SPILLS 90	0.001 0.001 0.001 0.001 0.001		0 0 0 0 0	NR NR NR NR NR NR	NR NR NR NR NR NR	NR NR NR NR NR	NR NR NR NR NR	0 0 0 0 0
Other Ascertainable Reco	ords							
RCRA NonGen / NLR FUDS DOD SCRD DRYCLEANERS US FIN ASSUR EPA WATCH LIST 2020 COR ACTION TSCA TRIS SSTS ROD RMP RAATS PRP PADS ICIS FTTS MLTS COAL ASH DOE COAL ASH EPA PCB TRANSFORMER RADINFO HIST FTTS DOT OPS CONSENT INDIAN RESERV	0.250 1.000 1.000 0.500 0.001 0.001 0.001 0.001 1.000 0.001			0 0 0 0 RR 0 RR 0 RR NR	N O O O R R R R R O R R R R R R R R R R	N O O N N N N N N N N N N N N N N N N N	N N N N N N N N N N N N N N N N N N N	
FUSRAP UMTRA LEAD SMELTERS US AIRS US MINES	1.000 0.500 0.001 0.001 0.250		0 0 0 0	0 0 NR NR 0	0 0 NR NR NR	0 NR NR NR NR	NR NR NR NR	0 0 0 0
ABANDONED MINES FINDS UXO ECHO DOCKET HWC FUELS PROGRAM CA BOND EXP. PLAN Cortese	0.001 0.001 1.000 0.001 0.001 0.250 1.000 0.500		0 0 0 0 0	NR NR 0 NR NR 0 0	NR NR 0 NR NR NR 0	NR NR 0 NR NR NR	NR NR NR NR NR NR	0 0 0 0 0 0
CUPA Listings	0.250		0	0	NR	NR	NR	0

Database	Search Distance (Miles)	Target Property	< 1/8	1/8 - 1/4	1/4 - 1/2	1/2 - 1	> 1	Total Plotted
DRYCLEANERS	0.250		0	0	NR	NR	NR	0
EMI	0.001		0	NR	NR	NR	NR	0
ENF	0.001		0	NR	NR	NR	NR	0
Financial Assurance	0.001		0	NR	NR	NR	NR	0
HAZNET	0.001		0	NR	NR	NR	NR	0
ICE	0.001		0	NR	NR	NR	NR	0
HIST CORTESE	0.500		0	0	0	NR	NR	0
HWP	1.000		0	0	0	0	NR	0
HWT	0.250		0	0	NR	NR	NR	0
MINES	0.001		0	NR	NR	NR	NR	0
MWMP	0.250		0	0	NR	NR	NR	0
NPDES	0.001		0	NR	NR	NR	NR	0
PEST LIC	0.001		0	NR	NR	NR	NR	0
PROC	0.500		0	0	0	NR	NR	0
Notify 65	1.000		0	0	0	0	NR	0
UIC	0.001		0	NR	NR	NR	NR	0
WASTEWATER PITS	0.500		0	0	0	NR	NR	0
WDS	0.001		0	NR	NR	NR	NR	0
WIP	0.250		0	0	NR	NR	NR	0
PROJECT	0.001		0 0	NR	NR	NR	NR	0
MILITARY PRIV SITES	0.001		0	NR	NR	NR	NR	0
NON-CASE INFO OTHER OIL GAS	0.001 0.001		0	NR NR	NR NR	NR NR	NR NR	0 0
CERS	0.001		0	NR	NR	NR	NR	0
UIC GEO	0.001		0	NR	NR	NR	NR	0
WELL STIM PROJ	0.001		0	NR	NR	NR	NR	0
CIWQS	0.001		0	NR	NR	NR	NR	0
PROD WATER PONDS	0.001		0	NR	NR	NR	NR	0
SAMPLING POINT	0.001		0	NR	NR	NR	NR	0
EDR HIGH RISK HISTORICA			Ü					ŭ
EDR Exclusive Records								
EDR MGP	1.000		0	0	0	0	NR	0
EDR Hist Auto	0.125		1	NR	NR	NR	NR	1
EDR Hist Cleaner	0.125		0	NR	NR	NR	NR	0
EDR RECOVERED GOVERN	IMENT ARCHI	/ES						
		<u></u>						
Exclusive Recovered Go	vt. Archives							
RGA LF	0.001		0	NR	NR	NR	NR	0
RGA LUST	0.001		0	NR	NR	NR	NR	0
- Totals		0	1	0	0	0	0	1

#### NOTES:

TP = Target Property

NR = Not Requested at this Search Distance

Sites may be listed in more than one database

Map ID MAP FINDINGS

Direction Distance

Distance Elevation Site EDR ID Number

EDR ID Number

EPA ID Number

I SAS PROPERTIES INC EDR Hist Auto 1020618036
North 6540 E CARNEGIE AVE N/A

North 6540 E CARNEGIE AVE < 1/8 ANAHEIM, CA 92807

0.012 mi. 61 ft.

Relative: EDR Hist Auto

Lower

Actual: Year: Name: Type:

785 ft. 2011 SAS PROPERTIES INC Gasoline Service Stations

2012 SAS PROPERTIES INC
 2013 SAS PROPERTIES INC
 Gasoline Service Stations
 Gasoline Service Stations

City	EDR ID	Site Name	Site Address	Zip	Database(s)
ANAHEIM	S121620093	ANAHEIM HILLS RD NOHL RNCH RD	ANAHEIM HILLS RD NOHL RANCH RD		CIWQS
ANAHEIM	S121672904	SERRANO AVE SUNSET RIDGE RD	SERRANO AVE SUNSET RIDGE RD	92808	CIWQS
ANAHEIM	1023248784	ANAHEIM PUBLIC UTILITIES SUMMIT PU	8377 E SERRANO AVE	92808	FINDS
ORANGE	S121676183	ST ALBANS RIDGE SERRANO RIDGE	ST ALBANS RIDGE SERRANO RIDGE		CIWQS
ORANGE	S121623024	BELLA VISTA SERRANO HEIGHTS	BELLA VISTA SERRANO HEIGHTS		CIWQS
ORANGE	S121623035	BELLAGIO SERRANO HEIGHTS	BELLAGIO SERRANO HEIGHTS		CIWQS
ORANGE	S114571603	ANAHEIM HILLS GOLF COURSE	6501 NOHL RANCH RD		RGA LUST
ORANGE	S114571561	ANAHEIM FIRE STATION #09	6300 NOHL RANCH RD		RGA LUST

To maintain currency of the following federal and state databases, EDR contacts the appropriate governmental agency on a monthly or quarterly basis, as required.

**Number of Days to Update:** Provides confirmation that EDR is reporting records that have been updated within 90 days from the date the government agency made the information available to the public.

### STANDARD ENVIRONMENTAL RECORDS

#### Federal NPL site list

NPL: National Priority List

National Priorities List (Superfund). The NPL is a subset of CERCLIS and identifies over 1,200 sites for priority cleanup under the Superfund Program. NPL sites may encompass relatively large areas. As such, EDR provides polygon coverage for over 1,000 NPL site boundaries produced by EPA's Environmental Photographic Interpretation Center (EPIC) and regional EPA offices.

Date of Government Version: 05/13/2018 Source: EPA
Date Data Arrived at EDR: 05/30/2018 Telephone: N/A

Number of Days to Update: 23 Next Scheduled EDR Contact: 10/15/2018
Data Release Frequency: Quarterly

**NPL Site Boundaries** 

Sources

EPA's Environmental Photographic Interpretation Center (EPIC)

Telephone: 202-564-7333

EPA Region 1 EPA Region 6

Telephone 617-918-1143 Telephone: 214-655-6659

EPA Region 3 EPA Region 7

Telephone 215-814-5418 Telephone: 913-551-7247

EPA Region 4 EPA Region 8

Telephone 404-562-8033 Telephone: 303-312-6774

EPA Region 5 EPA Region 9

Telephone 312-886-6686 Telephone: 415-947-4246

EPA Region 10

Telephone 206-553-8665

Proposed NPL: Proposed National Priority List Sites

A site that has been proposed for listing on the National Priorities List through the issuance of a proposed rule in the Federal Register. EPA then accepts public comments on the site, responds to the comments, and places on the NPL those sites that continue to meet the requirements for listing.

Date of Government Version: 05/13/2018 Source: EPA
Date Data Arrived at EDR: 05/30/2018 Telephone: N/A

Number of Days to Update: 23 Next Scheduled EDR Contact: 10/15/2018
Data Release Frequency: Quarterly

NPL LIENS: Federal Superfund Liens

Federal Superfund Liens. Under the authority granted the USEPA by CERCLA of 1980, the USEPA has the authority to file liens against real property in order to recover remedial action expenditures or when the property owner received notification of potential liability. USEPA compiles a listing of filed notices of Superfund Liens.

Date of Government Version: 10/15/1991 Date Data Arrived at EDR: 02/02/1994 Date Made Active in Reports: 03/30/1994

Number of Days to Update: 56

Source: EPA

Telephone: 202-564-4267 Last EDR Contact: 08/15/2011

Next Scheduled EDR Contact: 11/28/2011 Data Release Frequency: No Update Planned

I-73 TC5355743.2s Page GR-1

#### Federal Delisted NPL site list

Delisted NPL: National Priority List Deletions

The National Oil and Hazardous Substances Pollution Contingency Plan (NCP) establishes the criteria that the EPA uses to delete sites from the NPL. In accordance with 40 CFR 300.425.(e), sites may be deleted from the NPL where no further response is appropriate.

Date of Government Version: 05/13/2018 Date Data Arrived at EDR: 05/30/2018 Date Made Active in Reports: 06/22/2018

Number of Days to Update: 23

Source: EPA Telephone: N/A

Last EDR Contact: 07/06/2018

Next Scheduled EDR Contact: 10/15/2018
Data Release Frequency: Quarterly

#### Federal CERCLIS list

FEDERAL FACILITY: Federal Facility Site Information listing

A listing of National Priority List (NPL) and Base Realignment and Closure (BRAC) sites found in the Comprehensive Environmental Response, Compensation and Liability Information System (CERCLIS) Database where EPA Federal Facilities Restoration and Reuse Office is involved in cleanup activities.

Date of Government Version: 11/07/2016 Date Data Arrived at EDR: 01/05/2017 Date Made Active in Reports: 04/07/2017

Number of Days to Update: 92

Source: Environmental Protection Agency

Telephone: 703-603-8704 Last EDR Contact: 07/06/2018

Next Scheduled EDR Contact: 10/15/2018 Data Release Frequency: Varies

### SEMS: Superfund Enterprise Management System

SEMS (Superfund Enterprise Management System) tracks hazardous waste sites, potentially hazardous waste sites, and remedial activities performed in support of EPA's Superfund Program across the United States. The list was formerly know as CERCLIS, renamed to SEMS by the EPA in 2015. The list contains data on potentially hazardous waste sites that have been reported to the USEPA by states, municipalities, private companies and private persons, pursuant to Section 103 of the Comprehensive Environmental Response, Compensation, and Liability Act (CERCLA). This dataset also contains sites which are either proposed to or on the National Priorities List (NPL) and the sites which are in the screening and assessment phase for possible inclusion on the NPL.

Date of Government Version: 05/18/2018 Date Data Arrived at EDR: 05/30/2018 Date Made Active in Reports: 06/22/2018

Number of Days to Update: 23

Source: EPA

Telephone: 800-424-9346 Last EDR Contact: 07/06/2018

Next Scheduled EDR Contact: 10/15/2018 Data Release Frequency: Quarterly

### Federal CERCLIS NFRAP site list

SEMS-ARCHIVE: Superfund Enterprise Management System Archive

SEMS-ARCHIVE (Superfund Enterprise Management System Archive) tracks sites that have no further interest under the Federal Superfund Program based on available information. The list was formerly known as the CERCLIS-NFRAP, renamed to SEMS ARCHIVE by the EPA in 2015. EPA may perform a minimal level of assessment work at a site while it is archived if site conditions change and/or new information becomes available. Archived sites have been removed and archived from the inventory of SEMS sites. Archived status indicates that, to the best of EPA's knowledge, assessment at a site has been completed and that EPA has determined no further steps will be taken to list the site on the National Priorities List (NPL), unless information indicates this decision was not appropriate or other considerations require a recommendation for listing at a later time. The decision does not necessarily mean that there is no hazard associated with a given site; it only means that based upon available information, the location is not judged to be potential NPL site.

Date of Government Version: 05/18/2018 Date Data Arrived at EDR: 05/30/2018 Date Made Active in Reports: 06/22/2018

Number of Days to Update: 23

Source: EPA

Telephone: 800-424-9346 Last EDR Contact: 07/06/2018

Next Scheduled EDR Contact: 07/30/2018 Data Release Frequency: Quarterly

### Federal RCRA CORRACTS facilities list

CORRACTS: Corrective Action Report

CORRACTS identifies hazardous waste handlers with RCRA corrective action activity.

Date of Government Version: 03/01/2018 Date Data Arrived at EDR: 03/28/2018 Date Made Active in Reports: 06/22/2018

Number of Days to Update: 86

Source: EPA

Telephone: 800-424-9346 Last EDR Contact: 06/28/2018

Next Scheduled EDR Contact: 10/08/2018 Data Release Frequency: Quarterly

#### Federal RCRA non-CORRACTS TSD facilities list

RCRA-TSDF: RCRA - Treatment, Storage and Disposal

RCRAInfo is EPA's comprehensive information system, providing access to data supporting the Resource Conservation and Recovery Act (RCRA) of 1976 and the Hazardous and Solid Waste Amendments (HSWA) of 1984. The database includes selective information on sites which generate, transport, store, treat and/or dispose of hazardous waste as defined by the Resource Conservation and Recovery Act (RCRA). Transporters are individuals or entities that move hazardous waste from the generator offsite to a facility that can recycle, treat, store, or dispose of the waste. TSDFs treat, store, or dispose of the waste.

Date of Government Version: 03/01/2018 Date Data Arrived at EDR: 03/28/2018 Date Made Active in Reports: 06/22/2018

Number of Days to Update: 86

Source: Environmental Protection Agency

Telephone: (415) 495-8895 Last EDR Contact: 06/28/2018

Next Scheduled EDR Contact: 10/08/2018

Data Release Frequency: Quarterly

### Federal RCRA generators list

RCRA-LQG: RCRA - Large Quantity Generators

RCRAInfo is EPA's comprehensive information system, providing access to data supporting the Resource Conservation and Recovery Act (RCRA) of 1976 and the Hazardous and Solid Waste Amendments (HSWA) of 1984. The database includes selective information on sites which generate, transport, store, treat and/or dispose of hazardous waste as defined by the Resource Conservation and Recovery Act (RCRA). Large quantity generators (LQGs) generate over 1,000 kilograms (kg) of hazardous waste, or over 1 kg of acutely hazardous waste per month.

Date of Government Version: 03/01/2018
Date Data Arrived at EDR: 03/28/2018
Date Made Active in Reports: 06/22/2018

Number of Days to Update: 86

Source: Environmental Protection Agency

Telephone: (415) 495-8895 Last EDR Contact: 06/28/2018

Next Scheduled EDR Contact: 10/08/2018 Data Release Frequency: Quarterly

I-75 TC5355743.2s Page GR-3

### RCRA-SQG: RCRA - Small Quantity Generators

RCRAInfo is EPA's comprehensive information system, providing access to data supporting the Resource Conservation and Recovery Act (RCRA) of 1976 and the Hazardous and Solid Waste Amendments (HSWA) of 1984. The database includes selective information on sites which generate, transport, store, treat and/or dispose of hazardous waste as defined by the Resource Conservation and Recovery Act (RCRA). Small quantity generators (SQGs) generate between 100 kg and 1,000 kg of hazardous waste per month.

Date of Government Version: 03/01/2018 Date Data Arrived at EDR: 03/28/2018 Date Made Active in Reports: 06/22/2018

Number of Days to Update: 86

Source: Environmental Protection Agency

Telephone: (415) 495-8895 Last EDR Contact: 06/28/2018

Next Scheduled EDR Contact: 10/08/2018
Data Release Frequency: Quarterly

### RCRA-CESQG: RCRA - Conditionally Exempt Small Quantity Generators

RCRAInfo is EPA's comprehensive information system, providing access to data supporting the Resource Conservation and Recovery Act (RCRA) of 1976 and the Hazardous and Solid Waste Amendments (HSWA) of 1984. The database includes selective information on sites which generate, transport, store, treat and/or dispose of hazardous waste as defined by the Resource Conservation and Recovery Act (RCRA). Conditionally exempt small quantity generators (CESQGs) generate less than 100 kg of hazardous waste, or less than 1 kg of acutely hazardous waste per month.

Date of Government Version: 03/01/2018 Date Data Arrived at EDR: 03/28/2018 Date Made Active in Reports: 06/22/2018

Number of Days to Update: 86

Source: Environmental Protection Agency

Telephone: (415) 495-8895 Last EDR Contact: 06/28/2018

Next Scheduled EDR Contact: 10/08/2018 Data Release Frequency: Quarterly

### Federal institutional controls / engineering controls registries

#### LUCIS: Land Use Control Information System

LUCIS contains records of land use control information pertaining to the former Navy Base Realignment and Closure properties.

Date of Government Version: 02/16/2018 Date Data Arrived at EDR: 02/22/2018 Date Made Active in Reports: 05/11/2018

Number of Days to Update: 78

Source: Department of the Navy Telephone: 843-820-7326 Last EDR Contact: 05/09/2018

Next Scheduled EDR Contact: 08/27/2018 Data Release Frequency: Varies

#### US ENG CONTROLS: Engineering Controls Sites List

A listing of sites with engineering controls in place. Engineering controls include various forms of caps, building foundations, liners, and treatment methods to create pathway elimination for regulated substances to enter environmental media or effect human health.

Date of Government Version: 02/13/2018 Date Data Arrived at EDR: 02/27/2018 Date Made Active in Reports: 05/11/2018

Number of Days to Update: 73

Source: Environmental Protection Agency

Telephone: 703-603-0695 Last EDR Contact: 05/29/2018

Next Scheduled EDR Contact: 09/10/2018 Data Release Frequency: Varies

### US INST CONTROL: Sites with Institutional Controls

A listing of sites with institutional controls in place. Institutional controls include administrative measures, such as groundwater use restrictions, construction restrictions, property use restrictions, and post remediation care requirements intended to prevent exposure to contaminants remaining on site. Deed restrictions are generally required as part of the institutional controls.

Date of Government Version: 02/13/2018 Date Data Arrived at EDR: 02/27/2018 Date Made Active in Reports: 05/11/2018

Number of Days to Update: 73

Source: Environmental Protection Agency

Telephone: 703-603-0695 Last EDR Contact: 05/29/2018

Next Scheduled EDR Contact: 09/10/2018

Data Release Frequency: Varies

I-76 TC5355743.2s Page GR-4

### Federal ERNS list

ERNS: Emergency Response Notification System

Emergency Response Notification System. ERNS records and stores information on reported releases of oil and hazardous substances.

Date of Government Version: 03/19/2018 Date Data Arrived at EDR: 03/27/2018

Date Made Active in Reports: 06/08/2018

Number of Days to Update: 73

Source: National Response Center, United States Coast Guard

Telephone: 202-267-2180 Last EDR Contact: 06/27/2018

Next Scheduled EDR Contact: 10/08/2018 Data Release Frequency: Quarterly

### State- and tribal - equivalent NPL

RESPONSE: State Response Sites

Identifies confirmed release sites where DTSC is involved in remediation, either in a lead or oversight capacity.

These confirmed release sites are generally high-priority and high potential risk.

Date of Government Version: 04/30/2018 Date Data Arrived at EDR: 05/02/2018 Date Made Active in Reports: 06/22/2018

Number of Days to Update: 51

Source: Department of Toxic Substances Control

Telephone: 916-323-3400 Last EDR Contact: 05/02/2018

Next Scheduled EDR Contact: 08/13/2018 Data Release Frequency: Quarterly

### State- and tribal - equivalent CERCLIS

**ENVIROSTOR:** EnviroStor Database

The Department of Toxic Substances Control's (DTSC's) Site Mitigation and Brownfields Reuse Program's (SMBRP's) EnviroStor database identifes sites that have known contamination or sites for which there may be reasons to investigate further. The database includes the following site types: Federal Superfund sites (National Priorities List (NPL)); State Response, including Military Facilities and State Superfund; Voluntary Cleanup; and School sites. EnviroStor provides similar information to the information that was available in CalSites, and provides additional site information, including, but not limited to, identification of formerly-contaminated properties that have been released for reuse, properties where environmental deed restrictions have been recorded to prevent inappropriate land uses, and risk characterization information that is used to assess potential impacts to public health and the environment at contaminated sites.

Date of Government Version: 04/30/2018 Date Data Arrived at EDR: 05/02/2018 Date Made Active in Reports: 06/22/2018

Number of Days to Update: 51

Source: Department of Toxic Substances Control

Telephone: 916-323-3400 Last EDR Contact: 05/02/2018

Next Scheduled EDR Contact: 08/13/2018 Data Release Frequency: Quarterly

### State and tribal landfill and/or solid waste disposal site lists

SWF/LF (SWIS): Solid Waste Information System

Active, Closed and Inactive Landfills. SWF/LF records typically contain an inventory of solid waste disposal facilities or landfills. These may be active or i nactive facilities or open dumps that failed to meet RCRA Section 4004 criteria for solid waste landfills or disposal sites.

Date of Government Version: 05/14/2018 Date Data Arrived at EDR: 05/16/2018 Date Made Active in Reports: 06/22/2018

Number of Days to Update: 37

Source: Department of Resources Recycling and Recovery

Telephone: 916-341-6320 Last EDR Contact: 05/16/2018

Next Scheduled EDR Contact: 08/27/2018 Data Release Frequency: Quarterly

### State and tribal leaking storage tank lists

1-77 TC5355743.2s Page GR-5

LUST REG 1: Active Toxic Site Investigation

Del Norte, Humboldt, Lake, Mendocino, Modoc, Siskiyou, Sonoma, Trinity counties. For more current information, please refer to the State Water Resources Control Board's LUST database.

Date of Government Version: 02/01/2001 Date Data Arrived at EDR: 02/28/2001 Date Made Active in Reports: 03/29/2001

Number of Days to Update: 29

Source: California Regional Water Quality Control Board North Coast (1)

Telephone: 707-570-3769 Last EDR Contact: 08/01/2011

Next Scheduled EDR Contact: 11/14/2011 Data Release Frequency: No Update Planned

LUST REG 7: Leaking Underground Storage Tank Case Listing

Leaking Underground Storage Tank locations. Imperial, Riverside, San Diego, Santa Barbara counties.

Date of Government Version: 02/26/2004 Date Data Arrived at EDR: 02/26/2004 Date Made Active in Reports: 03/24/2004

Number of Days to Update: 27

Source: California Regional Water Quality Control Board Colorado River Basin Region (7)

Telephone: 760-776-8943 Last EDR Contact: 08/01/2011

Next Scheduled EDR Contact: 11/14/2011
Data Release Frequency: No Update Planned

LUST REG 8: Leaking Underground Storage Tanks

California Regional Water Quality Control Board Santa Ana Region (8). For more current information, please refer to the State Water Resources Control Board's LUST database.

Date of Government Version: 02/14/2005 Date Data Arrived at EDR: 02/15/2005 Date Made Active in Reports: 03/28/2005

Number of Days to Update: 41

Source: California Regional Water Quality Control Board Santa Ana Region (8)

Telephone: 909-782-4496 Last EDR Contact: 08/15/2011

Next Scheduled EDR Contact: 11/28/2011 Data Release Frequency: Varies

LUST: Leaking Underground Fuel Tank Report (GEOTRACKER)

Leaking Underground Storage Tank (LUST) Sites included in GeoTracker. GeoTracker is the Water Boards data management system for sites that impact, or have the potential to impact, water quality in California, with emphasis on groundwater.

Date of Government Version: 03/12/2018 Date Data Arrived at EDR: 03/14/2018 Date Made Active in Reports: 03/21/2018

Number of Days to Update: 7

Source: State Water Resources Control Board

Telephone: see region list Last EDR Contact: 06/13/2018

Next Scheduled EDR Contact: 09/24/2018 Data Release Frequency: Quarterly

LUST REG 6V: Leaking Underground Storage Tank Case Listing

Leaking Underground Storage Tank locations. Inyo, Kern, Los Angeles, Mono, San Bernardino counties.

Date of Government Version: 06/07/2005 Date Data Arrived at EDR: 06/07/2005 Date Made Active in Reports: 06/29/2005

Number of Days to Update: 22

Source: California Regional Water Quality Control Board Victorville Branch Office (6)

Telephone: 760-241-7365 Last EDR Contact: 09/12/2011

Next Scheduled EDR Contact: 12/26/2011 Data Release Frequency: No Update Planned

LUST REG 6L: Leaking Underground Storage Tank Case Listing

For more current information, please refer to the State Water Resources Control Board's LUST database.

Date of Government Version: 09/09/2003 Date Data Arrived at EDR: 09/10/2003 Date Made Active in Reports: 10/07/2003

Number of Days to Update: 27

Source: California Regional Water Quality Control Board Lahontan Region (6)

Telephone: 530-542-5572 Last EDR Contact: 09/12/2011

Next Scheduled EDR Contact: 12/26/2011 Data Release Frequency: No Update Planned

LUST REG 5: Leaking Underground Storage Tank Database

Leaking Underground Storage Tank locations. Alameda, Alpine, Amador, Butte, Colusa, Contra Costa, Calveras, El Dorado, Fresno, Glenn, Kern, Kings, Lake, Lassen, Madera, Mariposa, Merced, Modoc, Napa, Nevada, Placer, Plumas, Sacramento, San Joaquin, Shasta, Solano, Stanislaus, Sutter, Tehama, Tulare, Tuolumne, Yolo, Yuba counties.

I-78 TC5355743.2s Page GR-6

Date of Government Version: 07/01/2008 Date Data Arrived at EDR: 07/22/2008 Date Made Active in Reports: 07/31/2008

Number of Days to Update: 9

Source: California Regional Water Quality Control Board Central Valley Region (5)

Telephone: 916-464-4834 Last EDR Contact: 07/01/2011

Next Scheduled EDR Contact: 10/17/2011 Data Release Frequency: No Update Planned

LUST REG 2: Fuel Leak List

Leaking Underground Storage Tank locations. Alameda, Contra Costa, Marin, Napa, San Francisco, San Mateo, Santa

Clara, Solano, Sonoma counties.

Date of Government Version: 09/30/2004 Date Data Arrived at EDR: 10/20/2004 Date Made Active in Reports: 11/19/2004

Number of Days to Update: 30

Source: California Regional Water Quality Control Board San Francisco Bay Region (2)

Telephone: 510-622-2433 Last EDR Contact: 09/19/2011

Next Scheduled EDR Contact: 01/02/2012 Data Release Frequency: Quarterly

LUST REG 3: Leaking Underground Storage Tank Database

Leaking Underground Storage Tank locations. Monterey, San Benito, San Luis Obispo, Santa Barbara, Santa Cruz counties.

Date of Government Version: 05/19/2003 Date Data Arrived at EDR: 05/19/2003 Date Made Active in Reports: 06/02/2003

Number of Days to Update: 14

Source: California Regional Water Quality Control Board Central Coast Region (3)

Telephone: 805-542-4786 Last EDR Contact: 07/18/2011

Next Scheduled EDR Contact: 10/31/2011 Data Release Frequency: No Update Planned

LUST REG 4: Underground Storage Tank Leak List

Los Angeles, Ventura counties. For more current information, please refer to the State Water Resources Control Board's LUST database.

Date of Government Version: 09/07/2004 Date Data Arrived at EDR: 09/07/2004 Date Made Active in Reports: 10/12/2004

Number of Days to Update: 35

Source: California Regional Water Quality Control Board Los Angeles Region (4)

Telephone: 213-576-6710 Last EDR Contact: 09/06/2011

Next Scheduled EDR Contact: 12/19/2011
Data Release Frequency: No Update Planned

LUST REG 9: Leaking Underground Storage Tank Report

Orange, Riverside, San Diego counties. For more current information, please refer to the State Water Resources Control Board's LUST database.

Date of Government Version: 03/01/2001 Date Data Arrived at EDR: 04/23/2001

Date Made Active in Reports: 05/21/2001

Number of Days to Update: 28

Source: California Regional Water Quality Control Board San Diego Region (9)

Telephone: 858-637-5595 Last EDR Contact: 09/26/2011

Next Scheduled EDR Contact: 01/09/2012 Data Release Frequency: No Update Planned

INDIAN LUST R10: Leaking Underground Storage Tanks on Indian Land LUSTs on Indian land in Alaska, Idaho, Oregon and Washington.

Date of Government Version: 10/24/2017 Date Data Arrived at EDR: 01/23/2018 Date Made Active in Reports: 04/13/2018

Number of Days to Update: 80

Source: EPA Region 10 Telephone: 206-553-2857 Last EDR Contact: 05/18/2018

Next Scheduled EDR Contact: 08/06/2018 Data Release Frequency: Varies

INDIAN LUST R9: Leaking Underground Storage Tanks on Indian Land LUSTs on Indian land in Arizona, California, New Mexico and Nevada

Date of Government Version: 09/30/2017 Date Data Arrived at EDR: 01/23/2018 Date Made Active in Reports: 04/13/2018

Number of Days to Update: 80

Source: Environmental Protection Agency

Telephone: 415-972-3372 Last EDR Contact: 05/18/2018

Next Scheduled EDR Contact: 08/06/2018 Data Release Frequency: Varies

I-79 TC5355743.2s Page GR-7

INDIAN LUST R8: Leaking Underground Storage Tanks on Indian Land

LUSTs on Indian land in Colorado, Montana, North Dakota, South Dakota, Utah and Wyoming.

Date of Government Version: 10/12/2017 Date Data Arrived at EDR: 01/23/2018 Date Made Active in Reports: 04/13/2018

Number of Days to Update: 80

Source: EPA Region 8 Telephone: 303-312-6271 Last EDR Contact: 05/18/2018

Next Scheduled EDR Contact: 08/06/2018 Data Release Frequency: Varies

INDIAN LUST R7: Leaking Underground Storage Tanks on Indian Land

LUSTs on Indian land in Iowa, Kansas, and Nebraska

Date of Government Version: 10/12/2017 Date Data Arrived at EDR: 01/23/2018 Date Made Active in Reports: 04/13/2018

Number of Days to Update: 80

Source: EPA Region 7 Telephone: 913-551-7003 Last EDR Contact: 05/18/2018

Next Scheduled EDR Contact: 08/06/2018 Data Release Frequency: Varies

INDIAN LUST R6: Leaking Underground Storage Tanks on Indian Land

LUSTs on Indian land in New Mexico and Oklahoma.

Date of Government Version: 01/06/2018 Date Data Arrived at EDR: 01/23/2018 Date Made Active in Reports: 04/13/2018

Number of Days to Update: 80

Source: EPA Region 6 Telephone: 214-665-6597 Last EDR Contact: 05/18/2018

Next Scheduled EDR Contact: 08/06/2018 Data Release Frequency: Varies

INDIAN LUST R4: Leaking Underground Storage Tanks on Indian Land LUSTs on Indian land in Florida, Mississippi and North Carolina.

Date of Government Version: 10/14/2017 Date Data Arrived at EDR: 01/23/2018 Date Made Active in Reports: 04/13/2018

Number of Days to Update: 80

Source: EPA Region 4 Telephone: 404-562-8677 Last EDR Contact: 05/16/2018

Next Scheduled EDR Contact: 08/06/2018 Data Release Frequency: Varies

INDIAN LUST R1: Leaking Underground Storage Tanks on Indian Land
A listing of leaking underground storage tank locations on Indian Land.

Date of Government Version: 10/14/2017 Date Data Arrived at EDR: 01/23/2018 Date Made Active in Reports: 04/13/2018

Number of Days to Update: 80

Source: EPA Region 1 Telephone: 617-918-1313 Last EDR Contact: 05/18/2018

Next Scheduled EDR Contact: 08/06/2018 Data Release Frequency: Varies

INDIAN LUST R5: Leaking Underground Storage Tanks on Indian Land

Leaking underground storage tanks located on Indian Land in Michigan, Minnesota and Wisconsin.

Date of Government Version: 10/16/2017 Date Data Arrived at EDR: 01/23/2018 Date Made Active in Reports: 04/13/2018

Number of Days to Update: 80

Source: EPA, Region 5 Telephone: 312-886-7439 Last EDR Contact: 05/18/2018

Next Scheduled EDR Contact: 08/06/2018 Data Release Frequency: Varies

CPS-SLIC: Statewide SLIC Cases (GEOTRACKER)

Cleanup Program Sites (CPS; also known as Site Cleanups [SC] and formerly known as Spills, Leaks, Investigations, and Cleanups [SLIC] sites) included in GeoTracker. GeoTracker is the Water Boards data management system for sites that impact, or have the potential to impact, water quality in California, with emphasis on groundwater.

Date of Government Version: 03/12/2018 Date Data Arrived at EDR: 03/14/2018 Date Made Active in Reports: 03/21/2018

Number of Days to Update: 7

Source: State Water Resources Control Board

Telephone: 866-480-1028 Last EDR Contact: 12/12/2018

Next Scheduled EDR Contact: 09/24/2018

Data Release Frequency: Varies

I-80 TC5355743.2s Page GR-8

SLIC REG 1: Active Toxic Site Investigations

The SLIC (Spills, Leaks, Investigations and Cleanup) program is designed to protect and restore water quality

from spills, leaks, and similar discharges.

Date of Government Version: 04/03/2003 Date Data Arrived at EDR: 04/07/2003 Date Made Active in Reports: 04/25/2003

Number of Days to Update: 18

Source: California Regional Water Quality Control Board, North Coast Region (1)

Telephone: 707-576-2220 Last EDR Contact: 08/01/2011

Next Scheduled EDR Contact: 11/14/2011 Data Release Frequency: No Update Planned

SLIC REG 2: Spills, Leaks, Investigation & Cleanup Cost Recovery Listing

The SLIC (Spills, Leaks, Investigations and Cleanup) program is designed to protect and restore water quality

from spills, leaks, and similar discharges.

Date of Government Version: 09/30/2004 Date Data Arrived at EDR: 10/20/2004 Date Made Active in Reports: 11/19/2004

Number of Days to Update: 30

Source: Regional Water Quality Control Board San Francisco Bay Region (2)

Telephone: 510-286-0457 Last EDR Contact: 09/19/2011

Next Scheduled EDR Contact: 01/02/2012 Data Release Frequency: Quarterly

SLIC REG 3: Spills, Leaks, Investigation & Cleanup Cost Recovery Listing

The SLIC (Spills, Leaks, Investigations and Cleanup) program is designed to protect and restore water quality

from spills, leaks, and similar discharges.

Date of Government Version: 05/18/2006 Date Data Arrived at EDR: 05/18/2006 Date Made Active in Reports: 06/15/2006

Number of Days to Update: 28

Source: California Regional Water Quality Control Board Central Coast Region (3)

Telephone: 805-549-3147 Last EDR Contact: 07/18/2011

Next Scheduled EDR Contact: 10/31/2011 Data Release Frequency: Semi-Annually

SLIC REG 4: Spills, Leaks, Investigation & Cleanup Cost Recovery Listing

The SLIC (Spills, Leaks, Investigations and Cleanup) program is designed to protect and restore water quality

from spills, leaks, and similar discharges.

Date of Government Version: 11/17/2004 Date Data Arrived at EDR: 11/18/2004 Date Made Active in Reports: 01/04/2005

Number of Days to Update: 47

Source: Region Water Quality Control Board Los Angeles Region (4)

Telephone: 213-576-6600 Last EDR Contact: 07/01/2011

Next Scheduled EDR Contact: 10/17/2011 Data Release Frequency: Varies

SLIC REG 5: Spills, Leaks, Investigation & Cleanup Cost Recovery Listing

The SLIC (Spills, Leaks, Investigations and Cleanup) program is designed to protect and restore water quality

from spills, leaks, and similar discharges.

Date of Government Version: 04/01/2005 Date Data Arrived at EDR: 04/05/2005 Date Made Active in Reports: 04/21/2005

Number of Days to Update: 16

Source: Regional Water Quality Control Board Central Valley Region (5)

Telephone: 916-464-3291 Last EDR Contact: 09/12/2011

Next Scheduled EDR Contact: 12/26/2011 Data Release Frequency: Semi-Annually

SLIC REG 6V: Spills, Leaks, Investigation & Cleanup Cost Recovery Listing

The SLIC (Spills, Leaks, Investigations and Cleanup) program is designed to protect and restore water quality

from spills, leaks, and similar discharges.

Date of Government Version: 05/24/2005 Date Data Arrived at EDR: 05/25/2005 Date Made Active in Reports: 06/16/2005

Number of Days to Update: 22

Source: Regional Water Quality Control Board, Victorville Branch

Telephone: 619-241-6583 Last EDR Contact: 08/15/2011

Next Scheduled EDR Contact: 11/28/2011 Data Release Frequency: Semi-Annually

I-81 TC5355743.2s Page GR-9

SLIC REG 6L: SLIC Sites

The SLIC (Spills, Leaks, Investigations and Cleanup) program is designed to protect and restore water quality

from spills, leaks, and similar discharges.

Date of Government Version: 09/07/2004 Date Data Arrived at EDR: 09/07/2004 Date Made Active in Reports: 10/12/2004

Number of Days to Update: 35

Source: California Regional Water Quality Control Board, Lahontan Region

Telephone: 530-542-5574 Last EDR Contact: 08/15/2011

Next Scheduled EDR Contact: 11/28/2011 Data Release Frequency: No Update Planned

SLIC REG 7: SLIC List

The SLIC (Spills, Leaks, Investigations and Cleanup) program is designed to protect and restore water quality

from spills, leaks, and similar discharges.

Date of Government Version: 11/24/2004 Date Data Arrived at EDR: 11/29/2004 Date Made Active in Reports: 01/04/2005

Number of Days to Update: 36

Source: California Regional Quality Control Board, Colorado River Basin Region

Telephone: 760-346-7491 Last EDR Contact: 08/01/2011

Next Scheduled EDR Contact: 11/14/2011 Data Release Frequency: No Update Planned

SLIC REG 8: Spills, Leaks, Investigation & Cleanup Cost Recovery Listing

The SLIC (Spills, Leaks, Investigations and Cleanup) program is designed to protect and restore water quality

from spills, leaks, and similar discharges.

Date of Government Version: 04/03/2008 Date Data Arrived at EDR: 04/03/2008 Date Made Active in Reports: 04/14/2008

Number of Days to Update: 11

Source: California Region Water Quality Control Board Santa Ana Region (8)

Telephone: 951-782-3298 Last EDR Contact: 09/12/2011

Next Scheduled EDR Contact: 12/26/2011 Data Release Frequency: Semi-Annually

SLIC REG 9: Spills, Leaks, Investigation & Cleanup Cost Recovery Listing

The SLIC (Spills, Leaks, Investigations and Cleanup) program is designed to protect and restore water quality

from spills, leaks, and similar discharges.

Date of Government Version: 09/10/2007 Date Data Arrived at EDR: 09/11/2007 Date Made Active in Reports: 09/28/2007

Number of Days to Update: 17

Source: California Regional Water Quality Control Board San Diego Region (9)

Telephone: 858-467-2980 Last EDR Contact: 08/08/2011

Next Scheduled EDR Contact: 11/21/2011 Data Release Frequency: Annually

### State and tribal registered storage tank lists

FEMA UST: Underground Storage Tank Listing

A listing of all FEMA owned underground storage tanks.

Date of Government Version: 05/15/2017 Date Data Arrived at EDR: 05/30/2017 Date Made Active in Reports: 10/13/2017

Number of Days to Update: 136

Source: FEMA

Telephone: 202-646-5797 Last EDR Contact: 04/13/2018

Next Scheduled EDR Contact: 07/23/2018 Data Release Frequency: Varies

MILITARY UST SITES: Military UST Sites (GEOTRACKER)

Military ust sites

Date of Government Version: 03/12/2018 Date Data Arrived at EDR: 03/14/2018 Date Made Active in Reports: 05/04/2018

Number of Days to Update: 51

Source: State Water Resources Control Board

Telephone: 866-480-1028 Last EDR Contact: 12/12/2018

Next Scheduled EDR Contact: 09/24/2018

Data Release Frequency: Varies

I-82 TC5355743.2s Page GR-10

UST: Active UST Facilities

Active UST facilities gathered from the local regulatory agencies

Date of Government Version: 03/12/2018 Date Data Arrived at EDR: 03/14/2018 Date Made Active in Reports: 03/29/2018

Number of Days to Update: 15

Source: SWRCB Telephone: 916-341-5851 Last EDR Contact: 06/13/2018

Next Scheduled EDR Contact: 09/24/2018 Data Release Frequency: Semi-Annually

UST CLOSURE: Proposed Closure of Underground Storage Tank (UST) Cases

UST cases that are being considered for closure by either the State Water Resources Control Board or the Executive Director have been posted for a 60-day public comment period. UST Case Closures being proposed for consideration by the State Water Resources Control Board. These are primarily UST cases that meet closure criteria under the decisional framework in State Water Board Resolution No. 92-49 and other Board orders. UST Case Closures proposed for consideration by the Executive Director pursuant to State Water Board Resolution No. 2012-0061. These are cases that meet the criteria of the Low-Threat UST Case Closure Policy. UST Case Closure Review Denials and Approved Orders.

Date of Government Version: 03/08/2018 Date Data Arrived at EDR: 03/14/2018 Date Made Active in Reports: 05/04/2018

Number of Days to Update: 51

Source: State Water Resources Control Board

Telephone: 916-327-7844 Last EDR Contact: 06/13/2018

Next Scheduled EDR Contact: 09/24/2018 Data Release Frequency: Varies

AST: Aboveground Petroleum Storage Tank Facilities

A listing of aboveground storage tank petroleum storage tank locations.

Date of Government Version: 07/06/2016 Date Data Arrived at EDR: 07/12/2016 Date Made Active in Reports: 09/19/2016

Number of Days to Update: 69

Source: California Environmental Protection Agency

Telephone: 916-327-5092 Last EDR Contact: 06/21/2018

Next Scheduled EDR Contact: 10/01/2018 Data Release Frequency: Quarterly

INDIAN UST R10: Underground Storage Tanks on Indian Land

The Indian Underground Storage Tank (UST) database provides information about underground storage tanks on Indian land in EPA Region 10 (Alaska, Idaho, Oregon, Washington, and Tribal Nations).

Date of Government Version: 10/24/2017 Date Data Arrived at EDR: 01/23/2018 Date Made Active in Reports: 04/13/2018

Number of Days to Update: 80

Source: EPA Region 10 Telephone: 206-553-2857 Last EDR Contact: 05/18/2018

Next Scheduled EDR Contact: 08/06/2018 Data Release Frequency: Varies

INDIAN UST R9: Underground Storage Tanks on Indian Land

The Indian Underground Storage Tank (UST) database provides information about underground storage tanks on Indian land in EPA Region 9 (Arizona, California, Hawaii, Nevada, the Pacific Islands, and Tribal Nations).

Date of Government Version: 09/30/2017 Date Data Arrived at EDR: 01/23/2018 Date Made Active in Reports: 04/13/2018

Number of Days to Update: 80

Source: EPA Region 9 Telephone: 415-972-3368 Last EDR Contact: 05/18/2018

Next Scheduled EDR Contact: 08/06/2018 Data Release Frequency: Varies

INDIAN UST R8: Underground Storage Tanks on Indian Land

The Indian Underground Storage Tank (UST) database provides information about underground storage tanks on Indian land in EPA Region 8 (Colorado, Montana, North Dakota, South Dakota, Utah, Wyoming and 27 Tribal Nations).

Date of Government Version: 10/12/2017 Date Data Arrived at EDR: 01/23/2018 Date Made Active in Reports: 04/13/2018

Number of Days to Update: 80

Source: EPA Region 8 Telephone: 303-312-6137 Last EDR Contact: 05/18/2018

Next Scheduled EDR Contact: 08/06/2018 Data Release Frequency: Varies

I-83 TC5355743.2s Page GR-11

INDIAN UST R7: Underground Storage Tanks on Indian Land

The Indian Underground Storage Tank (UST) database provides information about underground storage tanks on Indian land in EPA Region 7 (Iowa, Kansas, Missouri, Nebraska, and 9 Tribal Nations).

Date of Government Version: 01/13/2018 Date Data Arrived at EDR: 01/23/2018 Date Made Active in Reports: 04/13/2018

Number of Days to Update: 80

Source: EPA Region 7 Telephone: 913-551-7003 Last EDR Contact: 05/18/2018

Next Scheduled EDR Contact: 08/06/2018 Data Release Frequency: Varies

INDIAN UST R6: Underground Storage Tanks on Indian Land

The Indian Underground Storage Tank (UST) database provides information about underground storage tanks on Indian land in EPA Region 6 (Louisiana, Arkansas, Oklahoma, New Mexico, Texas and 65 Tribes).

Date of Government Version: 04/24/2017 Date Data Arrived at EDR: 07/27/2017 Date Made Active in Reports: 12/08/2017

Number of Days to Update: 134

Source: EPA Region 6 Telephone: 214-665-7591 Last EDR Contact: 05/18/2018

Next Scheduled EDR Contact: 08/06/2018 Data Release Frequency: Varies

INDIAN UST R1: Underground Storage Tanks on Indian Land

The Indian Underground Storage Tank (UST) database provides information about underground storage tanks on Indian land in EPA Region 1 (Connecticut, Maine, Massachusetts, New Hampshire, Rhode Island, Vermont and ten Tribal Nations).

Date of Government Version: 10/14/2017 Date Data Arrived at EDR: 01/23/2018 Date Made Active in Reports: 04/13/2018

Number of Days to Update: 80

Source: EPA, Region 1 Telephone: 617-918-1313 Last EDR Contact: 05/18/2018

Next Scheduled EDR Contact: 08/06/2018 Data Release Frequency: Varies

INDIAN UST R4: Underground Storage Tanks on Indian Land

The Indian Underground Storage Tank (UST) database provides information about underground storage tanks on Indian land in EPA Region 4 (Alabama, Florida, Georgia, Kentucky, Mississippi, North Carolina, South Carolina, Tennessee and Tribal Nations)

Date of Government Version: 10/14/2017 Date Data Arrived at EDR: 01/23/2018 Date Made Active in Reports: 04/13/2018

Number of Days to Update: 80

Source: EPA Region 4 Telephone: 404-562-9424 Last EDR Contact: 05/16/2018

Next Scheduled EDR Contact: 08/06/2018 Data Release Frequency: Varies

INDIAN UST R5: Underground Storage Tanks on Indian Land

The Indian Underground Storage Tank (UST) database provides information about underground storage tanks on Indian land in EPA Region 5 (Michigan, Minnesota and Wisconsin and Tribal Nations).

Date of Government Version: 10/16/2017 Date Data Arrived at EDR: 01/23/2018 Date Made Active in Reports: 04/13/2018

Number of Days to Update: 80

Source: EPA Region 5 Telephone: 312-886-6136 Last EDR Contact: 05/18/2018

Next Scheduled EDR Contact: 08/06/2018 Data Release Frequency: Varies

State and tribal voluntary cleanup sites

INDIAN VCP R7: Voluntary Cleanup Priority Lisitng

A listing of voluntary cleanup priority sites located on Indian Land located in Region 7.

Date of Government Version: 03/20/2008 Date Data Arrived at EDR: 04/22/2008 Date Made Active in Reports: 05/19/2008

Number of Days to Update: 27

Source: EPA, Region 7 Telephone: 913-551-7365 Last EDR Contact: 04/20/2009

Next Scheduled EDR Contact: 07/20/2009 Data Release Frequency: Varies

I-84 TC5355743.2s Page GR-12

INDIAN VCP R1: Voluntary Cleanup Priority Listing

A listing of voluntary cleanup priority sites located on Indian Land located in Region 1.

Date of Government Version: 07/27/2015 Date Data Arrived at EDR: 09/29/2015 Date Made Active in Reports: 02/18/2016

Number of Days to Update: 142

Source: EPA, Region 1 Telephone: 617-918-1102 Last EDR Contact: 06/22/2018

Next Scheduled EDR Contact: 10/08/2018 Data Release Frequency: Varies

VCP: Voluntary Cleanup Program Properties

Contains low threat level properties with either confirmed or unconfirmed releases and the project proponents have request that DTSC oversee investigation and/or cleanup activities and have agreed to provide coverage for DTSC's costs.

Date of Government Version: 04/30/2018 Date Data Arrived at EDR: 05/02/2018 Date Made Active in Reports: 06/22/2018

Number of Days to Update: 51

Source: Department of Toxic Substances Control

Telephone: 916-323-3400 Last EDR Contact: 05/02/2018

Next Scheduled EDR Contact: 08/13/2018 Data Release Frequency: Quarterly

#### State and tribal Brownfields sites

BROWNFIELDS: Considered Brownfieds Sites Listing

A listing of sites the SWRCB considers to be Brownfields since these are sites have come to them through the MOA

Date of Government Version: 03/26/2018 Date Data Arrived at EDR: 03/27/2018 Date Made Active in Reports: 05/04/2018

Number of Days to Update: 38

Source: State Water Resources Control Board

Telephone: 916-323-7905 Last EDR Contact: 06/27/2018

Next Scheduled EDR Contact: 10/08/2018 Data Release Frequency: Quarterly

### ADDITIONAL ENVIRONMENTAL RECORDS

#### Local Brownfield lists

US BROWNFIELDS: A Listing of Brownfields Sites

Brownfields are real property, the expansion, redevelopment, or reuse of which may be complicated by the presence or potential presence of a hazardous substance, pollutant, or contaminant. Cleaning up and reinvesting in these properties takes development pressures off of undeveloped, open land, and both improves and protects the environment. Assessment, Cleanup and Redevelopment Exchange System (ACRES) stores information reported by EPA Brownfields grant recipients on brownfields properties assessed or cleaned up with grant funding as well as information on Targeted Brownfields Assessments performed by EPA Regions. A listing of ACRES Brownfield sites is obtained from Cleanups in My Community. Cleanups in My Community provides information on Brownfields properties for which information is reported back to EPA, as well as areas served by Brownfields grant programs.

Date of Government Version: 03/19/2018 Date Data Arrived at EDR: 03/21/2018 Date Made Active in Reports: 06/08/2018

Number of Days to Update: 79

Source: Environmental Protection Agency

Telephone: 202-566-2777 Last EDR Contact: 06/20/2018

Next Scheduled EDR Contact: 10/01/2018 Data Release Frequency: Semi-Annually

### Local Lists of Landfill / Solid Waste Disposal Sites

WMUDS/SWAT: Waste Management Unit Database

Waste Management Unit Database System. WMUDS is used by the State Water Resources Control Board staff and the Regional Water Quality Control Boards for program tracking and inventory of waste management units. WMUDS is composed of the following databases: Facility Information, Scheduled Inspections Information, Waste Management Unit Information, SWAT Program Information, SWAT Report Summary Information, SWAT Report Summary Data, Chapter 15 (formerly Subchapter 15) Information, Chapter 15 Monitoring Parameters, TPCA Program Information, RCRA Program Information, Closure Information, and Interested Parties Information.

I-85 TC5355743.2s Page GR-13

Date of Government Version: 04/01/2000 Date Data Arrived at EDR: 04/10/2000 Date Made Active in Reports: 05/10/2000

Number of Days to Update: 30

Source: State Water Resources Control Board

Telephone: 916-227-4448 Last EDR Contact: 05/03/2018

Next Scheduled EDR Contact: 08/13/2018
Data Release Frequency: No Update Planned

SWRCY: Recycler Database

A listing of recycling facilities in California.

Date of Government Version: 03/12/2018 Date Data Arrived at EDR: 03/14/2018 Date Made Active in Reports: 05/04/2018

Number of Days to Update: 51

Source: Department of Conservation

Telephone: 916-323-3836 Last EDR Contact: 06/13/2018

Next Scheduled EDR Contact: 09/24/2018 Data Release Frequency: Quarterly

HAULERS: Registered Waste Tire Haulers Listing A listing of registered waste tire haulers.

Date of Government Version: 02/08/2018 Date Data Arrived at EDR: 02/09/2018 Date Made Active in Reports: 03/20/2018

Number of Days to Update: 39

Source: Integrated Waste Management Board

Telephone: 916-341-6422 Last EDR Contact: 05/22/2018

Next Scheduled EDR Contact: 08/27/2018 Data Release Frequency: Varies

INDIAN ODI: Report on the Status of Open Dumps on Indian Lands

Location of open dumps on Indian land.

Date of Government Version: 12/31/1998 Date Data Arrived at EDR: 12/03/2007 Date Made Active in Reports: 01/24/2008

Number of Days to Update: 52

Source: Environmental Protection Agency

Telephone: 703-308-8245 Last EDR Contact: 01/30/2018

Next Scheduled EDR Contact: 05/14/2018 Data Release Frequency: Varies

DEBRIS REGION 9: Torres Martinez Reservation Illegal Dump Site Locations

A listing of illegal dump sites location on the Torres Martinez Indian Reservation located in eastern Riverside County and northern Imperial County, California.

County and northern imperial County, California

Date of Government Version: 01/12/2009 Date Data Arrived at EDR: 05/07/2009 Date Made Active in Reports: 09/21/2009

Number of Days to Update: 137

Source: EPA, Region 9 Telephone: 415-947-4219 Last EDR Contact: 04/18/2018

Next Scheduled EDR Contact: 08/06/2018

Data Release Frequency: No Update Planned

ODI: Open Dump Inventory

An open dump is defined as a disposal facility that does not comply with one or more of the Part 257 or Part 258

Subtitle D Criteria.

Date of Government Version: 06/30/1985 Date Data Arrived at EDR: 08/09/2004 Date Made Active in Reports: 09/17/2004

Number of Days to Update: 39

Source: Environmental Protection Agency

Telephone: 800-424-9346 Last EDR Contact: 06/09/2004 Next Scheduled EDR Contact: N/A

Data Release Frequency: No Update Planned

IHS OPEN DUMPS: Open Dumps on Indian Land

A listing of all open dumps located on Indian Land in the United States.

Date of Government Version: 04/01/2014 Date Data Arrived at EDR: 08/06/2014 Date Made Active in Reports: 01/29/2015

Number of Days to Update: 176

Source: Department of Health & Human Serivces, Indian Health Service

Telephone: 301-443-1452 Last EDR Contact: 05/04/2018

Next Scheduled EDR Contact: 08/13/2018

Data Release Frequency: Varies

I-86 TC5355743.2s Page GR-14

#### Local Lists of Hazardous waste / Contaminated Sites

US HIST CDL: National Clandestine Laboratory Register

A listing of clandestine drug lab locations that have been removed from the DEAs National Clandestine Laboratory Register.

Date of Government Version: 02/22/2018 Date Data Arrived at EDR: 03/01/2018 Date Made Active in Reports: 05/11/2018

Number of Days to Update: 71

Source: Drug Enforcement Administration

Telephone: 202-307-1000 Last EDR Contact: 05/30/2018

Next Scheduled EDR Contact: 09/10/2018
Data Release Frequency: No Update Planned

HIST CAL-SITES: Calsites Database

The Calsites database contains potential or confirmed hazardous substance release properties. In 1996, California EPA reevaluated and significantly reduced the number of sites in the Calsites database. No longer updated by the state agency. It has been replaced by ENVIROSTOR.

Date of Government Version: 08/08/2005 Date Data Arrived at EDR: 08/03/2006 Date Made Active in Reports: 08/24/2006

Number of Days to Update: 21

Source: Department of Toxic Substance Control

Telephone: 916-323-3400 Last EDR Contact: 02/23/2009

Next Scheduled EDR Contact: 05/25/2009 Data Release Frequency: No Update Planned

SCH: School Property Evaluation Program

This category contains proposed and existing school sites that are being evaluated by DTSC for possible hazardous materials contamination. In some cases, these properties may be listed in the CalSites category depending on the level of threat to public health and safety or the environment they pose.

Date of Government Version: 04/30/2018 Date Data Arrived at EDR: 05/02/2018 Date Made Active in Reports: 06/22/2018

Number of Days to Update: 51

Source: Department of Toxic Substances Control

Telephone: 916-323-3400 Last EDR Contact: 05/02/2018

Next Scheduled EDR Contact: 08/13/2018 Data Release Frequency: Quarterly

CDL: Clandestine Drug Labs

A listing of drug lab locations. Listing of a location in this database does not indicate that any illegal drug lab materials were or were not present there, and does not constitute a determination that the location either requires or does not require additional cleanup work.

Date of Government Version: 06/30/2017 Date Data Arrived at EDR: 08/18/2017 Date Made Active in Reports: 09/21/2017

Number of Days to Update: 34

Source: Department of Toxic Substances Control

Telephone: 916-255-6504 Last EDR Contact: 07/05/2018

Next Scheduled EDR Contact: 10/22/2018 Data Release Frequency: Varies

TOXIC PITS: Toxic Pits Cleanup Act Sites

Toxic PITS Cleanup Act Sites. TOXIC PITS identifies sites suspected of containing hazardous substances where cleanup has not yet been completed.

Date of Government Version: 07/01/1995 Date Data Arrived at EDR: 08/30/1995 Date Made Active in Reports: 09/26/1995

Number of Days to Update: 27

Source: State Water Resources Control Board

Telephone: 916-227-4364 Last EDR Contact: 01/26/2009

Next Scheduled EDR Contact: 04/27/2009 Data Release Frequency: No Update Planned

US CDL: Clandestine Drug Labs

A listing of clandestine drug lab locations. The U.S. Department of Justice ("the Department") provides this web site as a public service. It contains addresses of some locations where law enforcement agencies reported they found chemicals or other items that indicated the presence of either clandestine drug laboratories or dumpsites. In most cases, the source of the entries is not the Department, and the Department has not verified the entry and does not guarantee its accuracy. Members of the public must verify the accuracy of all entries by, for example, contacting local law enforcement and local health departments.

I-87 TC5355743.2s Page GR-15

Date of Government Version: 02/22/2018 Date Data Arrived at EDR: 03/01/2018 Date Made Active in Reports: 05/11/2018

Number of Days to Update: 71

Source: Drug Enforcement Administration

Telephone: 202-307-1000 Last EDR Contact: 05/30/2018

Next Scheduled EDR Contact: 09/10/2018 Data Release Frequency: Quarterly

CERS HAZ WASTE: CERS HAZ WASTE

List of sites in the California Environmental Protection Agency (CalEPA) Regulated Site Portal which fall under the Hazardous Chemical Management, Hazardous Waste Onsite Treatment, Household Hazardous Waste Collection, Hazardous Waste Generator, and RCRA LQ HW Generator programs.

Date of Government Version: 04/23/2018 Date Data Arrived at EDR: 04/24/2018 Date Made Active in Reports: 06/07/2018

Number of Days to Update: 44

Source: CalEPA Telephone: 916-323-2514 Last EDR Contact: 04/24/2018

Next Scheduled EDR Contact: 08/06/2018 Data Release Frequency: Quarterly

### Local Lists of Registered Storage Tanks

SWEEPS UST: SWEEPS UST Listing

Statewide Environmental Evaluation and Planning System. This underground storage tank listing was updated and maintained by a company contacted by the SWRCB in the early 1990's. The listing is no longer updated or maintained. The local agency is the contact for more information on a site on the SWEEPS list.

Date of Government Version: 06/01/1994 Date Data Arrived at EDR: 07/07/2005 Date Made Active in Reports: 08/11/2005

Number of Days to Update: 35

Source: State Water Resources Control Board

Telephone: N/A

Last EDR Contact: 06/03/2005 Next Scheduled EDR Contact: N/A

Data Release Frequency: No Update Planned

UST MENDOCINO: Mendocino County UST Database

A listing of underground storage tank locations in Mendocino County.

Date of Government Version: 02/28/2018 Date Data Arrived at EDR: 03/01/2018 Date Made Active in Reports: 03/28/2018

Number of Days to Update: 27

Source: Department of Public Health Telephone: 707-463-4466

Last EDR Contact: 05/22/2018 Next Scheduled EDR Contact: 09/10/2018

Data Release Frequency: Annually

HIST UST: Hazardous Substance Storage Container Database

The Hazardous Substance Storage Container Database is a historical listing of UST sites. Refer to local/county source for current data.

Date of Government Version: 10/15/1990 Date Data Arrived at EDR: 01/25/1991 Date Made Active in Reports: 02/12/1991

Number of Days to Update: 18

Source: State Water Resources Control Board

Telephone: 916-341-5851 Last EDR Contact: 07/26/2001 Next Scheduled EDR Contact: N/A

Data Release Frequency: No Update Planned

SAN FRANCISCO AST: Aboveground Storage Tank Site Listing

Aboveground storage tank sites

Date of Government Version: 04/19/2018 Date Data Arrived at EDR: 04/24/2018 Date Made Active in Reports: 05/04/2018

Number of Days to Update: 10

Source: San Francisco County Department of Public Health

Telephone: 415-252-3896 Last EDR Contact: 05/02/2018

Next Scheduled EDR Contact: 08/20/2018

Data Release Frequency: Varies

CA FID UST: Facility Inventory Database

The Facility Inventory Database (FID) contains a historical listing of active and inactive underground storage tank locations from the State Water Resource Control Board. Refer to local/county source for current data.

Date of Government Version: 10/31/1994 Date Data Arrived at EDR: 09/05/1995 Date Made Active in Reports: 09/29/1995

Number of Days to Update: 24

Source: California Environmental Protection Agency

Telephone: 916-341-5851 Last EDR Contact: 12/28/1998 Next Scheduled EDR Contact: N/A

Data Release Frequency: No Update Planned

CERS TANKS: California Environmental Reporting System (CERS) Tanks

List of sites in the California Environmental Protection Agency (CalEPA) Regulated Site Portal which fall under the Aboveground Petroleum Storage and Underground Storage Tank regulatory programs.

Date of Government Version: 04/23/2018 Date Data Arrived at EDR: 04/24/2018 Date Made Active in Reports: 06/07/2018

Number of Days to Update: 44

Source: California Environmental Protection Agency

Telephone: 916-323-2514 Last EDR Contact: 04/24/2018

Next Scheduled EDR Contact: 08/06/2018 Data Release Frequency: Quarterly

#### Local Land Records

LIENS: Environmental Liens Listing

A listing of property locations with environmental liens for California where DTSC is a lien holder.

Date of Government Version: 01/28/2018 Date Data Arrived at EDR: 03/01/2018 Date Made Active in Reports: 04/16/2018

Number of Days to Update: 46

Source: Department of Toxic Substances Control

Telephone: 916-323-3400 Last EDR Contact: 05/31/2018

Next Scheduled EDR Contact: 09/17/2018

Data Release Frequency: Varies

#### LIENS 2: CERCLA Lien Information

A Federal CERCLA ('Superfund') lien can exist by operation of law at any site or property at which EPA has spent Superfund monies. These monies are spent to investigate and address releases and threatened releases of contamination. CERCLIS provides information as to the identity of these sites and properties.

Date of Government Version: 05/13/2018 Date Data Arrived at EDR: 05/30/2018 Date Made Active in Reports: 06/29/2018

Number of Days to Update: 30

Source: Environmental Protection Agency

Telephone: 202-564-6023 Last EDR Contact: 07/06/2018

Next Scheduled EDR Contact: 08/06/2018 Data Release Frequency: Semi-Annually

#### **DEED: Deed Restriction Listing**

Site Mitigation and Brownfields Reuse Program Facility Sites with Deed Restrictions & Hazardous Waste Management Program Facility Sites with Deed / Land Use Restriction. The DTSC Site Mitigation and Brownfields Reuse Program (SMBRP) list includes sites cleaned up under the program's oversight and generally does not include current or former hazardous waste facilities that required a hazardous waste facility permit. The list represents deed restrictions that are active. Some sites have multiple deed restrictions. The DTSC Hazardous Waste Management Program (HWMP) has developed a list of current or former hazardous waste facilities that have a recorded land use restriction at the local county recorder's office. The land use restrictions on this list were required by the DTSC HWMP as a result of the presence of hazardous substances that remain on site after the facility (or part of the facility) has been closed or cleaned up. The types of land use restriction include deed notice, deed restriction, or a land use restriction that binds current and future owners.

Date of Government Version: 02/08/2018 Date Data Arrived at EDR: 02/08/2018 Date Made Active in Reports: 02/08/2018

Number of Days to Update: 0

Source: DTSC and SWRCB Telephone: 916-323-3400 Last EDR Contact: 06/06/2018

Next Scheduled EDR Contact: 09/17/2018 Data Release Frequency: Semi-Annually

### Records of Emergency Release Reports

I-89 TC5355743.2s Page GR-17

HMIRS: Hazardous Materials Information Reporting System

Hazardous Materials Incident Report System. HMIRS contains hazardous material spill incidents reported to DOT.

Date of Government Version: 03/26/2018 Date Data Arrived at EDR: 03/27/2018 Date Made Active in Reports: 06/08/2018

Number of Days to Update: 73

Source: U.S. Department of Transportation

Telephone: 202-366-4555 Last EDR Contact: 03/27/2018

Next Scheduled EDR Contact: 07/09/2018 Data Release Frequency: Quarterly

CHMIRS: California Hazardous Material Incident Report System

California Hazardous Material Incident Reporting System. CHMIRS contains information on reported hazardous material

incidents (accidental releases or spills).

Date of Government Version: 04/06/2018 Date Data Arrived at EDR: 04/24/2018 Date Made Active in Reports: 06/14/2018

Number of Days to Update: 51

Source: Office of Emergency Services

Telephone: 916-845-8400 Last EDR Contact: 04/24/2018

Next Scheduled EDR Contact: 08/06/2018 Data Release Frequency: Semi-Annually

LDS: Land Disposal Sites Listing (GEOTRACKER)

Land Disposal sites (Landfills) included in GeoTracker. GeoTracker is the Water Boards data management system for sites that impact, or have the potential to impact, water quality in California, with emphasis on groundwater.

Date of Government Version: 03/12/2018 Date Data Arrived at EDR: 03/14/2018 Date Made Active in Reports: 05/04/2018

Number of Days to Update: 51

Source: State Water Quality Control Board

Telephone: 866-480-1028 Last EDR Contact: 12/12/2018

Next Scheduled EDR Contact: 09/24/2018 Data Release Frequency: Quarterly

MCS: Military Cleanup Sites Listing (GEOTRACKER)

Military sites (consisting of: Military UST sites; Military Privatized sites; and Military Cleanup sites [formerly known as DoD non UST]) included in GeoTracker. GeoTracker is the Water Boards data management system for sites that impact, or have the potential to impact, water quality in California, with emphasis on groundwater.

Date of Government Version: 03/12/2018 Date Data Arrived at EDR: 03/14/2018 Date Made Active in Reports: 03/21/2018

Number of Days to Update: 7

Source: State Water Resources Control Board

Telephone: 866-480-1028 Last EDR Contact: 12/12/2018

Next Scheduled EDR Contact: 09/24/2018 Data Release Frequency: Quarterly

SPILLS 90: SPILLS90 data from FirstSearch

Spills 90 includes those spill and release records available exclusively from FirstSearch databases. Typically, they may include chemical, oil and/or hazardous substance spills recorded after 1990. Duplicate records that are already included in EDR incident and release records are not included in Spills 90.

Date of Government Version: 06/06/2012 Date Data Arrived at EDR: 01/03/2013 Date Made Active in Reports: 02/22/2013

Number of Days to Update: 50

Source: FirstSearch Telephone: N/A

Last EDR Contact: 01/03/2013 Next Scheduled EDR Contact: N/A

Data Release Frequency: No Update Planned

### Other Ascertainable Records

RCRA NonGen / NLR: RCRA - Non Generators / No Longer Regulated

RCRAInfo is EPA's comprehensive information system, providing access to data supporting the Resource Conservation and Recovery Act (RCRA) of 1976 and the Hazardous and Solid Waste Amendments (HSWA) of 1984. The database includes selective information on sites which generate, transport, store, treat and/or dispose of hazardous waste as defined by the Resource Conservation and Recovery Act (RCRA). Non-Generators do not presently generate hazardous waste.

Date of Government Version: 03/01/2018 Date Data Arrived at EDR: 03/28/2018 Date Made Active in Reports: 06/22/2018

Number of Days to Update: 86

Source: Environmental Protection Agency

Telephone: (415) 495-8895 Last EDR Contact: 06/28/2018

Next Scheduled EDR Contact: 10/08/2018 Data Release Frequency: Quarterly

FUDS: Formerly Used Defense Sites

The listing includes locations of Formerly Used Defense Sites properties where the US Army Corps of Engineers is actively working or will take necessary cleanup actions.

Date of Government Version: 01/31/2015 Date Data Arrived at EDR: 07/08/2015 Date Made Active in Reports: 10/13/2015

Number of Days to Update: 97

Source: U.S. Army Corps of Engineers

Telephone: 202-528-4285 Last EDR Contact: 05/25/2018

Next Scheduled EDR Contact: 09/03/2018

Data Release Frequency: Varies

DOD: Department of Defense Sites

This data set consists of federally owned or administered lands, administered by the Department of Defense, that have any area equal to or greater than 640 acres of the United States, Puerto Rico, and the U.S. Virgin Islands.

Date of Government Version: 12/31/2005 Date Data Arrived at EDR: 11/10/2006 Date Made Active in Reports: 01/11/2007

Number of Days to Update: 62

Source: USGS

Telephone: 888-275-8747 Last EDR Contact: 04/13/2018

Next Scheduled EDR Contact: 07/23/2018 Data Release Frequency: Semi-Annually

FEDLAND: Federal and Indian Lands

Federally and Indian administrated lands of the United States. Lands included are administrated by: Army Corps of Engineers, Bureau of Reclamation, National Wild and Scenic River, National Wildlife Refuge, Public Domain Land, Wilderness, Wilderness Study Area, Wildlife Management Area, Bureau of Indian Affairs, Bureau of Land Management, Department of Justice, Forest Service, Fish and Wildlife Service, National Park Service.

Date of Government Version: 12/31/2005 Date Data Arrived at EDR: 02/06/2006 Date Made Active in Reports: 01/11/2007

Number of Days to Update: 339

Source: U.S. Geological Survey Telephone: 888-275-8747 Last EDR Contact: 04/11/2018

Next Scheduled EDR Contact: 07/23/2018

Data Release Frequency: N/A

SCRD DRYCLEANERS: State Coalition for Remediation of Drycleaners Listing

The State Coalition for Remediation of Drycleaners was established in 1998, with support from the U.S. EPA Office of Superfund Remediation and Technology Innovation. It is comprised of representatives of states with established drycleaner remediation programs. Currently the member states are Alabama, Connecticut, Florida, Illinois, Kansas, Minnesota, Missouri, North Carolina, Oregon, South Carolina, Tennessee, Texas, and Wisconsin.

Date of Government Version: 01/01/2017 Date Data Arrived at EDR: 02/03/2017 Date Made Active in Reports: 04/07/2017

Number of Days to Update: 63

Source: Environmental Protection Agency

Telephone: 615-532-8599 Last EDR Contact: 05/15/2018

Next Scheduled EDR Contact: 08/27/2018 Data Release Frequency: Varies

US FIN ASSUR: Financial Assurance Information

All owners and operators of facilities that treat, store, or dispose of hazardous waste are required to provide proof that they will have sufficient funds to pay for the clean up, closure, and post-closure care of their facilities.

Date of Government Version: 03/01/2018 Date Data Arrived at EDR: 03/27/2018 Date Made Active in Reports: 06/22/2018

Number of Days to Update: 87

Source: Environmental Protection Agency

Telephone: 202-566-1917 Last EDR Contact: 06/27/2018

Next Scheduled EDR Contact: 10/08/2018 Data Release Frequency: Quarterly

#### EPA WATCH LIST: EPA WATCH LIST

EPA maintains a "Watch List" to facilitate dialogue between EPA, state and local environmental agencies on enforcement matters relating to facilities with alleged violations identified as either significant or high priority. Being on the Watch List does not mean that the facility has actually violated the law only that an investigation by EPA or a state or local environmental agency has led those organizations to allege that an unproven violation has in fact occurred. Being on the Watch List does not represent a higher level of concern regarding the alleged violations that were detected, but instead indicates cases requiring additional dialogue between EPA, state and local agencies - primarily because of the length of time the alleged violation has gone unaddressed or unresolved.

Date of Government Version: 08/30/2013 Date Data Arrived at EDR: 03/21/2014 Date Made Active in Reports: 06/17/2014

Number of Days to Update: 88

Source: Environmental Protection Agency

Telephone: 617-520-3000 Last EDR Contact: 05/07/2018

Next Scheduled EDR Contact: 08/20/2018 Data Release Frequency: Quarterly

### 2020 COR ACTION: 2020 Corrective Action Program List

The EPA has set ambitious goals for the RCRA Corrective Action program by creating the 2020 Corrective Action Universe. This RCRA cleanup baseline includes facilities expected to need corrective action. The 2020 universe contains a wide variety of sites. Some properties are heavily contaminated while others were contaminated but have since been cleaned up. Still others have not been fully investigated yet, and may require little or no remediation. Inclusion in the 2020 Universe does not necessarily imply failure on the part of a facility to meet its RCRA obligations.

Date of Government Version: 04/22/2013 Date Data Arrived at EDR: 03/03/2015 Date Made Active in Reports: 03/09/2015

Number of Days to Update: 6

Source: Environmental Protection Agency

Telephone: 703-308-4044 Last EDR Contact: 05/08/2018

Next Scheduled EDR Contact: 08/20/2018 Data Release Frequency: Varies

#### TSCA: Toxic Substances Control Act

Toxic Substances Control Act. TSCA identifies manufacturers and importers of chemical substances included on the TSCA Chemical Substance Inventory list. It includes data on the production volume of these substances by plant site.

Date of Government Version: 12/31/2016
Date Data Arrived at EDR: 06/21/2017
Date Made Active in Reports: 01/05/2018

Number of Days to Update: 198

Source: EPA

Telephone: 202-260-5521 Last EDR Contact: 06/22/2018

Next Scheduled EDR Contact: 10/01/2018 Data Release Frequency: Every 4 Years

### TRIS: Toxic Chemical Release Inventory System

Toxic Release Inventory System. TRIS identifies facilities which release toxic chemicals to the air, water and land in reportable quantities under SARA Title III Section 313.

Date of Government Version: 12/31/2016 Date Data Arrived at EDR: 01/10/2018 Date Made Active in Reports: 01/12/2018

Number of Days to Update: 2

Source: EPA

Telephone: 202-566-0250 Last EDR Contact: 05/25/2018

Next Scheduled EDR Contact: 09/03/2018 Data Release Frequency: Annually

### SSTS: Section 7 Tracking Systems

Section 7 of the Federal Insecticide, Fungicide and Rodenticide Act, as amended (92 Stat. 829) requires all registered pesticide-producing establishments to submit a report to the Environmental Protection Agency by March 1st each year. Each establishment must report the types and amounts of pesticides, active ingredients and devices being produced, and those having been produced and sold or distributed in the past year.

Date of Government Version: 12/31/2009 Date Data Arrived at EDR: 12/10/2010 Date Made Active in Reports: 02/25/2011

Number of Days to Update: 77

Source: EPA

Telephone: 202-564-4203 Last EDR Contact: 04/09/2018

Next Scheduled EDR Contact: 08/06/2018 Data Release Frequency: Annually

I-92 TC5355743.2s Page GR-20

ROD: Records Of Decision

Record of Decision. ROD documents mandate a permanent remedy at an NPL (Superfund) site containing technical and health information to aid in the cleanup.

Date of Government Version: 05/13/2018 Date Data Arrived at EDR: 05/30/2018 Date Made Active in Reports: 06/29/2018

Number of Days to Update: 30

Source: EPA

Telephone: 703-416-0223 Last EDR Contact: 07/06/2018

Next Scheduled EDR Contact: 10/15/2018 Data Release Frequency: Annually

#### RMP: Risk Management Plans

When Congress passed the Clean Air Act Amendments of 1990, it required EPA to publish regulations and guidance for chemical accident prevention at facilities using extremely hazardous substances. The Risk Management Program Rule (RMP Rule) was written to implement Section 112(r) of these amendments. The rule, which built upon existing industry codes and standards, requires companies of all sizes that use certain flammable and toxic substances to develop a Risk Management Program, which includes a(n): Hazard assessment that details the potential effects of an accidental release, an accident history of the last five years, and an evaluation of worst-case and alternative accidental releases; Prevention program that includes safety precautions and maintenance, monitoring, and employee training measures; and Emergency response program that spells out emergency health care, employee training measures and procedures for informing the public and response agencies (e.g the fire department) should an accident occur.

Date of Government Version: 11/02/2017 Date Data Arrived at EDR: 11/17/2017 Date Made Active in Reports: 12/08/2017

Number of Days to Update: 21

Source: Environmental Protection Agency

Telephone: 202-564-8600 Last EDR Contact: 04/20/2018

Next Scheduled EDR Contact: 08/06/2018 Data Release Frequency: Varies

### RAATS: RCRA Administrative Action Tracking System

RCRA Administration Action Tracking System. RAATS contains records based on enforcement actions issued under RCRA pertaining to major violators and includes administrative and civil actions brought by the EPA. For administration actions after September 30, 1995, data entry in the RAATS database was discontinued. EPA will retain a copy of the database for historical records. It was necessary to terminate RAATS because a decrease in agency resources made it impossible to continue to update the information contained in the database.

Date of Government Version: 04/17/1995 Date Data Arrived at EDR: 07/03/1995 Date Made Active in Reports: 08/07/1995

Number of Days to Update: 35

Source: EPA

Telephone: 202-564-4104 Last EDR Contact: 06/02/2008

Next Scheduled EDR Contact: 09/01/2008 Data Release Frequency: No Update Planned

### PRP: Potentially Responsible Parties

A listing of verified Potentially Responsible Parties

Date of Government Version: 10/25/2013 Date Data Arrived at EDR: 10/17/2014 Date Made Active in Reports: 10/20/2014

Number of Days to Update: 3

Source: EPA

Telephone: 202-564-6023 Last EDR Contact: 07/06/2018

Next Scheduled EDR Contact: 08/20/2018 Data Release Frequency: Quarterly

### PADS: PCB Activity Database System

PCB Activity Database. PADS Identifies generators, transporters, commercial storers and/or brokers and disposers of PCB's who are required to notify the EPA of such activities.

Date of Government Version: 06/01/2017 Date Data Arrived at EDR: 06/09/2017 Date Made Active in Reports: 10/13/2017

Number of Days to Update: 126

Source: EPA

Telephone: 202-566-0500 Last EDR Contact: 04/13/2018

Next Scheduled EDR Contact: 07/23/2018 Data Release Frequency: Annually

I-93 TC5355743.2s Page GR-21

ICIS: Integrated Compliance Information System

The Integrated Compliance Information System (ICIS) supports the information needs of the national enforcement and compliance program as well as the unique needs of the National Pollutant Discharge Elimination System (NPDES) program.

Date of Government Version: 11/18/2016 Date Data Arrived at EDR: 11/23/2016 Date Made Active in Reports: 02/10/2017

Number of Days to Update: 79

Source: Environmental Protection Agency

Telephone: 202-564-2501 Last EDR Contact: 04/09/2018

Next Scheduled EDR Contact: 07/23/2018 Data Release Frequency: Quarterly

FTTS: FIFRA/ TSCA Tracking System - FIFRA (Federal Insecticide, Fungicide, & Rodenticide Act)/TSCA (Toxic Substances Control Act)

FTTS tracks administrative cases and pesticide enforcement actions and compliance activities related to FIFRA, TSCA and EPCRA (Emergency Planning and Community Right-to-Know Act). To maintain currency, EDR contacts the Agency on a quarterly basis.

Date of Government Version: 04/09/2009 Date Data Arrived at EDR: 04/16/2009 Date Made Active in Reports: 05/11/2009

Number of Days to Update: 25

Source: EPA/Office of Prevention, Pesticides and Toxic Substances

Telephone: 202-566-1667 Last EDR Contact: 08/18/2017

Next Scheduled EDR Contact: 12/04/2017 Data Release Frequency: Quarterly

FTTS INSP: FIFRA/ TSCA Tracking System - FIFRA (Federal Insecticide, Fungicide, & Rodenticide Act)/TSCA (Toxic Substances Control Act)

A listing of FIFRA/TSCA Tracking System (FTTS) inspections and enforcements.

Date of Government Version: 04/09/2009 Date Data Arrived at EDR: 04/16/2009 Date Made Active in Reports: 05/11/2009

Number of Days to Update: 25

Source: EPA

Telephone: 202-566-1667 Last EDR Contact: 08/18/2017

Next Scheduled EDR Contact: 12/04/2017 Data Release Frequency: Quarterly

MLTS: Material Licensing Tracking System

MLTS is maintained by the Nuclear Regulatory Commission and contains a list of approximately 8,100 sites which possess or use radioactive materials and which are subject to NRC licensing requirements. To maintain currency, EDR contacts the Agency on a quarterly basis.

Date of Government Version: 08/30/2016 Date Data Arrived at EDR: 09/08/2016 Date Made Active in Reports: 10/21/2016

Number of Days to Update: 43

Source: Nuclear Regulatory Commission

Telephone: 301-415-7169 Last EDR Contact: 05/03/2018

Next Scheduled EDR Contact: 08/20/2018 Data Release Frequency: Quarterly

COAL ASH DOE: Steam-Electric Plant Operation Data

A listing of power plants that store ash in surface ponds.

Date of Government Version: 12/31/2005 Date Data Arrived at EDR: 08/07/2009 Date Made Active in Reports: 10/22/2009

Number of Days to Update: 76

Source: Department of Energy Telephone: 202-586-8719 Last EDR Contact: 06/07/2018

Next Scheduled EDR Contact: 09/17/2018 Data Release Frequency: Varies

COAL ASH EPA: Coal Combustion Residues Surface Impoundments List

A listing of coal combustion residues surface impoundments with high hazard potential ratings.

Date of Government Version: 07/01/2014 Date Data Arrived at EDR: 09/10/2014 Date Made Active in Reports: 10/20/2014

Number of Days to Update: 40

Source: Environmental Protection Agency

Telephone: N/A

Last EDR Contact: 06/04/2018

Next Scheduled EDR Contact: 09/17/2018

Data Release Frequency: Varies

I-94 TC5355743.2s Page GR-22

PCB TRANSFORMER: PCB Transformer Registration Database

The database of PCB transformer registrations that includes all PCB registration submittals.

Date of Government Version: 05/24/2017 Date Data Arrived at EDR: 11/30/2017 Date Made Active in Reports: 12/15/2017

Number of Days to Update: 15

Source: Environmental Protection Agency

Telephone: 202-566-0517 Last EDR Contact: 04/27/2018

Next Scheduled EDR Contact: 08/06/2018 Data Release Frequency: Varies

RADINFO: Radiation Information Database

The Radiation Information Database (RADINFO) contains information about facilities that are regulated by U.S.

Environmental Protection Agency (EPA) regulations for radiation and radioactivity.

Date of Government Version: 04/03/2018 Date Data Arrived at EDR: 04/05/2018 Date Made Active in Reports: 06/29/2018

Number of Days to Update: 85

Source: Environmental Protection Agency

Telephone: 202-343-9775 Last EDR Contact: 07/05/2018

Next Scheduled EDR Contact: 10/15/2018 Data Release Frequency: Quarterly

HIST FTTS: FIFRA/TSCA Tracking System Administrative Case Listing

A complete administrative case listing from the FIFRA/TSCA Tracking System (FTTS) for all ten EPA regions. The information was obtained from the National Compliance Database (NCDB). NCDB supports the implementation of FIFRA (Federal Insecticide, Fungicide, and Rodenticide Act) and TSCA (Toxic Substances Control Act). Some EPA regions are now closing out records. Because of that, and the fact that some EPA regions are not providing EPA Headquarters with updated records, it was decided to create a HIST FTTS database. It included records that may not be included in the newer FTTS database updates. This database is no longer updated.

Date of Government Version: 10/19/2006 Date Data Arrived at EDR: 03/01/2007 Date Made Active in Reports: 04/10/2007

Number of Days to Update: 40

Source: Environmental Protection Agency

Telephone: 202-564-2501 Last EDR Contact: 12/17/2007

Next Scheduled EDR Contact: 03/17/2008 Data Release Frequency: No Update Planned

HIST FTTS INSP: FIFRA/TSCA Tracking System Inspection & Enforcement Case Listing

A complete inspection and enforcement case listing from the FIFRA/TSCA Tracking System (FTTS) for all ten EPA regions. The information was obtained from the National Compliance Database (NCDB). NCDB supports the implementation of FIFRA (Federal Insecticide, Fungicide, and Rodenticide Act) and TSCA (Toxic Substances Control Act). Some EPA regions are now closing out records. Because of that, and the fact that some EPA regions are not providing EPA Headquarters with updated records, it was decided to create a HIST FTTS database. It included records that may not be included in the newer FTTS database updates. This database is no longer updated.

Date of Government Version: 10/19/2006
Date Data Arrived at EDR: 03/01/2007
Date Made Active in Reports: 04/10/2007

Number of Days to Update: 40

Source: Environmental Protection Agency

Telephone: 202-564-2501 Last EDR Contact: 12/17/2008

Next Scheduled EDR Contact: 03/17/2008 Data Release Frequency: No Update Planned

DOT OPS: Incident and Accident Data

Department of Transporation, Office of Pipeline Safety Incident and Accident data.

Date of Government Version: 07/31/2012 Date Data Arrived at EDR: 08/07/2012 Date Made Active in Reports: 09/18/2012

Number of Days to Update: 42

Source: Department of Transporation, Office of Pipeline Safety

Telephone: 202-366-4595 Last EDR Contact: 05/03/2018

Next Scheduled EDR Contact: 08/13/2018 Data Release Frequency: Varies

CONSENT: Superfund (CERCLA) Consent Decrees

Major legal settlements that establish responsibility and standards for cleanup at NPL (Superfund) sites. Released periodically by United States District Courts after settlement by parties to litigation matters.

I-95 TC5355743.2s Page GR-23

Date of Government Version: 03/31/2018 Date Data Arrived at EDR: 04/16/2018 Date Made Active in Reports: 06/29/2018

Number of Days to Update: 74

Source: Department of Justice, Consent Decree Library

Telephone: Varies

Last EDR Contact: 06/22/2018

Next Scheduled EDR Contact: 10/01/2018 Data Release Frequency: Varies

### **BRS: Biennial Reporting System**

The Biennial Reporting System is a national system administered by the EPA that collects data on the generation and management of hazardous waste. BRS captures detailed data from two groups: Large Quantity Generators (LQG) and Treatment, Storage, and Disposal Facilities.

Date of Government Version: 12/31/2015 Date Data Arrived at EDR: 02/22/2017 Date Made Active in Reports: 09/28/2017

Number of Days to Update: 218

Source: EPA/NTIS Telephone: 800-424-9346 Last EDR Contact: 06/28/2018

Next Scheduled EDR Contact: 09/03/2018 Data Release Frequency: Biennially

### INDIAN RESERV: Indian Reservations

This map layer portrays Indian administered lands of the United States that have any area equal to or greater

than 640 acres.

Date of Government Version: 12/31/2014
Date Data Arrived at EDR: 07/14/2015
Date Made Active in Reports: 01/10/2017

Number of Days to Update: 546

Source: USGS

Telephone: 202-208-3710 Last EDR Contact: 04/11/2018

Next Scheduled EDR Contact: 07/23/2018 Data Release Frequency: Semi-Annually

#### FUSRAP: Formerly Utilized Sites Remedial Action Program

DOE established the Formerly Utilized Sites Remedial Action Program (FUSRAP) in 1974 to remediate sites where radioactive contamination remained from Manhattan Project and early U.S. Atomic Energy Commission (AEC) operations.

Date of Government Version: 12/23/2016 Date Data Arrived at EDR: 12/27/2016 Date Made Active in Reports: 02/17/2017

Number of Days to Update: 52

Source: Department of Energy Telephone: 202-586-3559 Last EDR Contact: 05/07/2018

Next Scheduled EDR Contact: 08/20/2018 Data Release Frequency: Varies

### UMTRA: Uranium Mill Tailings Sites

Uranium ore was mined by private companies for federal government use in national defense programs. When the mills shut down, large piles of the sand-like material (mill tailings) remain after uranium has been extracted from the ore. Levels of human exposure to radioactive materials from the piles are low; however, in some cases tailings were used as construction materials before the potential health hazards of the tailings were recognized.

Date of Government Version: 06/23/2017 Date Data Arrived at EDR: 10/11/2017 Date Made Active in Reports: 11/03/2017

Number of Days to Update: 23

Source: Department of Energy Telephone: 505-845-0011 Last EDR Contact: 05/18/2018

Next Scheduled EDR Contact: 09/03/2018 Data Release Frequency: Varies

### LEAD SMELTER 1: Lead Smelter Sites

A listing of former lead smelter site locations.

Date of Government Version: 05/13/2018 Date Data Arrived at EDR: 05/30/2018 Date Made Active in Reports: 06/29/2018

Number of Days to Update: 30

Source: Environmental Protection Agency

Telephone: 703-603-8787 Last EDR Contact: 07/06/2018

Next Scheduled EDR Contact: 10/15/2018 Data Release Frequency: Varies

### LEAD SMELTER 2: Lead Smelter Sites

A list of several hundred sites in the U.S. where secondary lead smelting was done from 1931and 1964. These sites may pose a threat to public health through ingestion or inhalation of contaminated soil or dust

I-96 TC5355743.2s Page GR-24

Date of Government Version: 04/05/2001 Date Data Arrived at EDR: 10/27/2010 Date Made Active in Reports: 12/02/2010

Number of Days to Update: 36

Source: American Journal of Public Health

Telephone: 703-305-6451 Last EDR Contact: 12/02/2009 Next Scheduled EDR Contact: N/A

Data Release Frequency: No Update Planned

US AIRS (AFS): Aerometric Information Retrieval System Facility Subsystem (AFS)

The database is a sub-system of Aerometric Information Retrieval System (AIRS). AFS contains compliance data on air pollution point sources regulated by the U.S. EPA and/or state and local air regulatory agencies. This information comes from source reports by various stationary sources of air pollution, such as electric power plants, steel mills, factories, and universities, and provides information about the air pollutants they produce. Action, air program, air program pollutant, and general level plant data. It is used to track emissions and compliance data from industrial plants.

Date of Government Version: 10/12/2016 Date Data Arrived at EDR: 10/26/2016 Date Made Active in Reports: 02/03/2017

Number of Days to Update: 100

Source: EPA

Telephone: 202-564-2496 Last EDR Contact: 09/26/2017

Next Scheduled EDR Contact: 01/08/2018 Data Release Frequency: Annually

US AIRS MINOR: Air Facility System Data A listing of minor source facilities.

> Date of Government Version: 10/12/2016 Date Data Arrived at EDR: 10/26/2016 Date Made Active in Reports: 02/03/2017

Number of Days to Update: 100

Source: EPA

Telephone: 202-564-2496 Last EDR Contact: 09/26/2017

Next Scheduled EDR Contact: 01/08/2018 Data Release Frequency: Annually

US MINES: Mines Master Index File

Contains all mine identification numbers issued for mines active or opened since 1971. The data also includes violation information.

Date of Government Version: 05/03/2018 Date Data Arrived at EDR: 05/31/2018 Date Made Active in Reports: 06/29/2018

Number of Days to Update: 29

Source: Department of Labor, Mine Safety and Health Administration

Telephone: 303-231-5959 Last EDR Contact: 05/31/2018

Next Scheduled EDR Contact: 09/10/2018 Data Release Frequency: Semi-Annually

US MINES 2: Ferrous and Nonferrous Metal Mines Database Listing

This map layer includes ferrous (ferrous metal mines are facilities that extract ferrous metals, such as iron ore or molybdenum) and nonferrous (Nonferrous metal mines are facilities that extract nonferrous metals, such as gold, silver, copper, zinc, and lead) metal mines in the United States.

Date of Government Version: 12/05/2005 Date Data Arrived at EDR: 02/29/2008 Date Made Active in Reports: 04/18/2008

Number of Days to Update: 49

Source: USGS

Telephone: 703-648-7709 Last EDR Contact: 05/30/2018

Next Scheduled EDR Contact: 09/10/2018 Data Release Frequency: Varies

US MINES 3: Active Mines & Mineral Plants Database Listing

Active Mines and Mineral Processing Plant operations for commodities monitored by the Minerals Information Team of the USGS.

Date of Government Version: 04/14/2011 Date Data Arrived at EDR: 06/08/2011 Date Made Active in Reports: 09/13/2011

Number of Days to Update: 97

Source: USGS

Telephone: 703-648-7709 Last EDR Contact: 05/30/2018

Next Scheduled EDR Contact: 09/10/2018

Data Release Frequency: Varies

I-97 TC5355743.2s Page GR-25

#### ABANDONED MINES: Abandoned Mines

An inventory of land and water impacted by past mining (primarily coal mining) is maintained by OSMRE to provide information needed to implement the Surface Mining Control and Reclamation Act of 1977 (SMCRA). The inventory contains information on the location, type, and extent of AML impacts, as well as, information on the cost associated with the reclamation of those problems. The inventory is based upon field surveys by State, Tribal, and OSMRE program officials. It is dynamic to the extent that it is modified as new problems are identified and existing problems are reclaimed.

Date of Government Version: 03/08/2018 Date Data Arrived at EDR: 03/13/2018 Date Made Active in Reports: 06/08/2018

Number of Days to Update: 87

Source: Department of Interior Telephone: 202-208-2609 Last EDR Contact: 06/20/2018

Next Scheduled EDR Contact: 09/24/2018 Data Release Frequency: Quarterly

### FINDS: Facility Index System/Facility Registry System

Facility Index System. FINDS contains both facility information and 'pointers' to other sources that contain more detail. EDR includes the following FINDS databases in this report: PCS (Permit Compliance System), AIRS (Aerometric Information Retrieval System), DOCKET (Enforcement Docket used to manage and track information on civil judicial enforcement cases for all environmental statutes), FURS (Federal Underground Injection Control), C-DOCKET (Criminal Docket System used to track criminal enforcement actions for all environmental statutes), FFIS (Federal Facilities Information System), STATE (State Environmental Laws and Statutes), and PADS (PCB Activity Data System).

Date of Government Version: 02/21/2018 Date Data Arrived at EDR: 02/23/2018 Date Made Active in Reports: 03/23/2018

Number of Days to Update: 28

Source: EPA

Telephone: (415) 947-8000 Last EDR Contact: 06/06/2018

Next Scheduled EDR Contact: 09/17/2018 Data Release Frequency: Quarterly

#### ECHO: Enforcement & Compliance History Information

ECHO provides integrated compliance and enforcement information for about 800,000 regulated facilities nationwide.

Date of Government Version: 02/25/2018 Date Data Arrived at EDR: 03/17/2018 Date Made Active in Reports: 06/08/2018

Number of Days to Update: 83

Source: Environmental Protection Agency

Telephone: 202-564-2280 Last EDR Contact: 06/06/2018

Next Scheduled EDR Contact: 09/17/2018 Data Release Frequency: Quarterly

### UXO: Unexploded Ordnance Sites

A listing of unexploded ordnance site locations

Date of Government Version: 09/30/2016 Date Data Arrived at EDR: 10/31/2017 Date Made Active in Reports: 01/12/2018

Number of Days to Update: 73

Source: Department of Defense Telephone: 703-704-1564 Last EDR Contact: 04/13/2018

Next Scheduled EDR Contact: 07/30/2018 Data Release Frequency: Varies

### DOCKET HWC: Hazardous Waste Compliance Docket Listing

A complete list of the Federal Agency Hazardous Waste Compliance Docket Facilities.

Date of Government Version: 01/04/2018 Date Data Arrived at EDR: 01/19/2018 Date Made Active in Reports: 04/13/2018

Number of Days to Update: 84

Source: Environmental Protection Agency

Telephone: 202-564-0527 Last EDR Contact: 06/01/2018

Next Scheduled EDR Contact: 09/10/2018 Data Release Frequency: Varies

### FUELS PROGRAM: EPA Fuels Program Registered Listing

This listing includes facilities that are registered under the Part 80 (Code of Federal Regulations) EPA Fuels Programs. All companies now are required to submit new and updated registrations.

I-98 TC5355743.2s Page GR-26

Date of Government Version: 02/20/2018 Date Data Arrived at EDR: 02/21/2018 Date Made Active in Reports: 03/23/2018

Number of Days to Update: 30

Source: EPA

Telephone: 800-385-6164 Last EDR Contact: 05/23/2018

Next Scheduled EDR Contact: 09/03/2018 Data Release Frequency: Quarterly

CA BOND EXP. PLAN: Bond Expenditure Plan

Department of Health Services developed a site-specific expenditure plan as the basis for an appropriation of

Hazardous Substance Cleanup Bond Act funds. It is not updated.

Date of Government Version: 01/01/1989 Date Data Arrived at EDR: 07/27/1994 Date Made Active in Reports: 08/02/1994

Number of Days to Update: 6

Source: Department of Health Services

Telephone: 916-255-2118 Last EDR Contact: 05/31/1994 Next Scheduled EDR Contact: N/A

Data Release Frequency: No Update Planned

CORTESE: "Cortese" Hazardous Waste & Substances Sites List

The sites for the list are designated by the State Water Resource Control Board (LUST), the Integrated Waste

Board (SWF/LS), and the Department of Toxic Substances Control (Cal-Sites).

Date of Government Version: 03/26/2018 Date Data Arrived at EDR: 03/27/2018 Date Made Active in Reports: 05/04/2018

Number of Days to Update: 38

Source: CAL EPA/Office of Emergency Information

Telephone: 916-323-3400 Last EDR Contact: 06/27/2018

Next Scheduled EDR Contact: 10/08/2018 Data Release Frequency: Quarterly

CUPA LIVERMORE-PLEASANTON: CUPA Facility Listing

list of facilities associated with the various CUPA programs in Livermore-Pleasanton

Date of Government Version: 04/03/2018 Date Data Arrived at EDR: 05/07/2018 Date Made Active in Reports: 06/15/2018

Number of Days to Update: 39

Source: Livermore-Pleasanton Fire Department

Telephone: 925-454-2361 Last EDR Contact: 05/07/2018

Next Scheduled EDR Contact: 08/27/2018

Data Release Frequency: Varies

CUPA SAN FRANCISCO CO: CUPA SAN FRANCISCO CO

Cupa facilities

Date of Government Version: 04/20/2018 Date Data Arrived at EDR: 04/24/2018 Date Made Active in Reports: 05/04/2018

Number of Days to Update: 10

Source: San Francisco County Department of Environmental Health

Telephone: 415-252-3896 Last EDR Contact: 05/02/2018

Next Scheduled EDR Contact: 08/20/2018 Data Release Frequency: Varies

DRYCLEAN AVAQMD: DRYCLEAN AVAQMD

A listing of dry cleaners in the Antelope Valley Air Quality Management District.

Date of Government Version: 03/08/2018 Date Data Arrived at EDR: 03/13/2018 Date Made Active in Reports: 05/04/2018

Number of Days to Update: 52

Source: Antelope Valley Air Quality Management District

Telephone: 661-723-8070 Last EDR Contact: 06/22/2018

Next Scheduled EDR Contact: 09/17/2018 Data Release Frequency: Varies

DRYCLEAN SOUTH COAST: DRYCLEAN SOUTH COAST

A listing of dry cleaners in the South Coast Air Quality Management District

Date of Government Version: 03/16/2018 Date Data Arrived at EDR: 03/20/2018 Date Made Active in Reports: 05/04/2018

Number of Days to Update: 45

Source: South Coast Air Quality Management District

Telephone: 909-396-3211 Last EDR Contact: 06/11/2018

Next Scheduled EDR Contact: 09/10/2018

Data Release Frequency: Varies

I-99 TC5355743.2s Page GR-27

#### **DRYCLEANERS: Cleaner Facilities**

A list of drycleaner related facilities that have EPA ID numbers. These are facilities with certain SIC codes: power laundries, family and commercial; garment pressing and cleaner's agents; linen supply; coin-operated laundries and cleaning; drycleaning plants, except rugs; carpet and upholster cleaning; industrial launderers; laundry and garment services.

Date of Government Version: 03/27/2018 Date Data Arrived at EDR: 03/29/2018 Date Made Active in Reports: 05/04/2018

Number of Days to Update: 36

Source: Department of Toxic Substance Control

Telephone: 916-327-4498 Last EDR Contact: 05/30/2018

Next Scheduled EDR Contact: 09/17/2018 Data Release Frequency: Annually

### EMI: Emissions Inventory Data

Toxics and criteria pollutant emissions data collected by the ARB and local air pollution agencies.

Date of Government Version: 12/31/2015 Date Data Arrived at EDR: 03/21/2017 Date Made Active in Reports: 08/15/2017

Number of Days to Update: 147

Source: California Air Resources Board

Telephone: 916-322-2990 Last EDR Contact: 06/20/2018

Next Scheduled EDR Contact: 10/01/2018 Data Release Frequency: Varies

#### **ENF: Enforcement Action Listing**

A listing of Water Board Enforcement Actions. Formal is everything except Oral/Verbal Communication, Notice of Violation, Expedited Payment Letter, and Staff Enforcement Letter.

Date of Government Version: 04/18/2018 Date Data Arrived at EDR: 04/24/2018 Date Made Active in Reports: 07/06/2018

Number of Days to Update: 73

Source: State Water Resoruces Control Board

Telephone: 916-445-9379 Last EDR Contact: 04/18/2018

Next Scheduled EDR Contact: 08/06/2018 Data Release Frequency: Varies

#### Financial Assurance 1: Financial Assurance Information Listing

Financial Assurance information

Date of Government Version: 04/18/2018 Date Data Arrived at EDR: 04/20/2018 Date Made Active in Reports: 06/19/2018

Number of Days to Update: 60

Source: Department of Toxic Substances Control

Telephone: 916-255-3628 Last EDR Contact: 04/18/2018

Next Scheduled EDR Contact: 08/06/2018

Data Release Frequency: Varies

#### Financial Assurance 2: Financial Assurance Information Listing

A listing of financial assurance information for solid waste facilities. Financial assurance is intended to ensure that resources are available to pay for the cost of closure, post-closure care, and corrective measures if the owner or operator of a regulated facility is unable or unwilling to pay.

Date of Government Version: 05/14/2018 Date Data Arrived at EDR: 05/15/2018 Date Made Active in Reports: 06/22/2018

Number of Days to Update: 38

Source: California Integrated Waste Management Board

Telephone: 916-341-6066 Last EDR Contact: 05/09/2018

Next Scheduled EDR Contact: 08/27/2018 Data Release Frequency: Varies

#### HAZNET: Facility and Manifest Data

Facility and Manifest Data. The data is extracted from the copies of hazardous waste manifests received each year by the DTSC. The annual volume of manifests is typically 700,000 - 1,000,000 annually, representing approximately 350,000 - 500,000 shipments. Data are from the manifests submitted without correction, and therefore many contain some invalid values for data elements such as generator ID, TSD ID, waste category, and disposal method. This database begins with calendar year 1993.

Date of Government Version: 12/31/2016 Date Data Arrived at EDR: 07/12/2017 Date Made Active in Reports: 10/17/2017

Number of Days to Update: 97

Source: California Environmental Protection Agency

Telephone: 916-255-1136 Last EDR Contact: 04/12/2018

Next Scheduled EDR Contact: 07/23/2018 Data Release Frequency: Annually

I-100 TC5355743.2s Page GR-28

ICE: ICE

Contains data pertaining to the Permitted Facilities with Inspections / Enforcements sites tracked in Envirostor.

Date of Government Version: 02/20/2018 Date Data Arrived at EDR: 02/21/2018 Date Made Active in Reports: 04/03/2018

Number of Days to Update: 41

Source: Department of Toxic Subsances Control

Telephone: 877-786-9427 Last EDR Contact: 05/23/2018

Next Scheduled EDR Contact: 09/03/2018 Data Release Frequency: Quarterly

HIST CORTESE: Hazardous Waste & Substance Site List

The sites for the list are designated by the State Water Resource Control Board [LUST], the Integrated Waste Board [SWF/LS], and the Department of Toxic Substances Control [CALSITES]. This listing is no longer updated by the state agency.

Date of Government Version: 04/01/2001 Date Data Arrived at EDR: 01/22/2009 Date Made Active in Reports: 04/08/2009

Number of Days to Update: 76

Source: Department of Toxic Substances Control

Telephone: 916-323-3400 Last EDR Contact: 01/22/2009 Next Scheduled EDR Contact: N/A

Data Release Frequency: No Update Planned

HWP: EnviroStor Permitted Facilities Listing

Detailed information on permitted hazardous waste facilities and corrective action ("cleanups") tracked in EnviroStor.

Date of Government Version: 02/20/2018 Date Data Arrived at EDR: 02/21/2018 Date Made Active in Reports: 04/03/2018

Number of Days to Update: 41

Source: Department of Toxic Substances Control

Telephone: 916-323-3400 Last EDR Contact: 05/23/2018

Next Scheduled EDR Contact: 09/03/2018 Data Release Frequency: Quarterly

HWT: Registered Hazardous Waste Transporter Database

A listing of hazardous waste transporters. In California, unless specifically exempted, it is unlawful for any person to transport hazardous wastes unless the person holds a valid registration issued by DTSC. A hazardous waste transporter registration is valid for one year and is assigned a unique registration number.

Date of Government Version: 04/09/2018 Date Data Arrived at EDR: 04/11/2018 Date Made Active in Reports: 06/19/2018

Number of Days to Update: 69

Source: Department of Toxic Substances Control

Telephone: 916-440-7145 Last EDR Contact: 04/11/2018

Next Scheduled EDR Contact: 07/23/2018
Data Release Frequency: Quarterly

MINES: Mines Site Location Listing

A listing of mine site locations from the Office of Mine Reclamation.

Date of Government Version: 03/12/2018 Date Data Arrived at EDR: 03/14/2018 Date Made Active in Reports: 05/04/2018

Number of Days to Update: 51

Source: Department of Conservation

Telephone: 916-322-1080 Last EDR Contact: 06/13/2018

Next Scheduled EDR Contact: 09/24/2018 Data Release Frequency: Quarterly

MWMP: Medical Waste Management Program Listing

The Medical Waste Management Program (MWMP) ensures the proper handling and disposal of medical waste by permitting and inspecting medical waste Offsite Treatment Facilities (PDF) and Transfer Stations (PDF) throughout the state. MWMP also oversees all Medical Waste Transporters.

Date of Government Version: 02/27/2018 Date Data Arrived at EDR: 03/05/2018 Date Made Active in Reports: 04/16/2018

Number of Days to Update: 42

Source: Department of Public Health Telephone: 916-558-1784 Last EDR Contact: 06/06/2018

Next Scheduled EDR Contact: 09/17/2018 Data Release Frequency: Varies

I-101 TC5355743.2s Page GR-29

NPDES: NPDES Permits Listing

A listing of NPDES permits, including stormwater.

Date of Government Version: 05/14/2018 Date Data Arrived at EDR: 05/16/2018 Date Made Active in Reports: 07/05/2018

Number of Days to Update: 50

Source: State Water Resources Control Board

Telephone: 916-445-9379 Last EDR Contact: 05/16/2018

Next Scheduled EDR Contact: 08/27/2018 Data Release Frequency: Quarterly

PEST LIC: Pesticide Regulation Licenses Listing

A listing of licenses and certificates issued by the Department of Pesticide Regulation. The DPR issues licenses and/or certificates to: Persons and businesses that apply or sell pesticides; Pest control dealers and brokers; Persons who advise on agricultural pesticide applications.

Date of Government Version: 03/05/2018 Date Data Arrived at EDR: 03/05/2018 Date Made Active in Reports: 04/19/2018

Number of Days to Update: 45

Source: Department of Pesticide Regulation

Telephone: 916-445-4038 Last EDR Contact: 06/06/2018

Next Scheduled EDR Contact: 09/17/2018 Data Release Frequency: Quarterly

PROC: Certified Processors Database A listing of certified processors.

Date of Government Version: 03/12/2018 Date Data Arrived at EDR: 03/14/2018 Date Made Active in Reports: 05/04/2018

Number of Days to Update: 51

Source: Department of Conservation

Telephone: 916-323-3836 Last EDR Contact: 06/13/2018

Next Scheduled EDR Contact: 09/24/2018 Data Release Frequency: Quarterly

NOTIFY 65: Proposition 65 Records

Listings of all Proposition 65 incidents reported to counties by the State Water Resources Control Board and the Regional Water Quality Control Board. This database is no longer updated by the reporting agency.

Date of Government Version: 03/23/2018 Date Data Arrived at EDR: 03/27/2018 Date Made Active in Reports: 05/04/2018

Number of Days to Update: 38

Source: State Water Resources Control Board

Telephone: 916-445-3846 Last EDR Contact: 06/14/2018

Next Scheduled EDR Contact: 10/01/2018
Data Release Frequency: No Update Planned

UIC: UIC Listing

A listing of wells identified as underground injection wells, in the California Oil and Gas Wells database.

Date of Government Version: 03/12/2018 Date Data Arrived at EDR: 03/14/2018 Date Made Active in Reports: 05/04/2018

Number of Days to Update: 51

Source: Deaprtment of Conservation

Telephone: 916-445-2408 Last EDR Contact: 06/13/2018

Next Scheduled EDR Contact: 09/24/2018 Data Release Frequency: Varies

WASTEWATER PITS: Oil Wastewater Pits Listing

Water officials discovered that oil producers have been dumping chemical-laden wastewater into hundreds of unlined pits that are operating without proper permits. Inspections completed by the Central Valley Regional Water Quality Control Board revealed the existence of previously unidentified waste sites. The water boards review found that more than one-third of the region's active disposal pits are operating without permission.

Date of Government Version: 04/10/2018 Date Data Arrived at EDR: 04/13/2018 Date Made Active in Reports: 06/19/2018

Number of Days to Update: 67

Source: RWQCB, Central Valley Region

Telephone: 559-445-5577 Last EDR Contact: 04/13/2018

Next Scheduled EDR Contact: 07/23/2018

Data Release Frequency: Varies

I-102 TC5355743.2s Page GR-30

WDS: Waste Discharge System

Sites which have been issued waste discharge requirements.

Date of Government Version: 06/19/2007 Date Data Arrived at EDR: 06/20/2007 Date Made Active in Reports: 06/29/2007

Number of Days to Update: 9

Source: State Water Resources Control Board

Telephone: 916-341-5227 Last EDR Contact: 05/16/2018

Next Scheduled EDR Contact: 09/03/2018 Data Release Frequency: Quarterly

WIP: Well Investigation Program Case List

Well Investigation Program case in the San Gabriel and San Fernando Valley area.

Date of Government Version: 07/03/2009 Date Data Arrived at EDR: 07/21/2009 Date Made Active in Reports: 08/03/2009

Number of Days to Update: 13

Source: Los Angeles Water Quality Control Board

Telephone: 213-576-6726 Last EDR Contact: 06/25/2018

Next Scheduled EDR Contact: 10/08/2018

Data Release Frequency: Varies

CERS: CalEPA Regulated Site Portal Data

The CalEPA Regulated Site Portal database combines data about environmentally regulated sites and facilities in California into a single database. It combines data from a variety of state and federal databases, and provides an overview of regulated activities across the spectrum of environmental programs for any given location in California. These activities include hazardous materials and waste, state and federal cleanups, impacted ground and surface waters, and toxic materials

Date of Government Version: 04/23/2018 Date Data Arrived at EDR: 04/24/2018 Date Made Active in Reports: 06/07/2018

Number of Days to Update: 44

Source: California Environmental Protection Agency

Telephone: 916-323-2514 Last EDR Contact: 04/24/2018

Next Scheduled EDR Contact: 08/06/2018 Data Release Frequency: Varies

MILITARY PRIV SITES: Military Privatized Sites (GEOTRACKER)

Military privatized sites

Date of Government Version: 03/12/2018 Date Data Arrived at EDR: 03/14/2018 Date Made Active in Reports: 05/04/2018

Number of Days to Update: 51

Source: State Water Resources Control Board

Telephone: 866-480-1028 Last EDR Contact: 12/12/2018

Next Scheduled EDR Contact: 09/24/2018 Data Release Frequency: Varies

OTHER OIL GAS: OTHER OIL & GAS (GEOTRACKER)

Other Oil & Gas Projects sites

Date of Government Version: 03/12/2018 Date Data Arrived at EDR: 03/14/2018 Date Made Active in Reports: 05/04/2018

Number of Days to Update: 51

Source: State Water Resources Control Board

Telephone: 866-480-1028 Last EDR Contact: 12/12/2018

Next Scheduled EDR Contact: 09/24/2018 Data Release Frequency: Varies

PROD WATER PONDS: PROD WATER PONDS (GEOTRACKER)

Produced water ponds sites

Date of Government Version: 03/12/2018 Date Data Arrived at EDR: 03/14/2018 Date Made Active in Reports: 05/04/2018

Number of Days to Update: 51

Source: State Water Resources Control Board

Telephone: 866-480-1028 Last EDR Contact: 12/12/2018

Next Scheduled EDR Contact: 09/24/2018 Data Release Frequency: Varies

CIWQS: The California Integrated Water Quality System

The California Integrated Water Quality System (CIWQS) is a computer system used by the State and Regional Water Quality Control Boards to track information about places of environmental interest, manage permits and other orders, track inspections, and manage violations and enforcement activities.

I-103 TC5355743.2s Page GR-31

Date of Government Version: 03/05/2018 Date Data Arrived at EDR: 03/05/2018 Date Made Active in Reports: 05/04/2018

Number of Days to Update: 60

Source: State Water Resources Control Board

Telephone: 866-794-4977 Last EDR Contact: 06/06/2018

Next Scheduled EDR Contact: 09/17/2018 Data Release Frequency: Varies

### WELL STIM PROJ: WELL SAMP PROJ (GEOTRACKER)

Includes areas of groundwater monitoring plans, a depiction of the monitoring network, and the facilities, boundaries, and subsurface characteristics of the oilfield and the features (oil and gas wells, produced water ponds, UIC wells, water supply wells, etc?) being monitored

Date of Government Version: 03/12/2018 Date Data Arrived at EDR: 03/14/2018 Date Made Active in Reports: 05/04/2018

Number of Days to Update: 51

Source: State Water Resources Control Board

Telephone: 866-480-1028 Last EDR Contact: 12/12/2018

Next Scheduled EDR Contact: 09/24/2018 Data Release Frequency: Varies

### SAMPLING POINT: SAMPLING POINT (GEOTRACKER)

Sampling point - public sites

Date of Government Version: 03/12/2018 Date Data Arrived at EDR: 03/14/2018 Date Made Active in Reports: 05/04/2018

Number of Days to Update: 51

Source: State Water Resources Control Board

Telephone: 866-480-1028 Last EDR Contact: 12/12/2018

Next Scheduled EDR Contact: 09/24/2018 Data Release Frequency: Varies

### PROJECT: PROJECT (GEOTRACKER)

Projects sites

Date of Government Version: 03/12/2018 Date Data Arrived at EDR: 03/14/2018 Date Made Active in Reports: 05/04/2018

Number of Days to Update: 51

Source: State Water Resources Control Board

Telephone: 866-480-1028 Last EDR Contact: 12/12/2018

Next Scheduled EDR Contact: 09/24/2018 Data Release Frequency: Varies

# UIC GEO: UIC GEO (GEOTRACKER) Underground control injection sites

Date of Government Version: 03/12/2018 Date Data Arrived at EDR: 03/14/2018 Date Made Active in Reports: 05/04/2018

Number of Days to Update: 51

Source: State Water Resource Control Board

Telephone: 866-480-1028 Last EDR Contact: 12/12/2018

Next Scheduled EDR Contact: 09/24/2018 Data Release Frequency: Varies

## NON-CASE INFO: NON-CASE INFO (GEOTRACKER)

Non-Case Information sites

Date of Government Version: 03/12/2018 Date Data Arrived at EDR: 03/14/2018 Date Made Active in Reports: 05/04/2018

Number of Days to Update: 51

Source: State Water Resources Control Board

Telephone: 866-480-1028 Last EDR Contact: 12/12/2018

Next Scheduled EDR Contact: 09/24/2018 Data Release Frequency: Varies

### **EDR HIGH RISK HISTORICAL RECORDS**

### **EDR Exclusive Records**

#### EDR MGP: EDR Proprietary Manufactured Gas Plants

The EDR Proprietary Manufactured Gas Plant Database includes records of coal gas plants (manufactured gas plants) compiled by EDR's researchers. Manufactured gas sites were used in the United States from the 1800's to 1950's to produce a gas that could be distributed and used as fuel. These plants used whale oil, rosin, coal, or a mixture of coal, oil, and water that also produced a significant amount of waste. Many of the byproducts of the gas production, such as coal tar (oily waste containing volatile and non-volatile chemicals), sludges, oils and other compounds are potentially hazardous to human health and the environment. The byproduct from this process was frequently disposed of directly at the plant site and can remain or spread slowly, serving as a continuous source of soil and groundwater contamination.

I-104 TC5355743.2s Page GR-32

Date of Government Version: N/A Date Data Arrived at EDR: N/A Date Made Active in Reports: N/A Number of Days to Update: N/A Source: EDR, Inc.
Telephone: N/A
Last EDR Contact: N/A

Next Scheduled EDR Contact: N/A

Data Release Frequency: No Update Planned

### EDR Hist Auto: EDR Exclusive Historical Auto Stations

EDR has searched selected national collections of business directories and has collected listings of potential gas station/filling station/service station sites that were available to EDR researchers. EDR's review was limited to those categories of sources that might, in EDR's opinion, include gas station/filling station/service station establishments. The categories reviewed included, but were not limited to gas, gas station, gasoline station, filling station, auto, automobile repair, auto service station, service station, etc. This database falls within a category of information EDR classifies as "High Risk Historical Records", or HRHR. EDR's HRHR effort presents unique and sometimes proprietary data about past sites and operations that typically create environmental concerns, but may not show up in current government records searches.

Date of Government Version: N/A Date Data Arrived at EDR: N/A Date Made Active in Reports: N/A Number of Days to Update: N/A Source: EDR, Inc. Telephone: N/A Last EDR Contact: N/A

Next Scheduled EDR Contact: N/A Data Release Frequency: Varies

#### EDR Hist Cleaner: EDR Exclusive Historical Cleaners

EDR has searched selected national collections of business directories and has collected listings of potential dry cleaner sites that were available to EDR researchers. EDR's review was limited to those categories of sources that might, in EDR's opinion, include dry cleaning establishments. The categories reviewed included, but were not limited to dry cleaners, cleaners, laundry, laundromat, cleaning/laundry, wash & dry etc. This database falls within a category of information EDR classifies as "High Risk Historical Records", or HRHR. EDR's HRHR effort presents unique and sometimes proprietary data about past sites and operations that typically create environmental concerns, but may not show up in current government records searches.

Date of Government Version: N/A Date Data Arrived at EDR: N/A Date Made Active in Reports: N/A Number of Days to Update: N/A Source: EDR, Inc. Telephone: N/A Last EDR Contact: N/A

Next Scheduled EDR Contact: N/A Data Release Frequency: Varies

### **EDR RECOVERED GOVERNMENT ARCHIVES**

### Exclusive Recovered Govt. Archives

### RGA LF: Recovered Government Archive Solid Waste Facilities List

The EDR Recovered Government Archive Landfill database provides a list of landfills derived from historical databases and includes many records that no longer appear in current government lists. Compiled from Records formerly available from the Department of Resources Recycling and Recovery in California.

Date of Government Version: N/A
Date Data Arrived at EDR: 07/01/2013
Date Made Active in Reports: 01/13/2014
Number of Days to Update: 196

Source: Department of Resources Recycling and Recovery

Telephone: N/A

Last EDR Contact: 06/01/2012 Next Scheduled EDR Contact: N/A Data Release Frequency: Varies

#### RGA LUST: Recovered Government Archive Leaking Underground Storage Tank

The EDR Recovered Government Archive Leaking Underground Storage Tank database provides a list of LUST incidents derived from historical databases and includes many records that no longer appear in current government lists. Compiled from Records formerly available from the State Water Resources Control Board in California.

Date of Government Version: N/A
Date Data Arrived at EDR: 07/01/2013
Date Made Active in Reports: 12/30/2013
Number of Days to Update: 182

Source: State Water Resources Control Board

Telephone: N/A

Last EDR Contact: 06/01/2012 Next Scheduled EDR Contact: N/A Data Release Frequency: Varies

I-105 TC5355743.2s Page GR-33

### **COUNTY RECORDS**

### ALAMEDA COUNTY:

#### Contaminated Sites

A listing of contaminated sites overseen by the Toxic Release Program (oil and groundwater contamination from chemical releases and spills) and the Leaking Underground Storage Tank Program (soil and ground water contamination from leaking petroleum USTs).

Date of Government Version: 04/05/2018 Date Data Arrived at EDR: 04/10/2018 Date Made Active in Reports: 06/14/2018

Number of Days to Update: 65

Source: Alameda County Environmental Health Services

Telephone: 510-567-6700 Last EDR Contact: 07/05/2018

Next Scheduled EDR Contact: 10/22/2018 Data Release Frequency: Semi-Annually

### **Underground Tanks**

Underground storage tank sites located in Alameda county.

Date of Government Version: 04/05/2018 Date Data Arrived at EDR: 04/10/2018 Date Made Active in Reports: 05/04/2018

Number of Days to Update: 24

Source: Alameda County Environmental Health Services

Telephone: 510-567-6700 Last EDR Contact: 07/05/2018

Next Scheduled EDR Contact: 04/24/2047 Data Release Frequency: Semi-Annually

### AMADOR COUNTY:

CUPA Facility List Cupa Facility List

> Date of Government Version: 03/31/2018 Date Data Arrived at EDR: 04/05/2018 Date Made Active in Reports: 06/14/2018

Number of Days to Update: 70

Source: Amador County Environmental Health

Telephone: 209-223-6439 Last EDR Contact: 06/14/2018

Next Scheduled EDR Contact: 09/17/2018 Data Release Frequency: Varies

### **BUTTE COUNTY:**

CUPA Facility Listing
Cupa facility list.

Date of Government Version: 04/21/2017 Date Data Arrived at EDR: 04/25/2017 Date Made Active in Reports: 08/09/2017

Number of Days to Update: 106

Source: Public Health Department Telephone: 530-538-7149 Last EDR Contact: 07/05/2018

Next Scheduled EDR Contact: 10/22/2018 Data Release Frequency: No Update Planned

### **CALVERAS COUNTY:**

CUPA Facility Listing
Cupa Facility Listing

Date of Government Version: 05/07/2018 Date Data Arrived at EDR: 05/09/2018 Date Made Active in Reports: 06/14/2018

Number of Days to Update: 36

Source: Calveras County Environmental Health

Telephone: 209-754-6399 Last EDR Contact: 06/25/2018

Next Scheduled EDR Contact: 10/08/2018 Data Release Frequency: Quarterly

#### COLUSA COUNTY:

I-106 TC5355743.2s Page GR-34

**CUPA Facility List** 

Cupa facility list.

Date of Government Version: 02/26/2018 Date Data Arrived at EDR: 03/01/2018 Date Made Active in Reports: 03/15/2018

Number of Days to Update: 14

Source: Health & Human Services Telephone: 530-458-0396 Last EDR Contact: 05/16/2018

Next Scheduled EDR Contact: 08/20/2018 Data Release Frequency: Semi-Annually

#### CONTRA COSTA COUNTY:

Site List

List includes sites from the underground tank, hazardous waste generator and business plan/2185 programs.

Date of Government Version: 02/22/2018 Date Data Arrived at EDR: 02/27/2018 Date Made Active in Reports: 04/16/2018

Number of Days to Update: 48

Source: Contra Costa Health Services Department

Telephone: 925-646-2286 Last EDR Contact: 04/30/2018

Next Scheduled EDR Contact: 08/13/2018 Data Release Frequency: Semi-Annually

## **DEL NORTE COUNTY:**

**CUPA Facility List** 

Cupa Facility list

Date of Government Version: 04/27/2018 Date Data Arrived at EDR: 05/02/2018 Date Made Active in Reports: 06/15/2018

Number of Days to Update: 44

Source: Del Norte County Environmental Health Division

Telephone: 707-465-0426 Last EDR Contact: 04/25/2018

Next Scheduled EDR Contact: 08/13/2018

Data Release Frequency: Varies

#### EL DORADO COUNTY:

**CUPA Facility List** 

CUPA facility list.

Date of Government Version: 03/05/2018 Date Data Arrived at EDR: 03/08/2018 Date Made Active in Reports: 04/16/2018

Number of Days to Update: 39

Source: El Dorado County Environmental Management Department

Telephone: 530-621-6623 Last EDR Contact: 04/30/2018

Next Scheduled EDR Contact: 08/13/2018 Data Release Frequency: Varies

## FRESNO COUNTY:

**CUPA Resources List** 

Certified Unified Program Agency. CUPA's are responsible for implementing a unified hazardous materials and hazardous waste management regulatory program. The agency provides oversight of businesses that deal with hazardous materials, operate underground storage tanks or aboveground storage tanks.

Date of Government Version: 03/01/2018 Date Data Arrived at EDR: 03/05/2018 Date Made Active in Reports: 03/14/2018

Number of Days to Update: 9

Source: Dept. of Community Health Telephone: 559-445-3271 Last EDR Contact: 06/26/2018

Next Scheduled EDR Contact: 10/15/2018 Data Release Frequency: Semi-Annually

## **GLENN COUNTY:**

I-107 TC5355743.2s Page GR-35

**CUPA Facility List** 

Cupa facility list

Date of Government Version: 01/22/2018 Date Data Arrived at EDR: 01/24/2018 Date Made Active in Reports: 03/14/2018

Number of Days to Update: 49

Source: Glenn County Air Pollution Control District

Telephone: 830-934-6500 Last EDR Contact: 04/18/2018

Next Scheduled EDR Contact: 08/06/2018

Data Release Frequency: Varies

**HUMBOLDT COUNTY:** 

**CUPA Facility List** CUPA facility list.

> Date of Government Version: 03/05/2018 Date Data Arrived at EDR: 03/08/2018 Date Made Active in Reports: 04/30/2018

Number of Days to Update: 53

Telephone: N/A

Last EDR Contact: 05/21/2018

Next Scheduled EDR Contact: 09/03/2018 Data Release Frequency: Semi-Annually

Source: Humboldt County Environmental Health

IMPERIAL COUNTY:

**CUPA Facility List** Cupa facility list.

> Date of Government Version: 04/23/2018 Date Data Arrived at EDR: 04/25/2018 Date Made Active in Reports: 06/14/2018

Number of Days to Update: 50

Source: San Diego Border Field Office

Telephone: 760-339-2777 Last EDR Contact: 04/18/2018

Next Scheduled EDR Contact: 08/06/2018

Data Release Frequency: Varies

INYO COUNTY:

**CUPA Facility List** Cupa facility list.

> Date of Government Version: 04/02/2018 Date Data Arrived at EDR: 04/03/2018 Date Made Active in Reports: 06/14/2018

Number of Days to Update: 72

Source: Invo County Environmental Health Services

Telephone: 760-878-0238 Last EDR Contact: 05/30/2018

Next Scheduled EDR Contact: 09/03/2018

Data Release Frequency: Varies

KERN COUNTY:

Underground Storage Tank Sites & Tank Listing Kern County Sites and Tanks Listing.

> Date of Government Version: 02/02/2018 Date Data Arrived at EDR: 02/02/2018 Date Made Active in Reports: 03/28/2018

Number of Days to Update: 54

Source: Kern County Environment Health Services Department

Telephone: 661-862-8700 Last EDR Contact: 05/02/2018

Next Scheduled EDR Contact: 08/20/2018 Data Release Frequency: Quarterly

KINGS COUNTY:

## **CUPA Facility List**

A listing of sites included in the county's Certified Unified Program Agency database. California's Secretary for Environmental Protection established the unified hazardous materials and hazardous waste regulatory program as required by chapter 6.11 of the California Health and Safety Code. The Unified Program consolidates the administration, permits, inspections, and enforcement activities.

Date of Government Version: 11/14/2017 Date Data Arrived at EDR: 11/17/2017 Date Made Active in Reports: 12/15/2017

Number of Days to Update: 28

Source: Kings County Department of Public Health

Telephone: 559-584-1411 Last EDR Contact: 05/16/2018

Next Scheduled EDR Contact: 09/03/2018 Data Release Frequency: Varies

## LAKE COUNTY:

CUPA Facility List Cupa facility list

> Date of Government Version: 05/09/2018 Date Data Arrived at EDR: 05/11/2018 Date Made Active in Reports: 06/14/2018

Number of Days to Update: 34

Source: Lake County Environmental Health

Telephone: 707-263-1164 Last EDR Contact: 04/16/2018

Next Scheduled EDR Contact: 07/30/2018 Data Release Frequency: Varies

## LASSEN COUNTY:

CUPA Facility List Cupa facility list

> Date of Government Version: 01/22/2018 Date Data Arrived at EDR: 01/24/2018 Date Made Active in Reports: 03/14/2018

Number of Days to Update: 49

Source: Lassen County Environmental Health

Telephone: 530-251-8528 Last EDR Contact: 04/18/2018

Next Scheduled EDR Contact: 08/06/2018 Data Release Frequency: Varies

## LOS ANGELES COUNTY:

## San Gabriel Valley Areas of Concern

San Gabriel Valley areas where VOC contamination is at or above the MCL as designated by region 9 EPA office.

Date of Government Version: 03/30/2009 Date Data Arrived at EDR: 03/31/2009 Date Made Active in Reports: 10/23/2009

Number of Days to Update: 206

Source: EPA Region 9 Telephone: 415-972-3178 Last EDR Contact: 06/13/2018

Next Scheduled EDR Contact: 10/01/2018 Data Release Frequency: No Update Planned

## HMS: Street Number List

Industrial Waste and Underground Storage Tank Sites.

Date of Government Version: 04/12/2018 Date Data Arrived at EDR: 04/16/2018 Date Made Active in Reports: 06/15/2018

Number of Days to Update: 60

Source: Department of Public Works

Telephone: 626-458-3517 Last EDR Contact: 07/05/2018

Next Scheduled EDR Contact: 10/22/2018 Data Release Frequency: Semi-Annually

#### List of Solid Waste Facilities

Solid Waste Facilities in Los Angeles County.

I-109 TC5355743.2s Page GR-37

Date of Government Version: 04/16/2018 Date Data Arrived at EDR: 04/17/2018 Date Made Active in Reports: 06/19/2018

Number of Days to Update: 63

Source: La County Department of Public Works

Telephone: 818-458-5185 Last EDR Contact: 04/17/2018

Next Scheduled EDR Contact: 07/30/2018 Data Release Frequency: Varies

## City of Los Angeles Landfills

Landfills owned and maintained by the City of Los Angeles.

Date of Government Version: 01/01/2018 Date Data Arrived at EDR: 05/01/2018 Date Made Active in Reports: 05/14/2018

Number of Days to Update: 13

Source: Engineering & Construction Division

Telephone: 213-473-7869 Last EDR Contact: 04/11/2018

Next Scheduled EDR Contact: 07/30/2018 Data Release Frequency: Varies

## Site Mitigation List

Industrial sites that have had some sort of spill or complaint.

Date of Government Version: 04/01/2018 Date Data Arrived at EDR: 04/17/2018 Date Made Active in Reports: 06/19/2018

Number of Days to Update: 63

Source: Community Health Services Telephone: 323-890-7806

Last EDR Contact: 04/17/2018

Next Scheduled EDR Contact: 07/30/2018 Data Release Frequency: Annually

## City of El Segundo Underground Storage Tank

Underground storage tank sites located in El Segundo city.

Date of Government Version: 01/21/2017 Date Data Arrived at EDR: 04/19/2017 Date Made Active in Reports: 05/10/2017

Number of Days to Update: 21

Source: City of El Segundo Fire Department

Telephone: 310-524-2236 Last EDR Contact: 04/11/2018

Next Scheduled EDR Contact: 07/30/2018 Data Release Frequency: Semi-Annually

## City of Long Beach Underground Storage Tank

Underground storage tank sites located in the city of Long Beach.

Date of Government Version: 03/09/2017 Date Data Arrived at EDR: 03/10/2017 Date Made Active in Reports: 05/03/2017

Number of Days to Update: 54

Source: City of Long Beach Fire Department

Telephone: 562-570-2563 Last EDR Contact: 04/18/2018

Next Scheduled EDR Contact: 08/06/2018 Data Release Frequency: Annually

## City of Torrance Underground Storage Tank

Underground storage tank sites located in the city of Torrance.

Date of Government Version: 01/04/2018 Date Data Arrived at EDR: 01/05/2018 Date Made Active in Reports: 01/18/2018

Number of Days to Update: 13

Source: City of Torrance Fire Department

Telephone: 310-618-2973 Last EDR Contact: 07/05/2018

Next Scheduled EDR Contact: 10/22/2018 Data Release Frequency: Semi-Annually

## MADERA COUNTY:

## **CUPA Facility List**

A listing of sites included in the county's Certified Unified Program Agency database. California's Secretary for Environmental Protection established the unified hazardous materials and hazardous waste regulatory program as required by chapter 6.11 of the California Health and Safety Code. The Unified Program consolidates the administration, permits, inspections, and enforcement activities.

I-110 TC5355743.2s Page GR-38

Date of Government Version: 02/21/2018 Date Data Arrived at EDR: 02/22/2018 Date Made Active in Reports: 04/03/2018

Number of Days to Update: 40

Source: Madera County Environmental Health

Telephone: 559-675-7823 Last EDR Contact: 05/16/2018

Next Scheduled EDR Contact: 09/03/2018

Data Release Frequency: Varies

## MARIN COUNTY:

Underground Storage Tank Sites

Currently permitted USTs in Marin County.

Date of Government Version: 03/30/2018 Date Data Arrived at EDR: 04/06/2018 Date Made Active in Reports: 05/04/2018

Number of Days to Update: 28

Source: Public Works Department Waste Management

Telephone: 415-473-6647

Last EDR Contact: 06/27/2018

Next Scheduled EDR Contact: 10/15/2018 Data Release Frequency: Semi-Annually

## MERCED COUNTY:

**CUPA Facility List** 

CUPA facility list.

Date of Government Version: 01/11/2018 Date Data Arrived at EDR: 01/12/2018 Date Made Active in Reports: 02/08/2018

Number of Days to Update: 27

Source: Merced County Environmental Health

Telephone: 209-381-1094 Last EDR Contact: 05/16/2018

Next Scheduled EDR Contact: 09/03/2018

Data Release Frequency: Varies

## MONO COUNTY:

**CUPA Facility List** 

**CUPA Facility List** 

Date of Government Version: 02/22/2018 Date Data Arrived at EDR: 02/27/2018 Date Made Active in Reports: 03/14/2018

Number of Days to Update: 15

Source: Mono County Health Department

Telephone: 760-932-5580 Last EDR Contact: 05/22/2018

Next Scheduled EDR Contact: 09/10/2018

Data Release Frequency: Varies

## MONTEREY COUNTY:

**CUPA Facility Listing** 

CUPA Program listing from the Environmental Health Division.

Date of Government Version: 03/27/2018 Date Data Arrived at EDR: 03/29/2018 Date Made Active in Reports: 04/16/2018

Number of Days to Update: 18

Source: Monterey County Health Department

Telephone: 831-796-1297 Last EDR Contact: 07/02/2018

Next Scheduled EDR Contact: 10/15/2018

Data Release Frequency: Varies

## NAPA COUNTY:

Sites With Reported Contamination

A listing of leaking underground storage tank sites located in Napa county.

I-111 TC5355743.2s Page GR-39

Date of Government Version: 01/09/2017 Date Data Arrived at EDR: 01/11/2017 Date Made Active in Reports: 03/02/2017

Number of Days to Update: 50

Source: Napa County Department of Environmental Management

Telephone: 707-253-4269 Last EDR Contact: 05/22/2018

Next Scheduled EDR Contact: 09/10/2018
Data Release Frequency: No Update Planned

Closed and Operating Underground Storage Tank Sites

Underground storage tank sites located in Napa county.

Date of Government Version: 02/22/2018 Date Data Arrived at EDR: 02/27/2018 Date Made Active in Reports: 03/29/2018

Number of Days to Update: 30

Source: Napa County Department of Environmental Management

Telephone: 707-253-4269 Last EDR Contact: 05/22/2018

Next Scheduled EDR Contact: 09/10/2018
Data Release Frequency: No Update Planned

**NEVADA COUNTY:** 

CUPA Facility List CUPA facility list.

> Date of Government Version: 04/24/2018 Date Data Arrived at EDR: 05/01/2018 Date Made Active in Reports: 06/15/2018

Number of Days to Update: 45

Source: Community Development Agency

Telephone: 530-265-1467 Last EDR Contact: 04/25/2018

Next Scheduled EDR Contact: 08/13/2018 Data Release Frequency: Varies

**ORANGE COUNTY:** 

List of Industrial Site Cleanups

Petroleum and non-petroleum spills.

Date of Government Version: 04/02/2018 Date Data Arrived at EDR: 05/11/2018 Date Made Active in Reports: 06/22/2018

Number of Days to Update: 42

Source: Health Care Agency Telephone: 714-834-3446 Last EDR Contact: 05/07/2018

Next Scheduled EDR Contact: 08/20/2018 Data Release Frequency: Annually

List of Underground Storage Tank Cleanups

Orange County Underground Storage Tank Cleanups (LUST).

Date of Government Version: 04/02/2018 Date Data Arrived at EDR: 05/11/2018 Date Made Active in Reports: 06/25/2018

Number of Days to Update: 45

Source: Health Care Agency Telephone: 714-834-3446 Last EDR Contact: 05/07/2018

Next Scheduled EDR Contact: 08/20/2018 Data Release Frequency: Quarterly

List of Underground Storage Tank Facilities

Orange County Underground Storage Tank Facilities (UST).

Date of Government Version: 01/02/2018 Date Data Arrived at EDR: 02/07/2018 Date Made Active in Reports: 03/28/2018

Number of Days to Update: 49

Source: Health Care Agency Telephone: 714-834-3446 Last EDR Contact: 05/08/2018

Next Scheduled EDR Contact: 08/20/2018 Data Release Frequency: Quarterly

PLACER COUNTY:

I-112 TC5355743.2s Page GR-40

#### Master List of Facilities

List includes aboveground tanks, underground tanks and cleanup sites.

Date of Government Version: 03/15/2018 Date Data Arrived at EDR: 03/19/2018 Date Made Active in Reports: 05/04/2018

Number of Days to Update: 46

Source: Placer County Health and Human Services

Telephone: 530-745-2363 Last EDR Contact: 05/31/2018

Next Scheduled EDR Contact: 09/17/2018 Data Release Frequency: Semi-Annually

## PLUMAS COUNTY:

#### **CUPA Facility List**

Plumas County CUPA Program facilities.

Date of Government Version: 01/22/2018 Date Data Arrived at EDR: 01/24/2018 Date Made Active in Reports: 03/15/2018

Number of Days to Update: 50

Source: Plumas County Environmental Health

Telephone: 530-283-6355 Last EDR Contact: 04/18/2018

Next Scheduled EDR Contact: 08/06/2018

Data Release Frequency: Varies

## RIVERSIDE COUNTY:

## Listing of Underground Tank Cleanup Sites

Riverside County Underground Storage Tank Cleanup Sites (LUST).

Date of Government Version: 04/05/2018 Date Data Arrived at EDR: 04/10/2018 Date Made Active in Reports: 05/04/2018

Number of Days to Update: 24

Source: Department of Environmental Health

Telephone: 951-358-5055 Last EDR Contact: 06/18/2018

Next Scheduled EDR Contact: 10/01/2018
Data Release Frequency: Quarterly

## Underground Storage Tank Tank List

Underground storage tank sites located in Riverside county.

Date of Government Version: 04/05/2018 Date Data Arrived at EDR: 04/10/2018 Date Made Active in Reports: 05/04/2018

Number of Days to Update: 24

Source: Department of Environmental Health

Telephone: 951-358-5055 Last EDR Contact: 06/18/2018

Next Scheduled EDR Contact: 10/01/2018 Data Release Frequency: Quarterly

## SACRAMENTO COUNTY:

#### Toxic Site Clean-Up List

List of sites where unauthorized releases of potentially hazardous materials have occurred.

Date of Government Version: 02/02/2018 Date Data Arrived at EDR: 04/04/2018 Date Made Active in Reports: 06/14/2018

Number of Days to Update: 71

Source: Sacramento County Environmental Management

Telephone: 916-875-8406 Last EDR Contact: 07/03/2018

Next Scheduled EDR Contact: 10/15/2018 Data Release Frequency: Quarterly

## Master Hazardous Materials Facility List

Any business that has hazardous materials on site - hazardous material storage sites, underground storage tanks, waste generators.

Date of Government Version: 02/02/2018 Date Data Arrived at EDR: 04/04/2018 Date Made Active in Reports: 06/19/2018

Number of Days to Update: 76

Source: Sacramento County Environmental Management

Telephone: 916-875-8406 Last EDR Contact: 07/03/2018

Next Scheduled EDR Contact: 10/15/2018 Data Release Frequency: Quarterly

## SAN BENITO COUNTY:

I-113 TC5355743.2s Page GR-41

**CUPA Facility List** 

Cupa facility list

Date of Government Version: 11/01/2017 Date Data Arrived at EDR: 11/03/2017 Date Made Active in Reports: 11/17/2017

Number of Days to Update: 14

Source: San Benito County Environmental Health

Telephone: N/A

Last EDR Contact: 05/16/2018

Next Scheduled EDR Contact: 08/20/2018 Data Release Frequency: Varies

## SAN BERNARDINO COUNTY:

#### Hazardous Material Permits

This listing includes underground storage tanks, medical waste handlers/generators, hazardous materials handlers, hazardous waste generators, and waste oil generators/handlers.

Date of Government Version: 04/09/2018 Date Data Arrived at EDR: 04/11/2018 Date Made Active in Reports: 06/19/2018

Number of Days to Update: 69

Source: San Bernardino County Fire Department Hazardous Materials Division

Telephone: 909-387-3041 Last EDR Contact: 04/06/2018

Next Scheduled EDR Contact: 08/20/2018 Data Release Frequency: Quarterly

## SAN DIEGO COUNTY:

## Hazardous Materials Management Division Database

The database includes: HE58 - This report contains the business name, site address, business phone number, establishment 'H' permit number, type of permit, and the business status. HE17 - In addition to providing the same information provided in the HE58 listing, HE17 provides inspection dates, violations received by the establishment, hazardous waste generated, the quantity, method of storage, treatment/disposal of waste and the hauler, and information on underground storage tanks. Unauthorized Release List - Includes a summary of environmental contamination cases in San Diego County (underground tank cases, non-tank cases, groundwater contamination, and soil contamination are included.)

Date of Government Version: 03/05/2018 Date Data Arrived at EDR: 03/07/2018 Date Made Active in Reports: 04/16/2018

Number of Days to Update: 40

Source: Hazardous Materials Management Division

Telephone: 619-338-2268 Last EDR Contact: 06/06/2018

Next Scheduled EDR Contact: 09/17/2018 Data Release Frequency: Quarterly

## Solid Waste Facilities

San Diego County Solid Waste Facilities.

Date of Government Version: 04/18/2018 Date Data Arrived at EDR: 04/24/2018 Date Made Active in Reports: 06/19/2018

Number of Days to Update: 56

Source: Department of Health Services

Telephone: 619-338-2209 Last EDR Contact: 04/18/2018

Next Scheduled EDR Contact: 08/06/2018 Data Release Frequency: Varies

## Local Oversight Program Listing

A listing of all LOP release sites that are or were under the County of San Diego's jurisdiction. Included are closed or transferred cases, open cases, and cases that did not have a case type indicated. The cases without a case type are mostly complaints; however, some of them could be LOP cases.

Date of Government Version: 04/18/2018 Date Data Arrived at EDR: 04/23/2018 Date Made Active in Reports: 05/04/2018

Number of Days to Update: 11

Source: Department of Environmental Health

Telephone: 858-505-6874 Last EDR Contact: 04/18/2018

Next Scheduled EDR Contact: 08/06/2018

Data Release Frequency: Varies

I-114 TC5355743.2s Page GR-42

## **Environmental Case Listing**

The listing contains all underground tank release cases and projects pertaining to properties contaminated with hazardous substances that are actively under review by the Site Assessment and Mitigation Program.

Date of Government Version: 03/23/2010 Date Data Arrived at EDR: 06/15/2010 Date Made Active in Reports: 07/09/2010

Number of Days to Update: 24

Source: San Diego County Department of Environmental Health

Telephone: 619-338-2371 Last EDR Contact: 05/31/2018

Next Scheduled EDR Contact: 09/17/2018

Data Release Frequency: No Update Planned

#### SAN FRANCISCO COUNTY:

## Local Oversite Facilities

A listing of leaking underground storage tank sites located in San Francisco county.

Date of Government Version: 09/19/2008 Date Data Arrived at EDR: 09/19/2008 Date Made Active in Reports: 09/29/2008

Number of Days to Update: 10

Source: Department Of Public Health San Francisco County

Telephone: 415-252-3920 Last EDR Contact: 05/02/2018

Next Scheduled EDR Contact: 08/20/2018 Data Release Frequency: Quarterly

#### **Underground Storage Tank Information**

Underground storage tank sites located in San Francisco county.

Date of Government Version: 11/02/2017 Date Data Arrived at EDR: 11/07/2017 Date Made Active in Reports: 12/19/2017

Number of Days to Update: 42

Source: Department of Public Health

Telephone: 415-252-3920 Last EDR Contact: 05/02/2018

Next Scheduled EDR Contact: 08/20/2018
Data Release Frequency: Quarterly

#### SAN JOAQUIN COUNTY:

#### San Joaquin Co. UST

A listing of underground storage tank locations in San Joaquin county.

Date of Government Version: 03/20/2018 Date Data Arrived at EDR: 03/22/2018 Date Made Active in Reports: 05/04/2018

Number of Days to Update: 43

ve in Reports: 05/04/2018 Last

Last EDR Contact: 06/14/2018

Telephone: N/A

Next Scheduled EDR Contact: 10/01/2018 Data Release Frequency: Semi-Annually

Source: Environmental Health Department

## SAN LUIS OBISPO COUNTY:

## **CUPA Facility List**

Cupa Facility List.

Date of Government Version: 11/16/2017 Date Data Arrived at EDR: 11/17/2017 Date Made Active in Reports: 12/18/2017

Number of Days to Update: 31

Source: San Luis Obispo County Public Health Department

Telephone: 805-781-5596 Last EDR Contact: 05/16/2018

Next Scheduled EDR Contact: 09/03/2018 Data Release Frequency: Varies

## SAN MATEO COUNTY:

## **Business Inventory**

List includes Hazardous Materials Business Plan, hazardous waste generators, and underground storage tanks.

I-115 TC5355743.2s Page GR-43

Date of Government Version: 03/14/2018 Date Data Arrived at EDR: 03/20/2018 Date Made Active in Reports: 05/04/2018

Number of Days to Update: 45

Source: San Mateo County Environmental Health Services Division

Telephone: 650-363-1921 Last EDR Contact: 06/06/2018

Next Scheduled EDR Contact: 09/24/2018 Data Release Frequency: Annually

## Fuel Leak List

A listing of leaking underground storage tank sites located in San Mateo county.

Date of Government Version: 03/15/2018 Date Data Arrived at EDR: 03/20/2018 Date Made Active in Reports: 05/04/2018

Number of Days to Update: 45

Source: San Mateo County Environmental Health Services Division

Telephone: 650-363-1921 Last EDR Contact: 06/06/2018

Next Scheduled EDR Contact: 09/24/2018 Data Release Frequency: Semi-Annually

#### SANTA BARBARA COUNTY:

## **CUPA Facility Listing**

CUPA Program Listing from the Environmental Health Services division.

Date of Government Version: 09/08/2011 Date Data Arrived at EDR: 09/09/2011 Date Made Active in Reports: 10/07/2011

Number of Days to Update: 28

Source: Santa Barbara County Public Health Department

Telephone: 805-686-8167 Last EDR Contact: 05/16/2018

Next Scheduled EDR Contact: 09/03/2018

Data Release Frequency: Varies

## SANTA CLARA COUNTY:

## Cupa Facility List

Cupa facility list

Date of Government Version: 02/20/2018 Date Data Arrived at EDR: 02/20/2018 Date Made Active in Reports: 03/19/2018

Number of Days to Update: 27

Source: Department of Environmental Health

Telephone: 408-918-1973 Last EDR Contact: 05/16/2018

Next Scheduled EDR Contact: 09/03/2018 Data Release Frequency: Varies

## HIST LUST - Fuel Leak Site Activity Report

A listing of open and closed leaking underground storage tanks. This listing is no longer updated by the county. Leaking underground storage tanks are now handled by the Department of Environmental Health.

Date of Government Version: 03/29/2005 Date Data Arrived at EDR: 03/30/2005 Date Made Active in Reports: 04/21/2005

Number of Days to Update: 22

Source: Santa Clara Valley Water District

Telephone: 408-265-2600 Last EDR Contact: 03/23/2009

Next Scheduled EDR Contact: 06/22/2009 Data Release Frequency: No Update Planned

## LOP Listing

A listing of leaking underground storage tanks located in Santa Clara county.

Date of Government Version: 03/03/2014 Date Data Arrived at EDR: 03/05/2014 Date Made Active in Reports: 03/18/2014

Number of Days to Update: 13

Source: Department of Environmental Health

Telephone: 408-918-3417 Last EDR Contact: 05/22/2018

Next Scheduled EDR Contact: 09/10/2018 Data Release Frequency: Annually

## Hazardous Material Facilities

Hazardous material facilities, including underground storage tank sites.

I-116 TC5355743.2s Page GR-44

Date of Government Version: 02/04/2018 Date Data Arrived at EDR: 02/06/2018 Date Made Active in Reports: 03/20/2018

Number of Days to Update: 42

Source: City of San Jose Fire Department

Telephone: 408-535-7694 Last EDR Contact: 05/16/2018

Next Scheduled EDR Contact: 08/20/2018 Data Release Frequency: Annually

## SANTA CRUZ COUNTY:

**CUPA Facility List** 

CUPA facility listing.

Date of Government Version: 01/21/2017 Date Data Arrived at EDR: 02/22/2017 Date Made Active in Reports: 05/23/2017

Number of Days to Update: 90

Source: Santa Cruz County Environmental Health

Telephone: 831-464-2761 Last EDR Contact: 05/16/2018

Last EDR Contact: 05/16/2018

Next Scheduled EDR Contact: 09/03/2018 Data Release Frequency: Varies

## SHASTA COUNTY:

**CUPA Facility List** 

Cupa Facility List.

Date of Government Version: 06/15/2017 Date Data Arrived at EDR: 06/19/2017 Date Made Active in Reports: 08/09/2017

Number of Days to Update: 51

Source: Shasta County Department of Resource Management

Telephone: 530-225-5789 Last EDR Contact: 05/16/2018

Next Scheduled EDR Contact: 09/03/2018 Data Release Frequency: Varies

## SOLANO COUNTY:

Leaking Underground Storage Tanks

A listing of leaking underground storage tank sites located in Solano county.

Date of Government Version: 03/08/2018 Date Data Arrived at EDR: 03/13/2018 Date Made Active in Reports: 05/04/2018

Number of Days to Update: 52

Source: Solano County Department of Environmental Management

Telephone: 707-784-6770 Last EDR Contact: 05/31/2018

Next Scheduled EDR Contact: 09/17/2018 Data Release Frequency: Quarterly

## **Underground Storage Tanks**

Underground storage tank sites located in Solano county.

Date of Government Version: 03/08/2018 Date Data Arrived at EDR: 03/13/2018 Date Made Active in Reports: 03/29/2018

Number of Days to Update: 16

Source: Solano County Department of Environmental Management

Telephone: 707-784-6770 Last EDR Contact: 05/31/2018

Next Scheduled EDR Contact: 09/17/2018 Data Release Frequency: Quarterly

## SONOMA COUNTY:

Cupa Facility List

Cupa Facility list

Date of Government Version: 03/01/2018 Date Data Arrived at EDR: 03/27/2018 Date Made Active in Reports: 04/16/2018

Number of Days to Update: 20

Source: County of Sonoma Fire & Emergency Services Department

Telephone: 707-565-1174 Last EDR Contact: 06/21/2018

Next Scheduled EDR Contact: 10/08/2018

Data Release Frequency: Varies

I-117 TC5355743.2s Page GR-45

Leaking Underground Storage Tank Sites

A listing of leaking underground storage tank sites located in Sonoma county.

Date of Government Version: 04/03/2018 Date Data Arrived at EDR: 04/06/2018 Date Made Active in Reports: 05/09/2018

Number of Days to Update: 33

Source: Department of Health Services

Telephone: 707-565-6565 Last EDR Contact: 06/21/2018

Next Scheduled EDR Contact: 10/08/2018 Data Release Frequency: Quarterly

## STANISLAUS COUNTY:

CUPA Facility List Cupa facility list

> Date of Government Version: 05/08/2018 Date Data Arrived at EDR: 05/11/2018 Date Made Active in Reports: 06/15/2018

Number of Days to Update: 35

Source: Stanislaus County Department of Ennvironmental Protection

Telephone: 209-525-6751 Last EDR Contact: 04/16/2018

Next Scheduled EDR Contact: 07/30/2018

Data Release Frequency: Varies

## SUTTER COUNTY:

**Underground Storage Tanks** 

Underground storage tank sites located in Sutter county.

Date of Government Version: 01/08/2018 Date Data Arrived at EDR: 03/01/2018 Date Made Active in Reports: 03/30/2018

Number of Days to Update: 29

Source: Sutter County Department of Agriculture

Telephone: 530-822-7500 Last EDR Contact: 05/31/2018

Next Scheduled EDR Contact: 09/17/2018 Data Release Frequency: Semi-Annually

#### TEHAMA COUNTY:

CUPA Facility List Cupa facilities

> Date of Government Version: 01/26/2018 Date Data Arrived at EDR: 02/02/2018 Date Made Active in Reports: 03/21/2018

Number of Days to Update: 47

Source: Tehama County Department of Environmental Health

Telephone: 530-527-8020 Last EDR Contact: 05/03/2018

Next Scheduled EDR Contact: 08/20/2018 Data Release Frequency: Varies

## TRINITY COUNTY:

CUPA Facility List Cupa facility list

> Date of Government Version: 04/23/2018 Date Data Arrived at EDR: 04/25/2018 Date Made Active in Reports: 06/15/2018

Number of Days to Update: 51

Source: Department of Toxic Substances Control

Telephone: 760-352-0381 Last EDR Contact: 04/18/2018

Next Scheduled EDR Contact: 08/06/2018

Data Release Frequency: Varies

## TULARE COUNTY:

I-118 TC5355743.2s Page GR-46

**CUPA Facility List** 

Cupa program facilities

Date of Government Version: 03/19/2018 Date Data Arrived at EDR: 03/22/2018 Date Made Active in Reports: 04/17/2018

Number of Days to Update: 26

Source: Tulare County Environmental Health Services Division

Telephone: 559-624-7400 Last EDR Contact: 07/02/2018

Next Scheduled EDR Contact: 08/20/2018 Data Release Frequency: Varies

TUOLUMNE COUNTY:

CUPA Facility List Cupa facility list

> Date of Government Version: 04/23/2018 Date Data Arrived at EDR: 04/25/2018 Date Made Active in Reports: 06/25/2018

Number of Days to Update: 61

Source: Divison of Environmental Health

Telephone: 209-533-5633 Last EDR Contact: 04/18/2018

Next Scheduled EDR Contact: 08/06/2018 Data Release Frequency: Varies

**VENTURA COUNTY:** 

Business Plan, Hazardous Waste Producers, and Operating Underground Tanks

The BWT list indicates by site address whether the Environmental Health Division has Business Plan (B), Waste Producer (W), and/or Underground Tank (T) information.

Date of Government Version: 03/26/2018 Date Data Arrived at EDR: 04/25/2018 Date Made Active in Reports: 06/22/2018

Number of Days to Update: 58

Source: Ventura County Environmental Health Division

Telephone: 805-654-2813 Last EDR Contact: 04/23/2018

Next Scheduled EDR Contact: 08/06/2018 Data Release Frequency: Quarterly

Inventory of Illegal Abandoned and Inactive Sites

Ventura County Inventory of Closed, Illegal Abandoned, and Inactive Sites.

Date of Government Version: 12/01/2011 Date Data Arrived at EDR: 12/01/2011 Date Made Active in Reports: 01/19/2012

Number of Days to Update: 49

Source: Environmental Health Division

Telephone: 805-654-2813 Last EDR Contact: 06/27/2018

Next Scheduled EDR Contact: 10/15/2018 Data Release Frequency: Annually

Listing of Underground Tank Cleanup Sites

Ventura County Underground Storage Tank Cleanup Sites (LUST).

Date of Government Version: 05/29/2008 Date Data Arrived at EDR: 06/24/2008 Date Made Active in Reports: 07/31/2008

Number of Days to Update: 37

Source: Environmental Health Division

Telephone: 805-654-2813 Last EDR Contact: 05/09/2018

Next Scheduled EDR Contact: 08/27/2018 Data Release Frequency: Quarterly

Medical Waste Program List

To protect public health and safety and the environment from potential exposure to disease causing agents, the Environmental Health Division Medical Waste Program regulates the generation, handling, storage, treatment and disposal of medical waste throughout the County.

Date of Government Version: 03/26/2018 Date Data Arrived at EDR: 04/25/2018 Date Made Active in Reports: 06/25/2018

Number of Days to Update: 61

Source: Ventura County Resource Management Agency

Telephone: 805-654-2813 Last EDR Contact: 04/23/2018

Next Scheduled EDR Contact: 08/06/2018 Data Release Frequency: Quarterly

I-119 TC5355743.2s Page GR-47

Underground Tank Closed Sites List

Ventura County Operating Underground Storage Tank Sites (UST)/Underground Tank Closed Sites List.

Date of Government Version: 02/28/2018 Date Data Arrived at EDR: 03/14/2018 Date Made Active in Reports: 03/30/2018

Number of Days to Update: 16

Source: Environmental Health Division

Telephone: 805-654-2813 Last EDR Contact: 06/13/2018

Next Scheduled EDR Contact: 09/24/2018 Data Release Frequency: Quarterly

#### YOLO COUNTY:

Underground Storage Tank Comprehensive Facility Report
Underground storage tank sites located in Yolo county.

Date of Government Version: 03/27/2018 Date Data Arrived at EDR: 04/03/2018 Date Made Active in Reports: 05/04/2018

Number of Days to Update: 31

Source: Yolo County Department of Health

Telephone: 530-666-8646 Last EDR Contact: 06/27/2018

Next Scheduled EDR Contact: 10/15/2018 Data Release Frequency: Annually

## YUBA COUNTY:

**CUPA Facility List** 

CUPA facility listing for Yuba County.

Date of Government Version: 05/10/2018 Date Data Arrived at EDR: 05/15/2018 Date Made Active in Reports: 06/15/2018

Number of Days to Update: 31

Source: Yuba County Environmental Health Department

Telephone: 530-749-7523 Last EDR Contact: 04/25/2018

Next Scheduled EDR Contact: 08/13/2018

Data Release Frequency: Varies

## OTHER DATABASE(S)

Depending on the geographic area covered by this report, the data provided in these specialty databases may or may not be complete. For example, the existence of wetlands information data in a specific report does not mean that all wetlands in the area covered by the report are included. Moreover, the absence of any reported wetlands information does not necessarily mean that wetlands do not exist in the area covered by the report.

CT MANIFEST: Hazardous Waste Manifest Data

Facility and manifest data. Manifest is a document that lists and tracks hazardous waste from the generator through transporters to a tsd facility.

Date of Government Version: 01/03/2018 Date Data Arrived at EDR: 02/14/2018 Date Made Active in Reports: 03/22/2018

Number of Days to Update: 36

Source: Department of Energy & Environmental Protection

Telephone: 860-424-3375 Last EDR Contact: 05/18/2018

Next Scheduled EDR Contact: 08/27/2018

Data Release Frequency: No Update Planned

NJ MANIFEST: Manifest Information

Hazardous waste manifest information.

Date of Government Version: 12/31/2016 Date Data Arrived at EDR: 04/11/2017 Date Made Active in Reports: 07/27/2017

Number of Days to Update: 107

Source: Department of Environmental Protection

Telephone: N/A

Last EDR Contact: 04/23/2018

Next Scheduled EDR Contact: 07/23/2018 Data Release Frequency: Annually

I-120 TC5355743.2s Page GR-48

NY MANIFEST: Facility and Manifest Data

Manifest is a document that lists and tracks hazardous waste from the generator through transporters to a TSD

acility.

Date of Government Version: 04/30/2018 Date Data Arrived at EDR: 05/03/2018 Date Made Active in Reports: 06/07/2018

Number of Days to Update: 35

Source: Department of Environmental Conservation

Telephone: 518-402-8651 Last EDR Contact: 05/03/2018

Next Scheduled EDR Contact: 08/13/2018 Data Release Frequency: Quarterly

PA MANIFEST: Manifest Information
Hazardous waste manifest information.

Date of Government Version: 12/31/2016 Date Data Arrived at EDR: 07/25/2017 Date Made Active in Reports: 09/25/2017

Number of Days to Update: 62

Source: Department of Environmental Protection

Telephone: 717-783-8990 Last EDR Contact: 04/12/2018

Next Scheduled EDR Contact: 07/30/2018 Data Release Frequency: Annually

RI MANIFEST: Manifest information Hazardous waste manifest information

> Date of Government Version: 12/31/2017 Date Data Arrived at EDR: 02/23/2018 Date Made Active in Reports: 04/09/2018

Number of Days to Update: 45

Source: Department of Environmental Management

Telephone: 401-222-2797 Last EDR Contact: 05/21/2018

Next Scheduled EDR Contact: 09/03/2018 Data Release Frequency: Annually

WI MANIFEST: Manifest Information
Hazardous waste manifest information.

Date of Government Version: 12/31/2016 Date Data Arrived at EDR: 04/13/2017 Date Made Active in Reports: 07/14/2017

Number of Days to Update: 92

Source: Department of Natural Resources

Telephone: N/A

Last EDR Contact: 06/11/2018

Next Scheduled EDR Contact: 09/24/2018 Data Release Frequency: Annually

## Oil/Gas Pipelines

Source: PennWell Corporation

Petroleum Bundle (Crude Oil, Refined Products, Petrochemicals, Gas Liquids (LPG/NGL), and Specialty Gases (Miscellaneous)) N = Natural Gas Bundle (Natural Gas, Gas Liquids (LPG/NGL), and Specialty Gases (Miscellaneous)). This map includes information copyrighted by PennWell Corporation. This information is provided on a best effort basis and PennWell Corporation does not guarantee its accuracy nor warrant its fitness for any particular purpose. Such information has been reprinted with the permission of PennWell.

#### Electric Power Transmission Line Data

Source: PennWell Corporation

This map includes information copyrighted by PennWell Corporation. This information is provided on a best effort basis and PennWell Corporation does not guarantee its accuracy nor warrant its fitness for any particular purpose. Such information has been reprinted with the permission of PennWell.

Sensitive Receptors: There are individuals deemed sensitive receptors due to their fragile immune systems and special sensitivity to environmental discharges. These sensitive receptors typically include the elderly, the sick, and children. While the location of all sensitive receptors cannot be determined, EDR indicates those buildings and facilities - schools, daycares, hospitals, medical centers, and nursing homes - where individuals who are sensitive receptors are likely to be located.

## AHA Hospitals:

Source: American Hospital Association, Inc.

Telephone: 312-280-5991

The database includes a listing of hospitals based on the American Hospital Association's annual survey of hospitals.

Medical Centers: Provider of Services Listing

Source: Centers for Medicare & Medicaid Services

Telephone: 410-786-3000

A listing of hospitals with Medicare provider number, produced by Centers of Medicare & Medicaid Services,

a federal agency within the U.S. Department of Health and Human Services.

I-121 TC5355743.2s Page GR-49

**Nursing Homes** 

Source: National Institutes of Health

Telephone: 301-594-6248

Information on Medicare and Medicaid certified nursing homes in the United States.

**Public Schools** 

Source: National Center for Education Statistics

Telephone: 202-502-7300

The National Center for Education Statistics' primary database on elementary

and secondary public education in the United States. It is a comprehensive, annual, national statistical database of all public elementary and secondary schools and school districts, which contains data that are

comparable across all states.

Private Schools

Source: National Center for Education Statistics

Telephone: 202-502-7300

The National Center for Education Statistics' primary database on private school locations in the United States.

Daycare Centers: Licensed Facilities
Source: Department of Social Services

Telephone: 916-657-4041

Flood Zone Data: This data was obtained from the Federal Emergency Management Agency (FEMA). It depicts 100-year and 500-year flood zones as defined by FEMA. It includes the National Flood Hazard Layer (NFHL) which incorporates Flood Insurance Rate Map (FIRM) data and Q3 data from FEMA in areas not covered by NFHL.

Source: FEMA

Telephone: 877-336-2627

Date of Government Version: 2003, 2015

NWI: National Wetlands Inventory. This data, available in select counties across the country, was obtained by EDR in 2002, 2005 and 2010 from the U.S. Fish and Wildlife Service.

State Wetlands Data: Wetland Inventory Source: Department of Fish & Game

Telephone: 916-445-0411

Current USGS 7.5 Minute Topographic Map Source: U.S. Geological Survey

## STREET AND ADDRESS INFORMATION

© 2015 TomTom North America, Inc. All rights reserved. This material is proprietary and the subject of copyright protection and other intellectual property rights owned by or licensed to Tele Atlas North America, Inc. The use of this material is subject to the terms of a license agreement. You will be held liable for any unauthorized copying or disclosure of this material.

I-122 TC5355743.2s Page GR-50

# **GEOCHECK®-PHYSICAL SETTING SOURCE ADDENDUM**

## **TARGET PROPERTY ADDRESS**

SERRANO ANAHEIM 6501-6513 SERRANO AVENUE ANAHEIM, CA 92807

## **TARGET PROPERTY COORDINATES**

Latitude (North): 33.831677 - 33° 49' 54.04" Longitude (West): 117.760087 - 117° 45' 36.31"

Universal Tranverse Mercator: Zone 11 UTM X (Meters): 429667.1 UTM Y (Meters): 3743558.8

Elevation: 796 ft. above sea level

## **USGS TOPOGRAPHIC MAP**

Target Property Map: 5641308 ORANGE, CA

Version Date: 2012

East Map: 5636465 BLACK STAR CANYON, CA

Version Date: 2012

EDR's GeoCheck Physical Setting Source Addendum is provided to assist the environmental professional in forming an opinion about the impact of potential contaminant migration.

Assessment of the impact of contaminant migration generally has two principal investigative components:

- 1. Groundwater flow direction, and
- 2. Groundwater flow velocity.

Groundwater flow direction may be impacted by surface topography, hydrology, hydrogeology, characteristics of the soil, and nearby wells. Groundwater flow velocity is generally impacted by the nature of the geologic strata.

## **GROUNDWATER FLOW DIRECTION INFORMATION**

Groundwater flow direction for a particular site is best determined by a qualified environmental professional using site-specific well data. If such data is not reasonably ascertainable, it may be necessary to rely on other sources of information, such as surface topographic information, hydrologic information, hydrogeologic data collected on nearby properties, and regional groundwater flow information (from deep aquifers).

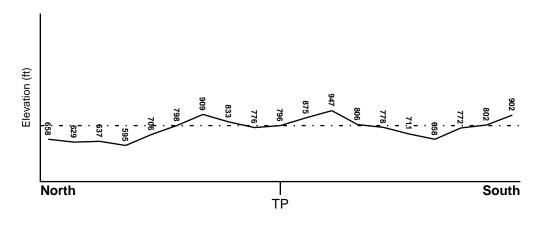
## **TOPOGRAPHIC INFORMATION**

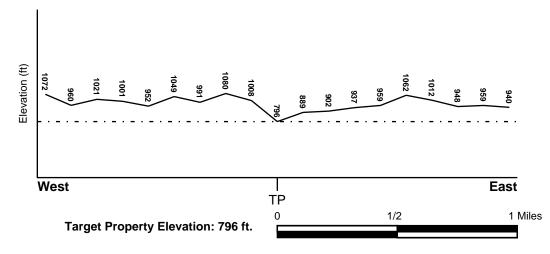
Surface topography may be indicative of the direction of surficial groundwater flow. This information can be used to assist the environmental professional in forming an opinion about the impact of nearby contaminated properties or, should contamination exist on the target property, what downgradient sites might be impacted.

## TARGET PROPERTY TOPOGRAPHY

General Topographic Gradient: General NE

## SURROUNDING TOPOGRAPHY: ELEVATION PROFILES





Source: Topography has been determined from the USGS 7.5' Digital Elevation Model and should be evaluated on a relative (not an absolute) basis. Relative elevation information between sites of close proximity should be field verified.

## HYDROLOGIC INFORMATION

Surface water can act as a hydrologic barrier to groundwater flow. Such hydrologic information can be used to assist the environmental professional in forming an opinion about the impact of nearby contaminated properties or, should contamination exist on the target property, what downgradient sites might be impacted.

Refer to the Physical Setting Source Map following this summary for hydrologic information (major waterways and bodies of water).

## **FEMA FLOOD ZONE**

Flood Plain Panel at Target Property FEMA Source Type

06059C0159J FEMA FIRM Flood data

Additional Panels in search area: FEMA Source Type

06059C0157J FEMA FIRM Flood data 06059C0180J FEMA FIRM Flood data

NATIONAL WETLAND INVENTORY

NWI Quad at Target Property Data Coverage

ORANGE YES - refer to the Overview Map and Detail Map

## HYDROGEOLOGIC INFORMATION

Hydrogeologic information obtained by installation of wells on a specific site can often be an indicator of groundwater flow direction in the immediate area. Such hydrogeologic information can be used to assist the environmental professional in forming an opinion about the impact of nearby contaminated properties or, should contamination exist on the target property, what downgradient sites might be impacted.

## Site-Specific Hydrogeological Data\*:

Search Radius: 1.25 miles Status: Not found

## **AQUIFLOW®**

Search Radius: 1.000 Mile.

EDR has developed the AQUIFLOW Information System to provide data on the general direction of groundwater flow at specific points. EDR has reviewed reports submitted by environmental professionals to regulatory authorities at select sites and has extracted the date of the report, groundwater flow direction as determined hydrogeologically, and the depth to water table.

LOCATION GENERAL DIRECTION

MAP ID FROM TP GROUNDWATER FLOW

Not Reported

## **GROUNDWATER FLOW VELOCITY INFORMATION**

Groundwater flow velocity information for a particular site is best determined by a qualified environmental professional using site specific geologic and soil strata data. If such data are not reasonably ascertainable, it may be necessary to rely on other sources of information, including geologic age identification, rock stratigraphic unit and soil characteristics data collected on nearby properties and regional soil information. In general, contaminant plumes move more quickly through sandy-gravelly types of soils than silty-clayey types of soils.

## GEOLOGIC INFORMATION IN GENERAL AREA OF TARGET PROPERTY

Geologic information can be used by the environmental professional in forming an opinion about the relative speed at which contaminant migration may be occurring.

## **ROCK STRATIGRAPHIC UNIT**

# **GEOLOGIC AGE IDENTIFICATION**

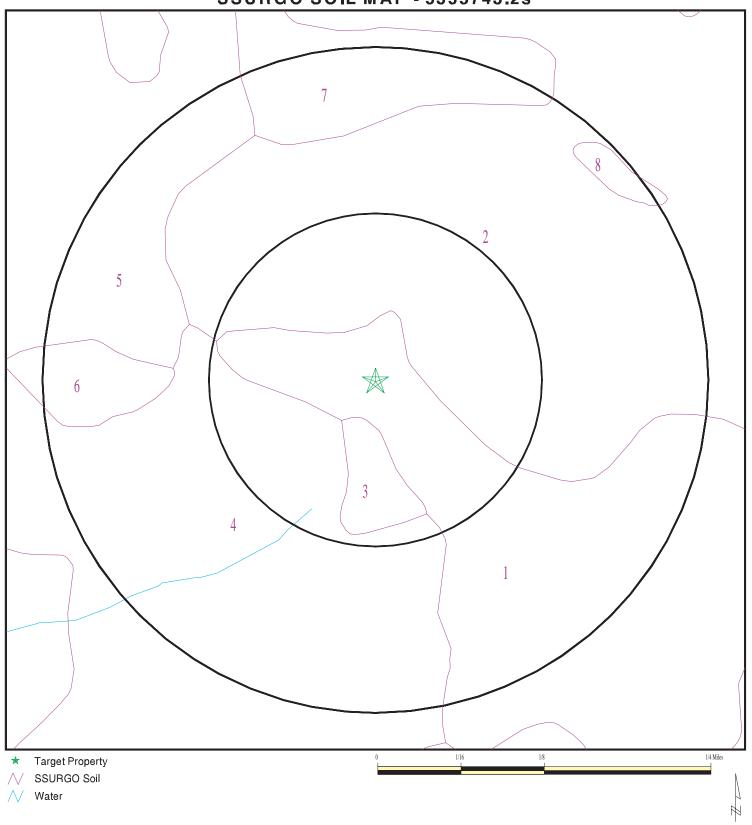
Era: Cenozoic Category: Stratifed Sequence

System: Tertiary Series: Eocene

Code: Te (decoded above as Era, System & Series)

Geologic Age and Rock Stratigraphic Unit Source: P.G. Schruben, R.E. Arndt and W.J. Bawiec, Geology of the Conterminous U.S. at 1:2,500,000 Scale - a digital representation of the 1974 P.B. King and H.M. Beikman Map, USGS Digital Data Series DDS - 11 (1994).

# SSURGO SOIL MAP - 5355743.2s



SITE NAME: Serrano Anaheim ADDRESS: 6501-6513 Serran

6501-6513 Serrano Avenue Anaheim CA 92807 33.831677 / 117.760087 LAT/LONG:

CLIENT: Leighton and Associates, Inc. CONTACT: Brynn Mcculloch
1-12HQUIRY#: 5355743.2s
DATE: July 09, 2018 4:52 pm

# DOMINANT SOIL COMPOSITION IN GENERAL AREA OF TARGET PROPERTY

The U.S. Department of Agriculture's (USDA) Soil Conservation Service (SCS) leads the National Cooperative Soil Survey (NCSS) and is responsible for collecting, storing, maintaining and distributing soil survey information for privately owned lands in the United States. A soil map in a soil survey is a representation of soil patterns in a landscape. The following information is based on Soil Conservation Service SSURGO data.

Soil Map ID: 1

Soil Component Name: ALO

Soil Surface Texture: clay

Hydrologic Group: Class D - Very slow infiltration rates. Soils are clayey, have a high

water table, or are shallow to an impervious layer.

Soil Drainage Class: Well drained

Hydric Status: Not hydric

Corrosion Potential - Uncoated Steel: High

Depth to Bedrock Min: > 0 inches

Depth to Watertable Min: > 0 inches

			Soil Layer	Information			
	Bou	ındary		Classi	Classification		
Layer	Upper	Lower	Soil Texture Class	AASHTO Group	Unified Soil	hydraulic conductivity micro m/sec	Soil Reaction (pH)
1	14 inches	22 inches	clay	Silt-Clay Materials (more than 35 pct. passing No. 200), Clayey Soils.	FINE-GRAINED SOILS, Silts and Clays (liquid limit less than 50%), Lean Clay	Max: 1.4 Min: 0.42	Max: 8.4 Min: 6.1
2	22 inches	25 inches	weathered bedrock	Not reported	Not reported	Max: 1.4 Min: 0	Max: Min:
3	0 inches	14 inches	clay	Silt-Clay Materials (more than 35 pct. passing No. 200), Clayey Soils.	FINE-GRAINED SOILS, Silts and Clays (liquid limit 50% or more), Fat Clay.	Max: 1.4 Min: 0.42	Max: 8.4 Min: 6.1

## Soil Map ID: 2

Soil Component Name: CIENEBA

Soil Surface Texture: sandy loam

Hydrologic Group: Class C - Slow infiltration rates. Soils with layers impeding downward

movement of water, or soils with moderately fine or fine textures.

Soil Drainage Class: Somewhat excessively drained

Hydric Status: Not hydric

Corrosion Potential - Uncoated Steel: Low

Depth to Bedrock Min: > 0 inches

Depth to Watertable Min: > 0 inches

	Soil Layer Information								
	Boundary			Classit	fication	Saturated hydraulic			
Layer	Upper	er Lower Soil Texture Class AASHTO Group Unified Soil		conductivity micro m/sec					
1	0 inches	7 inches	sandy loam	Silt-Clay Materials (more than 35 pct. passing No. 200), Silty Soils.	FINE-GRAINED SOILS, Silts and Clays (liquid limit less than 50%), silt.	Max: 42 Min: 14	Max: 7.3 Min: 5.6		
2	7 inches	11 inches	weathered bedrock	Not reported	Not reported	Max: 0.42 Min: 0	Max: Min:		

Soil Map ID: 3

Soil Component Name: BALCOM

Soil Surface Texture: clay loam

Hydrologic Group: Class B - Moderate infiltration rates. Deep and moderately deep,

moderately well and well drained soils with moderately coarse

textures.

> 0 inches

Soil Drainage Class: Well drained

Hydric Status: Not hydric

Depth to Watertable Min:

Corrosion Potential - Uncoated Steel: Moderate

Depth to Bedrock Min: > 0 inches

**Soil Layer Information** Saturated Classification **Boundary** hydraulic conductivity Soil Reaction (pH) Upper Lower Soil Texture Class **AASHTO Group Unified Soil** Layer micro m/sec 0 inches Max: 4 Max: 8.4 1 33 inches clay loam Not reported Not reported

Min: 1.4

Min: 7.9

Soil Layer Information							
	Boundary			Classif	Saturated bydraulic	Saturated hydraulic	
Layer	Upper	Lower	Soil Texture Class	AASHTO Group	Unified Soil		Soil Reaction (pH)
2	33 inches	38 inches	weathered bedrock	Not reported	Not reported	Max: Min:	Max: Min:

Soil Map ID: 4

Soil Component Name: CALLEGUAS

Soil Surface Texture: clay loam

Hydrologic Group: Class D - Very slow infiltration rates. Soils are clayey, have a high

water table, or are shallow to an impervious layer.

Soil Drainage Class: Well drained

Hydric Status: Not hydric

Corrosion Potential - Uncoated Steel: High

Depth to Bedrock Min: > 0 inches

Depth to Watertable Min: > 0 inches

Soil Layer Information								
	Bou	ındary		Classit	fication	Saturated hydraulic		
Layer	Upper	Lower	Soil Texture Class	AASHTO Group	Unified Soil	conductivity micro m/sec	Soil Reaction (pH)	
1	0 inches	14 inches	clay loam	Silt-Clay Materials (more than 35 pct. passing No. 200), Silty Soils.	FINE-GRAINED SOILS, Silts and Clays (liquid limit less than 50%), Lean Clay	Max: 14 Min: 4	Max: 8.4 Min: 7.9	
2	14 inches	18 inches	weathered bedrock	Not reported	Not reported	Max: 1.4 Min: 0	Max: Min:	

# Soil Map ID: 5

Soil Component Name: BOSANKO

Soil Surface Texture: clay

Hydrologic Group: Class D - Very slow infiltration rates. Soils are clayey, have a high

water table, or are shallow to an impervious layer.

Soil Drainage Class: Well drained

Hydric Status: Not hydric

Corrosion Potential - Uncoated Steel: High

Depth to Bedrock Min: > 0 inches

Depth to Watertable Min: > 0 inches

						Saturated	
	Bou	ındary		Classi	fication	hydraulic	
Layer	Upper	Lower	Soil Texture Class	AASHTO Group	Unified Soil	conductivity micro m/sec	Soil Reaction (pH)
1	0 inches	20 inches	clay	Silt-Clay Materials (more than 35 pct. passing No. 200), Clayey Soils.	FINE-GRAINED SOILS, Silts and Clays (liquid limit 50% or more), Fat Clay.	Max: 1.4 Min: 0.42	Max: 8.4 Min: 6.1
2	20 inches	31 inches	clay	Silt-Clay Materials (more than 35 pct. passing No. 200), Clayey Soils.	FINE-GRAINED SOILS, Silts and Clays (liquid limit 50% or more), Fat Clay.	Max: 1.4 Min: 0.42	Max: 8.4 Min: 6.1
3	31 inches	35 inches	weathered bedrock	Not reported	Not reported	Max: 0.42 Min: 0	Max: Min:

## Soil Map ID: 6

Soil Component Name: ALO

Soil Surface Texture: clay

Hydrologic Group: Class D - Very slow infiltration rates. Soils are clayey, have a high

water table, or are shallow to an impervious layer.

Soil Drainage Class: Well drained

Hydric Status: Not hydric

Corrosion Potential - Uncoated Steel: High

Depth to Bedrock Min: > 0 inches

Depth to Watertable Min: > 0 inches

			Soil Layer	Information			
	Bou	ındary		Classi	fication	Saturated hydraulic	
Layer	Upper	Lower	Soil Texture Class	AASHTO Group	Unified Soil	conductivity micro m/sec	Soil Reaction (pH)
1	0 inches	14 inches	clay	Silt-Clay Materials (more than 35 pct. passing No. 200), Clayey Soils.	FINE-GRAINED SOILS, Silts and Clays (liquid limit 50% or more), Fat Clay.	Max: 1.4 Min: 0.42	Max: 8.4 Min: 6.1
2	14 inches	22 inches	clay	Silt-Clay Materials (more than 35 pct. passing No. 200), Clayey Soils.	FINE-GRAINED SOILS, Silts and Clays (liquid limit 50% or more), Fat Clay.	Max: 1.4 Min: 0.42	Max: 8.4 Min: 6.1
3	22 inches	25 inches	weathered bedrock	Not reported	Not reported	Max: 1.4 Min: 0	Max: Min:

# Soil Map ID: 7

Soil Component Name: SOPER

Soil Surface Texture: loam

Hydrologic Group: Class C - Slow infiltration rates. Soils with layers impeding downward

movement of water, or soils with moderately fine or fine textures.

Soil Drainage Class: Well drained

Hydric Status: Not hydric

Corrosion Potential - Uncoated Steel: Moderate

Depth to Bedrock Min: > 0 inches

Depth to Watertable Min: > 0 inches

Soil Layer Information								
	Boundary			Classi	fication	Saturated hydraulic		
Layer	Upper	Lower	Soil Texture Class	AASHTO Group	Unified Soil		Soil Reaction (pH)	
1	0 inches	9 inches	loam	Not reported	Not reported	Max: 14 Min: 4	Max: 7.3 Min: 6.1	

	Soil Layer Information							
	Boui	ndary		Classif	ication	Saturated hydraulic		
Layer	Upper	Lower	Soil Texture Class	ass AASHTO Group Unified Soil conductive			J CON INCACHON	
2	9 inches	29 inches	gravelly clay loam	Not reported	Not reported	Max: 4 Min: 1.4	Max: 7.8 Min: 6.1	
3	29 inches	33 inches	weathered bedrock	Not reported	Not reported	Max: Min:	Max: Min:	

Soil Map ID: 8

Soil Component Name: **CIENEBA** Soil Surface Texture: sandy loam

Class C - Slow infiltration rates. Soils with layers impeding downward movement of water, or soils with moderately fine or fine textures. Hydrologic Group:

Soil Drainage Class: Somewhat excessively drained

Hydric Status: Not hydric

Corrosion Potential - Uncoated Steel: Low

Depth to Bedrock Min: > 0 inches

Depth to Watertable Min: > 0 inches

	Soil Layer Information								
	Boundary			Classi	fication	Saturated hydraulic			
Layer	Upper	Lower	Soil Texture Class	AASHTO Group	Unified Soil	conductivity Soil Reaction (pH)			
1	0 inches	7 inches	sandy loam	Silt-Clay Materials (more than 35 pct. passing No. 200), Silty Soils.	FINE-GRAINED SOILS, Silts and Clays (liquid limit less than 50%), silt.	Max: 42 Min: 14	Max: 7.3 Min: 5.1		
2	7 inches	11 inches	weathered bedrock	Not reported	Not reported	Max: 0.42 Min: 0	Max: Min:		

## **LOCAL / REGIONAL WATER AGENCY RECORDS**

EDR Local/Regional Water Agency records provide water well information to assist the environmental professional in assessing sources that may impact ground water flow direction, and in forming an opinion about the impact of contaminant migration on nearby drinking water wells.

## WELL SEARCH DISTANCE INFORMATION

DATABASE SEARCH DISTANCE (miles)

Federal USGS 1.000

Federal FRDS PWS Nearest PWS within 0.001 miles

State Database 1.000

FEDERAL USGS WELL INFORMATION

LOCATION

MAP ID WELL ID FROM TP

No Wells Found

FEDERAL FRDS PUBLIC WATER SUPPLY SYSTEM INFORMATION

LOCATION MAP ID WELL ID FROM TP

No PWS System Found

Note: PWS System location is not always the same as well location.

STATE DATABASE WELL INFORMATION

LOCATION MAP ID WELL ID FROM TP

No Wells Found

OTHER STATE DATABASE INFORMATION

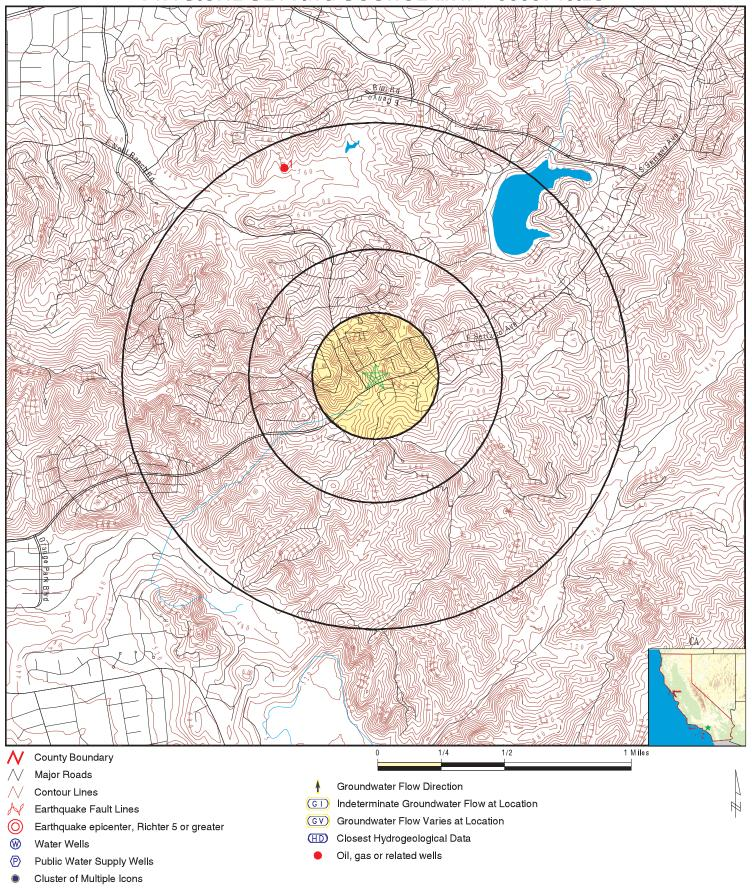
STATE OIL/GAS WELL INFORMATION

LOCATION MAP ID WELL ID FROM TP

1 CAOG11000217665 1/2 - 1 Mile NNW

TC5355743.2s Page A-12

# PHYSICAL SETTING SOURCE MAP - 5355743.2s



SITE NAME: Serrano Anaheim ADDRESS:

6501-6513 Serrano Avenue Anaheim CA 92807 LAT/LONG: 33.831677 / 117.760087

CLIENT: Leighton and Associates, Inc. CONTACT: Brynn Mcculloch

3|A|QUIRY #: 5355743.2s DATE: July 09, 201

July 09, 2018 4:52 pm

# **GEOCHECK®-PHYSICAL SETTING SOURCE MAP FINDINGS**

Map ID Direction Distance

istance Database EDR ID Number

1 NNW OIL\_GAS CAOG11000217665 1/2 - 1 Mile

District nun: 1 Api number: 05900853
Blm well: N Redrill can: Not Reported

Dryhole: Y Well status: F

Operator name: Aeco Corporation
County name: Orange Fieldname: Any Field

Area name: Any Area Section: 12
Township: 04S Range: 09W

Base meridian: SB Elevation: Not Reported Gissourcec: hud

Comments: Not Reported
Leasename: Nohl-Bixby Wellnumber: 1

Epawell: N Hydraulica: N

Confidenti: N Spuddate: Not Reported Welldeptha: 0

Welldeptha: 0
Redrillfoo: 0

Abandonedd: Not Reported Completion: Not Reported Directiona: Unknown Gissymbol: PDH

Site id: CAOG11000217665 Gissymbol: PDH

# GEOCHECK®- PHYSICAL SETTING SOURCE MAP FINDINGS RADON

# AREA RADON INFORMATION

State Database: CA Radon

Radon Test Results

Zipcode	Num Tests	> 4 pCi/L
	<del></del>	
92807	56	5

Federal EPA Radon Zone for ORANGE County: 3

Note: Zone 1 indoor average level > 4 pCi/L.

: Zone 2 indoor average level >= 2 pCi/L and <= 4 pCi/L.

: Zone 3 indoor average level < 2 pCi/L.

Federal Area Radon Information for ORANGE COUNTY, CA

Number of sites tested: 30

Area	Average Activity	% <4 pCi/L	% 4-20 pCi/L	% >20 pCi/L
Living Area - 1st Floor	0.763 pCi/L	100%	0%	0%
Living Area - 2nd Floor	Not Reported	Not Reported	Not Reported	Not Reported
Basement	Not Reported	Not Reported	Not Reported	Not Reported

# PHYSICAL SETTING SOURCE RECORDS SEARCHED

## **TOPOGRAPHIC INFORMATION**

USGS 7.5' Digital Elevation Model (DEM)

Source: United States Geologic Survey

EDR acquired the USGS 7.5' Digital Elevation Model in 2002 and updated it in 2006. The 7.5 minute DEM corresponds to the USGS 1:24,000- and 1:25,000-scale topographic quadrangle maps. The DEM provides elevation data with consistent elevation units and projection.

Current USGS 7.5 Minute Topographic Map Source: U.S. Geological Survey

## HYDROLOGIC INFORMATION

Flood Zone Data: This data was obtained from the Federal Emergency Management Agency (FEMA). It depicts 100-year and 500-year flood zones as defined by FEMA. It includes the National Flood Hazard Layer (NFHL) which incorporates Flood Insurance Rate Map (FIRM) data and Q3 data from FEMA in areas not covered by NFHL.

Source: FEMA

Telephone: 877-336-2627

Date of Government Version: 2003, 2015

NWI: National Wetlands Inventory. This data, available in select counties across the country, was obtained by EDR in 2002, 2005 and 2010 from the U.S. Fish and Wildlife Service.

State Wetlands Data: Wetland Inventory Source: Department of Fish & Game

Telephone: 916-445-0411

## HYDROGEOLOGIC INFORMATION

AQUIFLOW<sup>R</sup> Information System

Source: EDR proprietary database of groundwater flow information

EDR has developed the AQUIFLOW Information System (AIS) to provide data on the general direction of groundwater flow at specific points. EDR has reviewed reports submitted to regulatory authorities at select sites and has extracted the date of the report, hydrogeologically determined groundwater flow direction and depth to water table information.

## **GEOLOGIC INFORMATION**

Geologic Age and Rock Stratigraphic Unit

Source: P.G. Schruben, R.E. Arndt and W.J. Bawiec, Geology of the Conterminous U.S. at 1:2,500,000 Scale - A digital representation of the 1974 P.B. King and H.M. Beikman Map, USGS Digital Data Series DDS - 11 (1994).

STATSGO: State Soil Geographic Database

Source: Department of Agriculture, Natural Resources Conservation Service (NRCS)

The U.S. Department of Agriculture's (USDA) Natural Resources Conservation Service (NRCS) leads the national Conservation Soil Survey (NCSS) and is responsible for collecting, storing, maintaining and distributing soil survey information for privately owned lands in the United States. A soil map in a soil survey is a representation of soil patterns in a landscape. Soil maps for STATSGO are compiled by generalizing more detailed (SSURGO) soil survey maps.

SSURGO: Soil Survey Geographic Database

Source: Department of Agriculture, Natural Resources Conservation Service (NRCS)

Telephone: 800-672-5559

SSURGO is the most detailed level of mapping done by the Natural Resources Conservation Service, mapping scales generally range from 1:12,000 to 1:63,360. Field mapping methods using national standards are used to construct the soil maps in the Soil Survey Geographic (SSURGO) database. SSURGO digitizing duplicates the original soil survey maps. This level of mapping is designed for use by landowners, townships and county natural resource planning and management.

# PHYSICAL SETTING SOURCE RECORDS SEARCHED

## LOCAL / REGIONAL WATER AGENCY RECORDS

## FEDERAL WATER WELLS

PWS: Public Water Systems

Source: EPA/Office of Drinking Water

Telephone: 202-564-3750

Public Water System data from the Federal Reporting Data System. A PWS is any water system which provides water to at least 25 people for at least 60 days annually. PWSs provide water from wells, rivers and other sources.

PWS ENF: Public Water Systems Violation and Enforcement Data

Source: EPA/Office of Drinking Water

Telephone: 202-564-3750

Violation and Enforcement data for Public Water Systems from the Safe Drinking Water Information System (SDWIS) after August 1995. Prior to August 1995, the data came from the Federal Reporting Data System (FRDS).

USGS Water Wells: USGS National Water Inventory System (NWIS)

This database contains descriptive information on sites where the USGS collects or has collected data on surface water and/or groundwater. The groundwater data includes information on wells, springs, and other sources of groundwater.

#### STATE RECORDS

Water Well Database

Source: Department of Water Resources

Telephone: 916-651-9648

California Drinking Water Quality Database Source: Department of Public Health

Telephone: 916-324-2319

The database includes all drinking water compliance and special studies monitoring for the state of California since 1984. It consists of over 3,200,000 individual analyses along with well and water system information.

## OTHER STATE DATABASE INFORMATION

California Oil and Gas Well Locations Source: Department of Conservation

Telephone: 916-323-1779

Oil and Gas well locations in the state.

## RADON

State Database: CA Radon

Source: Department of Health Services

Telephone: 916-324-2208 Radon Database for California

Area Radon Information

Source: USGS

Telephone: 703-356-4020

The National Radon Database has been developed by the U.S. Environmental Protection Agency

(USEPA) and is a compilation of the EPA/State Residential Radon Survey and the National Residential Radon Survey. The study covers the years 1986 - 1992. Where necessary data has been supplemented by information collected at

private sources such as universities and research institutions.

EPA Radon Zones Source: EPA

Telephone: 703-356-4020

Sections 307 & 309 of IRAA directed EPA to list and identify areas of U.S. with the potential for elevated indoor

radon levels.

# PHYSICAL SETTING SOURCE RECORDS SEARCHED

## OTHER

Airport Landing Facilities: Private and public use landing facilities

Source: Federal Aviation Administration, 800-457-6656

Epicenters: World earthquake epicenters, Richter 5 or greater

Source: Department of Commerce, National Oceanic and Atmospheric Administration

California Earthquake Fault Lines: The fault lines displayed on EDR's Topographic map are digitized quaternary fault lines, prepared in 1975 by the United State Geological Survey. Additional information (also from 1975) regarding activity at specific fault lines comes from California's Preliminary Fault Activity Map prepared by the California Division of Mines and Geology.

## STREET AND ADDRESS INFORMATION

© 2015 TomTom North America, Inc. All rights reserved. This material is proprietary and the subject of copyright protection and other intellectual property rights owned by or licensed to Tele Atlas North America, Inc. The use of this material is subject to the terms of a license agreement. You will be held liable for any unauthorized copying or disclosure of this material.

**Serrano Anaheim** 

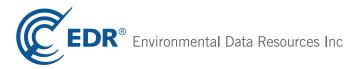
6501-6513 Serrano Avenue Anaheim, CA 92807

Inquiry Number: 5355743.2s

September 21, 2018

# **EDR Vapor Encroachment Screen**

**Prepared using EDR's Vapor Encroachment Worksheet** 



# **TABLE OF CONTENTS**

SECTION	PAGI
Executive Summary	ES1
Primary Map	2
Secondary Map	3
Map Findings	4
Record Sources and Currency	GR-1

# **Thank you for your business.** Please contact EDR at 1-800-352-0050 with any questions or comments.

## **Disclaimer - Copyright and Trademark Notice**

The EDR Vapor Encroachment Worksheet enables EDR's customers to make certain online modifications that effects maps, text and calculations contained in this Report. As a result, maps, text and calculations contained in this Report may have been so modified. EDR has not taken any action to verify any such modifications, and this report and the findings set forth herein must be read in light of this fact. Environmental Data Resources shall not be responsible for any customer's decision to include or not include in any final report any records determined to be within the relevant minimum search distances.

This report contains information obtained from a variety of public and other sources reasonably available to Environmental Data Resources, Inc. It cannot be concluded from this Report that coverage information for the target and surrounding properties does not exist from other sources. NO WARRANTY EXPRESSED OR IMPLIED, IS MADE WHATSOEVER IN CONNECTION WITH THIS REPORT. ENVIRONMENTAL DATA RESOURCES, INC. SPECIFICALLY DISCLAIMS THE MAKING OF ANYSUCH WARRANTIES, INCLUDING WITHOUT LIMITATION, MERCHANTABILITY OR FITNESS FOR A PARTICULAR USE OR PURPOSE. ALL RISK IS ASSUMED BY THE USER. IN NO EVENT SHALL ENVIRONMENTAL DATA RESOURCES, INC. BE LIABLE TO ANYONE, WHETHER ARISING OUT OF ERRORS OR OMISSIONS, NEGLIGENCE, ACCIDENT OR ANY OTHER CAUSE, FOR ANY LOSS OR DAMAGE, INCLUDING, WITHOUT LIMITATION, SPECIAL, INCIDENTAL, CONSEQUENTIAL, OR EXEMPLARY DAMAGES.ANY LIABILITY ON THE PART OF ENVIRONMENTAL DATA RESOURCES, INC. IS STRICTLY LIMITED TO A REFUND OF THE AMOUNT PAID FOR THIS REPORT. Purchaser accepts this report "AS IS". Any analyses, estimates, ratings, or risk codes provided in this report are provided for illustrative purposes only, and are not intended to provide, nor should they be interpreted as providing any facts regarding, or rediction or forecast of, any environmental risk for any property. Only a Phase I Environmental Site Assessment performed by an environmental professional can produce information regarding the environmental risk for any property. Additionally, the

Copyright 2018 by Environmental Data Resources, Inc. All rights reserved. Reproduction in any media or format, in whole or in part, of any report or map of Environmental Data Resources, Inc., or its affiliates, is prohibited without prior written permission.

information provided in this Report is not to be construed as legal advice.

EDR and its logos (including Sanborn and Sanborn Map) are trademarks of Environmental Data Resources, Inc. or its affiliates. All other trademarks used herein are the property of their respective owners.

A search of available environmental records was conducted by EDR. The report was designed to assist parties seeking to meet the search requirements of the ASTM Standard Practice for Assessment of Vapor Encroachment into Structures on Property Involved in Real Estate Transactions (E 2600).

STANDARD ENVIRONMENTAL RECORDS	Default Area of Concern (Miles)*	property	1/10	> 1/10
Federal NPL site list	1.0	0	0	0
Federal Delisted NPL site list	1.0	0	0	0
Federal CERCLIS list	0.5	0	0	0
Federal CERCLIS NFRAP site list	0.5	0	0	0
Federal RCRA CORRACTS facilities list	1.0	0	0	0
Federal RCRA non-CORRACTS TSD facilities list	0.5	0	0	0
Federal RCRA generators list	0.25	0	0	0
Federal institutional controls / engineering controls registries	0.5	0	0	0
Federal ERNS list	0.001	0	0	-
State- and tribal - equivalent NPL	1.0	0	0	0
State- and tribal - equivalent CERCLIS	1.0	0	0	0
State and tribal landfill and/or solid waste disposal site lists	0.5	0	0	0
State and tribal leaking storage tank lists	0.5	0	0	0
State and tribal registered storage tank lists	0.25	0	0	0
State and tribal institutional control / engineering control registries	not searched	-	-	-
State and tribal voluntary cleanup sites	0.5	0	0	0
State and tribal Brownfields sites	0.5	0	0	0

### ADDITIONAL ENVIRONMENTAL RECORDS

Local Brownfield lists	0.5	0	0	0
		0	-	-
Local Lists of Landfill / Solid Waste Disposal Sites	0.5	0	0	0
Local Lists of Hazardous waste / Contaminated Sites	1.0	0	0	0
Local Lists of Registered Storage Tanks	0.25	0	0	0
Local Land Records	0.5	0	0	0
Records of Emergency Release Reports	0.5	0	0	0
Other Ascertainable Records	1.0	0	0	0
	II .			

### **EDR HIGH RISK HISTORICAL RECORDS**

EDR Exclusive Records	1.0	0	0	0
Exclusive Recovered Govt. Archives	0.001	0	0	-

### **EDR RECOVERED GOVERNMENT ARCHIVES**

EDR Exclusive Records	1.0	0	0	0
Exclusive Recovered Govt. Archives	0.001	0	0	-

<sup>\*</sup>The Default Area of Concern may be adjusted by the environmental professional using experience and professional judgement. Each category may include several databases, and each database may have a different distance. A list of individual databases is provided at the back of this report.

### TARGET PROPERTY INFORMATION

### **ADDRESS**

SERRANO ANAHEIM 6501-6513 SERRANO AVENUE ANAHEIM, CA 92807

### **COORDINATES**

Latitude (North): 33.831677 - 33° 49′ 54.03534″ Longitude (West): 117.760087 - 117° 45′ 36.309814″

Elevation: 796 ft. above sea level

## SEARCH RESULTS

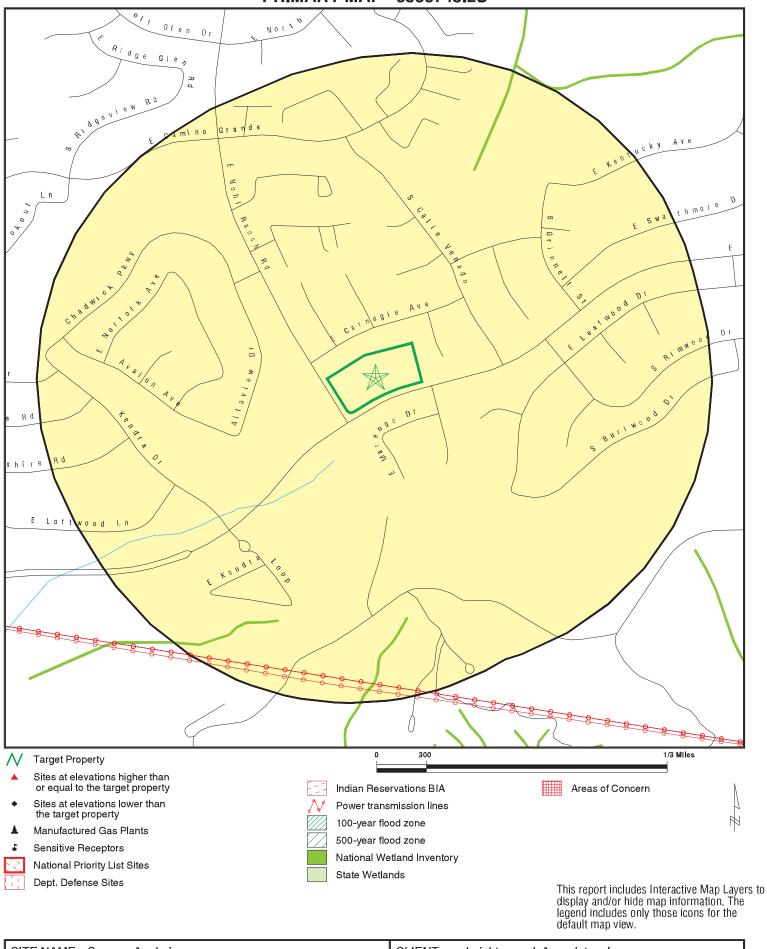
Not Reported

Unmappable (orphan) sites are not considered in the foregoing analysis.

## STANDARD ENVIRONMENTAL RECORDS

<u>Name</u>	Address	Dist/Dir	Map ID	Page
Not Reported				
ADDITIONAL ENVIRONMENTAL RECORDS				
Name	Address	Dist/Dir	Map ID	Page
Not Reported				
EDR HIGH RISK HISTORICAL RECORDS				
Name	Address	Dist/Dir	Map ID	Page
Not Reported				
EDR RECOVERED GOVERNMENT ARCHIVES				
Name	Address	<u>Dist/Dir</u>	Map ID	Page

## **PRIMARY MAP - 5355743.2S**



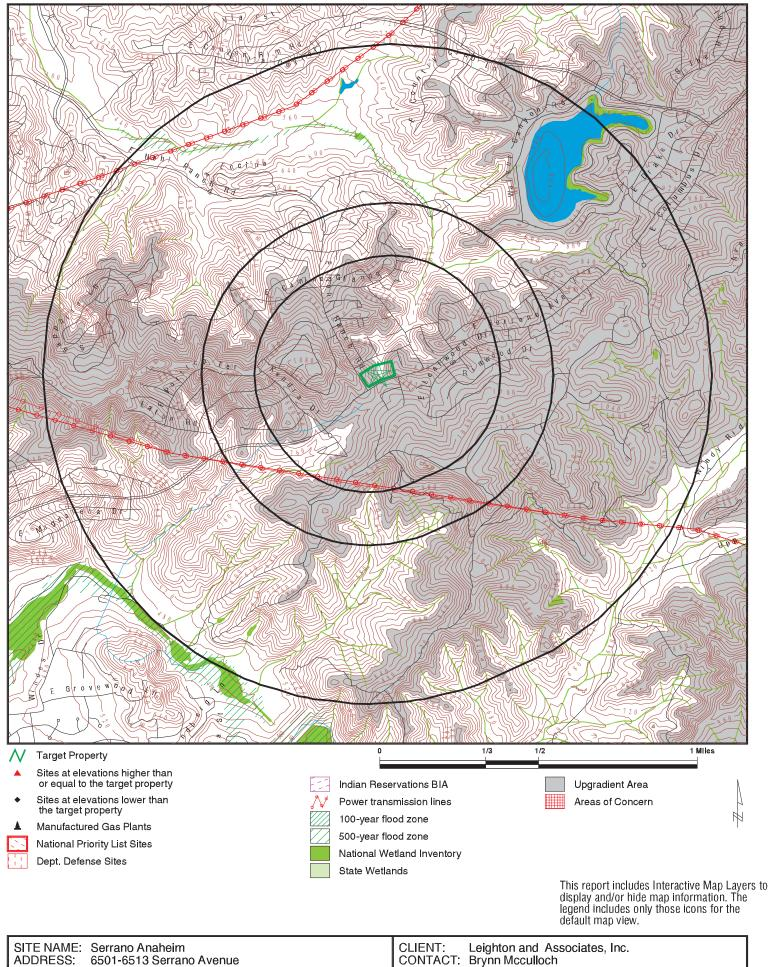
SITE NAME: Serrano Anaheim ADDRESS: 6501-6513 Serrano Avenue

Anaheim CA 92807 LAT/LONG: 33.831677 / 117.760087 CLIENT: Leighton and Associates, Inc. CONTACT: Brynn Mcculloch

I-14HQUIRY#: 5355743.2s DATE: July 09, 2018 4:51 pm

Copyright © 2018 EDR, Inc. © 2015 TomTom Rel. 2015.

### **SECONDARY MAP - 5355743.2S**



ADDRESS: 6501-6513 Serrano Avenue Anaheim CA 92807

AlaQUIRY #: 5355743.2s DATE: July 09, 201 LAT/LONG: 33.831677 / 117.760087 July 09, 2018 4:50 pm

### MAP FINDINGS

### **LEGEND**

FACILITY NAME FACILITY ADDRESS, CITY, ST, ZIP  EDR SITE ID NUMBER			
♦ MAP ID#	Direction Distance Range Relative Elevation	(Distance feet / miles) Feet Above Sea Level	ASTM 2600 Record Sources found in this report. Each database searched has been assigned to one or more categories. For detailed information about categorization, see the section of the report Records Searched and Currency.
Worksheet:  Comments:  Comments may be accomments may be accomments.	dded on the online Vapor Encro	oachment Worksheet.	

DATABASE ACRONYM: Applicable categories (A hoverbox with database description).

St Acronym	Full Name	Government Agency	Gov Date	Arvl. Date	Active Date
ENVIRONMENTAL RECORDS					
Federal NPL site list US NPL US Proposed NPL US NPL LIENS	National Priority List Proposed National Priority List Sites Federal Superfund Liens	EPA EPA EPA	05/13/2018 05/13/2018 10/15/1991	05/30/2018 05/30/2018 02/02/1994	06/22/2018 06/22/2018 03/30/1994
Federal CERCLIS list US SEMS	Superfund Enterprise Management System	EPA	05/18/2018	05/30/2018	06/22/2018
Federal RCRA CORRACTS facilities II. US CORRACTS	ist Corrective Action Report	EPA	03/01/2018	03/28/2018	06/22/2018
Federal RCRA TSD facilities list US RCRA-TSDF	RCRA - Treatment, Storage and Disposal	Environmental Protection Agency	03/01/2018	03/28/2018	06/22/2018
Federal RCRA generators list US RCRA-LQG US RCRA-SQG US RCRA-CESQG	RCRA - Large Quantity Generators RCRA - Small Quantity Generators RCRA - Conditionally Exempt Small Quantity Generators	Environmental Protection Agency Environmental Protection Agency Environmental Protection Agency	03/01/2018 03/01/2018 03/01/2018	03/28/2018 03/28/2018 03/28/2018	06/22/2018 06/22/2018 06/22/2018
Federal institutional controls / engine US LUCIS US US ENG CONTROLS US US INST CONTROL	Land Use Control Information System Engineering Controls Sites List Sites with Institutional Controls	Department of the Navy Environmental Protection Agency Environmental Protection Agency	02/16/2018 02/13/2018 02/13/2018	02/22/2018 02/27/2018 02/27/2018	05/11/2018 05/11/2018 05/11/2018
Federal ERNS list US ERNS	Emergency Response Notification System	National Response Center, United States Coast	03/19/2018	03/27/2018	06/08/2018
State and tribal - equivalent NPL CA RESPONSE	State Response Sites	Department of Toxic Substances Control	04/30/2018	05/02/2018	06/22/2018
State and tribal - equivalent CERCLIS CA ENVIROSTOR	EnviroStor Database	Department of Toxic Substances Control	04/30/2018	05/02/2018	06/22/2018
State and tribal landfill / solid waste of CA SWF/LF (SWIS)	lisposal Solid Waste Information System	Department of Resources Recycling and Recover	05/14/2018	05/16/2018	06/22/2018
State and tribal leaking storage tank of CA LUST REG 1 CA LUST REG 9 CA LUST CA LUST REG 5 CA LUST REG 8 CA LUST REG 2 CA LUST REG 6V	Active Toxic Site Investigation Leaking Underground Storage Tank Report Leaking Underground Fuel Tank Report (GEOTRACKER) Leaking Underground Storage Tank Database Leaking Underground Storage Tanks Fuel Leak List Leaking Underground Storage Tank Case Listing	California Regional Water Quality Control Boa California Regional Water Quality Control Boa State Water Resources Control Board California Regional Water Quality Control Boa California Regional Water Quality Control Boa California Regional Water Quality Control Boa California Regional Water Quality Control Boa	02/01/2001 03/01/2001 03/12/2018 07/01/2008 02/14/2005 09/30/2004 06/07/2005	02/28/2001 04/23/2001 03/14/2018 07/22/2008 02/15/2005 10/20/2004 06/07/2005	03/29/2001 05/21/2001 03/21/2018 07/31/2008 03/28/2005 11/19/2004 06/29/2005

St	Acronym	Full Name	Government Agency	Gov Date	Arvl. Date	Active Date
CA	LUST REG 3	Leaking Underground Storage Tank Database	California Regional Water Quality Control Boa	05/19/2003	05/19/2003	06/02/2003
CA	LUST REG 6L	Leaking Underground Storage Tank Case Listing	California Regional Water Quality Control Boa	09/09/2003	09/10/2003	10/07/2003
CA	LUST REG 4	Underground Storage Tank Leak List	California Regional Water Quality Control Boa	09/07/2004	09/07/2004	10/12/2004
CA	LUST REG 7	Leaking Underground Storage Tank Case Listing	California Regional Water Quality Control Boa	02/26/2004	02/26/2004	03/24/2004
US	INDIAN LUST R10	Leaking Underground Storage Tanks on Indian Land	EPA Region 10	10/24/2017	01/23/2018	04/13/2018
US	INDIAN LUST R9	Leaking Underground Storage Tanks on Indian Land	Environmental Protection Agency	09/30/2017	01/23/2018	04/13/2018
US	INDIAN LUST R8	Leaking Underground Storage Tanks on Indian Land	EPA Region 8	10/12/2017	01/23/2018	04/13/2018
US	INDIAN LUST R7	Leaking Underground Storage Tanks on Indian Land	EPA Region 7	10/12/2017	01/23/2018	04/13/2018
US	INDIAN LUST R6	Leaking Underground Storage Tanks on Indian Land	EPA Region 6	01/06/2018	01/23/2018	04/13/2018
US	INDIAN LUST R4	Leaking Underground Storage Tanks on Indian Land	EPA Region 4	10/14/2017	01/23/2018	04/13/2018
US	INDIAN LUST R1	Leaking Underground Storage Tanks on Indian Land	EPA Region 1	10/14/2017	01/23/2018	04/13/2018
US	INDIAN LUST R5	Leaking Underground Storage Tanks on Indian Land	EPA, Region 5	10/16/2017	01/23/2018	04/13/2018
CA	CPS-SLIC	Statewide SLIC Cases (GEOTRACKER)	State Water Resources Control Board	03/12/2018	03/14/2018	03/21/2018
CA	SLIC REG 1	Active Toxic Site Investigations	California Regional Water Quality Control Boa	04/03/2003	04/07/2003	04/25/2003
CA	SLIC REG 2	Spills, Leaks, Investigation & Cleanup Cost Recovery Listing	Regional Water Quality Control Board San Fran	09/30/2004	10/20/2004	11/19/2004
CA	SLIC REG 3	Spills, Leaks, Investigation & Cleanup Cost Recovery Listing	California Regional Water Quality Control Boa	05/18/2006	05/18/2006	06/15/2006
CA	SLIC REG 4	Spills, Leaks, Investigation & Cleanup Cost Recovery Listing	Region Water Quality Control Board Los Angele	11/17/2004	11/18/2004	01/04/2005
CA	SLIC REG 5	Spills, Leaks, Investigation & Cleanup Cost Recovery Listing	Regional Water Quality Control Board Central	04/01/2005	04/05/2005	04/21/2005
CA	SLIC REG 6V	Spills, Leaks, Investigation & Cleanup Cost Recovery Listing	Regional Water Quality Control Board, Victorv	05/24/2005	05/25/2005	06/16/2005
CA	SLIC REG 6L	SLIC Sites	California Regional Water Quality Control Boa	09/07/2004	09/07/2004	10/12/2004
CA	SLIC REG 7	SLIC List	California Regional Quality Control Board, Co	11/24/2004	11/29/2004	01/04/2005
CA	SLIC REG 8	Spills, Leaks, Investigation & Cleanup Cost Recovery Listing	California Region Water Quality Control Board	04/03/2008	04/03/2008	04/14/2008
CA	SLIC REG 9	Spills, Leaks, Investigation & Cleanup Cost Recovery Listing	California Regional Water Quality Control Boa	09/10/2007	09/11/2007	09/28/2007
Stat	te and tribal registered storage tar	nk lists				
CA	UST	Active UST Facilities	SWRCB	03/12/2018	03/14/2018	03/29/2018
CA	UST CLOSURE	Proposed Closure of Underground Storage Tank (UST) Cases	State Water Resources Control Board	03/08/2018	03/14/2018	05/04/2018
CA	MILITARY UST SITES	Military UST Sites (GEOTRACKER)	State Water Resources Control Board	03/12/2018	03/14/2018	05/04/2018
CA	UST MENDOCINO	Mendocino County UST Database	Department of Public Health	02/28/2018	03/01/2018	03/28/2018
CA	AST	Aboveground Petroleum Storage Tank Facilities	California Environmental Protection Agency	07/06/2016	07/12/2016	09/19/2016
US	INDIAN UST R8	Underground Storage Tanks on Indian Land	EPA Region 8	10/12/2017	01/23/2018	04/13/2018
US	INDIAN UST R1	Underground Storage Tanks on Indian Land	EPA, Region 1	10/14/2017	01/23/2018	04/13/2018
US	INDIAN UST R6	Underground Storage Tanks on Indian Land	EPA Region 6	04/24/2017	07/27/2017	12/08/2017
US	INDIAN UST R7	Underground Storage Tanks on Indian Land	EPA Region 7	01/13/2018	01/23/2018	04/13/2018
US	INDIAN UST R5	Underground Storage Tanks on Indian Land	EPA Region 5	10/16/2017	01/23/2018	04/13/2018
US	INDIAN UST R10	Underground Storage Tanks on Indian Land	EPA Region 10	10/24/2017	01/23/2018	04/13/2018
US	INDIAN UST R4	Underground Storage Tanks on Indian Land	EPA Region 4	10/14/2017	01/23/2018	04/13/2018
US	INDIAN UST R9	Underground Storage Tanks on Indian Land	EPA Region 9	09/30/2017	01/23/2018	04/13/2018
US	FEMA UST	Underground Storage Tank Listing	FEMA	05/15/2017	05/30/2017	10/13/2017

St	Acronym	Full Name	Government Agency	Gov Date	Arvl. Date	Active Date
	•		- Community		7 W 7 W <b>2</b> W 10	
	te and tribal voluntary cleanup sit					
CA		Voluntary Cleanup Program Properties	Department of Toxic Substances Control	04/30/2018	05/02/2018	06/22/2018
US	INDIAN VCP R1	Voluntary Cleanup Priority Listing	EPA, Region 1	07/27/2015	09/29/2015	02/18/2016
US	INDIAN VCP R7	Voluntary Cleanup Priority Lisitng	EPA, Region 7	03/20/2008	04/22/2008	05/19/2008
Sta	te and tribal Brownfields sites					
CA	BROWNFIELDS	Considered Brownfieds Sites Listing	State Water Resources Control Board	03/26/2018	03/27/2018	05/04/2018
Oth	er Records					
US	CONSENT	Superfund (CERCLA) Consent Decrees	Department of Justice, Consent Decree Library	03/31/2018	04/16/2018	06/29/2018
US	ROD	Records Of Decision	EPA	05/13/2018	05/30/2018	06/29/2018
US	LIENS 2	CERCLA Lien Information	Environmental Protection Agency	05/13/2018	05/30/2018	06/29/2018
CA	HIST CAL-SITES	Calsites Database	Department of Toxic Substance Control	08/08/2005	08/03/2006	08/24/2006
US	DEBRIS REGION 9	Torres Martinez Reservation Illegal Dump Site Locations	EPA, Region 9	01/12/2009	05/07/2009	09/21/2009
CA	SWRCY	Recycler Database	Department of Conservation	03/12/2018	03/14/2018	05/04/2018
CA	CA FID UST	Facility Inventory Database	California Environmental Protection Agency	10/31/1994	09/05/1995	09/29/1995
CA	HIST UST	Hazardous Substance Storage Container Database	State Water Resources Control Board	10/15/1990	01/25/1991	02/12/1991
CA	SAN FRANCISCO AST	Aboveground Storage Tank Site Listing	San Francisco County Department of Public Hea	04/19/2018	04/24/2018	05/04/2018
CA	SWEEPS UST	SWEEPS UST Listing	State Water Resources Control Board	06/01/1994	07/07/2005	08/11/2005
US	LEAD SMELTER 2	Lead Smelter Sites	American Journal of Public Health	04/05/2001	10/27/2010	12/02/2010
US	LEAD SMELTER 1	Lead Smelter Sites	Environmental Protection Agency	05/13/2018	05/30/2018	06/29/2018
US	2020 COR ACTION	2020 Corrective Action Program List	Environmental Protection Agency	04/22/2013	03/03/2015	03/09/2015
US	PCB TRANSFORMER	PCB Transformer Registration Database	Environmental Protection Agency	05/24/2017	11/30/2017	12/15/2017
US	FUSRAP	Formerly Utilized Sites Remedial Action Program	Department of Energy	12/23/2016	12/27/2016	02/17/2017
US	EPA WATCH LIST	EPA WATCH LIST	Environmental Protection Agency	08/30/2013	03/21/2014	06/17/2014
US	US FIN ASSUR	Financial Assurance Information	Environmental Protection Agency	03/01/2018	03/27/2018	06/22/2018
US	US AIRS MINOR	Air Facility System Data	EPA	10/12/2016	10/26/2016	02/03/2017
US	US AIRS (AFS)	Aerometric Information Retrieval System Facility Subsystem (	EPA	10/12/2016	10/26/2016	02/03/2017
US	COAL ASH DÓE	Steam-Electric Plant Operation Data	Department of Energy	12/31/2005	08/07/2009	10/22/2009
US	COAL ASH EPA	Coal Combustion Residues Surface Impoundments List	Environmental Protection Agency	07/01/2014	09/10/2014	10/20/2014
US	SCRD DRYCLEANERS	State Coalition for Remediation of Drycleaners Listing	Environmental Protection Agency	01/01/2017	02/03/2017	04/07/2017
US	US HIST CDL	National Clandestine Laboratory Register	Drug Enforcement Administration	02/22/2018	03/01/2018	05/11/2018
US	Delisted NPL	National Priority List Deletions	EPĂ	05/13/2018	05/30/2018	06/22/2018
US	SEMS-ARCHIVE	Superfund Enterprise Management System Archive	EPA	05/18/2018	05/30/2018	06/22/2018
US	RCRA NonGen / NLR	RCRA - Non Generators / No Longer Regulated	Environmental Protection Agency	03/01/2018	03/28/2018	06/22/2018
US	HMIRS	Hazardous Materials Information Reporting System	U.S. Department of Transportation	03/26/2018	03/27/2018	06/08/2018
US	DOT OPS	Incident and Accident Data	Department of Transporation, Office of Pipeli	07/31/2012	08/07/2012	09/18/2012
US	US CDL	Clandestine Drug Labs	Drug Enforcement Administration	02/22/2018	03/01/2018	05/11/2018
US	US BROWNFIELDS	A Listing of Brownfields Sites	Environmental Protection Agency	03/19/2018	03/21/2018	06/08/2018
US	DOD	Department of Defense Sites	USGS	12/31/2005	11/10/2006	01/11/2007
US	FEDLAND	Federal and Indian Lands	U.S. Geological Survey	12/31/2005	02/06/2006	01/11/2007
US	FUDS	Formerly Used Defense Sites	U.S. Army Corps of Engineers	01/31/2015	07/08/2015	10/13/2015
US	UMTRA	Uranium Mill Tailings Sites	Department of Energy	06/23/2017		11/03/2017
US	ODI	Open Dump Inventory	Environmental Protection Agency	06/30/1985	08/09/2004	09/17/2004
US	US MINES	Mines Master Index File	Department of Labor, Mine Safety and Health A	05/03/2018	05/31/2018	06/29/2018
US		Ferrous and Nonferrous Metal Mines Database Listing	USGS	12/05/2005	02/29/2008	04/18/2008
		s.id . io.iio.io.ao iiio.a. iiiiioo balabaoo Lioliiig		, 0 3, _ 0 00	32,23,2000	5 ., . C, <b>L</b> 000

St	Acronym	Full Name	Government Agency	Gov Date	Arvl. Date	Active Date
US	US MINES 3	Active Mines & Mineral Plants Database Listing	USGS	04/14/2011	06/08/2011	09/13/2011
US	PRP	Potentially Responsible Parties	EPA	10/25/2013	10/17/2014	10/20/2014
US	TRIS	Toxic Chemical Release Inventory System	EPA	12/31/2016	01/10/2018	01/12/2018
US	TSCA	Toxic Substances Control Act	EPA	12/31/2016	06/21/2017	01/05/2018
US	FTTS	FIFRA/ TSCA Tracking System - FIFRA (Federal Insecticide, Fu	EPA/Office of Prevention, Pesticides and Toxi	04/09/2009	04/16/2009	05/11/2009
US	FTTS INSP	FIFRA/ TSCA Tracking System - FIFRA (Federal Insecticide, Fu	EPA	04/09/2009	04/16/2009	05/11/2009
US	HIST FTTS	FIFRA/TSCA Tracking System Administrative Case Listing	Environmental Protection Agency	10/19/2006	03/01/2007	04/10/2007
US	HIST FTTS INSP	FIFRA/TSCA Tracking System Inspection & Enforcement Case Lis	Environmental Protection Agency	10/19/2006	03/01/2007	04/10/2007
US	SSTS	Section 7 Tracking Systems	EPA	12/31/2009	12/10/2010	02/25/2011
US	ICIS	Integrated Compliance Information System	Environmental Protection Agency	11/18/2016	11/23/2016	02/10/2017
US	PADS	PCB Activity Database System	EPA	06/01/2017	06/09/2017	10/13/2017
US	MLTS	Material Licensing Tracking System	Nuclear Regulatory Commission	08/30/2016	09/08/2016	10/21/2016
US	RADINFO	Radiation Information Database	Environmental Protection Agency	04/03/2018	04/05/2018	06/29/2018
US	FINDS	Facility Index System/Facility Registry System	EPA	02/21/2018	02/23/2018	03/23/2018
US	RAATS	RCRA Administrative Action Tracking System	EPA	04/17/1995	07/03/1995	08/07/1995
US	RMP	Risk Management Plans	Environmental Protection Agency	11/02/2017	11/17/2017	12/08/2017
US	BRS	Biennial Reporting System	EPA/NTIS	12/31/2015	02/22/2017	09/28/2017
US	PWS	Public Water System Data	EPA	12/17/2013	01/09/2014	10/15/2014
US	INDIAN RESERV	Indian Reservations	USGS	12/31/2014	07/14/2015	01/10/2017
US	INDIAN ODI	Report on the Status of Open Dumps on Indian Lands	Environmental Protection Agency	12/31/1998	12/03/2007	01/24/2008
CA	CA BOND EXP. PLAN	Bond Expenditure Plan	Department of Health Services	01/01/1989	07/27/1994	08/02/1994
CA	CDL	Clandestine Drug Labs	Department of Toxic Substances Control	06/30/2017	08/18/2017	09/21/2017
CA	CHMIRS	California Hazardous Material Incident Report System	Office of Emergency Services	04/06/2018	04/24/2018	06/14/2018
CA	CORTESE	"Cortese" Hazardous Waste & Substances Sites List	CAL EPA/Office of Emergency Information	03/26/2018	03/27/2018	05/04/2018
CA	CUPA SAN FRANCISCO CO	CUPA SAN FRANCISCO CO	San Francisco County Department of Environmen	04/20/2018	04/24/2018	05/04/2018
CA	CUPA LIVERMORE-PLEASANTON		Livermore-Pleasanton Fire Department	04/03/2018	05/07/2018	06/15/2018
CA	DEED	Deed Restriction Listing	DTSC and SWRCB	02/08/2018	02/08/2018	02/08/2018
CA	DRYCLEAN SOUTH COAST	DRYCLEAN SOUTH COAST	South Coast Air Quality Management District	03/16/2018	03/20/2018	05/04/2018
CA	DRYCLEAN AVAQMD	DRYCLEAN AVAQMD	Antelope Valley Air Quality Management Distri	03/08/2018	03/20/2018	05/04/2018
CA	DRYCLEANERS	Cleaner Facilities	Department of Toxic Substance Control	03/27/2018	03/29/2018	05/04/2018
CA	EMI	Emissions Inventory Data	California Air Resources Board	12/31/2015	03/21/2017	08/15/2017
CA	ENF	Enforcement Action Listing	State Water Resoruces Control Board	04/18/2018	04/24/2018	07/06/2018
CA	Financial Assurance 1	Financial Assurance Information Listing	Department of Toxic Substances Control	04/18/2018	04/20/2018	06/19/2018
CA	Financial Assurance 2	Financial Assurance Information Listing	California Integrated Waste Management Board	05/14/2018	05/15/2018	06/22/2018
CA	HAULERS	Registered Waste Tire Haulers Listing	Integrated Waste Management Board	02/08/2018	02/09/2018	03/20/2018
CA	HAZNET	Facility and Manifest Data	California Environmental Protection Agency	12/31/2016	07/12/2017	10/17/2017
CA	HIST CORTESE	Hazardous Waste & Substance Site List	Department of Toxic Substances Control	04/01/2001	01/12/2017	04/08/2009
CA	HWP	EnviroStor Permitted Facilities Listing	Department of Toxic Substances Control	02/20/2018	02/21/2018	04/03/2018
CA	HWT	Registered Hazardous Waste Transporter Database	Department of Toxic Substances Control	04/09/2018	04/11/2018	06/19/2018
CA	ICE	ICE	Department of Toxic Substances Control	02/20/2018	02/21/2018	04/03/2018
	LDS		•			
CA CA	LIENS	Land Disposal Sites Listing (GEOTRACKER)	State Water Quality Control Board	03/12/2018 01/28/2018	03/14/2018 03/01/2018	05/04/2018 04/16/2018
_	_	Environmental Liens Listing	Department of Toxic Substances Control			
CA	MCS	Military Cleanup Sites Listing (GEOTRACKER)	State Water Resources Control Board	03/12/2018	03/14/2018	03/21/2018
CA	MINES	Mines Site Location Listing	Department of Conservation	03/12/2018	03/14/2018	05/04/2018
CA	MWMP	Medical Waste Management Program Listing	Department of Public Health	02/27/2018	03/05/2018	04/16/2018
CA	NPDES	NPDES Permits Listing	State Water Resources Control Board	05/14/2018	05/16/2018	07/05/2018
CA	PEST LIC	Pesticide Regulation Licenses Listing	Department of Pesticide Regulation	03/05/2018	03/05/2018	04/19/2018

St	Acronym	Full Name	Government Agency	Gov Date	Arvl. Date	Active Date
CA	PROC	Certified Processors Database	Department of Conservation	03/12/2018	03/14/2018	05/04/2018
CA	NOTIFY 65	Proposition 65 Records	State Water Resources Control Board	03/23/2018	03/27/2018	05/04/2018
CA	SCH	School Property Evaluation Program	Department of Toxic Substances Control	04/30/2018	05/02/2018	06/22/2018
CA	SPILLS 90	SPILLS90 data from FirstSearch	FirstSearch	06/06/2012	01/03/2013	02/22/2013
CA	TOXIC PITS	Toxic Pits Cleanup Act Sites	State Water Resources Control Board	07/01/1995	08/30/1995	09/26/1995
CA	UIC	UIC Listing	Deaprtment of Conservation	03/12/2018	03/14/2018	05/04/2018
CA	WASTEWATER PITS	Oil Wastewater Pits Listing	RWQCB, Central Valley Region	04/10/2018	04/13/2018	06/19/2018
CA	WDS	Waste Discharge System	State Water Resources Control Board	06/19/2007	06/20/2007	06/29/2007
CA	WIP	Well Investigation Program Case List	Los Angeles Water Quality Control Board	07/03/2009	07/21/2009	08/03/2009
CA	WMUDS/SWAT	Waste Management Unit Database	State Water Resources Control Board	04/01/2000	04/10/2000	05/10/2000
CA	SAMPLING POINT	SAMPLING POINT (GEOTRACKER)	State Water Resources Control Board	03/12/2018	03/14/2018	05/04/2018
CA	UIC GEO	UIC GEO (GEOTRACKER)	State Water Resource Control Board	03/12/2018	03/14/2018	05/04/2018
CA	NON-CASE INFO	NON-CASE INFO (GEOTRACKER)	State Water Resources Control Board	03/12/2018	03/14/2018	05/04/2018
CA	CERS TANKS	California Environmental Reporting System (CERS) Tanks	California Environmental Protection Agency	04/23/2018	04/24/2018	06/07/2018
CA	PROJECT	PROJECT (GEOTRACKER)	State Water Resources Control Board	03/12/2018	03/14/2018	05/04/2018
CA	PROD WATER PONDS	PROD WATER PONDS (GEOTRACKER)	State Water Resources Control Board	03/12/2018	03/14/2018	05/04/2018
CA	OTHER OIL GAS	OTHER OIL & GAS (GEOTRACKER)	State Water Resources Control Board	03/12/2018	03/14/2018	05/04/2018
CA	CERS	CalEPA Regulated Site Portal Data	California Environmental Protection Agency	04/23/2018	04/24/2018	06/07/2018
US	UXO	Unexploded Ordnance Sites	Department of Defense	09/30/2016	10/31/2017	01/12/2018
US	DOCKET HWC	Hazardous Waste Compliance Docket Listing	Environmental Protection Agency	01/04/2018	01/19/2018	04/13/2018
CA	MILITARY PRIV SITES	Military Privatized Sites (GEOTRACKER)	State Water Resources Control Board	03/12/2018	03/14/2018	05/04/2018
US	FUELS PROGRAM	EPA Fuels Program Registered Listing	EPA	02/20/2018	02/21/2018	03/23/2018
US	ECHO	Enforcement & Compliance History Information	Environmental Protection Agency	02/25/2018	03/17/2018	06/08/2018
US	ABANDONED MINES	Abandoned Mines	Department of Interior	03/08/2018	03/13/2018	06/08/2018
CA	CERS HAZ WASTE	CERS HAZ WASTE	CalEPA	04/23/2018	04/24/2018	06/07/2018
CA	CIWQS	The California Integrated Water Quality System	State Water Resources Control Board	03/05/2018	03/05/2018	05/04/2018
CA	WELL STIM PROJ	WELL SAMP PROJ (GEOTRACKER)	State Water Resources Control Board	03/12/2018	03/14/2018	05/04/2018
US	IHS OPEN DUMPS	Open Dumps on Indian Land	Department of Health & Human Serivces, Indian	04/01/2014	08/06/2014	01/29/2015
HIS	TORICAL USE RECORDS					
US	EDR MGP	EDR Proprietary Manufactured Gas Plants	EDR, Inc.			
US	EDR Hist Auto	EDR Exclusive Historical Auto Stations	EDR, Inc.			
US	EDR Hist Cleaner	EDR Exclusive Historical Cleaners	EDR, Inc.			
CA	RGA LF	Recovered Government Archive Solid Waste Facilities List	Department of Resources Recycling and Recover		07/01/2013	01/13/2014
CA	RGA LUST	Recovered Government Archive Leaking Underground Storage Tan	State Water Resources Control Board		07/01/2013	12/30/2013

St	Acronym	Full Name	Government Agency	Gov Date	Arvl. Date	Active Date
COL	JNTY RECORDS					
	CS ALAMEDA	Contaminated Sites	Alameda County Environmental Health Services	04/05/2018	04/10/2018	06/14/2018
CA	UST ALAMEDA	Underground Tanks	Alameda County Environmental Health Services	04/05/2018	04/10/2018	05/04/2018
CA	CUPA AMADOR	CUPA Facility List	Amador County Environmental Health	03/31/2018	04/05/2018	06/14/2018
CA	CUPA BUTTE	CUPA Facility Listing	Public Health Department	04/21/2017	04/25/2017	08/09/2017
CA	CUPA CALVERAS	CUPA Facility Listing	Calveras County Environmental Health	05/07/2018	05/09/2018	06/14/2018
CA	CUPA COLUSA	CUPA Facility List	Health & Human Services	02/26/2018	03/01/2018	03/15/2018
CA	SL CONTRA COSTA	Site List	Contra Costa Health Services Department	02/22/2018	02/27/2018	04/16/2018
CA	CUPA DEL NORTE	CUPA Facility List	Del Norte County Environmental Health Divisio	04/27/2018	05/02/2018	06/15/2018
CA	CUPA EL DORADO	CUPA Facility List	El Dorado County Environmental Management Dep	03/05/2018	03/08/2018	04/16/2018
CA	CUPA FRESNO	CUPA Resources List	Dept. of Community Health	03/01/2018	03/05/2018	03/14/2018
CA	CUPA GLENN	CUPA Facility List	Glenn County Air Pollution Control District	01/22/2018	01/24/2018	03/14/2018
CA	CUPA HUMBOLDT	CUPA Facility List	Humboldt County Environmental Health	03/05/2018	03/08/2018	04/30/2018
CA	CUPA IMPERIAL	CUPA Facility List	San Diego Border Field Office	04/23/2018	04/25/2018	06/14/2018
CA		CUPA Facility List	Inyo County Environmental Health Services	04/02/2018	04/03/2018	06/14/2018
CA	UST KERN	Underground Storage Tank Sites & Tank Listing	Kern County Environment Health Services Depar	02/02/2018	02/02/2018	03/28/2018
CA	CUPA KINGS	CUPA Facility List	Kings County Department of Public Health	11/14/2017	11/17/2017	12/15/2017
CA	CUPA LAKE	CUPA Facility List	Lake County Environmental Health	05/09/2018	05/11/2018	06/14/2018
CA	CUPA LASSEN	CUPA Facility List	Lassen County Environmental Health	01/22/2018	01/24/2018	03/14/2018
CA	AOCONCERN	San Gabriel Valley Areas of Concern	EPA Region 9	03/30/2009	03/31/2009	10/23/2009
CA	HMS LOS ANGELES	HMS: Street Number List	Department of Public Works	04/12/2018	04/16/2018	06/15/2018
CA	LF LOS ANGELES	List of Solid Waste Facilities	La County Department of Public Works	04/16/2018	04/17/2018	06/19/2018
CA	LF LOS ANGELES CITY	City of Los Angeles Landfills	Engineering & Construction Division	01/01/2018	05/01/2018	05/14/2018
CA	SITE MIT LOS ANGELES	Site Mitigation List	Community Health Services	04/01/2018	04/17/2018	06/19/2018
CA	UST EL SEGUNDO	City of El Segundo Underground Storage Tank	City of El Segundo Fire Department	01/21/2017	04/19/2017	05/10/2017
CA	UST LONG BEACH	City of Long Beach Underground Storage Tank	City of Long Beach Fire Department	03/09/2017	03/10/2017	05/03/2017
CA	UST TORRANCE	City of Torrance Underground Storage Tank	City of Torrance Fire Department	01/04/2018	01/05/2018	01/18/2018
CA	CUPA MADERA	CUPA Facility List	Madera County Environmental Health	02/21/2018	02/22/2018	04/03/2018
CA	UST MARIN	Underground Storage Tank Sites	Public Works Department Waste Management	03/30/2018	04/06/2018	05/04/2018
CA	CUPA MERCED	CUPA Facility List	Merced County Environmental Health	01/11/2018	01/12/2018	02/08/2018
CA	CUPA MONO	CUPA Facility List	Mono County Health Department	02/22/2018	02/27/2018	03/14/2018
CA	CUPA MONTEREY	CUPA Facility Listing	Monterey County Health Department	03/27/2018	03/29/2018	04/16/2018
CA	LUST NAPA	Sites With Reported Contamination	Napa County Department of Environmental Manag	01/09/2017	01/11/2017	03/02/2017
CA	UST NAPA	Closed and Operating Underground Storage Tank Sites	Napa County Department of Environmental Manag	02/22/2018	02/27/2018	03/29/2018
CA	CUPA NEVADA	CUPA Facility List	Community Development Agency	04/24/2018	05/01/2018	06/15/2018
CA	IND_SITE ORANGE	List of Industrial Site Cleanups	Health Care Agency	04/02/2018	05/11/2018	06/22/2018
CA	LUST ORANGE	List of Underground Storage Tank Cleanups	Health Care Agency	04/02/2018	05/11/2018	06/25/2018
CA	UST ORANGE	List of Underground Storage Tank Facilities	Health Care Agency	01/02/2018	02/07/2018	03/28/2018
CA	MS PLACER	Master List of Facilities	Placer County Health and Human Services	03/15/2018	03/19/2018	05/04/2018
CA	CUPA PLUMAS	CUPA Facility List	Plumas County Environmental Health	01/22/2018	01/24/2018	03/15/2018
CA	LUST RIVERSIDE	Listing of Underground Tank Cleanup Sites	Department of Environmental Health	04/05/2018	04/10/2018	05/04/2018
CA	UST RIVERSIDE	Underground Storage Tank Tank List	Department of Environmental Health	04/05/2018	04/10/2018	05/04/2018
CA	CS SACRAMENTO	Toxic Site Clean-Up List	Sacramento County Environmental Management	02/02/2018	04/04/2018	06/14/2018
CA	ML SACRAMENTO	Master Hazardous Materials Facility List	Sacramento County Environmental Management	02/02/2018	04/04/2018	06/19/2018
CA	CUPA SAN BENITO	CUPA Facility List	San Benito County Environmental Health	11/01/2017	11/03/2017	11/17/2017
CA	PERMITS SAN BERNARDINO	Hazardous Material Permits	San Bernardino County Fire Department Hazardo	04/09/2018	04/11/2018	06/19/2018

St	Acronym	Full Name	Government Agency	Gov Date	Arvl. Date	Active Date
CA	HMMD SAN DIEGO	Hazardous Materials Management Division Database	Hazardous Materials Management Division	03/05/2018	03/07/2018	04/16/2018
CA	LF SAN DIEGO	Solid Waste Facilities	Department of Health Services	04/18/2018	04/24/2018	06/19/2018
CA	SAN DIEGO CO LOP	Local Oversight Program Listing	Department of Environmental Health	04/18/2018	04/23/2018	05/04/2018
CA	SAN DIEGO CO. SAM	Environmental Case Listing	San Diego County Department of Environmental	03/23/2010	06/15/2010	07/09/2010
CA	LUST SAN FRANCISCO	Local Oversite Facilities	Department Of Public Health San Francisco Cou	09/19/2008	09/19/2008	09/29/2008
CA	UST SAN FRANCISCO	Underground Storage Tank Information	Department of Public Health	11/02/2017	11/07/2017	12/19/2017
CA	UST SAN JOAQUIN	San Joaquin Co. UST	Environmental Health Department	03/20/2018	03/22/2018	05/04/2018
CA	CUPA SAN LUIS OBISPO	CUPA Facility List	San Luis Obispo County Public Health Departme	11/16/2017	11/17/2017	12/18/2017
CA	BI SAN MATEO	Business Inventory	San Mateo County Environmental Health Service	03/14/2018	03/20/2018	05/04/2018
CA	LUST SAN MATEO	Fuel Leak List	San Mateo County Environmental Health Service	03/15/2018	03/20/2018	05/04/2018
CA	CUPA SANTA BARBARA	CUPA Facility Listing	Santa Barbara County Public Health Department	09/08/2011	09/09/2011	10/07/2011
CA	CUPA SANTA CLARA	Cupa Facility List	Department of Environmental Health	02/20/2018	02/20/2018	03/19/2018
CA	HIST LUST SANTA CLARA	HIST LUST - Fuel Leak Site Activity Report	Santa Clara Valley Water District	03/29/2005	03/30/2005	04/21/2005
CA	LUST SANTA CLARA	LOP Listing	Department of Environmental Health	03/03/2014	03/05/2014	03/18/2014
CA	SAN JOSE HAZMAT	Hazardous Material Facilities	City of San Jose Fire Department	02/04/2018	02/06/2018	03/20/2018
CA	CUPA SANTA CRUZ	CUPA Facility List	Santa Cruz County Environmental Health	01/21/2017	02/22/2017	05/23/2017
CA	CUPA SHASTA	CUPA Facility List	Shasta County Department of Resource Manageme	06/15/2017	06/19/2017	08/09/2017
CA	LUST SOLANO	Leaking Underground Storage Tanks	Solano County Department of Environmental Man	03/08/2018	03/13/2018	05/04/2018
CA	UST SOLANO	Underground Storage Tanks	Solano County Department of Environmental Man	03/08/2018	03/13/2018	03/29/2018
CA	CUPA SONOMA	Cupa Facility List	County of Sonoma Fire & Emergency Services De	03/01/2018	03/27/2018	04/16/2018
CA	LUST SONOMA	Leaking Underground Storage Tank Sites	Department of Health Services	04/03/2018	04/06/2018	05/09/2018
CA	CUPA STANISLAUS	CUPA Facility List	Stanislaus County Department of Ennvironmenta	05/08/2018	05/11/2018	06/15/2018
CA	UST SUTTER	Underground Storage Tanks	Sutter County Department of Agriculture	01/08/2018	03/01/2018	03/30/2018
CA	CUPA TEHAMA	CUPA Facility List	Tehama County Department of Environmental Hea	01/26/2018	02/02/2018	03/21/2018
CA	CUPA TRINITY	CUPA Facility List	Department of Toxic Substances Control	04/23/2018	04/25/2018	06/15/2018
CA	CUPA TULARE	CUPA Facility List	Tulare County Environmental Health Services D	03/19/2018	03/22/2018	04/17/2018
CA	CUPA TUOLUMNE	CUPA Facility List	Divison of Environmental Health	04/23/2018	04/25/2018	06/25/2018
CA	BWT VENTURA	Business Plan, Hazardous Waste Producers, and Operating Unde	Ventura County Environmental Health Division	03/26/2018	04/25/2018	06/22/2018
CA	LF VENTURA	Inventory of Illegal Abandoned and Inactive Sites	Environmental Health Division	12/01/2011	12/01/2011	01/19/2012
CA	LUST VENTURA	Listing of Underground Tank Cleanup Sites	Environmental Health Division	05/29/2008	06/24/2008	07/31/2008
CA	MED WASTE VENTURA	Medical Waste Program List	Ventura County Resource Management Agency	03/26/2018	04/25/2018	06/25/2018
CA	UST VENTURA	Underground Tank Closed Sites List	Environmental Health Division	02/28/2018	03/14/2018	03/30/2018
CA	UST YOLO	Underground Storage Tank Comprehensive Facility Report	Yolo County Department of Health	03/27/2018	04/03/2018	05/04/2018
CA	CUPA YUBA	CUPA Facility List	Yuba County Environmental Health Department	05/10/2018	05/15/2018	06/15/2018

#### STREET AND ADDRESS INFORMATION

© 2015 TomTom North America, Inc. All rights reserved. This material is proprietary and the subject of copyright protection and other intellectual property rights owned by or licensed to Tele Atlas North America, Inc. The use of this material is subject to the terms of a license agreement. You will be held liable for any unauthorized copying or disclosure of this material.

# **APPENDIX F**

## **Serrano Anaheim**

6501-6513 Serrano Avenue Anaheim, CA 92807

Inquiry Number: 5355743.11

July 10, 2018

## The EDR Aerial Photo Decade Package



## **EDR Aerial Photo Decade Package**

07/10/18

Site Name: Client Name:

Serrano Anaheim Leighton and Associates, Inc.

6501-6513 Serrano Avenue 17781 Cowan Anaheim, CA 92807 Irvine, CA 92614

EDR Inquiry # 5355743.11 Contact: Brynn Mcculloch



Environmental Data Resources, Inc. (EDR) Aerial Photo Decade Package is a screening tool designed to assist environmental professionals in evaluating potential liability on a target property resulting from past activities. EDR's professional researchers provide digitally reproduced historical aerial photographs, and when available, provide one photo per decade.

### Search Results:

2016 1"=500' Flight Year: 2016 USDA/N	
lacktriangle	MD
2012 1"=500' Flight Year: 2012 USDA/N	AIF
2009 1"=500' Flight Year: 2009 USDA/N	IAIP
2005 1"=500' Flight Year: 2005 USDA/N	IAIP
1994 1"=500' Acquisition Date: June 01, 1994 USGS/D	OQQ
1989 1"=500' Flight Date: August 03, 1989 USDA	
1985 1"=500' Flight Date: September 13, 1985 USDA	
1972 1"=500' Flight Date: October 30, 1972 USGS	
1966 1"=500' Flight Date: April 16, 1966 USGS	
1963 1"=500' Flight Date: February 28, 1963 USGS	
1952 1"=500' Flight Date: December 26, 1952 USDA	
1946 1"=500' Flight Date: December 29, 1946 USGS	
1938 1"=500' Flight Date: June 21, 1938 USDA	


When delivered electronically by EDR, the aerial photo images included with this report are for ONE TIME USE ONLY. Further reproduction of these aerial photo images is prohibited without permission from EDR. For more information contact your EDR Account Executive.


#### **Disclaimer - Copyright and Trademark Notice**


This Report contains certain information obtained from a variety of public and other sources reasonably available to Environmental Data Resources, Inc. It cannot be concluded from this Report that coverage information for the target and surrounding properties does not exist from other sources. NO WARRANTY EXPRESSED OR IMPLIED, IS MADE WHATSOEVER IN CONNECTION WITH THIS REPORT. ENVIRONMENTAL DATA RESOURCES, INC. SPECIFICALLY DISCLAIMS THE MAKING OF ANY SUCH WARRANTIES, INCLUDING WITHOUT LIMITATION, MERCHANTABILITY OR FITNESS FOR A PARTICULAR USE OR PURPOSE. ALL RISK IS ASSUMED BY THE USER. IN NO EVENT SHALL ENVIRONMENTAL DATA RESOURCES, INC. BE LIABLE TO ANYONE, WHETHER ARISING OUT OF ERRORS OR OMISSIONS, NEGLIGENCE, ACCIDENT OR ANY OTHER CAUSE, FOR ANY LOSS OF DAMAGE, INCLUDING, WITHOUT LIMITATION, SPECIAL, INCIDENTAL, CONSEQUENTIAL, OR EXEMPLARY DAMAGES. ANY LIABILITY ON THE PART OF ENVIRONMENTAL DATA RESOURCES, INC. IS STRICTLY LIMITED TO A REFUND OF THE AMOUNT PAID FOR THIS REPORT. Purchaser accepts this Report "AS IS". Any analyses, estimates, ratings, environmental risk levels or risk codes provided in this Report are provided for illustrative purposes only, and are not intended to provide, nor should they be interpreted as providing any facts regarding, or prediction or forecast of, any environmental risk for any property. Only a Phase I Environmental Site Assessment performed by an environmental professional can provide information regarding the environmental risk for any property. Additionally, the information provided in this Report is not to be construed as legal advice.

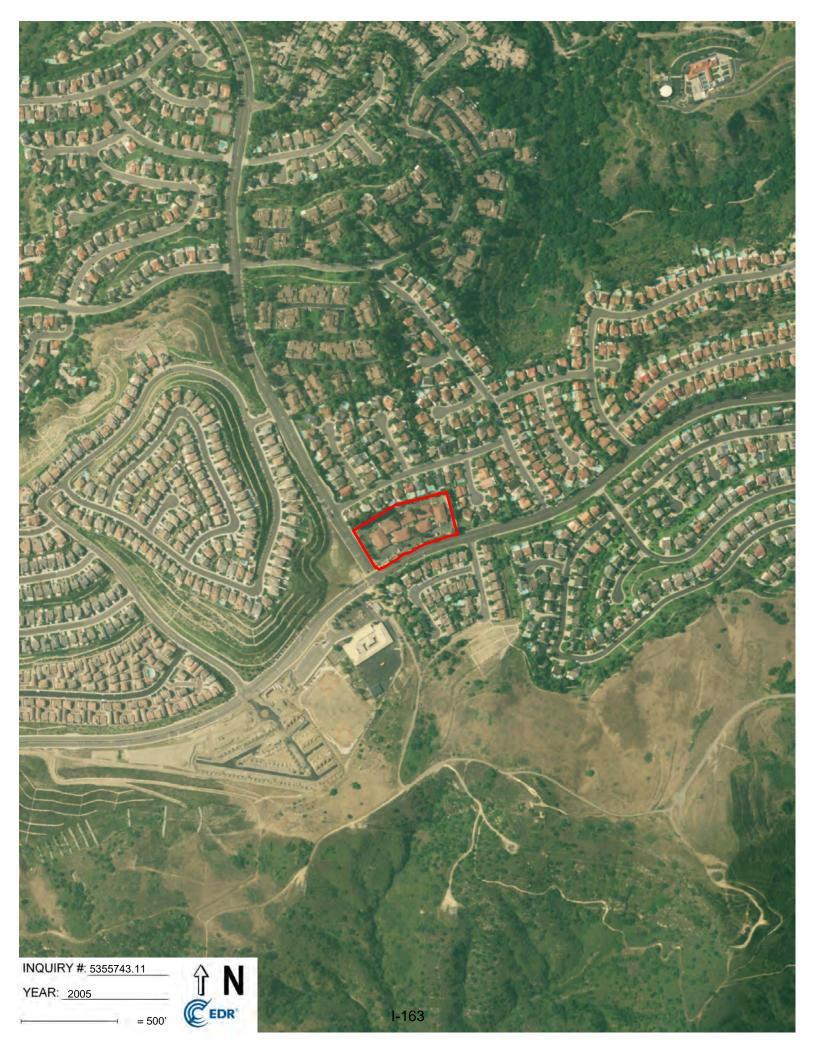
Copyright 2018 by Environmental Data Resources, Inc. All rights reserved. Reproduction in any media or format, in whole or in part, of any report or map of Environmental Data Resources, Inc., or its affiliates, is prohibited without prior written permission.


EDR and its logos (including Sanborn and Sanborn Map) are trademarks of Environmental Data Resources, Inc. or its affiliates. All other trademarks used herein are the property of their respective owners.































Serrano Anaheim 6501-6513 Serrano Avenue Anaheim, CA 92807

Inquiry Number: 5355743.4

July 09, 2018

## **EDR Historical Topo Map Report**

with QuadMatch™



## **EDR Historical Topo Map Report**

07/09/18

Site Name: Client Name:

Serrano Anaheim 6501-6513 Serrano Avenue

Anaheim, CA 92807 EDR Inquiry # 5355743.4 Leighton and Associates, Inc.

17781 Cowan Irvine, CA 92614

Contact: Brynn Mcculloch



EDR Topographic Map Library has been searched by EDR and maps covering the target property location as provided by Leighton and Associates, Inc. were identified for the years listed below. EDR's Historical Topo Map Report is designed to assist professionals in evaluating potential liability on a target property resulting from past activities. EDRs Historical Topo Map Report includes a search of a collection of public and private color historical topographic maps, dating back to the late 1800s.

Search Nest	uits.	Coordinates.	Coordinates.		
P.O.#	11737.003	Latitude:	33.831677 33° 49' 54" North		
Project:	Serrano Anaheim	Longitude:	-117.760087 -117° 45' 36" West		
-		UTM Zone:	Zone 11 North		
		<b>UTM X Meters:</b>	429668.68		
			07.40750.05		

Coordinatos

UTM Y Meters: 3743752.65

Elevation: 800.53' above sea level

### **Maps Provided:**

Sparch Posults

2012 1902 1981 1901 1964, 1967 1898 1950 1896 1949 1942, 1947 1935

### Disclaimer - Copyright and Trademark Notice

This Report contains certain information obtained from a variety of public and other sources reasonably available to Environmental Data Resources, Inc. It cannot be concluded from this Report that coverage information for the target and surrounding properties does not exist from other sources. NO WARRANTY EXPRESSED OR IMPLIED, IS MADE WHATSOEVER IN CONNECTION WITH THIS REPORT. ENVIRONMENTAL DATA RESOURCES, INC. SPECIFICALLY DISCLAIMS THE MAKING OF ANY SUCH WARRANTIES, INCLUDING WITHOUT LIMITATION, MERCHANTABILITY OR FITNESS FOR A PARTICULAR USE OR PURPOSE. ALL RISK IS ASSUMED BY THE USER. IN NO EVENT SHALL ENVIRONMENTAL DATA RESOURCES, INC. BE LIABLE TO ANYONE, WHETHER ARISING OUT OF ERRORS OR OMISSIONS, NEGLIGENCE, ACCIDENT OR ANY OTHER CAUSE, FOR ANY LOSS OF DAMAGE, INCLUDING, WITHOUT LIMITATION, SPECIAL, INCIDENTAL, CONSEQUENTIAL, OR EXEMPLARY DAMAGES. ANY LIABILITY ON THE PART OF ENVIRONMENTAL DATA RESOURCES, INC. IS STRICTLY LIMITED TO A REFUND OF THE AMOUNT PAID FOR THIS REPORT. Purchaser accepts this Report "AS IS". Any analyses, estimates, ratings, environmental risk levels or risk codes provided in this Report are provided for illustrative purposes only, and are not intended to provide, nor should they be interpreted as providing any facts regarding, or prediction or forecast of, any environmental risk for any property. Only a Phase I Environmental Site Assessment performed by an environmental professional can provide information regarding the environmental risk for any property. Additionally, the information provided in this Report is not to be construed as legal advice.

Copyright 2018 by Environmental Data Resources, Inc. All rights reserved. Reproduction in any media or format, in whole or in part, of any report or map of Environmental Data Resources, Inc., or its affiliates, is prohibited without prior written permission.

EDR and its logos (including Sanborn and Sanborn Map) are trademarks of Environmental Data Resources, Inc. or its affiliates. All other trademarks used herein are the property of their respective owners.

### Topo Sheet Key

This EDR Topo Map Report is based upon the following USGS topographic map sheets.

### 2012 Source Sheets



Orange 2012 7.5-minute, 24000



Black Star Canyon 2012 7.5-minute, 24000

### 1981 Source Sheets



Orange 1981 7.5-minute, 24000 Aerial Photo Revised 1978



Black Star Canyon 1981 7.5-minute, 24000 Aerial Photo Revised 1978

### 1964, 1967 Source Sheets



Orange 1964 7.5-minute, 24000 Aerial Photo Revised 1963



Black Star Canyon 1967 7.5-minute, 24000 Aerial Photo Revised 1966

### 1950 Source Sheets



Orange 1950 7.5-minute, 24000 Aerial Photo Revised 1946



Black Star Canyon 1950 7.5-minute, 24000 Aerial Photo Revised 1946

### Topo Sheet Key

This EDR Topo Map Report is based upon the following USGS topographic map sheets.

### 1949 Source Sheets



Black Star Canyon 1949 7.5-minute, 24000 Aerial Photo Revised 1946



Orange 1949 7.5-minute, 24000 Aerial Photo Revised 1946

### 1942, 1947 Source Sheets



ANAHEIM 1942 15-minute, 50000



CORONA 1947 15-minute, 50000

### 1935 Source Sheets



Orange 1935 7.5-minute, 31680

### 1932 Source Sheets



Orange 1932 7.5-minute, 31680

### Topo Sheet Key

This EDR Topo Map Report is based upon the following USGS topographic map sheets.

### 1902 Source Sheets



Corona 1902 30-minute, 125000

### 1901 Source Sheets



Anaheim 1901 15-minute, 62500

### 1898 Source Sheets

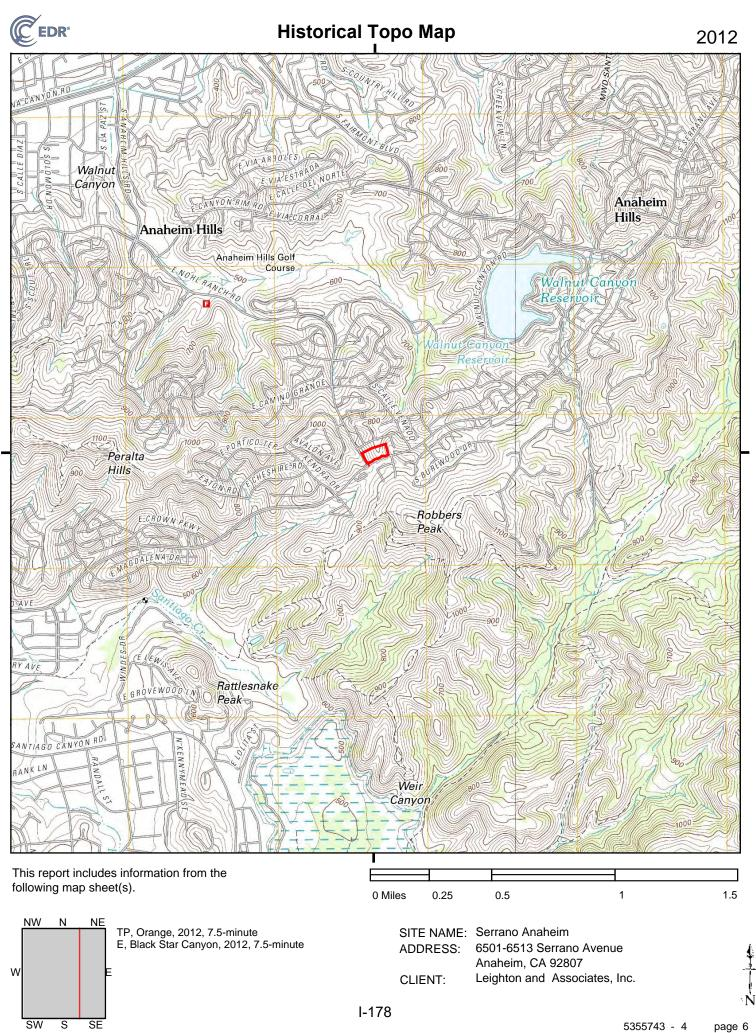


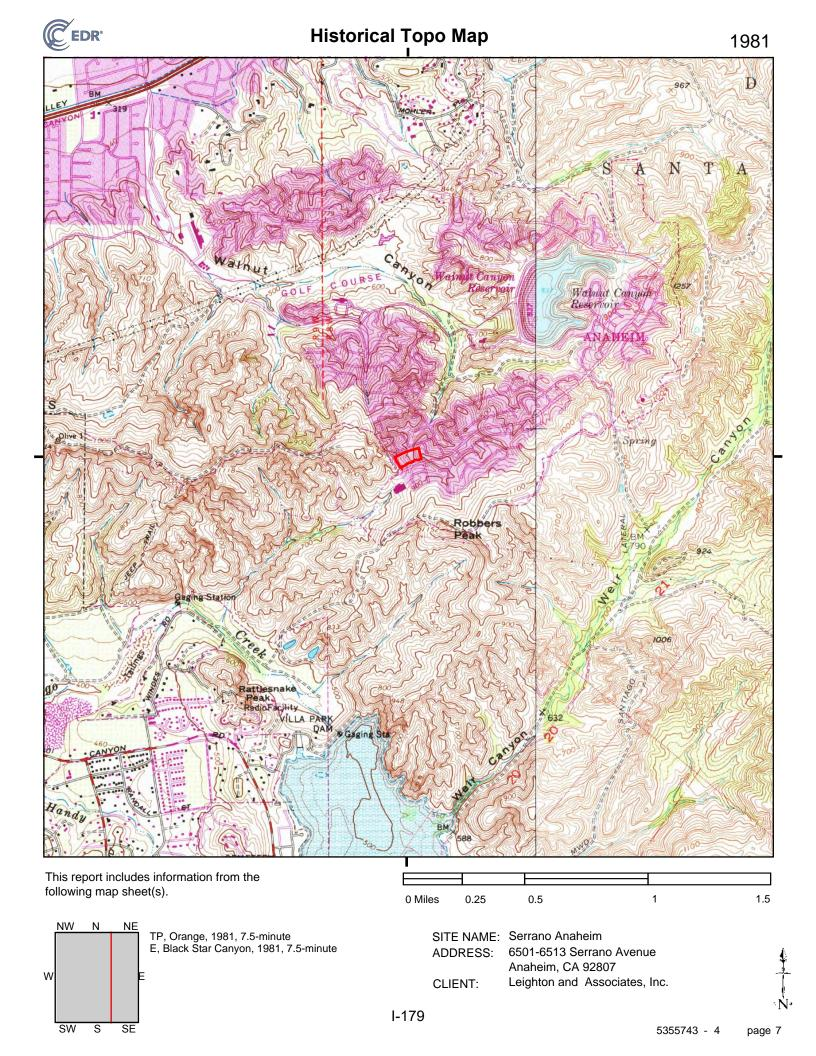
Anaheim 1898 15-minute, 62500

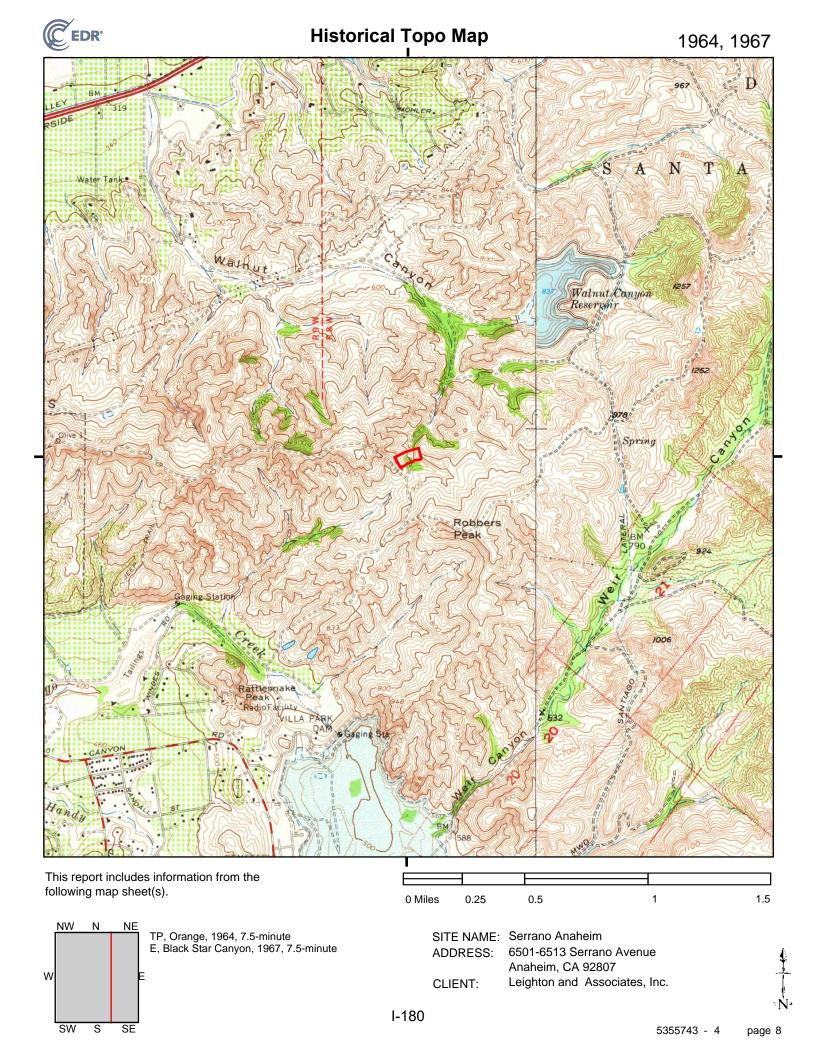
### 1896 Source Sheets

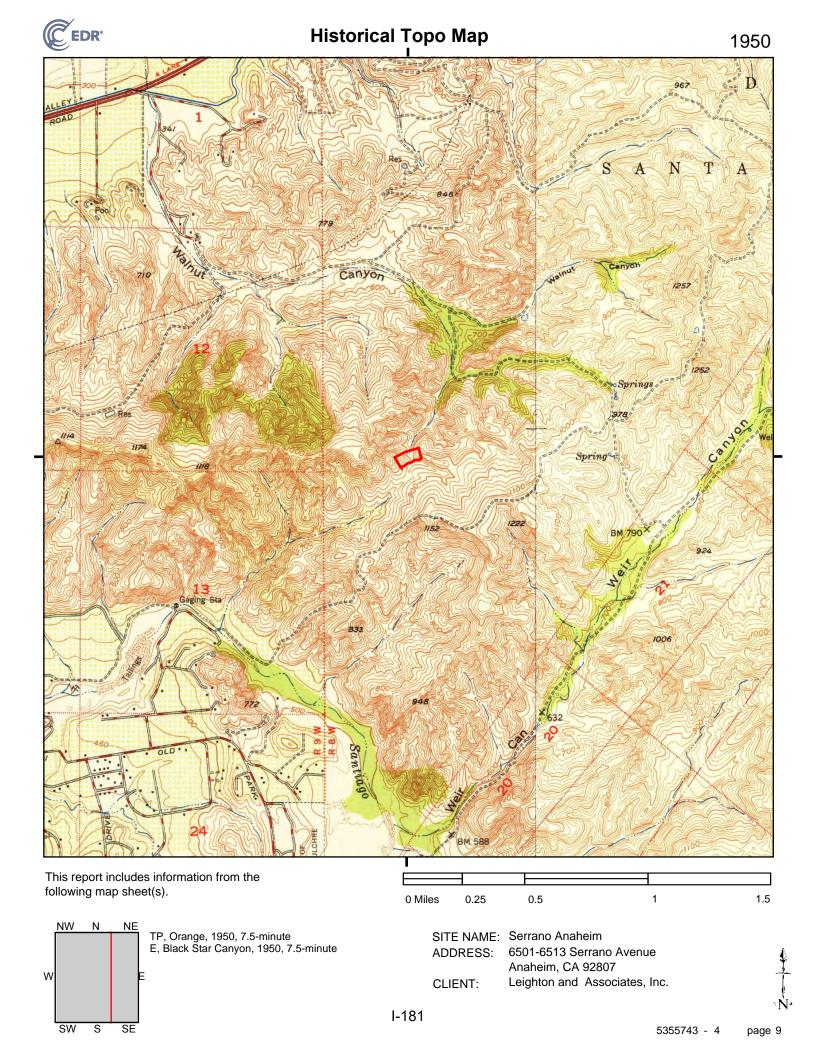


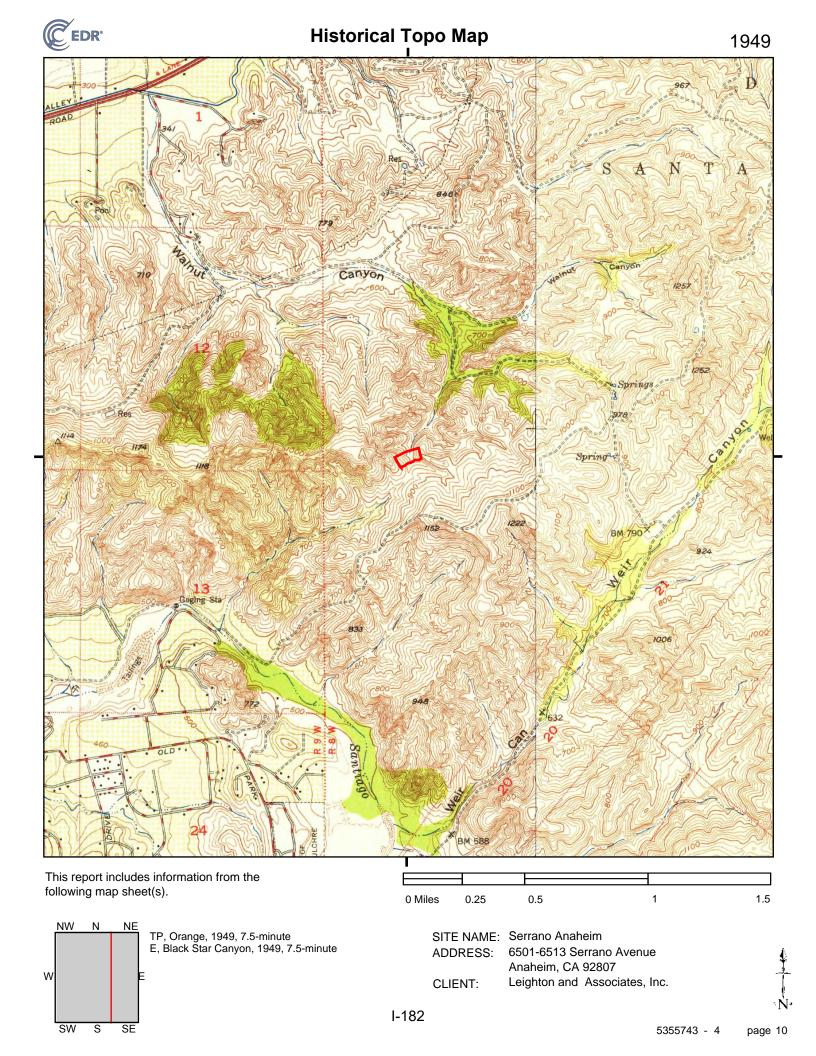
Anaheim 1896 15-minute, 62500

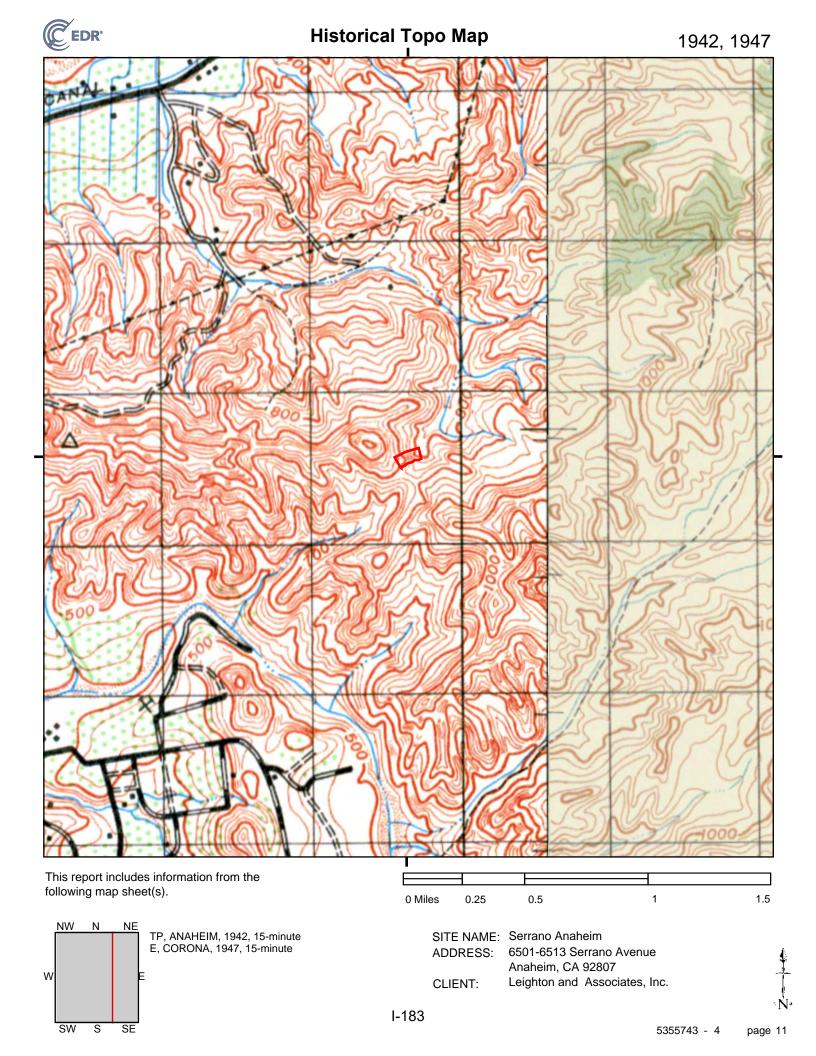


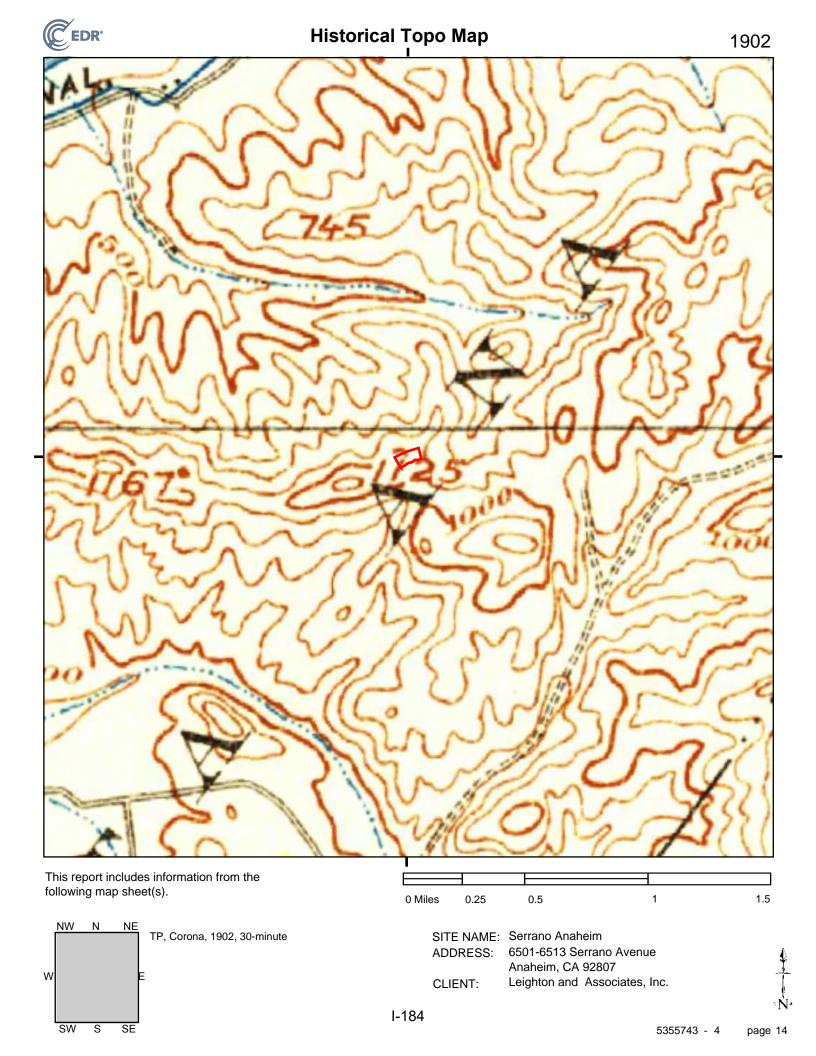




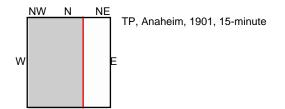








This report includes information from the following map sheet(s).



0 Miles 0.25 0.5 1 1.5

SITE NAME: Serrano Anaheim

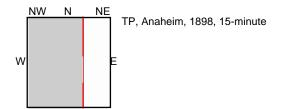
ADDRESS: 6501-6513 Serrano Avenue

Anaheim, CA 92807

CLIENT: Leighton and Associates, Inc.



This report includes information from the following map sheet(s).



0 Miles 0.25 0.5 1 1.5

SITE NAME: Serrano Anaheim

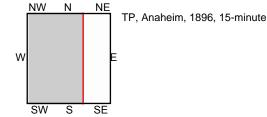
ADDRESS: 6501-6513 Serrano Avenue

Anaheim, CA 92807

CLIENT: Leighton and Associates, Inc.



This report includes information from the following map sheet(s).



0 Miles 0.25 0.5 1 1.5

SITE NAME: Serrano Anaheim

ADDRESS: 6501-6513 Serrano Avenue

Anaheim, CA 92807

CLIENT: Leighton and Associates, Inc.



Serrano Anaheim 6501-6513 Serrano Avenue Anaheim, CA 92807

Inquiry Number: 5355743.3

July 09, 2018

# **Certified Sanborn® Map Report**



6 Armstrong Road, 4th floor Shelton, CT 06484 Toll Free: 800.352.0050 www.edrnet.com

# **Certified Sanborn® Map Report**

07/09/18

Site Name: Client Name:

Serrano Anaheim Leighton and Associates, Inc. 6501-6513 Serrano Avenue 17781 Cowan Anaheim, CA 92807 Irvine, CA 92614

Contact: Brynn Mcculloch



The Sanborn Library has been searched by EDR and maps covering the target property location as provided by Leighton and Associates, Inc. were identified for the years listed below. The Sanborn Library is the largest, most complete collection of fire insurance maps. The collection includes maps from Sanborn, Bromley, Perris & Browne, Hopkins, Barlow, and others. Only Environmental Data Resources Inc. (EDR) is authorized to grant rights for commercial reproduction of maps by the Sanborn Library LLC, the copyright holder for the collection. Results can be authenticated by visiting www.edrnet.com/sanborn.

The Sanborn Library is continually enhanced with newly identified map archives. This report accesses all maps in the collection as of the day this report was generated.

#### Certified Sanborn Results:

EDR Inquiry # 5355743.3

Certification # 671B-4BA7-9A17

**PO#** 11737.003

Project Serrano Anaheim

#### **UNMAPPED PROPERTY**

This report certifies that the complete holdings of the Sanborn Library, LLC collection have been searched based on client supplied target property information, and fire insurance maps covering the target property were not found.



Sanborn® Library search results

Certification #: 671B-4BA7-9A17

The Sanborn Library includes more than 1.2 million fire insurance maps from Sanborn, Bromley, Perris & Browne, Hopkins, Barlow and others which track historical property usage in approximately 12,000 American cities and towns. Collections searched:

✓ Library of Congress

University Publications of America

▼ EDR Private Collection

The Sanborn Library LLC Since 1866™

#### **Limited Permission To Make Copies**

Leighton and Associates, Inc. (the client) is permitted to make up to FIVE photocopies of this Sanborn Map transmittal and each fire insurance map accompanying this report solely for the limited use of its customer. No one other than the client is authorized to make copies. Upon request made directly to an EDR Account Executive, the client may be permitted to make a limited number of additional photocopies. This permission is conditioned upon compliance by the client, its customer and their agents with EDR's copyright policy; a copy of which is available upon request.

### **Disclaimer - Copyright and Trademark Notice**

This Report contains certain information obtained from a variety of public and other sources reasonably available to Environmental Data Resources, Inc. It cannot be concluded from this Report that coverage information for the target and surrounding properties does not exist from other sources. NO WARRANTY EXPRESSED OR IMPLIED, IS MADE WHATSOEVER IN CONNECTION WITH THIS REPORT. ENVIRONMENTAL DATA RESOURCES, INC. SPECIFICALLY DISCLAIMS THE MAKING OF ANY SUCH WARRANTIES, INCLUDING WITHOUT LIMITATION, MERCHANTABILITY OR FITNESS FOR A PARTICULAR USE OR PURPOSE. ALL RISK IS ASSUMED BY THE USER. IN NO EVENT SHALL ENVIRONMENTAL DATA RESOURCES, INC. BE LIABLE TO ANYONE, WHETHER ARISING OUT OF ERRORS OR OMISSIONS, NEGLIGENCE, ACCIDENT OR ANY OTHER CAUSE, FOR ANY LOSS OF DAMAGE, INCLUDING, WITHOUT LIMITATION, SPECIAL, INCIDENTAL, CONSEQUENTIAL, OR EXEMPLARY DAMAGES. ANY LIABILITY ON THE PART OF ENVIRONMENTAL DATA RESOURCES, INC. IS STRICTLY LIMITED TO A REFUND OF THE AMOUNT PAID FOR THIS REPORT. Purchaser accepts this Report "AS IS". Any analyses, estimates, ratings, environmental risk levels or risk codes provided in this Report are provided for illustrative purposes only, and are not intended to provide, nor should they be interpreted as providing any facts regarding, or prediction or forecast of, any environmental risk for any property. Only a Phase I Environmental Site Assessment performed by an environmental professional can provide information regarding the environmental risk for any property. Additionally, the information provided in this Report is not to be construed as legal advice.

Copyright 2018 by Environmental Data Resources, Inc. All rights reserved. Reproduction in any media or format, in whole or in part, of any report or map of Environmental Data Resources, Inc., or its affiliates, is prohibited without prior written permission.

EDR and its logos (including Sanborn and Sanborn Map) are trademarks of Environmental Data Resources, Inc. or its affiliates. All other trademarks used herein are the property of their respective owners.

page 2

# **Serrano Anaheim**

6501-6513 Serrano Avenue Anaheim, CA 92807

Inquiry Number: 5355743.5

July 10, 2018

# **The EDR-City Directory Abstract**



### **TABLE OF CONTENTS**

### **SECTION**

**Executive Summary** 

**Findings** 

**City Directory Images** 

Thank you for your business.

Please contact EDR at 1-800-352-0050 with any questions or comments.

### **Disclaimer - Copyright and Trademark Notice**

This Report contains certain information obtained from a variety of public and other sources reasonably available to Environmental Data Resources, Inc. It cannot be concluded from this Report that coverage information for the target and surrounding properties does not exist from other sources. NO WARRANTY EXPRESSED OR IMPLIED, IS MADE WHATSOEVER IN CONNECTION WITH THIS REPORT. ENVIRONMENTAL DATA RESOURCES, INC. SPECIFICALLY DISCLAIMS THE MAKING OF ANY SUCH WARRANTIES, INCLUDING WITHOUT LIMITATION, MERCHANTABILITY OR FITNESS FOR A PARTICULAR USE OR PURPOSE. ALL RISK IS ASSUMED BY THE USER. IN NO EVENT SHALL ENVIRONMENTAL DATA RESOURCES, INC. BE LIABLE TO ANYONE, WHETHER ARISING OUT OF ERRORS OR OMISSIONS, NEGLIGENCE, ACCIDENT OR ANY OTHER CAUSE, FOR ANY LOSS OR DAMAGE, INCLUDING. WITHOUT LIMITATION, SPECIAL, INCIDENTAL, CONSEQUENTIAL, OR EXEMPLARY DAMAGES. ANY LIABILITY ON THE PART OF ENVIRONMENTAL DATA RESOURCES, INC. IS STRICTLY LIMITED TO A REFUND OF THE AMOUNT PAID FOR THIS REPORT. Purchaser accepts this Report "AS IS". Any analyses, estimates, ratings, environmental risk levels or risk codes provided in this Report are provided for illustrative purposes only, and are not intended to provide, nor should they be interpreted as providing any facts regarding, or prediction orforecast of, any environmental risk for any property. Only a Phase I Environmental Site Assessment performed by an environmental professional can provide information regarding the environmental risk for any property. Additionally, the information provided in this Report is not to be construed as legal advice.

Copyright 2017 by Environmental Data Resources, Inc. All rights reserved. Reproduction in any media or format, in whole or in part, of any report or map of Environmental Data Resources, Inc. or its affiliates is prohibited without prior written permission.

EDR and its logos (including Sanborn and Sanborn Map) are trademarks of Environmental Data Resources, Inc. or its affiliates. All other trademarks used herein are the property of their respective owners.

### **EXECUTIVE SUMMARY**

### **DESCRIPTION**

Environmental Data Resources, Inc.'s (EDR) City Directory Abstract is a screening tool designed to assist environmental professionals in evaluating potential liability on a target property resulting from past activities. EDR's City Directory Abstract includes a search and abstract of available city directory data. For each address, the directory lists the name of the corresponding occupant at five year intervals.

Business directories including city, cross reference and telephone directories were reviewed, if available, at approximately five year intervals for the years spanning 1920 through 2014. This report compiles information gathered in this review by geocoding the latitude and longitude of properties identified and gathering information about properties within 660 feet of the target property.

A summary of the information obtained is provided in the text of this report.

#### **RECORD SOURCES**

EDR's Digital Archive combines historical directory listings from sources such as Cole Information and Dun & Bradstreet. These standard sources of property information complement and enhance each other to provide a more comprehensive report.

EDR is licensed to reproduce certain City Directory works by the copyright holders of those works. The purchaser of this EDR City Directory Report may include it in report(s) delivered to a customer. Reproduction of City Directories without permission of the publisher or licensed vendor may be a violation of copyright.



#### **RESEARCH SUMMARY**

The following research sources were consulted in the preparation of this report. An "X" indicates where information was identified in the source and provided in this report.

<u>Year</u>	<u>Source</u>	<u>TP</u>	<u>Adjoining</u>	Text Abstract	Source Image
2014	EDR Digital Archive	-	Χ	X	-
2010	EDR Digital Archive	-	X	X	-
2005	EDR Digital Archive	-	X	X	-
2002	Haines Company	-	X	X	-
2001	Pacific Telephone	-	-	-	-
1997	Pacific Bell	-	-	-	-
1995	Pacific Bell	-	X	X	-
	Pacific Bell	Χ	X	X	-
1992	Pacific Bell	-	-	-	-
1991	Pacific Bell	-	X	Χ	-
	Pacific Bell	Χ	X	X	-
1986	Pacific Bell	-	Χ	X	-

5355743-5

# **EXECUTIVE SUMMARY**

<u>Year</u>	Source	<u>TP</u>	<u>Adjoining</u>	Text Abstract	Source Image
1986	Pacific Bell	Χ	X	X	-
1980	Pacific Telephone	-	X	X	-
	Pacific Telephone	Χ	X	X	-
1975	Luskeys Brothers & Co.	-	-	-	-
1971	Luskey Brothers Co., Inc.	-	-	-	-
1970	General Telephone Co., of California	-	-	-	-
1966	Pacific Telephone	-	-	-	-
1965	Ross Publications, Inc.,	-	-	-	-
1961	Luskey Brothers & Co.,	-	-	-	-
1960	Unknown	-	-	-	-
1956	The Pacific Telephone and Telegraph Co.	-	-	-	-
1955	The Pacific Telephone and Telegraph Co.	-	-	-	-
1952	Luskeys Directory Service Co.	-	-	-	-
1950	West Directory Co.	-	-	-	-
1946	Southern California Telephone Co.	-	-	-	-
1945	Western Directory Co.	-	-	-	-
1941	Southern California Telephone Co.	-	-	-	-
1936	Western Directory Co.	-	-	-	-
1930	Western Directory Co.	-	-	-	-
1926	Pacific Telephone	-	-	-	-
1925	Western Directory Co.	-	-	-	-
1922	Kaasen Directory Co.	-	-	-	-
1921	Western Directory Co.	-	-	-	-
1920	Santa Ana Directory Co.	-	-	-	-

# **EXECUTIVE SUMMARY**

# **SELECTED ADDRESSES**

The following addresses were selected by the client, for EDR to research. An "X" indicates where information was identified.

<u>Address</u>	<u>Type</u>	<u>Findings</u>
6503 Serrano Avenue	Client Entered	X
6505 Serrano Avenue	Client Entered	X
6507 Serrano Avenue	Client Entered	X
6509 Serrano Avenue	Client Entered	X
6511 Serrano Avenue	Client Entered	X
6513 Serrano Avenue	Client Entered	
6501 Serrano Avenue	Client Entered	X

### TARGET PROPERTY INFORMATION

### **ADDRESS**

6501-6513 Serrano Avenue Anaheim, CA 92807

# **FINDINGS DETAIL**

Target Property research detail.

# **SERRANO**

#### 6509 SERRANO

<u>Year</u>	<u>Uses</u>	<u>Source</u>
1995	Ohio Security Insurance See Ohio Casualty Groun	Pacific Bell

### Serrano Avenue

### 6501 Serrano Avenue

<u>Year</u>	<u>Uses</u>	<u>Source</u>
1991	Anaheim Hills Liqueur	Pacific Bell

### 6503 Serrano Avenue

<u>Year</u>	<u>Uses</u>	<u>Source</u>
1995	J & H Enterprises	Pacific Bell
	Technical Concepts Inc	Pacific Bell
	Zeman Marshall Associates	Pacific Bell
1991	Zeman Marshall Associates	Pacific Bell
1986	CE LS Corp	Pacific Bell
	COMMUNITY AS SOCIATION CONSULTANTS	Pacific Bell
	Executive Security Systems Inc	Pacific Bell

### 6505 Serrano Avenue

<u>Year</u>	<u>Uses</u>	<u>Source</u>
1995	Marlind Inc	Pacific Bell
	Raltron Electronics Inc	Pacific Bell
	Western Plering	Pacific Bell
1991	Martid Inc	Pacific Bell
	Perma Jack Of Los Angeles & Orange Counties	Pacific Bell
1986	Brentwood International	Pacific Bell

<u>Year</u>	<u>Uses</u>	<u>Source</u>
1980	Sigma Sales	Pacific Telephone
	Sigma Three	Pacific Telephone
	Terrys Claws & Paws	Pacific Telephone

### 6507 Serrano Avenue

<u>Year</u>	<u>Uses</u>	<u>Source</u>
1995	Anaheim Hills Martial Arts Academy	Pacific Bell
	Changes	Pacific Bell
	Martial Arts Academy	Pacific Bell
1991	Changes	Pacific Bell
	Gunston Hall Company Inc The	Pacific Bell
1986	Changes	Pacific Bell
	Comprehensive Business Services	Pacific Bell
	Gunston Hall Company Inc The	Pacific Bell
	Gwartney Robert A	Pacific Bell

### 6509 Serrano Avenue

<u>Year</u>	<u>Uses</u>	<u>Source</u>
1995	OHIO National Life Insurance	Pacific Bell
	Ohio Security Insurance See Ohio Casualty Groun	Pacific Bell
1991	Benton L Crowell Bond & Insurance Agency	Pacific Bell
	Crowell Benton L Bond & Insurance Agency	Pacific Bell
1986		Pacific Bell
	Benton L Crowell Bond & Insurance Agency	Pacific Bell
	Budy Nestor M vetnnan	Pacific Bell
	Crowell Benton L Bond & Insurance Agency	Pacific Bell

### 6511 Serrano Avenue

<u>Year</u>	<u>Uses</u>	<u>Source</u>
1995	Aqua Ducks Sports Center	Pacific Bell
	Aqua Duks Swim School	Pacific Bell
1991	Anaheim	Pacific Bell
	Anaheim Hills Towne & Country Early Education Center	Pacific Bell
	Aqua Duks Sports Center	Pacific Bell
1986	AN AHE IM HILLS COMMUN ITY CHURCH	Pacific Bell
	Aqua Duks Swim School	Pacific Bell
1980	Mitchell Mary Jane Acorn Realty	Pacific Telephone

6513 Serrano Avenue

<u>Year</u> <u>Uses</u> <u>Source</u>

### **ADJOINING PROPERTY DETAIL**

The following Adjoining Property addresses were researched for this report. Detailed findings are provided for each address.

### **AVALON AVE**

#### 2400 AVALON AVE

<u>Year</u> <u>Uses</u> <u>Source</u>

2002 MONTEMAYORP Haines Company

2401 AVALON AVE

<u>Year</u> <u>Uses</u> <u>Source</u>

2002 BEAN Dale Haines Company

2404 AVALON AVE

<u>Year</u> <u>Uses</u> <u>Source</u>

2002 PEREZGuillermo Haines Company

2405 AVALON AVE

<u>Year</u> <u>Uses</u> <u>Source</u>

2002 CLARKE Gregory 00 B Haines Company

### **E CARNEGIE AVE**

### 6500 E CARNEGIE AVE

<u>Year</u>	<u>Uses</u>	<u>Source</u>
1995	Ones Joe M	Pacific Bell
	Canyon Hills Limousine	Pacific Bell
	Ines Hair Design	Pacific Bell
1991	Alarcon Richard	Pacific Bell
1986	Alarcon Richard	Pacific Bell
1980	Alarcon Richard	Pacific Telephone

### E Carnegie Ave

#### 6508 E Carnegie Ave

<u>Year</u>	<u>Uses</u>	<u>Source</u>
2005	LIL JO CREATIONS	EDR Digital Archive

LIL JO CREATIONS EDR Digital Archive

# **E CARNEGIE AVE**

#### 6508 E CARNEGIE AVE

<u>Year</u>	<u>Uses</u>	<u>Source</u>
1991	Ines Joe M	Pacific Bell
1980	I nes Joe M	Pacific Telephone

# E Carnegie Ave

### 6516 E Carnegie Ave

<u>Year</u>	<u>Uses</u>	<u>Source</u>
2005	ADAGORAM	EDR Digital Archive
	ADAGORAM	EDR Digital Archive

### 6524 E Carnegie Ave

<u>Year</u>	<u>Uses</u>	<u>Source</u>
2014	ARCTIC AIR TREASURE COAST I	EDR Digital Archive
	ARCTIC AIR TREASURE COAST I	EDR Digital Archive
2010	ARCTIC AIR TREASURE COAST I	EDR Digital Archive
	ARCTIC AIR TREASURE COAST I	EDR Digital Archive

### 6540 E Carnegie Ave

<u>Year</u>	<u>Uses</u>	<u>Source</u>
2005	SS DEWAN ENTERPRISES INC	EDR Digital Archive
	SS DEWAN ENTERPRISES INC	EDR Digital Archive

### **E CARNEGIE AVE**

# 6540 E CARNEGIE AVE

<u>Year</u>	<u>Uses</u>	<u>Source</u>
1995	Senate Impex Inc	Pacific Bell
1986	Dewan Shanti S	Pacific Bell

### 6548 E CARNEGIE AVE

<u>Year</u>	<u>Uses</u>	<u>Source</u>
1980	Austin Fran	Pacific Telephone

# E Carnegie Ave

### 6556 E Carnegie Ave

<u>Year</u>	<u>Uses</u>	<u>Source</u>
2014	DCACHE RESTAURANT LLC	EDR Digital Archive

<u>Year</u> <u>Uses</u> <u>Source</u>

2014 DCACHE RESTAURANT LLC EDR Digital Archive

### **E CARNEGIE AVE**

### 6556 E CARNEGIE AVE

<u>Year</u>	<u>Uses</u>	<u>Source</u>
1991	Sanchez Emlio	Pacific Bell
1986	Sanchez Emilio	Pacific Bell

#### **6561 E CARNEGIE AVE**

YearUsesSource1986Four Seasons LightingPacific Bell

### **6564 E CARNEGIE AVE**

<u>Year</u>	<u>Uses</u>	<u>Source</u>
1995	Goodwin Gordon G	Pacific Bell

### E Carnegie Ave

#### 6570 E Carnegie Ave

<u>Year</u>	<u>Uses</u>	<u>Source</u>
2014	ACCEL ADVISORS INC	EDR Digital Archive
	ACCEL ADVISORS INC	EDR Digital Archive
2010	JENICA LLC	EDR Digital Archive
	JENICA LLC	EDR Digital Archive
2005	JENICA LLC	EDR Digital Archive
	BLUEWHALE TECHNOLOGIES	EDR Digital Archive
	JENICA LLC	EDR Digital Archive
	BLUEWHALE TECHNOLOGIES	EDR Digital Archive

### **E CARNEGIE AVE**

### 6570 E CARNEGIE AVE

<u>Year</u>	<u>Uses</u>	<u>Source</u>
1995	Lang Philip	Pacific Bell

### 6575 E CARNEGIE AVE

<u>Year</u>	<u>Uses</u>	<u>Source</u>
1995	Harrigan Sean	Pacific Bell

# E Carnegie Ave

# 6587 E Carnegie Ave

<u>Year</u>	<u>Uses</u>	<u>Source</u>
2010	DARK SUN ENTERPRISES	EDR Digital Archive
	DARK SUN ENTERPRISES	EDR Digital Archive
2005	MOBILE COMPUTER REPAIR	EDR Digital Archive
	MOBILE COMPUTER REPAIR	<b>EDR Digital Archive</b>

# **E CARNGIE AVE**

### 6548 E CARNGIE AVE

<u>Year</u>	<u>Uses</u>	<u>Source</u>
1980	Austin Fred J	Pacific Telephone

# **E MARENGO DR**

### 6500 E MARENGO DR

<u>Year</u>	<u>Uses</u>	<u>Source</u>
1986	Hatcher Robt C	Pacific Bell
	Hatcher Robt C	Pacific Bell

# E Marengo Dr

# 6503 E Marengo Dr

<u>Year</u>	<u>Uses</u>	<u>Source</u>
2014	RENE CASTRO	EDR Digital Archive
	RENE CASTRO	EDR Digital Archive
2010	CCI COMPLEX CLEARANCE AND IMPO	EDR Digital Archive
	CCI COMPLEX CLEARANCE AND IMPO	EDR Digital Archive

### 6504 E Marengo Dr

<u>Year</u>	<u>Uses</u>	<u>Source</u>
2014	VGPSCO	EDR Digital Archive
	VGPSCO	EDR Digital Archive
2010	VGPSCO	EDR Digital Archive
	VGPSCO	EDR Digital Archive
2005	VGPSCO	EDR Digital Archive
	VGPSCO	EDR Digital Archive

### **E MARENGO DR**

#### 6504 E MARENGO DR

<u>Year</u> <u>Uses</u> <u>Source</u>

1980 Wingo John W Pacific Telephone

W ingo K A Pacific Telephone

### E Marengo Dr

### 6507 E Marengo Dr

<u>Year</u> <u>Uses</u> <u>Source</u>

2010 KULUBYA SANDRA CAMBONGA EDR Digital Archive

KULUBYA SANDRA CAMBONGA EDR Digital Archive

### **E MARENGO DR**

#### 6507 E MARENGO DR

<u>Year</u>	<u>Uses</u>	<u>Source</u>
1995	Kulubya Edwin S	Pacific Bell
1991	Kulubya Edwin S	Pacific Bell
1980	Whitehouse Richard A	Pacific Telephone

#### 6508 E MARENGO DR

<u>Year</u> <u>Uses</u> <u>Source</u>

1980 Cheng Steve Pacific Telephone

### E Marengo Dr

### 6511 E Marengo Dr

<u>Year</u> <u>Uses</u> <u>Source</u>

2014 ALPINE LEMO EDR Digital Archive
ALPINE LEMO EDR Digital Archive

### **E MARENGO DR**

### 6511 E MARENGO DR

YearUsesSource1991Cunningham Michael WPacific Bell

# E Marengo Dr

# 6519 E Marengo Dr

<u>Year</u>	<u>Uses</u>	<u>Source</u>
2010	JR CLEANING & RESTO	EDR Digital Archive
	TANNOUS ABINAJM	EDR Digital Archive
	TANNOUS ABINAJM	EDR Digital Archive
	JR CLEANING & RESTO	EDR Digital Archive
2005	JR CLEANING & RESTO	EDR Digital Archive
	JR CLEANING & RESTO	EDR Digital Archive

# 6523 E Marengo Dr

<u>Year</u>	<u>Uses</u>	<u>Source</u>
2014	MARTINEZ AND SON CONSTRUCTION	EDR Digital Archive
	PRO ACTIVE CONSULTING	EDR Digital Archive
	PRO ACTIVE CONSULTING	EDR Digital Archive
	MARTINEZ AND SON CONSTRUCTION	EDR Digital Archive
2010	PRO ACTIVE CONSULTING	EDR Digital Archive
	MARTINEZ AND SON CONSTRUCTION	EDR Digital Archive
	PRO ACTIVE CONSULTING	EDR Digital Archive
	MARTINEZ AND SON CONSTRUCTION	EDR Digital Archive
2005	MARTINEZ AND SON CONSTRUCTION	EDR Digital Archive
	MARTINEZ AND SON CONSTRUCTION	EDR Digital Archive

# **E MARENGO DR**

### 6523 E MARENGO DR

<u>Year</u>	<u>Uses</u>	<u>Source</u>
1991	Modern Nuclear	Pacific Bell

# E Marengo Dr

# 6527 E Marengo Dr

<u>Year</u>	<u>Uses</u>	<u>Source</u>
2005	AMBIENCE ENGINEERING SERVICES	EDR Digital Archive
	AMBIENCE ENGINEERING SERVICES	EDR Digital Archive

# **E MARENGO DR**

#### 6527 E MARENGO DR

<u>Year</u>	<u>Uses</u>	<u>Source</u>
1986	Harabedian Albert	Pacific Bell
1980	I Harabedlan Albert	Pacific Telephone

# E Marengo Dr

### 6531 E Marengo Dr

<u>Year</u>	<u>Uses</u>	<u>Source</u>
2014	BUEHLER CONSULTING INC	EDR Digital Archive
	BUEHLER CONSULTING INC	EDR Digital Archive
2010	BUEHLER CONSULTING INC	EDR Digital Archive
	BUEHLER CONSULTING INC	EDR Digital Archive

### **E MARENGO DR**

### 6531 E MARENGO DR

<u>Year</u>	<u>Uses</u>	<u>Source</u>
1980	Lundstrom Robt C	Pacific Telephone

#### 6532 E MARENGO DR

<u>Year</u>	<u>Uses</u>	<u>Source</u>
1986	Chrismon Robt W	Pacific Bell
1980	Furniss Chas	Pacific Telephone

### 6535 E MARENGO DR

<u>Year</u>	<u>Uses</u>	<u>Source</u>
1995	Adams Kirk & Mary Ann	Pacific Bell
1991	Adams Kirk & Mary Ann	Pacific Bell
1980	Hauser K J	Pacific Telephone
	Hauser L	Pacific Telephone

### 6536 E MARENGO DR

<u>Year</u>	<u>Uses</u>	<u>Source</u>
1991	Rapid Acton Marketing	Pacific Bell

#### 6539 E MARENGO DR

<u>Year</u>	<u>Uses</u>	<u>Source</u>
1986	Pierson J Nicholas	Pacific Bell
1980	Pierson J Nicholas	Pacific Telephone

#### 6542 E MARENGO DR

<u>Year</u>	<u>Uses</u>	<u>Source</u>
1986	Budde S	Pacific Bell
1980	Morel M	Pacific Telephone
	Budde S	Pacific Telephone

#### 6543 E MARENGO DR

<u>Year</u>	<u>Uses</u>	<u>Source</u>
1995	HIrani Parin A & Hazy	Pacific Bell
1991	Hirani Parin A & Nazy	Pacific Bell

# E Marengo Dr

### 6546 E Marengo Dr

<u>Year</u>	<u>Uses</u>	Source
2010	BISCUITS & BUTTER BEANS	EDR Digital Archive
	BISCUITS & BUTTER BEANS	EDR Digital Archive

# **E MARENGO DR**

### 6546 E MARENGO DR

<u>Year</u>	<u>Uses</u>	<u>Source</u>
1991	Lindsey Mary E @Westminster@	Pacific Bell
	Lidsey Melane	Pacific Bell
	Lmdsey Marvyn & Joy	Pacific Bell

#### 6547 E MARENGO DR

<u>Year</u>	<u>Uses</u>	<u>Source</u>
1986	Evans Laurence C	Pacific Bell
1980	Williams Robt W	Pacific Telephone

### 6550 E MARENGO DR

<u>Year</u>	<u>Uses</u>	<u>Source</u>
1980	Eordekian Steve	Pacific Telephone

#### 6551 E MARENGO DR

<u>Year</u>	<u>Uses</u>	<u>Source</u>
1980	Shafe J B	Pacific Telephone

# **E SARRANO A AVE**

### 6511 E SARRANO A AVE

<u>Year</u>	<u>Uses</u>	<u>Source</u>
1995	Brenda J Fitness Programs	Pacific Bell

# **E SERRANO AVE**

### 6450 E SERRANO AVE

<u>Year</u>	<u>Uses</u>	<u>Source</u>
1995	Anaheim Hills Elementary School	Pacific Bell
	Anaheim Hills Elementary School	Pacific Bell
	Orange Unified School District Contd Business Division	Pacific Bell
1991	Child Care	Pacific Bell
	Anaheim Hills Elementary School	Pacific Bell
1986	Orange Unified Child Care	Pacific Bell
	Anaheim Hills Elementary School	Pacific Bell
1980	Anaheim Hills Elementary Sclnool	Pacific Telephone

# E Serrano Ave

### 6501 E Serrano Ave

<u>Year</u>	<u>Uses</u>	<u>Source</u>
2014	ORANGE COUNTY PER ARTS	EDR Digital Archive
	ORANGE COUNTY PER ARTS	EDR Digital Archive
2010	ORANGE COUNTY PER ARTS	EDR Digital Archive
	CORNERSTONE BIBLE CHURCH	EDR Digital Archive
	OC BOUTIQUE	EDR Digital Archive
	ORANGE COUNTY PER ARTS	EDR Digital Archive
	CORNERSTONE BIBLE CHURCH	EDR Digital Archive
	OC BOUTIQUE	EDR Digital Archive
2005	SUNCAL SERRANO	EDR Digital Archive
	CORNERSTONE BIBLE CHURCH	EDR Digital Archive
	SUNCAL SERRANO	EDR Digital Archive
	CORNERSTONE BIBLE CHURCH	EDR Digital Archive

# **E SERRANO AVE**

### 6501 E SERRANO AVE

<u>Year</u>	<u>Uses</u>	<u>Source</u>
1991	Anaheim Hills Liqueur	Pacific Bell

# E Serrano Ave

### 6503 E Serrano Ave

<u>Year</u>	<u>Uses</u>	<u>Source</u>
2014	ROBERT KARNS & ASSOCIATES	EDR Digital Archive
	ROBERT KARNS & ASSOCIATES	EDR Digital Archive
2010	ROBERT KARNS & ASSOCIATES	EDR Digital Archive
	ROBERT KARNS & ASSOCIATES	EDR Digital Archive
2005	ROBERT KARNS & ASSOCIATES	EDR Digital Archive
	YI RAYMOND ATA BLACKBELT ACADE	EDR Digital Archive
	YERKES CATHERINE INSUR AGCY	EDR Digital Archive
	WESTRN PAC MORTGAGE	EDR Digital Archive
	INTERNATIONAL ART CENTER	EDR Digital Archive
	ROBERT KARNS & ASSOCIATES	EDR Digital Archive
	YI RAYMOND ATA BLACKBELT ACADE	EDR Digital Archive
	YERKES CATHERINE INSUR AGCY	EDR Digital Archive
	WESTRN PAC MORTGAGE	EDR Digital Archive
	INTERNATIONAL ART CENTER	EDR Digital Archive

### **E SERRANO AVE**

# 6503 E SERRANO AVE

<u>Year</u>	<u>Uses</u>	<u>Source</u>
1995	J & H Enterprises	Pacific Bell
	Zeman Marshall Associates	Pacific Bell
	Technical Concepts Inc	Pacific Bell
1991	Zeman Marshall Associates	Pacific Bell
1986	Executive Security Systems Inc	Pacific Bell
	CE LS Corp	Pacific Bell
	COMMUNITY AS SOCIATION CONSULTANTS	Pacific Bell

# E Serrano Ave

### 6505 E Serrano Ave

<u>Year</u>	<u>Uses</u>	<u>Source</u>
2014	DON WEBER AUTOMOTIVE CONS	EDR Digital Archive
	SWEET ESTELLES BAKING SUPPLY	EDR Digital Archive
	GLADYS BRYANT FOUNDATION	EDR Digital Archive
	MEN LE DMD INC	EDR Digital Archive
	CONTEMPORARY DENTISTRY	EDR Digital Archive
	APICTURELIFE PHOTOGRAPHY	EDR Digital Archive
	B SANITARY CUSTODIAL SERVICES	EDR Digital Archive
	NEXT GENERATION GENERAL CONTRS	EDR Digital Archive
	GMB PROPERTY MANAGEMENT INC	EDR Digital Archive
	B M W BUILDERS	EDR Digital Archive
	DON WEBER AUTOMOTIVE CONS	EDR Digital Archive
	SWEET ESTELLES BAKING SUPPLY	EDR Digital Archive
	GLADYS BRYANT FOUNDATION	EDR Digital Archive
	MEN LE DMD INC	EDR Digital Archive
	CONTEMPORARY DENTISTRY	EDR Digital Archive
	B M W BUILDERS	EDR Digital Archive
	APICTURELIFE PHOTOGRAPHY	EDR Digital Archive
	B SANITARY CUSTODIAL SERVICES	EDR Digital Archive
	NEXT GENERATION GENERAL CONTRS	EDR Digital Archive
	GMB PROPERTY MANAGEMENT INC	EDR Digital Archive
2010	GMB PROPERTY MANAGEMENT INC	EDR Digital Archive
	APICTURELIFE PHOTOGRAPHY	EDR Digital Archive
	B SANITARY CUSTODIAL SERVICES	EDR Digital Archive
	NEXT GENERATION GENERAL CONTRS	EDR Digital Archive
	B M W BUILDERS	EDR Digital Archive
	FOUNDATION STABILIZATION	EDR Digital Archive
	MEN LE DMD INC	EDR Digital Archive
	CONTEMPORARY DENTISTRY	EDR Digital Archive
	B M W BUILDERS	EDR Digital Archive
	NEXT GENERATION GENERAL CONTRS	EDR Digital Archive
	APICTURELIFE PHOTOGRAPHY	EDR Digital Archive
	GMB PROPERTY MANAGEMENT INC	EDR Digital Archive
	B SANITARY CUSTODIAL SERVICES	EDR Digital Archive

<u>Year</u>	<u>Uses</u>	<u>Source</u>
2010	MEN LE DMD INC	EDR Digital Archive
	CONTEMPORARY DENTISTRY	EDR Digital Archive
	FOUNDATION STABILIZATION	EDR Digital Archive
2005	ALL THAT JAZZ	EDR Digital Archive
	CONTEMPORARY DENTISTRY	EDR Digital Archive
	WOMANS PLACE A	EDR Digital Archive
	B SANITARY CUSTODIAL SERVICES	EDR Digital Archive
	GMB PROPERTY MANAGEMENT INC	EDR Digital Archive
	B M W BUILDERS	EDR Digital Archive
	ALL THAT JAZZ	EDR Digital Archive
	CONTEMPORARY DENTISTRY	EDR Digital Archive
	B M W BUILDERS	EDR Digital Archive
	B SANITARY CUSTODIAL SERVICES	EDR Digital Archive
	GMB PROPERTY MANAGEMENT INC	EDR Digital Archive
	WOMANS PLACE A	EDR Digital Archive

# **E SERRANO AVE**

# 6505 E SERRANO AVE

<u>Year</u>	<u>Uses</u>	<u>Source</u>
1995	Raltron Electronics Inc	Pacific Bell
	Western Plering	Pacific Bell
	Marlind Inc	Pacific Bell
1991	Martid Inc	Pacific Bell
	Perma Jack Of Los Angeles & Orange Counties	Pacific Bell
1986	Brentwood International	Pacific Bell
1980	Sigma Sales	Pacific Telephone
	Sigma Three	Pacific Telephone
	Terrys Claws & Paws	Pacific Telephone

# E Serrano Ave

### 6507 E Serrano Ave

<u>Year</u>	<u>Uses</u>	<u>Source</u>
2014	DARLING NAILS	EDR Digital Archive
	CEC INC	EDR Digital Archive
	CEC INC	EDR Digital Archive
	DARLING NAILS	EDR Digital Archive
2010	DARLING NAILS	<b>EDR Digital Archive</b>

<u>Year</u>	<u>Uses</u>	<u>Source</u>
2010	DARLING NAILS	EDR Digital Archive
2005	ADONIS BEAUTY SUPPLY AND SALON	EDR Digital Archive
	DARLING NAILS	EDR Digital Archive
	DEE TRACY ACADEMY OF DANCE	EDR Digital Archive
	CURVES INTERNATIONAL INC	EDR Digital Archive
	HILDA ME SKIN CARE	EDR Digital Archive
	LYON SKIN CARE CLINIC	EDR Digital Archive
	ADONIS BEAUTY SUPPLY AND SALON	EDR Digital Archive
	DARLING NAILS	EDR Digital Archive
	DEE TRACY ACADEMY OF DANCE	EDR Digital Archive
	CURVES INTERNATIONAL INC	EDR Digital Archive
	HILDA ME SKIN CARE	EDR Digital Archive
	LYON SKIN CARE CLINIC	EDR Digital Archive

# **E SERRANO AVE**

# 6507 E SERRANO AVE

<u>Year</u>	<u>Uses</u>	<u>Source</u>
1995	Changes	Pacific Bell
	Martial Arts Academy	Pacific Bell
	Anaheim Hills Martial Arts Academy	Pacific Bell
1991	Changes	Pacific Bell
	Gunston Hall Company Inc The	Pacific Bell
1986	Changes	Pacific Bell
	Comprehensive Business Services	Pacific Bell
	Gunston Hall Company Inc The	Pacific Bell
	Gwartney Robert A	Pacific Bell

# E Serrano Ave

### 6509 E Serrano Ave

<u>Year</u>	<u>Uses</u>	<u>Source</u>
2014	INNOVATE LEARNING CENTER	EDR Digital Archive
	CALIFORNIA CLEANERS	EDR Digital Archive
	REYTEC INDUSTRIES INC	EDR Digital Archive
	EXTRA FINANCIAL SERVICES INC	EDR Digital Archive
	NEAL MUSIC INSTRUCTION	EDR Digital Archive
	DEBURR MASTER INC	EDR Digital Archive
	WORDDIALCOM USA INC	EDR Digital Archive

<u>Year</u>	<u>Uses</u>	Source
2014	NEAL MUSIC INSTRUCTION	EDR Digital Archive
	INNOVATE LEARNING CENTER	EDR Digital Archive
	DEBURR MASTER INC	EDR Digital Archive
	WORDDIALCOM USA INC	EDR Digital Archive
	CALIFORNIA CLEANERS	EDR Digital Archive
	REYTEC INDUSTRIES INC	EDR Digital Archive
	EXTRA FINANCIAL SERVICES INC	EDR Digital Archive
2010	REYTEC INDUSTRIES INC	EDR Digital Archive
	CALIFORNIA CLEANERS	EDR Digital Archive
	DEBURR MASTER INC	EDR Digital Archive
	WORDDIALCOM USA INC	EDR Digital Archive
	WORDDIALCOM USA INC	EDR Digital Archive
	INNOVATE LEARNING CENTER	EDR Digital Archive
	CROWELL BENTON L BOND & INSR	EDR Digital Archive
	NEAL MUSIC INSTRUCTION	EDR Digital Archive
	DON WEBER AUTOMOTIVE CONS	EDR Digital Archive
	DEBURR MASTER INC	EDR Digital Archive
	WORDDIALCOM USA INC	EDR Digital Archive
	WORDDIALCOM USA INC	EDR Digital Archive
	NEAL MUSIC INSTRUCTION	EDR Digital Archive
	REYTEC INDUSTRIES INC	EDR Digital Archive
	CALIFORNIA CLEANERS	EDR Digital Archive
	DON WEBER AUTOMOTIVE CONS	EDR Digital Archive
	INNOVATE LEARNING CENTER	EDR Digital Archive
	CROWELL BENTON L BOND & INSR	EDR Digital Archive
2005	CALIFORNIA CLEANERS	EDR Digital Archive
	CANYON RIM COMMUNITY CHURCH	EDR Digital Archive
	NEAL MUSIC INSTRUCTION	EDR Digital Archive
	CANYON RIM COMMUNITY CHURCH	EDR Digital Archive
	NEAL MUSIC INSTRUCTION	EDR Digital Archive
	CALIFORNIA CLEANERS	EDR Digital Archive

# **E SERRANO AVE**

### 6509 E SERRANO AVE

<u>Year</u>	<u>Uses</u>	<u>Source</u>
1995	OHIO National Life Insurance	Pacific Bell
1991	Benton L Crowell Bond & Insurance Agency	Pacific Bell

<u>Year</u>	<u>Uses</u>	<u>Source</u>
1991	Benton L Crowell Bond & Insurance Agency	Pacific Bell
	Crowell Benton L Bond & Insurance Agency	Pacific Bell
1986	Crowell Benton L Bond & Insurance Agency	Pacific Bell
	Budy Nestor M vetnnan	Pacific Bell
	Benton L Crowell Bond & Insurance Agency	Pacific Bell

# E Serrano Ave

### 6511 E Serrano Ave

<u>Year</u>	<u>Uses</u>	<u>Source</u>
2014	SITARE INC	EDR Digital Archive
	BODIES BY US	EDR Digital Archive
	AQUA DUCKS INC	EDR Digital Archive
	BODIES BY US	EDR Digital Archive
	AQUA DUCKS INC	EDR Digital Archive
	SITARE INC	EDR Digital Archive
2010	SERRANO HEIGHTS MONTESSORI	EDR Digital Archive
	CANYON MONTESSORI CENTER	EDR Digital Archive
	HILLSBOROUGH SCHOOL	EDR Digital Archive
	AQUA DUCKS INC	EDR Digital Archive
	BODIES BY US	EDR Digital Archive
	AQUA DUCKS INC	EDR Digital Archive
	BODIES BY US	EDR Digital Archive
	SERRANO HEIGHTS MONTESSORI	EDR Digital Archive
	CANYON MONTESSORI CENTER	EDR Digital Archive
	HILLSBOROUGH SCHOOL	EDR Digital Archive
2005	HILLSBOROUGH SCHOOL	EDR Digital Archive
	AQUA DUCKS SPORTS CENTER	EDR Digital Archive
	AQUA DUCKS SPORTS CENTER	EDR Digital Archive
	HILLSBOROUGH SCHOOL	EDR Digital Archive

# **E SERRANO AVE**

### 6511 E SERRANO AVE

<u>Year</u>	<u>Uses</u>	<u>Source</u>
1995	Aqua Ducks Sports Center	Pacific Bell
	Agua Duks Swim School	Pacific Bell

<u>Year</u>	<u>Uses</u>	<u>Source</u>
1991	Anaheim Hills Towne & Country Early Education Center	Pacific Bell
	Aqua Duks Sports Center	Pacific Bell
	Anaheim	Pacific Bell
1986	AN AHE IM HILLS COMMUN ITY CHURCH	Pacific Bell
	Aqua Duks Swim School	Pacific Bell
1980	Mitchell Mary Jane Acorn Realty	Pacific Telephone

# **QUINCY CIR**

### 960 QUINCY CIR

<u>Year</u>	<u>Uses</u>	<u>Source</u>
1980	Mehta Deepak & Meena	Pacific Telephone

# S Amherst Cir

### 921 S Amherst Cir

<u>Year</u>	<u>Uses</u>	<u>Source</u>
2014	JEFF LUM	EDR Digital Archive
	JEFF LUM	EDR Digital Archive
2010	JEFF LUM	EDR Digital Archive
	JEFF LUM	EDR Digital Archive

### 941 S Amherst Cir

<u>Year</u>	<u>Uses</u>	<u>Source</u>
2010	MASOOD MIAN	EDR Digital Archive
	MASOOD MIAN	EDR Digital Archive

#### 950 S Amherst Cir

<u>Year</u>	<u>Uses</u>	<u>Source</u>
2014	ITGURUS INC	EDR Digital Archive
	ITGURUS INC	EDR Digital Archive

# S Bucknell Cir

### 900 S Bucknell Cir

<u>Year</u>	<u>Uses</u>	<u>Source</u>
2014	SCOTT MICHAEL CONCRETE CNSTR	EDR Digital Archive
	SCOTT MICHAEL CONCRETE CNSTR	EDR Digital Archive
2010	SCOTT MICHAEL CONCRETE CNSTR	<b>EDR Digital Archive</b>

<u>Year</u>	<u>Uses</u>	<u>Source</u>
2010	SCOTT MICHAEL CONCRETE CNSTR	EDR Digital Archive
2005	SCOTT MICHAEL CONCRETE CNSTR	EDR Digital Archive
	SCOTT MICHAEL CONCRETE CNSTR	EDR Digital Archive

#### 910 S Bucknell Cir

<u>Year</u>	<u>Uses</u>	<u>Source</u>
2010	BETSCHEL DENNIS	EDR Digital Archive
	BETSCHEL DENNIS	EDR Digital Archive
2005	BETSCHEL DENNIS	EDR Digital Archive
	BETSCHEL DENNIS	EDR Digital Archive

### 941 S Bucknell Cir

<u>Year</u>	<u>Uses</u>	<u>Source</u>
2005	WOMANS WAY HEALTH CENTER	EDR Digital Archive
	WOMANS WAY HEALTH CENTER	EDR Digital Archive

### 950 S Bucknell Cir

<u>Year</u>	<u>Uses</u>	<u>Source</u>
2014	FREDO DWYER	EDR Digital Archive
	ISLAND BROTHER REALTY LLC	EDR Digital Archive
	FREDO DWYER	EDR Digital Archive
	ISLAND BROTHER REALTY LLC	EDR Digital Archive

# **S PEGASUS**

### 1000 S PEGASUS

<u>Year</u>	<u>Uses</u>	<u>Source</u>
1991	Burnham Leon V	Pacific Bell
1986	Bumham Leon V	Pacific Bell

### 1020 S PEGASUS

<u>Year</u>	<u>Uses</u>	<u>Source</u>
1991	Nullmeyer Sharon & Jeff	Pacific Bell
	Nullmeyer Calvin D	Pacific Bell
1986	Nullmeyer Sharon & Jeff	Pacific Bell
	Nullmeyer Calvin D	Pacific Bell
1980	Nullmeyer Calvin D	Pacific Telephone

### 1030 S PEGASUS

<u>Year</u>	<u>Uses</u>	<u>Source</u>
1991	Hona Inai	Pacific Bell

<u>Year</u>	<u>Uses</u>	<u>Source</u>
-------------	-------------	---------------

1980 Product Design Associates Pacific Telephone

# 1047 S PEGASUS

<u>Year</u>	<u>Uses</u>	<u>Source</u>
1986	Meyer Richard E	Pacific Bell
1980	Meyer Richard E	Pacific Telephone

#### 1050 S PEGASUS

<u>Year</u>	<u>Uses</u>	<u>Source</u>
1986	Hilaski Gordon	Pacific Bell
1980	Mazon Jess	Pacific Telephone
	Mazon L	Pacific Telephone

# 1060 S PEGASUS

<u>Year</u>	<u>Uses</u>	<u>Source</u>
1991	Welsh Eric A	Pacific Bell
1980	Wesh Eric A	Pacific Telephone

#### 1070 S PEGASUS

<u>Year</u>	<u>Uses</u>	<u>Source</u>
1991	Kepner L Joe	Pacific Bell
1986	Kepner L Joe	Pacific Bell
1980	Kepnr I Joe	Pacific Telephone

# 01000 S PEGASUS

<u>Year</u>	<u>Uses</u>	<u>Source</u>
1980	Burnham Craig H DDS loo	Pacific Telephone

# S Pegasus St

# 1010 S Pegasus St

<u>Year</u>	<u>Uses</u>	<u>Source</u>
2010	HVC CLEANING SERVICE INC	EDR Digital Archive
	HVC CLEANING SERVICE INC	EDR Digital Archive

# 1020 S Pegasus St

<u>Year</u>	<u>Uses</u>	<u>Source</u>
2014	NULL MEYER & ASSOCIATES	EDR Digital Archive
	NULL MEYER & ASSOCIATES	EDR Digital Archive
2010	NULL MEYER & ASSOCIATES	EDR Digital Archive
	NULL MEYER & ASSOCIATES	EDR Digital Archive

5355743-5 Page 24

<u>Year</u> <u>Uses</u> <u>Source</u>

2005 NULL MEYER & ASSOCIATES EDR Digital Archive
NULL MEYER & ASSOCIATES EDR Digital Archive

# **S PEGASUS ST**

#### 1020 S PEGASUS ST

YearUsesSource1995Nullmeyer Calvin DPacific BellNullmeyer BPacific Bell

# S Pegasus St

#### 1047 S Pegasus St

<u>Year</u>	<u>Uses</u>	<u>Source</u>
2010	SUMMIT MANAGEMENT GROUP	EDR Digital Archive
	BUDGET JANITORIAL & SUPPLIES	EDR Digital Archive
	BUDGET JANITORIAL & SUPPLIES	EDR Digital Archive
	SUMMIT MANAGEMENT GROUP	EDR Digital Archive

#### 1050 S Pegasus St

<u>rear</u>	<u>oses</u>	<u>Source</u>
2005	GOURMET PIG	EDR Digital Archive
	GOURMET PIG	EDR Digital Archive

# 1070 S Pegasus St

<u>Year</u>	<u>Uses</u>	<u>Source</u>
2010	L J KEPNER & ASSOCIATES	EDR Digital Archive
	L J KEPNER & ASSOCIATES	EDR Digital Archive

# **S QUIANC CIR**

# 999 S QUIANC CIR

<u>Year</u>	<u>Uses</u>	<u>Source</u>
1980	Reyn`lds W	Pacific Telephone

# **S Quincy Cir**

#### 960 S Quincy Cir

<u>Year</u>	<u>Uses</u>	<u>Source</u>
2014	MILIANA ENTERPRISES INC	EDR Digital Archive
	MILIANA ENTERPRISES INC	EDR Digital Archive

<u>Year</u> <u>Uses</u>	<u>Source</u>
-------------------------	---------------

2010 DAVID LEIBSOHN CONSULTING EDR Digital Archive
MILIANA ENTERPRISES INC EDR Digital Archive
DAVID LEIBSOHN CONSULTING EDR Digital Archive
MILIANA ENTERPRISES INC EDR Digital Archive

# **S QUINCY CIR**

#### 960 S QUINCY CIR

<u>Year</u>	<u>Uses</u>	<u>Source</u>
1986	Mehta Deepak & Meena	Pacific Bell

# 970 S QUINCY CIR

<u>Year</u>	<u>Uses</u>	<u>Source</u>
-------------	-------------	---------------

1980 Bedrossian Viken B Pacific Telephone

# **S Quincy Cir**

# 971 S Quincy Cir

<u>Year</u>	<u>Uses</u>	<u>Source</u>
2010	JOSEFINA SANCHEZ	EDR Digital Archive
	JOSEFINA SANCHEZ	EDR Digital Archive
2005	JOSEFINA SANCHEZ	EDR Digital Archive
	JOSEFINA SANCHEZ	EDR Digital Archive

# **S QUINCY CIR**

#### 971 S QUINCY CIR

<u>Year</u>	<u>Uses</u>	<u>Source</u>
1995	Sanchez Natividad	Pacific Bell
	Sanchez Natividad	Pacific Bell

# 981 S QUINCY CIR

<u>Year</u>	<u>Uses</u>	<u>Source</u>
1991	Moser Verne	Pacific Bell
1986	Blancas Hector J	Pacific Bell
1980	Blancas Hector J	Pacific Telephone

#### 990 S QUINCY CIR

<u>Year</u>	<u>Uses</u>	<u>Source</u>
1995	Gerkey Edw C	Pacific Bell
1991	Gerkey Edw C	Pacific Bell

5355743-5 Page 26

<u>Year</u> <u>Uses</u> <u>Source</u>

1980 Pacific Telephone Gerkey Edw C

# 991 S QUINCY CIR

<u>Year</u>	<u>Uses</u>	<u>Source</u>
1995	Peck Frank C	Pacific Bell
1991	Peck Frank C	Pacific Bell
1986	Peck Frank C	Pacific Bell

# S Quincy Cir

# 998 S Quincy Cir

<u>Year</u>	<u>Uses</u>	<u>Source</u>

2005 TRANSPORTATION ENRGY **EDR Digital Archive** 

SOLUTIONS

TRANSPORTATION ENRGY SOLUTIONS **EDR** Digital Archive

# **S QUINCY CIR**

#### 998 S QUINCY CIR

<u>Year</u>	<u>Uses</u>	<u>Source</u>
1991	Johnston Raymond J	Pacific Bell
1986	Olley Bert Realty	Pacific Bell
1980	Oley Bert Realty	Pacific Telephone

# **SERRANO**

# 6450 SERRANO

<u>Year</u>	<u>Uses</u>	<u>Source</u>
1995	Orange Unified School District Contd Business Division	Pacific Bell
	Anaheim Hills Elementary School	Pacific Bell

Page 27 5355743-5

# TARGET PROPERTY: ADDRESS NOT IDENTIFIED IN RESEARCH SOURCE

The following Target Property addresses were researched for this report, and the addresses were not identified in the research source.

Address Researched	Address Not Identified in Research Source			
6501-6513 Serrano Avenue	2014, 2010, 2005, 2002, 2001, 1997, 1992, 1975, 1971, 1970, 1966, 1965, 1961,			
	1960, 1956, 1955, 1952, 1950, 1946, 1945, 1941, 1936, 1930, 1926, 1925, 1922,			
	1921, 1920			

# ADJOINING PROPERTY: ADDRESSES NOT IDENTIFIED IN RESEARCH SOURCE

The following Adjoining Property addresses were researched for this report, and the addresses were not identified in research source.

Address Researched	Address Not Identified in Research Source
01000 S PEGASUS	2014, 2010, 2005, 2002, 2001, 1997, 1995, 1992, 1991, 1986, 1975, 1971, 1970, 1966, 1965, 1961, 1960, 1956, 1955, 1952, 1950, 1946, 1945, 1941, 1936, 1930, 1926, 1925, 1922, 1921, 1920
1000 S PEGASUS	2014, 2010, 2005, 2002, 2001, 1997, 1995, 1992, 1980, 1975, 1971, 1970, 1966, 1965, 1961, 1960, 1956, 1955, 1952, 1950, 1946, 1945, 1941, 1936, 1930, 1926, 1925, 1922, 1921, 1920
1010 S Pegasus St	2014, 2005, 2002, 2001, 1997, 1995, 1992, 1991, 1986, 1980, 1975, 1971, 1970, 1966, 1965, 1961, 1960, 1956, 1955, 1952, 1950, 1946, 1945, 1941, 1936, 1930, 1926, 1925, 1922, 1921, 1920
1010 S Pegasus St	2014, 2005, 2002, 2001, 1997, 1995, 1992, 1991, 1986, 1980, 1975, 1971, 1970, 1966, 1965, 1961, 1960, 1956, 1955, 1952, 1950, 1946, 1945, 1941, 1936, 1930, 1926, 1925, 1922, 1921, 1920
1020 S PEGASUS	2014, 2010, 2005, 2002, 2001, 1997, 1995, 1992, 1975, 1971, 1970, 1966, 1965, 1961, 1960, 1956, 1955, 1952, 1950, 1946, 1945, 1941, 1936, 1930, 1926, 1925, 1922, 1921, 1920
1020 S PEGASUS ST	2014, 2010, 2005, 2002, 2001, 1997, 1992, 1991, 1986, 1980, 1975, 1971, 1970, 1966, 1965, 1961, 1960, 1956, 1955, 1952, 1950, 1946, 1945, 1941, 1936, 1930, 1926, 1925, 1922, 1921, 1920
1020 S Pegasus St	2002, 2001, 1997, 1995, 1992, 1991, 1986, 1980, 1975, 1971, 1970, 1966, 1965, 1961, 1960, 1956, 1955, 1952, 1950, 1946, 1945, 1941, 1936, 1930, 1926, 1925, 1922, 1921, 1920
1020 S Pegasus St	2002, 2001, 1997, 1995, 1992, 1991, 1986, 1980, 1975, 1971, 1970, 1966, 1965, 1961, 1960, 1956, 1955, 1952, 1950, 1946, 1945, 1941, 1936, 1930, 1926, 1925, 1922, 1921, 1920
1030 S PEGASUS	2014, 2010, 2005, 2002, 2001, 1997, 1995, 1992, 1986, 1975, 1971, 1970, 1966, 1965, 1961, 1960, 1956, 1955, 1952, 1950, 1946, 1945, 1941, 1936, 1930, 1926, 1925, 1922, 1921, 1920
1047 S PEGASUS	2014, 2010, 2005, 2002, 2001, 1997, 1995, 1992, 1991, 1975, 1971, 1970, 1966, 1965, 1961, 1960, 1956, 1955, 1952, 1950, 1946, 1945, 1941, 1936, 1930, 1926, 1925, 1922, 1921, 1920
1047 S Pegasus St	2014, 2005, 2002, 2001, 1997, 1995, 1992, 1991, 1986, 1980, 1975, 1971, 1970, 1966, 1965, 1961, 1960, 1956, 1955, 1952, 1950, 1946, 1945, 1941, 1936, 1930, 1926, 1925, 1922, 1921, 1920

Address Researched	Address Not Identified in Research Source
1047 S Pegasus St	2014, 2005, 2002, 2001, 1997, 1995, 1992, 1991, 1986, 1980, 1975, 1971, 1970, 1966, 1965, 1961, 1960, 1956, 1955, 1952, 1950, 1946, 1945, 1941, 1936, 1930, 1926, 1925, 1922, 1921, 1920
1050 S PEGASUS	2014, 2010, 2005, 2002, 2001, 1997, 1995, 1992, 1991, 1975, 1971, 1970, 1966, 1965, 1961, 1960, 1956, 1955, 1952, 1950, 1946, 1945, 1941, 1936, 1930, 1926, 1925, 1922, 1921, 1920
1050 S Pegasus St	2014, 2010, 2002, 2001, 1997, 1995, 1992, 1991, 1986, 1980, 1975, 1971, 1970, 1966, 1965, 1961, 1960, 1956, 1955, 1952, 1950, 1946, 1945, 1941, 1936, 1930, 1926, 1925, 1922, 1921, 1920
1050 S Pegasus St	2014, 2010, 2002, 2001, 1997, 1995, 1992, 1991, 1986, 1980, 1975, 1971, 1970, 1966, 1965, 1961, 1960, 1956, 1955, 1952, 1950, 1946, 1945, 1941, 1936, 1930, 1926, 1925, 1922, 1921, 1920
1060 S PEGASUS	2014, 2010, 2005, 2002, 2001, 1997, 1995, 1992, 1986, 1975, 1971, 1970, 1966, 1965, 1961, 1960, 1956, 1955, 1952, 1950, 1946, 1945, 1941, 1936, 1930, 1926, 1925, 1922, 1921, 1920
1070 S PEGASUS	2014, 2010, 2005, 2002, 2001, 1997, 1995, 1992, 1975, 1971, 1970, 1966, 1965, 1961, 1960, 1956, 1955, 1952, 1950, 1946, 1945, 1941, 1936, 1930, 1926, 1925, 1922, 1921, 1920
1070 S Pegasus St	2014, 2005, 2002, 2001, 1997, 1995, 1992, 1991, 1986, 1980, 1975, 1971, 1970, 1966, 1965, 1961, 1960, 1956, 1955, 1952, 1950, 1946, 1945, 1941, 1936, 1930, 1926, 1925, 1922, 1921, 1920
1070 S Pegasus St	2014, 2005, 2002, 2001, 1997, 1995, 1992, 1991, 1986, 1980, 1975, 1971, 1970, 1966, 1965, 1961, 1960, 1956, 1955, 1952, 1950, 1946, 1945, 1941, 1936, 1930, 1926, 1925, 1922, 1921, 1920
2400 AVALON AVE	2014, 2010, 2005, 2001, 1997, 1995, 1992, 1991, 1986, 1980, 1975, 1971, 1970, 1966, 1965, 1961, 1960, 1956, 1955, 1952, 1950, 1946, 1945, 1941, 1936, 1930, 1926, 1925, 1922, 1921, 1920
2401 AVALON AVE	2014, 2010, 2005, 2001, 1997, 1995, 1992, 1991, 1986, 1980, 1975, 1971, 1970, 1966, 1965, 1961, 1960, 1956, 1955, 1952, 1950, 1946, 1945, 1941, 1936, 1930, 1926, 1925, 1922, 1921, 1920
2404 AVALON AVE	2014, 2010, 2005, 2001, 1997, 1995, 1992, 1991, 1986, 1980, 1975, 1971, 1970, 1966, 1965, 1961, 1960, 1956, 1955, 1952, 1950, 1946, 1945, 1941, 1936, 1930, 1926, 1925, 1922, 1921, 1920
2405 AVALON AVE	2014, 2010, 2005, 2001, 1997, 1995, 1992, 1991, 1986, 1980, 1975, 1971, 1970, 1966, 1965, 1961, 1960, 1956, 1955, 1952, 1950, 1946, 1945, 1941, 1936, 1930, 1926, 1925, 1922, 1921, 1920
6450 E SERRANO AVE	2014, 2010, 2005, 2002, 2001, 1997, 1992, 1975, 1971, 1970, 1966, 1965, 1961, 1960, 1956, 1955, 1952, 1950, 1946, 1945, 1941, 1936, 1930, 1926, 1925, 1922, 1921, 1920
6450 SERRANO	2014, 2010, 2005, 2002, 2001, 1997, 1992, 1991, 1986, 1980, 1975, 1971, 1970, 1966, 1965, 1961, 1960, 1956, 1955, 1952, 1950, 1946, 1945, 1941, 1936, 1930, 1926, 1925, 1922, 1921, 1920
6500 E CARNEGIE AVE	2014, 2010, 2005, 2002, 2001, 1997, 1992, 1975, 1971, 1970, 1966, 1965, 1961, 1960, 1956, 1955, 1952, 1950, 1946, 1945, 1941, 1936, 1930, 1926, 1925, 1921, 1920
6500 E MARENGO DR	2014, 2010, 2005, 2002, 2001, 1997, 1995, 1992, 1991, 1980, 1975, 1971, 1970, 1966, 1965, 1961, 1960, 1956, 1955, 1952, 1950, 1946, 1945, 1941, 1936, 1930, 1926, 1925, 1922, 1921, 1920
6501 E SERRANO AVE	2014, 2010, 2005, 2002, 2001, 1997, 1995, 1992, 1986, 1980, 1975, 1971, 1970, 1966, 1965, 1961, 1960, 1956, 1955, 1952, 1950, 1946, 1945, 1941, 1936, 1930, 1926, 1925, 1922, 1921, 1920

Address Researched	Address Not Identified in Research Source
6501 E Serrano Ave	2002, 2001, 1997, 1995, 1992, 1991, 1986, 1980, 1975, 1971, 1970, 1966, 1965, 1961, 1960, 1956, 1955, 1952, 1950, 1946, 1945, 1941, 1936, 1930, 1926, 1925, 1922, 1921, 1920
6501 E Serrano Ave	2002, 2001, 1997, 1995, 1992, 1991, 1986, 1980, 1975, 1971, 1970, 1966, 1965, 1961, 1960, 1956, 1955, 1952, 1950, 1946, 1945, 1941, 1936, 1930, 1926, 1925, 1922, 1921, 1920
6503 E Marengo Dr	2005, 2002, 2001, 1997, 1995, 1992, 1991, 1986, 1980, 1975, 1971, 1970, 1966, 1965, 1961, 1960, 1956, 1955, 1952, 1950, 1946, 1945, 1941, 1936, 1930, 1926, 1925, 1922, 1921, 1920
6503 E Marengo Dr	2005, 2002, 2001, 1997, 1995, 1992, 1991, 1986, 1980, 1975, 1971, 1970, 1966, 1965, 1961, 1960, 1956, 1955, 1952, 1950, 1946, 1945, 1941, 1936, 1930, 1926, 1925, 1922, 1921, 1920
6503 E Serrano Ave	2002, 2001, 1997, 1995, 1992, 1991, 1986, 1980, 1975, 1971, 1970, 1966, 1965, 1961, 1960, 1956, 1955, 1952, 1950, 1946, 1945, 1941, 1936, 1930, 1926, 1925, 1922, 1921, 1920
6503 E Serrano Ave	2002, 2001, 1997, 1995, 1992, 1991, 1986, 1980, 1975, 1971, 1970, 1966, 1965, 1961, 1960, 1956, 1955, 1952, 1950, 1946, 1945, 1941, 1936, 1930, 1926, 1925, 1922, 1921, 1920
6503 E SERRANO AVE	2014, 2010, 2005, 2002, 2001, 1997, 1992, 1980, 1975, 1971, 1970, 1966, 1965, 1961, 1960, 1956, 1955, 1952, 1950, 1946, 1945, 1941, 1936, 1930, 1926, 1925, 1922, 1921, 1920
6504 E Marengo Dr	2002, 2001, 1997, 1995, 1992, 1991, 1986, 1980, 1975, 1971, 1970, 1966, 1965, 1961, 1960, 1956, 1955, 1952, 1950, 1946, 1945, 1941, 1936, 1930, 1926, 1925, 1922, 1921, 1920
6504 E MARENGO DR	2014, 2010, 2005, 2002, 2001, 1997, 1995, 1992, 1991, 1986, 1975, 1971, 1970, 1966, 1965, 1961, 1960, 1956, 1955, 1952, 1950, 1946, 1945, 1941, 1936, 1930, 1926, 1925, 1922, 1921, 1920
6504 E Marengo Dr	2002, 2001, 1997, 1995, 1992, 1991, 1986, 1980, 1975, 1971, 1970, 1966, 1965, 1961, 1960, 1956, 1955, 1952, 1950, 1946, 1945, 1941, 1936, 1930, 1926, 1925, 1922, 1921, 1920
6505 E SERRANO AVE	2014, 2010, 2005, 2002, 2001, 1997, 1992, 1975, 1971, 1970, 1966, 1965, 1961, 1960, 1956, 1955, 1952, 1950, 1946, 1945, 1941, 1936, 1930, 1926, 1925, 1921, 1920
6505 E Serrano Ave	2002, 2001, 1997, 1995, 1992, 1991, 1986, 1980, 1975, 1971, 1970, 1966, 1965, 1961, 1960, 1956, 1955, 1952, 1950, 1946, 1945, 1941, 1936, 1930, 1926, 1925, 1922, 1921, 1920
6505 E Serrano Ave	2002, 2001, 1997, 1995, 1992, 1991, 1986, 1980, 1975, 1971, 1970, 1966, 1965, 1961, 1960, 1956, 1955, 1952, 1950, 1946, 1945, 1941, 1936, 1930, 1926, 1925, 1922, 1921, 1920
6507 E Marengo Dr	2014, 2005, 2002, 2001, 1997, 1995, 1992, 1991, 1986, 1980, 1975, 1971, 1970, 1966, 1965, 1961, 1960, 1956, 1955, 1952, 1950, 1946, 1945, 1941, 1936, 1930, 1926, 1925, 1922, 1921, 1920
6507 E MARENGO DR	2014, 2010, 2005, 2002, 2001, 1997, 1992, 1986, 1975, 1971, 1970, 1966, 1965, 1961, 1960, 1956, 1955, 1952, 1950, 1946, 1945, 1941, 1936, 1930, 1926, 1925, 1922, 1921, 1920
6507 E Marengo Dr	2014, 2005, 2002, 2001, 1997, 1995, 1992, 1991, 1986, 1980, 1975, 1971, 1970, 1966, 1965, 1961, 1960, 1956, 1955, 1952, 1950, 1946, 1945, 1941, 1936, 1930, 1926, 1925, 1922, 1921, 1920
6507 E SERRANO AVE	2014, 2010, 2005, 2002, 2001, 1997, 1992, 1980, 1975, 1971, 1970, 1966, 1965, 1961, 1960, 1956, 1955, 1952, 1950, 1946, 1945, 1941, 1936, 1930, 1926, 1925, 1922, 1921, 1920

Address Researched	Address Not Identified in Research Source
6507 E Serrano Ave	2002, 2001, 1997, 1995, 1992, 1991, 1986, 1980, 1975, 1971, 1970, 1966, 1965, 1961, 1960, 1956, 1955, 1952, 1950, 1946, 1945, 1941, 1936, 1930, 1926, 1925, 1922, 1921, 1920
6507 E Serrano Ave	2002, 2001, 1997, 1995, 1992, 1991, 1986, 1980, 1975, 1971, 1970, 1966, 1965, 1961, 1960, 1956, 1955, 1952, 1950, 1946, 1945, 1941, 1936, 1930, 1926, 1925, 1922, 1921, 1920
6508 E Carnegie Ave	2014, 2010, 2002, 2001, 1997, 1995, 1992, 1991, 1986, 1980, 1975, 1971, 1970, 1966, 1965, 1961, 1960, 1956, 1955, 1952, 1950, 1946, 1945, 1941, 1936, 1930, 1926, 1925, 1922, 1921, 1920
6508 E CARNEGIE AVE	2014, 2010, 2005, 2002, 2001, 1997, 1995, 1992, 1986, 1975, 1971, 1970, 1966, 1965, 1961, 1960, 1956, 1955, 1952, 1950, 1946, 1945, 1941, 1936, 1930, 1926, 1925, 1922, 1921, 1920
6508 E Carnegie Ave	2014, 2010, 2002, 2001, 1997, 1995, 1992, 1991, 1986, 1980, 1975, 1971, 1970, 1966, 1965, 1961, 1960, 1956, 1955, 1952, 1950, 1946, 1945, 1941, 1936, 1930, 1926, 1925, 1922, 1921, 1920
6508 E MARENGO DR	2014, 2010, 2005, 2002, 2001, 1997, 1995, 1992, 1991, 1986, 1975, 1971, 1970, 1966, 1965, 1961, 1960, 1956, 1955, 1952, 1950, 1946, 1945, 1941, 1936, 1930, 1926, 1925, 1922, 1921, 1920
6509 E SERRANO AVE	2014, 2010, 2005, 2002, 2001, 1997, 1992, 1980, 1975, 1971, 1970, 1966, 1965, 1961, 1960, 1956, 1955, 1952, 1950, 1946, 1945, 1941, 1936, 1930, 1926, 1925, 1922, 1921, 1920
6509 E Serrano Ave	2002, 2001, 1997, 1995, 1992, 1991, 1986, 1980, 1975, 1971, 1970, 1966, 1965, 1961, 1960, 1956, 1955, 1952, 1950, 1946, 1945, 1941, 1936, 1930, 1926, 1925, 1922, 1921, 1920
6509 E Serrano Ave	2002, 2001, 1997, 1995, 1992, 1991, 1986, 1980, 1975, 1971, 1970, 1966, 1965, 1961, 1960, 1956, 1955, 1952, 1950, 1946, 1945, 1941, 1936, 1930, 1926, 1925, 1922, 1921, 1920
6511 E Marengo Dr	2010, 2005, 2002, 2001, 1997, 1995, 1992, 1991, 1986, 1980, 1975, 1971, 1970, 1966, 1965, 1961, 1960, 1956, 1955, 1952, 1950, 1946, 1945, 1941, 1936, 1930, 1926, 1925, 1922, 1921, 1920
6511 E MARENGO DR	2014, 2010, 2005, 2002, 2001, 1997, 1995, 1992, 1986, 1980, 1975, 1971, 1970, 1966, 1965, 1961, 1960, 1956, 1955, 1952, 1950, 1946, 1945, 1941, 1936, 1930, 1926, 1925, 1922, 1921, 1920
6511 E Marengo Dr	2010, 2005, 2002, 2001, 1997, 1995, 1992, 1991, 1986, 1980, 1975, 1971, 1970, 1966, 1965, 1961, 1960, 1956, 1955, 1952, 1950, 1946, 1945, 1941, 1936, 1930, 1926, 1925, 1922, 1921, 1920
6511 E SARRANO A AVE	2014, 2010, 2005, 2002, 2001, 1997, 1992, 1991, 1986, 1980, 1975, 1971, 1970, 1966, 1965, 1961, 1960, 1956, 1955, 1952, 1950, 1946, 1945, 1941, 1936, 1930, 1926, 1925, 1922, 1921, 1920
6511 E SERRANO AVE	2014, 2010, 2005, 2002, 2001, 1997, 1992, 1975, 1971, 1970, 1966, 1965, 1961, 1960, 1956, 1955, 1952, 1950, 1946, 1945, 1941, 1936, 1930, 1926, 1925, 1921, 1920
6511 E Serrano Ave	2002, 2001, 1997, 1995, 1992, 1991, 1986, 1980, 1975, 1971, 1970, 1966, 1965, 1961, 1960, 1956, 1955, 1952, 1950, 1946, 1945, 1941, 1936, 1930, 1926, 1925, 1922, 1921, 1920
6511 E Serrano Ave	2002, 2001, 1997, 1995, 1992, 1991, 1986, 1980, 1975, 1971, 1970, 1966, 1965, 1961, 1960, 1956, 1955, 1952, 1950, 1946, 1945, 1941, 1936, 1930, 1926, 1925, 1922, 1921, 1920
6516 E Carnegie Ave	2014, 2010, 2002, 2001, 1997, 1995, 1992, 1991, 1986, 1980, 1975, 1971, 1970, 1966, 1965, 1961, 1960, 1956, 1955, 1952, 1950, 1946, 1945, 1941, 1936, 1930, 1926, 1925, 1922, 1921, 1920

Address Researched	Address Not Identified in Research Source
6516 E Carnegie Ave	2014, 2010, 2002, 2001, 1997, 1995, 1992, 1991, 1986, 1980, 1975, 1971, 1970, 1966, 1965, 1961, 1960, 1956, 1955, 1952, 1950, 1946, 1945, 1941, 1936, 1930, 1926, 1925, 1922, 1921, 1920
6519 E Marengo Dr	2014, 2002, 2001, 1997, 1995, 1992, 1991, 1986, 1980, 1975, 1971, 1970, 1966, 1965, 1961, 1960, 1956, 1955, 1952, 1950, 1946, 1945, 1941, 1936, 1930, 1926, 1925, 1922, 1921, 1920
6519 E Marengo Dr	2014, 2002, 2001, 1997, 1995, 1992, 1991, 1986, 1980, 1975, 1971, 1970, 1966, 1965, 1961, 1960, 1956, 1955, 1952, 1950, 1946, 1945, 1941, 1936, 1930, 1926, 1925, 1922, 1921, 1920
6523 E Marengo Dr	2002, 2001, 1997, 1995, 1992, 1991, 1986, 1980, 1975, 1971, 1970, 1966, 1965, 1961, 1960, 1956, 1955, 1952, 1950, 1946, 1945, 1941, 1936, 1930, 1926, 1925, 1922, 1921, 1920
6523 E Marengo Dr	2002, 2001, 1997, 1995, 1992, 1991, 1986, 1980, 1975, 1971, 1970, 1966, 1965, 1961, 1960, 1956, 1955, 1952, 1950, 1946, 1945, 1941, 1936, 1930, 1926, 1925, 1922, 1921, 1920
6523 E MARENGO DR	2014, 2010, 2005, 2002, 2001, 1997, 1995, 1992, 1986, 1980, 1975, 1971, 1970, 1966, 1965, 1961, 1960, 1956, 1955, 1952, 1950, 1946, 1945, 1941, 1936, 1930, 1926, 1925, 1922, 1921, 1920
6524 E Carnegie Ave	2005, 2002, 2001, 1997, 1995, 1992, 1991, 1986, 1980, 1975, 1971, 1970, 1966, 1965, 1961, 1960, 1956, 1955, 1952, 1950, 1946, 1945, 1941, 1936, 1930, 1926, 1925, 1922, 1921, 1920
6524 E Carnegie Ave	2005, 2002, 2001, 1997, 1995, 1992, 1991, 1986, 1980, 1975, 1971, 1970, 1966, 1965, 1961, 1960, 1956, 1955, 1952, 1950, 1946, 1945, 1941, 1936, 1930, 1926, 1925, 1922, 1921, 1920
6527 E Marengo Dr	2014, 2010, 2002, 2001, 1997, 1995, 1992, 1991, 1986, 1980, 1975, 1971, 1970, 1966, 1965, 1961, 1960, 1956, 1955, 1952, 1950, 1946, 1945, 1941, 1936, 1930, 1926, 1925, 1922, 1921, 1920
6527 E MARENGO DR	2014, 2010, 2005, 2002, 2001, 1997, 1995, 1992, 1991, 1975, 1971, 1970, 1966, 1965, 1961, 1960, 1956, 1955, 1952, 1950, 1946, 1945, 1941, 1936, 1930, 1926, 1925, 1922, 1921, 1920
6527 E Marengo Dr	2014, 2010, 2002, 2001, 1997, 1995, 1992, 1991, 1986, 1980, 1975, 1971, 1970, 1966, 1965, 1961, 1960, 1956, 1955, 1952, 1950, 1946, 1945, 1941, 1936, 1930, 1926, 1925, 1922, 1921, 1920
6531 E Marengo Dr	2005, 2002, 2001, 1997, 1995, 1992, 1991, 1986, 1980, 1975, 1971, 1970, 1966, 1965, 1961, 1960, 1956, 1955, 1952, 1950, 1946, 1945, 1941, 1936, 1930, 1926, 1925, 1922, 1921, 1920
6531 E MARENGO DR	2014, 2010, 2005, 2002, 2001, 1997, 1995, 1992, 1991, 1986, 1975, 1971, 1970, 1966, 1965, 1961, 1960, 1956, 1955, 1952, 1950, 1946, 1945, 1941, 1936, 1930, 1926, 1925, 1922, 1921, 1920
6531 E Marengo Dr	2005, 2002, 2001, 1997, 1995, 1992, 1991, 1986, 1980, 1975, 1971, 1970, 1966, 1965, 1961, 1960, 1956, 1955, 1952, 1950, 1946, 1945, 1941, 1936, 1930, 1926, 1925, 1922, 1921, 1920
6532 E MARENGO DR	2014, 2010, 2005, 2002, 2001, 1997, 1995, 1992, 1991, 1975, 1971, 1970, 1966, 1965, 1961, 1960, 1956, 1955, 1952, 1950, 1946, 1945, 1941, 1936, 1930, 1926, 1925, 1922, 1921, 1920
6535 E MARENGO DR	2014, 2010, 2005, 2002, 2001, 1997, 1992, 1986, 1975, 1971, 1970, 1966, 1965, 1961, 1960, 1956, 1955, 1952, 1950, 1946, 1945, 1941, 1936, 1930, 1926, 1925, 1922, 1921, 1920
6536 E MARENGO DR	2014, 2010, 2005, 2002, 2001, 1997, 1995, 1992, 1986, 1980, 1975, 1971, 1970, 1966, 1965, 1961, 1960, 1956, 1955, 1952, 1950, 1946, 1945, 1941, 1936, 1930, 1926, 1925, 1922, 1921, 1920

Address Researched	Address Not Identified in Research Source
6539 E MARENGO DR	2014, 2010, 2005, 2002, 2001, 1997, 1995, 1992, 1991, 1975, 1971, 1970, 1966, 1965, 1961, 1960, 1956, 1955, 1952, 1950, 1946, 1945, 1941, 1936, 1930, 1926, 1925, 1922, 1921, 1920
6540 E CARNEGIE AVE	2014, 2010, 2005, 2002, 2001, 1997, 1992, 1991, 1980, 1975, 1971, 1970, 1966, 1965, 1961, 1960, 1956, 1955, 1952, 1950, 1946, 1945, 1941, 1936, 1930, 1926, 1925, 1922, 1921, 1920
6540 E Carnegie Ave	2014, 2010, 2002, 2001, 1997, 1995, 1992, 1991, 1986, 1980, 1975, 1971, 1970, 1966, 1965, 1961, 1960, 1956, 1955, 1952, 1950, 1946, 1945, 1941, 1936, 1930, 1926, 1925, 1922, 1921, 1920
6540 E Carnegie Ave	2014, 2010, 2002, 2001, 1997, 1995, 1992, 1991, 1986, 1980, 1975, 1971, 1970, 1966, 1965, 1961, 1960, 1956, 1955, 1952, 1950, 1946, 1945, 1941, 1936, 1930, 1926, 1925, 1922, 1921, 1920
6542 E MARENGO DR	2014, 2010, 2005, 2002, 2001, 1997, 1995, 1992, 1991, 1975, 1971, 1970, 1966, 1965, 1961, 1960, 1956, 1955, 1952, 1950, 1946, 1945, 1941, 1936, 1930, 1926, 1925, 1922, 1921, 1920
6543 E MARENGO DR	2014, 2010, 2005, 2002, 2001, 1997, 1992, 1986, 1980, 1975, 1971, 1970, 1966, 1965, 1961, 1960, 1956, 1955, 1952, 1950, 1946, 1945, 1941, 1936, 1930, 1926, 1925, 1922, 1921, 1920
6546 E MARENGO DR	2014, 2010, 2005, 2002, 2001, 1997, 1995, 1992, 1986, 1980, 1975, 1971, 1970, 1966, 1965, 1961, 1960, 1956, 1955, 1952, 1950, 1946, 1945, 1941, 1936, 1930, 1926, 1925, 1922, 1921, 1920
6546 E Marengo Dr	2014, 2005, 2002, 2001, 1997, 1995, 1992, 1991, 1986, 1980, 1975, 1971, 1970, 1966, 1965, 1961, 1960, 1956, 1955, 1952, 1950, 1946, 1945, 1941, 1936, 1930, 1926, 1925, 1922, 1921, 1920
6546 E Marengo Dr	2014, 2005, 2002, 2001, 1997, 1995, 1992, 1991, 1986, 1980, 1975, 1971, 1970, 1966, 1965, 1961, 1960, 1956, 1955, 1952, 1950, 1946, 1945, 1941, 1936, 1930, 1926, 1925, 1922, 1921, 1920
6547 E MARENGO DR	2014, 2010, 2005, 2002, 2001, 1997, 1995, 1992, 1991, 1975, 1971, 1970, 1966, 1965, 1961, 1960, 1956, 1955, 1952, 1950, 1946, 1945, 1941, 1936, 1930, 1926, 1925, 1922, 1921, 1920
6548 E CARNEGIE AVE	2014, 2010, 2005, 2002, 2001, 1997, 1995, 1992, 1991, 1986, 1975, 1971, 1970, 1966, 1965, 1961, 1960, 1956, 1955, 1952, 1950, 1946, 1945, 1941, 1936, 1930, 1926, 1925, 1922, 1921, 1920
6548 E CARNGIE AVE	2014, 2010, 2005, 2002, 2001, 1997, 1995, 1992, 1991, 1986, 1975, 1971, 1970, 1966, 1965, 1961, 1960, 1956, 1955, 1952, 1950, 1946, 1945, 1941, 1936, 1930, 1926, 1925, 1922, 1921, 1920
6550 E MARENGO DR	2014, 2010, 2005, 2002, 2001, 1997, 1995, 1992, 1991, 1986, 1975, 1971, 1970, 1966, 1965, 1961, 1960, 1956, 1955, 1952, 1950, 1946, 1945, 1941, 1936, 1930, 1926, 1925, 1922, 1921, 1920
6551 E MARENGO DR	2014, 2010, 2005, 2002, 2001, 1997, 1995, 1992, 1991, 1986, 1975, 1971, 1970, 1966, 1965, 1961, 1960, 1956, 1955, 1952, 1950, 1946, 1945, 1941, 1936, 1930, 1926, 1925, 1922, 1921, 1920
6556 E CARNEGIE AVE	2014, 2010, 2005, 2002, 2001, 1997, 1995, 1992, 1980, 1975, 1971, 1970, 1966, 1965, 1961, 1960, 1956, 1955, 1952, 1950, 1946, 1945, 1941, 1936, 1930, 1926, 1925, 1922, 1921, 1920
6556 E Carnegie Ave	2010, 2005, 2002, 2001, 1997, 1995, 1992, 1991, 1986, 1980, 1975, 1971, 1970, 1966, 1965, 1961, 1960, 1956, 1955, 1952, 1950, 1946, 1945, 1941, 1936, 1930, 1926, 1925, 1922, 1921, 1920
6556 E Carnegie Ave	2010, 2005, 2002, 2001, 1997, 1995, 1992, 1991, 1986, 1980, 1975, 1971, 1970, 1966, 1965, 1961, 1960, 1956, 1955, 1952, 1950, 1946, 1945, 1941, 1936, 1930, 1926, 1925, 1922, 1921, 1920

Address Researched	Address Not Identified in Research Source
6561 E CARNEGIE AVE	2014, 2010, 2005, 2002, 2001, 1997, 1995, 1992, 1991, 1980, 1975, 1971, 1970, 1966, 1965, 1961, 1960, 1956, 1955, 1952, 1950, 1946, 1945, 1941, 1936, 1930, 1926, 1925, 1922, 1921, 1920
6564 E CARNEGIE AVE	2014, 2010, 2005, 2002, 2001, 1997, 1992, 1991, 1986, 1980, 1975, 1971, 1970, 1966, 1965, 1961, 1960, 1956, 1955, 1952, 1950, 1946, 1945, 1941, 1936, 1930, 1926, 1925, 1922, 1921, 1920
6570 E CARNEGIE AVE	2014, 2010, 2005, 2002, 2001, 1997, 1992, 1991, 1986, 1980, 1975, 1971, 1970, 1966, 1965, 1961, 1960, 1956, 1955, 1952, 1950, 1946, 1945, 1941, 1936, 1930, 1926, 1925, 1922, 1921, 1920
6570 E Carnegie Ave	2002, 2001, 1997, 1995, 1992, 1991, 1986, 1980, 1975, 1971, 1970, 1966, 1965, 1961, 1960, 1956, 1955, 1952, 1950, 1946, 1945, 1941, 1936, 1930, 1926, 1925, 1922, 1921, 1920
6570 E Carnegie Ave	2002, 2001, 1997, 1995, 1992, 1991, 1986, 1980, 1975, 1971, 1970, 1966, 1965, 1961, 1960, 1956, 1955, 1952, 1950, 1946, 1945, 1941, 1936, 1930, 1926, 1925, 1922, 1921, 1920
6575 E CARNEGIE AVE	2014, 2010, 2005, 2002, 2001, 1997, 1992, 1991, 1986, 1980, 1975, 1971, 1970, 1966, 1965, 1961, 1960, 1956, 1955, 1952, 1950, 1946, 1945, 1941, 1936, 1930, 1926, 1925, 1922, 1921, 1920
6587 E Carnegie Ave	2014, 2002, 2001, 1997, 1995, 1992, 1991, 1986, 1980, 1975, 1971, 1970, 1966, 1965, 1961, 1960, 1956, 1955, 1952, 1950, 1946, 1945, 1941, 1936, 1930, 1926, 1925, 1922, 1921, 1920
6587 E Carnegie Ave	2014, 2002, 2001, 1997, 1995, 1992, 1991, 1986, 1980, 1975, 1971, 1970, 1966, 1965, 1961, 1960, 1956, 1955, 1952, 1950, 1946, 1945, 1941, 1936, 1930, 1926, 1925, 1922, 1921, 1920
900 S Bucknell Cir	2002, 2001, 1997, 1995, 1992, 1991, 1986, 1980, 1975, 1971, 1970, 1966, 1965, 1961, 1960, 1956, 1955, 1952, 1950, 1946, 1945, 1941, 1936, 1930, 1926, 1925, 1922, 1921, 1920
900 S Bucknell Cir	2002, 2001, 1997, 1995, 1992, 1991, 1986, 1980, 1975, 1971, 1970, 1966, 1965, 1961, 1960, 1956, 1955, 1952, 1950, 1946, 1945, 1941, 1936, 1930, 1926, 1925, 1922, 1921, 1920
910 S Bucknell Cir	2014, 2002, 2001, 1997, 1995, 1992, 1991, 1986, 1980, 1975, 1971, 1970, 1966, 1965, 1961, 1960, 1956, 1955, 1952, 1950, 1946, 1945, 1941, 1936, 1930, 1926, 1925, 1922, 1921, 1920
910 S Bucknell Cir	2014, 2002, 2001, 1997, 1995, 1992, 1991, 1986, 1980, 1975, 1971, 1970, 1966, 1965, 1961, 1960, 1956, 1955, 1952, 1950, 1946, 1945, 1941, 1936, 1930, 1926, 1925, 1922, 1921, 1920
921 S Amherst Cir	2005, 2002, 2001, 1997, 1995, 1992, 1991, 1986, 1980, 1975, 1971, 1970, 1966, 1965, 1961, 1960, 1956, 1955, 1952, 1950, 1946, 1945, 1941, 1936, 1930, 1926, 1925, 1922, 1921, 1920
921 S Amherst Cir	2005, 2002, 2001, 1997, 1995, 1992, 1991, 1986, 1980, 1975, 1971, 1970, 1966, 1965, 1961, 1960, 1956, 1955, 1952, 1950, 1946, 1945, 1941, 1936, 1930, 1926, 1925, 1922, 1921, 1920
941 S Amherst Cir	2014, 2005, 2002, 2001, 1997, 1995, 1992, 1991, 1986, 1980, 1975, 1971, 1970, 1966, 1965, 1961, 1960, 1956, 1955, 1952, 1950, 1946, 1945, 1941, 1936, 1930, 1926, 1925, 1922, 1921, 1920
941 S Amherst Cir	2014, 2005, 2002, 2001, 1997, 1995, 1992, 1991, 1986, 1980, 1975, 1971, 1970, 1966, 1965, 1961, 1960, 1956, 1955, 1952, 1950, 1946, 1945, 1941, 1936, 1930, 1926, 1925, 1922, 1921, 1920
941 S Bucknell Cir	2014, 2010, 2002, 2001, 1997, 1995, 1992, 1991, 1986, 1980, 1975, 1971, 1970, 1966, 1965, 1961, 1960, 1956, 1955, 1952, 1950, 1946, 1945, 1941, 1936, 1930, 1926, 1925, 1922, 1921, 1920

Address Researched	Address Not Identified in Research Source
941 S Bucknell Cir	2014, 2010, 2002, 2001, 1997, 1995, 1992, 1991, 1986, 1980, 1975, 1971, 1970, 1966, 1965, 1961, 1960, 1956, 1955, 1952, 1950, 1946, 1945, 1941, 1936, 1930, 1926, 1925, 1922, 1921, 1920
950 S Amherst Cir	2010, 2005, 2002, 2001, 1997, 1995, 1992, 1991, 1986, 1980, 1975, 1971, 1970, 1966, 1965, 1961, 1960, 1956, 1955, 1952, 1950, 1946, 1945, 1941, 1936, 1930, 1926, 1925, 1922, 1921, 1920
950 S Amherst Cir	2010, 2005, 2002, 2001, 1997, 1995, 1992, 1991, 1986, 1980, 1975, 1971, 1970, 1966, 1965, 1961, 1960, 1956, 1955, 1952, 1950, 1946, 1945, 1941, 1936, 1930, 1926, 1925, 1922, 1921, 1920
950 S Bucknell Cir	2010, 2005, 2002, 2001, 1997, 1995, 1992, 1991, 1986, 1980, 1975, 1971, 1970, 1966, 1965, 1961, 1960, 1956, 1955, 1952, 1950, 1946, 1945, 1941, 1936, 1930, 1926, 1925, 1922, 1921, 1920
950 S Bucknell Cir	2010, 2005, 2002, 2001, 1997, 1995, 1992, 1991, 1986, 1980, 1975, 1971, 1970, 1966, 1965, 1961, 1960, 1956, 1955, 1952, 1950, 1946, 1945, 1941, 1936, 1930, 1926, 1925, 1922, 1921, 1920
960 QUINCY CIR	2014, 2010, 2005, 2002, 2001, 1997, 1995, 1992, 1991, 1986, 1975, 1971, 1970, 1966, 1965, 1961, 1960, 1956, 1955, 1952, 1950, 1946, 1945, 1941, 1936, 1930, 1926, 1925, 1922, 1921, 1920
960 S Quincy Cir	2005, 2002, 2001, 1997, 1995, 1992, 1991, 1986, 1980, 1975, 1971, 1970, 1966, 1965, 1961, 1960, 1956, 1955, 1952, 1950, 1946, 1945, 1941, 1936, 1930, 1926, 1925, 1922, 1921, 1920
960 S QUINCY CIR	2014, 2010, 2005, 2002, 2001, 1997, 1995, 1992, 1991, 1980, 1975, 1971, 1970, 1966, 1965, 1961, 1960, 1956, 1955, 1952, 1950, 1946, 1945, 1941, 1936, 1930, 1926, 1925, 1922, 1921, 1920
960 S Quincy Cir	2005, 2002, 2001, 1997, 1995, 1992, 1991, 1986, 1980, 1975, 1971, 1970, 1966, 1965, 1961, 1960, 1956, 1955, 1952, 1950, 1946, 1945, 1941, 1936, 1930, 1926, 1925, 1922, 1921, 1920
970 S QUINCY CIR	2014, 2010, 2005, 2002, 2001, 1997, 1995, 1992, 1991, 1986, 1975, 1971, 1970, 1966, 1965, 1961, 1960, 1956, 1955, 1952, 1950, 1946, 1945, 1941, 1936, 1930, 1926, 1925, 1922, 1921, 1920
971 S QUINCY CIR	2014, 2010, 2005, 2002, 2001, 1997, 1992, 1991, 1986, 1980, 1975, 1971, 1970, 1966, 1965, 1961, 1960, 1956, 1955, 1952, 1950, 1946, 1945, 1941, 1936, 1930, 1926, 1925, 1922, 1921, 1920
971 S Quincy Cir	2014, 2002, 2001, 1997, 1995, 1992, 1991, 1986, 1980, 1975, 1971, 1970, 1966, 1965, 1961, 1960, 1956, 1955, 1952, 1950, 1946, 1945, 1941, 1936, 1930, 1926, 1925, 1922, 1921, 1920
971 S Quincy Cir	2014, 2002, 2001, 1997, 1995, 1992, 1991, 1986, 1980, 1975, 1971, 1970, 1966, 1965, 1961, 1960, 1956, 1955, 1952, 1950, 1946, 1945, 1941, 1936, 1930, 1926, 1925, 1922, 1921, 1920
981 S QUINCY CIR	2014, 2010, 2005, 2002, 2001, 1997, 1995, 1992, 1975, 1971, 1970, 1966, 1965, 1961, 1960, 1956, 1955, 1952, 1950, 1946, 1945, 1941, 1936, 1930, 1926, 1925, 1922, 1921, 1920
990 S QUINCY CIR	2014, 2010, 2005, 2002, 2001, 1997, 1992, 1986, 1975, 1971, 1970, 1966, 1965, 1961, 1960, 1956, 1955, 1952, 1950, 1946, 1945, 1941, 1936, 1930, 1926, 1925, 1922, 1921, 1920
991 S QUINCY CIR	2014, 2010, 2005, 2002, 2001, 1997, 1992, 1980, 1975, 1971, 1970, 1966, 1965, 1961, 1960, 1956, 1955, 1952, 1950, 1946, 1945, 1941, 1936, 1930, 1926, 1925, 1922, 1921, 1920
998 S QUINCY CIR	2014, 2010, 2005, 2002, 2001, 1997, 1995, 1992, 1975, 1971, 1970, 1966, 1965, 1961, 1960, 1956, 1955, 1952, 1950, 1946, 1945, 1941, 1936, 1930, 1926, 1925, 1922, 1921, 1920

Address Researched	Address Not Identified in Research Source
998 S Quincy Cir	2014, 2010, 2002, 2001, 1997, 1995, 1992, 1991, 1986, 1980, 1975, 1971, 1970, 1966, 1965, 1961, 1960, 1956, 1955, 1952, 1950, 1946, 1945, 1941, 1936, 1930, 1926, 1925, 1922, 1921, 1920
998 S Quincy Cir	2014, 2010, 2002, 2001, 1997, 1995, 1992, 1991, 1986, 1980, 1975, 1971, 1970, 1966, 1965, 1961, 1960, 1956, 1955, 1952, 1950, 1946, 1945, 1941, 1936, 1930, 1926, 1925, 1922, 1921, 1920
999 S QUIANC CIR	2014, 2010, 2005, 2002, 2001, 1997, 1995, 1992, 1991, 1986, 1975, 1971, 1970, 1966, 1965, 1961, 1960, 1956, 1955, 1952, 1950, 1946, 1945, 1941, 1936, 1930, 1926, 1925, 1922, 1921, 1920

# Serrano Anaheim

6501-6513 Serrano Avenue Anaheim, CA 92807

Inquiry Number: 5355743.8

July 10, 2018

# **EDR Building Permit Report**

**Target Property and Adjoining Properties** 



6 Armstrong Road Shelton, CT 06484 800.352.0050 www.edrnet.com

#### **TABLE OF CONTENTS**

### **SECTION**

**About This Report** 

**Executive Summary** 

**Findings** 

**Glossary** 

**Thank you for your business.**Please contact EDR at 1-800-352-0050 with any questions or comments.

#### **Disclaimer - Copyright and Trademark Notice**

This Report contains certain information obtained from a variety of public and other sources reasonably available to Environmental Data Resources, Inc. It cannot be concluded from this Report that coverage information for the target and surrounding properties does not exist from other sources. NO WARRANTY EXPRESSED OR IMPLIED, IS MADE WHATSOEVER IN CONNECTION WITH THIS REPORT. ENVIRONMENTAL DATA RESOURCES, INC. SPECIFICALLY DISCLAIMS THE MAKING OF ANY SUCH WARRANTIES, INCLUDING WITHOUT LIMITATION, MERCHANTABILITY OR FITNESS FOR A PARTICULAR USE OR PURPOSE. ALL RISK IS ASSUMED BY THE USER. IN NO EVENT SHALL ENVIRONMENTAL DATA RESOURCES, INC. BE LIABLE TO ANYONE, WHETHER ARISING OUT OF ERRORS OR OMISSIONS, NEGLIGENCE, ACCIDENT OR ANY OTHER CAUSE, FOR ANY LOSS OR DAMAGE, INCLUDING. WITHOUT LIMITATION, SPECIAL, INCIDENTAL, CONSEQUENTIAL, OR EXEMPLARY DAMAGES. ANY LIABILITY ON THE PART OF ENVIRONMENTAL DATA RESOURCES, INC. IS STRICTLY LIMITED TO A REFUND OF THE AMOUNT PAID FOR THIS REPORT. Purchaser accepts this Report "AS IS". Any analyses, estimates, ratings, environmental risk levels or risk codes provided in this Report are provided for illustrative purposes only, and are not intended to provide, nor should they be interpreted as providing any facts regarding, or prediction orforecast of, any environmental risk for any property. Only a Phase I Environmental Site Assessment performed by an environmental professional can provide information regarding the environmental risk for any property. Additionally, the information provided in this Report is not to be construed as legal advice.

Copyright 2017 by Environmental Data Resources, Inc. All rights reserved. Reproduction in any media or format, in whole or in part, of any report or map of Environmental Data Resources, Inc. or its affiliates is prohibited without prior written permission.

EDR and its logos (including Sanborn and Sanborn Map) are trademarks of Environmental Data Resources, Inc. or its affiliates. All other trademarks used herein are the property of their respective owners.

#### EDR BUILDING PERMIT REPORT

#### **About This Report**

The EDR Building Permit Report provides a practical and efficient method to search building department records for indications of environmental conditions. Generated via a search of municipal building permit records gathered from more than 1,600 cities nationwide, this report will assist you in meeting the search requirements of EPA's Standards and Practices for All Appropriate Inquiries (40 CFR Part 312), the ASTM Standard Practice for Environmental Site Assessments (E 1527-13), or custom requirements developed for the evaluation of environmental risk associated with a parcel of real estate.

Building permit data can be used to identify current and/or former operations and structures/features of environmental concern. The data can provide information on a target property and adjoining properties such as the presence of underground storage tanks, pump islands, sumps, drywells, etc., as well as information regarding water, sewer, natural gas, electrical connection dates, and current/former septic tanks.

#### **ASTM and EPA Requirements**

ASTM E 1527-13 lists building department records as a "standard historical source," as detailed in § 8.3.4.7: "Building Department Records - The term building department records means those records of the local government in which the property is located indicating permission of the local government to construct, alter, or demolish improvements on the property." ASTM also states that "Uses in the area surrounding the property shall be identified in the report, but this task is required only to the extent that this information is revealed in the course of researching the property itself."

EPA's Standards and Practices for All Appropriate Inquires (AAI) states: "§312.24: Reviews of historical sources of information. (a) Historical documents and records must be reviewed for the purposes of achieving the objectives and performance factors of §312.20(e) and (f). Historical documents and records may include, but are not limited to, aerial photographs, fire insurance maps, building department records, chain of title documents, and land use records."

#### Methodology

EDR has developed the EDR Building Permit Report through our partnership with BuildFax, the nation's largest repository of building department records. BuildFax collects, updates, and manages building department records from local municipal governments. The database now includes 30 million permits, on more than 10 million properties across 1,600 cities in the United States.

The EDR Building Permit Report comprises local municipal building permit records, gathered directly from local jurisdictions, including both target property and adjoining properties. Years of coverage vary by municipality. Data reported includes (where available): date of permit, permit type, permit number, status, valuation, contractor company, contractor name, and description.

Incoming permit data is checked at seven stages in a regimented quality control process, from initial data source interview, to data preparation, through final auditing. To ensure the building department is accurate, each of the seven quality control stages contains, on average, 15 additional quality checks, resulting in a process of approximately 105 quality control "touch points."

For more information about the EDR Building Permit Report, please contact your EDR Account Executive at (800) 352-0050.





# **EXECUTIVE SUMMARY: SEARCH DOCUMENTATION**

A search of building department records was conducted by Environmental Data Resources, Inc (EDR) on behalf of Leighton and Associates, Inc. on Jul 10, 2018.

#### **TARGET PROPERTY**

6501-6513 Serrano Avenue Anaheim, CA 92807

#### **SEARCH METHODS**

EDR searches available lists for both the Target Property and Surrounding Properties.

#### **RESEARCH SUMMARY**

Building permits identified: YES

The following research sources were consulted in the preparation of this report. An "X" indicates where information was identified in the source and provided in this report.

# **Anaheim**

<u>Year</u>	Source	<u>TP</u>	<u>Adjoining</u>
2018	City of Anaheim, Planning & Building Department		Χ
2017	City of Anaheim, Planning & Building Department		Х
2016	City of Anaheim, Planning & Building Department		X
	City of Anaheim, Planning & Building Department	Χ	
2015	City of Anaheim, Planning & Building Department		X
2014	City of Anaheim, Planning & Building Department		Х
2013	City of Anaheim, Planning & Building Department		Χ
2012	City of Anaheim, Planning & Building Department		X
	City of Anaheim, Planning & Building Department	Χ	
2011	City of Anaheim, Planning & Building Department		X
2010	City of Anaheim, Planning & Building Department		Χ
2009	City of Anaheim, Planning & Building Department		X
2008	City of Anaheim, Planning & Building Department		Χ
2007	City of Anaheim, Planning & Building Department		Χ
2006	City of Anaheim, Planning & Building Department		Χ
2005	City of Anaheim, Planning & Building Department		X
	City of Anaheim, Planning & Building Department	Χ	
2004	City of Anaheim, Planning & Building Department		X
2003	City of Anaheim, Planning & Building Department		X
	City of Anaheim, Planning & Building Department	Χ	
2002	City of Anaheim, Planning & Building Department		X
	City of Anaheim, Planning & Building Department	Χ	
2001	City of Anaheim, Planning & Building Department		Χ
2000	City of Anaheim, Planning & Building Department		X
<u>Orange</u>			
<u>Year</u>	Source	<u>TP</u>	<u>Adjoining</u>
2018	City of Orange, Community Development		

# **EXECUTIVE SUMMARY: SEARCH DOCUMENTATION**

<u>Year</u>	<u>Source</u>	<u>TP</u>	<u>Adjoining</u>
2017	City of Orange, Community Development		
2016	City of Orange, Community Development		
2015	City of Orange, Community Development		
2014	City of Orange, Community Development		
2013	City of Orange, Community Development		
2012	City of Orange, Community Development		
2011	City of Orange, Community Development		
2010	City of Orange, Community Development		
2009	City of Orange, Community Development		
2008	City of Orange, Community Development		
2007	City of Orange, Community Development		
2006	City of Orange, Community Development		
2005	City of Orange, Community Development		
2004	City of Orange, Community Development		X
2003	City of Orange, Community Development		X
2002	City of Orange, Community Development		
2001	City of Orange, Community Development		
2000	City of Orange, Community Development		
1999	City of Orange, Community Development		
1998	City of Orange, Community Development		
1997	City of Orange, Community Development		
1996	City of Orange, Community Development		
1995	City of Orange, Community Development		
1994	City of Orange, Community Development		
1993	City of Orange, Community Development		
1992	City of Orange, Community Development		
1991	City of Orange, Community Development		
1990	City of Orange, Community Development		
1989	City of Orange, Community Development		
1988	City of Orange, Community Development		

# **BUILDING DEPARTMENT RECORDS SEARCHED**

Name: Anaheim Years: 2000-2018

Source: City of Anaheim, Planning & Building Department, Anaheim, CA

Phone: (714) 765-5153

Name: Orange Years: 1988-2018

Source: City of Orange, Community Development, ORANGE, CA

Phone: (714) 744-7200

Name: Burbank Years: 1970-2017

Source: City of Burbank, Building Division, BURBANK, CA

Phone: (818) 238-5220

Name: Garden Grove Years: 1960-2018

Source: City of Garden Grove, Community Development, Garden Grove, CA

Phone: (714) 741-5000

Name: Orange County Years: 1990-2018

Source: Orange County, Planning and Development Services, LAGUNA HILLS, CA

Phone: (714) 834-5238

Name: Huntington Beach

Years: 1996-2018

Source: Huntington Beach, Dept. of Building and Safety, HUNTINGTON BEACH, CA

Phone: (714) 536-5241

#### **TARGET PROPERTY DETAIL**

**6501-6513 Serrano Avenue Anaheim, CA 92807** 

#### 6501 E SERRANO AVE

Date: 8/22/2003

Permit Type:

Description: Tenant Improvement. Convert existing B occupancy to A-3 (Church)

Permit Description: Work Class: Proposed Use:

Permit Number: BLD2001-04166

Status:

Valuation: \$0.00

Contractor Company: Contractor Name:

Date: 4/18/2003

Permit Type:

Description: Tenant Improvement. Convert existing B occupancy to A-3 (Church) REF BLD2001-

00672

Permit Description:

Work Class: Residential Remodel

Proposed Use:

Permit Number: PLM2003-00672

Status:

Valuation: \$0.00

Contractor Company:

Contractor Name: JANLOU CONSTRUCTION COMPANY

Date: 1/14/2003

Permit Type:

Description: Mechanical for Tenant Improvement. Convert existing B occupancy to A-3 (Church)

Ref: BLD2003-00029

Permit Description:

Work Class: Residential Remodel

Proposed Use:

Permit Number: MEC2003-00029

Status:

Valuation: \$0.00

Contractor Company:

Contractor Name: PROGRESSIVE MARINE & MAINTENANCE

Date: 10/2/2002

Permit Type:

Description: Tenant Improvement. Convert existing B occupancy to A-3 (Church)REF BLD2001-

04166

Permit Description:

Work Class: Residential Remodel

Proposed Use:

Permit Number: ELE2002-01609

Status:

Valuation: \$0.00

Contractor Company:

Contractor Name: PROGRESSIVE MARINE & MAINTENANCE

Date: 9/23/2002

Permit Type:

Description: Meter pedestal for Traffic Signal

Permit Description:

Work Class: Miscellaneous

Proposed Use:

Permit Number: ELE2002-01547

Status:

Valuation: \$0.00

Contractor Company:

Contractor Name: SIERRA PACIFIC ELECTRICAL CONT

Date: 1/16/2002

Permit Type:

Description: Install 8 w x 2 h non electrical sign " Cornerstone Bible Church ".

Permit Description:

Work Class: New Attached to Structure Sign

Proposed Use:

Permit Number: SGN2002-00009

Status:

Valuation: \$400.00

**Contractor Company:** 

Contractor Name: JANLOU CONSTRUCTION

#### **6501-6513 SERRANO AVENUE**

Date: 8/22/2003

Permit Type:

Description: Tenant Improvement. Convert existing B occupancy to A-3 (Church)

Permit Description: Work Class: Proposed Use:

Permit Number: BLD2001-04166

Status:

Valuation: \$0.00 Contractor Company:

Contractor Name:

Date: 4/18/2003

Permit Type:

Description: Tenant Improvement. Convert existing B occupancy to A-3 (Church) REF BLD2001-

00672

Permit Description:

Work Class: Residential Remodel

Proposed Use:

Permit Number: PLM2003-00672

Status:

Valuation: \$0.00

**Contractor Company:** 

Contractor Name: JANLOU CONSTRUCTION COMPANY

5355743-8

Date: 1/14/2003

Permit Type:

Description: Mechanical for Tenant Improvement. Convert existing B occupancy to A-3 (Church)

Ref: BLD2003-00029

Permit Description:

Work Class: Residential Remodel

Proposed Use:

Permit Number: MEC2003-00029

Status:

Valuation: \$0.00

**Contractor Company:** 

Contractor Name: PROGRESSIVE MARINE & MAINTENANCE

Date: 10/2/2002

Permit Type:

Description: Tenant Improvement. Convert existing B occupancy to A-3 (Church)REF BLD2001-

04166

Permit Description:

Work Class: Residential Remodel

Proposed Use:

Permit Number: ELE2002-01609

Status:

Valuation: \$0.00

Contractor Company:

Contractor Name: PROGRESSIVE MARINE & MAINTENANCE

Date: 9/23/2002

Permit Type:

Description: Meter pedestal for Traffic Signal

Permit Description:

Work Class: Miscellaneous

Proposed Use:

Permit Number: ELE2002-01547

Status:

Valuation: \$0.00

Contractor Company:

Contractor Name: SIERRA PACIFIC ELECTRICAL CONT

Date: 1/16/2002

Permit Type:

Description: Install 8 w x 2 h non electrical sign " Cornerstone Bible Church ".

Permit Description:

Work Class: New Attached to Structure Sign

Proposed Use:

Permit Number: SGN2002-00009

Status:

Valuation: \$400.00

**Contractor Company:** 

Contractor Name: JANLOU CONSTRUCTION

#### 6503 E SERRANO AVE

Date: 4/7/2003

Permit Type:

Description: Install (1) 4x8 illuminated wall sign "Karate for Kids"

Permit Description:

Work Class: New Attached to Structure Sign

Proposed Use:

Permit Number: SGN2003-00054

Status:

Valuation: \$1,800.00

Contractor Company:

Contractor Name: SANG SOP CHU

#### 6505 E SERRANO AVE STE B

Date: 5/10/2012 Permit Type: SGN

Description: Install (1) illuminated sign for "Kumon"

Permit Description: Sign Permit

Work Class: New Attached to Structure Sign

Proposed Use:

Permit Number: SGN2012-00065

Status: Issued Valuation: \$750.00

**Contractor Company:** 

Contractor Name: LASZLO GYORGYEI

Date: 11/19/2003

Permit Type:

Description: Mechanical for Tenant Improvement. 1053sf dental Tl. BLD2003-03608

Permit Description:

Work Class: Residential Remodel

Proposed Use:

Permit Number: MEC2003-01181

Status:

Valuation: \$0.00

Contractor Company:

Contractor Name: BOICE ENGINEERING AND DEVELOPMENT

Date: 10/1/2003

Permit Type:

Description: Tenant Improvement. 1053sf dental TI.

Permit Description:

Work Class: Residential Remodel

Proposed Use:

Permit Number: ELE2003-01671

Status:

Valuation: \$0.00

Contractor Company:

Contractor Name: BOICE ENGINEERING AND DEVELOPMENT

Date: 10/1/2003

Permit Type:

Description: Tenant Improvement. 1053sf dental TI. REF BLD2003-03608

Permit Description:

Work Class: Residential Remodel

Proposed Use:

Permit Number: PLM2003-01608

Status:

Valuation: \$0.00

**Contractor Company:** 

Contractor Name: BOICE ENGINEERING AND DEVELOPMENT

#### 6505 E SERRANO AVE STE C

Date: 5/10/2012 Permit Type: SGN

Description: Install (1) illuminated sign for "Kumon"

Permit Description: Sign Permit

Work Class: New Attached to Structure Sign

Proposed Use:

Permit Number: SGN2012-00065

Status: Issued Valuation: \$750.00

**Contractor Company:** 

Contractor Name: LASZLO GYORGYEI

Date: 11/19/2003

Permit Type:

Description: Mechanical for Tenant Improvement. 1053sf dental TI. BLD2003-03608

Permit Description:

Work Class: Residential Remodel

Proposed Use:

Permit Number: MEC2003-01181

Status:

Valuation: \$0.00

Contractor Company:

Contractor Name: BOICE ENGINEERING AND DEVELOPMENT

Date: 10/1/2003

Permit Type:

Description: Tenant Improvement. 1053sf dental TI.

Permit Description:

Work Class: Residential Remodel

Proposed Use:

Permit Number: ELE2003-01671

Status:

Valuation: \$0.00

Contractor Company:

Contractor Name: BOICE ENGINEERING AND DEVELOPMENT

Date: 10/1/2003

Permit Type:

Description: Tenant Improvement. 1053sf dental TI. REF BLD2003-03608

Permit Description:

Work Class: Residential Remodel

Proposed Use:

Permit Number: PLM2003-01608

Status:

Valuation: \$0.00

Contractor Company:

Contractor Name: BOICE ENGINEERING AND DEVELOPMENT

#### 6507 E SERRANO AVE STE C

Date: **11/15/2016**Permit Type: **BLD** 

Description: Mechanical to replace commercial ground-mounted air conditioning unit within

existing screening.

Permit Description: **Building Permit**Work Class: Tenant Improvement

Proposed Use:

Permit Number: BLD2016-05498

Status: Issued Valuation: \$0.00

Contractor Company:

Contractor Name: J D P AIR CONDITIONING AND HEATING

Date: 8/9/2005

Permit Type:

Description: Tenant improvement pedicure shop.

Permit Description: Work Class: Proposed Use:

Permit Number: BLD2005-01846

Status:

Valuation: \$0.00

Contractor Company: Contractor Name:

Date: 8/2/2005

Permit Type:

Description: Electrical for tenant improvement pedicure shop; REFBLD2005-01846

Permit Description: Work Class: Proposed Use:

Permit Number: ELE2005-01096

Status:

Valuation: \$0.00

Contractor Company: Contractor Name:

Date: 8/1/2005

Permit Type:

Description: Plumbing for tenant improvement pedicure spas.; REFBLD2005-01846

Permit Description: Work Class: Proposed Use:

Permit Number: PLM2005-00950

Status:

Valuation: \$0.00

Contractor Company: Contractor Name:

#### 6509 E SERRANO AVE

Date: 2/11/2016
Permit Type: BLD

Description: Tenant Improvement: Extend metal framed wall to full height (9 ft to 10ft).

Permit Description: **Building Permit**Work Class: Tenant Improvement

Proposed Use: Additions Alteratiopns and Conversion nonresidential and nonhousekeeping

Permit Number: BLD2015-06637

Status: Issued Valuation: \$15,000.00

Contractor Company: Contractor Name:

5355743-8

Date: 5/16/2012
Permit Type: SGN

Description: Install (1) Illuminated cabinet sign for "Innovate learning center"

Permit Description: Sign Permit

Work Class: New Attached to Structure Sign

Proposed Use:

Permit Number: SGN2012-00070

Status: Issued Valuation: \$4,000.00

Contractor Company: Contractor Name:

#### **6511 E SERRANO AVE**

Date: 4/4/2002

Permit Type:

Description: Install (1) internally Illuminated wall sign "ANAHEIM HILLS PRESCHOOL.

Permit Description:

Work Class: New Attached to Structure Sign

Proposed Use:

Permit Number: SGN2002-00053

Status:

Valuation: \$1,500.00

**Contractor Company:** 

Contractor Name: CENSOURCE INC.

# **ADJOINING PROPERTY DETAIL**

The following Adjoining Property addresses were researched for this report. Detailed findings are provided for each address.

# **E ALTAVIEW**

#### 8464 E ALTAVIEW

Date: 12/23/2003
Permit Type: BUILDING

Description:

Permit Description:

Work Class: BLOCK WAL

Proposed Use:

Permit Number: 0312-282 Status: FINALED Valuation: \$0.00

**Contractor Company:** 

Contractor Name: EMENAKER RESIDENCE

Date: 12/15/2003
Permit Type: POOL

Description:

Permit Description:

Work Class: POOL/SPA

Proposed Use:

Permit Number: 0312-175 Status: FINALED Valuation: \$0.00

Contractor Company:

Contractor Name: EMENAKER, JEFFREY

Date: 12/3/2003
Permit Type: MECHANICAL

Description:

Permit Description: Work Class: Proposed Use:

Permit Number: 0312-050 Status: FINALED Valuation: \$0.00

**Contractor Company:** 

Contractor Name: JEFF & CHRIS EMANAKAI

Date: 1/16/2003
Permit Type: BUILDING

Description:

Permit Description:

Work Class: NEW SFR

Proposed Use:

Permit Number: 0301-052 Status: FINALED Valuation: \$0.00

**Contractor Company:** 

Contractor Name: HEZMALHALCH

#### 8490 E ALTAVIEW

Date: 7/10/2003
Permit Type: BUILDING

Description:

Permit Description:

Work Class: RET. WALL

Proposed Use:

Permit Number: 0307-143 Status: FINALED Valuation: \$0.00

Contractor Company:

Contractor Name: MICHAEL BATTAGLIA

Date: 1/16/2003
Permit Type: BUILDING

Description:

Permit Description:

Work Class: NEW SFR

Proposed Use:

Permit Number: 0301-062 Status: FINALED Valuation: \$0.00

**Contractor Company:** 

Contractor Name: HEZMALHALCH

#### 8518 E ALTAVIEW

Date: 2/4/2004
Permit Type: BUILDING

Description:

Permit Description:

Work Class: RET. WALL

Proposed Use:

Permit Number: 0402-055 Status: FINALED Valuation: \$0.00

Contractor Company:

Contractor Name: TAVASSOLI, ARANAK

Date: 3/5/2003
Permit Type: ELECTRICAL

Description:

Permit Description: Work Class: Proposed Use:

Permit Number: 0303-046 Status: FINALED Valuation: \$0.00

Contractor Company:

Contractor Name: TEMP POWER SYSTEMS

Date: 1/16/2003
Permit Type: BUILDING
Description: NEW SFR

Permit Description:

Work Class: NEW SFR

Proposed Use:

Permit Number: 0301-063 Status: FINALED Valuation: \$0.00

**Contractor Company:** 

Contractor Name: HEZMALHALCH

#### 8526 E ALTAVIEW

Date: 9/22/2003
Permit Type: ELECTRICAL

Description:

Permit Description: Work Class: Proposed Use:

Permit Number: 0309-268 Status: FINALED Valuation: \$0.00

Contractor Company:

Contractor Name: DOLORES WEIDER

Date: 8/25/2003
Permit Type: BUILDING

Description:

Permit Description:

Work Class: RET. WALL

Proposed Use:

Permit Number: 0308-264 Status: FINALED Valuation: \$0.00

**Contractor Company:** 

Contractor Name: DOLORES WILDER

Date: 1/16/2003
Permit Type: BUILDING
Description: NEW SFR

Permit Description:

Work Class: NEW SFR

Proposed Use:

Permit Number: 0301-064 Status: FINALED Valuation: \$0.00

**Contractor Company:** 

Contractor Name: HEZMALHALCH

# **E ALTAVIEW DRIVE**

#### 8470 E ALTAVIEW DRIVE

Date: 1/16/2003
Permit Type: BUILDING

Description:

Permit Description:

Work Class: NEW SFR

Proposed Use:

Permit Number: 0301-061 Status: FINALED Valuation: \$0.00

Contractor Company:

Contractor Name: HEZMALHALCH

#### 8482 E ALTAVIEW DRIVE

Date: 1/16/2003
Permit Type: BUILDING

Description:

Permit Description:

Work Class: NEW SFR

Proposed Use:

Permit Number: 0301-066 Status: SUBMITTED

Valuation: \$0.00

Contractor Company:
Contractor Name: HEZMALHALCH

#### **8506 E ALTAVIEW DRIVE**

Date: 1/16/2003
Permit Type: BUILDING
Description: NEW SFR

Permit Description:

Work Class: NEW SFR

Proposed Use:

Permit Number: 0301-055 Status: FINALED Valuation: \$0.00

Contractor Company:

Contractor Name: HEZMALHALCH

# **E CARNEGIE AVE**

#### 6500 E CARNEGIE AVE

Date: 2/10/2011

Permit Type:

Description: Plumbing for water heater replacement.

Permit Description:

Work Class: Residential Remodel

Proposed Use:

Permit Number: BLD2011-00548

Status:

Valuation: \$0.00

**Contractor Company:** 

Contractor Name: CALIFORNIA DELTA MECHANICAL INC

Date: 3/28/2002

Permit Type:

Description: Tear off existing wood shake and install 26 squares of Eagle Lite tiles 5.7 lbs ICBO

# 4660

Permit Description:

Work Class: Reroof

Proposed Use:

Permit Number: BLD2002-00919

Status:

Valuation: \$8,500.00

**Contractor Company:** 

Contractor Name: HOYT ROOFS

Date: 3/11/2002

Permit Type:

Description: Tear off and reroof 28 sq. with eaglelite ICBO4660 (5.7 lb.)

Permit Description:

Work Class: Reroof

Proposed Use:

Permit Number: BLD2002-00684

Status:

Valuation: \$9,800.00

**Contractor Company:** 

Contractor Name: HOYT ROOFS

#### **6508 E CARNEGIE AVE**

Date: 4/2/2003

Permit Type:

Description: Tear off existing comp. and install 26 squares of 20 year comp. shingles.

Permit Description:

Work Class: Reroof

Proposed Use:

Permit Number: BLD2003-01226

Status:

Valuation: \$3,000.00

Contractor Company: Contractor Name:

### **6516 E CARNEGIE AVE**

Date: 12/14/2017
Permit Type: BLD

Description: Residential Photovoltaic System

Permit Description: **Building Permit**Work Class: Photovoltaic System

Proposed Use: Additons, Alterations, and Conversions to Residential Buildings

Permit Number: BLD2017-05612

Status: Issued Valuation: \$28,960.00

Contractor Company:

Contractor Name: SOLCIUS LLC

Date: 8/19/2002

Permit Type:

Description: Replace existing shake install new sheathing and reroof w/ 50 year composition

shingles: 22 Squares.

Permit Description:

Work Class: Reroof

Proposed Use:

Permit Number: BLD2002-02619

Status:

Valuation: \$7,100.00

**Contractor Company:** 

Contractor Name: WEATHERLINE ROOFING INC.

Date: 8/24/2000

Permit Type:

Description: Add supplemental fees to mec1999-00137

Permit Description:

Work Class: Residential Remodel

Proposed Use:

Permit Number: MEC2000-00898

Status:

Valuation: \$0.00

Contractor Company:

Contractor Name: DIAL ONE SONSHINE PLMBIG HTG

Date: 4/13/2000

Permit Type:

Description: replace furance for single family dwelling

Permit Description: Work Class: Proposed Use:

Permit Number: MEC1999-00137

Status:

Valuation: \$0.00 Contractor Company:

Contractor Name:

### **6524 E CARNEGIE AVE**

Date: 4/15/2003

Permit Type:

Description: Install 460 sf gunite pool/spa

Permit Description:

Work Class: New Pool and / or Spa

Proposed Use:

Permit Number: SWI2003-00046

Status:

Valuation: \$20,000.00

**Contractor Company:** 

Contractor Name: TITAN POOLS INC

Date: 4/8/2003

Permit Type:

Description: Upgrade electrical meter to 200A

Permit Description:

Work Class: Residential Remodel

Proposed Use:

Permit Number: ELE2003-00595

Status:

Valuation: \$0.00

Contractor Company:

Contractor Name: CHORAK BROTHERS ENTERPRISES INCORPO

Date: 10/11/2002

Permit Type:

Description: Repair sewer line.

Permit Description:

Work Class: Residential Remodel

Proposed Use:

Permit Number: PLM2002-01530

Status:

Valuation: \$0.00

**Contractor Company:** 

Contractor Name: DYMEKS FREEDOM PLUMBING & DRAIN CL

### 6540 E CARNEGIE AVE

Date: 1/12/2018
Permit Type: BLD

Description: Electrical for 200 amp main service panel upgrade.

Permit Description: **Building Permit**Work Class: Residential Remodel

Proposed Use:

Permit Number: BLD2018-00154

Status: Issued Valuation: \$0.00

Contractor Company:

Contractor Name: CITY FIRST ELECTRIC

Date: 1/13/2005

Permit Type:

Description: Tear of existing and install 21 squares of 5.8 lbs. (ICBO # 2656) tile.

Permit Description:

Work Class: Reroof

Proposed Use:

Permit Number: BLD2005-00097

Status:

Valuation: \$8,000.00

Contractor Company:

Contractor Name: SUNSHINE ROOFING

#### **6548 E CARNEGIE AVE**

Date: 3/31/2011

Permit Type:

Description: Swimming pool Remodel: Re-plaster replace bond beam and replace pool

equipment.

Permit Description:

Work Class: Repair or Alteration of Existing

Proposed Use:

Permit Number: SWI2011-00021

Status:

Valuation: \$10,000.00

**Contractor Company:** 

Contractor Name: CROSS LANDSCAPE POOL & SPA INC

Date: 3/31/2011

Permit Type:

Description: Residential Remodel: Construct New 120sf. Patio cover per engineered design and

6 linear ft. by 6 high block (6" blocks) wall per city specifications. Remove and replace 2 high retaining wall Mechanical for new condensing unit in same location.

Permit Description:

Work Class: Residential Remodel

Proposed Use:

Permit Number: BLD2011-01262

Status:

Valuation: \$3,500.00

**Contractor Company:** 

Contractor Name: CROSS LANDSCAPE POOL & SPA INC

Date: 12/8/2009

Permit Type:

Description: Plumbing for water heater change out.

Permit Description:

Work Class: Residential Remodel

Proposed Use:

Permit Number: BLD2009-04035

Status:

Valuation: \$0.00

Contractor Company:

Contractor Name: CALIFORNIA DELTA MECHANICAL INC

Date: 12/11/2001

Permit Type:

Description: Install water heater.

Permit Description:

Work Class: Residential Remodel

Proposed Use:

Permit Number: PLM2001-01887

Status:

Valuation: \$0.00

Contractor Company:

Contractor Name: COAST PLMBG HEATING & AIR INC

Date: 5/31/2000

Permit Type:

Description: Replace Roof W/40 Yr Presidential Shingle

Permit Description:

Work Class: Reroof

Proposed Use:

Permit Number: BLD2000-01624

Status:

Valuation: \$4,120.00

Contractor Company:

Contractor Name: COAST ROOFING

Date: 5/31/2000

Permit Type:

Description: Replace existing a/c unit w/new.

Permit Description:

Work Class: Residential Remodel

Proposed Use:

Permit Number: MEC2000-00586

Status:

Valuation: \$0.00

Contractor Company:

Contractor Name: MAGNOLIA HEATING & COOLING INC

Date: 5/31/2000

Permit Type:

Description: Relocating electrical for a/c unit

Permit Description:

Work Class: Residential Remodel

Proposed Use:

Permit Number: ELE2000-00980

Status:

Valuation: \$0.00

**Contractor Company:** 

Contractor Name: MAGNOLIA HEATING & COOLING INC

### **6564 E CARNEGIE AVE**

Date: 3/20/2014
Permit Type: BLD

Description: Photovoltaic System: Install residential roof mounted solar system with 23 panels

Permit Description: **Building Permit**Work Class: Photovoltaic System

Proposed Use: Additions, Alterations, and Conversions to Residential Buildings (additions of garages and

Permit Number: BLD2014-00659

Status: Issued Valuation: \$23,000.00

Contractor Company:

Contractor Name: SOLARCITY CORPORATION

### **6567 E CARNEGIE AVE**

Date: 9/12/2000

Permit Type:

Description: Replace shake with 40 year comp.

Permit Description:

Work Class: Reroof

Proposed Use:

Permit Number: BLD2000-02876

Status:

Valuation: \$5,000.00

Contractor Company:

Contractor Name: MCCORMACK ROOFING CO

### **6570 E CARNEGIE AVE**

Date: 2/7/2006

Permit Type:

Description: Change out dishwasher.

Permit Description:

Work Class: Residential Remodel

Proposed Use:

Permit Number: PLM2006-00146

Status:

Valuation: \$0.00

Contractor Company:

Contractor Name: APPLIANCE INSTALLERS INC.

Date: 10/2/2003

Permit Type:

Description: Water heater changeout

Permit Description:

Work Class: Residential Remodel

Proposed Use:

Permit Number: PLM2003-01614

Status:

Valuation: \$0.00

Contractor Company: Contractor Name:

#### **6575 E CARNEGIE AVE**

Date: 7/2/2002

Permit Type:

Description: Change-out furnace and A/C.

Permit Description:

Work Class: Residential Remodel

Proposed Use:

Permit Number: MEC2002-00556

Status:

Valuation: \$0.00

Contractor Company:

Contractor Name: ALASKA AIR CONDITIONING & HEA

Date: 6/28/2002

Permit Type:

Description: Electrical for HVAC change-out. Ref # MEC2002-00538.

Permit Description:

Work Class: Residential Remodel

Proposed Use:

Permit Number: ELE2002-01028

Status:

Valuation: \$0.00

**Contractor Company:** 

Contractor Name: ALASKA AIR CONDITIONING & HEA

Date: 6/28/2002

Permit Type:

Description: Relocate A/C unit and replace furnace.

Permit Description:

Work Class: Residential Remodel

Proposed Use:

Permit Number: MEC2002-00538

Status:

Valuation: \$0.00

Contractor Company:

Contractor Name: ALASKA AIR CONDITIONING & HEA

### **6581 E CARNEGIE AVE**

Date: 4/14/2004

Permit Type:

Description: Replace existing shake with 30 year comp shingle. 21 squares.

Permit Description:

Work Class: Reroof

Proposed Use:

Permit Number: BLD2004-01192

Status:

Valuation: \$6,400.00

Contractor Company:

Contractor Name: THE ROOF STORE

### **E EDINBORO CIR**

### 6545 E EDINBORO CIR

Date: 6/17/2014
Permit Type: BLD

Description: Mechanical for air conditioning unit change out.

Permit Description: **Building Permit**Work Class: Residential Remodel

Proposed Use:

Permit Number: BLD2014-02581

Status: Issued Valuation: \$0.00

Contractor Company:

Contractor Name: AIRWEST AIR CONDITIONING AND HEATIN

### 6550 E EDINBORO CIR

Date: 10/7/2004

Permit Type:

Description: Electrical for sink gas and sewer line for outdoor BBQ. (reference PLM2004-01627)

Permit Description:

Work Class: Residential Remodel

Proposed Use:

Permit Number: ELE2004-02130

Status:

Valuation: \$0.00

Contractor Company:

Contractor Name: G R CONSTRUCTION

Date: 10/7/2004

Permit Type:

Description: Install sink gas and sewer line for outdoor BBQ.

Permit Description:

Work Class: Residential Remodel

Proposed Use:

Permit Number: PLM2004-01627

Status:

Valuation: \$0.00

Contractor Company:

Contractor Name: G R CONSTRUCTION

### 6570 E EDINBORO CIR

Date: 6/20/2008

Permit Type:

Description: Plumbing for copper repipe.

Permit Description:

Work Class: Residential Remodel

Proposed Use:

Permit Number: BLD2008-02075

Status:

Valuation: \$0.00

Contractor Company:

Contractor Name: ALL AMERICAN REPIPE

Date: 9/26/2006

Permit Type:

Description: Change out water heater.

Permit Description:

Work Class: Residential Remodel

Proposed Use:

Permit Number: PLM2006-01362

Status:

Valuation: \$0.00

Contractor Company:

Contractor Name: AFFORDABLE WATER HEATERS & PLU

#### 6580 E EDINBORO CIR

Date: 10/5/2010

Permit Type:

Description: Mechanical for heating and air conditioning system replacement. (15.5 seer)

Permit Description:

Work Class: Residential Remodel

Proposed Use:

Permit Number: BLD2010-03736

Status:

Valuation: \$0.00

Contractor Company:

Contractor Name: YAEGER SERVICES INC

Date: 5/27/2009

Permit Type:

Description: Plumbing for residential remodel: Change out water heater.

Permit Description:

Work Class: Residential Remodel

Proposed Use:

Permit Number: BLD2009-01669

Status:

Valuation: \$0.00

**Contractor Company:** 

Contractor Name: CALIFORNIA DELTA MECHANICAL INC

Date: 3/6/2008

Permit Type:

Description: Patio Cover (650 sq. ft.) per engineered plans and gas line for Bar-B-Q area.

Permit Description:

Work Class: Patio Cover

Proposed Use:

Permit Number: BLD2008-00656

Status:

Valuation: \$2,000.00

Contractor Company:

Contractor Name: HOME ENHANCEMENT SPECIALISTS INC

Date: 1/16/2001

Permit Type:

Description: Replace main waterline.

Permit Description:

Work Class: Residential Remodel

Proposed Use:

Permit Number: PLM2001-00066

Status:

Valuation: \$0.00

**Contractor Company:** 

Contractor Name: ALLIED PLUMBING HEATING & A/C

#### 6590 E EDINBORO CIR

Date: 10/8/2007

Permit Type:

Description: Reroof: tear off existing install OSB and reroof 22 squares with Monier Tile ICBO

#1647 @ 5.9 lb/sq

Permit Description:

Work Class: Reroof

Proposed Use:

Permit Number: BLD2007-02246

Status:

Valuation: \$5,500.00

**Contractor Company:** 

Contractor Name: SCURRAHS ROOFING

### **E MARENGO DR**

### 6500 E MARENGO DR

Date: 2/3/2011

Permit Type:

Description: Re-roof: Remove existing material install 22 squares of Metro Shingles for house

and attached garage. ER# 5626.

Permit Description:

Work Class: Reroof

Proposed Use:

Permit Number: BLD2011-00480

Status:

Valuation: \$5,000.00

**Contractor Company:** 

Contractor Name: WESTERN ROOFING SYSTEMS

Date: 11/27/2001

Permit Type:

Description: Change out water heater

Permit Description:

Work Class: Residential Remodel

Proposed Use:

Permit Number: PLM2001-01806

Status:

Valuation: \$0.00

**Contractor Company:** 

Contractor Name: COAST PLMBG HEATING & AIR INC

### 6507 E MARENGO DR

Date: 9/1/2000

Permit Type:

Description: Replace water heater

Permit Description:

Work Class: Residential Remodel

Proposed Use:

Permit Number: PLM2000-01507

Status:

Valuation: \$0.00

Contractor Company:

Contractor Name: RANCHO PLUMBING HEATING & AIR

### 6511 E MARENGO DR

Date: 9/26/2012 Permit Type: BLD

Description: Re-roof: Tear off existing roof replace plywood as necessary and install 28 squares

of light weight tile (monaire bolar CRRC#0942-0009 5.7 lbs.) over house and

attached garage.

Permit Description: Building Permit

Work Class: Reroof

Proposed Use:

Permit Number: BLD2012-03313

Status: Issued Valuation: \$9,000.00

Contractor Company: Contractor Name:

### 6515 E MARENGO DR

Date: 11/15/2013

Permit Type: SWI

Description: New Pool and Spa (452 sq. ft.) with gas for firepit.

Permit Description: SwimmingPool/Spa Permit Work Class: New Pool and / or Spa

Proposed Use:

Permit Number: SWI2013-00091

Status: Issued Valuation: \$33,000.00

Contractor Company:

Contractor Name: SWAN POOLS OF SOUTHERN CALIFORNIA

Date: 9/9/2008

Permit Type:

Description: Reroof: Tear off existing and reroof 30 squares with Eagle Light Weight Tile 7.2 lbs.

ICC# 1900.

Permit Description:

Work Class: Reroof

Proposed Use:

Permit Number: BLD2008-03126

Status:

Valuation: \$12,000.00

**Contractor Company:** 

Contractor Name: TERRAZAS ROOFING

### 6519 E MARENGO DR

Date: 8/8/2016
Permit Type: SWI

Description: Demolition of 533 sq. ft. swimming pool. Shell to remain

Permit Description: SwimmingPool/Spa Permit

Work Class: Demolition

Proposed Use:

Permit Number: SWI2016-00091

Status: Issued Valuation: \$6,890.00

Contractor Company:

Contractor Name: KENNAH CONSTRUCTION INC

Date: 3/23/2012
Permit Type: BLD

Description: Electrical to change out 200 amp service.

Permit Description: **Building Permit**Work Class: Residential Remodel

Proposed Use:

Permit Number: BLD2012-00966

Status: Issued Valuation: \$0.00

Contractor Company:

Contractor Name: INTERIOR ELECTRIC INC

Date: 3/21/2012
Permit Type: BLD

Description: Re-roof: Remove existing material install 29 squares of Eaglelite tile to house and

attached garage. 5.8 psf.

Permit Description: Building Permit

Work Class: Reroof

Proposed Use:

Permit Number: BLD2012-00920

Status: Issued Valuation: \$16,100.00

**Contractor Company:** 

Contractor Name: ROYAL ROOFING CORP

### 6523 E MARENGO DR

Date: 1/17/2007

Permit Type:

Description: Blockwall: Infill 3x5 cut out in existing 6 high blockwall

Permit Description:

Work Class: Blockwall / Columns

Proposed Use:

Permit Number: BLD2007-00120

Status:

Valuation: \$1,500.00

Contractor Company: Contractor Name:

### 6531 E MARENGO DR

Date: 4/30/2018
Permit Type: BLD

Description: Electrical for 200 amp main service panel upgrade.

Permit Description: **Building Permit**Work Class: Residential Remodel

Proposed Use:

Permit Number: BLD2018-01830

Status: Issued Valuation: \$0.00

Contractor Company:

Contractor Name: SUN SOLAR ENERGY SOLUTIONS

Date: 4/26/2018
Permit Type: BLD

Description: Residential Photovoltaic with 21 Micro-inverters

Permit Description: Building Permit

Work Class: Phototvoltaic with Micro-Inverters

Proposed Use: Additions, Alterations, and Conversions to Residential Buildings

Permit Number: BLD2018-01792

Status: Issued Valuation: \$32,886.00

**Contractor Company:** 

Contractor Name: SUN SOLAR ENERGY SOLUTIONS

Date: 8/28/2006

Permit Type:

Description: Tear off existing install 7/16" OSB and reroof 26 squares with Monier Life Tile

ICBO# 2656 @ 5.96 lb/sf

Permit Description:

Work Class: Reroof

Proposed Use:

Permit Number: BLD2006-02312

Status:

Valuation: \$14,500.00

**Contractor Company:** 

Contractor Name: HOSKINS RENOVATION COMPANY

### 6535 E MARENGO DR

Date: 3/27/2014
Permit Type: BLD

Description: Reroof: Remove existing material and install 22 squares of Eaglelite (Ponderosa-

light weight) 7.0 lb tile over house and attached garage.

Permit Description: Building Permit

Work Class: Reroof

Proposed Use:

Permit Number: BLD2014-01255

Status: Issued Valuation: \$11,900.00

**Contractor Company:** 

Contractor Name: HOYT ROOFS INC

Date: 6/8/2012 Permit Type: SWI

Description: New Pool/Spa: New 294 sq.ft. gunite pool with new 45 sq. ft. spa per plan.

Permit Description: SwimmingPool/Spa Permit Work Class: New Pool and / or Spa

Proposed Use:

Permit Number: SWI2012-00043

Status: Issued Valuation: \$35,000.00

**Contractor Company:** 

Contractor Name: EXOTIC WATERWORLDS

Date: 10/10/2000

Permit Type:

Description: Remove precast fireplace construct new wood framed fireplace on existing

footing.

Permit Description:

Work Class: Repair

Proposed Use:

Permit Number: BLD2000-03238

Status:

Valuation: \$1,020.00

Contractor Company: Contractor Name:

Date: 10/10/2000

Permit Type:

Description: Install new superior prefab fireplace KR-38-3

Permit Description:

Work Class: Residential Remodel

Proposed Use:

Permit Number: MEC2000-01150

Status:

Valuation: \$0.00

Contractor Company: Contractor Name:

#### 6536 E MARENGO DR

Date: 5/16/2016 Permit Type: SWI

Description: Alteration fo Existing: Relocate swimming pool equipment only.

Permit Description: SwimmingPool/Spa Permit
Work Class: Repair or Alteration of Existing

Proposed Use:

Permit Number: SWI2016-00060

Status: Issued Valuation: \$500.00

Contractor Company: Contractor Name:

Date: 5/21/2002

Permit Type:

Description: Replace A/C and heater. REF Mec2002-00427

Permit Description:

Work Class: Residential Remodel

Proposed Use:

Permit Number: ELE2002-00804

Status:

Valuation: \$0.00

Contractor Company: Contractor Name:

Date: 5/21/2002

Permit Type:

Description: Replace A/C and heater.

Permit Description:

Work Class: Residential Remodel

Proposed Use:

Permit Number: MEC2002-00427

Status:

Valuation: \$0.00

Contractor Company: Contractor Name:

#### 6542 E MARENGO DR

Date: 1/18/2018
Permit Type: BLD

Description: Mechanical: Air conditioner furnace and (7) duct change out.

Permit Description: **Building Permit**Work Class: Residential Remodel

Proposed Use:

Permit Number: BLD2018-00239

Status: Issued Valuation: \$0.00

Contractor Company:

Contractor Name: SERVICE CHAMPIONS HEATING AND AIR C

Date: 3/11/2002

Permit Type:

Description: Install 360 sq ft combo solid/ lattice patio cover.

Permit Description:

Work Class: Patio Cover

Proposed Use:

Permit Number: BLD2002-00683

Status:

Valuation: \$5,000.00

**Contractor Company:** 

Contractor Name: PATIO 2000 INC

Date: 5/22/2001

Permit Type:

Description: Diningroom extension change out windows & exterior doors.

Permit Description:

Work Class: Residential Addition

Proposed Use:

Permit Number: BLD2001-01822

Status:

Valuation: \$7,500.00

**Contractor Company:** 

Contractor Name: BG CONSTRUCTION CO

Date: 5/22/2001

Permit Type:

Description: Electrical for Diningroom extension. Ref # BLD2001-00937

Permit Description:

Work Class: Residential Remodel

Proposed Use:

Permit Number: ELE2001-00937

Status:

Valuation: \$0.00

**Contractor Company:** 

Contractor Name: BG CONSTRUCTION CO

Date: 5/22/2001

Permit Type:

Description: Replace kitchen & bathroom fixtures. Ref # BLD2001-01822

Permit Description:

Work Class: Residential Remodel

Proposed Use:

Permit Number: PLM2001-00801

Status:

Valuation: \$0.00

Contractor Company:

Contractor Name: BG CONSTRUCTION CO

### 6543 E MARENGO DR

Date: 6/11/2004

Permit Type:

Description: Replace dishwasher and relocate water line main.

Permit Description:

Work Class: Residential Remodel

Proposed Use:

Permit Number: PLM2004-01048

Status:

Valuation: \$0.00

Contractor Company: Contractor Name:

### 6546 E MARENGO DR

Date: 8/11/2004

Permit Type:

Description: Change out dishwasher.

Permit Description:

Work Class: Residential Remodel

Proposed Use:

Permit Number: PLM2004-01315

Status:

Valuation: \$0.00

Contractor Company:

Contractor Name: APPLIANCE INSTALLERS INC.

### 6547 E MARENGO DR

Date: 11/17/2009

Permit Type:

Description: Plumbing for water heater replacement.

Permit Description:

Work Class: Residential Remodel

Proposed Use:

Permit Number: BLD2009-03801

Status:

Valuation: \$0.00

Contractor Company:

Contractor Name: ALL STAR WATER HEATERS INC

#### 6550 E MARENGO DR

Date: 9/8/2016
Permit Type: BLD

Description: Patio Cover: 174 sq.ft. attached lattice cover built per engineered plans.

Permit Description: **Building Permit**Work Class: Patio Cover

Proposed Use: Additions, Alterations, and Conversions to Residential Buildings

Permit Number: BLD2016-04340

Status: Issued Valuation: \$2,000.00

Contractor Company:

Contractor Name: ALL PRO REMODELING

Date: 9/6/2007

Permit Type:

Description: Reroof: Tear off and replace 23 squares of metal tile over house and attached

garage.

Permit Description:

Work Class: Reroof

Proposed Use:

Permit Number: BLD2007-01982

Status:

Valuation: \$6,800.00

**Contractor Company:** 

Contractor Name: MC CORMACK ROOFING & WINDOW CO

### **S AMHERST CIR**

### 910 S AMHERST CIR

Date: 7/9/2013 Permit Type: BLD

Description: Electrical to upgrade service panel to 200 amps.

Permit Description: **Building Permit**Work Class: Residential Remodel

Proposed Use:

Permit Number: BLD2013-02688

Status: Issued Valuation: \$0.00

Contractor Company: Contractor Name:

### 931 S AMHERST CIR

Date: 10/1/2012 Permit Type: BLD

Description: Mechanical to replace air conditioning unit.

Permit Description: **Building Permit**Work Class: Residential Remodel

Proposed Use:

Permit Number: BLD2012-03361

Status: Issued Valuation: \$0.00

Contractor Company:

Contractor Name: ECONO AIR

Date: 2/10/2011

Permit Type:

Description: Plumbing for water heater replacement.

Permit Description:

Work Class: Residential Remodel

Proposed Use:

Permit Number: BLD2011-00555

Status:

Valuation: \$0.00

**Contractor Company:** 

Contractor Name: CALIFORNIA DELTA MECHANICAL INC

Date: 2/20/2003

Permit Type:

Description: Kitchen remodel raise ceiling new electrical cabinets with granite counters

Permit Description:

Work Class: Residential Remodel

Proposed Use:

Permit Number: BLD2003-00679

Status:

Valuation: \$40,000.00

Contractor Company:

Contractor Name: ANTOINES INTERNATIONAL TILE & MARB

Date: 2/20/2003

Permit Type:

Description: Kitchen remodel

Permit Description:

Work Class: Residential Remodel

Proposed Use:

Permit Number: ELE2003-00248

Status:

Valuation: \$0.00

Contractor Company:

Contractor Name: ANTOINES INTERNATIONAL TILE & MARB

Date: 2/20/2003

Permit Type:

Description: kitchen remodel

Permit Description:

Work Class: Residential Remodel

Proposed Use:

Permit Number: MEC2003-00155

Status:

Valuation: \$0.00

Contractor Company:

Contractor Name: ANTOINES INTERNATIONAL TILE & MARB

Date: 2/20/2003

Permit Type:

Description: Kitchen remodel

Permit Description:

Work Class: Residential Remodel

Proposed Use:

Permit Number: PLM2003-00316

Status:

Valuation: \$0.00

Contractor Company:

Contractor Name: ANTOINES INTERNATIONAL TILE & MARB

### 941 S AMHERST CIR

Date: 5/24/2000

Permit Type:

Description: Replace dishwasher

Permit Description:

Work Class: Residential Remodel

Proposed Use:

Permit Number: PLM2000-00941

Status:

Valuation: \$0.00

**Contractor Company:** 

Contractor Name: NOCK PLUMBING INC

Date: 3/28/2000

Permit Type:

Description: Replace Roof W/30 Yr GAF

Permit Description:

Work Class: Reroof

Proposed Use:

Permit Number: BLD2000-00845

Status:

Valuation: \$5,800.00

Contractor Company:

Contractor Name: ECONO ROOF MAINTENANCE

#### 950 S AMHERST CIR

Date: 7/10/2015 Permit Type: BLD

Description: Plumbing for water heater change out

Permit Description: **Building Permit**Work Class: Residential Remodel

Proposed Use:

Permit Number: BLD2015-03518

Status: Issued Valuation: \$0.00

Contractor Company:

Contractor Name: AFFORDABLE WATER HEATERS & PLU

Date: 3/11/2014
Permit Type: BLD

Description: Electrical for one level 2 EV charger in garage.

Permit Description: **Building Permit**Work Class: EV Charger Level 2

Proposed Use:

Permit Number: BLD2014-00784

Status: Issued Valuation: \$0.00

Contractor Company:

Contractor Name: EXCELLENCE ELECTRIC INC

Date: 4/13/2009

Permit Type:

Description: Photovoltaic System: Install Residential System.

Permit Description:

Work Class: Photovoltaic System

Proposed Use:

Permit Number: BLD2009-00639

Status:

Valuation: \$20,000.00

**Contractor Company:** 

Contractor Name: SOLARCITY CORPORATION

Date: 1/29/2003

Permit Type:

Description: Tear off existing wood shake and install 30 squares of 30 year comp. shingles

Permit Description:

Work Class: Reroof

Proposed Use:

Permit Number: BLD2003-00399

Status:

Valuation: \$5,950.00

Contractor Company:

Contractor Name: THE ROOFING SPECIALISTS

### 951 S AMHERST CIR

Date: 2/4/2003

Permit Type:

Description: Tear off existing shake resheath replace fascia boards & reroof 34 sq with Eagle

Tile ICBO # 4660. 9 lbs

Permit Description:

Work Class: Reroof

Proposed Use:

Permit Number: BLD2003-00484

Status:

Valuation: \$12,600.00

Contractor Company:

Contractor Name: RONALD D ADAMS

### 971 S AMHERST CIR

Date: 8/13/2003

Permit Type:

Description: **ELectrical for BLD2003-02858** 

Permit Description:

Work Class: Residential Remodel

Proposed Use:

Permit Number: ELE2003-01439

Status:

Valuation: \$0.00

Contractor Company:

Contractor Name: CAPISTRANO SUNROOMS

Date: 7/21/2003

Permit Type:

Description: Build 240 sq ft patio cover per ICBO # 2228P

Permit Description:

Work Class: Patio Cover

Proposed Use:

Permit Number: BLD2003-02858

Status:

Valuation: \$3,400.00

Contractor Company:

Contractor Name: CAPISTRANO SUNROOMS

### **S ASPENWOOD CIR**

### 1000 S ASPENWOOD CIR

Date: 2/13/2018
Permit Type: BLD

Description: Mechanical Electrical and Plumbing for bathroom remodel. Tile in shower area.

Permit Description: **Building Permit**Work Class: Residential Remodel

Proposed Use:

Permit Number: BLD2018-00594

Status: Issued Valuation: \$11,000.00

Contractor Company:

Contractor Name: MAROUNI INDUSTRIES INC

Date: 7/30/2008

Permit Type:

Description: Residential Remodel: Roof mounted Photovoltaic System

Permit Description:

Work Class: Residential Remodel

Proposed Use:

Permit Number: BLD2008-02618

Status:

Valuation: \$0.00

**Contractor Company:** 

Contractor Name: REC SOLAR INC

#### 1001 S ASPENWOOD CIR

Date: 8/24/2017
Permit Type: BLD

Description: Residential Photovoltaic System

Permit Description: **Building Permit**Work Class: Photovoltaic System

Proposed Use: Additions, Alterations, and Conversions to Residential Buildings

Permit Number: BLD2017-03667

Status: Issued Valuation: \$23.00

Contractor Company:

Contractor Name: BRIGHT LIFE SOLAR

Date: 11/9/2010

Permit Type:

Description: Mechanical and electrical for air conditioning unit furnace registers

heating/cooling coil change out.

Permit Description:

Work Class: Residential Remodel

Proposed Use:

Permit Number: BLD2010-04195

Status:

Valuation: \$0.00

Contractor Company:

Contractor Name: ALISO AIR INC

Date: 10/9/2003

Permit Type:

Description: Replace existing shake with Ponderosa tile ICBO # 4660. 7.2 lbs. (Added 1 skylight

30" x 46 ".)

Permit Description:

Work Class: Reroof

Proposed Use:

Permit Number: BLD2003-04014

Status:

Valuation: \$6,100.00

**Contractor Company:** 

Contractor Name: MCCORMACK ROOFING CO

Date: 1/16/2001

Permit Type:

Description: Supplement To ELE2000-01880

Permit Description:

Work Class: Residential Remodel

Proposed Use:

Permit Number: ELE2001-00073

Status:

Valuation: \$0.00

Contractor Company:

Contractor Name: J M B CONSTRUCTION A PARTNERSH

Date: 12/5/2000

Permit Type:

Description: Kitchen remodel

Permit Description:

Work Class: Residential Remodel

Proposed Use:

Permit Number: PLM2000-02054

Status:

Valuation: \$0.00

Contractor Company:

Contractor Name: J M B CONSTRUCTION A PARTNERSH

Date: 10/3/2000

Permit Type:

Description: 100 sq ft Room addition.

Permit Description:

Work Class: Residential Addition

Proposed Use:

Permit Number: BLD2000-03167

Status:

Valuation: \$6,290.00

Contractor Company:

Contractor Name: J M B CONSTRUCTION A PARTNERSH

Date: 10/3/2000

Permit Type:

Description: Electrical for 100 sq ft Room Addition. Ref # BLD2000-03167

Permit Description:

Work Class: Residential Remodel

Proposed Use:

Permit Number: ELE2000-01880

Status:

Valuation: \$0.00

Contractor Company:

Contractor Name: J M B CONSTRUCTION A PARTNERSH

#### 1006 S ASPENWOOD CIR

Date: 3/19/2015 Permit Type: BLD

Description: Photovoltaic System: Installation of residential roof mounted solar system.

Permit Description: **Building Permit**Work Class: Photovoltaic System

Proposed Use:

Permit Number: BLD2015-01071

Status: Issued Valuation: \$35,000.00

Contractor Company:

Contractor Name: SUNPRO SOLAR INC

Date: 8/5/2002

Permit Type:

Description: Change-out Dishwasher.

Permit Description:

Work Class: Residential Remodel

Proposed Use:

Permit Number: PLM2002-01205

Status:

Valuation: \$0.00

Contractor Company:

Contractor Name: NOCK PLUMBING INC

Date: 1/5/2000

Permit Type:

Description: Tear Off Roof & REplace W/Eaglelite Tile ICBO 4660 7#

Permit Description: Work Class: Proposed Use:

Permit Number: BLD1999-00204

Status:

Valuation: \$0.00

Contractor Company: Contractor Name:

#### **S BUCKNELL CIR**

#### 901 S BUCKNELL CIR

Date: 2/27/2008

Permit Type:

Description: Block wall: Build 6 high by 56 linear ft. block wall per city specifications.

Permit Description:

Work Class: Blockwall / Columns

Proposed Use:

Permit Number: BLD2008-00578

Status:

Valuation: \$2,000.00

Contractor Company:

Contractor Name: BEN CASTRO MASONRY INC

#### 920 S BUCKNELL CIR

Date: 2/9/2012
Permit Type: BLD

Description: Plumbing for water heater replacement.

Permit Description: **Building Permit**Work Class: Residential Remodel

Proposed Use:

Permit Number: BLD2012-00477

Status: Issued Valuation: \$0.00

Contractor Company:

Contractor Name: PAYLESS WATER HEATERS & PLUMBING IN

Date: 3/8/2004

Permit Type:

Description: Tear off shakes and install 18 squares of Metro Metal shakes ICBO # 5626

Permit Description:

Work Class: Reroof

Proposed Use:

Permit Number: BLD2004-00609

Status:

Valuation: \$3,000.00

Contractor Company:

Contractor Name: WESTERN ROOFING SYSTEMS

#### 921 S BUCKNELL CIR

Date: 12/20/2016
Permit Type: BLD

Description: Mechanical for air conditioning and FAU change out (existing location).

Permit Description: **Building Permit**Work Class: Residential Remodel

Proposed Use:

Permit Number: BLD2016-06049

Status: Issued Valuation: \$0.00

Contractor Company:

Contractor Name: METROPOLITAN HEATING AND AIR COND

Date: 3/27/2003

Permit Type:

Description: Installation of water softening equipment.

Permit Description:

Work Class: Residential Remodel

Proposed Use:

Permit Number: PLM2003-00483

Status:

Valuation: \$0.00

Contractor Company:

Contractor Name: CULLIGAN WATER CONDITIONING OF

Date: 3/21/2001

Permit Type:

Description: Add pool and spa.

Permit Description:

Work Class: New Pool and / or Spa

Proposed Use:

Permit Number: SWI2001-00041

Status:

Valuation: \$22,000.00

Contractor Company:

Contractor Name: J. AYALA DECKING CO

Date: 2/18/2000

Permit Type:

Description: Install reroof - t/o shake & repl w/ metal Decra Tile - ICBO # 3409

Permit Description:

Work Class: Reroof

Proposed Use:

Permit Number: BLD2000-00466

Status:

Valuation: \$10,400.00

Contractor Company:

Contractor Name: CAL PAC ROOFING

#### 930 S BUCKNELL CIR

Date: 2/7/2012
Permit Type: BLD

Description: Mechanical for heating appliance replacement.

Permit Description: **Building Permit**Work Class: Residential Remodel

Proposed Use:

Permit Number: BLD2012-00438

Status: Issued Valuation: \$0.00

**Contractor Company:** 

Contractor Name: SERVICE CHAMPIONS HEATING AND AIR C

#### 931 S BUCKNELL CIR

Date: 2/15/2002

Permit Type:

Description: Water heater install.

Permit Description:

Work Class: Residential Remodel

Proposed Use:

Permit Number: PLM2002-00253

Status:

Valuation: \$0.00

Contractor Company:

Contractor Name: COAST PLMBG HEATING & AIR INC

#### 950 S BUCKNELL CIR

Date: 7/24/2015 Permit Type: BLD

Description: Photovoltaic System: Install residential roof mounted solar system with 38

modules. REF: BLD2015-03238

Permit Description: **Building Permit**Work Class: Photovoltaic System

Proposed Use:

Permit Number: BLD2015-03236

Status: Issued Valuation: \$37,500.00

Contractor Company:

Contractor Name: SCOTTS ELECTRIC

Date: 6/25/2015 Permit Type: BLD

Description: Electrical for 200 amp service panel upgrade (same location). REF: BLD2015-03236

Permit Description: **Building Permit**Work Class: Residential Remodel

Proposed Use:

Permit Number: BLD2015-03238

Status: Issued Valuation: \$0.00

Contractor Company:

Contractor Name: SCOTTS ELECTRIC

Date: **4/29/2014**Permit Type: **BLD** 

Description: Mechanical to remove and replace air conditioning unit and F.A.U (same location).

Permit Description: **Building Permit**Work Class: Residential Remodel

Proposed Use:

Permit Number: BLD2014-01759

Status: Issued Valuation: \$0.00

Contractor Company:

Contractor Name: PRECISION COMFORT SYSTEMS

Date: 4/22/2014
Permit Type: BLD

Description: Re-roof: Tear off existing roof and install 7/16 OSB with 20 squares of composition

shingles over house and attached garage.

Permit Description: Building Permit

Work Class: Reroof

Proposed Use:

Permit Number: BLD2014-01675

Status: Issued Valuation: \$9,000.00

Contractor Company:

Contractor Name: HOYT ROOFS INC

Date: 10/21/2008

Permit Type:

Description: Residential Remodel: enlarge wall openings in kitchen.

Permit Description:

Work Class: Residential Remodel

Proposed Use:

Permit Number: BLD2008-01184

Status:

Valuation: \$4,000.00

Contractor Company:

Contractor Name: J M A CONSTRUCTION

#### 960 S BUCKNELL CIR

Date: **10/16/2015**Permit Type: **BLD** 

Description: Mechanical for air conditioning unit and FAU change out with ductwork

Permit Description: **Building Permit**Work Class: Residential Remodel

Proposed Use:

Permit Number: BLD2015-05450

Status: Issued Valuation: \$0.00

Contractor Company:

Contractor Name: AIR CONCEPTS

Date: **10/13/2014** Permit Type: **BLD** 

Description: Electrical for 225 amp service panel upgrade (same location). REF: BLD2014-04027

Permit Description: **Building Permit**Work Class: Residential Remodel

Proposed Use:

Permit Number: BLD2014-04660

Status: Issued Valuation: \$0.00

Contractor Company:

Contractor Name: A1 SOLAR POWER INC

Date: 10/8/2014
Permit Type: BLD

Description: Photovoltaic System: Install residential roof mounted solar system with 36 panels.

REF: BLD2014-04660

Permit Description: **Building Permit**Work Class: Photovoltaic System

Proposed Use:

Permit Number: BLD2014-04027

Status: Issued Valuation: \$70,000.00

**Contractor Company:** 

Contractor Name: A1 SOLAR POWER INC

Date: 3/22/2007

Permit Type:

Description: Electrical for kitchen remodel; REF BLD2006-01822

Permit Description:

Work Class: Residential Remodel

Proposed Use:

Permit Number: ELE2007-00397

Status:

Valuation: \$0.00

**Contractor Company:** 

Contractor Name: NOFAR

Date: 3/22/2007

Permit Type:

Description: Mechanical for wall removal at kitchen and replace with beam for kitchen remodel

(Ref. BLD2006-01822)

Permit Description:

Work Class: Residential Remodel

Proposed Use:

Permit Number: MEC2007-00245

Status:

Valuation: \$0.00

**Contractor Company:** 

Contractor Name: NOFAR

Date: 3/22/2007

Permit Type:

Description: Plumbing for wall removal at kitchen and replace with beam for kitchen remodel

(Ref. BLD2006-01822)

Permit Description:

Work Class: Residential Remodel

Proposed Use:

Permit Number: PLM2007-00326

Status:

Valuation: \$0.00

Contractor Company:

Contractor Name: NOFAR

Date: 7/7/2006

Permit Type:

Description: Remove wall at kitchen and replace with beam for kitchen remodel

Permit Description:

Work Class: Residential Addition

Proposed Use:

Permit Number: BLD2006-01822

Status:

Valuation: \$3,000.00

**Contractor Company:** 

Contractor Name: NOFAR

Date: 11/16/2005

Permit Type:

Description: Remove wrought iron guard rail and replace with stucco wall. Plan submitted

11/15/05 and approved.

Permit Description:

Work Class: Residential Remodel

Proposed Use:

Permit Number: BLD2005-02839

Status:

Valuation: \$1,000.00

Contractor Company:

Contractor Name: NOFAR

Date: 3/3/2005

Permit Type:

Description: Install partition wall to create a workshop.

Permit Description:

Work Class: Residential Remodel

Proposed Use:

Permit Number: BLD2005-00552

Status:

Valuation: \$5,000.00

Contractor Company:

Contractor Name: CUMMINS CONSTRUCTION

Date: 3/3/2005

Permit Type:

Description: Electrical for Installation partition wall to create a workshop. (Bld2005-00552)

Permit Description:

Work Class: Residential Remodel

Proposed Use:

Permit Number: ELE2005-00281

Status:

Valuation: \$0.00

Contractor Company: Contractor Name:

#### **S CALLE VENADO**

#### 955 S CALLE VENADO

Date: 5/13/2016
Permit Type: BLD

Description: Plumbing for repipe using copper.

Permit Description: **Building Permit**Work Class: Residential Remodel

Proposed Use:

Permit Number: BLD2016-02362

Status: Issued Valuation: \$0.00

Contractor Company:

Contractor Name: AMERI CAL REPIPE AND PLUMBING

Date: 3/22/2013
Permit Type: BLD

Description: Residential Remodel: Re-tile shower area with electrical mechanical and plumbing

for bathroom remodel.

Permit Description: **Building Permit**Work Class: Residential Remodel

Proposed Use:

Permit Number: BLD2013-01126

Status: Issued Valuation: \$1,000.00

Contractor Company:

Contractor Name: A T M CONSTRUCTION & COATING INC DBA JUST DO IT BUILDERS

Date: 3/26/2012 Permit Type: BLD

Description: Residential Remodel: Retile shower mechanical electrical and plumbing for

bathroom remodel.

Permit Description: **Building Permit**Work Class: Residential Remodel

Proposed Use:

Permit Number: BLD2012-00984

Status: Issued Valuation: \$200.00

**Contractor Company:** 

Contractor Name: MASTER BUILDER GROUP

Date: 10/12/2010

Permit Type:

Description: Remodel: Replace electrical for two pool lights switches and outlets.

Permit Description:

Work Class: Repair or Alteration of Existing

Proposed Use:

Permit Number: SWI2010-00094

Status:

Valuation: \$0.00

Contractor Company: Contractor Name:

Date: 10/11/2010

Permit Type:

Description: Block Wall: Construct 15 linear ft. of retaining wall up to 4 high per city

specifications.

Permit Description:

Work Class: Blockwall / Columns

Proposed Use:

Permit Number: BLD2010-03829

Status:

Valuation: \$2,000.00

**Contractor Company:** 

Contractor Name: JILL L PRICE

Date: 9/29/2010

Permit Type:

Description: Plumbing for gas line repair for fire pit.

Permit Description:

Work Class: Residential Remodel

Proposed Use:

Permit Number: BLD2010-03663

Status:

Valuation: \$0.00

**Contractor Company:** 

Contractor Name: JILL L PRICE

Date: 2/19/2010

Permit Type:

Description: Mechanical to replace heating and air conditioning system. (16 seers energy

efficient)

Permit Description:

Work Class: Residential Remodel

Proposed Use:

Permit Number: BLD2010-00558

Status:

Valuation: \$0.00

**Contractor Company:** 

Contractor Name: BRRR AIR CONDITIONING-HEATING

#### 965 S CALLE VENADO

Date: 9/7/2012
Permit Type: BLD

Description: Photovoltaic System: Install residential system.

Permit Description: **Building Permit**Work Class: Photovoltaic System

Proposed Use:

Permit Number: BLD2012-02436

Status: Issued Valuation: \$17,489.00

Contractor Company:

Contractor Name: SUNGATE ENERGY SOLUTIONS INC

Date: 8/10/2004

Permit Type:

Description: Remove existing shake roof and replace with 30 year composition.

Permit Description:

Work Class: Reroof

Proposed Use:

Permit Number: BLD2004-03090

Status:

Valuation: \$6,757.00

Contractor Company:

Contractor Name: SISCO ROOFING-FENCING

5355743-8

#### 975 S CALLE VENADO

Date: 6/17/2002

Permit Type:

Description: Tear off existing wood shake install 7/16" OSB 2 layers 30# felt & reroof 27 sq with

Eaglelite Tile. ICBO # 4660 (7.2 lbs)

Permit Description:

Work Class: Reroof

Proposed Use:

Permit Number: BLD2002-01839

Status:

Valuation: \$7,500.00

**Contractor Company:** 

Contractor Name: FRAME ROOFING

#### **S PEGASUS ST**

#### 1010 S PEGASUS ST

Date: 1/24/2018
Permit Type: BLD

Description: Patio Cover: 375 sq ft open alumawood patio cover to be half solid and half lattice

with electrical. IAPMO 195

Permit Description: **Building Permit**Work Class: Patio Cover

Proposed Use: Additions, Alterations, and Conversions to Residential Buildings

Permit Number: BLD2018-00181

Status: Issued Valuation: \$3,500.00

**Contractor Company:** 

Contractor Name: DIAMOND CONSTRUCTION & DESIGN

Date: 7/14/2014
Permit Type: BLD

Description: Residential Remodel: Installtion of stainless steel liner in chimney.

Permit Description: **Building Permit**Work Class: Residential Remodel

Proposed Use:

Permit Number: BLD2014-03019

Status: Issued Valuation: \$0.00

**Contractor Company:** 

Contractor Name: CHIMNEY SAFETY EXPERTS

Date: 11/1/2007

Permit Type:

Description: Re-roof: Remove existing material install 30 sq. ft. of Monier tile for house and

attached garage. ICC #1647 5.9 psf.

Permit Description:

Work Class: Reroof

Proposed Use:

Permit Number: BLD2007-02424

Status:

Valuation: \$10,500.00

Contractor Company:

Contractor Name: CHARLES STEC CO

#### 1040 S PEGASUS ST

Date: 6/4/2012
Permit Type: BLD

Description: Mechanial to replace heating unit.

Permit Description: **Building Permit**Work Class: Residential Remodel

Proposed Use:

Permit Number: BLD2012-01850

Status: Issued Valuation: \$0.00

Contractor Company:

Contractor Name: BILL PASLAY HEATING AIR CONDITIONIN

Date: 3/26/2007

Permit Type:

Description: Replace existing water service from meter to house.

Permit Description:

Work Class: Residential Remodel

Proposed Use:

Permit Number: PLM2007-00336

Status:

Valuation: \$0.00

**Contractor Company:** 

Contractor Name: GEORGE BRAZIL PLUMBING HEATING

#### 1057 S PEGASUS ST

Date: 10/3/2017
Permit Type: BLD

Description: Mechanical: relocate furnace to attic change out air conditioner change out (7)

registers. Add gas and electrical to attic area. Change out disconnect

Permit Description: **Building Permit**Work Class: Residential Remodel

Proposed Use: Additions, Alterations, and Conversions to Residential Buildings

Permit Number: BLD2017-04321

Status: Issued Valuation: \$0.00

Contractor Company: Contractor Name:

Date: 9/22/2017
Permit Type: BLD

Description: Residential Remodel: Remove dividing wall between kitchen and dining room.

Remodel kitchen and master bathroom

Permit Description: **Building Permit**Work Class: Residential Remodel

Proposed Use: Additions, Alterations, and Conversions to Residential Buildings

Permit Number: BLD2017-04098

Status: Issued Valuation: \$40,000.00

Contractor Company: Contractor Name:

Date: 8/12/2011
Permit Type: BLD

Description: Reroof: Tear off existing material and install 26 squares of metal shake.

Permit Description: Building Permit

Work Class: Reroof

Proposed Use:

Permit Number: BLD2011-03127

Status: Issued Valuation: \$8,600.00

Contractor Company:

Contractor Name: MC CORMACK ROOFING & WINDOW CO

#### 1070 S PEGASUS ST

Date: 8/20/2009

Permit Type:

Description: Patio Cover: Build 378 sq. ft. custom patio cover per engineered drawings

(originally built prior to obtaining permit)

Permit Description:

Work Class: Patio Cover

Proposed Use:

Permit Number: BLD2009-01336

Status:

Valuation: \$2,000.00

Contractor Company: Contractor Name:

Date: 1/18/2006

Permit Type:

Description: Build 80 lineal feet of 6 feet high block wall and (6) pilasters 6 high per city

specifications

Permit Description:

Work Class: Blockwall / Columns

Proposed Use:

Permit Number: BLD2006-00162

Status:

Valuation: \$6,000.00

Contractor Company: Contractor Name:

Date: 2/22/2000

Permit Type:

Description: EMPED "1070 T-PWR" 200 Amp For Pumps (Alter address to "1077 T-PWR"

request of utilities)

Permit Description:

Work Class: Residential Remodel

Proposed Use:

Permit Number: ELE2000-00323

Status:

Valuation: \$0.00

**Contractor Company:** 

Contractor Name: KING COMPANY CHARLES

#### **S QUINCY CIR**

#### 970 S QUINCY CIR

Date: 5/26/2011

Permit Type:

Description: Plumbing for water heater replacement.

Permit Description:

Work Class: Residential Remodel

Proposed Use:

Permit Number: BLD2011-02016

Status:

Valuation: \$0.00

**Contractor Company:** 

Contractor Name: CALIFORNIA DELTA MECHANICAL INC

Date: 11/30/2005

Permit Type:

Description: New water softner.

Permit Description:

Work Class: Residential Remodel

Proposed Use:

Permit Number: PLM2005-01609

Status:

Valuation: \$0.00

**Contractor Company:** 

Contractor Name: EVINGER PLUMBING

#### 981 S QUINCY CIR

Date: **10/30/2017**Permit Type: **BLD** 

Description: Plumbing for PEX repipe and (3) hose bibb change out.

Permit Description: **Building Permit**Work Class: Residential Remodel

Proposed Use:

Permit Number: BLD2017-04891

Status: Issued Valuation: \$0.00

Contractor Company:

Contractor Name: AMERI CAL REPIPE AND PLUMBING INC

Date: 6/13/2006

Permit Type:

Description: Install electrical for portable BBQ; REFPLM2006-00816

Permit Description:

Work Class: Residential Remodel

Proposed Use:

Permit Number: ELE2006-00885

Status:

Valuation: \$0.00

Contractor Company:

Contractor Name: GOLDEN LEAF DESIGN & CONSTRUCTION

Date: 6/13/2006

Permit Type:

Description: Install gas line for portable BBQ

Permit Description:

Work Class: Residential Remodel

Proposed Use:

Permit Number: PLM2006-00816

Status:

Valuation: \$0.00

**Contractor Company:** 

Contractor Name: GOLDEN LEAF DESIGN & CONSTRUCTION

Date: 5/5/2003

Permit Type:

Description: Tear off existing tile and install 20 squares of Tile 5.9 lbs ICBO # ER3523

Permit Description:

Work Class: Reroof

Proposed Use:

Permit Number: BLD2003-01688

Status:

Valuation: \$8,780.00

Contractor Company:

Contractor Name: COAST ROOFING

Date: 2/26/2002

Permit Type:

Description: Replace water main.

Permit Description:

Work Class: Residential Remodel

Proposed Use:

Permit Number: PLM2002-00310

Status:

Valuation: \$0.00

**Contractor Company:** 

Contractor Name: GEORGE BRAZIL PLUMBING HEATING

Date: 11/27/2001

Permit Type:

Description: Change out water heater

Permit Description:

Work Class: Residential Remodel

Proposed Use:

Permit Number: PLM2001-01807

Status:

Valuation: \$0.00

Contractor Company:

Contractor Name: COAST PLMBG HEATING & AIR INC

Date: 6/30/2000

Permit Type:

Description: Gunite Pool & Spa

Permit Description:

Work Class: New Pool and / or Spa

Proposed Use:

Permit Number: SWI2000-00107

Status:

Valuation: \$19,000.00

Contractor Company:

Contractor Name: SWAN POOLS OF SOUTHERN CALIFOR

#### 990 S QUINCY CIR

Date: 4/23/2002

Permit Type:

Description: Water Heater change out.

Permit Description:

Work Class: Residential Remodel

Proposed Use:

Permit Number: PLM2002-00597

Status:

Valuation: \$0.00

Contractor Company:

Contractor Name: A L A P ASSOCIATES G P

I-312

#### 998 S QUINCY CIR

Date: 3/21/2017
Permit Type: BLD

Description: Electrical for island/bbq. REF: SWI2016-00115

Permit Description: **Building Permit**Work Class: Residential Remodel

Proposed Use:

Permit Number: BLD2017-01179

Status: Issued Valuation: \$0.00

Contractor Company: Contractor Name:

Date: 10/11/2016 Permit Type: SWI

Description: Swimming pool / Spa: Construct 392 sq. ft. gunite pool and 49 sq. gunite spa.

Permit Description: SwimmingPool/Spa Permit Work Class: New Pool and / or Spa

Proposed Use:

Permit Number: SWI2016-00115

Status: Issued Valuation: \$20,000.00

**Contractor Company:** 

Contractor Name: ALCAZAR CUSTOM POOLS INC

#### 999 S QUINCY CIR

Date: 5/14/2014
Permit Type: BLD

Description: Plumbing for (40-gal.) water heater change out.

Permit Description: **Building Permit**Work Class: Residential Remodel

Proposed Use:

Permit Number: BLD2014-02039

Status: Issued Valuation: \$0.00

Contractor Company:

Contractor Name: ALL STAR WATER HEATERS INC

Date: 9/22/2006

Permit Type:

Description: Remove existing material resheath and install 29 squares of eagle lite tile for

house with attached garage. ICBO 4660 at 5.5 lbs per sq. ft.

Permit Description:

Work Class: Reroof

Proposed Use:

Permit Number: BLD2006-02559

Status:

Valuation: \$8,900.00

Contractor Company:

Contractor Name: HOYT ROOFS INC

#### **GLOSSARY**

#### **General Building Department concepts**

- ICC: The International Code Council. The governing body for the building/development codes used by all jurisdictions who've adopted the ICC guidelines. MOST of the US has done this. Canada, Mexico, and other countries use ICC codes books and guides as well. There are a few states who have added guidelines to the ICC codes to better fit their needs. For example, California has added seismic retrofit requirements for most commercial structures.
- Building Department (Permitting Authority, Building Codes, Inspections Department, Building and Inspections): This is the department in a jurisdiction where an owner or contractor goes to obtain permits and inspections for building, tearing down, remodeling, adding to, re-roofing, moving or otherwise making changes to any structure, Residential or Commercial.
- Jurisdiction: This is the geographic area representing the properties over which a Permitting Authority has
  responsibility.
- GC: General Contractor. Usually the primary contractor hired for any Residential or Commercial construction work.
- **Sub:** Subordinate contracting companies or subcontractors. Usually a "trades" contractor working for the GC. These contractors generally have an area of expertise in which they are licensed like Plumbing, Electrical, Heating and Air systems, Gas Systems, Pools etc. (called "trades").
- Journeymen: Sub contractors who have their own personal licenses in one or more trades and work for different contracting companies, wherever they are needed or there is work.
- HVAC (Mechanical, Heating & Air companies): HVAC = Heating, Ventilation, and Air Conditioning.
- ELEC (Electrical, TempPole, TPole, TPower, Temporary Power, Panel, AMP Change, Power Release): Electrical permits can be pulled for many reasons. The most common reason is to increase the AMPs of power in an electrical power panel. This requires a permit in almost every jurisdiction. Other commons reason for Electrical permits is to insert a temporary power pole at a new construction site. Construction requires electricity, and in a new development, power has yet to be run to the lot. The temporary power pole is usually the very first permit pulled for new development. The power is released to the home owner when construction is complete and this sometimes takes the form of a Power Release permit or inspection.
- "Pull" a permit: To obtain and pay for a building permit.
- CBO: Chief Building Official
- Planning Department: The department in the development process where the building /structural plans are reviewed for their completeness and compliance with building codes
- Zoning Department: The department in the development process where the site plans are reviewed for their compliance with the regulations associated with the zoning district in which they are situated.
- **Zoning District:** A pre-determined geographic boundary within a jurisdiction where certain types of structures are permitted / prohibited. Examples are Residential structure, Commercial/Retail structures, Industrial/Manufacturing structures etc. Each zoning district has regulations associated with it like the sizes of the lots, the density of the structures on the lots, the number of parking spaces required for certain types of structures on the lots etc.
- PIN (TMS, GIS ID, Parcel#): Property Identification Number and Tax Map System number.
- State Card (Business license): A license card issued to a contractor to conduct business.
- Building Inspector (Inspector): The inspector is a building department employee that inspects building construction for compliance to codes.
- C.O.: Certificate of Occupancy. This is the end of the construction process and designates that the owners
  now have permission to occupy a structure after its building is complete. Sometimes also referred to as a
  Certificate of Compliance.

#### **GLOSSARY**

#### **Permit Content Definitions**

- Permit Number: The alphanumerical designation assigned to a permit for tracking within the building department system. Sometimes the permit number gives clues to its role, e.g. a "PL" prefix may designate a plumbing permit.
- Description: A field on the permit form that allows the building department to give a brief description of the work being done. More often than not, this is the most important field for EP's to find clues to the prior use(s) of the property.
- Permit Type: Generally a brief designation of the type of job being done. For example BLDG-RES, BLDG-COM, ELEC, MECH etc.

#### Sample Building Permit Data

Date: Nov 09, 2000 Permit Type: Bldg -

New Permit Number: 101000000405 Status: Valuation: \$1,000,000.00 Contractor Company: OWNER-BUILDER

Contractor Name:

Description: New one store retail (SAV-ON) with drive-thru pharmacy. Certificate of Occupancy.

# **APPENDIX G**

# **Important Information about This**

# Geoenvironmental Report

Geoenvironmental studies are commissioned to gain information about environmental conditions on and beneath the surface of a site. The more comprehensive the study, the more reliable the assessment is likely to be. But remember: Any such assessment is to a greater or lesser extent based on professional opinions about conditions that cannot be seen or tested. Accordingly, no matter how many data are developed, risks created by unanticipated conditions will always remain. Have realistic expectations. Work with your geoenvironmental consultant to manage known and unknown risks. Part of that process should already have been accomplished, through the risk allocation provisions you and your geoenvironmental professional discussed and included in your contract's general terms and conditions. This document is intended to explain some of the concepts that may be included in your agreement, and to pass along information and suggestions to help you manage your risk.

# Beware of Change; Keep Your Geoenvironmental Professional Advised

The design of a geoenvironmental study considers a variety of factors that are subject to change. Changes can undermine the applicability of a report's findings, conclusions, and recommendations. Advise your geoenvironmental professional about any changes you become aware of. Geoenvironmental professionals cannot accept responsibility or liability for problems that occur because a report fails to consider conditions that did not exist when the study was designed. Ask your geoenvironmental professional about the types of changes you should be particularly alert to. Some of the most common include:

- modification of the proposed development or ownership group,
- sale or other property transfer,
- · replacement of or additions to the financing entity,

- amendment of existing regulations or introduction of new ones, or
- changes in the use or condition of adjacent property.

Should you become aware of any change, *do not rely on a geoenvironmental report*. Advise your geoenvironmental professional immediately; follow the professional's advice.

# Recognize the Impact of Time

A geoenvironmental professional's findings, recommendations, and conclusions cannot remain valid indefinitely. The more time that passes, the more likely it is that important latent changes will occur. *Do not rely on a geoenvironmental report if too much time has elapsed since it was completed.* Ask your environmental professional to define "too much time." In the case of Phase I Environmental Site Assessments (ESAs), for example, more than 180 days after submission is generally considered "too much."

# Prepare To Deal with Unanticipated Conditions

The findings, recommendations, and conclusions of a Phase I ESA report typically are based on a review of historical information, interviews, a site "walkover," and other forms of noninvasive research. When site subsurface conditions are not sampled in any way, the risk of unanticipated conditions is higher than it would otherwise be.

While borings, installation of monitoring wells, and similar invasive test methods can help reduce the risk of unanticipated conditions, *do not overvalue the effectiveness of testing*. Testing provides information about actual conditions only at the precise locations where samples are taken, and only when they are taken. Your geoenvironmental

professional has applied that specific information to develop a general opinion about environmental conditions. Actual conditions in areas not sampled may differ (sometimes sharply) from those predicted in a report. For example, a site may contain an unregistered underground storage tank that shows no surface trace of its existence. Even conditions in areas that were tested can change, sometimes suddenly, due to any number of events, not the least of which include occurrences at adjacent sites. Recognize, too, that even some conditions in tested areas may go undiscovered, because the tests or analytical methods used were designed to detect only those conditions assumed to exist.

Manage your risks by retaining your geoenvironmental professional to work with you as the project proceeds. Establish a contingency fund or other means to enable your geoenvironmental professional to respond rapidly, in order to limit the impact of unforeseen conditions. And to help prevent any misunderstanding, identify those empowered to authorize changes and the administrative procedures that should be followed.

# Do Not Permit Any Other Party To Rely on the Report

Geoenvironmental professionals design their studies and prepare their reports to meet the specific needs of the clients who retain them, in light of the risk management methods that the client and geoenvironmental professional agree to, and the statutory, regulatory, or other requirements that apply. The study designed for a developer may differ sharply from one designed for a lender, insurer, public agency...or even another developer. Unless the report specifically states otherwise, it was developed for you and only you. Do not unilaterally permit any other party to rely on it. The report and the study underlying it may not be adequate for another party's needs, and you could be held liable for shortcomings your geoenvironmental professional was powerless to prevent or anticipate. Inform your geoenvironmental professional when you know or expect that someone else a third-party—will want to use or rely on the report. Do not permit third-party use or reliance until you first confer with the geoenvironmental professional who prepared the report. Additional testing, analysis, or study may be required and, in any event, appropriate terms and conditions should be agreed to so both you and your geoenvironmental professional are protected from third-party risks. Any party who relies on a geoenvironmental report without the express written permission of the professional who prepared it and the client for whom it was prepared may be solely liable for any problems that arise.

#### **Avoid Misinterpretation of the Report**

Design professionals and other parties may want to rely on the report in developing plans and specifications. They need to be advised, in writing, that their needs may not have been considered when the study's scope was developed, and, even if their needs were considered, they might misinterpret geoenvironmental findings, conclusions, and recommendations. Commission your geoenvironmental professional to explain pertinent elements of the report to others who are permitted to rely on it, and to review any plans, specifications or other instruments of professional service that incorporate any of the report's findings, conclusions, or recommendations. Your geoenvironmental professional has the best understanding of the issues involved, including the fundamental assumptions that underpinned the study's scope.

# **Give Contractors Access to the Report**

Reduce the risk of delays, claims, and disputes by giving contractors access to the full report, providing that it is accompanied by a letter of transmittal that can protect you by making it unquestionably clear that: 1) the study was not conducted and the report was not prepared for purposes of bid development, and 2) the findings, conclusions, and recommendations included in the report are based on a variety of opinions, inferences, and assumptions and are subject to interpretation. Use the letter to also advise contractors to consult with your geoenvironmental professional to obtain clarifications, interpretations, and guidance (a fee may be required for this service), and that—in any event—they should conduct additional studies to obtain the specific type and extent of information each prefers for preparing a bid or cost estimate. Providing access to the full report, with the appropriate caveats, helps prevent formation of adversarial attitudes and claims of concealed or differing conditions. If a contractor elects to ignore the warnings and advice in the letter of transmittal, it would do so at its own risk. Your geoenvironmental professional should be able to help you prepare an effective letter.

# Do Not Separate Documentation from the Report

Geoenvironmental reports often include supplemental documentation, such as maps and copies of regulatory files, permits, registrations, citations, and correspondence with regulatory agencies. If subsurface explorations were performed, the report may contain final boring logs and copies of laboratory data. If remediation activities occurred on site, the report may include: copies of daily field reports; waste manifests; and information about the disturbance of subsurface materials, the type and thickness of any fill placed on site, and fill placement practices, among other types of documentation. Do not separate supplemental documentation from the report. Do not, and do not permit any other party to redraw or modify any of the supplemental documentation for incorporation into other professionals' instruments of service.

#### Understand the Role of Standards

Unless they are incorporated into statutes or regulations, standard practices and standard guides developed by the American Society for Testing and Materials (ASTM) and other recognized standards-developing organizations (SDOs) are little more than aspirational methods agreed to by a consensus of a committee. The committees that develop standards may not comprise those best-qualified to establish methods and, no matter what, no standard method can possibly consider the infinite client- and project-specific variables that fly in the face of the theoretical "standard conditions" to which standard practices and standard guides apply. In fact, these variables can be so pronounced that geoenvironmental professionals who comply with every directive of an ASTM or other standard procedure could run afoul of local custom and practice, thus violating the standard of care. Accordingly, when geoenvironmental professionals indicate in their reports that they have performed a service "in general compliance" with one standard or another, it means they have applied professional judgement in creating and implementing a scope of service designed for the specific client and project involved, and which follows some of the general precepts laid out in the referenced standard. To the extent that a report indicates "general compliance" with a standard, you may wish to speak with your geoenvironmental professional to learn more about what was and was not done. Do not assume a given standard was followed to the letter. Research indicates that that seldom is the case.

# Realize That Recommendations May Not Be Final

The technical recommendations included in a geoenvironmental report are based on assumptions about actual conditions, and so are preliminary or tentative. Final recommendations can be prepared only by observing actual conditions as they are exposed. For that reason, you should retain the geoenvironmental professional of record to observe construction and/or remediation activities on site, to permit rapid response to unanticipated conditions. The geoenvironmental professional who prepared the report cannot assume responsibility or liability for the report's recommendations if that professional is not retained to observe relevant site operations.

# Understand That Geotechnical Issues Have Not Been Addressed

Unless geotechnical engineering was specifically included in the scope of professional service, a report is not likely to relate any findings, conclusions, or recommendations about the suitability of subsurface materials for construction purposes, especially when site remediation has been accomplished through the removal, replacement, encapsulation, or chemical treatment of on-site soils. The equipment, techniques, and testing used by geotechnical engineers differ markedly from those used by geoenvironmental professionals; their education, training, and experience are also significantly different. If you plan to build on the subject site, but have not yet had a geotechnical engineering study conducted, your geoenvironmental professional should be able to provide guidance about the next steps you should take. The same firm may provide the services you need.

#### **Read Responsibility Provisions Closely**

Geoenvironmental studies cannot be exact; they are based on professional judgement and opinion. Nonetheless, some clients, contractors, and others assume geoenvironmental reports are or certainly should be unerringly precise. Such assumptions have created unrealistic expectations that have led to wholly unwarranted claims and disputes. To help prevent such problems, geoenvironmental professionals have developed a number of report provisions and contract terms that explain who is responsible for what, and how risks are to be allocated. Some people mistake these for "exculpatory clauses," that is, provisions whose purpose is to transfer one party's rightful responsibilities and liabilities to someone else. Read the responsibility provisions included in a report and in the contract you and your geoenvironmental professional agreed to. Responsibility provisions are not "boilerplate." They are important.

#### Rely on Your Geoenvironmental Professional for Additional Assistance

Membership in the Geoprofessional Business Association exposes geoenvironmental professionals to a wide array of risk management techniques that can be of genuine benefit for everyone involved with a geoenvironmental project. Confer with your GBA-member geoenvironmental professional for more information.



8811 Colesville Road/Suite G106, Silver Spring, MD 20910 Telephone: 301/565-2733 Facsimile: 301/589-2017 e-mail: info@geoprofessional.org www.geoprofessional.org

Copyright 2015 by the Geoprofessional Business Association (GBA). Duplication, reproduction, copying, or storage of this document, in whole or in part, by any means whatsoever, is strictly prohibited, except with GBA's specific written permission. Excerpting, quoting, or otherwise extracting wording from this document is permitted only with the express written permission of GBA, and only for purposes of scholarly research or book review. Only GBA-Member Firms may use this document as a complement to or as an element of a geoenvironmental report. Any other firm, individual, or entity that so uses this document without being a GBA-Member Firm could be committing negligent or intentional (fraudulent) misrepresentation.