Notice of Determination	Appendix D
To:  Office of Planning and Research  U.S. Mail: Street A	Dixon, CA 95620
P.O. Box 3044 1400 Te Sacramento, CA 95812-3044 Sacrame	ento, CA 95814 Contact: Raffi Boloyan, Community Developmento, CA 95814 Phone: (707) 678-7000 ext 1114
County Clerk County of: Solano Address: 675 Texas St, Suite 6500	Lead Agency (if different from above):
Fairfield, CA 94533	Address: MAY-2-0-20
	Contact: Birgitta E. Corsello, C
SUBJECT: Filing of Notice of Determin Resources Code.	the Board of Supervision in compliance with Section 21108 of 21152 of the Public Part of Supervision in Compliance with Section 21108 of 21152 of the Public Part of Supervision in Compliance with Section 21108 of 21152 of the Public Part of Supervision in Compliance with Section 21108 of 21152 of the Public Part of Supervision in Compliance with Section 21108 of 21152 of the Public Part of Supervision in Compliance with Section 21108 of 21152 of the Public Part of Supervision in Compliance with Section 21108 of 21152 of the Public Part of Supervision in Compliance with Section 21108 of 21152 of the Public Part of Supervision in Compliance with Section 21108 of 21152 of the Public Part of Supervision in Compliance with Section 21108 of 21152 of the Public Part of Supervision in Compliance with Section 21108 of 21152 of the Public Part of Supervision in Compliance with Section 21108 of 21152 of the Supervision in Compliance with Section 21108 of 21152 of the Supervision in Compliance with Section 21108 of 21152 of the Section 21108 of 21152 of the Supervision in Compliance with Section 21108 of 21152 of
State Clearinghouse Number (if submitter	d to State Clearinghouse): 2018112035
Project Title: Dixon General Plan Update	
Project Applicant: City of Dixon	
Project Location (include county): City of	Dixon, Solano County
Project Description:	
attached Project Description for addition  This is to advise that the City of Dixon	s that have come into force since the plan was last updated. See al detail.  has approved the above Agency or Responsible Agency)
	and has made the following determinations regarding the above
described project.	
에게 함께 <del>하면</del> 다시아이는 어느 사용하게 되었다. 네가 얼마 얼마 하는 데 그리면, 네가 다른 바다 이번 다시아니다.	as prepared for this project pursuant to the provisions of CEQA.
☐ A Negative Declaration was prepare	ed for this biologic boropalit to the bioxidions of occur-
마이트 보고 있는 것이 없는 경기를 가장 있다면 보고 있다. 그 사람들은 보고 있는 것이 없는 것이다. 그렇게 되었다면 없는 것이 없는 것이 없는 것이다면 없는 것이다면 없는 것이다면 없는 것이다면 없는 것이다면 없다면 없다면 없다면 없다면 없다면 없다면 없다면 없다면 없다면 없	e not] made a condition of the approval of the project.
Mitigation measures [ were were were 4. A mitigation reporting or monitoring plants.]	e not] made a condition of the approval of the project. an [ was  was not] adopted for this project.
<ul> <li>3. Mitigation measures [ were  were</li> <li>4. A mitigation reporting or monitoring plan</li> <li>5. A statement of Overriding Consideration</li> </ul>	e not) made a condition of the approval of the project. an [ was ] was not] adopted for this project. ons [ was ] was not] adopted for this project.
Mitigation measures [ were  we  w	e not) made a condition of the approval of the project. an [ was ] was not] adopted for this project. ons [ was ] was not] adopted for this project.
<ol> <li>Mitigation measures [ were  were</li> <li>A mitigation reporting or monitoring place</li> <li>A statement of Overriding Consideration</li> <li>Findings [ were  were not] made</li> </ol>	e not) made a condition of the approval of the project.  an [ was was not] adopted for this project.  cons [ was was not] adopted for this project.  consument to the provisions of CEQA.  comments and responses and record of project approval, or the General Public at:
3. Mitigation measures [ were were 4. A mitigation reporting or monitoring plate. 5. A statement of Overriding Consideration. Findings [ were were not] made. This is to certify that the final EIR with conegative Declaration, is available to the	e not) made a condition of the approval of the project.  an [ was was not] adopted for this project.  cons [ was was not] adopted for this project.  consument to the provisions of CEQA.  comments and responses and record of project approval, or the General Public at:
3. Mitigation measures [ were were 4. A mitigation reporting or monitoring place. S. A statement of Overriding Consideration. Findings [ were were not] made. This is to certify that the final EIR with conegative Declaration, is available to the https://www.cityofdixon.us/GeneralPlace.	e not) made a condition of the approval of the project.  an [ was was not] adopted for this project.  cons [ was was not] adopted for this project.  cons [ was was not] adopted for this project.  consument to the provisions of CEQA.  comments and responses and record of project approval, or the General Public at:

Deputy Clerk of the Board

## NOD Attachment I: Project Description

## **REGIONAL SETTING**

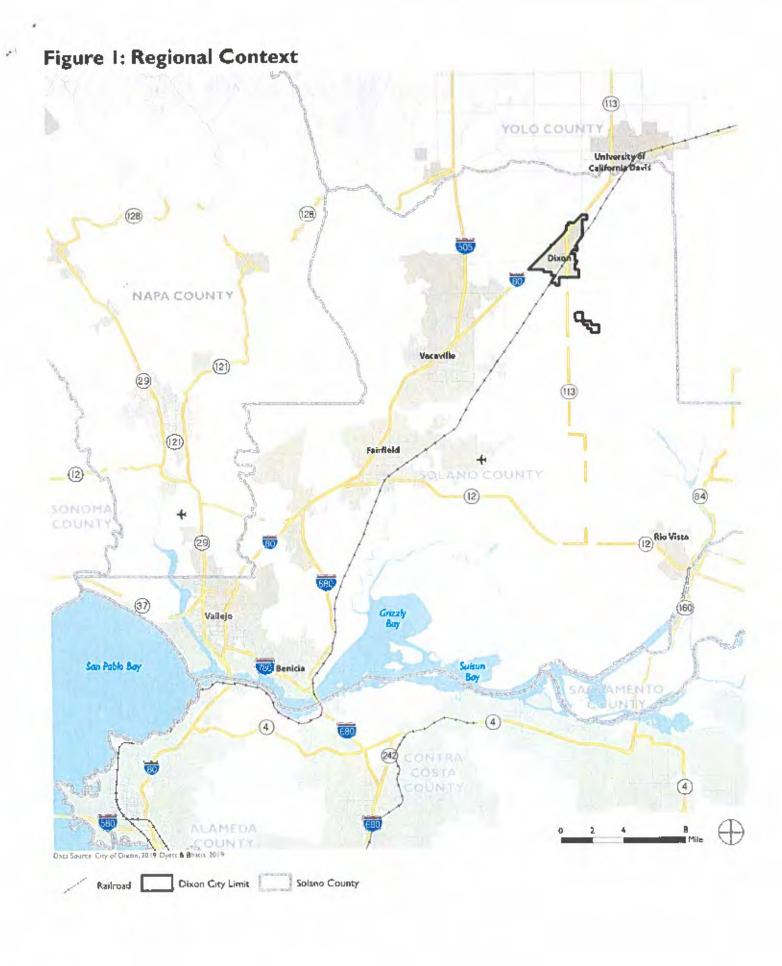
The City of Dixon is located in northeastern Solano County about 65 miles east of San Francisco, 11 miles northeast of Vacaville, 10 miles southwest of Davis, and 23 miles southwest of Sacramento, as shown on Figure 1. Covering an area of approximately 7.25 square miles, the community is ringed by agricultural land and open space, including over 1,000 protected acres within the Vacaville-Dixon Greenbelt. Regional access is provided by Interstate 80 (I-80), which runs along the western perimeter of the City, as well as State Route 113 (SR 113), a north-south state highway that runs through the center of Dixon and serves as the "Main Street" of the community as it passes through downtown Dixon. The Union Pacific Railroad mainline bisects the city in a southwest-northeast direction, carrying freight and passengers, although trains do not currently stop in Dixon. Fairfield and Suisun Transit Route 30 provides connections to the Fairfield Transportation Center, downtown Sacramento and points in between.

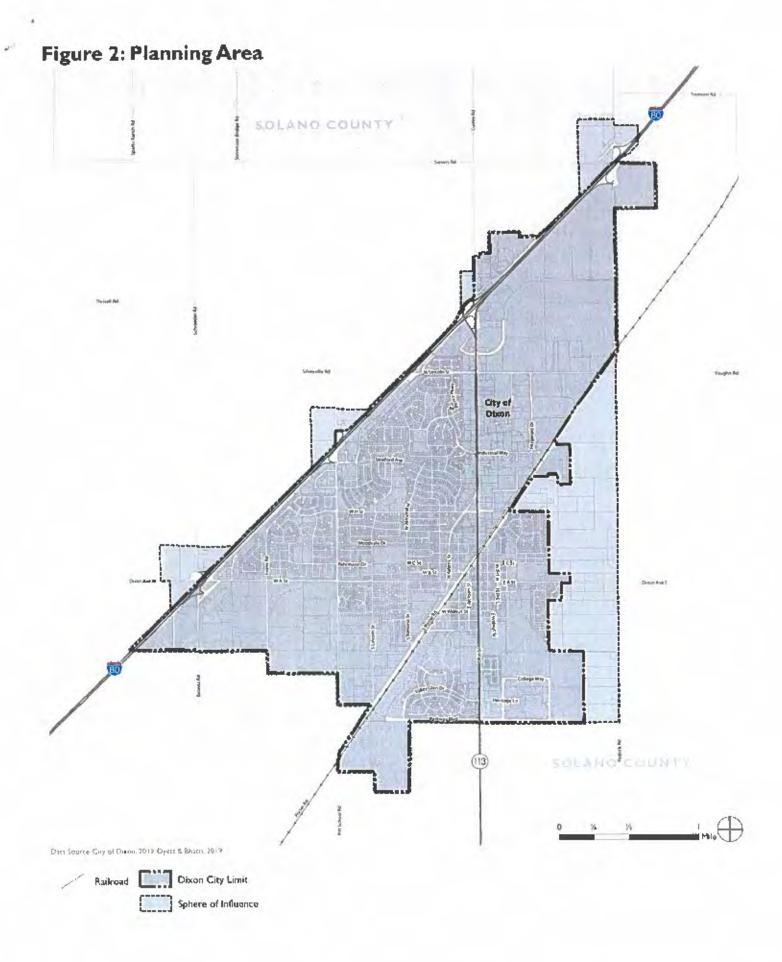
## PLANNING AREA


The Planning Area is defined as the land area addressed by the General Plan, including land within the City limits and outside City limits that bears a relation to the City's planning. The boundary of the Planning Area was determined in response to State law requiring each city to include in its General Plan all territory within the boundaries of the incorporated area as well as "any land outside its boundaries which in the planning agency's judgment bears relation to its planning" (California Government Code Section 65300). The Proposed Planning Area, shown in Figure 2, comprises a total of 5,522 acres (8.6 square miles) of both incorporated and unincorporated land bearing relation to the City's future growth.

The City of Dixon's existing city limits encompasses approximately 4,635 acres (7.2 square miles) of incorporated land, or 84 percent of the Planning Area. The existing city limits include residential, commercial, and industrial developments as well as public facilities, including parks and schools. The city limits include a wastewater treatment plant that is about three miles south of Dixon.

The Sphere of Influence (SOI) is defined as the ultimate physical boundary and service area of the city, and it encompasses both incorporated and unincorporated territory that is envisioned to be the city's ultimate service area. The Solano County Local Agency Formation Commission (LAFCO) has jurisdiction over defining Dixon's SOI and acts on annexations. The city's SOI boundary incorporates a total of 887 acres outside of the city limits (1.4 square miles) or 16 percent of the total land located in the Planning Atea.







		Print	9/6/10	Save	
		RECEIPT NU	40101-1-1-1	<b>—</b> 068	
		STATE CLEA	ARINGHOUSE	NUMBER (#-applicable)	
SEE INSTRUCTIONS ON REVERSE. TYPE OR PRINT CLEARLY	Υ.	201811	2035		
LEAD AGENCY City of Dixon	LEAD AGENCY EMAIL		05/20	/2021	
COUNTY/STATE AGENCY OF FILING			DOCUME	NT NUMBER	
Solano			052021-068		
PROJECT TITLE					
Dixon General Plan Update PROJECT APPLICANT NAME City of Dixon	PROJECT APPLICANT	EMAIL	PHONE N (707) 6	NUMBER 78-7000 ext 1114	
PROJECT APPLICANT ADDRESS	CITY	STATE	ZIP CODE		
600 East A Street	Dixon	CA	95620		
PROJECT APPLICANT, (Check appropriate box)	-		1		
∠ Local Public Agency	Other Special District	☐ Stat	e Agency	Private Entity	
				-	
CHECK APPLICABLE FEES:				X G LD A A	
☑ Environmental Impact Report (EIR)		\$3,445.25	\$		
☐ Mitigated/Negative Declaration (MND)(ND)	\$2,480.25	\$			
☐ Certified Regulatory Program (CRP) document - payment	it due directly to CDFW	\$1.171.25	\$	0.00	
☐ Exempt from fee ☐ Notice of Exemption (attach) ☐ CDFW No Effect Determination (attach)					
Fee previously paid (attach previously issued cash recei	pt copy)				
Ti Winter Dight Application of Building Con (Christelland Con	nouveet Control Board orbit	coso on	œ.	0.00	
☐ Water Right Application or Petition Fee (State Water Res	sources Control Board only)	\$850.00		50.00	
☑ County documentary handling fee			• —	0.00	
☐ Other			Ф	0.00	
PAYMENT METHOD:  Gash Credit Check Check Other	TOTAL	LRECEIVED	\$	3,495.25	
X Jammi Ackerman	AGENCY OF FILING PRINTED Tammi Ackerman, Di		LE		
	CONTRACTOR OF STATE				

Check Number: 76291 Receipt Number: 1066296

## Official Departmental Receipt - County of Solano 1066296

FAIRFIELD, CALIF., 05/20/2021	
RECEIVED FROM City of Dixon	\$ 3,495.25
Three Thousand Four Hundred 1	Inety Five and 25/100 DOLLAR
IN PAYMENT OF Dotice of Determina	tion-EIR + Admin Fee
FZW# 48-052021-0108	
Dac# 053001-068	CK#76991
ORIGINAL	By amnie Ackarman Depute