Appendices

# Appendix F1 Solana Torrance Property Phase I Environmental Site Assessment, Torrance, California

# Appendices

This page intentionally left blank.

3210 El Camino Road, Suite 150 Irvine, California 92602 949-261-1577 FAX: 949-261-2134

Solana Torrance Property Phase I Environmental Site Assessment Torrance, California

15 September 2015

Prepared for

MKS Residential, LLC 444 South Cedros Avenue, Suite 180 Solana Beach, CA 92075

K/J Project No. 1583018\*00

3210 El Camino Road, Suite 150 Irvine, California 92602 949-261-1577 FAX: 949-261-2134

Solana Torrance Property Phase I Environmental Site Assessment Torrance, California

15 September 2015

Prepared for

MKS Residential, LLC 444 South Cedros Avenue, Suite 180 Solana Beach, CA 92075

Robert Logan III, P.G. Principal Geologist

K/J Project No. 1583018\*00

# **Table of Contents**

List of Tables			iii
List of Figures.			iii
List of Append	ces		
Executive Sum	mary		1
Section 1:	Introduc	ction	1-1
	1.2 De 1.3 Er 1.4 Lir 1.5 Sp	urpose etailed Scope of Services nvironmental Professional Qualifications mitations pecial Terms and Conditions eliance	
Section 2:	Subject	Property Description	2-1
	2.2 Su 2.3 Su 2.4 Er 2.4 2.4 2.4 2.4 2.4 2.4 2.4 2.4 2.4 2.4	ubject Property Owner Information	2-1 2-1 2-2 2-2 2-2 2-2 2-2 2-3 2-3 2-3 2-3 2-3
Section 3:		ment Database Review	
		ubject Property Summary urrounding Area Summary	
Section 4:	Historic	al Use Information	4-1
		storical Aerial Photography Review anborn Fire Insurance Maps	

# Table of Contents (cont'd)

	4.3	City Directory	
	4.4	EDR Property Tax Report	
	4.5	Environmental Liens or Activity and Use Limitations	
	4.6	EDR Building Permit Report	4-2
Section 5:	User	-Provided Information	5-1
	5.1	Reason for Performing the Phase I ESA	
	5.2	Specialized Knowledge	
	5.3	Valuation Reduction for Environmental Issues	5-1
Section 6:	Agen	ncy Records Review	6-1
Section 7:	Inter	views and Subject Property Reconnaissance	7-1
	7.1	Interviews	
		7.1.1 Mr. Gary Butcher	
		7.1.2 Mr. Tom Fitzgerald	7-1
	7.2	Subject Property Reconnaissance: Visual and Physical	
		Observations	7-2
Section 8:	Histo	prical Materials of Concern	8-1
	8.1	Suspect Asbestos-Containing Materials	8-1
	8.2	Lead-based Paint	
	8.3	PCB Equipment	
	8.4	Radon	
	8.5	Mold	8-1
Section 9:	Conc	lusion	9-1
	9.1	Conclusion	9-1
Section 10:	Devia	ations and Data Gaps	10-1
	10.1	Deviations	10-1
	10.2	Data Gaps	10-1
Section 11:	Refe	rences	11-1
Section 12:	Phas	e I ESA Shelf Life Summary	12-1

#### List of Tables

1 Database Summary Table

#### **List of Figures**

- 1 Subject Property Vicinity Map
- 2 Subject Property Layout Map
- 3 Palos Verdes Landfill Groundwater Well Map January 2015

#### **List of Appendices**

- A EDR Environmental Lien Report
- B Ticor Title Preliminary Reports
- C EDR Radius Map Report with GeoCheck
- D EDR Historical Topographic Maps
- E EDR Historical Aerial Photo Decade Package
- F EDR Sanborn Fire Insurance Maps
- G EDR City Directory
- H EDR Property Tax Report
- I EDR Building Department Report
- J 8 July 2015 Subject Property Reconnaissance Photographic Log
- K Solana Torrance Design Plans

# **Executive Summary**

Kennedy/Jenks Consultants (Kennedy/Jenks) was retained by MKS Residential LLC (MKS) to prepare a Phase I Environmental Site Assessment (ESA) in connection with undeveloped property located south of the Hawthorne Boulevard and Via Valmonte intersection in the City of Torrance, California (Subject Property). For the purpose of this Phase I ESA, the Subject Property will also be referred to as Solana Torrance. The northern portion of the Subject Property was a former diatomaceous soil mine and the southern portion is undeveloped. The Subject Property is located in a mixed commercial and residential area of Torrance, California.

Kennedy/Jenks understands that MKS intends to purchase the Subject Property for development into a master planned multifamily residential complex with a mixture of at-grade and podium units, which may include for-sale townhomes and some for-sale or rental units. The master planned design focuses on development of the northern portion of the Subject Property only (Appendix K). The southern two-thirds portion of the Subject Property is unsuitable for development and has been designated for open space.

The Subject Property is situated on approximately 23.1 acres and includes Assessor Parcel Numbers (APN) 7547-001-007, 7547-001-008, 7547-001-009, 7547-001-018, 7547-001-019, 7547-001-020, 7547-001-020, 7547-001-021, 7547-001-024, 7547-001-025, 7547-001-026, 7547-002-005, 7547-002-006, 7547-002-007, 7547-002-008, 7547-002-009, 7547-002-010 and 7547-002-011. Separated from the southern two-thirds portion by a nearly vertical 150- to 200-foot cliff face, the northern portion of the Subject Property was a former diatomaceous soil mine active from as early as the 1930s to as late as the 1950s. A construction contractor was used in 2010 to restore the mine pit to surface grade with uncontrolled fill imported primarily from the hillside adjoining the Subject Property to the south. Additional uncontrolled fill was reportedly imported from other construction projects in the Palos Verdes area. The former mining site was cleared of trash and vegetation prior to the start of fill import and grading operations. With the exception of the historic mining operations, the Subject Property has never been developed and is currently vacant.

Work performed to prepare this Phase I ESA was conducted on behalf of MKS, also referred to as the User throughout this Report. The Phase I ESA was conducted in accordance with the United States Environmental Protection Agency (USEPA) All-Appropriate Inquiry (AAI) rule (40 CFR, Part 312) as described in the American Society for Testing and Materials Standard E1527-13 (ASTM E1527-13). The purpose for the Phase I ESA was to inform MKS of any Recognized Environmental Conditions (REC), Historical RECs (HREC), Controlled RECs (CREC), or Notable Findings (NFs) pertaining to the Subject Property.

According to ASTM 1527-13, a REC "is the presence or likely presence of any hazardous substance or petroleum products in, on, or, or at a property: (1) due to any release to the environment; (2) under conditions indicative of a release to the environment; (3) or under conditions that pose a material threat of a future release to the environment." The ASTM definition of an HREC is "a past release of any hazardous substance or petroleum products that has occurred in connection with the property and has been addressed to the satisfaction of the applicable regulatory authority or meeting unrestricted residential use criteria established by a

regulatory authority, without subjecting the property to any required controls (e.g. property use restrictions, activity and use limitations (AULs), institutional controls, or engineering controls)." Per ASTM 1527-13, a CREC is "a recognized environmental condition resulting from a past release of hazardous substances or petroleum products that has been addressed to the satisfaction of the applicable regulatory authority (for example, as evidenced by the issuance of a no further action letter or equivalent, or meeting risk-based criteria established by regulatory authority), with hazardous substances or petroleum products allowed to remain in place subject to the implementation of required controls (for example, property use restrictions, activity and use limitations, institutional controls, or engineering controls)." Findings that are not classified as a REC, but have the potential to affect the Subject Property are identified as NFs (a non-ASTM term).

#### Conclusions

It is our opinion that there are no RECs, CRECs or HRECs associated with the Subject Property; however, we have identified a number of Notable Findings for your consideration.

- **NF #1** Based on reports from the County Sanitation Districts of Los Angeles County • (LACSD), groundwater impacts from the former Palos Verdes Landfill site (PVLF) have migrated north along Hawthorne Boulevard and the south-southeast boundary of the Subject Property. Groundwater monitoring data from the Fourth Quarter 2014 Operation and Maintenance Summary Report (the most current available online at the time of this study) identifies some wells in close proximity to the southern portion of the Subject Property that show VOC and SVOC compounds in groundwater above their respective MCLs. To our knowledge no groundwater guality information is available for the Subject Property. Impacts from the groundwater plume, if present beneath the Subject Property, may pose a vapor encroachment risk for a residential development. No offsite soil gas data from the PVLF site was available for review. Active remediation of groundwater at the PVLF site is ongoing utilizing a subsurface bentonite-cement barrier and wells that are upgradient of the Subject Property to discourage migration and extract contaminated groundwater. LACSD concluded in their Second Five-Year Review Report dated January 2015 that, "...the environmental control systems currently in place at the Palos Verdes Landfill are functioning properly and continue to be protective of human health and the environment and thus, no additional remedial measures and monitoring systems are necessary". User-provided information indicates that the southern two-thirds portion of the Subject Property (portion that is closest to the PVLF) will not be developed and will remain as open space (Appendix K).
- NF #2 The former Shell Service Station adjoining the Subject Property to the south had reported petroleum-related chemical impacts to soil and groundwater. The case received closure from the oversight agency in 2010 and groundwater monitoring wells associated with the site were subsequently destroyed. However, some monitoring wells used to monitor the PVLF site are located in close proximity to the Subject Property; well PV03 is within approximately 100 feet of the southern boundary of the Subject Property. According to 2014 LACSD well data, petroleum-related chemicals are not detected in these two nearby wells.
- NF #3 Based on the EDR Radius Map Report (Appendix C), an east-west trending natural gas pipeline is reported to run underneath and bisect the center of the Subject Property.

- NF #4 Based on a report from LACSD, a portion of the Palos Verdes Fault Zone runs along Hawthorne Boulevard and the eastern Subject Property boundary. According to the EDR Radius Map Report, a portion of another fault runs underneath and intersects the northwestern corner of the Subject Property.
- **NF #5** Based on the Pacific Soils Engineering, Inc. (PSE) geotechnical report regarding the placement of compacted fill at the Subject Property, analytical testing of the imported fill for environmental contaminants was not mentioned in the report.
- NF #6 Some nearby properties to the north and east of the Subject Property were identified during the Phase I ESA as having released petroleum-related chemicals to soil only. These cases have been closed by their respective oversight agency. Other nearby properties to the north and east of the Subject Property likely used, generated, and/or stored petroleum-related chemicals (i.e. gasoline and auto service stations); however, releases have not been reported for these properties.
- NF #7 Two properties to the northeast of the Subject Property were identified as having released VOC-related chemicals to the environment; however releases at the first property, a dry cleaner site, were reported to impact soil only and has received closure by the oversight agency. Releases at the second property, an industrial site located about 1-mile from the Subject Property, were reported to impact soil and groundwater; however the historic and current hydraulic gradient in that area is to the east and away from the Subject Property. Some nearby properties to the north and east of the Subject Property were identified as likely having used and/or stored VOC-related chemicals (i.e. dry cleaners); however, releases have not been reported.
- **NF #8** A small debris pile of household trash is located in the northwest corner of the Subject Property.

# Section 1: Introduction

Kennedy/Jenks Consultants (Kennedy/Jenks) was retained by MKS Residential LLC (MKS) to prepare a Phase I Environmental Site Assessment (ESA) in connection with undeveloped property located south of the Hawthorne Boulevard and Via Valmonte intersection in the City of Torrance, California (Solana Torrance Subject Property). The northern portion of the Subject Property was a former diatomaceous soil mine and the southern portion is undeveloped. The Subject Property is located in a mixed commercial and residential area of Torrance, California.

Kennedy/Jenks understands that MKS intends to purchase the Subject Property for development into a master planned multifamily residential complex with a mixture of at-grade and podium units, which may include for-sale townhomes and some for-sale or rental units. The master planned design focuses on development of the northern portion of the Subject Property only (Appendix K). The southern two-thirds portion of the Subject Property is unsuitable for development and has been designated for open space. The Subject Property is situated on approximately 23.1 acres and includes Assessor Parcel Numbers (APN) 7547-001-007, 7547-001-008, 7547-001-009, 7547-001-018, 7547-001-019, 7547-001-020, 7547-001-020, 7547-001-021, 7547-001-024, 7547-001-025, 7547-001-026, 7547-002-005, 7547-002-006, 7547-002-007, 7547-002-008, 7547-002-009, 7547-002-010 and 7547-002-011. Separated from the southern portion by a nearly vertical 150- to 200-foot cliff face, the northern portion of the Subject Property was a former diatomaceous soil mine active from as early as the 1930s to as late as the 1950s. A construction contractor was used in 2010 to restore the mine pit to surface grade with uncontrolled fill imported primarily from the hillside adjoining the Subject Property to the south. Additional uncontrolled fill was imported from other construction projects in the Palos Verdes area. The former mining site was cleared of trash and vegetation prior to the start of fill import and grading operations. With the exception of the historic mining operations, the Subject Property has never been developed and is currently vacant.

### 1.1 Purpose

Work performed to prepare this Phase I ESA was conducted on behalf of MKS, also referred to as the User throughout this Report. The Phase I ESA was conducted in accordance with the USEPA AAI rule (40 CFR, Part 312) as described in the American Society for Testing and Materials Standard E1527-13 (ASTM E1527-13). The purpose for the Phase I ESA was to inform MKS of any RECs, HRECs, CRECs, or NFs pertaining to the Subject Property.

According to ASTM 1527-13, a REC "is the presence or likely presence of any hazardous substance or petroleum products in, on, or, or at a property: (1) due to any release to the environment; (2) under conditions indicative of a release to the environment; (3) or under conditions that pose a material threat of a future release to the environment." The ASTM definition of an HREC is "a past release of any hazardous substance or petroleum products that has occurred in connection with the property and has been addressed to the satisfaction of the applicable regulatory authority or meeting unrestricted residential use criteria established by a regulatory authority, without subjecting the property to any required controls (e.g. property use restrictions, activity and use limitations (AULs), institutional controls, or engineering controls)." Per ASTM 1527-13, a CREC is "a recognized environmental condition resulting from a past release of hazardous substances or petroleum products that has been addressed to the satisfaction of the satisfaction of the applicable regulatory authority (for example, as evidenced by the issuance of

a no further action letter or equivalent, or meeting risk-based criteria established by regulatory authority), with hazardous substances or petroleum products allowed to remain in place subject to the implementation of required controls (for example, property use restrictions, activity and use limitations, institutional controls, or engineering controls)." Findings that are not classified as a REC, but have the potential to affect the Subject Property are identified as NFs (a non-ASTM term).

## **1.2 Detailed Scope of Services**

The following activities were performed to accomplish the Phase I ESA objectives:

- Subject Property Reconnaissance A visual and physical observation of the Subject Property was conducted in readily accessible areas to identify RECs, CRECs, or NFs. On 8 July 2015, Robert Sia of Kennedy/Jenks visited the Subject Property in Torrance, California.
- Subject Property Representative Interview Interviews were conducted with Mr. Gary Butcher and Mr. Tom Fitzgerald who have knowledge and are familiar with the Subject Property. Mr. Butcher and Mr. Fitzgerald, the current owners of the Subject Property, were interviewed by Mr. Robert Sia of Kennedy/Jenks on 1 and 6 July 2015.
- Agency Records Review Available environmental reports, agency records (state and local agencies), and appropriate permits were reviewed to identify reported environmental issues associated with the Subject Property. A detailed list of the reviewed records is provided in following sections.
- Historical Research At a minimum, readily available sources of historical information related to the Subject Property were researched to identify historical land use practices that have the potential to impact environmental conditions at the Subject Property. Sources of historical information to help identify RECs, HRECs, CRECs, or NFs in connection with the Subject Property include historical aerial photographs and historical topographic maps. Historical aerial photography was reviewed from as early as the 1928 up to 2012. Recent aerial photography was also reviewed from Google Earth imagery. Historical topography was reviewed from as early as 1896 up to 1981.
- **Government Database Review** Published governmental federal and state databases were reviewed for the Subject Property with reported environmental issues. Kennedy/Jenks subcontracted the compilation of government database search to Environmental Data Resources, Inc. (EDR).
- **Report Preparation** This written summary of the findings and recommendations of the Phase I ESA was prepared.

### **1.3 Environmental Professional Qualifications**

This Phase I ESA was prepared under the supervision of Robert Logan (PG# 5088) of Kennedy/Jenks. Mr. Logan has Bachelor and Master of Science degrees in Geology and is a California Registered Professional Geologist with over 25 years of experience consulting on site assessment and remediation projects.

Information acquisition, compilation and interpretation, along with report preparation, were performed by Robert Sia, a Kennedy/Jenks geologist. Mr. Sia has a Bachelor's degree in Geological Sciences and has been employed with Kennedy/Jenks for approximately 3 years. His experience includes management of monitoring/reporting programs and source investigations in compliance with NPDES permits, conducting property reconnaissance and environmental site assessments, and implementing environmental investigations in the field in soil, soil gas, and groundwater.

# 1.4 Limitations

This Phase I ESA is based on review of readily available environmental records, review of available aerial photographs, results of limited interviews, and visual observations of property conditions. Kennedy/Jenks' activities were conducted in accordance with practices and procedures generally accepted in the consulting field.

This Phase I ESA for the Solana Torrance Subject Property in Torrance is intended for the sole use and information of MKS, subject to the terms and conditions of the 8 May 2015 Environmental Consulting Services Agreement (Agreement) between MKS and Kennedy/Jenks, which limited our services to those specified in the Agreement. This report represents Kennedy/Jenks' professional opinion and judgment, which are dependent upon information obtained during performance of consulting services. Environmental conditions may exist at the Subject Property that cannot be identified by visual observations only. Any conclusions or recommendations will be based in part on information supplied by others, the accuracy or sufficiency of which has not been independently reviewed by Kennedy/Jenks. No investigation can be thorough enough to exclude the presence of hazardous materials at a given property; therefore, if no hazardous materials are identified during an assessment, such a finding should not be construed as a guarantee of the absence of such materials on the property, but rather the results of services performed within project scope, cost, and other limitations.

Any opinions presented apply to site conditions at the time of performance of services and do not address the potential for future releases. Changes in applicable environmental standards, practices, or regulations may occur following performance of services, which could impact the opinions presented.

# 1.5 Special Terms and Conditions

This report represents Kennedy/Jenks' professional opinion and judgment, which are dependent upon information obtained during performance of consulting services. Environmental conditions may exist at the Subject Property that cannot be identified by visual observations or were obscured from view by vegetation, poor lighting, or other materials during Kennedy/Jenks' reconnaissance.

# 1.6 Reliance

MKS will be relying on this work as part of their due diligence in connection with the Solana Torrance Subject Property located in Torrance, California.

Conducting all appropriate inquiries does not provide a full defense to or limitation from CERCLA liability. To qualify as an innocent landowner, bona fide prospective purchaser, or contiguous property owner, a person must, in addition to conducting AAI prior to acquiring a property, comply with all other CERCLA statutory requirements.

The User of this document should also be aware that Phase I ESA data used in establishing landowner liability protections must have been collected within one year of the date that a landowner takes title of a property or business. Furthermore, the following elements of a Phase I ESA must be current to within 180 days of acquisition:

- Interviews
- A search for environmental cleanup liens
- A review of government records
- Property reconnaissance; and
- Declaration/signature of environmental professional.

Notwithstanding anything to the contrary herein, any person or entity who relies on this report agrees to be bound by the terms, conditions, and limitations of the Agreement with MKS as well as by the limitations of any report generated from the work conducted under the Agreement with MKS.

# Section 2: Subject Property Description

The following section provides information about the Subject Property, such as its ownership, general description, environmental setting, current property usage, and also describes the general uses of the adjoining properties.

## 2.1 Subject Property Owner Information

Ticor Title Preliminary Reports provided by the User (Appendix B) identifies D&M Seven as the current legal owner of APNs 7547-001-007, 7547-001-008, 7547-001-009, 7547-001-024, 7547-001-025, 7547-001-026, 7547-002-005, 7547-002-006, 7547-002-007, 7547-002-008, 7547-002-009 and 7547-002-010. The deed information further identifies TK&S Development as the current legal owner of APNs 7547-001-018, 7547-001-019, 7547-001-020, 7547-001-021 and 7547-002-011. The EDR Environmental Lien Report (Appendix A) and user-provided deed information confirms D&M Seven as the current legal owner of APN 7547-002-005 and states that the title was received from Thomas and Sylvia Fitzpatrick in 2006.

# 2.2 Subject Property Description

The Subject Property is located in the City of Torrance and is currently undeveloped (Figure 1 and 2). Figure 1 shows the general vicinity in which the Subject Property is located. Figure 2 illustrates the general layout of the Subject Property. Kennedy/Jenks understands that MKS intends to purchase the Subject Property for development into a master planned multifamily residential complex with a mixture of at-grade and podium units, which may include for-sale townhomes and some for-sale or rental units. The master planned design focuses on development of the northern portion of the Subject Property only (Appendix K). The southern two-thirds portion of the Subject Property is unsuitable for development and has been designated for open space. The Subject Property is situated on approximately 23.1 acres and includes Assessor Parcel Numbers (APN) 7547-001-007, 7547-001-008, 7547-001-009, 7547-001-018, 7547-001-019, 7547-001-020, 7547-001-020, 7547-001-021, 7547-001-024, 7547-001-025, 7547-001-026, 7547-002-005, 7547-002-006, 7547-002-007, 7547-002-008, 7547-002-009, 7547-002-010 and 7547-002-011. Separated from the southern portion by a nearly vertical 150- to 200-foot cliff face, the northern portion of the Subject Property was a former diatomaceous soil mine active from as early as the 1930s to as late as the 1950s. A construction contractor was used in 2010 to restore the mine pit to surface grade with uncontrolled fill imported primarily from the hillside adjoining the Subject Property to the south. Additional uncontrolled fill was imported from other construction projects in the Palos Verdes area. The former mining site was cleared of trash and vegetation prior to the start of fill import and grading operations. With the exception of the historic mining operations, the Subject Property has never been developed and is currently vacant.

### 2.3 Surrounding Properties

The Subject Property is located in a mixed commercial and residential area of Torrance, California (Figure 1). A generalized description of the surrounding area is as follows:

**North:** Residential housing, Via Valmonte, the Via Valmonte/Hawthorne Boulevard intersection, and small areas of undeveloped land adjoins the Subject Property to

the north. An active Chevron Gas Station and more residential housing is located to the nearby north. Two active auto repair shops are located just north of the active Chevron Gas Station. Walteria Lake is located further north of the Subject Property.

- **East:** Hawthorne Boulevard adjoins the Subject Property to the east followed by residential housing. More residential housing is located to the nearby east. The Torrance Airport is located further east of the Subject Property.
- **South:** An undeveloped slope and a building development project that is currently in progress adjoin the Subject Property to the south. Hawthorne Boulevard and residential housing are located to the nearby south. A landfill is located further south of the Subject Property followed by more residential housing.
- **West:** Residential housing and undeveloped land adjoins the Subject Property to the west. The Ernie Howlett Park and more residential housing are located to the nearby west. The Pacific Ocean is located further west of the Subject Property.

### 2.4 Environmental Setting

This section describes the geologic and hydrogeologic features of the project area.

#### 2.4.1 Topography

Topography of the Subject Property and vicinity were reviewed using topographic maps presented in the online USGS Map Locator & Downloader Database and EDR Historical Topographic Map Report (Appendix D). Based on Kennedy/Jenks review of the topographic maps, the following findings were identified:

- The Subject Property is situated at an approximate elevation of 190-450 feet above mean sea level (msl).
- The topographic gradient of the northern portion of the Subject Property has a northwest-southeast trending cliff that slopes sharply to the north then flattens out towards the Subject Property boundary.
- The topographic gradient of the eastern and southern portions of the Subject Property slope sharply to the east.
- The topographic gradient of the western portion of the Subject Property is relatively flat and slopes gently to the south.

#### 2.4.2 Geology and Hydrogeology

#### 2.4.2.1 Geology

Geologic information was obtained from the PSE report entitled Geotechnical Report – Compacted Fill Placement for the Butcher Hill property (northern portion of Subject Property at the former mining area) in Torrance, California, dated 2010. According to PSE report, *"Compacted artificial fill placed during import operations overlies bedrock of San Pedro Sand* 

and the Valmonte Diatomite. Removal excavations in the lower portions of the site exposed San Pedro Sand units comprised of fine- to medium-grained sand. These materials were slightly moist, tan brown in color, and generally loose to medium dense. Much of this unit lacks a welldefined bedding structure, and exhibits the properties of a homogeneous mass, while other portions consist of cross-bedded sands and silty sands. The Valmonite Diatomite consists primarily of diatomaceous claystone and sitstone, and occasional lenses of thin-bedded sandstone, shale, hard siliceous concretions, and tuff beds. This unit is well-bedded and thinly laminated. The claystones and siltstones are typically moderately hard to hard, with occasional lenses of very hard siliceous and carbonate cemented lenses."

#### 2.4.2.2 Hydrogeology

Hydrogeologic information was obtained from the Delta, LACSD and Alta Environmental (Alta) reports for the former Shell Service Station, PVLF and Hi-Shear Corporation sites, respectively.

According to the Delta report entitled First Quarter 2010 Groundwater Monitoring Report for the Former Shell Service Station property that adjoins the Subject Property to the south, first groundwater in 2010 was at approximately 195-200 feet above mean sea level (amsl) with a northeastern hydraulic gradient. The most current information available was dated 2010.

According to the LACSD report entitled Fourth Quarter 2014 Operation and Maintenance Summary Report for the Palos Verdes Landfill property located approximately 650 south from the Subject Property, a northwest-southeast trending section of the Palos Verdes Fault Zone runs along Hawthorne Boulevard and reports that the nearby Palos Verdes Fault is a barrier to groundwater movement (Figure 3). Groundwater monitoring wells in close proximity to the Subject Property report groundwater in 2014 at approximately 160-200 feet amsl. The general hydraulic gradient of the area is to the north with a northeastern hydraulic gradient at the southsoutheast boundary of the Subject Property. The most current information available was dated 2014.

According to the Alta report entitled Report of Waste Discharge Fourth Quarter 2014 for the Hi-Shear Corporation property located approximately 1-mile northeast of the Subject Property; the regional hydraulic gradient is to the east.

### 2.5 Natural Hazards

#### 2.5.1 Liquefaction

According to online information obtained from the California Department of Conservation, the Subject Property is not located in a liquefaction zone.

#### 2.5.2 Flooding

Flood zone Information obtained from the EDR Radius Map Report with Geocheck (Appendix C) indicates that the Subject Property is located in a 100-year flood zone. The Subject Property is not located in a 500-year flood zone.

#### 2.5.3 Faults

Review of EDR Radius Map Report with Geocheck (Appendix C) indicates that a northwestsoutheast trending fault underlies the northwest corner of the Subject Property. According to the LACSD report for the PVLF site, a northwest-southeast trending section of a second fault known as the Palos Verdes Fault Zone runs along Hawthorne Boulevard and the south-southeast boundary of the Subject Property.

#### 2.5.4 Landslides

A landslide is a natural phenomenon described as downward sliding of a relatively dry mass of earth and rock. According to online information obtained from the California Department of Conservation, the Subject Property is located in an earthquake-induced landslide area.

#### 2.6 Wetlands

Research of the US Fish & Wildlife National Wetlands Inventory and EDR Radius Map Report with GeoCheck (Appendix C) indicates that the Subject Property is not identified as a wetlands/riparian area.

#### 2.7 Public Water Wells

Review of the DWR Water Data Library (online database) and EDR Geocheck (Appendix C) indicates that no water wells exist on the Subject Property. According to the EDR Geocheck, three Federal USGS water wells within a one-mile radius of the Subject Property; one of the three wells is situated within a quarter-mile of the Subject Property, and the remaining two of the three wells are situated over a 1/2-mile from the Subject Property.

#### 2.8 Oil and Gas Wells

Based on Kennedy/Jenks' review of maps provided by the State of California Department of Conservation Division of Oil, Gas, & Geothermal Resources (DOGGR) and the EDR Physical Setting Source Map (Appendix C), no oil and gas wells are located on the Subject Property. Six oil and gas wells are situated over a ½-mile from the Subject Property.

#### 2.9 Pipelines

Review of the EDR Radius Map Report with GeoCheck (Appendix C) indicates that an eastwest natural gas pipeline runs underneath and bisects the center of the Subject Property.

# Section 3: Government Database Review

A review of federal, state, and tribal environmental databases related to the Subject Property was conducted to identify potential RECs, CRECs, or NFs. The review included an environmental database search for the surrounding area (1-mile radius), the results of which are summarized in Table 1. Properties that have or may have the potential for existing or future site contamination, environmental liabilities, or the potential for contamination migration to surrounding areas were identified in this database search. Information from these various databases was compiled in the EDR Radius Map Report with Geocheck (EDR Report, Appendix C).

Government database listings reviewed during this Phase I ESA included, but were not limited to:

- USEPA "RCRIS-Small Quantity Generator" (RCRIS-SQG)
- USEPA "RCRA-No Longer Regulated (RCRA Non Gen/NLR)
- USEPA Facility Index System/Facility Registry System (FINDS)
- USEPA National Pollutant Discharge Elimination System (NPDES)
- Formerly Used Defense Sites (FUDS)
- California Aboveground Storage Tank (AST)
- California EnviroStor Database ENVIROSTOR
- California HIST Cortese
- California Leaking Underground Storage Tank (LUST)
- California Facility Inventory Database (CA FID)
- California Spills, Leaks, Investigation and Cleanups (SLIC)
- California Underground Storage Tanks (UST)
- California Hazardous Substance Storage Container (HIST UST)
- California Statewide Environmental Evaluation and Planning System (SWEEPS UST)
- California 65 Notification Records
- California Facility and Manifest Data (HAZNET).
- Certified Processors (PROC)
- Hazardous Waste Permits (HWP)
- EDR US Historical Auto Stations (EDR Hist Auto Stat)

### 3.1 Subject Property Summary

The Subject Property was not listed in any of the databases.

#### 3.2 Surrounding Area Summary

.

According to the EDR Radius Map Report generated for the Subject Property, sites within a 1mile radius were identified in several environmental databases. Kennedy/Jenks reviewed the information in the EDR Database Report for all of the surrounding sites having listings. Sites listed in the database are summarized in Table 1.

# Section 4: Historical Use Information

#### 4.1 Historical Aerial Photography Review

Historical aerial photographs of the Subject Property and surrounding area were obtained from EDR. Photographs from 1928, 1947, 1954, 1963, 1970, 1977, 1981, 1989, 1990, 1994, 2002, 2005, 2009, 2010, and 2012 were provided to and reviewed by Kennedy/Jenks (Appendix E). Recent aerial photography was also reviewed from Google Earth imagery. An overview of the aerial photography is provided below:

- Sand and gravel mining activities appear on the Subject Property as early as 1928 and up to 1954. Mining activities increase in areal extent by 1947.
- Water is visible in the Subject Property mining pit in 1954.
- The Subject Property appears inactive and undeveloped as early as and up to 2005.
- Soil import activities to fill in the mining pit appears as early as 2009 and up to 2010.
- The adjoining street Via Valmonte appears in its current location as early as 1928. The adjoining Hawthorne Boulevard is developed in its current configuration as early as 1970.
- The former Shell gasoline station adjoining the Subject Property to the south appears as early as 1970 and up to 2005. The gasoline station is removed by 2009 and replaced by the current assisted living building development project.
- Other sand and gravel mining activities to the south of the Subject Property appear as early as 1928 and up to as late as 1970.
- Development of the Ernie Howlett Park begins in 1981 and is constructed by 1989.
- Development of residential housing in the area begins as early as 1928 and is widespread by1954.

#### 4.2 Sanborn Fire Insurance Maps

The Sanborn Fire Insurance Maps consist of a uniform series of large-scale detailed maps, dating from 1867 through 1969 depicting the commercial, industrial, and residential sections of cities. The EDR Sanborn Map Report (Appendix F) indicates that Sanborn coverage was not available for the Subject Property.

### 4.3 City Directory

City Directories have been published for many cities and towns across the United States since the 18<sup>th</sup> century. For each address within an area, City Directories list the name of each resident or, if a business operates from that address, the name and type of business. While the

geographic coverage of City Directories is comprehensive for most major cities, many rural areas and small towns may not be included. In addition, many towns and cities have discontinued the practice of issuing City Directories.

EDR City Directory (Appendix G) coverage was available for the Subject Property and surrounding area from 1920 to 2013. Directory sources searched include Cole Information Services, Haines & Company Inc., Pacific Bell Telephone Company, Pacific Telephone and Western Directory Company. The Subject Property was not identified in this search. No further information was available for the Subject Property.

The adjoining properties listed in these directories were either residences or industries that were not deemed noteworthy for the purpose of this ESA.

## 4.4 EDR Property Tax Report

The County of Los Angeles Assessor parcel map for the Subject Property was the only document included in the EDR Property Tax Report (Appendix H). The available APN maps included in this report identify the Subject Property as having APN 7547-001-007, 7547-001-008, 7547-001-009, 7547-001-018, 7547-001-019, 7547-001-020, 7547-001-020, 7547-001-021, 7547-001-024, 7547-001-025, 7547-001-026, 7547-002-005, 7547-002-006, 7547-002-007, 7547-002-008, 7547-002-009, 7547-002-010 and 7547-002-011.

#### 4.5 Environmental Liens or Activity and Use Limitations

According to the EDR Environmental Lien Search Report (Appendix A) and Ticor Title Preliminary Reports (Appendix B), no environmental liens or activity and use limitations (AULs) were reported for the Subject Property. The report further identifies D&M Seven as the current legal owner of APN 7547-002-005 and having received the title from Thomas and Sylvia Fitzpatrick in 2006.

### 4.6 EDR Building Permit Report

The EDR Building Permit Report (Appendix I) includes electronic records searched at the City of Gardena Community Development, City of Lakewood Community Development, City of Los Angeles Building and Safety, Los Angeles County Building and Safety, San Bernardino County Land Use and City of Long Beach Building and Safety. The Subject Property was not identified in this search.

# Section 5: User-Provided Information

### 5.1 Reason for Performing the Phase I ESA

It is Kennedy/Jenks' understanding that MKS intends to purchase the Subject Property for development into a master planned multifamily residential complex with a mixture of at-grade and podium units, which may include for-sale townhomes and some for-sale or rental units. The master planned design focuses on development of the northern portion of the Subject Property only (Appendix K). The southern two-thirds portion of the Subject Property is unsuitable for development and has been designated for open space.

## 5.2 Specialized Knowledge

MKS provided Kennedy/Jenks with title reports and a soil geotechnical report regarding the Subject Property. Refer to Section 2.1 for a summary of the deed information. The soil geotechnical report was evaluated for information on lithology and imported fill only.

## 5.3 Valuation Reduction for Environmental Issues

Kennedy/Jenks was informed by MKS that the purchase of the Subject Property will be for market value and that there is no valuation reduction resulting from environmental issues/reasons.

# Section 6: Agency Records Review

Kennedy/Jenks searched several agency sources for environmental information pertaining to the Subject Property. This information has been summarized in Table 1 and has also been discussed in appropriate sections of this report. A list of the agencies searched as part of this Phase I ESA is provided below:

- California Department of Conservation: Online maps depicting liquefaction zones within California. Refer to Section 2.5 for an overview of the liquefaction information obtained from this agency.
- California Department of Water Resources Water Data Library: Online maps and information regarding water quality, groundwater wells, and water level data in California. Refer to Section 2.7 for an overview of the water well information obtained from this agency.
- Department of Oil, Gas & Geothermal Resources (DOGGR): Online well record information pertaining to oil and gas wells. Refer to Section 2.8 for an overview of the oil and gas well information obtained from this agency.
- Department of Toxic Substance Control (DTSC) Envirostor Database: Contains information on contaminated sites in California, as well as information on permitdocuments. Kennedy/Jenks reviewed environmental records maintained in the DTSC EnviroStor database in June and July of 2015. Key information on the Subject Property and adjoining properties derived from our review is summarized below:
  - The Subject Property was not specifically listed as a property as having undergone or is currently undergoing environmental investigation.
  - No adjoining properties were listed as properties as having undergone or are currently undergoing environmental investigation.

Key information on surrounding properties derived from our review of the DTSC records is summarized below:

Hawthorne Canyon Landfill – EnviroStor Case Identification 19490231

Located approximately 3,850 feet southwest and upgradient of the Subject Property, the site is a former landfill in a residential area that received a No Further Action (NFA) status for reported impacts to soil and soil gas in 1997. A requirement of the NFA status was to install a continually operating gas collection system that is properly maintained. According to an EnviroStor summary of site history, *"Polycyclic aromatic hydrocarbons (PAHs), volatile organic compounds (VOCs), and metals are present. The lighter compounds can be carried by escaping gas to residential properties. The Responsible Party and homeowners are working to determine course of action to avoid litigation. This site was part of the Palos Verdes Landfill site and will now be considered a separate site."* 

Palos Verdes Landfill (PVLF) – EnviroStor Case Identification 19490181

Located approximately 650 feet south and upgradient of the Subject Property, the site is a former landfill with portions that encompassed the current South Coast Botanic Gardens, Ernie Howlett Park, and the former Hawthorne Canyon Landfill.

The main landfill site has a restricted land use for remaining impacts from landfill operations. Current remedial efforts include groundwater extraction wells and a subsurface bentonite-cement barrier. The most current data available was from the Fourth Quarter 2014 Operation and Maintenance Summary Report prepared by LACSD. According to this report, the current and historical hydraulic gradient is to the north-northeast. The report also notes that the Palos Verdes Fault Zone is nearby and acts as a barrier to groundwater movement. A group of monitoring wells downgradient of the PVLF site and downgradient of the subsurface barrier and extraction wells report the following noteworthy concentrations summarized in the table below. These wells are in close proximity to the south-southeast boundary of the Subject Property (Figure 3). Well M49A is located on the property adjoining the Subject Property to the south. Wells PV03 and M63B are located across the street from the Subject Property. Well M26A is located on the opposing side of the reported Palos Verdes Fault Zone. No offsite soil gas data was available for review.

COC	MCL	M49A	PV03	M63B	M26A
1,4-Dioxane	NA	236	63.1	79.4	<2
1,2-DCA	0.5	11.4	2.7	4.7	<0.5
cis-1,2-DCE	6	20	6.6	13.4	<0.5
Vinyl chloride	0.5	12.8	<2.5	<2.5	<0.5
Tetrahydrofuran	NA	43.3	43.6	51.3	<5

Notes:

Analytical results in micrograms per liter. COC = contaminant of concern MCL = maximum contaminant level DCA = dichloroethane DCE = dichloroethene

- South Coast Air Quality Management District (AQMD) Facility Information Detail (FIND): Online tool that allows the public to search for public information about AQMDregulated facilities (that is, facilities that are required to have a permit to operate equipment that releases pollutants into the air). The Subject Property was not found in the South Coast AQMD FIND database.
- Regional Water Quality Control Board Geotracker Database Search and File Review: Kennedy/Jenks reviewed environmental records maintained in the RWQCB Geotracker database in June and July of 2015. Key information on the Subject Property and adjoining properties derived from our review is summarized below:
  - The Subject Property was not specifically listed as a property as having undergone or is currently undergoing environmental investigation.
  - Former Shell Service Station GeoTracker Case Identification T0603723424 25535 Hawthorne Boulevard in the City of Torrance.

This site adjoins the Subject Property to the south and is a former gas station that received a case closed status from the lead agency in 2010 for reported gasoline impacts to soil and groundwater. Refer to Table 1 for a review summary of the Former Shell Service Station site.

 No other adjoining properties were listed as properties as having undergone or are currently undergoing environmental investigation.

- USGS Map Locator & Downloader Database: Contains USGS maps that are the 1:24,000-scale topographic maps, also known as 7.5-minute quadrangles. Refer to Section 2.4.1 for an overview of the topographic information obtained from this agency.
- **US Fish & Wildlife National Wetlands Inventory:** Contains information on the extent and status of the US wetlands and riparian areas. Refer to Section 2.6 for an overview of the wetland and riparian information obtained from this agency.

# Section 7: Interviews and Subject Property Reconnaissance

#### 7.1 Interviews

#### 7.1.1 Mr. Gary Butcher

An interview was conducted with Mr. Gary Butcher who has knowledge of and is familiar with recent activities at the Subject Property. Mr. Butcher, the current legal owner of APN 7547-001-007, 7547-001-008, 7547-001-009, 7547-001-024, 7547-001-025, 7547-001-026, 7547-002-005, 7547-002-006, 7547-002-007, 7547-002-008, 7547-002-009 and 7547-002-010, was interviewed by Mr. Sia over the phone on 1 July 2015. The following information was obtained from Mr. Butcher:

- The Subject Property is currently vacant and undeveloped.
- The Subject Property was used by the Dicalite Company in the 1930s.
- Gaunt Construction cleaned the former mine area, then imported fill taken from the hillside adjoining the Subject Property to the south.
- The compaction was supervised and approved by a soil engineer and civil engineer a few years ago.
- With the exception of the former mine area, the majority of the Subject Property is in its natural state.
- Routine weed abatement is generally performed on portions of the Subject Property.
- Hazardous materials and wastes are not generated, stored or used on the Subject Property.
- A former gasoline station was located at the site of the Sunrise Assisted Living Project that adjoins the Subject Property to the south.

#### 7.1.2 Mr. Tom Fitzgerald

An interview was conducted with Mr. Tom Fitzgerald who has knowledge of and is familiar with the Subject Property. Mr. Fitzgerald, the current legal owner of APN 7547-001-018, 7547-001-019, 7547-001-020, 7547-001-021 and 7547-002-011, was interviewed by Mr. Sia over the phone on 6 July 2015. The following information was obtained from Mr. Fitzgerald:

- The Subject Property is currently vacant and undeveloped.
- Mining operations ended in the 1950s.
- Fill imported from the hillside adjacent to the Sunrise Assisted Living Project was used to fill the former mine pit.
- A former gasoline station was located at the site of the Sunrise Assisted Living Project.

• Hazardous materials and wastes are not generated, stored or used on the Subject Property.

## 7.2 Subject Property Reconnaissance: Visual and Physical Observations

Robert Sia of Kennedy/Jenks performed the project area reconnaissance on 8 July 2015. Visual observations noted during the reconnaissance are included in the table below. Photographs of the Subject Property are included in Appendix J.

Feature / Characteristic	Y/N	Comments
Current Use of Subject Property		Former diatomaceous soil mine active up to the late 1950s. The Subject Property is currently vacant and undeveloped.
Vacant Spaces / Undeveloped Areas / Wetlands	Y	Majority of the Subject Property is undeveloped. The former mining pit area was filled in with imported soil and is currently vacant.
Landscaping (potential pesticide use)	Ν	None observed.
Parking Lots / Structures (potential for vapor intrusion or chem. Spills)	Ν	None observed.
Concrete pads (associated with electrical systems or large machinery)	Ν	None observed.
Former Pump Islands	Ν	None observed.
Fill Ports (small manholes associated with USTs)	Ν	None observed.
Vent Pipes (associated with USTs)	Ν	None observed.
Former Building Foundations	Ν	None observed.
Drums and Containers (labeled or not)	Ν	None observed.
Sumps	Ν	None observed.
Clarifiers	Ν	None observed.
Hoists or Lifts (often associated with hydraulic fluids & auto repair)	Ν	None observed.
Concrete / Asphalt patches	Ν	None observed.
Monitor/Supply/Disposal Wells	Ν	None observed.
Aboveground Storage Tanks (ASTs)	Ν	None observed.
Underground Storage Tanks (USTs)	Ν	None observed.
Hazardous Chemicals (Storage, Use, Disposal)	Ν	None observed.
Petroleum Hydrocarbons	Ν	None observed.
Pesticide Usage or Storage	Ν	None observed.
Solid Waste Storage (ie. bins)	Ν	None observed.
Septic Tanks	Ν	None observed.
Berms (potential secondary containment)	Ν	None observed.
Waste Water Generation	Ν	None observed.

#### Subject Property Reconnaissance Summary Table

Subject Property Reconnaissance Summary Table
---

Feature / Characteristic	Y/N	Comments
Pits, Ponds, Lagoons	Ν	Former mine pit was filled in the past.
Pools Of Liquid	N	None observed.
Floor Drains	N	None observed.
Drainage Systems (ie. ditches)	N	None observed.
Dumping or Filling Activities (ie. soil or debris piles)	Y	Small debris piles of wood, plastic bottles and other household trash.
Roads And Trails With No Apparent Purpose (potential for illicit dumping)	N	Roads in the mine pit area appear to be associated with mining and pit filling activities. Some trails are located atop the cliffside, but no evidence of dumping was observed.
	T	
Materials Spills	Ν	None observed.
Unusually Stained or Corroded Pavement or Flooring	N	None observed.
Odors	N	None.
Air Emissions	N	None observed.
Stained Or Disturbed Soil	N	None observed.
Stressed Vegetation	N	None observed.
Electrical Transformers (PCBs)	N	None observed.
Florescent Lighting (PCBs)	N	None observed.
Suspect Asbestos-Building Materials	N	None observed. No structures are present.
Interior water damage / mold (potential pathway for impacts)	N	None observed. No structures are present.
Suspect Lead-Based Paint	N	None observed. No structures are present.
Fiber Optics Lines	N	None observed.
Heating Systems (associated with heating oil, gas, electric or steam radiators)	N	None observed.
High Voltage Power Lines/ Magnetic Fields	Y	Power transmission lines are located along Hawthorne Boulevard, but appear to be just outside the Subject Property boundary.
Cellular Phone Tower	N	None observed.
Neighboring Dry Cleaners	N	None observed.
Neighboring Property USTs	Y	Chevron gas station at the southwest corner of Hawthorne Boulevard and Newton Street.
Any sites NOT listed in EDR? Incorrect addresses?	UNK	

# Section 8: Historical Materials of Concern

### 8.1 Suspect Asbestos-Containing Materials

While the use of asbestos in the manufacture of most building materials has not been fully prohibited by law, the use of asbestos, for the most part, has voluntarily been discontinued since the late 1970s. Some non-friable materials, such as roofing material and floor coverings (vinyl floor tile and associated mastics) may have been manufactured with asbestos materials and may have been used into the early 1980s. No structures were present on the Subject Property.

### 8.2 Lead-based Paint

In 1978, the Consumer Products Safety Commission banned paint and other surface coating materials containing lead. No structures were present on the Subject Property.

### 8.3 PCB Equipment

Polychlorinated biphenyls (PCBs) were historically used as coolants and lubricants in transformers, capacitors, and other electrical equipment beginning in 1929 because they do not burn easily and serve as a good insulating material. Electrical transformers were not observed during the Subject Property reconnaissance.

#### 8.4 Radon

Based on the location of the Subject Property and according to information provided by the USEPA, radon levels in Los Angeles County, California are reported to be below or equal to the USEPA action level of 4.0 picocuries per liter (pCi/L), and above or equal to 2.0 pCi/L. Federal Area Radon Information indicates that 63 radon tests were performed at 63 sites in Los Angeles County. Ninety-eight percent (98%) of the radon tests performed on the first floor were within the acceptable EPA Radon Zone range. Radon tests performed on the second floor were not reported. One-hundred percent (100%) of the radon tests performed on the basement level were within the acceptable EPA Radon Zone range.

### 8.5 Mold

A mold survey was not conducted. Water-stained building materials and other such evidence of mold were not observed during the Subject Property reconnaissance. No structures were present on the Subject Property.

# Section 9: Conclusion

Kennedy/Jenks has performed a Phase I ESA in conformance with the scope and limitations of ASTM Practice E 1527-13 for the Solana Torrance property located in the City of Lake Elsinore, California. Any exceptions to, or deletions from, this practice are described in Section 10 of this Report.

#### 9.1 Conclusion

It is our opinion that there are no RECs, CRECs or HRECs associated with the Subject Property; however, we have identified a number of Notable Findings for your consideration.

- NF #1 Based on reports from the County Sanitation Districts of Los Angeles County • (LACSD), groundwater impacts from the former Palos Verdes Landfill site (PVLF) have migrated north along Hawthorne Boulevard and the south-southeast boundary of the Subject Property. Groundwater monitoring data from the Fourth Quarter 2014 Operation and Maintenance Summary Report (the most current available online at the time of this study) identifies some wells in close proximity to the southern portion of the Subject Property that show VOC and SVOC compounds in groundwater above their respective MCLs. To our knowledge no groundwater guality information is available for the Subject Property. Impacts from the groundwater plume, if present beneath the Subject Property, may pose a vapor encroachment risk for a residential development. No offsite soil gas data from the PVLF site was available for review. Active remediation of groundwater at the PVLF site is ongoing utilizing a subsurface bentonite-cement barrier and wells that are upgradient of the Subject Property to discourage migration and extract contaminated groundwater. LACSD concluded in their Second Five-Year Review Report dated January 2015 that, "...the environmental control systems currently in place at the Palos Verdes Landfill are functioning properly and continue to be protective of human health and the environment and thus, no additional remedial measures and monitoring systems are necessary". User-provided information indicates that the southern two-thirds portion of the Subject Property (portion that is closest to the PVLF) will not be developed and will remain as open space (Appendix K).
- NF #2 The former Shell Service Station adjoining the Subject Property to the south had reported petroleum-related chemical impacts to soil and groundwater. The case received closure from the oversight agency in 2010 and groundwater monitoring wells associated with the site were subsequently destroyed. However, some monitoring wells used to monitor the PVLF site are located in close proximity to the Subject Property; well PV03 is within approximately 100 feet of the southern boundary of the Subject Property. According to 2014 LACSD well data, petroleum-related chemicals are not detected in these two nearby wells.
- NF #3 Based on the EDR Radius Map Report (Appendix C), an east-west trending natural gas pipeline is reported to run underneath and bisect the center of the Subject Property.
- NF #4 Based on a report from LACSD, a portion of the Palos Verdes Fault Zone runs along Hawthorne Boulevard and the eastern Subject Property boundary. According to the EDR Radius Map Report, a portion of another fault runs underneath and intersects the northwestern corner of the Subject Property.

- NF #5 Based on the Pacific Soils Engineering, Inc. (PSE) geotechnical report regarding the placement of compacted fill at the Subject Property, analytical testing of the imported fill for environmental contaminants was not mentioned in the report.
- NF #6 Some nearby properties to the north and east of the Subject Property were identified during the Phase I ESA as having released petroleum-related chemicals to soil only. These cases have been closed by their respective oversight agency. Other nearby properties to the north and east of the Subject Property likely used, generated, and/or stored petroleum-related chemicals (i.e. gasoline and auto service stations); however, releases have not been reported for these properties.
- NF #7 Two properties to the northeast of the Subject Property were identified as having released VOC-related chemicals to the environment; however releases at the first property, a dry cleaner site, were reported to impact soil only and has received closure by the oversight agency. Releases at the second property, an industrial site located about 1-mile from the Subject Property, were reported to impact soil and groundwater; however the historic and current hydraulic gradient in that area is to the east and away from the Subject Property. Some nearby properties to the north and east of the Subject Property were identified as likely having used and/or stored VOC-related chemicals (i.e. dry cleaners); however, releases have not been reported.
- **NF #8** A small debris pile of household trash is located in the northwest corner of the Subject Property.

# **Section 10: Deviations and Data Gaps**

#### 10.1 Deviations

The following is a list of Phase I ESA components addressed in the ASTM Standard Practice that were not completed for this ESA:

• With the exception of APN 7547-002-005, no previous property owners were identified or made available for the other Subject Property APNs; however, sufficient history was available to determine previous use.

#### 10.2 Data Gaps

Data gaps were not identified during this assessment.

# **Section 11: References**

Environmental Data Resources, Inc. 29 June 2015. EDR Radius Map Report with GeoCheck.

Environmental Data Resources, Inc. 29 June 2015. EDR Certified Sanborn Map Report.

Environmental Data Resources, Inc. 30 June 2015. EDR City Directory Abstract.

Environmental Data Resources, Inc. 29 June 2015. EDR Historical Topographic Map Report.

Environmental Data Resources, Inc. 29 June 2015. EDR Property Tax Map Report.

Environmental Data Resources, Inc. 29 June 2015. EDR Building Permit Report.

Environmental Data Resources, Inc. 8 July 2015. EDR Lien Search Report.

Environmental Data Resources, Inc. 30 June 2015. EDR Aerial Photo Decade Package.

- Pacific Soil Engineering, Inc. 2010. Geotechnical Report Compacted Fill Placement, Butcher Hill Property, West of Hawthorne Boulevard and South of Via Valmonte, Torrance, California. Prepared by Pacific Soil Engineering, Inc. 17 February 2010.
- County Sanitation Districts of Los Angeles County 2014. Fourth Quarter 2014 Operation and Maintenance Summary Report, Palos Verdes Landfill, Los Angeles County, California. Prepared by County Sanitation Districts of Los Angeles County. January 2015.
- Delta Consultants 2010. First Quarter 2010 Groundwater Monitoring Report, Former Shell Service Station, 25535 Hawthorne Boulevard, Torrance, California. Prepared by Delta Consultants. 2 April 2010.
- Alta Environmetal 2014. Report of Waste Discharge Fourth Quarter 2014, Hi-Shear Corporation, 2600 Skypark Drive, Torrance, California. Prepared by Alta Environmental. 15 January 2015.

# Section 12: Phase I ESA Shelf Life Summary

Phase I ESA Shelf Life Summary

#### Effective Date of the Phase I ESA Report:

15 September 2015

#### Date Site Inspection Reconnaissance was performed:

8 July 2015

#### Dates Interviews were performed:

1 and 6 July 2015

#### Dates Online Records Reviews were performed:

29 June through 12 July 2015

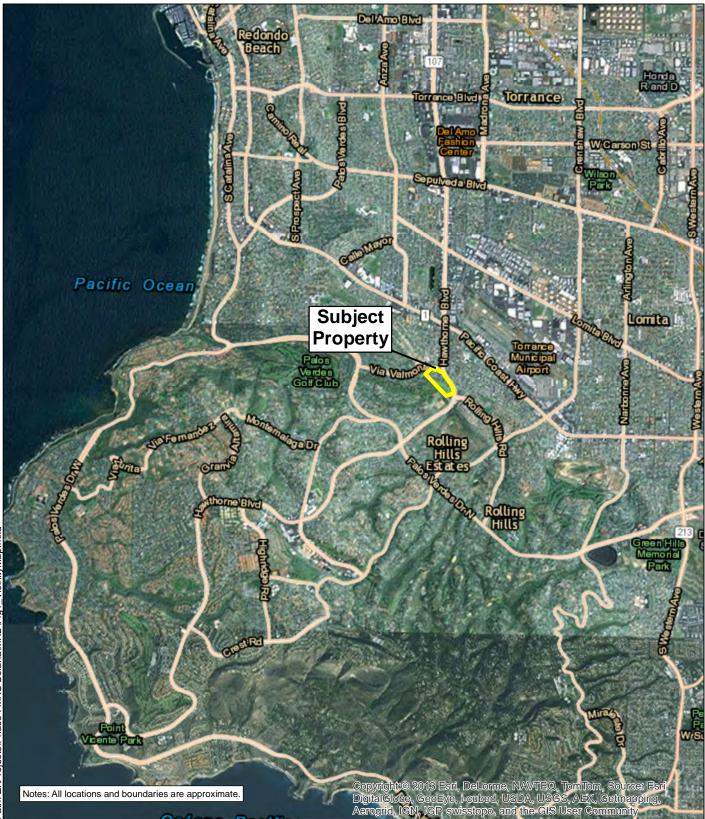
#### Date Lien Search was performed:

8 July 2015

#### Shelf Life:

The shelf life (continued viability) of the Phase I ESA report is pursuant to the time frames specified within 40 CFR §320 et al. and the ASTM E 1527-13. Kennedy Jenks understands those time frames to be one year and/or 180 days, respectively.

Figures



Kennedy/Jenks Consultants MKS Solana Torrance Phase I ESA Torrance, California

**Vicinity Map** 

K/J 1583018\*00 July 2015

Figure 1

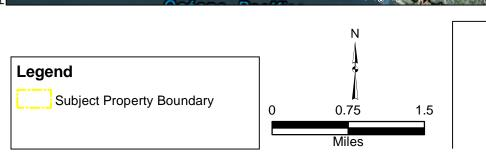




Figure 2



Figure 3

Tables

Table 1: E	Environmental Data Resources Databa	se Findings (Bold, red font indicates	properties within the Subject	ct Property)	
	Facility	Address	Approximate Distance and Direction from the Subject Property (miles)	Approximate Direction from the Subject Property	Comments
BEP				-	· · · · · · · · · · · · · · · · · · ·
F41	PALOS VERDES LANDFILL ("Cortese" Hazardous Waste & Substances Si	26301 CRENSHAW BOULEVARD	0.72	S	Agreement between responsible party and oversight agencies.
ORIESE	Contese Hazardous Waste & Substances Si	les List) . ASTM search fadius is 0.5 mi.			Refers to EnviroStor listing - Identification 19490181
35	PALOS VERDES LANDFILL	25706 HAWTHORNE BOULEVARD	0.37	SSW	Certified/Operation & Maintenance-Land Use Restrictions as of 1999.
DEED (Dee	d Restriction Listing): ASTM search radius is	0.5 mi.		•	
35	PALOS VERDES LANDFILL	25706 HAWTHORNE BOULEVARD	0.37	SSW	Refers to EnviroStor listing - Identification 19490181 Certified/Operation & Maintenance status as indicated on deed dated 1998.
RYCLEAN	IERS (Cleaner Facilities) : ASTM search radius	s is 0.25 mi.			
					Listed as an active "non-coin-operated drycleaning and laundry service" facility in 2004. No
D30	WALTERIA CLEANERS	24410 HAWTHORNE BLVD	0.21	N	further information available.
	CLEANERS	25550 HAWTHORNE BLVD	0.00	<u> </u>	Other National and InDistrict and Classical in 2005
14 C24		25550 HAWTHORNE BLVD 24454 HAWTHORNE BLVD	0.08	SE N	Site listed as "Rightway Carpet Cleaning" in 2005.
C24 C25		24454 HAWTHORNE BLVD 24433 HAWTHORNE BLVD	0.16	N	Site listed as "Essence Cleaners" from 2001-2003. Site listed as "Hillview Cleaners & Laundry" from 2011-2012.
26		3915 PASEO DE LAS TORTUGAS	0.16	NW	Site listed as "Hillview Cleaners & Laundry" from 2011-2012. Site listed as "Aquatech Carpet Cleaning" from 2001-2007.
26 D31		24410 HAWTHORNE BLVD	0.17	NW	Site listed as "Walteria Cleaners" from 2001-2007.
DR GAS S	STATIONS	24410 HAWTHORNE BEVD	0.21	N	Sile listed as Walteria Cleaners from 2001-2012.
DI GAS S					Site listed as "Paradise Mobil Service" from 1999-2002, and listed as "Hillside Mobil Auto
B7		24510 HAWTHORNE BLVD	0.06	Ν	Center" in 2003.
5,			0.00		Site listed as "Chevron" in 1999 and 2007, and listed as "Hillside Chevron" from 2001-2006
B11		24505 HAWTHORNE BLVD	0.06	Ν	and 2010-2012.
B16		3735 NEWTON ST	0.08	NNE	Site listed as "AI's Jaguar Service & Repair" from 2006-2012.
					Site listed as " Chois Union Service Station" in 1999; listed as "Hillside Automotive 76" from
					2006-2008; listed as "Dave Carneys Hillside Auto" in 2010; and listed as "Hillside Auto
C22		24467 HAWTHORNE BLVD	0.11	N	Repair" from 2011-2012.
35	PALOS VERDES LANDFILL	25706 HAWTHORNE BOULEVARD	0.37	SSW	EnviroStor Case Identification: 19490181 A former diatomite mine turmed into a former landfill for Class I hazardous waste accepted from 1964-1980. The former landfill included a main site and the adjacent South Coast Botanical Garden and Ernie Howlett Park. Waste disposal methods included injection wells, liquid disposal pits and drum burial. The case was opened for reported impacts to soll and groundwater. Two VOC/SVOC groundwater plumes migrating northwards have been reported, one along Crenshaw Boulevard and the other along Hawthome Blvd. Remediation efforts include a subsurface cement-bentonite groundwater barrier and extraction wells installed along Hawthorne Blvd. near the intersection of Hawthorne Blvd and Rolling Hills Rd. The most current data available for the Hawthorne Blvd, plume is from the Fourth Quarter 2014 and has been summzarized in this Phase I Report. According to the DTSC's review of the second Five-Year Review Report, <i>'the environmental control systems at the Palos</i> Verdes Landfill <i>are functioning properly and continue to be protective of human health and the environment." The Fourth Quarter 2014 Report further states that the nearby Palos Verdes Fault is a barrier to groundwater movement.</i>
35			0.57	350	No Further Action as of 1998.
36	ULTIMATE CLEANERS	3525 PACIFIC COAST HIGHWAY	0.40	NE	EnviroStor Case Identification: 19720017 Reported PCE impacts to soil and soil gas.
40	HAWTHORNE CANYON LANDFILL	MOCCASIN LANE	0.47	WSW	No Further Action as of 1997. EnviroStor Case Identification: 19490231 Closed former landfill that was part of the Palos Verdes Landfill. Reported PAH, VOC and metal impacts to soil and soil gas. DTSC states that " <i>no further action other than the</i> continued operation and maintenance of the installed gas collection system at this site".
43	HI SHEAR TECHNOLOGY CORP	24225 GARNIER ST	0.99	NE	Open - Site Assessment as of 2015. EnviroStor Case Identification: 19720017 GeoTracker Case Identification: SL204231523 Reported VOC impacts to soil, soil gas and groundwater. On-going remedial efforts include soil excavation, soil vapor extraction, and in-situ treatment. Current and historic hydraulic gradient is to the east.

					Active as of 2012.	
44	PETER WEBER EQUESTRIAN CENTER	25401 CRENSHAW BOULEVARD	0.99	ESE	Active as of 2012. EnviroStor Case Identification: 60001629	
44	PETER WEBER EQUESTRIAN CENTER	25401 CREINSHAW BOULEVARD	0.99	ESE	Part of the former Palos Verdes Landfill. Case open for structure refurbishment.	
FID				I	Part of the former Paros verdes Landhin. Case open for subclure refurbishment.	
B6	MOBIL SERVICE STATION 11-MRK	24510 S HAWTHORNE BLVD	0.06	N	At least one active UST. No further information is available.	
	CHEVRON STATION #90826	24505 S HAWTHORNE BLVD	0.06	N	At least one active UST. No further information is available.	
	UNION SERVICE STATION #6116/WALTERIA UNION	24467 S HAWTHORNE BLVD	0.00	N	At least one active UST. No further information is available.	
	SITES (Calsites Database) : ASTM search radius i		0.11	N	At least one active UST. No further information is available.	
HIST CAL-S	SITES (Caisiles Dalabase). AS IN Search Taulus i	S 1.0 IIII.				
	PALOS VERDES LANDFILL RECYCLING CENTER	26301 CRENSHAW BLVD	0.72	S	Refers to EnviroStor listing. Received NFA from DTSC in 1998 for reported impacts to soil and soil gas.	
	ESE (Hazardous Waste & Substance Site List) :					
	SHELL SERVICE STATION (FORMER)	25535 HAWTHORNE BLVD.	0.03	SSE	Refers to LUST listing.	
	HAWTHORNE CANYON LANDFILL	MOCCASIN LANE	0.47	WSW	Refers to LUST listing.	
HIST UST (I	Hazardous Substance Storage Container Databa	ase): ASTM search radius is 0.25 mi.				
B5	MOBIL 11-MRK	24510 HAWTHORNE BLVD	0.06	Ν	Site listed as a gas station with three gasoline USTs of 6,000, 8,000, and 10,000 gallon capacity, and one 280-gallon UST for waste oil. UST installation date is not reported.	
B10	90826	24505 HAWTHORNE BLVD	0.06	Ν	Site listed as a gas station with two 10,000-gallon product USTs, one 5,000-gallon product UST, and one 550-gallon waste UST. UST installation date is not reported.	
C18	UNION OIL SERVICE STATION 6116	24467 HAWTHORNE BLVD	0.11	Ν	Site listed as a gas station with one 607-gallon waste oil UST. UST installation date is not reported.	
C19	SERVICE STATION 6116	24467 HAWTHORNE BLVD	0.11	Ν	Site listed as a gas station with one 550-gallon waste oil UST, and two 9,940-gallon gaso USTs installed in 1969.	
C23	CHOI'S UNION SER.	24467 HAWTHORNE BLVD	0.11	Ν	Site listed as a gas station with one 10,000-gallon unleaded gasoline UST and one premium gasoline UST of unknown capacity.	
LF						
32	SOUTH TORRANCE DUMP	ROLLING HILLS ROAD AND WHIFFLETREE LAND	0.28	SE	Listed as a closed status landfill that began operation in 1940s. Operation end date is unavailable. The landfill accepted contaminated soils and organics. Maximum landfill depth reported as 200 feet. The site is now De Portola Park and currently used for recreation.	
34	DISPOSAL GARDENS AKA TORRANCE SAND&GVL	WHIFFLE TREE LN	0.37	ESE	Listed as a closed status former landfill that accepted solid waste. Types of wastes, and	
					operation commencement and termination dates are unavailable.	
35	PALOS VERDES LANDFILL	25706 HAWTHORNE BOULEVARD	0.37	SSW	Listed as a closed status former hazardous waste landfill that began operation in 1957 and ended operation in 1981. Maximum landfill depth reported as 220 feet. The site is now Ernie Howlett Park and South Coast Botanical Gardens.	
40	HAWTHORNE CANYON LANDFILL	MOCCASIN LANE	0.47	WSW	Listed as a solid waste disposal site. No further information available.	
UST (Geo	Tracker's Leaking Underground Fuel Tank Repo	rt): ASTM search radius is 0.5 mi.				
A1/A2	SHELL SERVICE STATION	25535 HAWTHORNE BLVD	0.03	SSE	Completed - Case Closed as of March 2010. GeoTracker Case Identification: T0603701316 and 902740025 Received a 'No Further Action' letter for petroleum releases from lead agency RWQCB. Former gas station with reported gasoline impacts to soil and groundwater. Three gasoline USTs and 1 waste oil UST were removed. Remedial activity includes soil excavation.	
			0.00		Completed - Case Closed as of October 2007. GeoTracker Case Identification: T0603782028. Reported gasoline impacts to soil. Remedial activity includes onsite soil vapor extraction. No	
B5	MOBIL 11-MRK	24510 HAWTHORNE BLVD	0.06	N	further information available.	
37	DIGAS	3635 PACIFIC COAST HWY	0.42	NNE	Completed - Case Closed as of 1994. GeoTracker Case Identification: T10000005400 No further information available.	
E38/E39	SHELL OIL (FORMER)	3744 PACIFIC COAST HWY	0.43	N	Completed - Case Closed as of 1996. GeoTracker Case Identification: T0603701515	

RCRA-NLF	2				
	• 				"Chevron Station" listed as a historical small quantity generator in 2002 for benzene and
B9	HILLSIDE AUTO REPAIR	24505 HAWTHORNE BLVD	0.06	Ν	ignitable wastes. No violations reported. Hillside Auto Repair listed as a non-generator in 2013.
RCRA-SQ	G (RCRA-Small Quantity Generators): ASTM sear	rch radius is 0.25 mi.			
A3	SOUTH BAY AUTO CARE	25535 HAWTHORNE BLVD	0.03	SSE	Small quantity generator of unspecified hazardous waste in 1986. No violations reported.
B15	ALS JAGUAR INC	3735 NEWTON	0.08	NNE	Small quantity generator of unspecified hazardous waste in 1987. No violations reported.
D30	WALTERIA CLEANERS	24410 HAWTHORNE BLVD	0.21	Ν	Small quantity generator of unspecified hazardous waste in 1993. No violations reported.
RESPONS	Ē				
35	PALOS VERDES LANDFILL	25706 HAWTHORNE BOULEVARD	0.37	SSW	Certified Operation & Maintenance with Land Use Restrictions as of April 1999. A former landfill accepting hazardous wastes such as halogenated and oxygenated solvents, sludge and drilling mud. The case was first opened for reported impacts to soil and groundwater. Remediation efforts include a subsurface groundwater barrier and groundwater extraction wells.
40	HAWTHORNE CANYON LANDFILL	MOCCASIN LANE	0.47	wsw	No Further Action as of 1997. EnviroStor Case Identification: 19490231 Closed former landfill that was part of the Palos Verdes Landfill. Reported PAH, VOC and metal impacts to soil and soil gas. DTSC states that " <i>no further action other than the</i> <i>continued operation and maintenance of the installed gas collection system at this site</i> ".
SWEEPS L	JST (Statewide Environmental Evaluation and Pla	anning System UST Listing): ASTM search radius	s is 0.25 mi.	-	
B6	MOBIL SERVICE STATION 11-MRK	24510 S HAWTHORNE BLVD	0.06	Ν	One 10,000-gallon and one 8,000-gallon gasoline USTs active in 1991.     One 8,000-gallon gasoline UST active in 1992.     One 550-gallon waste oil UST active in 1991.
B13	CHEVRON STATION #90826	24505 S HAWTHORNE BLVD	0.06	Ν	One 10,000-gallon unleaded gasoline UST with compartments active in 1992.         One 10,000-gallon unleaded UST active in 1992.         One 10,000-gallon leaded gasoline UST active in 1992.         One 1,000-gallon waste oil UST active in 1992.         Unreported Active Dates:         One 8,000-gallon unleaded gasoline UST active in 1992.         One 8,000-gallon leaded gasoline UST with compartments         One 8,000-gallon leaded gasoline UST with compartments         One 10,000-gallon and one 15,000-gallon unleaded gasoline USTs         One 10,000-gallon and one Sate oil UST
C20	UNION SERVICE STATION #6116/WALTERIA UNION	24467 S HAWTHORNE BLVD	0.11	N	<ul> <li>One 550-gallon waste oil UST with compartments active in 1990.</li> <li>Two 9,940-gallon unleaded gasoline USTs active in 1990.</li> </ul>
UST (Activ	e UST Facilities): ASTM search radius is 0.25 mi.				• 1 wo 9,940-gallon driedded gasoline OSTS active in 1990.
A4	SHELL SERVICE STATION	25535 HAWTHORNE BLVD	0.03	SSE	Inactive facility status.
B8	MOBIL SERVICE STATION 11-MRK	24510 HAWTHORNE BLVD	0.06	N	Inactive facility status. Latitude and longitude coordinates for facility available.
B12	CHEVRON STATION #90826	24505 HAWTHORNE BLVD	0.06	N	Active facility status.
B17	UNKNOWN	3733 NEWTON ST	0.08	NNE	Inactive facility status.
C21	UNION SERVICE STATION #6116	24467 HAWTHORNE BLVD	0.11	N	Inactive facility status.
D27	J. R. WARE PLUMBING CO.	24442 HAWTHORNE BLVD	0.18	N	Inactive facility status.
D28	J.R. WARE, PLUMBING CO.	24422 HAWTHORNE BLVD	0.20	Ν	Inactive facility status.
VCP					
36	ULTIMATE CLEANERS	3525 PACIFIC COAST HIGHWAY	0.40	NE	Refers to EnviroStor listing. Received NFA from DTSC in 1998 for reported impacts to soil and soil gas.
WMUDS/S			0.10		ana son gao.
					Indicates a solid waste assessment test program was present. No further information
	TORRANCE GRAVEL PIT	SE OF MADISON & NEWTON	0.20	NE	available.
29	TORRANCE GRAVEL FIT		0.20		available.

# Appendix A

EDR Environmental Lien Report

# Solana Torrance

Via Valmonte Torrance, CA 90505

Inquiry Number: 4340128.7 July 08, 2015

# **EDR Environmental Lien and AUL Search**



6 Armstrong Road Shelton, CT 06484 800.352.0050 www.edrnet.com

# **EDR Environmental Lien and AUL Search**

The EDR Environmental Lien and AUL Search Report provides results from a search of available current land title records for environmental cleanup liens and other activity and use limitations, such as engineering controls and institutional controls.

A network of professional, trained researchers, following established procedures, uses client supplied address information to:

- · search for parcel information and/or legal description;
- search for ownership information;
- research official land title documents recorded at jurisdictional agencies such as recorders' offices, registries of deeds, county clerks' offices, etc.;
- access a copy of the deed;
- search for environmental encumbering instrument(s) associated with the deed;
- provide a copy of any environmental encumbrance(s) based upon a review of key words in the instrument(s) (title, parties involved, and description); and
- · provide a copy of the deed or cite documents reviewed.

*Thank you for your business.* Please contact EDR at 1-800-352-0050 with any questions or comments.

#### **Disclaimer - Copyright and Trademark Notice**

This Report contains certain information obtained from a variety of public and other sources reasonably available to Environmental Data Resources, Inc. It cannot be concluded from this Report that coverage information for the target and surrounding properties does not exist from other sources. NO WARRANTY EXPRESSED OR IMPLIED, IS MADE WHATSOEVER IN CONNECTION WITH THIS REPORT. ENVIRONMENTAL DATA RESOURCES, INC. SPECIFICALLY DISCLAIMS THE MAKING OF ANY SUCH WARRANTIES, INCLUDING WITHOUT LIMITATION, MERCHANTABILITY OR FITNESS FOR A PARTICULAR USE OR PURPOSE. ALL RISK IS ASSUMED BY THE USER. IN NO EVENT SHALL ENVIRONMENTAL DATA RESOURCES, INC. BE LIABLE TO ANYONE, WHETHER ARISING OUT OF ERRORS OR OMISSIONS, NEGLIGENCE, ACCIDENT OR ANY OTHER CAUSE, FOR ANY LOSS OR DAMAGE, INCLUDING, WITHOUT LIMITATION, SPECIAL, INCIDENTAL, CONSEQUENTIAL, OR EXEMPLARY DAMAGES. ANY LIABILITY ON THE PART OF ENVIRONMENTAL DATA RESOURCES, INC. IS STRICTLY LIMITED TO A REFUND OF THE AMOUNT PAID FOR THIS REPORT. Purchaser accepts this Report "AS IS". Any analyses, estimates, ratings, environmental risk levels or risk codes provided in this Report are provided for illustrative purposes only, and are not intended to provide, nor should they be interpreted as providing any facts regarding, or prediction orforecast of, any environmental risk for any property. Only a Phase I Environmental Site Assessment performed by an environmental professional can provide information regarding the environmental risk for any property. Additionally, the information provided in this Report is not to be construed as legal advice.

Copyright 2015 by Environmental Data Resources, Inc. All rights reserved. Reproduction in any media or format, in whole or in part, of any report or map of Environmental Data Resources, Inc. or its affiliates is prohibited without prior written permission.

EDR and its logos (including Sanborn and Sanborn Map) are trademarks of Environmental Data Resources, Inc. or its affiliates. All other trademarks used herein are the property of their respective owners.

# **EDR Environmental Lien and AUL Search**

# TARGET PROPERTY INFORMATION

### ADDRESS

Via Valmonte Solana Torrance Torrance, CA 90505

### **RESEARCH SOURCE**

Source 1: LA Recorder

Los Angeles, CA

# **PROPERTY INFORMATION**

### Deed 1:

Type of Deed:	deed				
Title is vested in:	D & M Seven				
Title received from:	Thomas Fitzpatrick Trustee Sylvia F Fitzpatrick Tr				
Deed Dated	10/12/2006				
Deed Recorded:	2/15/2007				
Book:	NA				
Page:	na				
Volume:	na				
Instrument:	na				
Docket:	NA				
Land Record Comments:					
Miscellaneous Comments:					
Legal Description:	See Exhibit				
Legal Current Owner:	D & M Seven				
Parcel # / Property Identifier:	7547-002-005				
Comments:	See Exhibit				
ENVIRONMENTAL LIEN					
Environmental Lien:	Found Not Found 🕱				
OTHER ACTIVITY AND USE LIMITAT	<u>FIONS (AULs)</u>				
AULs:	Found 🔲 Not Found 🗵				

**Deed Exhibit 1** 



- ---

This page is part of your document - DO NOT DISCARD





# TITLE(S) : DEED





Assessor's Identification Number (AIN) To be completed by Examiner OR Title Company in black ink.

Number of AIN's Shown





# **RECORDING REQUESTED BY:** WHEN RECORDED MAIL TO:

Mr. Gary Butcher D & M Seven, a limited partnership 2371 Torrance Boulevard Torrance, California 90501

Mail Tax Statements To:

Mr. Gary Butcher D & M Seven, a limited partnership 2371 Torrance Boulevard Torrance, California 90501



# **QUITCLAIM DEED**

7547-002-005 A.P.N.

The undersigned grantors declare: Documentary transfer tax \$ \_0\_\_\_\_\_

R&T§.

This is a court ordered conveyance that is not pursuant to sale under Revenue and Taxation Code section 11911.

FOR VALUABLE CONSIDERATION, receipt of which is hereby acknowledged,

THOMAS K. FITZPATRICK, an Individual, THOMAS K. FITZPATRICK, Trustee of the Fitzpatrick Family Trust, SYLVIA F. FITZPATRICK, an Individual, and SYLVIA F. FITZPATRICK, Trusteee of the Fitzpatrick Family Trust

# HEREBY GRANT TO:

D & M SEVEN, a limited partnership

all their right, title, and interest in and to that certain real property commonly known as two strips of vacant land located in the City of Torrance and more fully described on **Exhibit** "A" which is attached hereto made a part hereof.

Dated: October 12, 2006

Thomas R. Fal

THOMAS K. FITZPATRICK, Individually and as Trustee of the Fitzpatrick Family Trust

Tanal

SYLVIA F. FITZPATRICK, Individually and as Trusteee of the Fitzpatrick Family Trust

State of	California	
County of	Los Angeles	

On <u>October 12, 2006</u> before mc, <u>Teri L. Koeneker, notary public</u>. (Insert Name of Notary Public and Title) personally appeared <u>Thomas K. Fitzpatrick</u>


} } }

personally known to me (or proved to me the basis of satisfactory evidence) to be the person(s) whose name(o) is/arc subscribed to the within instrument and acknowledged to me that he/shc/they executed the same in his/her/their authorized capacity(ies), and that by his/her/their signature(s) on the instrument the person(s), or the entity upon behalf of which the person(s) acted, executed the instrument.

WITNESS my hand and official seal.

Signature Jeu L. Koencher





State of _C	alifornia	
County of	Los Angeles	

· · · · ·

On October 12, 2006 before me, Teri L. Koeneker, notary public, (Insert Name of Notary Public and Title) personally appeared Sylvia F. Fitzpatrick

} } }

personally known to me (or proved to me the basis of satisfactory evidence) to be the person(\*) whose name(\*) is have subscribed to the within instrument and acknowledged to me that for she/they executed the same in his/her/their authorized capacity(ies), and that by his/her/their signature(\*) on the instrument the person(\*), or the entity upon behalf of which the person(\*) acted, executed the instrument.

WITNESS my hand and official seal.

kii L. Koeneker Signature d



0332756

# EXHIBIT "A"

LEGAL DESCRIPTION OF SUBJECT PROPERTY (conveyed by Thomas K. Fitzpatrick, an individual, Thomas K. Fitzpatrick, as a trustee of the Fitzpatrick Family Trust, Sylvia F. Fitzpatrick, an individual, and Sylvia F. Fitzpatrick, as a trustee of the Fitzpatrick Family Trust, in connection with settlement of the lawsuit entitled D & M Seven v. Fitzpatrick, Los Angeles Superior Court case number BC343527)

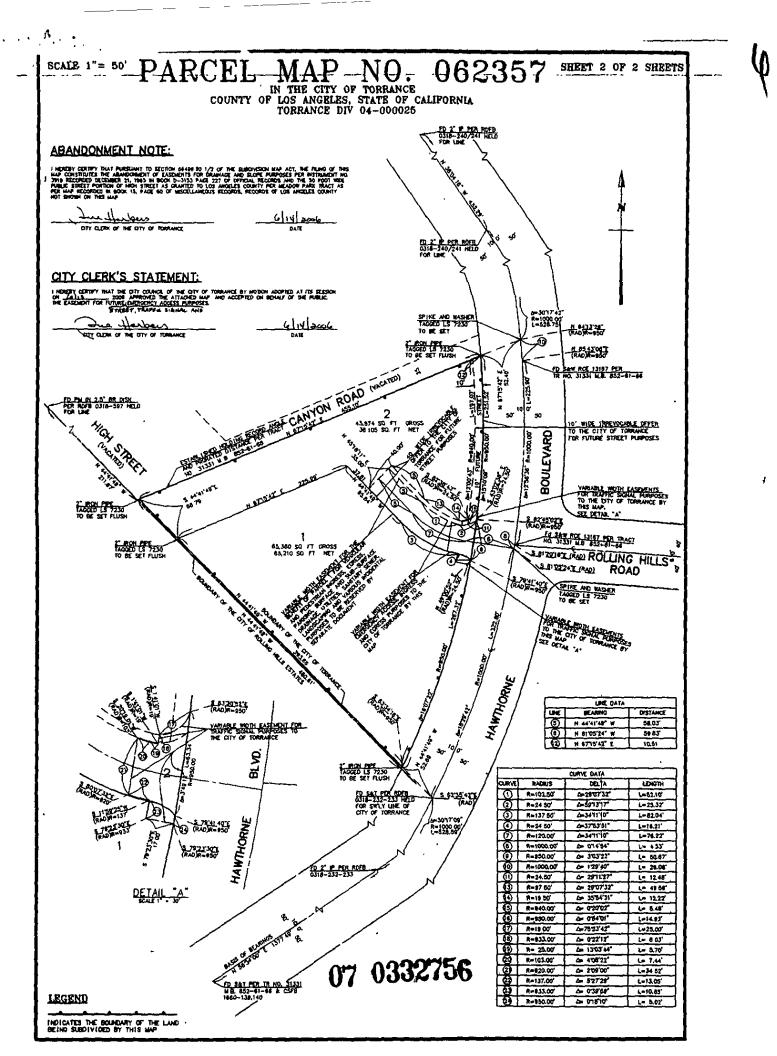
1. The strip of unimproved land in the City of Torrance, consisting of a portion of a vacated street, known as High Street of the Walteria Tract and of the Meadow Park Tract, located along the boundary between the City of Torrance and the City of Palos Verdes Estates, being an unsubdivided portion of Block 13 of Walteria, County of Los Angeles, State of California, as per map recorded in Book 17, Pages 55 and 56 of Miscellaneous Records of said County. Said strip of land was vacated and reverted to Block 13 pursuant to a resolution of January 23, 1911 of the Board of Supervisors of the County of Los Angeles.

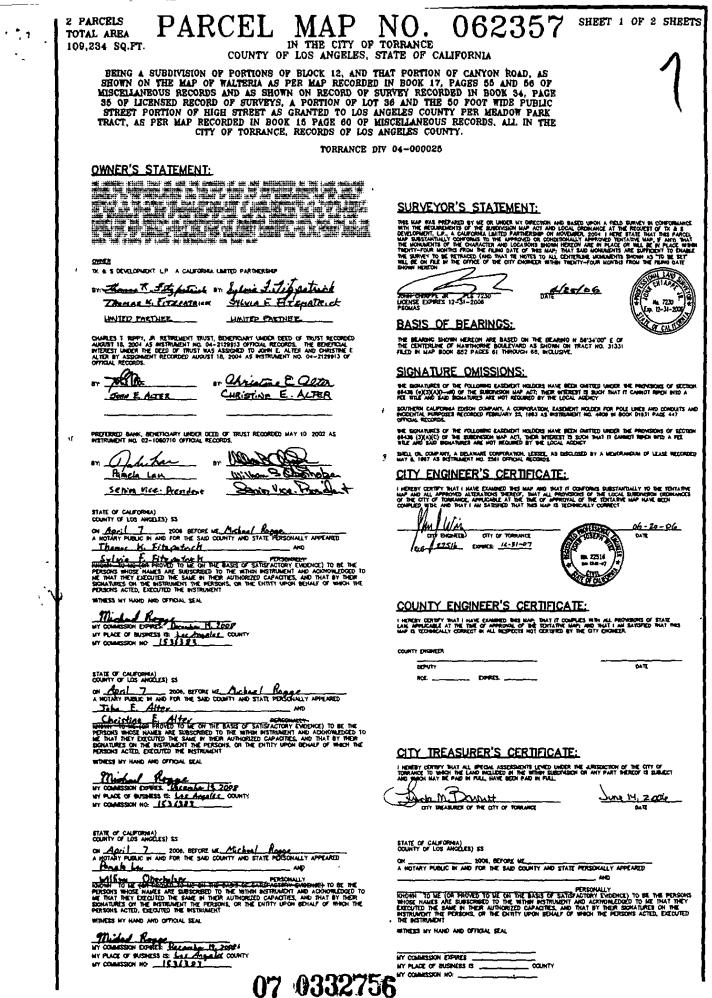
- and -

2. The strip of unimproved land in the City of Torrance, consisting of the Northwestern half of Canyon Road, of the Walteria Tract and of the Meadow Park Tract, located in Block 13, being an unsubdivided portion of Block 13 of Walteria, County of Los Angeles, State of California, as per map recorded in Book 17, Pages 55 and 56, of Miscellaneous Records of said County. Said strip of land was vacated and reverted to Block 13 pursuant to a resolution of January 23, 1911 of the Board of Supervisors of the County of Los Angeles.

Parcel Map No. 062357 is attached hereto as Exhibit 1.

07 0332756





# Appendix B

Ticor Title Preliminary Reports



600 N. Brand Blvd., Suite #610 Glendale, CA 91203 Phone: (818) 549-7720 Fax: (818) 252-4577

Issuing Policies of Chicago Title Insurance Company

ORDER NO.: 00240678-996-RV

Optima Escrow 3858 Carson #303 Torrance, CA 90503 ATTN: Brian Folks Email: bfolks@optimaescrow.com Reference No.: 17447-BF Reference No.: 17447-BF Escrow/Customer Phone: (310) 316-0900

Title Officer: **Randy Viall** Title Officer Phone: **(818) 549-7732** Title Officer Fax: **(818) 252-4577** Title Officer Email: **lateam1@ticortitle.com** 

PROPERTY: Vacant Land, Torrance, CA

# PRELIMINARY REPORT

In response to the application for a policy of title insurance referenced herein, **Ticor Title Company of California** hereby reports that it is prepared to issue, or cause to be issued, as of the date hereof, a policy or policies of title insurance describing the land and the estate or interest therein hereinafter set forth, insuring against loss which may be sustained by reason of any defect, lien or encumbrance not shown or referred to as an exception herein or not excluded from coverage pursuant to the printed Schedules, Conditions and Stipulations or Conditions of said policy forms.

The printed Exceptions and Exclusions from the coverage and Limitations on Covered Risks of said policy or policies are set forth in Attachment One. The policy to be issued may contain an arbitration clause. When the Amount of Insurance is less than that set forth in the arbitration clause, all arbitrable matters shall be arbitrated at the option of either the Company or the Insured as the exclusive remedy of the parties. Limitations on Covered Risks applicable to the CLTA and ALTA Homeowner's Policies of Title Insurance which establish a Deductible Amount and a Maximum Dollar Limit of Liability for certain coverages are also set forth in Attachment One. Copies of the policy forms should be read. They are available from the office which issued this report.

This report (and any supplements or amendments hereto) is issued solely for the purpose of facilitating the issuance of a policy of title insurance and no liability is assumed hereby. If it is desired that liability be assumed prior to the issuance of a policy of title insurance, a Binder or Commitment should be requested.

The policy(s) of title insurance to be issued hereunder will be policy(s) of Chicago Title Insurance Company, a Nebraska Corporation.

Please read the exceptions shown or referred to herein and the exceptions and exclusions set forth in Attachment One of this report carefully. The exceptions and exclusions are meant to provide you with notice of matters which are not covered under the terms of the title insurance policy and should be carefully considered.

It is important to note that this preliminary report is not a written representation as to the condition of title and may not list all liens, defects and encumbrances affecting title to the land.

Ticor Title Company of California

Authorized Signature



(8mil Mildue 1



600 N. Brand Blvd., Suite #610 Glendale, CA 91203 Phone: (818) 549-7720 Fax: (818) 252-4577

# PRELIMINARY REPORT

EFFECTIVE DATE: March 20, 2015 at 7:30 a.m.

The form of policy or policies of title insurance contemplated by this report is:

## CLTA Standard Coverage Policy - 1990 CLTA Standard Coverage Policy - 1990

1. THE ESTATE OR INTEREST IN THE LAND HEREINAFTER DESCRIBED OR REFERRED TO COVERED BY THIS REPORT IS:

## Fee Estate

2. TITLE TO SAID ESTATE OR INTEREST AT THE DATE HEREOF IS VESTED IN:

## The D & M Seven Limited Partnership

3. THE LAND REFERRED TO IN THIS REPORT IS DESCRIBED AS FOLLOWS:

See Exhibit A attached hereto and made a part hereof.

# EXHIBIT "A"

# LEGAL DESCRIPTION

THE LAND REFERRED TO HEREIN BELOW IS SITUATED IN THE COUNTY OF LOS ANGELES, STATE OF CALIFORNIA, AND IS DESCRIBED AS FOLLOWS:

PARCEL A:

LOTS 1 TO 9 IN BLOCK 13 AND ALL OF THE UNSUBDIVIDED PORTION OF SAID BLOCK 13 OF WALTERIA, IN THE CITY OF TORRANCE, COUNTY OF LOS ANGELES, STATE OF CALIFORNIA, AS PER MAP RECORDED IN BOOK 17 PAGES 55 AND 56 OF MISCELLANEOUS RECORDS, IN THE OFFICE OF THE COUNTY RECORDER OF SAID COUNTY.

ALSO THAT PORTION OF THE SOUTHWESTERLY HALF OF CALIFORNIA AVENUE FORMERLY NEWTON STREET, VACATED, ADJOINING SAID LOTS 1 TO 9 INCLUSIVE, THE SOUTHEASTERLY HALF OF CLIFF ROAD, VACATED, ADJOINING SAID UNSUBDIVIDED PORTION OF BLOCK 13 ON THE NORTHWEST, THE NORTHEASTERLY HALF OF HIGH STREET VACATED, ADJOINING SAID BLOCK 13 ON THE SOUTHWEST AND THE NORTHWEST HALF OF CANYON ROAD, VACATED, ADJOINING SAID BLOCK 13 ON THE SOUTHEAST, AS SAID STREETS ARE SHOWN ON THE MAP OF WALTERIA AND THAT WOULD PASS BY A CONVEYANCE OF SAID LOTS AND UNSUBDIVIDED PORTION OF BLOCK 13.

EXCEPT THEREFROM THOSE PORTIONS THEREOF LYING EASTERLY OF THE WESTERLY LINE OF HAWTHORNE BOULEVARD, 100 FEET WIDE, DESCRIBED AS PARCEL 5-25 IN THE FINAL ORDER OF CONDEMNATION HAD IN LOS ANGELES SUPERIOR COURT CASE NO 849, 519, A CERTIFIED COPY OF WHICH WAS RECORDED NOVEMBER 27, 1970 AS INSTRUMENT NO; 1919.

ALSO EXCEPT THEREFROM ALL INTEREST IN AND TO ALL OIL, GAS, PETROLEUM AND OTHER MINERAL OR HYDROCARBON SUBSTANCES IN AND UNDER SAID LAND, TOGETHER WIT H THE RIGHT TO USE THAT PORTION ONLY OF SAID LAND WHICH UNDERLIES A PLANE PARALLEL TO AND FIVE HUNDRED (500) FEET BELOW THE PRESENT SURFACE OF SAID LAND, FOR THE PURPOSE OF PROSPECTING FOR, DEVELOPING AND/OR EXTRACTING SAID OIL, GAS, PETROLEUM AND OTHER MINERAL AND HYDROCARBON SUBSTANCES FROM SAID LAND BY MEANS OF WELLS DRILLED INTO SAID SUBSURFACE OF SAID LAND FROM DRILL SITES LOCATED ON OTHER LAND, IN AND UNDER SAID LAND, AS RESERVED BY DAN E BUTCHER, A MARRIED MAN, IN DEED RECORDED MARCH 19, 1984 AS INSTRUMENT NO; 84-332767.

# PARCEL B:

LOTS 1, 2 AND 3 IN BLOCK 14 OF WALTERIA, IN THE CITY OF TORRANCE, COUNTY OF LOS ANGELES, STATE OF CALIFORNIA, AS PER MAP RECORDED RECORDED IN BOOK 17 PAGES 55 AND 56 OF MISCELLANEOUS RECORDS, IN THE OFFICE OF THE COUNTY RECORDER OF SAID COUNTY.

TOGETHER WITH THAT PORTION OF THE SOUTHWESTERLY HALF OF MESA STREET, VACATED, ADJOINING SAID LAND ON THE NORTHEAST, THE NORTHWESTERLY HALF OF CLIFF ROAD, VACATED, ADJOINING SAID LOT 1 ON THE SOUTHEAST, THE NORTHEASTERLY HALF OF THAT PORTION OF HIGH STREET, VACATED, AS SAID STREETS ARE SHOWN ON THE MAP OF WALTERIA AND WHICH PORTIONS WOULD PASS BY A CONVEYANCE OF SAID LOTS.

EXCEPT THEREFROM, ALL OIL, GAS, PETROLEUM AND OTHER MINERAL OR HYDROCARBON, SUBSTANCES IN AND UNDER SAID LAND TOGETHER WITH THE RIGHT TO USE THAT PORTION ONLY OF SAID LAND WHICH UNDERLIES A PLANE PARALLEL TO AND FIVE HUNDRED (500) FEET BELOW THE PRESENT SURFACE OF SAID LAND, FOR THE PURPOSE OF PROSPECTING FOR, DEVELOPING AND/OR EXTRACTING SAID OIL, GAS, PETROLEUM AND OTHER MINERAL AND HYDROCARBON SUBSTANCES FROM SAID LAND BY MEANS OF WELLS DRILLED INTO SAID SUBSURFACE OF SAID LAND FROM DRILL

# EXHIBIT A (Continued)

SITES LOCATED ON OTHER LAND, IN AND UNDER SAID LAND AS RESERVED BY DAN E BUTCHER, A MARRIED MAN, IN DEED RECORDED MARCH 19, 1984 AS INSTRUMENT NO. 84-332767.

PARCEL C:

LOTS 1, 2 AND 3 IN BLOCK 16 OF WALTERIA, IN THE CITY OF TORRANCE, COUNTY OF LOS ANGELES, STATE OF CALIFORNIA, AS PER MAP RECORDED RECODED IN BOOK 17 PAGES 55 AND 56 OF MISCELLANEOUS RECORDS, IN THE OFFICE OF THE COUNTY RECORDER OF SAID COUNTY; ALSO THE SOUTHWESTERLY HALF OF CALIFORNIA AVENUE, FORMERLY NEWTON STREET, VACATED, THE NORTHWESTERLY HALF OF CLIFF ROAD, VACATED, THE NORTHEASTERLY HALF OF BLUFF STREET, VACATED, ADJOINING SAID LOTS 1, 2 AND 3, THAT WOULD PASS BY A CONVEYANCE OF SAID LOTS.

EXCEPT THEREFROM THOSE PORTIONS THEREOF LYING NORTHEASTERLY OF THE SOUTHWESTERLY LINE OF VIA MIRLO STREET, 60 FEET WIDE, DESCRIBED AS PARCEL 1 24 IN THE FINAL ORDER OF CONDEMNATION HAD IN LOS ANGELES SUPERIOR COURT CASE ND 849,519, A CERTIFIED COPY OF WHICH WAS RECORDED NOVEMBER 27, 1970 AS INSTRUMENT ND. 1919.

ALSO EXCEPT THEREFROM ALL INTEREST IN AND TO ALL OIL, GAS, PETROLEUM AND OTHER MINERAL OR HYDROCARBON SUBSTANCES IN AND UNDER SAID LAND, TOGETHER WITH THE RIGHT TO USE THAT PORTION ONLY OF SAID LAND WHICH UNDERLIES A PLANE PARALLEL TO AND FIVE HUNDRED (500) FEET BELOW THE PRESENT SURFACE OF SAID LAND, FOR THE PURPOSE OF PROSPECTING FOR, DEVELOPING AND/OR EXTRACTING SAID OIL, GAS PETROLEUM AND OTHER MINERAL AND HYDROCARBON SUBSTANCES FROM SAID LAND BY MEANS OF WELLS DRILLED INTO SAID SUBSURFACE OF SAID LAND FROM DRILL SITES LOCATED UN OTHER LAND, TN AND UNDER SAID LAND, AS RESERVED BY DAN E BUTCHER, A MARRIED MAN, IN DEED RECORDED MARCH 19, 1984 AS INSTRUMENT NO 84-332767.

Assessor's Parcel Number(s): 7547-001-007 Assessor's Parcel Number(s): 7547-001-008 Assessor's Parcel Number(s): 7547-001-009 Assessor's Parcel Number(s): 7547-001-024 Assessor's Parcel Number(s): 7547-001-025 Assessor's Parcel Number(s): 7547-001-026 Assessor's Parcel Number(s): 7547-002-005 Assessor's Parcel Number(s): 7547-002-006 Assessor's Parcel Number(s): 7547-002-007 Assessor's Parcel Number(s): 7547-002-008 Assessor's Parcel Number(s): 7547-002-008 Assessor's Parcel Number(s): 7547-002-009 Assessor's Parcel Number(s): 7547-002-009

APN: 7547-001-007, 7547-001-008, 7547-001-009, 7547-001-024, 7547-001-025, 7547-001-026, 7547-002-005, 7547-002-006

3.

4.

5.

# AT THE DATE HEREOF, ITEMS TO BE CONSIDERED AND EXCEPTIONS TO COVERAGE IN ADDITION TO THE PRINTED EXCEPTIONS AND EXCLUSIONS IN SAID POLICY FORM WOULD BE AS FOLLOWS:

- 1. Property taxes, which are a lien not yet due and payable, including any assessments collected with taxes to be levied for the fiscal year 2014-2015.
- 2. Property taxes for the fiscal year 2014-2015:

Tax Identification No.:	7547-001-007				
Installments					
Installment Amount 1st 139.54 2nd 139.54	Penalty Due Date 13.9512/10/2014 23.954/10/2015	PAID UNPAID	Status	Payment Date Total Balance:	Balance 139.54 139.54 279.08
Affects:	Parcel B				
Property taxes for the fis	scal year 2014-2015:				
Tax Identification No.: Installments	7547-001-008				
Installment Amount 1st 101.82 2nd 101.82	Penalty Due Date 10.1812/10/2014 20.184/10/2015	PAID UNPAID	Status	Payment Date Total Balance:	Balance 101.82 101.82 203.64
Affects:	Parcel B				
Property taxes for the fis	scal year 2014-2015:				
Tax Identification No.:	7547-001-009				
Installments Installment Amount 1st 101.92 2nd 101.91	Penalty Due Date 10.1912/10/2014 20.194/10/2015	PAID UNPAID	Status	Payment Date Total Balance:	Balance 101.92 101.91 203.83
Affects:	Parcel B				
Property taxes for the fis	scal year 2014-2015:				
Tax Identification No.: Installments	7547-001-024				
Installment Amount 1st 63.75 2nd 63.74	Penalty Due Date 6.3712/10/2014 16.374/10/2015	PAID UNPAID	Status	Payment Date Total Balance:	Balance 63.75 63.74 127.49
Affects:	Parcel C				

# EXCEPTIONS (Continued)

6.	Property taxe	es for the fis	cal year 2014-2015	5:				
	Tax Identific Installments	cation No.:	7547-001-025					
	Installment 1st 2nd	Amount 49.63 49.61	Penalty Due 4.9612/10/20 14.964/10/201		PAID UNPAID	Status	Payment Date Total Balance:	Balance 49.63 49.61 99.24
	Affects:		Parcel C					
7.	Property taxe	es for the fis	cal year 2014-2015	5:				
	Tax Identific Installments	cation No.:	7547-001-026					
	Installment 1st 2nd	Amount 46.09 46.08	Penalty Due 4.6012/10/20 14.604/10/20		PAID UNPAID	Status	Payment Date Total Balance:	Balance 46.09 46.08 92.17
	Affects:		Parcel C					
8.	Property taxe	es for the fis	cal year 2014-2015	5:				
	Tax Identific Installments	cation No.:	7547-002-005					
	Installment 1st 2nd	Amount 1,508.83 1,508.82	Penalty Due 150.8812/10/20 160.884/10/20		PAID UNPAID	Status	Payment Date Total Balance:	Balance 1,508.83 1,508.82 3,017.65
	Affects:		Parcel A					
9.	Property taxe	es for the fis	cal year 2014-2015	5:				
	Tax Identific Installments	cation No.:	7547-002-006					
	Installment 1st 2nd	Amount 16.32 16.30	Penalty Due 1.6312/10/20 11.634/10/20		PAID UNPAID	Status	Payment Date	Balance 16.32 16.30
	Affects:		Parcel A				Total Balance:	32.62

# EXCEPTIONS (Continued)

10.	Property taxes for the fiscal year 2014-2015:							
	Tax Identification No.:	7547-002-007						
	Installments							
	Installment Amount 1st 16.70 2nd 16.69		PAID UNPAID	Status	Payment Date	Balance 16.70 16.69		
					Total Balance:	33.39		
	Affects:	Parcel A						
11.	Property taxes for the fi	scal year 2014-2015:						
	Tax Identification No.:	7547-002-008						
	Installments							
	Installment Amount 1st 19.29 2nd 19.28		PAID UNPAID	Status	Payment Date	Balance 19.29 19.28		
	2110 19.20	11.924/10/2013	UNIAID		Total Balance:	38.57		
	Affects:	Parcel A						
12.	Property taxes for the fi	scal year 2014-2015:						
	Tax Identification No.:	7547-002-009						
	Installments							
	Installment Amount 1st 20.60 2nd 20.60		PAID UNPAID	Status	Payment Date	Balance 20.60 20.60		
	20.00	12.007/10/2015	OWAD		Total Balance:	41.20		
	Affects:	Parcel A						
13.	Property taxes for the fi	scal year 2014-2015:						
	Tax Identification No.:	7547-002-010						
	Installments							
	Installment Amount 1st 23.01 2nd 23.00		PAID UNPAID	Status	Payment Date	Balance 23.01 23.00		
					Total Balance:	46.01		
	Affects:	Parcel A						

14. The lien of supplemental or escaped assessments of property taxes, if any, made pursuant to the provisions of Chapter 3.5 or Part 2, Chapter 3, Articles 3 and 4 respectively (commencing with Section 75) of the Revenue and Taxation Code of the State of California as a result of the transfer of title to the vestee named in Schedule A; or as a result of changes in ownership or new construction occurring prior to date of policy.

# EXCEPTIONS (Continued)

- 15. Water rights, claims or title to water, whether or not disclosed by the public records.
- 16. Any rights of the parties in possession of a portion of, or all of, said Land, which rights are not disclosed by the public records.

The Company will require, for review, a full and complete copy of any unrecorded agreement, contract, license and/or lease, together with all supplements, assignments and amendments thereto, before issuing any policy of title insurance without excepting this item from coverage.

The Company reserves the right to except additional items and/or make additional requirements after reviewing said documents.

17. Easement(s) for the purpose(s) shown below and rights incidental thereto, as granted in a document:

Granted to:	County of Los Angeles
Purpose:	Public road & Highway
Recording Date:	in Book 3447 Page 77, in Book 3497 Page 6 and in Book 4855 Page 167, in Book 6784
	Page 314, all of Official Records
Affects:	Portions of said land and other property as set forth therein

18. Easement(s) for the purpose(s) shown below and rights incidental thereto as condemned by an instrument,

Final Decree of Condemnation
Los Angeles County Superior Court
The City of Torrance
Slope
November 27, 1970
1919, of Official Records
Easterly portion of said land

- 19. Any easements not disclosed by the public records as to matters affecting title to real property, whether or not said easements are visible and apparent.
- 20. Discrepancies, conflicts in boundary lines, shortage in area, encroachments, or any other matters which a correct survey would disclose and which are not shown by the public records.
- 21. Please be advised that our search did not disclose any open Deeds of Trust of record. If you should have knowledge of any outstanding obligation, please contact the Title Department immediately for further review prior to closing.

# END OF ITEMS

# **REQUIREMENTS SECTION**

1. Before issuing its policy of title insurance, the Company will require the following for the below-named limited partnership:

Name: The D & M Seven Limited Partnership

Certificate of Limited Partnership filed with the Secretary of State, in compliance with the provisions of the California Revised Limited Partnership Act, Section 15611 et. seq., Corporations Code. Certified Copy of the Certificate of Limited Partnership certified by the Secretary of State filed with the County Recorder.

The Company reserves the right to add additional items or make further requirements after review of the requested documentation

2. In order to complete this report, the Company requires a Statement of Information to be completed by the following party(s),

Party(s): All Parties

The Company reserves the right to add additional items or make further requirements after review of the requested Statement of Information.

NOTE: The Statement of Information is necessary to complete the search and examination of title under this order. Any title search includes matters that are indexed by name only, and having a completed Statement of Information assists the Company in the elimination of certain matters which appear to involve the parties but in fact affect another party with the same or similar name. Be assured that the Statement of Information is essential and will be kept strictly confidential to this file.

# END OF REQUIREMENTS

# **INFORMATIONAL NOTES SECTION**

- 1. Note: The current owner does NOT qualify for the \$20.00 discount pursuant to the coordinated stipulated judgments entered in actions filed by both the Attorney General and private class action plaintiffs, for the herein described Land.
- 2. Note: There are NO conveyances affecting said Land recorded within 24 months of the date of this report.
- 3. Note: None of the items shown in this report will cause the Company to decline to attach CLTA Endorsement Form 100 to an Extended Coverage Loan Policy, when issued.
- 4. Note: In compliance with the new RESPA regulations, Ticor Title Company of California will be averaging recording fees for Vacant Land. Please contact your Title Officer to obtain the current recording fees. In addition, Ticor Title Company of California will pay our underwriter 12% of the title premium, as disclosed on lines 1107 and 1108 of the HUD-1.
- 5. Note: The policy of title insurance will include an arbitration provision. The Company or the insured may demand arbitration. Arbitrable matters may include, but are not limited to, any controversy or claim between the Company and the insured arising out of or relating to this policy, any service of the Company in connection with its issuance or the breach of a policy provision or other obligation. Please ask your escrow or title officer for a sample copy of the policy to be issued if you wish to review the arbitration provisions and any other provisions pertaining to your Title Insurance coverage.
- 6. Note: If a county recorder, title insurance company, escrow company, real estate broker, real estate agent or association provides a copy of a declaration, governing document or deed to any person, California law requires that the document provided shall include a statement regarding any unlawful restrictions. Said statement is to be in at least 14-point bold face type and may be stamped on the first page of any document provided or included as a cover page attached to the requested document. Should a party to this transaction request a copy of any document reported herein that fits this category, the statement is to be included in the manner described.

# END OF INFORMATIONAL NOTES

Randy Viall/kg1

#### FIDELITY NATIONAL FINANCIAL PRIVACY NOTICE

Fidelity National Financial, Inc. and its majority-owned subsidiary companies providing real estate- and loan-related services (collectively, "FNF", "our" or "we") respect and are committed to protecting your privacy. This Privacy Notice lets you know how and for what purposes your Personal Information (as defined herein) is being collected, processed and used by FNF. We pledge that we will take reasonable steps to ensure that your Personal Information will only be used in ways that are in compliance with this Privacy Notice.

This Privacy Notice is only in effect for any generic information and Personal Information collected and/or owned by FNF, including collection through any FNF website and any online features, services and/or programs offered by FNF (collectively, the "Website"). This Privacy Notice is not applicable to any other web pages, mobile applications, social media sites, email lists, generic information or Personal Information collected and/or owned by any entity other than FNF.

#### **Collection and Use of Information**

The types of personal information FNF collects may include, among other things (collectively, "Personal Information"): (1) contact information (*e.g.*, name, address, phone number, email address); (2) demographic information (*e.g.*, date of birth, gender marital status); (3) Internet protocol (or IP) address or device ID/UDID; (4) social security number (SSN), student ID (SIN), driver's license, passport, and other government ID numbers; (5) financial account information; and (6) information related to offenses or criminal convictions.

In the course of our business, we may collect Personal Information about you from the following sources:

- Applications or other forms we receive from you or your authorized representative;
- Information we receive from you through the Website;
- Information about your transactions with or services performed by us, our affiliates, or others; and
- From consumer or other reporting agencies and public records maintained by governmental entities that we either obtain directly from those entities, or from our affiliates or others.

Information collected by FNF is used for three main purposes:

- To provide products and services to you or one or more third party service providers (collectively, "Third Parties") who are obtaining services on your behalf or in connection with a transaction involving you.
- To improve our products and services that we perform for you or for Third Parties.
- To communicate with you and to inform you about FNF's, FNF's affiliates and third parties' products and services.

#### Additional Ways Information is Collected Through the Website

**Browser Log Files**. Our servers automatically log each visitor to the Website and collect and record certain information about each visitor. This information may include IP address, browser language, browser type, operating system, domain names, browsing history (including time spent at a domain, time and date of your visit), referring/exit web pages and URLs, and number of clicks. The domain name and IP address reveal nothing personal about the user other than the IP address from which the user has accessed the Website.

**Cookies.** From time to time, FNF or other third parties may send a "cookie" to your computer. A cookie is a small piece of data that is sent to your Internet browser from a web server and stored on your computer's hard drive and that can be re-sent to the serving website on subsequent visits. A cookie, by itself, cannot read other data from your hard disk or read other cookie files already on your computer. A cookie, by itself, does not damage your system. We, our advertisers and other

third parties may use cookies to identify and keep track of, among other things, those areas of the Website and third party websites that you have visited in the past in order to enhance your next visit to the Website. You can choose whether or not to accept cookies by changing the settings of your Internet browser, but some functionality of the Website may be impaired or not function as intended. See the <u>Third Party Opt</u> <u>Out</u> section below.

Web Beacons. Some of our web pages and electronic communications may contain images, which may or may not be visible to you, known as Web Beacons (sometimes referred to as "clear gifs"). Web Beacons collect only limited information that includes a cookie number; time and date of a page view; and a description of the page on which the Web Beacon resides. We may also carry Web Beacons placed by third party advertisers. These Web Beacons do not carry any Personal Information and are only used to track usage of the Website and activities associated with the Website. See the <u>Third Party Opt Out</u> section below.

**Unique Identifier**. We may assign you a unique internal identifier to help keep track of your future visits. We may use this information to gather aggregate demographic information about our visitors, and we may use it to personalize the information you see on the Website and some of the electronic communications you receive from us. We keep this information for our internal use, and this information is not shared with others.

Third Party Opt Out. Although we do not presently, in the future we may allow third-party companies to serve advertisements and/or collect certain anonymous information when you visit the Website. These companies may use non-personally identifiable information (*e.g.*, click stream information, browser type, time and date, subject of advertisements clicked or scrolled over) during your visits to the Website in order to provide advertisements about products and services likely to be of greater interest to you. These companies typically use a cookie or third party Web Beacon to collect this information, as further described above. Through these technologies, the third party may have access to and use non-personalized information about your online usage activity.

You can opt-out of online behavioral services through any one of the ways described below. After you opt-out, you may continue to receive advertisements, but those advertisements will no longer be as relevant to you.

- You can opt-out via the Network Advertising Initiative industry opt-out at <u>http://www.networkadvertising.org/</u>.
- You can opt-out via the Consumer Choice Page at <u>www.aboutads.info</u>.
- For those in the U.K., you can opt-out via the IAB UK's industry opt-out at www.youronlinechoices.com.
- You can configure your web browser (Chrome, Firefox, Internet Explorer, Safari, etc.) to delete and/or control the use of cookies.

More information can be found in the Help system of your browser. Note: If you opt-out as described above, you should not delete your cookies. If you delete your cookies, you will need to opt-out again.

#### When Information Is Disclosed By FNF

We may provide your Personal Information (excluding information we receive from consumer or other credit reporting agencies) to various individuals and companies, as permitted by law, without obtaining your prior authorization. Such laws do not allow consumers to restrict these disclosures. Disclosures may include, without limitation, the following:

 To agents, brokers, representatives, or others to provide you with services you have requested, and to enable us to detect or prevent criminal activity, fraud, material misrepresentation, or nondisclosure in connection with an insurance transaction;

- To third-party contractors or service providers who provide services or perform marketing services or other functions on our behalf;
- To law enforcement or other governmental authority in connection with an investigation, or civil or criminal subpoenas or court orders; and/or
- To lenders, lien holders, judgment creditors, or other parties claiming an encumbrance or an interest in title whose claim or interest must be determined, settled, paid or released prior to a title or escrow closing.

In addition to the other times when we might disclose information about you, we might also disclose information when required by law or in the good-faith belief that such disclosure is necessary to: (1) comply with a legal process or applicable laws; (2) enforce this Privacy Notice; (3) respond to claims that any materials, documents, images, graphics, logos, designs, audio, video and any other information provided by you violates the rights of third parties; or (4) protect the rights, property or personal safety of FNF, its users or the public.

We maintain reasonable safeguards to keep the Personal Information that is disclosed to us secure. We provide Personal Information and non-Personal Information to our subsidiaries, affiliated companies, and other businesses or persons for the purposes of processing such information on our behalf and promoting the services of our trusted business partners, some or all of which may store your information on servers outside of the United States. We require that these parties agree to process such information in compliance with our Privacy Notice or in a similar, industry-standard manner, and we use reasonable efforts to limit their use of such information and to use other appropriate confidentiality and security measures. The use of your information by one of our trusted business partners may be subject to that party's own Privacy Notice. We do not, however, disclose information we collect from consumer or credit reporting agencies with our affiliates or others without your consent, in conformity with applicable law, unless such disclosure is otherwise permitted by law.

We also reserve the right to disclose Personal Information and/or non-Personal Information to take precautions against liability, investigate and defend against any third-party claims or allegations, assist government enforcement agencies, protect the security or integrity of the Website, and protect the rights, property, or personal safety of FNF, our users or others.

We reserve the right to transfer your Personal Information, as well as any other information, in connection with the sale or other disposition of all or part of the FNF business and/or assets. We also cannot make any representations regarding the use or transfer of your Personal Information or other information that we may have in the event of our bankruptcy, reorganization, insolvency, receivership or an assignment for the benefit of creditors, and you expressly agree and consent to the use and/or transfer of your Personal Information or other information in connection with a sale or transfer of some or all of our assets in any of the above described proceedings. Furthermore, we cannot and will not be responsible for any breach of security by any third parties or for any actions of any third parties that receive any of the information that is disclosed to us.

## **Information from Children**

We do <u>not</u> collect Personal Information from any person that we know to be under the age of thirteen (13). Specifically, the Website is not intended or designed to attract children under the age of thirteen (13). You affirm that you are either more than 18 years of age, or an emancipated minor, or possess legal parental or guardian consent, and are fully able and competent to enter into the terms, conditions, obligations, affirmations, representations, and warranties set forth in this Privacy Notice, and to abide by and comply with this Privacy Notice. In

#### any case, you affirm that you are over the age of 13, as **THE WEBSITE IS NOT INTENDED FOR CHILDREN UNDER 13 THAT ARE UNACCOMPANIED BY HIS OR HER PARENT OR LEGAL GUARDIAN.**

Parents should be aware that FNF's Privacy Notice will govern our use of Personal Information, but also that information that is voluntarily given by children – or others – in email exchanges, bulletin boards or the like may be used by <u>other parties</u> to generate unsolicited communications. FNF encourages all parents to instruct their children in the safe and responsible use of their Personal Information while using the Internet.

### Privacy Outside the Website

The Website may contain various links to other websites, including links to various third party service providers. FNF is not and cannot be responsible for the privacy practices or the content of any of those other websites. Other than under agreements with certain reputable organizations and companies, and except for third party service providers whose services either we use or you voluntarily elect to utilize, we do not share any of the Personal Information that you provide to us with any of the websites to which the Website links, although we may share aggregate, non-Personal Information with those other third parties. Please check with those websites in order to determine their privacy policies and your rights under them.

#### **European Union Users**

If you are a citizen of the European Union, please note that we may transfer your Personal Information outside the European Union for use for any of the purposes described in this Privacy Notice. By providing FNF with your Personal Information, you consent to both our collection and such transfer of your Personal Information in accordance with this Privacy Notice.

#### **Choices with Your Personal Information**

Whether you submit Personal Information to FNF is entirely up to you. You may decide not to submit Personal Information, in which case FNF may not be able to provide certain services or products to you.

You may choose to prevent FNF from disclosing or using your Personal Information under certain circumstances ("opt out"). You may opt out of any disclosure or use of your Personal Information for purposes that are incompatible with the purpose(s) for which it was originally collected or for which you subsequently gave authorization by notifying us by one of the methods at the end of this Privacy Notice. Furthermore, even where your Personal Information is to be disclosed and used in accordance with the stated purposes in this Privacy Notice, you may elect to opt out of such disclosure to and use by a third party that is not acting as an agent of FNF. As described above, there are some uses from which you cannot opt-out.

Please note that opting out of the disclosure and use of your Personal Information as a prospective employee may prevent you from being hired as an employee by FNF to the extent that provision of your Personal Information is required to apply for an open position.

If FNF collects Personal Information from you, such information will not be disclosed or used by FNF for purposes that are incompatible with the purpose(s) for which it was originally collected or for which you subsequently gave authorization unless you affirmatively consent to such disclosure and use.

You may opt out of online behavioral advertising by following the instructions set forth above under the above section "Additional Ways That Information Is Collected Through the Website," subsection "Third Party Opt Out."

#### Access and Correction

To access your Personal Information in the possession of FNF and correct inaccuracies of that information in our records, please contact us in the manner specified at the end of this Privacy Notice. We ask individuals to identify themselves and the information requested to be accessed and amended before processing such requests, and we may decline to process requests in limited circumstances as permitted by applicable privacy legislation.

### Your California Privacy Rights

Under California's "Shine the Light" law, California residents who provide certain personally identifiable information in connection with obtaining products or services for personal, family or household use are entitled to request and obtain from us once a calendar year information about the customer information we shared, if any, with other businesses for their own direct marketing uses. If applicable, this information would include the categories of customer information and the names and addresses of those businesses with which we shared customer information for the immediately prior calendar year (e.g., requests made in 2013 will receive information regarding 2012 sharing activities).

To obtain this information on behalf of FNF, please send an email message to privacy@fnf.com with "Request for California Privacy Information" in the subject line and in the body of your message. We will provide the requested information to you at your email address in response.

Please be aware that not all information sharing is covered by the "Shine the Light" requirements and only information on covered sharing will be included in our response.

Additionally, because we may collect your Personal Information from time to time, California's Online Privacy Protection Act requires us to disclose how we respond to "do not track" requests and other similar mechanisms. Currently, our policy is that we do not recognize "do not track" requests from Internet browsers and similar devices.

#### Your Consent to This Privacy Notice

By submitting Personal Information to FNF, you consent to the collection and use of information by us as specified above or as we otherwise see fit, in compliance with this Privacy Notice, unless you inform us otherwise by means of the procedure identified below. If we decide to change this Privacy Notice, we will make an effort to post those changes on the Website. Each time we collect information from you following any amendment of this Privacy Notice will signify your assent to and acceptance of its revised terms for all previously collected information and information collected from you in the future. We may use comments, information or feedback that you may submit in any manner that we may choose without notice or compensation to you.

If you have additional questions or comments, please let us know by sending your comments or requests to:

> Fidelity National Financial, Inc. 601 Riverside Avenue Jacksonville, Florida 32204 Attn: Chief Privacy Officer (888) 934-3354 privacy@fnf.com

Copyright © 2014. Fidelity National Financial, Inc. All Rights Reserved.

EFFECTIVE AS OF: JANUARY 24, 2014

LAST UPDATED: JANUARY 24, 2014

# **Notice of Available Discounts**

Pursuant to Section 2355.3 in Title 10 of the California Code of Regulations Fidelity National Financial, Inc. and its subsidiaries ("FNF") must deliver a notice of each discount available under our current rate filing along with the delivery of escrow instructions, a preliminary report or commitment. Please be aware that the provision of this notice does not constitute a waiver of the consumer's right to be charged the field rate. As such, your transaction may not qualify for the below discounts.

You are encouraged to discuss the applicability of one or more of the below discounts with a Company representative. These discounts are generally described below; consult the rate manual for a full description of the terms, conditions and requirements for each discount. These discounts only apply to transaction involving services rendered by the FNF Family of Companies. This notice only applies to transactions involving property improved with a one-to-four family residential dwelling.

## **FNF Underwritten Title Company**

TTCC - Ticor Title Company of California

<u>FNF Underwriter</u> CTIC - Chicago Title Insurance Company

# **Available Discounts**

## CREDIT FOR PRELIMINARY REPORTS AND/OR COMMITMENTS ON SUBSEQUENT POLICIES (CTIC)

Where no major change in the title has occurred since the issuance of the original report or commitment, the order may be reopened within 12 months and all or a portion of the charge previously paid for the report or commitment may be credited on a subsequent policy charge within the following time period from the date of the report.

# FEE REDUCTION SETTLEMENT PROGRAM (TTCC and CTIC)

Eligible customers shall receive \$20.00 reduction in their title and/or escrow fees charged by the Company for each eligible transaction in accordance with the terms of the Final Judgments entered in The People of the State of California.

### **DISASTER LOANS (CTIC)**

The charge for a lender's Policy (Standard or Extended coverage) covering the financing or refinancing by an owner of record, within 24 months of the date of a declaration of a disaster area by the government of the United States or the State of California on any land located in said area, which was partially or totally destroyed in the disaster, will be 50% of the appropriate title insurance rate.

# CHURCHES OR CHARITABLE NON-PROFIT ORGANIZATIONS (CTIC)

On properties used as a church or for charitable purposes within the scope of the normal activities of such entities, provided said charge is normally the church's obligation the charge for an owner's policy shall be 50% to 70% of the appropriate title insurance rate, depending on the type of coverage selected. The charge for a lender's policy shall be 40% to 50% of the appropriate title insurance rate, depending on the type of coverage selected.

# **EMPLOYEE RATE (TTCC and CTIC)**

No charge shall be made to employees (including employees on approved retirement) of the Company or its underwritten, subsidiary title companies for policies or escrow services in connection with financing, refinancing, sale or purchase of the employees' bona fide home property. Waiver of such charges is authorized only in connection with those costs which the employee would be obligated to pay, by established custom, as a party to the transaction.

# Notice

You may be entitled to receive a \$20.00 discount on escrow services if you purchased, sold or refinanced residential property in California between May 19,1995 and November 1, 2002. If you had more than one qualifying transaction, you may be entitled to multiple discounts.

If your previous transaction involved the same property that is the subject of your current transaction, you do not have to do anything; the Company will provide the discount, provided you are paying for escrow or title services in this transaction.

If your previous transaction involved property different from the property that is the subject of your current transaction, you must inform the Company of the earlier transaction, provide the address of the property involved in the previous transaction, and the date or approximate date that the escrow closed to be eligible for the discount.

Unless you inform the Company of the prior transaction on property that is not the subject of this transaction, the Company has no obligation to conduct an investigation to determine if you qualify for a discount. If you provided the Company information concerning a prior transaction, the Company is required to determine if you qualify for a discount.

Effective through November 1, 2014

## **Request for \$20.00 Discount – CA Settlement**

Use one form for each qualifying property.

То:	Ticor Title Company of California, 600 N. Brand Blvd., Suite #610, Glendale, CA 91203
Date:	
From: (name)	
Current Address:	
	I believe that I am qualified for the \$20.00 discount pursuant to the coordinated stipulated judgments entered in actions filed by both the Attorney General and private class action plaintiffs. I have not previously received a cash payment or a discount from another Company on the property described below: Signed: Date:
Address of qualifying property:	
Approximate date of transaction	

#### THIS SECTION IS FOR COMPANY USE ONLY.

The above referenced party is entitled to receive a \$20.00 discount on escrow services or title insurance pursuant to the coordinated stipulated judgments entered in actions filed by both the Attorney General and private class action plaintiffs.

## OR

- □ The above referenced party does NOT qualify for the \$20.00 discount pursuant to the coordinated stipulated judgments entered in actions filed by both the Attorney General and private class action plaintiffs for the following reason:
  - The party has previously received credit for the transaction described above.
  - □ The transaction described above did not occur in the time period allowed by the stipulated judgments—May 19, 1995 to November 1, 2002.

#### Fax this response to:

Escrow No.:	
<b>Escrow Officer:</b>	
Fax Number:	

#### ATTACHMENT ONE (Revised 06-03-11)

#### CALIFORNIA LAND TITLE ASSOCIATION STANDARD COVERAGE POLICY – 1990

#### EXCLUSIONS FROM COVERAGE

The following matters are expressly excluded from the coverage of this policy and the Company will not pay loss or damage, costs, attorneys' fees or expenses which arise by reason of:

- (a) Any law, ordinance or governmental regulation (including but not limited to building or zoning laws, ordinances, or regulations) restricting, regulating, prohibiting or relating (i) the occupancy, use, or enjoyment of the land; (ii) the character, dimensions or location of any improvement now or hereafter erected on the land; (iii) a separation in ownership or a change in the dimensions or area of the land or any parcel of which the land is or was a part; or (iv) environmental protection, or the effect of any violation of these laws, ordinances or governmental regulations, except to the extent that a notice of the enforcement thereof or a notice of a defect, lien, or encumbrance resulting from a violation or alleged violation affecting the land has been recorded in the public records at Date of Policy.
  - (b) Any governmental police power not excluded by (a) above, except to the extent that a notice of the exercise thereof or notice of a defect, lien or encumbrance resulting from a violation or alleged violation affecting the land has been recorded in the public records at Date of Policy.
- 2. Rights of eminent domain unless notice of the exercise thereof has been recorded in the public records at Date of Policy, but not excluding from coverage any taking which has occurred prior to Date of Policy which would be binding on the rights of a purchaser for value without knowledge.
- 3. Defects, liens, encumbrances, adverse claims or other matters:
  - (a) whether or not recorded in the public records at Date of Policy, but created, suffered, assumed or agreed to by the insured claimant;
  - (b) not known to the Company, not recorded in the public records at Date of Policy, but known to the insured claimant and not disclosed in writing to the Company by the insured claimant prior to the date the insured claimant became an insured under this policy;
  - (c) resulting in no loss or damage to the insured claimant;
  - (d) attaching or created subsequent to Date of Policy; or
  - (e) resulting in loss or damage which would not have been sustained if the insured claimant had paid value for the insured mortgage or for the estate or interest insured by this policy.
- 4. Unenforceability of the lien of the insured mortgage because of the inability or failure of the insured at Date of Policy, or the inability or failure of any subsequent owner of the indebtedness, to comply with the applicable doing business laws of the state in which the land is situated.
- 5. Invalidity or unenforceability of the lien of the insured mortgage, or claim thereof, which arises out of the transaction evidenced by the insured mortgage and is based upon usury or any consumer credit protection or truth in lending law.
- 6. Any claim, which arises out of the transaction vesting in the insured the estate of interest insured by this policy or the transaction creating the interest of the insured lender, by reason of the operation of federal bankruptcy, state insolvency or similar creditors' rights laws.

#### **EXCEPTIONS FROM COVERAGE - SCHEDULE B, PART I**

This policy does not insure against loss or damage (and the Company will not pay costs, attorneys' fees or expenses) which arise by reason of:

1. Taxes or assessments which are not shown as existing liens by the records of any taxing authority that levies taxes or assessments on real property or by the public records.

Proceedings by a public agency which may result in taxes or assessments, or notices of such proceedings, whether or not shown by the records of such agency or by the public records.

- 2. Any facts, rights, interests, or claims which are not shown by the public records but which could be ascertained by an inspection of the land or which may be asserted by persons in possession thereof.
- 3. Easements, liens or encumbrances, or claims thereof, not shown by the public records.
- 4. Discrepancies, conflicts in boundary lines, shortage in area, encroachments, or any other facts which a correct survey would disclose, and which are not shown by the public records.
- 5. (a) Unpatented mining claims; (b) reservations or exceptions in patents or in Acts authorizing the issuance thereof; (c) water rights, claims or title to water, whether or not the matters excepted under (a), (b) or (c) are shown by the public records.
- 6. Any lien or right to a lien for services, labor or material not shown by the public records.

#### CLTA HOMEOWNER'S POLICY OF TITLE INSURANCE (02-03-10) ALTA HOMEOWNER'S POLICY OF TITLE INSURANCE

#### EXCLUSIONS

In addition to the Exceptions in Schedule B, You are not insured against loss, costs, attorneys' fees, and expenses resulting from:

- 1. Governmental police power, and the existence or violation of those portions of any law or government regulation concerning:
  - a. building;
  - b. zoning;
  - c. land use;

- d. improvements on the Land;
- e. land division; and
- f. environmental protection.
- This Exclusion does not limit the coverage described in Covered Risk 8.a., 14, 15, 16, 18, 19, 20, 23 or 27.
- 2. The failure of Your existing structures, or any part of them, to be constructed in accordance with applicable building codes. This Exclusion does not limit the coverage described in Covered Risk 14 or 15.
- 3. The right to take the Land by condemning it. This Exclusion does not limit the coverage described in Covered Risk 17.
- 4. Risks:
  - a. that are created, allowed, or agreed to by You, whether or not they are recorded in the Public Records;
  - b. that are Known to You at the Policy Date, but not to Us, unless they are recorded in the Public Records at the Policy Date;
  - c. that result in no loss to You; or
    - d. that first occur after the Policy Date this does not limit the coverage described in Covered Risk 7, 8.e., 25, 26, 27 or 28.
- 5. Failure to pay value for Your Title.
- 6. Lack of a right:
  - a. to any land outside the area specifically described and referred to in paragraph 3 of Schedule A; and
  - b. in streets, alleys, or waterways that touch the Land.
  - This Exclusion does not limit the coverage described in Covered Risk 11 or 21.
- 7. The transfer of the Title to You is invalid as a preferential transfer or as a fraudulent transfer or conveyance under federal bankruptcy, state insolvency, or similar creditors' rights laws.

#### LIMITATIONS ON COVERED RISKS

Your insurance for the following Covered Risks is limited on the Owner's Coverage Statement as follows:

• For Covered Risk 16, 18, 19, and 21 Your Deductible Amount and Our Maximum Dollar Limit of Liability shown in Schedule A.

0....

Movimum

The deductible amounts and maximum dollar limits shown on Schedule A are as follows:

			Our	Maxin	num
			Dollar	Limit	of
		Your Deductible Amount	Liability	у	
Covered	Risk	1.00% of Policy Amount Shown in Schedule A	\$10	0,000.00	
16:		or			
		\$2,500.00			
		(whichever is less)			
Covered	Risk	1.00% of Policy Amount Shown in Schedule A	\$25	5,000.00	
18:		or			
		\$5,000.00			
		(whichever is less)			
Covered	Risk	1.00% of Policy Amount Shown in Schedule A	\$25	5,000.00	
19:		or			
		\$5,000.00			
		(whichever is less)			
Covered	Risk	1.00% of Policy Amount Shown in Schedule A	\$5	5000.00	
21:		or			
		\$2,500.00			
		(whichever is less)			

#### AMERICAN LAND TITLE ASSOCIATION RESIDENTIAL TITLE INSURANCE POLICY (6-1-87)

#### EXCLUSIONS

In addition to the Exceptions in Schedule B, you are not insured against loss, costs, attorneys' fees, and expenses resulting from:

- 1. Governmental police power, and the existence or violation of any law or government regulation. This includes building and zoning ordinances and also laws and regulations concerning:
- \* land use

\* improvements on the land

\* land division

\* environmental protection

This exclusion does not apply to violations or the enforcement of these matters which appear in the public records at Policy Date. This exclusion does not limit the zoning coverage described in Items 12 and 13 of Covered Title Risks.

2. The right to take the land by condemning it, unless:

\* a notice of exercising the right appears in the public records

\* on the Policy Date

\* the taking happened prior to the Policy Date and is binding on you if you bought the land without knowing of the taking

3. Title Risks:

\* that are created, allowed, or agreed to by you

\* that are known to you, but not to us, on the Policy Date – unless they appeared in the public records

\* that result in no loss to you

- \* that first affect your title after the Policy Date this does not limit the labor and material lien coverage in Item 8 of Covered Title Risks
- 4. Failure to pay value for your title.
- 5. Lack of a right:

2.

- \* to any land outside the area specifically described and referred to in Item 3 of Schedule A OR
- \* in streets, alleys, or waterways that touch your land

This exclusion does not limit the access coverage in Item 5 of Covered Title Risks.

#### 2006 ALTA LOAN POLICY (06-17-06) EXCLUSIONS FROM COVERAGE

The following matters are expressly excluded from the coverage of this policy, and the Company will not pay loss or damage, costs, attorneys' fees, or expenses that arise by reason of:

- 1. (a) Any law, ordinance, permit, or governmental regulation (including those relating to building and zoning) restricting, regulating, prohibiting, or relating to
  - (i) the occupancy, use, or enjoyment of the Land;
  - (ii) the character, dimensions, or location of any improvement erected on the Land;
  - (iii) the subdivision of land; or
  - (iv) environmental protection;

or the effect of any violation of these laws, ordinances, or governmental regulations. This Exclusion 1(a) does not modify or limit the coverage provided under Covered Risk 5.

- (b) Any governmental police power. This Exclusion 1(b) does not modify or limit the coverage provided under Covered Risk 6.
- Rights of eminent domain. This Exclusion does not modify or limit the coverage provided under Covered Risk 7 or 8.
- 3. Defects, liens, encumbrances, adverse claims, or other matters
  - (a) created, suffered, assumed, or agreed to by the Insured Claimant;
  - (b) not Known to the Company, not recorded in the Public Records at Date of Policy, but Known to the Insured Claimant and not disclosed in writing to the Company by the Insured Claimant prior to the date the Insured Claimant became an Insured under this policy;
  - (c) resulting in no loss or damage to the Insured Claimant;
  - (d) attaching or created subsequent to Date of Policy (however, this does not modify or limit the coverage provided under Covered Risk 11, 13 or 14); or
  - (e) resulting in loss or damage that would not have been sustained if the Insured Claimant had paid value for the Insured Mortgage.
- 4. Unenforceability of the lien of the Insured Mortgage because of the inability or failure of an Insured to comply with applicable doing business laws of the state where the Land is situated.
- 5. Invalidity or unenforceability in whole or in part of the lien of the Insured Mortgage that arises out of the transaction evidenced by the Insured Mortgage and is based upon usury or any consumer credit protection or truth-in-lending law.
- 6. Any claim, by reason of the operation of federal bankruptcy, state insolvency, or similar creditors' rights laws, that the transaction creating the lien of the Insured Mortgage, is
  - (a) a fraudulent conveyance or fraudulent transfer, or
  - (b) a preferential transfer for any reason not stated in Covered Risk 13(b) of this policy.
- 7. Any lien on the Title for real estate taxes or assessments imposed by governmental authority and created or attaching between Date of Policy and the date of recording of the Insured Mortgage in the Public Records. This Exclusion does not modify or limit the coverage provided under Covered Risk 11(b).

The above policy form may be issued to afford either Standard Coverage or Extended Coverage. In addition to the above Exclusions from Coverage, the Exceptions from Coverage in a Standard Coverage policy will also include the following Exceptions from Coverage:

#### EXCEPTIONS FROM COVERAGE

This policy does not insure against loss or damage (and the Company will not pay costs, attorneys' fees or expenses) that arise by reason of:

- 1. (a) Taxes or assessments that are not shown as existing liens by the records of any taxing authority that levies taxes or assessments on real property or by the Public Records; (b) proceedings by a public agency that may result in taxes or assessments, or notices of such proceedings, whether or not shown by the records of such agency or by the Public Records.
- 2. Any facts, rights, interests, or claims that are not shown by the Public Records but that could be ascertained by an inspection of the Land or that may be asserted by persons in possession of the Land.
- 3. Easements, liens or encumbrances, or claims thereof, not shown by the Public Records.
- 4. Any encroachment, encumbrance, violation, variation, or adverse circumstance affecting the Title that would be disclosed by an accurate and complete land survey of the Land and not shown by the Public Records.
- 5. (a) Unpatented mining claims; (b) reservations or exceptions in patents or in Acts authorizing the issuance thereof; (c) water rights, claims or title to water, whether or not the matters excepted under (a), (b), or (c) are shown by the Public Records.
- 6. Any lien or right to a lien for services, labor or material not shown by the Public Records.

#### 2006 ALTA OWNER'S POLICY (06-17-06) EXCLUSIONS FROM COVERAGE

The following matters are expressly excluded from the coverage of this policy, and the Company will not pay loss or damage, costs, attorneys' fees, or expenses that arise by reason of:

- 1. (a) Any law, ordinance, permit, or governmental regulation (including those relating to building and zoning) restricting, regulating, prohibiting, or relating to
  - (i) the occupancy, use, or enjoyment of the Land;
  - (ii) the character, dimensions, or location of any improvement erected on the Land;
  - (iii) the subdivision of land; or
  - (iv) environmental protection;

or the effect of any violation of these laws, ordinances, or governmental regulations. This Exclusion 1(a) does not modify or limit the coverage provided under Covered Risk 5.

- (b) Any governmental police power. This Exclusion 1(b) does not modify or limit the coverage provided under Covered Risk 6.
- 2. Rights of eminent domain. This Exclusion does not modify or limit the coverage provided under Covered Risk 7 or 8.
- 3. Defects, liens, encumbrances, adverse claims, or other matters
  - (a) created, suffered, assumed, or agreed to by the Insured Claimant;
    - (b) not Known to the Company, not recorded in the Public Records at Date of Policy, but Known to the Insured Claimant and not disclosed in writing to the Company by the Insured Claimant prior to the date the Insured Claimant became an Insured under this policy;
    - (c) resulting in no loss or damage to the Insured Claimant;
    - (d) attaching or created subsequent to Date of Policy (however, this does not modify or limit the coverage provided under Covered Risk 9 and 10); or
    - (e) resulting in loss or damage that would not have been sustained if the Insured Claimant had paid value for the Title.
- 4. Any claim, by reason of the operation of federal bankruptcy, state insolvency, or similar creditors' rights laws, that the transaction vesting the Title as shown in Schedule A, is
  - (a) a fraudulent conveyance or fraudulent transfer; or
  - (b) a preferential transfer for any reason not stated in Covered Risk 9 of this policy.
- 5. Any lien on the Title for real estate taxes or assessments imposed by governmental authority and created or attaching between Date of Policy and the date of recording of the deed or other instrument of transfer in the Public Records that vests Title as shown in Schedule A.

The above policy form may be issued to afford either Standard Coverage or Extended Coverage. In addition to the above Exclusions from Coverage, the Exceptions from Coverage in a Standard Coverage policy will also include the following Exceptions from Coverage:

#### EXCEPTIONS FROM COVERAGE

This policy does not insure against loss or damage (and the Company will not pay costs, attorneys' fees or expenses) that arise by reason of:

- 1. (a) Taxes or assessments that are not shown as existing liens by the records of any taxing authority that levies taxes or assessments on real property or by the Public Records; (b) proceedings by a public agency that may result in taxes or assessments, or notices of such proceedings, whether or not shown by the records of such agency or by the Public Records.
- 2. Any facts, rights, interests, or claims that are not shown in the Public Records but that could be ascertained by an inspection of the Land or that may be asserted by persons in possession of the Land.
- 3. Easements, liens or encumbrances, or claims thereof, not shown by the Public Records.
- 4. Any encroachment, encumbrance, violation, variation, or adverse circumstance affecting the Title that would be disclosed by an accurate and complete land survey of the Land and that are not shown by the Public Records.
- 5. (a) Unpatented mining claims; (b) reservations or exceptions in patents or in Acts authorizing the issuance thereof; (c) water rights, claims or title to water, whether or not the matters excepted under (a), (b), or (c) are shown by the Public Records.
- 6. Any lien or right to a lien for services, labor or material not shown by the Public Records.

#### ALTA EXPANDED COVERAGE RESIDENTIAL LOAN POLICY (07-26-10) EXCLUSIONS FROM COVERAGE

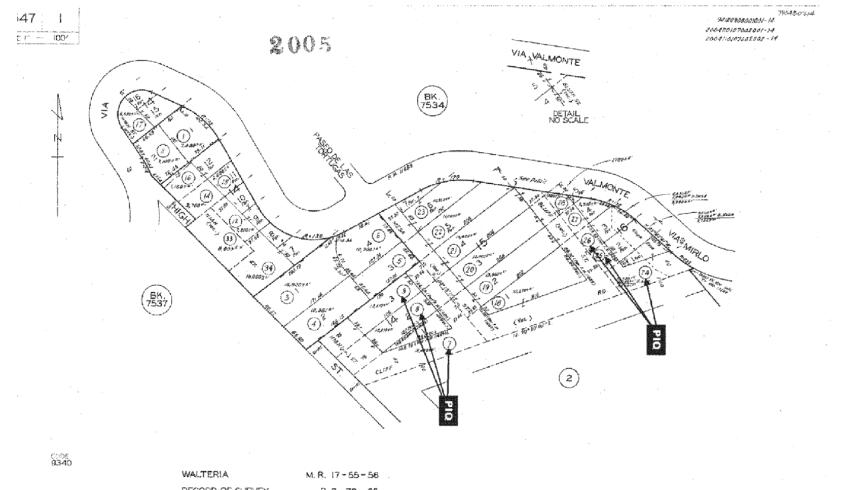
The following matters are expressly excluded from the coverage of this policy and the Company will not pay loss or damage, costs, attorneys' fees or expenses which arise by reason of:

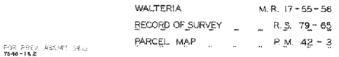
- 1. (a) Any law, ordinance, permit, or governmental regulation (including those relating to building and zoning) restricting, regulating, prohibiting, or relating to
  - (i) the occupancy, use, or enjoyment of the Land;
  - (ii) the character, dimensions, or location of any improvement erected on the Land;
  - (iii) the subdivision of land; or
  - (iv) environmental protection;

or the effect of any violation of these laws, ordinances, or governmental regulations. This Exclusion 1(a) does not modify or limit the coverage provided under Covered Risk 5, 6, 13(c), 13(d), 14 or 16.

- (b) Any governmental police power. This Exclusion 1(b) does not modify or limit the coverage provided under Covered Risk 5, 6, 13(c),13(d), 14 or 16.
- 2. Rights of eminent domain. This Exclusion does not modify or limit the coverage provided under Covered Risk 7 or 8.
- 3. Defects, liens, encumbrances, adverse claims, or other matters

- (a) created, suffered, assumed, or agreed to by the Insured Claimant;
- (b) not Known to the Company, not recorded in the Public Records at Date of Policy, but Known to the Insured Claimant and not disclosed in writing to the Company by the Insured Claimant prior to the date the Insured Claimant became an Insured under this policy;
- (c) resulting in no loss or damage to the Insured Claimant;
- (d) attaching or created subsequent to Date of Policy (however, this does not modify or limit the coverage provided under Covered Risk 11, 16, 17, 18, 19, 20, 21, 22, 23, 24, 27 or 28); or
- (e) resulting in loss or damage that would not have been sustained if the Insured Claimant had paid value for the Insured Mortgage.
- 4. Unenforceability of the lien of the Insured Mortgage because of the inability or failure of an Insured to comply with applicable doing business laws of the state where the Land is situated.
- 5. Invalidity or unenforceability in whole or in part of the lien of the Insured Mortgage that arises out of the transaction evidenced by the Insured Mortgage and is based upon usury, or any consumer credit protection or truth-in-lending law. This Exclusion does not modify or limit the coverage provided in Covered Risk 26.
- 6. Any claim of invalidity, unenforceability or lack of priority of the lien of the Insured Mortgage as to Advances or modifications made after the Insured has Knowledge that the vestee shown in Schedule A is no longer the owner of the estate or interest covered by this policy. This Exclusion does not modify or limit the coverage provided in Covered Risk 11.
- 7. Any lien on the Title for real estate taxes or assessments imposed by governmental authority and created or attaching subsequent to Date of Policy. This Exclusion does not modify or limit the coverage provided in Covered Risk 11(b) or 25.
- 8. The failure of the residential structure, or any portion of it, to have been constructed before, on or after Date of Policy in accordance with applicable building codes. This Exclusion does not modify or limit the coverage provided in Covered Risk 5 or 6.
- 9. Any claim, by reason of the operation of federal bankruptcy, state insolvency, or similar creditors' rights laws, that the transaction creating the lien of the Insured Mortgage, is
  - (a) a fraudulent conveyance or fraudulent transfer, or
  - (b) a preferential transfer for any reason not stated in Covered Risk 27(b) of this policy.





033

ASSESTOP'S HAF COUNTY OF LOS ANGELES, CALF.

600 N. Brand Blvd., Suite #610 Glendale, CA 91203 Phone: (818) 549-7720 Fax: (818) 252-4577

TICOR TITLE

TITLE OFFICER: Randy Viall ORDER NO.: **00240678-996-RV** DATE: April 01, 2015 9:49 AM PHONE: (818) 549-7732 EMAIL: lateam1@ticortitle.com FAX: (818) 252-4577

Optima Escrow Brian Folks 3858 Carson #303 Torrance, CA 90503

Attn: Brian Folks Your Ref: 17447-BF

PROPERTY ADDRESS: VACANT LAND, TORRANCE, CA

BUYER/BORROWER: MKS RESIDENTIAL, LLC

Enclosed please find your Preliminary Report.

Thank you - we appreciate your business!

#### STATEMENT OF INFORMATION CONFIDENTIAL INFORMATION STATEMENT TO BE USED IN CONNECTION WITH ORDER NO: 00240678-996-RV COMPLETION OF THIS FORM WILL EXPEDITE YOUR ORDER AND WILL HELP PROTECT YOU.

	S of the property in this transaction		KOTLET TOU.	
ADDRESS:		CITY:		
IMPROVEMENTS: ☐ SINGLE F OCCUPIED BY: ☐ OWNER ANY PORTION OF NEW LOAN FU	RESIDENCE I MULTIPLE RESIDENCE LESSEE INDS TO BE USED FOR CONSTRUCTION:	□ COMMERCIAL □ TENANTS □ YES □ NO		
NAME		SPOUSES NAME		
FIRST MIDDLE	LAST	FIRST	MIDDLE	LAST
BIRTHPLACE	BIRTH DATE	BIRTHPLACE		BIRTH DATE
I HAVE LIVED IN CALIFORNIA SINCE	SOCIAL SECURITY NUMBER	I HAVE LIVED IN CALIFORNIA SINCE	SOC	IAL SECURITY NUMBER
DRIVER'S LICENSE NO.		DRIVER'S LICENSE NO.		
WIFE'S MAIDEN NAME:				
WE WERE MARRIED ON		АТ		
	<b>RESIDENCE(S)</b> I	FOR LAST 10 YEARS		
NUMBER AND STREET	CITY		FROM	ТО
NUMBER AND STREET	CITY		FROM	ТО
NUMBER AND STREET	CITY		FROM	ТО
NUMBER AND STREET	CITY		FROM	ТО
	OCCUPATION(S)	FOR LAST 10 YEARS		
HUSBAND				
PRESENT OCCUPATION	FIRM NAME	ADDRESS	NO. OF YEARS	
TRESERVI OCCUTATION			NO. OF TEAKS	,
PRIOR OCCUPATION	FIRM NAME	ADDRESS	NO. OF YEARS	5
PRIOR OCCUPATION WIFE	FIRM NAME	ADDRESS	NO. OF YEARS	
PRESENT OCCUPATION	FIRM NAME	ADDRESS	NO. OF YEARS	5
PRIOR OCCUPATION	FIRM NAME	ADDRESS	NO. OF YEARS	5
PRIOR OCCUPATION	FIRM NAME	ADDRESS	NO. OF YEARS	5
FORMER MARRIAGES: IF NO FO	DRMER MARRIAGES, WRITE "NONE":			
NAME OF FORMER SPOUSE				
IF DECEASED: DATE		WHERE		
CURRENT LOAN ON PROPERTY	7 7			
PAYMENTS ARE BEING MADE TO	D:	2.		
1				
DATE	SIGNATURE			
	HOME PHONE	BUSINESS PHON	Е	



Issuing Policies of Chicago Title Insurance Company

ORDER NO.: 00236737-996-RV

PENINSULA ESCROW 57 MALAGA COVE PLAZA PALOS VERDES ESTATES, CA 90274 ATTN: Judy Shepherd Email: judy@penescrow.com Reference No.: 19159-JS Escrow/Customer Phone: (310) 373-1063

Title Officer: **Randy Viall** Title Officer Phone: **(818) 549-7732** Title Officer Fax: **(818) 252-4577** Title Officer Email: **lateam1@ticortitle.com** 

PROPERTY: VACANT LAND, Torrance, CA

#### PRELIMINARY REPORT

In response to the application for a policy of title insurance referenced herein, **Ticor Title Company of California** hereby reports that it is prepared to issue, or cause to be issued, as of the date hereof, a policy or policies of title insurance describing the land and the estate or interest therein hereinafter set forth, insuring against loss which may be sustained by reason of any defect, lien or encumbrance not shown or referred to as an exception herein or not excluded from coverage pursuant to the printed Schedules, Conditions and Stipulations or Conditions of said policy forms.

The printed Exceptions and Exclusions from the coverage and Limitations on Covered Risks of said policy or policies are set forth in Attachment One. The policy to be issued may contain an arbitration clause. When the Amount of Insurance is less than that set forth in the arbitration clause, all arbitrable matters shall be arbitrated at the option of either the Company or the Insured as the exclusive remedy of the parties. Limitations on Covered Risks applicable to the CLTA and ALTA Homeowner's Policies of Title Insurance which establish a Deductible Amount and a Maximum Dollar Limit of Liability for certain coverages are also set forth in Attachment One. Copies of the policy forms should be read. They are available from the office which issued this report.

This report (and any supplements or amendments hereto) is issued solely for the purpose of facilitating the issuance of a policy of title insurance and no liability is assumed hereby. If it is desired that liability be assumed prior to the issuance of a policy of title insurance, a Binder or Commitment should be requested.

The policy(s) of title insurance to be issued hereunder will be policy(s) of Chicago Title Insurance Company, a Nebraska Corporation.

Please read the exceptions shown or referred to herein and the exceptions and exclusions set forth in Attachment One of this report carefully. The exceptions and exclusions are meant to provide you with notice of matters which are not covered under the terms of the title insurance policy and should be carefully considered.

It is important to note that this preliminary report is not a written representation as to the condition of title and may not list all liens, defects and encumbrances affecting title to the land. Ticor Title Company of California

Authorized Signature





#### PRELIMINARY REPORT

EFFECTIVE DATE: March 20, 2015 at 7:30 a.m.

The form of policy or policies of title insurance contemplated by this report is:

#### CLTA Standard Coverage Policy - 1990 CLTA Standard Coverage Policy - 1990

1. THE ESTATE OR INTEREST IN THE LAND HEREINAFTER DESCRIBED OR REFERRED TO COVERED BY THIS REPORT IS:

#### Fee Estate

2. TITLE TO SAID ESTATE OR INTEREST AT THE DATE HEREOF IS VESTED IN:

TK & S DEVELOPMENT, L.P. A CALIFORNIA LIMITED PARTNERSHIP

3. THE LAND REFERRED TO IN THIS REPORT IS DESCRIBED AS FOLLOWS:

See Exhibit A attached hereto and made a part hereof.

#### EXHIBIT "A"

#### LEGAL DESCRIPTION

THE LAND REFERRED TO HEREIN BELOW IS SITUATED IN THE COUNTY OF LOS ANGELES, STATE OF CALIFORNIA, AND IS DESCRIBED AS FOLLOWS:

Parcel A:

Parcel 3, in the City of Torrance, County of Los Angeles, State of California, as shown on a Parcel Map No. 199, filed in Book 11 Page 44 of Parcel Maps, in the Office of the County Recorder of said County.

Parcel B:

Lots 1, 2, 3 and 4 in Block 15 of Walteria, in the City of Torrance, County of Los Angeles, State of California, as per Map recorded in Book 17, Page 55 of Miscellaneous Records, in the Office of the County Recorder of said County.

Also those portions of the following streets shown on the Map of Walteria above referred to, which have been vacated by order of the Board of Supervisors of Los Angeles County, to WIT:

That portion of the Southwest one-half of Bluff street adjoining said lots on the Northeast.

Also the Northwest one-half of Cliff Road adjoining said lot on the Southeast.

Also the Northeast one-half of Mesa Street adjoining said lots on the Southwest.

APN: 7547-001-018, 7547-001-019, 7547-001-020, 7547-001-021, 7547-002-011

Property taxes for the fiscal year 2014-2015:

1.

## AT THE DATE HEREOF, ITEMS TO BE CONSIDERED AND EXCEPTIONS TO COVERAGE IN ADDITION TO THE PRINTED EXCEPTIONS AND EXCLUSIONS IN SAID POLICY FORM WOULD BE AS FOLLOWS:

	Tax Identification No.:	7547-001-018				
	Installments					
	InstallmentAmount1st97.582nd97.56		PAID UNPAID	Status	Payment Date Total Balance:	Balance 97.58 97.56 195.14
					Total Dalance.	175.14
	Affects:	Parcel B				
2.	Property taxes for the fit	scal year 2014-2015:				
	Tax Identification No.:	7547-001-019				
	Installments					
	Installment Amount 1st 62.93 2nd 62.92		PAID UNPAID	Status	Payment Date	Balance 62.93 62.92
	2110 02.92	10.294/10/2013	UNIAID		Total Balance:	125.85
	Affects:	Parcel B				
3.	Property taxes for the fi	scal year 2014-2015:				
	Tax Identification No.:	7547-001-020				
	Installments					
	Installment Amount 1st 64.08		PAID	Status	Payment Date	Balance 64.08
	2nd 64.07	16.404/10/2015	UNPAID		Total Balance:	64.07 128.15
	Affects:	Parcel B				
4.	Property taxes for the fi	scal year 2014-2015:				
	Installments	·				
	Installment Amount 1st 124.00 2nd 123.99		PAID UNPAID	Status	Payment Date	Balance 124.00 123.99
	2110 123.77	22.377/10/2013	UNI AID		Total Balance:	247.99
	Affects:	Parcel B				

#### EXCEPTIONS (Continued)

5. Property taxes for the fiscal year 2014-2015:

Tax Identific	ation No.:	7547-002	-011				
Installments							
Installment	Amount	Penalty	Due Date		Status	Payment Date	Balance
1st	1,683.62	168.361	2/10/2014	PAID			1,683.62
2nd	1,683.60	178.364	/10/2015	UNPAID			1,683.60
						Total Balance:	3,367.22

Affects: Parcel A

- 6. The lien of supplemental or escaped assessments of property taxes, if any, made pursuant to the provisions of Chapter 3.5 or Part 2, Chapter 3, Articles 3 and 4 respectively (commencing with Section 75) of the Revenue and Taxation Code of the State of California as a result of the transfer of title to the vestee named in Schedule A; or as a result of changes in ownership or new construction occurring prior to date of policy.
- 7. Water rights, claims or title to water, whether or not disclosed by the public records.
- 8. Any rights of the parties in possession of a portion of, or all of, said Land, which rights are not disclosed by the public records.

The Company will require, for review, a full and complete copy of any unrecorded agreement, contract, license and/or lease, together with all supplements, assignments and amendments thereto, before issuing any policy of title insurance without excepting this item from coverage.

The Company reserves the right to except additional items and/or make additional requirements after reviewing said documents.

9. Easement(s) for the purpose(s) shown below and rights incidental thereto, as granted in a document:

Granted to:	County of Los Angeles
Purpose:	Public road & highway
Recording Date:	in Book 3447 Page 77, in Book 3497 Page 6 and in Book 4855 Page 167, in Book 6784
	Page 314, all of Official Records
Affects:	Portions of said land and other property as set forth therein

10. Easement(s) for the purpose(s) shown below and rights incidental thereto as condemned by an instrument,

Entitled:	Final Decree of Condemnation
Court:	Los Angeles County Superior Court
Case No.:	Not set out
In favor of:	The City of Torrance
Purpose:	Slope
Recording Date:	November 27, 1970
Recording No:	1919, of Official Records
Affects:	Easterly portion of said land

11. Any easements not disclosed by the public records as to matters affecting title to real property, whether or not said easements are visible and apparent.

13.

#### EXCEPTIONS (Continued)

12. Easement(s) for the purpose(s) shown below and rights incidental thereto, as granted in a document:

Granted to:	Southern California Edison Company, a Corporation
Purpose:	Electric lines, fixtures and appliances
Recording Date:	August 27, 1962
Recording No:	4471, in Book D-1736 Page 763, of Official Records
Affects:	that portion of said land as shown therein
Easement(s) for the p	urpose(s) shown below and rights incidental thereto, as granted in a document:
Easement(s) for the p Granted to:	urpose(s) shown below and rights incidental thereto, as granted in a document: County of Los Angeles
Granted to:	County of Los Angeles
Granted to: Purpose:	County of Los Angeles Slopes, cuts and/or fills

14. Easement(s) for the purpose(s) shown below and rights incidental thereto, as granted in a document:

Granted to:	Southern California Edison Company, a Corporation
Purpose:	Stub poles, guy wires and anchors
Recording Date:	January 14, 1970
Recording No:	2625, in Book D-3607 Page 38, of Official Records
Affects:	that portion of said land as shown therein

15. Easement(s) for the purpose(s) shown below and rights incidental thereto, as granted in a document:

Granted to:	Southern California Edison Company, a corporation
Purpose:	Pole lines and conduits
Recording Date:	February 25, 1963
Recording No:	4909 as in Book D1931 Page 447, of Official Records
Affects:	Said land

Reference is hereby made to said document for full particulars.

16. Easement(s) for the purpose(s) shown below and rights incidental thereto, as granted in a document:

Granted to:	County of Los Angeles
Purpose:	Improvement of Hawthorne Boulevard
Recording Date:	December 21, 1965
Recording No:	3919 as in Book D-3153 Page 227, of Official Records
Affects:	Said land

Reference is hereby made to said document for full particulars.

17. A lease with certain terms, covenants, conditions and provisions set forth therein.

Dated:	Not set out
Lessor:	William Harris
Lessee:	Shell Oil Company, a Delaware Corporation
Recording Date:	May 8, 1967
Recording No:	2561, of Official Records

#### EXCEPTIONS (Continued)

The present ownership of the leasehold created by said lease and other matters affecting the interest of the lessee are not shown herein.

18. Recitals as shown on that certain map/plat

Recording Date:July 6, 2006Recording No:06-1495966, of Official Records

Which among other things recites We hereby dedicate to the public use that certain strip of land designated as "Future Street" on said map within said subdivision reserving to ourselves for the use of ourselves and successive owners of said strip of land, and all ordinary uses of said land except for the erection or construction of buildings thereon until such time as the legislative body shall accept the same for street purposes and we hereby dedicate to the City of Torrance, easements for emergency access and traffic light purposes over the strips of land so designated on said map.

Reference is hereby made to said document for full particulars.

19. Matters contained in that certain document

Entitled:	Easement, License, Construction, and Maintenance Agreement
Dated:	July 20, 2006
Executed by:	TK&S Development, LP, a California Limited Partnership
Recording Date:	July 20, 2006
Recording No:	06-1599954, of Official Records

Reference is hereby made to said document for full particulars.

Affects: Parcel C

20. Matters contained in that certain document

Entitled:	Agreement for Standard Urban Stormwater Mitigation (SUSMP) Requirements and
	Easement
Dated:	September 17, 2007
Executed by:	Fitzpark Family Trust, and TK&S Development, L.P., a California Limited Partnership
	and Sunrise Torrance Senior Living, LLC, a Delaware Limited Liability Company
Recording Date:	October 22, 2007
Recording No:	20072392029, of Official Records

Reference is hereby made to said document for full particulars.

Affects: Parcel C

21. Matters contained in that certain document

Entitled:	Maintenance	Covenant	for	Standard	Urban	Stormwater	Mitigation	(SUSMP)
	Requirements							
Dated:	Not set out							
Executed by:	Fitzpatrick Fai	nily Trust a	nd TH	K&S Develo	opment, l	L.P., a Califor	nia Limited P	artnership
Recording Date:	October 22, 20	007						
Recording No:	20072392030,	of Official	Reco	rds				

Reference is hereby made to said document for full particulars.

#### EXCEPTIONS (Continued)

	Affects:	Parcel C				
22.	Matters contained in that certain document					
	Entitled:	Agreement for Standard Urban Stormwater Mitigation (SUSMP) Requirements and Easement				
	Dated:	February 26, 2008				
	Executed by:	TK&S Development, LP, a California Limited Partnership and Sunrise Torrance Senior				
		Living, LLC, a Delaware Limited Liability Company				
	Recording Date:	March 26, 2008				
	Recording No:	20080516932, of Official Records				
	Reference is hereby made to said document for full particulars.					
	Affects:	Parcel C				
22	D: :					

- 23. Discrepancies, conflicts in boundary lines, shortage in area, encroachments, or any other matters which a correct survey would disclose and which are not shown by the public records.
- 24. Please be advised that our search did not disclose any open Deeds of Trust of record. If you should have knowledge of any outstanding obligation, please contact the Title Department immediately for further review prior to closing.

#### END OF ITEMS

#### **REQUIREMENTS SECTION**

1. Before issuing its policy of title insurance, the Company will require the following for the below-named limited partnership:

Name: TK & S DEVELOPMENT, L.P. A CALIFORNIA LIMITED PARTNERSHIP

Certificate of Limited Partnership filed with the Secretary of State, in compliance with the provisions of the California Revised Limited Partnership Act, Section 15611 et. seq., Corporations Code. Certified Copy of the Certificate of Limited Partnership certified by the Secretary of State filed with the County Recorder.

The Company reserves the right to add additional items or make further requirements after review of the requested documentation

2. In order to complete this report, the Company requires a Statement of Information to be completed by the following party(s),

Party(s): All Parties

The Company reserves the right to add additional items or make further requirements after review of the requested Statement of Information.

NOTE: The Statement of Information is necessary to complete the search and examination of title under this order. Any title search includes matters that are indexed by name only, and having a completed Statement of Information assists the Company in the elimination of certain matters which appear to involve the parties but in fact affect another party with the same or similar name. Be assured that the Statement of Information is essential and will be kept strictly confidential to this file.

#### END OF REQUIREMENTS

#### **INFORMATIONAL NOTES SECTION**

- 1. Note: The current owner does NOT qualify for the \$20.00 discount pursuant to the coordinated stipulated judgments entered in actions filed by both the Attorney General and private class action plaintiffs, for the herein described Land.
- 2. Note: There are NO conveyances affecting said Land recorded within 24 months of the date of this report.
- 3. Note: None of the items shown in this report will cause the Company to decline to attach CLTA Endorsement Form 100 to an Extended Coverage Loan Policy, when issued.
- 4. Note: In compliance with the new RESPA regulations, Ticor Title Company of California will be averaging recording fees for Commercial properties. Please contact your Title Officer to obtain the current recording fees. In addition, Ticor Title Company of California will pay our underwriter 12% of the title premium, as disclosed on lines 1107 and 1108 of the HUD-1.
- 5. Note: The policy of title insurance will include an arbitration provision. The Company or the insured may demand arbitration. Arbitrable matters may include, but are not limited to, any controversy or claim between the Company and the insured arising out of or relating to this policy, any service of the Company in connection with its issuance or the breach of a policy provision or other obligation. Please ask your escrow or title officer for a sample copy of the policy to be issued if you wish to review the arbitration provisions and any other provisions pertaining to your Title Insurance coverage.
- 6. Note: If a county recorder, title insurance company, escrow company, real estate broker, real estate agent or association provides a copy of a declaration, governing document or deed to any person, California law requires that the document provided shall include a statement regarding any unlawful restrictions. Said statement is to be in at least 14-point bold face type and may be stamped on the first page of any document provided or included as a cover page attached to the requested document. Should a party to this transaction request a copy of any document reported herein that fits this category, the statement is to be included in the manner described.

#### END OF INFORMATIONAL NOTES

Randy Viall/kg1

#### FIDELITY NATIONAL FINANCIAL PRIVACY NOTICE

Fidelity National Financial, Inc. and its majority-owned subsidiary companies providing real estate- and loan-related services (collectively, "FNF", "our" or "we") respect and are committed to protecting your privacy. This Privacy Notice lets you know how and for what purposes your Personal Information (as defined herein) is being collected, processed and used by FNF. We pledge that we will take reasonable steps to ensure that your Personal Information will only be used in ways that are in compliance with this Privacy Notice.

This Privacy Notice is only in effect for any generic information and Personal Information collected and/or owned by FNF, including collection through any FNF website and any online features, services and/or programs offered by FNF (collectively, the "Website"). This Privacy Notice is not applicable to any other web pages, mobile applications, social media sites, email lists, generic information or Personal Information collected and/or owned by any entity other than FNF.

#### **Collection and Use of Information**

The types of personal information FNF collects may include, among other things (collectively, "Personal Information"): (1) contact information (*e.g.*, name, address, phone number, email address); (2) demographic information (*e.g.*, date of birth, gender marital status); (3) Internet protocol (or IP) address or device ID/UDID; (4) social security number (SSN), student ID (SIN), driver's license, passport, and other government ID numbers; (5) financial account information; and (6) information related to offenses or criminal convictions.

In the course of our business, we may collect Personal Information about you from the following sources:

- Applications or other forms we receive from you or your authorized representative;
- Information we receive from you through the Website;
- Information about your transactions with or services performed by us, our affiliates, or others; and
- From consumer or other reporting agencies and public records maintained by governmental entities that we either obtain directly from those entities, or from our affiliates or others.

Information collected by FNF is used for three main purposes:

- To provide products and services to you or one or more third party service providers (collectively, "Third Parties") who are obtaining services on your behalf or in connection with a transaction involving you.
- To improve our products and services that we perform for you or for Third Parties.
- To communicate with you and to inform you about FNF's, FNF's affiliates and third parties' products and services.

#### Additional Ways Information is Collected Through the Website

**Browser Log Files**. Our servers automatically log each visitor to the Website and collect and record certain information about each visitor. This information may include IP address, browser language, browser type, operating system, domain names, browsing history (including time spent at a domain, time and date of your visit), referring/exit web pages and URLs, and number of clicks. The domain name and IP address reveal nothing personal about the user other than the IP address from which the user has accessed the Website.

**Cookies.** From time to time, FNF or other third parties may send a "cookie" to your computer. A cookie is a small piece of data that is sent to your Internet browser from a web server and stored on your computer's hard drive and that can be re-sent to the serving website on subsequent visits. A cookie, by itself, cannot read other data from your hard disk or read other cookie files already on your computer. A cookie, by itself, does not damage your system. We, our advertisers and other

third parties may use cookies to identify and keep track of, among other things, those areas of the Website and third party websites that you have visited in the past in order to enhance your next visit to the Website. You can choose whether or not to accept cookies by changing the settings of your Internet browser, but some functionality of the Website may be impaired or not function as intended. See the <u>Third Party Opt</u> <u>Out</u> section below.

Web Beacons. Some of our web pages and electronic communications may contain images, which may or may not be visible to you, known as Web Beacons (sometimes referred to as "clear gifs"). Web Beacons collect only limited information that includes a cookie number; time and date of a page view; and a description of the page on which the Web Beacon resides. We may also carry Web Beacons placed by third party advertisers. These Web Beacons do not carry any Personal Information and are only used to track usage of the Website and activities associated with the Website. See the <u>Third Party Opt Out</u> section below.

**Unique Identifier**. We may assign you a unique internal identifier to help keep track of your future visits. We may use this information to gather aggregate demographic information about our visitors, and we may use it to personalize the information you see on the Website and some of the electronic communications you receive from us. We keep this information for our internal use, and this information is not shared with others.

Third Party Opt Out. Although we do not presently, in the future we may allow third-party companies to serve advertisements and/or collect certain anonymous information when you visit the Website. These companies may use non-personally identifiable information (*e.g.*, click stream information, browser type, time and date, subject of advertisements clicked or scrolled over) during your visits to the Website in order to provide advertisements about products and services likely to be of greater interest to you. These companies typically use a cookie or third party Web Beacon to collect this information, as further described above. Through these technologies, the third party may have access to and use non-personalized information about your online usage activity.

You can opt-out of online behavioral services through any one of the ways described below. After you opt-out, you may continue to receive advertisements, but those advertisements will no longer be as relevant to you.

- You can opt-out via the Network Advertising Initiative industry opt-out at <u>http://www.networkadvertising.org/</u>.
- You can opt-out via the Consumer Choice Page at <u>www.aboutads.info</u>.
- For those in the U.K., you can opt-out via the IAB UK's industry opt-out at www.youronlinechoices.com.
- You can configure your web browser (Chrome, Firefox, Internet Explorer, Safari, etc.) to delete and/or control the use of cookies.

More information can be found in the Help system of your browser. Note: If you opt-out as described above, you should not delete your cookies. If you delete your cookies, you will need to opt-out again.

#### When Information Is Disclosed By FNF

We may provide your Personal Information (excluding information we receive from consumer or other credit reporting agencies) to various individuals and companies, as permitted by law, without obtaining your prior authorization. Such laws do not allow consumers to restrict these disclosures. Disclosures may include, without limitation, the following:

 To agents, brokers, representatives, or others to provide you with services you have requested, and to enable us to detect or prevent criminal activity, fraud, material misrepresentation, or nondisclosure in connection with an insurance transaction;

- To third-party contractors or service providers who provide services or perform marketing services or other functions on our behalf;
- To law enforcement or other governmental authority in connection with an investigation, or civil or criminal subpoenas or court orders; and/or
- To lenders, lien holders, judgment creditors, or other parties claiming an encumbrance or an interest in title whose claim or interest must be determined, settled, paid or released prior to a title or escrow closing.

In addition to the other times when we might disclose information about you, we might also disclose information when required by law or in the good-faith belief that such disclosure is necessary to: (1) comply with a legal process or applicable laws; (2) enforce this Privacy Notice; (3) respond to claims that any materials, documents, images, graphics, logos, designs, audio, video and any other information provided by you violates the rights of third parties; or (4) protect the rights, property or personal safety of FNF, its users or the public.

We maintain reasonable safeguards to keep the Personal Information that is disclosed to us secure. We provide Personal Information and non-Personal Information to our subsidiaries, affiliated companies, and other businesses or persons for the purposes of processing such information on our behalf and promoting the services of our trusted business partners, some or all of which may store your information on servers outside of the United States. We require that these parties agree to process such information in compliance with our Privacy Notice or in a similar, industry-standard manner, and we use reasonable efforts to limit their use of such information and to use other appropriate confidentiality and security measures. The use of your information by one of our trusted business partners may be subject to that party's own Privacy Notice. We do not, however, disclose information we collect from consumer or credit reporting agencies with our affiliates or others without your consent, in conformity with applicable law, unless such disclosure is otherwise permitted by law.

We also reserve the right to disclose Personal Information and/or non-Personal Information to take precautions against liability, investigate and defend against any third-party claims or allegations, assist government enforcement agencies, protect the security or integrity of the Website, and protect the rights, property, or personal safety of FNF, our users or others.

We reserve the right to transfer your Personal Information, as well as any other information, in connection with the sale or other disposition of all or part of the FNF business and/or assets. We also cannot make any representations regarding the use or transfer of your Personal Information or other information that we may have in the event of our bankruptcy, reorganization, insolvency, receivership or an assignment for the benefit of creditors, and you expressly agree and consent to the use and/or transfer of your Personal Information or other information in connection with a sale or transfer of some or all of our assets in any of the above described proceedings. Furthermore, we cannot and will not be responsible for any breach of security by any third parties or for any actions of any third parties that receive any of the information that is disclosed to us.

#### **Information from Children**

We do <u>not</u> collect Personal Information from any person that we know to be under the age of thirteen (13). Specifically, the Website is not intended or designed to attract children under the age of thirteen (13). You affirm that you are either more than 18 years of age, or an emancipated minor, or possess legal parental or guardian consent, and are fully able and competent to enter into the terms, conditions, obligations, affirmations, representations, and warranties set forth in this Privacy Notice, and to abide by and comply with this Privacy Notice. In

#### any case, you affirm that you are over the age of 13, as **THE WEBSITE IS NOT INTENDED FOR CHILDREN UNDER 13 THAT ARE UNACCOMPANIED BY HIS OR HER PARENT OR LEGAL GUARDIAN.**

Parents should be aware that FNF's Privacy Notice will govern our use of Personal Information, but also that information that is voluntarily given by children – or others – in email exchanges, bulletin boards or the like may be used by <u>other parties</u> to generate unsolicited communications. FNF encourages all parents to instruct their children in the safe and responsible use of their Personal Information while using the Internet.

#### Privacy Outside the Website

The Website may contain various links to other websites, including links to various third party service providers. FNF is not and cannot be responsible for the privacy practices or the content of any of those other websites. Other than under agreements with certain reputable organizations and companies, and except for third party service providers whose services either we use or you voluntarily elect to utilize, we do not share any of the Personal Information that you provide to us with any of the websites to which the Website links, although we may share aggregate, non-Personal Information with those other third parties. Please check with those websites in order to determine their privacy policies and your rights under them.

#### **European Union Users**

If you are a citizen of the European Union, please note that we may transfer your Personal Information outside the European Union for use for any of the purposes described in this Privacy Notice. By providing FNF with your Personal Information, you consent to both our collection and such transfer of your Personal Information in accordance with this Privacy Notice.

#### **Choices with Your Personal Information**

Whether you submit Personal Information to FNF is entirely up to you. You may decide not to submit Personal Information, in which case FNF may not be able to provide certain services or products to you.

You may choose to prevent FNF from disclosing or using your Personal Information under certain circumstances ("opt out"). You may opt out of any disclosure or use of your Personal Information for purposes that are incompatible with the purpose(s) for which it was originally collected or for which you subsequently gave authorization by notifying us by one of the methods at the end of this Privacy Notice. Furthermore, even where your Personal Information is to be disclosed and used in accordance with the stated purposes in this Privacy Notice, you may elect to opt out of such disclosure to and use by a third party that is not acting as an agent of FNF. As described above, there are some uses from which you cannot opt-out.

Please note that opting out of the disclosure and use of your Personal Information as a prospective employee may prevent you from being hired as an employee by FNF to the extent that provision of your Personal Information is required to apply for an open position.

If FNF collects Personal Information from you, such information will not be disclosed or used by FNF for purposes that are incompatible with the purpose(s) for which it was originally collected or for which you subsequently gave authorization unless you affirmatively consent to such disclosure and use.

You may opt out of online behavioral advertising by following the instructions set forth above under the above section "Additional Ways That Information Is Collected Through the Website," subsection "Third Party Opt Out."

#### Access and Correction

To access your Personal Information in the possession of FNF and correct inaccuracies of that information in our records, please contact us in the manner specified at the end of this Privacy Notice. We ask individuals to identify themselves and the information requested to be accessed and amended before processing such requests, and we may decline to process requests in limited circumstances as permitted by applicable privacy legislation.

#### Your California Privacy Rights

Under California's "Shine the Light" law, California residents who provide certain personally identifiable information in connection with obtaining products or services for personal, family or household use are entitled to request and obtain from us once a calendar year information about the customer information we shared, if any, with other businesses for their own direct marketing uses. If applicable, this information would include the categories of customer information and the names and addresses of those businesses with which we shared customer information for the immediately prior calendar year (e.g., requests made in 2013 will receive information regarding 2012 sharing activities).

To obtain this information on behalf of FNF, please send an email message to privacy@fnf.com with "Request for California Privacy Information" in the subject line and in the body of your message. We will provide the requested information to you at your email address in response.

Please be aware that not all information sharing is covered by the "Shine the Light" requirements and only information on covered sharing will be included in our response.

Additionally, because we may collect your Personal Information from time to time, California's Online Privacy Protection Act requires us to disclose how we respond to "do not track" requests and other similar mechanisms. Currently, our policy is that we do not recognize "do not track" requests from Internet browsers and similar devices.

#### Your Consent to This Privacy Notice

By submitting Personal Information to FNF, you consent to the collection and use of information by us as specified above or as we otherwise see fit, in compliance with this Privacy Notice, unless you inform us otherwise by means of the procedure identified below. If we decide to change this Privacy Notice, we will make an effort to post those changes on the Website. Each time we collect information from you following any amendment of this Privacy Notice will signify your assent to and acceptance of its revised terms for all previously collected information and information collected from you in the future. We may use comments, information or feedback that you may submit in any manner that we may choose without notice or compensation to you.

If you have additional questions or comments, please let us know by sending your comments or requests to:

> Fidelity National Financial, Inc. 601 Riverside Avenue Jacksonville, Florida 32204 Attn: Chief Privacy Officer (888) 934-3354 privacy@fnf.com

Copyright © 2014. Fidelity National Financial, Inc. All Rights Reserved.

EFFECTIVE AS OF: JANUARY 24, 2014

LAST UPDATED: JANUARY 24, 2014

#### **Notice of Available Discounts**

Pursuant to Section 2355.3 in Title 10 of the California Code of Regulations Fidelity National Financial, Inc. and its subsidiaries ("FNF") must deliver a notice of each discount available under our current rate filing along with the delivery of escrow instructions, a preliminary report or commitment. Please be aware that the provision of this notice does not constitute a waiver of the consumer's right to be charged the field rate. As such, your transaction may not qualify for the below discounts.

You are encouraged to discuss the applicability of one or more of the below discounts with a Company representative. These discounts are generally described below; consult the rate manual for a full description of the terms, conditions and requirements for each discount. These discounts only apply to transaction involving services rendered by the FNF Family of Companies. This notice only applies to transactions involving property improved with a one-to-four family residential dwelling.

#### **FNF Underwritten Title Company**

TTCC - Ticor Title Company of California

<u>FNF Underwriter</u> CTIC - Chicago Title Insurance Company

#### **Available Discounts**

#### CREDIT FOR PRELIMINARY REPORTS AND/OR COMMITMENTS ON SUBSEQUENT POLICIES (CTIC)

Where no major change in the title has occurred since the issuance of the original report or commitment, the order may be reopened within 12 months and all or a portion of the charge previously paid for the report or commitment may be credited on a subsequent policy charge within the following time period from the date of the report.

#### FEE REDUCTION SETTLEMENT PROGRAM (TTCC and CTIC)

Eligible customers shall receive \$20.00 reduction in their title and/or escrow fees charged by the Company for each eligible transaction in accordance with the terms of the Final Judgments entered in The People of the State of California.

#### **DISASTER LOANS (CTIC)**

The charge for a lender's Policy (Standard or Extended coverage) covering the financing or refinancing by an owner of record, within 24 months of the date of a declaration of a disaster area by the government of the United States or the State of California on any land located in said area, which was partially or totally destroyed in the disaster, will be 50% of the appropriate title insurance rate.

#### CHURCHES OR CHARITABLE NON-PROFIT ORGANIZATIONS (CTIC)

On properties used as a church or for charitable purposes within the scope of the normal activities of such entities, provided said charge is normally the church's obligation the charge for an owner's policy shall be 50% to 70% of the appropriate title insurance rate, depending on the type of coverage selected. The charge for a lender's policy shall be 40% to 50% of the appropriate title insurance rate, depending on the type of coverage selected.

#### **EMPLOYEE RATE (TTCC and CTIC)**

No charge shall be made to employees (including employees on approved retirement) of the Company or its underwritten, subsidiary title companies for policies or escrow services in connection with financing, refinancing, sale or purchase of the employees' bona fide home property. Waiver of such charges is authorized only in connection with those costs which the employee would be obligated to pay, by established custom, as a party to the transaction.

## Notice

You may be entitled to receive a \$20.00 discount on escrow services if you purchased, sold or refinanced residential property in California between May 19,1995 and November 1, 2002. If you had more than one qualifying transaction, you may be entitled to multiple discounts.

If your previous transaction involved the same property that is the subject of your current transaction, you do not have to do anything; the Company will provide the discount, provided you are paying for escrow or title services in this transaction.

If your previous transaction involved property different from the property that is the subject of your current transaction, you must inform the Company of the earlier transaction, provide the address of the property involved in the previous transaction, and the date or approximate date that the escrow closed to be eligible for the discount.

Unless you inform the Company of the prior transaction on property that is not the subject of this transaction, the Company has no obligation to conduct an investigation to determine if you qualify for a discount. If you provided the Company information concerning a prior transaction, the Company is required to determine if you qualify for a discount.

Effective through November 1, 2014

## **Request for \$20.00 Discount – CA Settlement**

Use one form for each qualifying property.

То:	Ticor Title Company of California, 18302 Irvine Boulevard, Suite 100, Tustin, CA 92780
Date:	
From: (name)	
Current Address:	
	I believe that I am qualified for the \$20.00 discount pursuant to the coordinated stipulated judgments entered in actions filed by both the Attorney General and private class action plaintiffs. I have not previously received a cash payment or a discount from another Company on the property described below: Signed: Date:
Address of qualifying property:	
Approximate date of transaction	

#### THIS SECTION IS FOR COMPANY USE ONLY.

The above referenced party is entitled to receive a \$20.00 discount on escrow services or title insurance pursuant to the coordinated stipulated judgments entered in actions filed by both the Attorney General and private class action plaintiffs.

## OR

- □ The above referenced party does NOT qualify for the \$20.00 discount pursuant to the coordinated stipulated judgments entered in actions filed by both the Attorney General and private class action plaintiffs for the following reason:
  - The party has previously received credit for the transaction described above.
  - □ The transaction described above did not occur in the time period allowed by the stipulated judgments—May 19, 1995 to November 1, 2002.

#### Fax this response to:

Escrow No.:	
<b>Escrow Officer:</b>	
Fax Number:	

#### ATTACHMENT ONE (Revised 06-03-11)

#### CALIFORNIA LAND TITLE ASSOCIATION STANDARD COVERAGE POLICY – 1990

#### EXCLUSIONS FROM COVERAGE

The following matters are expressly excluded from the coverage of this policy and the Company will not pay loss or damage, costs, attorneys' fees or expenses which arise by reason of:

- (a) Any law, ordinance or governmental regulation (including but not limited to building or zoning laws, ordinances, or regulations) restricting, regulating, prohibiting or relating (i) the occupancy, use, or enjoyment of the land; (ii) the character, dimensions or location of any improvement now or hereafter erected on the land; (iii) a separation in ownership or a change in the dimensions or area of the land or any parcel of which the land is or was a part; or (iv) environmental protection, or the effect of any violation of these laws, ordinances or governmental regulations, except to the extent that a notice of the enforcement thereof or a notice of a defect, lien, or encumbrance resulting from a violation or alleged violation affecting the land has been recorded in the public records at Date of Policy.
  - (b) Any governmental police power not excluded by (a) above, except to the extent that a notice of the exercise thereof or notice of a defect, lien or encumbrance resulting from a violation or alleged violation affecting the land has been recorded in the public records at Date of Policy.
- 2. Rights of eminent domain unless notice of the exercise thereof has been recorded in the public records at Date of Policy, but not excluding from coverage any taking which has occurred prior to Date of Policy which would be binding on the rights of a purchaser for value without knowledge.
- 3. Defects, liens, encumbrances, adverse claims or other matters:
  - (a) whether or not recorded in the public records at Date of Policy, but created, suffered, assumed or agreed to by the insured claimant;
  - (b) not known to the Company, not recorded in the public records at Date of Policy, but known to the insured claimant and not disclosed in writing to the Company by the insured claimant prior to the date the insured claimant became an insured under this policy;
  - (c) resulting in no loss or damage to the insured claimant;
  - (d) attaching or created subsequent to Date of Policy; or
  - (e) resulting in loss or damage which would not have been sustained if the insured claimant had paid value for the insured mortgage or for the estate or interest insured by this policy.
- 4. Unenforceability of the lien of the insured mortgage because of the inability or failure of the insured at Date of Policy, or the inability or failure of any subsequent owner of the indebtedness, to comply with the applicable doing business laws of the state in which the land is situated.
- 5. Invalidity or unenforceability of the lien of the insured mortgage, or claim thereof, which arises out of the transaction evidenced by the insured mortgage and is based upon usury or any consumer credit protection or truth in lending law.
- 6. Any claim, which arises out of the transaction vesting in the insured the estate of interest insured by this policy or the transaction creating the interest of the insured lender, by reason of the operation of federal bankruptcy, state insolvency or similar creditors' rights laws.

#### **EXCEPTIONS FROM COVERAGE - SCHEDULE B, PART I**

This policy does not insure against loss or damage (and the Company will not pay costs, attorneys' fees or expenses) which arise by reason of:

1. Taxes or assessments which are not shown as existing liens by the records of any taxing authority that levies taxes or assessments on real property or by the public records.

Proceedings by a public agency which may result in taxes or assessments, or notices of such proceedings, whether or not shown by the records of such agency or by the public records.

- 2. Any facts, rights, interests, or claims which are not shown by the public records but which could be ascertained by an inspection of the land or which may be asserted by persons in possession thereof.
- 3. Easements, liens or encumbrances, or claims thereof, not shown by the public records.
- 4. Discrepancies, conflicts in boundary lines, shortage in area, encroachments, or any other facts which a correct survey would disclose, and which are not shown by the public records.
- 5. (a) Unpatented mining claims; (b) reservations or exceptions in patents or in Acts authorizing the issuance thereof; (c) water rights, claims or title to water, whether or not the matters excepted under (a), (b) or (c) are shown by the public records.
- 6. Any lien or right to a lien for services, labor or material not shown by the public records.

#### CLTA HOMEOWNER'S POLICY OF TITLE INSURANCE (02-03-10) ALTA HOMEOWNER'S POLICY OF TITLE INSURANCE

#### EXCLUSIONS

In addition to the Exceptions in Schedule B, You are not insured against loss, costs, attorneys' fees, and expenses resulting from:

- 1. Governmental police power, and the existence or violation of those portions of any law or government regulation concerning:
  - a. building;
  - b. zoning;
  - c. land use;

- d. improvements on the Land;
- e. land division; and
- f. environmental protection.
- This Exclusion does not limit the coverage described in Covered Risk 8.a., 14, 15, 16, 18, 19, 20, 23 or 27.
- 2. The failure of Your existing structures, or any part of them, to be constructed in accordance with applicable building codes. This Exclusion does not limit the coverage described in Covered Risk 14 or 15.
- 3. The right to take the Land by condemning it. This Exclusion does not limit the coverage described in Covered Risk 17.
- 4. Risks:
  - a. that are created, allowed, or agreed to by You, whether or not they are recorded in the Public Records;
  - b. that are Known to You at the Policy Date, but not to Us, unless they are recorded in the Public Records at the Policy Date;
  - c. that result in no loss to You; or
    - d. that first occur after the Policy Date this does not limit the coverage described in Covered Risk 7, 8.e., 25, 26, 27 or 28.
- 5. Failure to pay value for Your Title.
- 6. Lack of a right:
  - a. to any land outside the area specifically described and referred to in paragraph 3 of Schedule A; and
  - b. in streets, alleys, or waterways that touch the Land.
  - This Exclusion does not limit the coverage described in Covered Risk 11 or 21.
- 7. The transfer of the Title to You is invalid as a preferential transfer or as a fraudulent transfer or conveyance under federal bankruptcy, state insolvency, or similar creditors' rights laws.

#### LIMITATIONS ON COVERED RISKS

Your insurance for the following Covered Risks is limited on the Owner's Coverage Statement as follows:

• For Covered Risk 16, 18, 19, and 21 Your Deductible Amount and Our Maximum Dollar Limit of Liability shown in Schedule A.

0....

Movimum

The deductible amounts and maximum dollar limits shown on Schedule A are as follows:

			Our	Maxin	num
			Dollar	Limit	of
		Your Deductible Amount	Liability	у	
Covered	Risk	1.00% of Policy Amount Shown in Schedule A	\$10	0,000.00	
16:		or			
		\$2,500.00			
		(whichever is less)			
Covered	Risk	1.00% of Policy Amount Shown in Schedule A	\$25	5,000.00	
18:		or			
		\$5,000.00			
		(whichever is less)			
Covered	Risk	1.00% of Policy Amount Shown in Schedule A	\$25	5,000.00	
19:		or			
		\$5,000.00			
		(whichever is less)			
Covered	Risk	1.00% of Policy Amount Shown in Schedule A	\$5	5000.00	
21:		or			
		\$2,500.00			
		(whichever is less)			

#### AMERICAN LAND TITLE ASSOCIATION RESIDENTIAL TITLE INSURANCE POLICY (6-1-87)

#### EXCLUSIONS

In addition to the Exceptions in Schedule B, you are not insured against loss, costs, attorneys' fees, and expenses resulting from:

- 1. Governmental police power, and the existence or violation of any law or government regulation. This includes building and zoning ordinances and also laws and regulations concerning:
- \* land use

\* improvements on the land

\* land division

\* environmental protection

This exclusion does not apply to violations or the enforcement of these matters which appear in the public records at Policy Date. This exclusion does not limit the zoning coverage described in Items 12 and 13 of Covered Title Risks.

2. The right to take the land by condemning it, unless:

\* a notice of exercising the right appears in the public records

\* on the Policy Date

\* the taking happened prior to the Policy Date and is binding on you if you bought the land without knowing of the taking

3. Title Risks:

\* that are created, allowed, or agreed to by you

\* that are known to you, but not to us, on the Policy Date – unless they appeared in the public records

\* that result in no loss to you

- \* that first affect your title after the Policy Date this does not limit the labor and material lien coverage in Item 8 of Covered Title Risks
- 4. Failure to pay value for your title.
- 5. Lack of a right:

2.

- \* to any land outside the area specifically described and referred to in Item 3 of Schedule A OR
- \* in streets, alleys, or waterways that touch your land

This exclusion does not limit the access coverage in Item 5 of Covered Title Risks.

#### 2006 ALTA LOAN POLICY (06-17-06) EXCLUSIONS FROM COVERAGE

The following matters are expressly excluded from the coverage of this policy, and the Company will not pay loss or damage, costs, attorneys' fees, or expenses that arise by reason of:

- 1. (a) Any law, ordinance, permit, or governmental regulation (including those relating to building and zoning) restricting, regulating, prohibiting, or relating to
  - (i) the occupancy, use, or enjoyment of the Land;
  - (ii) the character, dimensions, or location of any improvement erected on the Land;
  - (iii) the subdivision of land; or
  - (iv) environmental protection;

or the effect of any violation of these laws, ordinances, or governmental regulations. This Exclusion 1(a) does not modify or limit the coverage provided under Covered Risk 5.

- (b) Any governmental police power. This Exclusion 1(b) does not modify or limit the coverage provided under Covered Risk 6.
- Rights of eminent domain. This Exclusion does not modify or limit the coverage provided under Covered Risk 7 or 8.
- 3. Defects, liens, encumbrances, adverse claims, or other matters
  - (a) created, suffered, assumed, or agreed to by the Insured Claimant;
  - (b) not Known to the Company, not recorded in the Public Records at Date of Policy, but Known to the Insured Claimant and not disclosed in writing to the Company by the Insured Claimant prior to the date the Insured Claimant became an Insured under this policy;
  - (c) resulting in no loss or damage to the Insured Claimant;
  - (d) attaching or created subsequent to Date of Policy (however, this does not modify or limit the coverage provided under Covered Risk 11, 13 or 14); or
  - (e) resulting in loss or damage that would not have been sustained if the Insured Claimant had paid value for the Insured Mortgage.
- 4. Unenforceability of the lien of the Insured Mortgage because of the inability or failure of an Insured to comply with applicable doing business laws of the state where the Land is situated.
- 5. Invalidity or unenforceability in whole or in part of the lien of the Insured Mortgage that arises out of the transaction evidenced by the Insured Mortgage and is based upon usury or any consumer credit protection or truth-in-lending law.
- 6. Any claim, by reason of the operation of federal bankruptcy, state insolvency, or similar creditors' rights laws, that the transaction creating the lien of the Insured Mortgage, is
  - (a) a fraudulent conveyance or fraudulent transfer, or
  - (b) a preferential transfer for any reason not stated in Covered Risk 13(b) of this policy.
- 7. Any lien on the Title for real estate taxes or assessments imposed by governmental authority and created or attaching between Date of Policy and the date of recording of the Insured Mortgage in the Public Records. This Exclusion does not modify or limit the coverage provided under Covered Risk 11(b).

The above policy form may be issued to afford either Standard Coverage or Extended Coverage. In addition to the above Exclusions from Coverage, the Exceptions from Coverage in a Standard Coverage policy will also include the following Exceptions from Coverage:

#### EXCEPTIONS FROM COVERAGE

This policy does not insure against loss or damage (and the Company will not pay costs, attorneys' fees or expenses) that arise by reason of:

- 1. (a) Taxes or assessments that are not shown as existing liens by the records of any taxing authority that levies taxes or assessments on real property or by the Public Records; (b) proceedings by a public agency that may result in taxes or assessments, or notices of such proceedings, whether or not shown by the records of such agency or by the Public Records.
- 2. Any facts, rights, interests, or claims that are not shown by the Public Records but that could be ascertained by an inspection of the Land or that may be asserted by persons in possession of the Land.
- 3. Easements, liens or encumbrances, or claims thereof, not shown by the Public Records.
- 4. Any encroachment, encumbrance, violation, variation, or adverse circumstance affecting the Title that would be disclosed by an accurate and complete land survey of the Land and not shown by the Public Records.
- 5. (a) Unpatented mining claims; (b) reservations or exceptions in patents or in Acts authorizing the issuance thereof; (c) water rights, claims or title to water, whether or not the matters excepted under (a), (b), or (c) are shown by the Public Records.
- 6. Any lien or right to a lien for services, labor or material not shown by the Public Records.

#### 2006 ALTA OWNER'S POLICY (06-17-06) EXCLUSIONS FROM COVERAGE

The following matters are expressly excluded from the coverage of this policy, and the Company will not pay loss or damage, costs, attorneys' fees, or expenses that arise by reason of:

- 1. (a) Any law, ordinance, permit, or governmental regulation (including those relating to building and zoning) restricting, regulating, prohibiting, or relating to
  - (i) the occupancy, use, or enjoyment of the Land;
  - (ii) the character, dimensions, or location of any improvement erected on the Land;
  - (iii) the subdivision of land; or
  - (iv) environmental protection;

or the effect of any violation of these laws, ordinances, or governmental regulations. This Exclusion 1(a) does not modify or limit the coverage provided under Covered Risk 5.

- (b) Any governmental police power. This Exclusion 1(b) does not modify or limit the coverage provided under Covered Risk 6.
- 2. Rights of eminent domain. This Exclusion does not modify or limit the coverage provided under Covered Risk 7 or 8.
- 3. Defects, liens, encumbrances, adverse claims, or other matters
  - (a) created, suffered, assumed, or agreed to by the Insured Claimant;
    - (b) not Known to the Company, not recorded in the Public Records at Date of Policy, but Known to the Insured Claimant and not disclosed in writing to the Company by the Insured Claimant prior to the date the Insured Claimant became an Insured under this policy;
    - (c) resulting in no loss or damage to the Insured Claimant;
    - (d) attaching or created subsequent to Date of Policy (however, this does not modify or limit the coverage provided under Covered Risk 9 and 10); or
    - (e) resulting in loss or damage that would not have been sustained if the Insured Claimant had paid value for the Title.
- 4. Any claim, by reason of the operation of federal bankruptcy, state insolvency, or similar creditors' rights laws, that the transaction vesting the Title as shown in Schedule A, is
  - (a) a fraudulent conveyance or fraudulent transfer; or
  - (b) a preferential transfer for any reason not stated in Covered Risk 9 of this policy.
- 5. Any lien on the Title for real estate taxes or assessments imposed by governmental authority and created or attaching between Date of Policy and the date of recording of the deed or other instrument of transfer in the Public Records that vests Title as shown in Schedule A.

The above policy form may be issued to afford either Standard Coverage or Extended Coverage. In addition to the above Exclusions from Coverage, the Exceptions from Coverage in a Standard Coverage policy will also include the following Exceptions from Coverage:

#### EXCEPTIONS FROM COVERAGE

This policy does not insure against loss or damage (and the Company will not pay costs, attorneys' fees or expenses) that arise by reason of:

- 1. (a) Taxes or assessments that are not shown as existing liens by the records of any taxing authority that levies taxes or assessments on real property or by the Public Records; (b) proceedings by a public agency that may result in taxes or assessments, or notices of such proceedings, whether or not shown by the records of such agency or by the Public Records.
- 2. Any facts, rights, interests, or claims that are not shown in the Public Records but that could be ascertained by an inspection of the Land or that may be asserted by persons in possession of the Land.
- 3. Easements, liens or encumbrances, or claims thereof, not shown by the Public Records.
- 4. Any encroachment, encumbrance, violation, variation, or adverse circumstance affecting the Title that would be disclosed by an accurate and complete land survey of the Land and that are not shown by the Public Records.
- 5. (a) Unpatented mining claims; (b) reservations or exceptions in patents or in Acts authorizing the issuance thereof; (c) water rights, claims or title to water, whether or not the matters excepted under (a), (b), or (c) are shown by the Public Records.
- 6. Any lien or right to a lien for services, labor or material not shown by the Public Records.

#### ALTA EXPANDED COVERAGE RESIDENTIAL LOAN POLICY (07-26-10) EXCLUSIONS FROM COVERAGE

The following matters are expressly excluded from the coverage of this policy and the Company will not pay loss or damage, costs, attorneys' fees or expenses which arise by reason of:

- 1. (a) Any law, ordinance, permit, or governmental regulation (including those relating to building and zoning) restricting, regulating, prohibiting, or relating to
  - (i) the occupancy, use, or enjoyment of the Land;
  - (ii) the character, dimensions, or location of any improvement erected on the Land;
  - (iii) the subdivision of land; or
  - (iv) environmental protection;

or the effect of any violation of these laws, ordinances, or governmental regulations. This Exclusion 1(a) does not modify or limit the coverage provided under Covered Risk 5, 6, 13(c), 13(d), 14 or 16.

- (b) Any governmental police power. This Exclusion 1(b) does not modify or limit the coverage provided under Covered Risk 5, 6, 13(c),13(d), 14 or 16.
- 2. Rights of eminent domain. This Exclusion does not modify or limit the coverage provided under Covered Risk 7 or 8.
- 3. Defects, liens, encumbrances, adverse claims, or other matters

- (a) created, suffered, assumed, or agreed to by the Insured Claimant;
- (b) not Known to the Company, not recorded in the Public Records at Date of Policy, but Known to the Insured Claimant and not disclosed in writing to the Company by the Insured Claimant prior to the date the Insured Claimant became an Insured under this policy;
- (c) resulting in no loss or damage to the Insured Claimant;
- (d) attaching or created subsequent to Date of Policy (however, this does not modify or limit the coverage provided under Covered Risk 11, 16, 17, 18, 19, 20, 21, 22, 23, 24, 27 or 28); or
- (e) resulting in loss or damage that would not have been sustained if the Insured Claimant had paid value for the Insured Mortgage.
- 4. Unenforceability of the lien of the Insured Mortgage because of the inability or failure of an Insured to comply with applicable doing business laws of the state where the Land is situated.
- 5. Invalidity or unenforceability in whole or in part of the lien of the Insured Mortgage that arises out of the transaction evidenced by the Insured Mortgage and is based upon usury, or any consumer credit protection or truth-in-lending law. This Exclusion does not modify or limit the coverage provided in Covered Risk 26.
- 6. Any claim of invalidity, unenforceability or lack of priority of the lien of the Insured Mortgage as to Advances or modifications made after the Insured has Knowledge that the vestee shown in Schedule A is no longer the owner of the estate or interest covered by this policy. This Exclusion does not modify or limit the coverage provided in Covered Risk 11.
- 7. Any lien on the Title for real estate taxes or assessments imposed by governmental authority and created or attaching subsequent to Date of Policy. This Exclusion does not modify or limit the coverage provided in Covered Risk 11(b) or 25.
- 8. The failure of the residential structure, or any portion of it, to have been constructed before, on or after Date of Policy in accordance with applicable building codes. This Exclusion does not modify or limit the coverage provided in Covered Risk 5 or 6.
- 9. Any claim, by reason of the operation of federal bankruptcy, state insolvency, or similar creditors' rights laws, that the transaction creating the lien of the Insured Mortgage, is
  - (a) a fraudulent conveyance or fraudulent transfer, or
  - (b) a preferential transfer for any reason not stated in Covered Risk 27(b) of this policy.



# **TICOR TITLE**

0098 9340

	367-17	WALTERIA	M.R. 17-55-56
		RECORD OF SURVEY	R. <u>5</u> . 79 65
233	Fir Prev. Assimt Sea. 7548-16.2	PARCEL MAP	_ P.M. 42 - 3

ASSESSIOPS 14-4 CUUNTY OF LOS ANGELES, CALIF. TITLE OFFICER: Randy Viall ORDER NO.: **00236737-996-RV** DATE: April 01, 2015 9:45 AM PHONE: (818) 549-7732 EMAIL: lateam1@ticortitle.com FAX: (818) 252-4577

PENINSULA ESCROW Judy Shepherd 57 MALAGA COVE PLAZA PALOS VERDES ESTATES, CA 90274

Attn: Judy Shepherd Your Ref: 19159-JS

PROPERTY ADDRESS: VACANT LAND, TORRANCE, CA

BUYER/BORROWER: MKS RESIDENTIAL, LLC

Enclosed please find your Preliminary Report.

Thank you - we appreciate your business!

#### STATEMENT OF INFORMATION CONFIDENTIAL INFORMATION STATEMENT TO BE USED IN CONNECTION WITH ORDER NO: 00236737-996-RV COMPLETION OF THIS FORM WILL EXPEDITE YOUR ORDER AND WILL HELP PROTECT YOU.

	COMPLETION OF THIS FORM WILL EXPEDI-		KUILUI IUU.	
THE STREET ADDRES	S of the property in this transaction	is:		
ADDRESS:		CITY:		
OCCUPIED BY: □ OWNER	RESIDENCE IN MULTIPLE RESIDENCE LESSEE UNDS TO BE USED FOR CONSTRUCTION:	□ COMMERCIAL □ TENANTS □ YES □ NO		
NAME		SPOUSES NAME		
FIRST MIDDLE	LAST	FIRST	MIDDLE	LAST
BIRTHPLACE	BIRTH DATE	BIRTHPLACE		BIRTH DATE
I HAVE LIVED IN CALIFORNIA SINCE	SOCIAL SECURITY NUMBER	I HAVE LIVED IN CALIFORNIA SINCE	SOC	AL SECURITY NUMBER
DRIVER'S LICENSE NO.		DRIVER'S LICENSE NO.		
WIFE'S MAIDEN NAME:				
WE WERE MARRIED ON		AT		
	<b>RESIDENCE(S)</b> I	FOR LAST 10 YEARS		
NUMBER AND STREET	CITY		FROM	ТО
NUMBER AND STREET	CITY		FROM	ТО
NUMBER AND STREET	CITY		FROM	ТО
NUMBER AND STREET	CITY		FROM	ТО
	OCCUPATION(S)	FOR LAST 10 YEARS		
HUSBAND				
PRESENT OCCUPATION	FIRM NAME	ADDRESS	NO. OF YEARS	
PRIOR OCCUPATION	FIRM NAME	ADDRESS	NO. OF YEARS	
PRIOR OCCUPATION	FIRM NAME	ADDRESS	NO. OF YEARS	
WIFE	FIKM NAME	ADDRESS	NO. OF YEARS	
PRESENT OCCUPATION	FIRM NAME	ADDRESS	NO. OF YEARS	
PRIOR OCCUPATION	FIRM NAME	ADDRESS	NO. OF YEARS	
PRIOR OCCUPATION	FIRM NAME	ADDRESS	NO. OF YEARS	
FORMER MARRIAGES: IF NO F	ORMER MARRIAGES, WRITE "NONE":			
NAME OF FORMER SPOUSE				
IF DECEASED: DATE		WHERE		
CURRENT LOAN ON PROPERT	Y			
PAYMENTS ARE BEING MADE T	0:	2		
1		3		
HOMEOWNERS ASSOCIATION		NUN	ABER:	
DATE	SIGNATURE			
			IF.	
	HOME PHONE	BUSINESS PHON	LL C	

# Appendix C

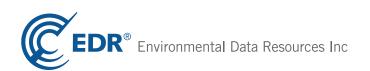
EDR Radius Map Report with GeoCheck

#### Solana Torrance

Via Valmonte Torrance, CA 90505

Inquiry Number: 4340128.2s June 29, 2015

# The EDR Radius Map<sup>™</sup> Report with GeoCheck®



6 Armstrong Road, 4th floor Shelton, CT 06484 Toll Free: 800.352.0050 www.edrnet.com

### TABLE OF CONTENTS

#### SECTION

#### PAGE

Executive Summary	ES1
Overview Map	2
Detail Map	3
Map Findings Summary	4
Map Findings	8
Orphan Summary	126
Government Records Searched/Data Currency Tracking	GR-1

#### **GEOCHECK ADDENDUM**

Physical Setting Source Addendum	A-1
Physical Setting Source Summary	A-2
Physical Setting Source Map	A-7
Physical Setting Source Map Findings	A-8
Physical Setting Source Records Searched	PSGR-1

*Thank you for your business.* Please contact EDR at 1-800-352-0050 with any questions or comments.

#### **Disclaimer - Copyright and Trademark Notice**

This Report contains certain information obtained from a variety of public and other sources reasonably available to Environmental Data Resources, Inc. It cannot be concluded from this Report that coverage information for the target and surrounding properties does not exist from other sources. NO WARRANTY EXPRESSED OR IMPLIED, IS MADE WHATSOEVER IN CONNECTION WITH THIS REPORT. ENVIRONMENTAL DATA RESOURCES, INC. SPECIFICALLY DISCLAIMS THE MAKING OF ANY SUCH WARRANTIES, INCLUDING WITHOUT LIMITATION, MERCHANTABILITY OR FITNESS FOR A PARTICULAR USE OR PURPOSE. ALL RISK IS ASSUMED BY THE USER. IN NO EVENT SHALL ENVIRONMENTAL DATA RESOURCES, INC. BE LIABLE TO ANYONE, WHETHER ARISING OUT OF ERRORS OR OMISSIONS, NEGLIGENCE, ACCIDENT OR ANY OTHER CAUSE, FOR ANY LOSS OF DAMAGE, INCLUDING, WITHOUT LIMITATION, SPECIAL, INCIDENTAL, CONSEQUENTIAL, OR EXEMPLARY DAMAGES. ANY LIABILITY ON THE PART OF ENVIRONMENTAL DATA RESOURCES, INC. IS STRICTLY LIMITED TO A REFUND OF THE AMOUNT PAID FOR THIS REPORT. Purchaser accepts this Report "AS IS". Any analyses, estimates, ratings, environmental risk levels or risk codes provided in this Report are provided for illustrative purposes only, and are not intended to provide, nor should they be interpreted as providing any facts regarding, or prediction or forecast of, any environmental risk for any property. Only a Phase I Environmental St Assessment performed by an environmental professional can provide information regarding the environmental risk for any property. Additionally, the information provided in this Report is not to be construed as legal advice.

Copyright 2015 by Environmental Data Resources, Inc. All rights reserved. Reproduction in any media or format, in whole or in part, of any report or map of Environmental Data Resources, Inc., or its affiliates, is prohibited without prior written permission.

EDR and its logos (including Sanborn and Sanborn Map) are trademarks of Environmental Data Resources, Inc. or its affiliates. All other trademarks used herein are the property of their respective owners.

A search of available environmental records was conducted by Environmental Data Resources, Inc (EDR). The report was designed to assist parties seeking to meet the search requirements of EPA's Standards and Practices for All Appropriate Inquiries (40 CFR Part 312), the ASTM Standard Practice for Environmental Site Assessments (E 1527-13) or custom requirements developed for the evaluation of environmental risk associated with a parcel of real estate.

#### TARGET PROPERTY INFORMATION

#### ADDRESS

VIA VALMONTE TORRANCE, CA 90505

#### COORDINATES

Latitude (North):	33.7970000 - 33° 47' 49.20''
Longitude (West):	118.3515000 - 118° 21' 5.40"
Universal Tranverse Mercator:	Zone 11
UTM X (Meters):	374888.5
UTM Y (Meters):	3740275.2
Elevation:	332 ft. above sea level

#### USGS TOPOGRAPHIC MAP ASSOCIATED WITH TARGET PROPERTY

Target Property Map:	33118-G3 TORRANCE, CA
Most Recent Revision:	1981

#### **AERIAL PHOTOGRAPHY IN THIS REPORT**

Portions of Photo from:	20120428
Source:	USDA

### Target Property Address: VIA VALMONTE TORRANCE, CA 90505

Click on Map ID to see full detail.

MAP					DIST (ft. & mi.)
ID A1	SITE NAME SHELL SERVICE STATIO	ADDRESS 25535 HAWTHORNE BLVD	DATABASE ACRONYMS	ELEVATION Lower	DIRECTION 160, 0.030, SSE
A2	SHELL SERVICE STATIO	25535 HAWTHORNE BLVD	HIST CORTESE, LUST	Lower	160, 0.030, SSE
A3	SOUTH BAY AUTO CARE	25535 HAWTHORNE BLVD	RCRA-SQG, FINDS	Lower	160, 0.030, SSE
A4	SHELL SERVICE STATIO	25535 HAWTHORNE BLVD	UST	Lower	160, 0.030, SSE
B5	MOBIL 11-MRK	24510 HAWTHORNE BLVD	LUST, HIST UST, CHMIRS	Lower	292, 0.055, North
<b>B6</b>	MOBIL SERVICE STATIO	24510 S HAWTHORNE BL	CA FID UST, SWEEPS UST	Lower	292, 0.055, North
B7		24510 HAWTHORNE BLV	EDR US Hist Auto Stat	Lower	292, 0.055, North
B8	MOBIL SERVICE STATIO	24510 HAWTHORNE BLVD	UST	Lower	292, 0.055, North
<b>B</b> 9	HILLSIDE AUTO REPAIR	24505 HAWTHORNE BLVD	RCRA NonGen / NLR, FINDS, HAZNET	Lower	325, 0.062, North
B10	90826	24505 HAWTHORNE BLVD	HIST UST	Lower	325, 0.062, North
B11		24505 HAWTHORNE BLV	EDR US Hist Auto Stat	Lower	325, 0.062, North
B12	CHEVRON STATION #908	24505 HAWTHORNE BLVD	UST	Lower	325, 0.062, North
B13	CHEVRON STATION #908	24505 S HAWTHORNE BL	CA FID UST, SWEEPS UST	Lower	325, 0.062, North
14		25550 HAWTHORNE BLV	EDR US Hist Cleaners	Lower	400, 0.076, SE
B15	ALS JAGUAR INC	3735 NEWTON	RCRA-SQG, FINDS, HAZNET	Lower	417, 0.079, NNE
B16		3735 NEWTON ST	EDR US Hist Auto Stat	Lower	417, 0.079, NNE
B17	UNKNOWN	3733 NEWTON ST	UST	Lower	417, 0.079, NNE
C18	UNION OIL SERVICE ST	24467 HAWTHORNE BLVD	HIST UST	Lower	602, 0.114, North
C19	SERVICE STATION 6116	24467 HAWTHORNE BLVD	HIST UST	Lower	602, 0.114, North
C20	UNION SERVICE STATIO	24467 S HAWTHORNE BL	CA FID UST, SWEEPS UST	Lower	602, 0.114, North
C21	UNION SERVICE STATIO	24467 HAWTHORNE BLVD	UST	Lower	602, 0.114, North
C22		24467 HAWTHORNE BLV	EDR US Hist Auto Stat	Lower	602, 0.114, North
C23	CHOI'S UNION SER.	24467 HAWTHORNE BLVD	HIST UST	Lower	602, 0.114, North
C24		24454 HAWTHORNE BLV	EDR US Hist Cleaners	Lower	848, 0.161, North
C25		24433 HAWTHORNE BLV	EDR US Hist Cleaners	Lower	861, 0.163, North
26		3915 PASEO DE LAS T	EDR US Hist Cleaners	Lower	915, 0.173, NW
D27	J. R. WARE PLUMBING	24442 HAWTHORNE BLVD	UST	Lower	937, 0.177, North
D28	J.R. WARE, PLUMBING	24422 HAWTHORNE BLVD	UST	Lower	1040, 0.197, North
29	TORRANCE GRAVEL PIT	SE OF MADISON & NEWT	WMUDS/SWAT	Lower	1056, 0.200, NE
D30	WALTERIA CLEANERS	24410 HAWTHORNE BLVD	RCRA-SQG, FINDS, DRYCLEANERS, HAZNET, EMI	Lower	1098, 0.208, North
D31		24410 HAWTHORNE BLV	EDR US Hist Cleaners	Lower	1098, 0.208, North
32	SOUTH TORRANCE DUMP	ROLLING HILLS ROAD A	SWF/LF	Lower	1473, 0.279, SE
33	CASSIDY-TORRANCE (DE	3300 NEWTON STREET	WMUDS/SWAT	Lower	1870, 0.354, East
34	DISPOSAL GARDENS AKA	WHIFFLE TREE LN	SWF/LF	Lower	1937, 0.367, ESE
35	PALOS VERDES LANDFIL	25706 HAWTHORNE BOUL	SWF/LF, NPDES, Cortese, CHMIRS, DEED, RESPONSE,	Higher	1938, 0.367, SSW
36	ULTIMATE CLEANERS	3525 PACIFIC COAST H	VCP, ENVIROSTOR	Lower	2097, 0.397, NE
37	DIGAS	3635 PACIFIC COAST H	LUST, HIST UST	Lower	2222, 0.421, NNE
E38	SHELL OIL (FORMER)	3744 PACIFIC COAST H	LUST, HIST UST	Lower	2246, 0.425, North
E39	SHELL OIL (FORMER)	3744 PACIFIC COAST H	LUST	Lower	2246, 0.425, North

Target Property Address: VIA VALMONTE TORRANCE, CA 90505

Click on Map ID to see full detail.

SITE NAME	ADDRESS	DATABASE ACRONYMS	RELATIVE ELEVATION	DIST (ft. & mi.) DIRECTION
AWTHORNE CANYON LAN	MOCCASIN LANE	SWF/LF, HIST CORTESE, RESPONSE, ENVIROSTOR	Higher	2471, 0.468, WSW
PALOS VERDES LANDFIL	26301 CRENSHAW BOULE	CA BOND EXP. PLAN	Higher	3813, 0.722, South
PALOS VERDES LANDFIL	26301 CRENSHAW BLVD	HIST Cal-Sites, SWF/LF, HIST CORTESE, SWRCY, LA	Higher	3813, 0.722, South
II SHEAR TECHNOLOGY	24225 GARNIER ST	NPDES, ENVIROSTOR	Lower	5228, 0.990, NE
PETER WEBER EQUESTRI	25401 CRENSHAW BOULE	VCP, ENVIROSTOR	Lower	5231, 0.991, ESE
- - - - -	AWTHORNE CANYON LAN ALOS VERDES LANDFIL ALOS VERDES LANDFIL I SHEAR TECHNOLOGY	AWTHORNE CANYON LANMOCCASIN LANEALOS VERDES LANDFIL26301 CRENSHAW BOULEALOS VERDES LANDFIL26301 CRENSHAW BLVDI SHEAR TECHNOLOGY24225 GARNIER ST	AWTHORNE CANYON LANMOCCASIN LANESWF/LF, HIST CORTESE, RESPONSE, ENVIROSTORALOS VERDES LANDFIL26301 CRENSHAW BOULECA BOND EXP. PLANALOS VERDES LANDFIL26301 CRENSHAW BLVDHIST Cal-Sites, SWF/LF, HIST CORTESE, SWRCY, LAI SHEAR TECHNOLOGY24225 GARNIER STNPDES, ENVIROSTOR	ITE NAMEADDRESSDATABASE ACRONYMSELEVATIONAWTHORNE CANYON LANMOCCASIN LANESWF/LF, HIST CORTESE, RESPONSE, ENVIROSTORHigherALOS VERDES LANDFIL26301 CRENSHAW BOULECA BOND EXP. PLANHigherALOS VERDES LANDFIL26301 CRENSHAW BLVDHIST Cal-Sites, SWF/LF, HIST CORTESE, SWRCY, LAHigherI SHEAR TECHNOLOGY24225 GARNIER STNPDES, ENVIROSTORLower

#### TARGET PROPERTY SEARCH RESULTS

The target property was not listed in any of the databases searched by EDR.

#### DATABASES WITH NO MAPPED SITES

No mapped sites were found in EDR's search of available ("reasonably ascertainable ") government records either on the target property or within the search radius around the target property for the following databases:

#### STANDARD ENVIRONMENTAL RECORDS

#### Federal NPL site list

NPL	National Priority List
	Proposed National Priority List Sites
NPL LIENS	Federal Superfund Liens

#### Federal Delisted NPL site list

Delisted NPL\_\_\_\_\_ National Priority List Deletions

#### Federal CERCLIS list

#### Federal CERCLIS NFRAP site List

CERC-NFRAP...... CERCLIS No Further Remedial Action Planned

#### Federal RCRA CORRACTS facilities list

CORRACTS..... Corrective Action Report

#### Federal RCRA non-CORRACTS TSD facilities list

RCRA-TSDF..... RCRA - Treatment, Storage and Disposal

#### Federal RCRA generators list

RCRA-LQG\_\_\_\_\_\_RCRA - Large Quantity Generators RCRA-CESQG\_\_\_\_\_\_RCRA - Conditionally Exempt Small Quantity Generator

#### Federal institutional controls / engineering controls registries

US ENG CONTROLS	Engineering Controls Sites List
US INST CONTROL	Sites with Institutional Controls
LUCIS	Land Use Control Information System

#### Federal ERNS list

ERNS\_\_\_\_\_ Emergency Response Notification System

### State and tribal leaking storage tank lists

SLIC\_\_\_\_\_ Statewide SLIC Cases INDIAN LUST\_\_\_\_\_ Leaking Underground Storage Tanks on Indian Land

#### State and tribal registered storage tank lists

AST	_ Aboveground Petroleum Storage Tank Facilities
	Underground Storage Tanks on Indian Land
	_ Underground Storage Tank Listing

#### State and tribal voluntary cleanup sites

INDIAN VCP..... Voluntary Cleanup Priority Listing

#### ADDITIONAL ENVIRONMENTAL RECORDS

#### Local Brownfield lists

US BROWNFIELDS..... A Listing of Brownfields Sites

#### Local Lists of Landfill / Solid Waste Disposal Sites

ODI	Open Dump Inventory
DEBRIS REGION 9	Torres Martinez Reservation Illegal Dump Site Locations
SWRCY	Recycler Database
HAULERS	Registered Waste Tire Haulers Listing
INDIAN ODI	. Report on the Status of Open Dumps on Indian Lands

#### Local Lists of Hazardous waste / Contaminated Sites

US CDL	Clandestine Drug Labs
	. School Property Evaluation Program
Toxic Pits	Toxic Pits Cleanup Act Sites
	San Gabriel Valley Areas of Concern
CDL	
	National Clandestine Laboratory Register

#### Local Land Records

LIENS 2	CERCLA Lien Information
LIENS	_ Environmental Liens Listing

#### **Records of Emergency Release Reports**

HMIRS	Hazardous Materials Information Reporting System
	California Hazardous Material Incident Report System
LDS	
MCS	Military Cleanup Sites Listing

SPILLS 90\_\_\_\_\_ SPILLS 90 data from FirstSearch

#### Other Ascertainable Records

DOT OPS.       Incident and Accident Data         DOD.       Department of Defense Sites         FUDS.       Formerly Used Defense Sites         CONSENT.       Superfund (CERCLA) Consent Decrees         ROD.       Records Of Decision         UMTRA.       Uranium Mill Tailings Sites         US MINES.       Mines Master Index File         TRIS.       Toxic Chemical Release Inventory System         TSCA.       FIFRA/TSCA Tracking System - FIFRA (Federal Insecticide, Fungicide, & Rodenticide Act/TSCA (Toxic Substances Control Act)         HIST FTTS.       FIFRA/TSCA Tracking System Administrative Case Listing         SSTS.       Section 7 Tracking System         NADS.       PCB Activity Database System         RADINFO.       Radiation Information Database         PINDS.       Facility Index System/Facility Registry System         RADINFO.       Radiation Information Tracking System         RADINFO.       Radiation Information Database         Facility Index System/Facility Registry System         RADINFO.       Radiation Information Tracking System         RADINFO.       Radiation Ind		Insident and Assident Data
FUDS       Formerfy Used Defense Sites         CONSENT       Superfund (CERCLA) Consent Decrees         ROD       Records Of Decision         UMTRA       Uranium Mill Tailings Sites         US MINES       Mines Master Index File         TRIS       Toxic Chemical Release Inventory System         TSCA       FIFRA/TSCA Tracking System - FIFRA (Federal Insecticide, Fungicide, & Rodenticide Act/TSCA (Troxic Substances Control Act)         HIST FTTS       FIFRA/TSCA Tracking System Section I Act)         STS       Section 7 Tracking System Administrative Case Listing SSTS         CIS       Integrated Compliance Information System         PADS       PCB Activity Database System         RADINFO       Radiation Information Database         FINDS       Facility Index System/Facility Registry System         RATS       RCRA Administrative Action Tracking System         RMP       Risk Management Plans         NPDES       NPDES Permits Listing         UIC       UIC Listing         CUPA Listings       CUPA Resources List         Notify 65       Proposition 65 Records         LA Co. Site Mitigation       Site Mitigation List         WIP       Well Investigation Program Case List         LOS ANGELES CO. HMS       HMS: Street Number List         <		
CONSENT.       Superfund (CERCLA) Consent Decrees         ROD       Records Of Decision         UMTRA.       Uranium Mill Tailings Sites         US MINES.       Mines Master Index File         TRIS.       Toxic Chemical Release Inventory System         TSCA.       Toxic Substances Control Act         FITTS.       FIFRA/TSCA Tracking System - FIFRA (Federal Insecticide, Fungicide, & Rodenticide Act//TSCA (Toxic Substances Control Act)         HIST FITS.       FIFRA/TSCA Tracking System Ministrative Case Listing         SSTS.       Section 7 Tracking System Ministrative Case Listing         PADS.       PCB Activity Database System         MLTS.       Material Licensing Tracking System         RADINFO.       Radiation Information Database         FINDS.       Facility Index System/Facility Registry System         RAATS.       RCRA Administrative Action Tracking System         RMP.       Risk Management Plans         NPDES.       NPDES Permits Listing         UIC.       UIC Listing         UIC Listing       UIC Listing         UPP.       Well Investigation Program Case List         LOS ANGELES CO. HMS.       HMS: Street Number List         ENF       Enforcement Action Listing         HAZNET.       Facolity and Manifest Data         <		
ROD.       Records Of Decision         UMTRA.       Uranium Mill Tailings Sites         US MINES.       Toxic Chemical Release Inventory System         TSCA.       Toxic Chemical Release Inventory System         TSCA.       Toxic Chemical Release Inventory System         FTTS.       FIFRA/TSCA Tracking Systems - FIFRA (Federal Insecticide, Fungicide, & Rodenticide Act)/TSCA (Toxic Substances Control Act)         HIST FTTS.       FIFRA/TSCA Tracking Systems Administrative Case Listing SSTS.         SSTS.       Section 7 Tracking System         PADS.       PCB Activity Database System         MLTS.       Material Licensing Tracking System         RADINFO.       Radiation Information Database         FINDS       Facility Index System/Facility Registry System         RAATS.       RCRA Administrative Action Tracking System         RAMP       Risk Management Plans         NPDES.       NPDES Permits Listing         UIC.       UIC Listing         CUPA Listings.       CUPA Resources List         Notify 65.       Proposition 65 Records         LA Co. Site Mitigation.       Site Mitigation List         WP.       Well Investigation Program Case List         LOS ANGELES CO. HMS.       HMS: Street Number List         ENF.       Enforcement Action Listing     <		
UMTRA.       Uranium Mill Tailings Sites         US MINES.       Mines Master Index File         TRIS.       Toxic Chemical Release Inventory System         TSCA.       Toxic Substances Control Act         FTTS.       FIFRA/TSCA Tracking System - FIFRA (Federal Insecticide, Fungicide, & Rodenticide Act)/TSCA (Toxic Substances Control Act)         HIST FTTS.       FIFRA/TSCA Tracking System Administrative Case Listing SSTS.         Section 7 Tracking System Administrative Case Listing SSTS.       Section 7 Tracking System         NLTS.       Material Licensing Tracking System         RADINFO.       Radiation Information Database         FINDS.       Facility Index System/Facility Registry System         RAATS.       RCRA Administrative Action Tracking System         RAMP       Risk Management Plans         NPDES.       NPDES Permits Listing         UIC.       UC Listing         CUPA Listings.       CUPA Resources List         Notify 65.       Proposition 65 Records         LA Co. Site Mitigation.       Street Number List         ENF.       Enforcement Action Listing         HAZNET.       Facility and Manifest Data         ENF.       Enforcement Action Listing         MVPL       Well Investigation for Remediation of Drycleaners Listing         WVD <td< td=""><td>CONSENT</td><td>_ Superrund (CERCLA) Consent Decrees</td></td<>	CONSENT	_ Superrund (CERCLA) Consent Decrees
US MINES       Mines Master Index File         TRIS.       Toxic Chemical Release Inventory System         TSCA.       Toxic Substances Control Act         FTTS       FIFRA/TSCA Tracking System - FIFRA (Federal Insecticide, Fungicide, & Rodenticide Act)         HIST FTTS       FIFRA/TSCA Tracking System Administrative Case Listing         SSTS.       Section 7 Tracking System         VISS.       Integrated Compliance Information System         PADS.       PCB Activity Database System         RATS.       Radiation Information Database         FINDS       Facility Index System/Facility Registry System         RAATS.       RCRA Administrative Action Tracking System         RAATS.       RCRA Administrative Action Tracking System         RAATS.       RCRA Administrative Action Tracking System         NPDES.       NPDES Permits Listing         UIC.       UIC Listing         CUPA Listings.       CUPA Resources List         Notify 65.       Proposition 65 Records         LA Co. Site Mitigation.       Stee Mitigation Itst         WIP       Well Investigation Program Case List         LOS ANGELES CO. HMS.       HMS: Street Number List         ENF.       Enforcement Action Listing         HAZNET       Facility and Manifest Data		
TRIS.       Toxic Chemical Release Inventory System         TSCA.       Toxic Substances Control Act         FTTS.       FIFRA/ TSCA Tracking System - FIFRA (Federal Insecticide, Fungicide, & Rodenticide Act)/TSCA (Toxic Substances Control Act)         HIST FTTS.       FIFRA/TSCA Tracking System Administrative Case Listing         SSTS.       Section 7 Tracking System Administrative Case Listing         PADS.       PCB Activity Database System         PADS.       PCB Activity Database System         RADINFO.       Radiation Information Database         FINDS.       Facility Index System/Facility Registry System         RAATS.       RCRA Administrative Action Tracking System         RATS.       RCRA Administrative Action Tracking System         RMP.       Risk Management Plans         NPDES.       NPDES Permits Listing         UIC.       UIC Listing         CUPA Listings.       CUPA Resources List         Notify 65.       Proposition 65 Records         LA Co. Site Mitigation.       Site Mitigation List         WIP.       Well Investigation Program Case List         LOS ANGELES CO. HMS.       HMIS's Street Number List         ENF.       Enforcement Action Listing         HAZNET.       Facility and Manifest Data         EMI.       Emissions Inventory Dat		
TSCA       Toxic Substances Control Act         FTTS       FIFRA/TSCA Tracking System > FIFRA (Federal Insecticide, Fungicide, & Rodenticide Act//TSCA (Toxic Substances Control Act)         HIST FTTS       FIFRA/TSCA Tracking Systems         SSTS       Section 7 Tracking Systems         ICIS       Integrated Compliance Information System         PADS       PCB Activity Database System         MLTS       Material Licensing Tracking Systems         RADINFO       Radiation Information Database         FINDS       Facility Index System/Facility Registry System         RAATS       RCRA Administrative Action Tracking System         RAP       Risk Management Plans         NPDES       NPDES Permits Listing         UIC       UIC Listing         CUPA Resources List       Notify 65         Proposition 65 Records       Los ANGELES CO. HMS         LOS ANGELES CO. HMS       HMS: Street Number List         ENF       Enforcement Action Listing         HZANE       Ensistons Inventory Data         INDIAN RESERV.       Indian Reservaitons         SCRD DRYCLEANERS       State Coalition for Remediation of Drycleaners Listing         WDS       Waste Discharge System         Financial Assurance       Financial Assurance Information Listing		
FTTS.       FIFRA/ TSCA Tracking System - FIFRA (Federal Insecticide, Fungicide, & Rodenticide Act)/TSCA (Toxic Substances Control Act)         HIST FTTS.       FIFRA/TSCA Tracking System Administrative Case Listing         SSTS.       Section 7 Tracking System Administrative Case Listing         PADS.       PCB Activity Database System         PADS.       PCB Activity Database System         RADINFO.       Radiation Information Database         FINDS.       Facility Index System/Facility Registry System         RAATS.       RCRA Administrative Action Tracking System         RAATS.       RCRA Administrative Action Tracking System         RIPES.       NPDES         UIC       UIC Listing         CUPA Listings.       CUPA Resources List         Notify 65.       Proposition 65 Records         LA Co. Site Mitigation List       Well Investigation Program Case List         US ANGELES CO. HMS.       HMS: Street Number List         ENF.       Enforcement Action Listing         HAZNET       Facility and Manifest Data         INDIAN RESERV.       Indian Reservations         SCRD DRYCLEANERS.       State Coalition for Remediation of Drycleaners Listing         WDS.       Waste Discharge System         Financial Assurance.       Financial Assurance Information Retrieval System Facility Subsystem <td></td> <td></td>		
Act)/TSCA (Toxic Substances Control Act)         HIST FTTS.       FIFRA/TSCA Tracking System Administrative Case Listing         SSTS.       Section 7 Tracking Systems         ICIS       Integrated Compliance Information System         PADS       PCB Activity Database System         MLTS.       Material Licensing Tracking System         RADINFO.       Radiation Information Database         FINDS       Facility Index System/Facility Registry System         RAATS.       RCRA Administrative Action Tracking System         RAMP       Risk Management Plans         NPDES       NPDES Permits Listing         UIC.       UIC Listing         CUPA Resources List       Notify 65.         Notify 65.       Proposition 65 Records         LA Co. Site Mitigation.       Site Mitigation Program Case List         LOS ANGELES CO. HMS.       HMS: Street Number List         ENF       Enforcement Action Listing         HAZINET.       Facility and Manifest Data         EMI       Emissions Inventory Data         INDIAN RESERV.       Indian Reservations         SCRD DRYCLEANERS.       State Coalition for Remediation of Drycleaners Listing         WDS       WDS       WE Discharzdous Waste Transporter Database         HWT       EnviroStor Permitte		
SSTS       Section 7 Tracking Systems         ICIS       Integrated Compliance Information System         PADS       PCB Activity Database System         RADINFO       Radiation Information Database         FINDS       Facility Index System/Facility Registry System         RAATS       RCRA Administrative Action Tracking System         RAMP       Risk Management Plans         NPDES       NPDES Permits Listing         UIC       UIC Listing         CUPA Listings       CUPA Resources List         Notify 65       Proposition 65 Records         LA Co. Site Mitigation       Site Mitigation Program Case List         LOS ANGELES CO. HMS       HMS: Street Number List         ENF       Enforcement Action Listing         HAZNET       Facility and Manifest Data         EMI       Emissions Inventory Data         INDIAN RESERV       Indian Reservations         SCRD DRYCLEANERS       State Coalition for Remediation of Drycleaners Listing         WDS       Waste Discharge System         Financial Assurance       Financial Assurance Information List	FTTS	FIFRA/ TSCA Tracking System - FIFRA (Federal Insecticide, Fungicide, & Rodenticide
SSTS       Section 7 Tracking Systems         ICIS       Integrated Compliance Information System         PADS       PCB Activity Database System         RADINFO       Radiation Information Database         FINDS       Facility Index System/Facility Registry System         RAATS       RCRA Administrative Action Tracking System         RAMP       Risk Management Plans         NPDES       NPDES Permits Listing         UIC       UIC Listing         CUPA Listings       CUPA Resources List         Notify 65       Proposition 65 Records         LA Co. Site Mitigation       Site Mitigation Program Case List         LOS ANGELES CO. HMS       HMS: Street Number List         ENF       Enforcement Action Listing         HAZNET       Facility and Manifest Data         EMI       Emissions Inventory Data         INDIAN RESERV       Indian Reservations         SCRD DRYCLEANERS       State Coalition for Remediation of Drycleaners Listing         WDS       Waste Discharge System         Financial Assurance       Financial Assurance Information List		Act)/TSCA (Toxic Substances Control Act)
SSTS       Section 7 Tracking Systems         ICIS       Integrated Compliance Information System         PADS       PCB Activity Database System         RADINFO       Radiation Information Database         FINDS       Facility Index System/Facility Registry System         RAATS       RCRA Administrative Action Tracking System         RAMP       Risk Management Plans         NPDES       NPDES Permits Listing         UIC       UIC Listing         CUPA Listings       CUPA Resources List         Notify 65       Proposition 65 Records         LA Co. Site Mitigation       Site Mitigation Program Case List         LOS ANGELES CO. HMS       HMS: Street Number List         ENF       Enforcement Action Listing         HAZNET       Facility and Manifest Data         EMI       Emissions Inventory Data         INDIAN RESERV       Indian Reservations         SCRD DRYCLEANERS       State Coalition for Remediation of Drycleaners Listing         WDS       Waste Discharge System         Financial Assurance       Financial Assurance Information List	HIST FTTS	_ FIFRA/TSCA Tracking System Administrative Case Listing
Integrated Compliance Information System         PADS       PCB Activity Database System         PADS       Retrial Licensing Tracking System         RADINFO       Radiation Information Database         FINDS       Facility Index System/Facility Registry System         RAATS       RORA Administrative Action Tracking System         RMP       Risk Management Plans         NPDES       NPDES Permits Listing         UIC       UIC Listing         CUPA Listings       CUPA Resources List         Notify 65       Proposition 65 Records         LA Co. Site Mitigation       Site Mitigation Program Case List         LOS ANGELES CO. HMS       HMS: Street Number List         ENF       Enforcement Action Listing         HAZNET       Facility and Manifest Data         EMI       Emissions Inventory Data         INDIAN RESERV       Indian Reservations         SCRD DRYCLEANERS       State Coalition for Remediation of Drycleaners Listing         WDS       Waste Discharge System         Financial Assurance       Financial Assurance Information Listing         FROC       Coeffield Processors Database         HWT       Registered Hazardous Waste Transporter Database         HWP       EnviroStor Permitted Facilities Listing	SSTS	_ Section 7 Tracking Systems
PADS       PCB Activity Database System         MLTS       Material Licensing Tracking System         RADINFO       Radiation Information Database         FINDS       Facility Index System/Facility Registry System         RAATS       RCRA Administrative Action Tracking System         RAMP       Risk Management Plans         NPDES       NPDES Permits Listing         UIC       UIC Listing         CUPA Listings       CUPA Resources List         Notify 65       Proposition 65 Records         LA Co. Site Mitigation       Site Mitigation Program Case List         LOS ANGELES CO. HMS       HMS: Street Number List         ENF       Enforcement Action Listing         HAZNET       Facility and Manifest Data         EMI       Emissions Inventory Data         INDIAN RESERV       Indian Reservations         SCRD DRYCLEANERS       State Coalition for Remediation of Drycleaners Listing         WDS       Waste Discharge System         Financial Assurance       Financial Assurance Information Listing         PROC       Certified Processors Database         HWT       Registered Hazardous Waste Transporter Database         HWP       EnviroStor Permitted Facilities Listing         MMMP       Lead Smelter Sites		
MLTS.       Material Licensing Tracking System         RADINFO.       Radiation Information Database         FINDS.       Facility Index System/Facility Registry System         RAATS.       RCRA Administrative Action Tracking System         RMP.       Risk Management Plans         NPDES.       NPDES Permits Listing         UIC.       UIC Listing         CUPA Listings.       CUPA Resources List         Notify 65.       Proposition 65 Records         LA Co. Site Mitigation.       Site Mitigation Program Case List         UOS ANGELES CO. HMS.       HMS: Street Number List         ENF.       Enforcement Action Listing         HAZNET.       Facility and Manifest Data         INDIAN RESERV.       Indian Reservations         SCRD DRYCLEANERS.       State Coalition for Remediation of Drycleaners Listing         WDS.       Waste Discharge System         Financial Assurance.       Financial Assurance Information Listing         PROC.       Certified Processors Database         HWT.       Registered Hazardous Waste Transporter Database         HWP.       EnviroStor Permitted Facilities Listing         MWMP.       Medical Waste Management Program Listing         LEAD SMELTERS.       Lead Smelter Sites         US AIRS.       Aero		
RADINFO.       Radiation Information Database         FINDS.       Facility Index System/Facility Registry System         RAATS.       RCRA Administrative Action Tracking System         RMP.       Risk Management Plans         NPDES.       NPDES Permits Listing         UIC       UIC Listing         CUPA Listings.       CUPA Resources List         Notify 65.       Proposition 65 Records         LA Co. Site Mitigation.       Site Mitigation List         WIP.       Well Investigation Program Case List         LOS ANCELES CO. HMS.       HMS: Street Number List         ENF.       Enforcement Action Listing         HAZNET.       Facility and Manifest Data         EMI.       Emissions Inventory Data         INDIAN RESERV.       Indian Reservations         SCRD DRYCLEANERS.       State Coalition for Remediation of Drycleaners Listing         WDS.       Waste Discharge System         Financial Assurance.       Financial Assurance Information Listing         PROC.       Certified Processors Database         HWT.       Registered Hazardous Waste Transporter Database         HWP.       EnviroStor Permitted Facilities Listing         MWMP.       EnviroStor Permitted Facilities Listing         MWMP.       EPA WATCH LIST		
FINDS       Facility Index System/Facility Registry System         RAATS       RCRA Administrative Action Tracking System         RMP       Risk Management Plans         NPDES       NPDES Permits Listing         UIC       UIC Listing         CUPA Listings       CUPA Resources List         Notify 65       Proposition 65 Records         LA Co. Site Mitigation       Site Mitigation Program Case List         LOS ANGELES CO. HMS       HMS: Street Number List         ENF       Enforcement Action Listing         HAZNET       Facility and Manifest Data         EMI       Emissions Inventory Data         INDIAN RESERV       Indian Reservations         SCRD DRYCLEANERS       State Coalition for Remediation of Drycleaners Listing         WDS       Waste Discharge System         Financial Assurance       Financial Assurance Information Listing         PROC       Certified Processors Database         HWY       Registered Hazardous Waste Transporter Database         HWP       EnviroStor Permitted Facilities Listing         MWMP       Medical Waste Management Program Listing         LEAD SMELTERS       Lead Smelter Sites         US AIRS       Aerometric Information Retrieval System Facility Subsystem         EPA WATCH LIST       EPA		Radiation Information Database
RAATS       RCRA Administrative Action Tracking System         RMP       Risk Management Plans         NPDES       NPDES Permits Listing         UIC       UIC Listing         CUPA Listings       CUPA Resources List         Notify 65       Proposition 65 Records         LA Co. Site Mitigation       Site Mitigation List         WIP       Well Investigation Program Case List         LOS ANGELES CO. HMS       HMS: Street Number List         ENF       Enforcement Action Listing         HAZNET       Facility and Manifest Data         EMI       Emissions Inventory Data         INDIAN RESERV       Indian Reservations         SCRD DRYCLEANERS       State Coalition for Remediation of Drycleaners Listing         WDS       Waste Discharge System         Financial Assurance       Financial Assurance Information Listing         PROC       Certified Processors Database         HWT       Registered Hazardous Waste Transporter Database         HWP       EnviroStor Permitted Facilities Listing         MWMP       Medical Waste Management Program Listing         LEAD SMELTERS       Lead Smelter Sites         US AIRS       Aerometric Information Retrieval System Facility Subsystem         EPA WATCH LIST       EPA WATCH LIST <td></td> <td></td>		
RMP       Risk Management Plans         NPDES       NPDES Permits Listing         UIC       UIC Listing         CUPA Listings       CUPA Resources List         Notify 65       Proposition 65 Records         LA Co. Site Mitigation       Site Mitigation List         WIP       Well Investigation Program Case List         LOS ANGELES CO. HMS       HMS: Street Number List         ENF       Enforcement Action Listing         HAZNET       Facility and Manifest Data         EMI       Emissions Inventory Data         INDIAN RESERV       Indian Reservations         SCRD DRYCLEANERS       State Coalition for Remediation of Drycleaners Listing         WDS       Waste Discharge System         Financial Assurance       Financial Assurance Information Listing         PROC       Certified Processors Database         HWP       EnviroStor Permitted Facilities Listing         MWMP       Medical Waste Management Program Listing         LEAD SMELTERS       Lead Smelter Sites         US AIRS       Aerometric Information Retrieval System Facility Subsystem         EPA WATCH LIST       EPA WATCH LIST         US FIN ASSUR       Financial Assurance Information         COAL ASH EPA       Coal Combustion Residues Surface Impoundments List		PCPA Administrative Action Tracking System
NPDES.       NPDES Permits Listing         UIC.       UIC Listing         CUPA Listings.       CUPA Resources List         Notify 65.       Proposition 65 Records         LA Co. Site Mitigation.       Site Mitigation List         WIP.       Well Investigation Program Case List         LOS ANGELES CO. HMS.       HMS: Street Number List         ENF.       Enforcement Action Listing         HAZNET.       Facility and Manifest Data         EMI.       Emissions Inventory Data         INDIAN RESERV.       Indian Reservations         SCRD DRYCLEANERS.       State Coalition for Remediation of Drycleaners Listing         WDS.       Waste Discharge System         Financial Assurance.       Financial Assurance Information Listing         PROC.       Certified Processors Database         HWT.       Registered Hazardous Waste Transporter Database         HWP.       EnviroStor Permitted Facilities Listing         MWMP.       Lead Smelter Sites         US AIRS.       Aerometric Information Retrieval System Facility Subsystem         EPA WATCH LIST       EPA WATCH LIST		
UICUIC ListingCUPA ListingsCUPA Resources ListNotify 65Proposition 65 RecordsLA Co. Site MitigationSite Mitigation ListWIPWell Investigation Program Case ListLOS ANGELES CO. HMSHMS: Street Number ListENFEnforcement Action ListingHAZNETFacility and Manifest DataEMIEmissions Inventory DataINDIAN RESERVIndian ReservationsSCRD DRYCLEANERSState Coalition for Remediation of Drycleaners ListingWDSWaste Discharge SystemFinancial AssuranceFinancial Assurance Information ListingPROCCertified Processors DatabaseHWTRegistered Hazardous Waste Transporter DatabaseHWPMedical Waste Management Program ListingLEAD SMELTERSLead Smelter SitesUS AIRSAerometric Information Retrieval System Facility SubsystemEPA WATCH LISTEPA WATCH LISTUS FIN ASSURFinancial Assurance InformationCOAL ASH EPACoal Combustion Residues Surface Impoundments ListPCB TRANSFORMERPCB Transformer Registration DatabaseCOAL ASH DOESteam-Electric Plant Operation Data2020 COR ACTION2020 Corrective Action Program ListPRPPotentially Responsible Parties		
CUPA Listings.       CUPA Resources List         Notify 65.       Proposition 65 Records         LA Co. Site Mitigation       Site Mitigation List         WIP.       Well Investigation Program Case List         LOS ANGELES CO. HMS.       HMS: Street Number List         ENF.       Enforcement Action Listing         HAZNET.       Facility and Manifest Data         EMI.       Emissions Inventory Data         INDIAN RESERV.       Indian Reservations         SCRD DRYCLEANERS.       State Coalition for Remediation of Drycleaners Listing         WDS.       Waste Discharge System         Financial Assurance.       Financial Assurance Information Listing         PROC.       Certified Processors Database         HWT.       Registered Hazardous Waste Transporter Database         HWP.       EnviroStor Permitted Facilities Listing         MWMP.       Medical Waste Management Program Listing         LEAD SMELTERS.       Lead Smelter Sites         US FIN ASSUR.       Financial Assurance Information Retrieval System Facility Subsystem         EPA WATCH LIST       EPA WATCH LIST         US FIN ASSUR.       Financial Assurance Information         COAL ASH EPA.       Coal Combustion Residues Surface Impoundments List         PCB TRANSFORMER.       PCB Transformer Regist		
Notify 65.Proposition 65 RecordsLA Co. Site Mitigation.Site Mitigation ListWIP.Well Investigation Program Case ListLOS ANGELES CO. HMS.HMS: Street Number ListENF.Enforcement Action ListingHAZNET.Facility and Manifest DataEMI.Emissions Inventory DataINDIAN RESERV.Indian ReservationsSCRD DRYCLEANERS.State Coalition for Remediation of Drycleaners ListingWDS.Waste Discharge SystemFinancial Assurance.Financial Assurance Information ListingPROC.Certified Processors DatabaseHWP.Registered Hazardous Waste Transporter DatabaseHWP.Medical Waste Management Program ListingMWMP.Medical Waste Management Program ListingLEAD SMELTERS.Lead Smelter SitesUS AIRS.Aerometric Information Retrieval System Facility SubsystemEPA WATCH LIST.EPA WATCH LISTUS FIN ASSUR.Financial Assurance InformationCOAL ASH EPA.Coal Combustion Residues Surface Impoundments ListPCB TRANSFORMER.PCB Transformer Registration DatabaseCOAL ASH EPA.Coal Corrective Action Program ListPRP.Potentially Responsible Parties		
LA Co. Site Mitigation       Site Mitigation List         WIP       Well Investigation Program Case List         LOS ANGELES CO. HMS       HMS: Street Number List         ENF       Enforcement Action Listing         HAZNET       Facility and Manifest Data         EMI       Emissions Inventory Data         INDIAN RESERV       Indian Reservations         SCRD DYCLEANERS       State Coalition for Remediation of Drycleaners Listing         WDS       Waste Discharge System         Financial Assurance       Financial Assurance Information Listing         PROC       Certified Processors Database         HWT       Registered Hazardous Waste Transporter Database         HWP       EnviroStor Permitted Facilities Listing         MWMP       Medical Waste Management Program Listing         LEAD SMELTERS       Lead Smelter Sites         US AIRS       Aerometric Information Retrieval System Facility Subsystem         EPA WATCH LIST       EPA WATCH LIST         US FIN ASSUR       Financial Assurance Information         COAL ASH EPA       Coal Combustion Residues Surface Impoundments List         PCB TRANSFORMER       PCB Transformer Registration Database         COAL ASH EPA       Coal Cornective Action Program List         PCB       Steam-Electric Plant Operation Da	CUPA Listings	
WIPWell Investigation Program Case ListLOS ANGELES CO. HMS.HMS: Street Number ListENFEnforcement Action ListingHAZNETFacility and Manifest DataEMLEmissions Inventory DataINDIAN RESERVIndian ReservationsSCRD DRYCLEANERSState Coalition for Remediation of Drycleaners ListingWDSWaste Discharge SystemFinancial AssuranceFinancial Assurance Information ListingPROCCertified Processors DatabaseHWTRegistered Hazardous Waste Transporter DatabaseHWPEnviroStor Permitted Facilities ListingMWMPMedical Waste Management Program ListingLEAD SMELTERSLead Smelter SitesUS AIRSAerometric Information Retrieval System Facility SubsystemEPA WATCH LISTEPA WATCH LISTUS FIN ASSURFinancial Assurance InformationCOAL ASH EPACoal Combustion Residues Unface Impoundments ListPCB TRANSFORMERPCB Transformer Registration DatabaseCOAL ASH DOESteam-Electric Plant Operation Data2020 COR ACTION2020 Corrective Action Program ListPRPPotentially Responsible Parties	Notify 65	Proposition 65 Records
LOS ANGELES CO. HMS.HMS: Street Number ListENF.Enforcement Action ListingHAZNET.Facility and Manifest DataEMI.Emissions Inventory DataINDIAN RESERV.Indian ReservationsSCRD DRYCLEANERS.State Coalition for Remediation of Drycleaners ListingWDS.Waste Discharge SystemFinancial Assurance.Financial Assurance Information ListingPROC.Certified Processors DatabaseHWT.Registered Hazardous Waste Transporter DatabaseHWP.EnviroStor Permitted Facilities ListingMWMP.Medical Waste Management Program ListingLEAD SMELTERS.Lead Smelter SitesUS AIRS.Aerometric Information Retrieval System Facility SubsystemEPA WATCH LIST.EPA WATCH LISTUS FIN ASSURFinancial Assurance InformationCOAL ASH EPA.Coal Combustion Residues Surface Impoundments ListPCB Transformer Registration DatabaseCOAL ASH DOE.Steam-Electric Plant Operation Data2020 Corrective Action Program ListPRP.Potentially Responsible Parties		
ENFEnforcement Action ListingHAZNETFacility and Manifest DataEMIEmissions Inventory DataINDIAN RESERVIndian ReservationsSCRD DRYCLEANERSState Coalition for Remediation of Drycleaners ListingWDS		
HAZNETFacility and Manifest DataEMIEmissions Inventory DataINDIAN RESERVIndian ReservationsSCRD DRYCLEANERSState Coalition for Remediation of Drycleaners ListingWDSWaste Discharge SystemFinancial AssuranceFinancial Assurance Information ListingPROCCertified Processors DatabaseHWTRegistered Hazardous Waste Transporter DatabaseHWPEnviroStor Permitted Facilities ListingMWMPMedical Waste Management Program ListingLEAD SMELTERSLead Smelter SitesUS AIRSAerometric Information Retrieval System Facility SubsystemEPA WATCH LISTEPA WATCH LISTUS FIN ASSURFinancial Assurance InformationCOAL ASH EPACoal Combustion Residues Surface Impoundments ListPCB TRANSFORMERPCB Transformer Registration DatabaseCOAL ASH DOESteam-Electric Plant Operation Data2020 COR ACTION2020 Corrective Action Program ListPRPPotentially Responsible Parties		
EMI.       Emissions Inventory Data         INDIAN RESERV.       Indian Reservations         SCRD DRYCLEANERS.       State Coalition for Remediation of Drycleaners Listing         WDS.       Waste Discharge System         Financial Assurance.       Financial Assurance Information Listing         PROC.       Certified Processors Database         HWT.       Registered Hazardous Waste Transporter Database         HWP.       EnviroStor Permitted Facilities Listing         MWMP.       Medical Waste Management Program Listing         LEAD SMELTERS.       Lead Smelter Sites         US AIRS.       Aerometric Information Retrieval System Facility Subsystem         EPA WATCH LIST.       EPA WATCH LIST         US FIN ASSUR       Financial Assurance Information         COAL ASH EPA.       Coal Combustion Residues Surface Impoundments List         PCB TRANSFORMER.       PCB Transformer Registration Database         COAL ASH DOE.       Steam-Electric Plant Operation Data         2020 COR ACTION.       2020 Corrective Action Program List         PRP.       Potentially Responsible Parties		
INDIAN RESERV.Indian ReservationsSCRD DRYCLEANERS.State Coalition for Remediation of Drycleaners ListingWDS.Waste Discharge SystemFinancial Assurance.Financial Assurance Information ListingPROC.Certified Processors DatabaseHWT.Registered Hazardous Waste Transporter DatabaseHWP.EnviroStor Permitted Facilities ListingMWMP.Medical Waste Management Program ListingLEAD SMELTERS.Lead Smelter SitesUS AIRS.Aerometric Information Retrieval System Facility SubsystemEPA WATCH LIST.Financial Assurance InformationCOAL ASH EPA.Coal Combustion Residues Surface Impoundments ListPCB TRANSFORMER.PCB Transformer Registration DatabaseCOAL ASH DOE.Steam-Electric Plant Operation Data2020 COR ACTION.2020 Corrective Action Program ListPRP.Potentially Responsible Parties		
SCRD DRYCLEANERS.State Coalition for Remediation of Drycleaners ListingWDS.Waste Discharge SystemFinancial Assurance.Financial Assurance Information ListingPROC.Certified Processors DatabaseHWT.Registered Hazardous Waste Transporter DatabaseHWP.EnviroStor Permitted Facilities ListingMWMP.Medical Waste Management Program ListingLEAD SMELTERS.Lead Smelter SitesUS AIRS.Aerometric Information Retrieval System Facility SubsystemEPA WATCH LIST.EPA WATCH LISTUS FIN ASSUR.Financial Assurance InformationCOAL ASH EPA.Coal Combustion Residues Surface Impoundments ListPCB TRANSFORMER.PCB Transformer Registration DatabaseCOAL ASH DOE.Steam-Electric Plant Operation Data2020 COR ACTION.2020 Corrective Action Program ListPRP.Potentially Responsible Parties	EMI	_ Emissions Inventory Data
WDS.Waste Discharge SystemFinancial AssuranceFinancial Assurance Information ListingPROC.Certified Processors DatabaseHWT.Registered Hazardous Waste Transporter DatabaseHWP.EnviroStor Permitted Facilities ListingMWMP.Medical Waste Management Program ListingLEAD SMELTERS.Lead Smelter SitesUS AIRS.Aerometric Information Retrieval System Facility SubsystemEPA WATCH LIST.EPA WATCH LISTUS FIN ASSUR.Financial Assurance InformationCOAL ASH EPA.Coal Combustion Residues Surface Impoundments ListPCB TRANSFORMER.PCB Transformer Registration DatabaseCOAL ASH DOE.Steam-Electric Plant Operation Data2020 COR ACTION.2020 Corrective Action Program ListPRP.Potentially Responsible Parties	INDIAN RESERV	Indian Reservations
Financial AssuranceFinancial Assurance Information ListingPROCCertified Processors DatabaseHWTRegistered Hazardous Waste Transporter DatabaseHWPEnviroStor Permitted Facilities ListingMWMPMedical Waste Management Program ListingLEAD SMELTERSLead Smelter SitesUS AIRSAerometric Information Retrieval System Facility SubsystemEPA WATCH LISTEPA WATCH LISTUS FIN ASSURFinancial Assurance InformationCOAL ASH EPACoal Combustion Residues Surface Impoundments ListPCB TRANSFORMERPCB Transformer Registration DatabaseCOAL ASH DOESteam-Electric Plant Operation Data2020 COR ACTION2020 Corrective Action Program ListPRPPotentially Responsible Parties	SCRD DRYCLEANERS	. State Coalition for Remediation of Drycleaners Listing
Financial AssuranceFinancial Assurance Information ListingPROCCertified Processors DatabaseHWTRegistered Hazardous Waste Transporter DatabaseHWPEnviroStor Permitted Facilities ListingMWMPMedical Waste Management Program ListingLEAD SMELTERSLead Smelter SitesUS AIRSAerometric Information Retrieval System Facility SubsystemEPA WATCH LISTEPA WATCH LISTUS FIN ASSURFinancial Assurance InformationCOAL ASH EPACoal Combustion Residues Surface Impoundments ListPCB TRANSFORMERPCB Transformer Registration DatabaseCOAL ASH DOESteam-Electric Plant Operation Data2020 COR ACTION2020 Corrective Action Program ListPRPPotentially Responsible Parties	WDS	Waste Discharge System
PROCCertified Processors DatabaseHWTRegistered Hazardous Waste Transporter DatabaseHWPEnviroStor Permitted Facilities ListingMWMPMedical Waste Management Program ListingLEAD SMELTERSLead Smelter SitesUS AIRSAerometric Information Retrieval System Facility SubsystemEPA WATCH LISTEPA WATCH LISTUS FIN ASSURFinancial Assurance InformationCOAL ASH EPACoal Combustion Residues Surface Impoundments ListPCB TRANSFORMERPCB Transformer Registration DatabaseCOAL ASH DOESteam-Electric Plant Operation Data2020 COR ACTION2020 Corrective Action Program ListPRPPotentially Responsible Parties	Financial Assurance	Financial Assurance Information Listing
HWTRegistered Hazardous Waste Transporter DatabaseHWPEnviroStor Permitted Facilities ListingMWMPMedical Waste Management Program ListingLEAD SMELTERSLead Smelter SitesUS AIRSAerometric Information Retrieval System Facility SubsystemEPA WATCH LISTEPA WATCH LISTUS FIN ASSURFinancial Assurance InformationCOAL ASH EPACoal Combustion Residues Surface Impoundments ListPCB TRANSFORMERPCB Transformer Registration DatabaseCOAL ASH DOESteam-Electric Plant Operation Data2020 COR ACTION2020 Corrective Action Program ListPRPPotentially Responsible Parties	PROC	Certified Processors Database
HWPEnviroStor Permitted Facilities ListingMWMPMedical Waste Management Program ListingLEAD SMELTERSLead Smelter SitesUS AIRSAerometric Information Retrieval System Facility SubsystemEPA WATCH LISTEPA WATCH LISTUS FIN ASSURFinancial Assurance InformationCOAL ASH EPACoal Combustion Residues Surface Impoundments ListPCB TRANSFORMERPCB Transformer Registration DatabaseCOAL ASH DOESteam-Electric Plant Operation Data2020 COR ACTION2020 Corrective Action Program ListPRPPotentially Responsible Parties		
MWMP       Medical Waste Management Program Listing         LEAD SMELTERS       Lead Smelter Sites         US AIRS       Aerometric Information Retrieval System Facility Subsystem         EPA WATCH LIST       EPA WATCH LIST         US FIN ASSUR       Financial Assurance Information         COAL ASH EPA       Coal Combustion Residues Surface Impoundments List         PCB TRANSFORMER       PCB Transformer Registration Database         COAL ASH DOE       Steam-Electric Plant Operation Data         2020 COR ACTION       2020 Corrective Action Program List         PRP       Potentially Responsible Parties	HWP	EnviroStor Permitted Facilities Listing
LEAD SMELTERS.       Lead Smelter Sites         US AIRS.       Aerometric Information Retrieval System Facility Subsystem         EPA WATCH LIST.       EPA WATCH LIST         US FIN ASSUR.       Financial Assurance Information         COAL ASH EPA.       Coal Combustion Residues Surface Impoundments List         PCB TRANSFORMER.       PCB Transformer Registration Database         COAL ASH DOE.       Steam-Electric Plant Operation Data         2020 COR ACTION.       2020 Corrective Action Program List         PRP.       Potentially Responsible Parties	MW/MP	Medical Waste Management Program Listing
US AIRS       Aerometric Information Retrieval System Facility Subsystem         EPA WATCH LIST       EPA WATCH LIST         US FIN ASSUR       Financial Assurance Information         COAL ASH EPA       Coal Combustion Residues Surface Impoundments List         PCB TRANSFORMER       PCB Transformer Registration Database         COAL ASH DOE       Steam-Electric Plant Operation Data         2020 COR ACTION       2020 Corrective Action Program List         PRP       Potentially Responsible Parties	LEAD SMELTERS	Lead Smelter Sites
EPA WATCH LIST       EPA WATCH LIST         US FIN ASSUR       Financial Assurance Information         COAL ASH EPA       Coal Combustion Residues Surface Impoundments List         PCB TRANSFORMER       PCB Transformer Registration Database         COAL ASH DOE       Steam-Electric Plant Operation Data         2020 COR ACTION       2020 Corrective Action Program List         PRP       Potentially Responsible Parties		
US FIN ASSUR Financial Assurance Information COAL ASH EPA Coal Combustion Residues Surface Impoundments List PCB TRANSFORMER PCB Transformer Registration Database COAL ASH DOE Steam-Electric Plant Operation Data 2020 COR ACTION 2020 Corrective Action Program List PRP Potentially Responsible Parties		
COAL ASH EPA       Coal Combustion Residues Surface Impoundments List         PCB TRANSFORMER       PCB Transformer Registration Database         COAL ASH DOE       Steam-Electric Plant Operation Data         2020 COR ACTION       2020 Corrective Action Program List         PRP       Potentially Responsible Parties		Einancial Accurance Information
PCB TRANSFORMER PCB Transformer Registration Database COAL ASH DOE Steam-Electric Plant Operation Data 2020 COR ACTION 2020 Corrective Action Program List PRP Potentially Responsible Parties		Financial Assulation Desidues Surface Impoundments List
COAL ASH DOE		
2020 COR ACTION		
PRPPotentially Responsible Parties		Steam-Electric Plant Operation Data
		Potentially Responsible Parties

#### EDR HIGH RISK HISTORICAL RECORDS

#### EDR Exclusive Records

EDR MGP..... EDR Proprietary Manufactured Gas Plants

#### EDR RECOVERED GOVERNMENT ARCHIVES

#### **Exclusive Recovered Govt. Archives**

#### SURROUNDING SITES: SEARCH RESULTS

Surrounding sites were identified in the following databases.

Elevations have been determined from the USGS Digital Elevation Model and should be evaluated on a relative (not an absolute) basis. Relative elevation information between sites of close proximity should be field verified. Sites with an elevation equal to or higher than the target property have been differentiated below from sites with an elevation lower than the target property.

Page numbers and map identification numbers refer to the EDR Radius Map report where detailed data on individual sites can be reviewed.

Sites listed in **bold italics** are in multiple databases.

Unmappable (orphan) sites are not considered in the foregoing analysis.

#### STANDARD ENVIRONMENTAL RECORDS

#### Federal RCRA generators list

RCRA-SQG: RCRAInfo is EPA's comprehensive information system, providing access to data supporting the Resource Conservation and Recovery Act (RCRA) of 1976 and the Hazardous and Solid Waste Amendments (HSWA) of 1984. The database includes selective information on sites which generate, transport, store, treat and/or dispose of hazardous waste as defined by the Resource Conservation and Recovery Act (RCRA). Small quantity generators (SQGs) generate between 100 kg and 1,000 kg of hazardous waste per month.

A review of the RCRA-SQG list, as provided by EDR, and dated 03/10/2015 has revealed that there are 3 RCRA-SQG sites within approximately 0.25 miles of the target property.

Lower Elevation	Address	Direction / Distance	Map ID	Page
SOUTH BAY AUTO CARE	25535 HAWTHORNE BLVD	SSE 0 - 1/8 (0.030 mi.)	A3	14
ALS JAGUAR INC	3735 NEWTON	NNE 0 - 1/8 (0.079 mi.)	B15	31
WALTERIA CLEANERS	24410 HAWTHORNE BLVD	N 1/8 - 1/4 (0.208 mi.)	D30	40

#### State- and tribal - equivalent NPL

RESPONSE: Identifies confirmed release sites where DTSC is involved in remediation, either in a lead or oversight capacity. These confirmed release sites are generally high-priority and high potential risk.

A review of the RESPONSE list, as provided by EDR, and dated 05/04/2015 has revealed that there are 2 RESPONSE sites within approximately 1 mile of the target property.

Equal/Higher Elevation	Address	Direction / Distance	Map ID	Page
PALOS VERDES LANDFIL	25706 HAWTHORNE BOUL	SSW 1/4 - 1/2 (0.367 mi.)	35	48
Status: Certified / Operation & Mainter	nance			
Facility Id: 19490181				

#### **Equal/Higher Elevation**

Address

 Direction / Distance
 Map ID
 Page

 WSW 1/4 - 1/2 (0.468 mi.)
 40
 99

HAWTHORNE CANYON LAN Status: No Further Action Facility Id: 19490231 MOCCASIN LANE

#### State- and tribal - equivalent CERCLIS

ENVIROSTOR: The Department of Toxic Substances Control's (DTSC's) Site Mitigation and Brownfields Reuse Program's (SMBRP's) EnviroStor database identifes sites that have known contamination or sites for which there may be reasons to investigate further. The database includes the following site types: Federal Superfund sites (National Priorities List (NPL)); State Response, including Military Facilities and State Superfund; Voluntary Cleanup; and School sites. EnviroStor provides similar information to the information that was available in CalSites, and provides additional site information, including, but not limited to, identification of formerly-contaminated properties that have been released for reuse, properties where environmental deed restrictions have been recorded to prevent inappropriate land uses, and risk characterization information that is used to assess potential impacts to public health and the environment at contaminated sites.

A review of the ENVIROSTOR list, as provided by EDR, and dated 05/04/2015 has revealed that there are 5 ENVIROSTOR sites within approximately 1 mile of the target property.

Equal/Higher Elevation	Address	Direction / Distance	Map ID	Page
PALOS VERDES LANDFIL Facility Id: 19490181 Status: Certified / Operation & Main	25706 HAWTHORNE BOUL	SSW 1/4 - 1/2 (0.367 mi.)	35	48
HAWTHORNE CANYON LAN Facility Id: 19490231 Status: No Further Action	MOCCASIN LANE	WSW 1/4 - 1/2 (0.468 mi.)	40	99
Lower Elevation	Address	Direction / Distance	Map ID	Page
ULTIMATE CLEANERS Facility Id: 19720017 Status: No Further Action	3525 PACIFIC COAST H	NE 1/4 - 1/2 (0.397 mi.)	36	91
HI SHEAR TECHNOLOGY Facility Id: 71002174 Status: Refer: Other Agency	24225 GARNIER ST	NE 1/2 - 1 (0.990 mi.)	43	116
<b>PETER WEBER EQUESTRI</b> Facility Id: 60001629 Status: Active	25401 CRENSHAW BOULE	ESE 1/2 - 1 (0.991 mi.)	44	122

#### State and tribal landfill and/or solid waste disposal site lists

SWF/LF: The Solid Waste Facilities/Landfill Sites records typically contain an inventory of solid waste disposal facilities or landfills in a particular state. The data come from the Integrated Waste Management Board's Solid Waste Information System (SWIS) database.

A review of the SWF/LF list, as provided by EDR, and dated 05/18/2015 has revealed that there are 4

SWF/LF sites within approximately 0.5 miles of the target property.

Equal/Higher Elevation	Address	Direction / Distance	Map ID	Page
PALOS VERDES LANDFIL Status: Closed Site ID: 1998	25706 HAWTHORNE BOUL	SSW 1/4 - 1/2 (0.367 mi.)	35	48
HAWTHORNE CANYON LAN Regulation Status: Unpermitted Operational Status: Closed Facility ID: 19-AE-0005	MOCCASIN LANE	WSW 1/4 - 1/2 (0.468 mi.)	40	99
Lower Elevation	Address	Direction / Distance	Map ID	Page
SOUTH TORRANCE DUMP Status: Closed Site ID: 2218	ROLLING HILLS ROAD A	SE 1/4 - 1/2 (0.279 mi.)	32	46
DISPOSAL GARDENS AKA Regulation Status: Pre-regulations	WHIFFLE TREE LN	ESE 1/4 - 1/2 (0.367 mi.)	34	48

#### State and tribal leaking storage tank lists

LUST: The Leaking Underground Storage Tank Incident Reports contain an inventory of reported leaking underground storage tank incidents. The data come from the State Water Resources Control Board Leaking Underground Storage Tank Information System.

A review of the LUST list, as provided by EDR, and dated 03/13/2015 has revealed that there are 6 LUST sites within approximately 0.5 miles of the target property.

Lower Elevation	Address	Direction / Distance	Map ID	Page
SHELL SERVICE STATIO Global ID: T0603701316 Facility Id: 902740025 Status: Case Closed	25535 HAWTHORNE BLVD	SSE 0 - 1/8 (0.030 mi.)	A1	8
SHELL SERVICE STATIO Global Id: T0603701316 Global Id: T0603723424 Status: Completed - Case Closed	25535 HAWTHORNE BLVD	SSE 0 - 1/8 (0.030 mi.)	A2	9
MOBIL 11-MRK Global Id: T0603782028 Global ID: T0603782028 Status: Completed - Case Closed Facility Id: 905050243 Status: Preliminary site assessment und	24510 HAWTHORNE BLVD	N 0 - 1/8 (0.055 mi.)	B5	16
DIGAS Global Id: T10000005400 Status: Completed - Case Closed	3635 PACIFIC COAST H	NNE 1/4 - 1/2 (0.421 mi.)	37	94
SHELL OIL (FORMER) Global Id: T0603701515 Status: Completed - Case Closed	3744 PACIFIC COAST H	N 1/4 - 1/2 (0.425 mi.)	E38	95

#### Lower Elevation Address **Direction / Distance** Map ID Page

SHELL OIL (FORMER) Global ID: T0603701515 Facility Id: 905050152

3744 PACIFIC COAST H

98

Status: Case Closed

N 1/4 - 1/2 (0.425 mi.) E39

#### State and tribal registered storage tank lists

UST: The Underground Storage Tank database contains registered USTs. USTs are regulated under Subtitle I of the Resource Conservation and Recovery Act (RCRA). The data come from the State Water Resources Control Board's Hazardous Substance Storage Container Database.

A review of the UST list, as provided by EDR, and dated 03/13/2015 has revealed that there are 7 UST sites within approximately 0.25 miles of the target property.

Lower Elevation	Address	Direction / Distance	Map ID	Page
SHELL SERVICE STATIO Facility Id: 99978 Facility Status: I	25535 HAWTHORNE BLVD	SSE 0 - 1/8 (0.030 mi.)	A4	16
MOBIL SERVICE STATIO Facility Id: 39699 Facility Id: 39699 Facility Status: I	24510 HAWTHORNE BLVD	N 0 - 1/8 (0.055 mi.)	B8	22
CHEVRON STATION #908 Facility Id: 61910 Facility Id: 61910 Facility Status: A	24505 HAWTHORNE BLVD	N 0 - 1/8 (0.062 mi.)	B12	27
UNKNOWN Facility Id: 99992 Facility Status: I	3733 NEWTON ST	NNE 0 - 1/8 (0.079 mi.)	B17	33
UNION SERVICE STATIO Facility Id: 7708 Facility Id: 7708 Facility Status: I	24467 HAWTHORNE BLVD	N 0 - 1/8 (0.114 mi.)	C21	36
J. R. WARE PLUMBING Facility Id: 99977 Facility Status: I	24442 HAWTHORNE BLVD	N 1/8 - 1/4 (0.177 mi.)	D27	39
J.R. WARE, PLUMBING Facility Id: 99872 Facility Status: I	24422 HAWTHORNE BLVD	N 1/8 - 1/4 (0.197 mi.)	D28	39

#### State and tribal voluntary cleanup sites

VCP: Contains low threat level properties with either confirmed or unconfirmed releases and the project proponents have request that DTSC oversee investigation and/or cleanup activities and have agreed to provide coverage for DTSC's costs.

A review of the VCP list, as provided by EDR, and dated 05/04/2015 has revealed that there is 1 VCP

site within approximately 0.5 miles of the target property.

Lower Elevation	Address	Direction / Distance	Map ID	Page
ULTIMATE CLEANERS Status: No Further Action Facility Id: 19720017	3525 PACIFIC COAST H	NE 1/4 - 1/2 (0.397 mi.)	36	91

#### ADDITIONAL ENVIRONMENTAL RECORDS

#### Local Lists of Landfill / Solid Waste Disposal Sites

WMUDS/SWAT: The Waste Management Unit Database System is used for program tracking and inventory of waste management units. The source is the State Water Resources Control Board.

A review of the WMUDS/SWAT list, as provided by EDR, and dated 04/01/2000 has revealed that there are 2 WMUDS/SWAT sites within approximately 0.5 miles of the target property.

Lower Elevation	Address	Direction / Distance	Map ID	Page
TORRANCE GRAVEL PIT	SE OF MADISON & NEWT	NE 1/8 - 1/4 (0.200 mi.)	29	39
CASSIDY-TORRANCE (DE	3300 NEWTON STREET	E 1/4 - 1/2 (0.354 mi.)	33	47

#### Local Lists of Hazardous waste / Contaminated Sites

HIST Cal-Sites: Formerly known as ASPIS, this database contains both known and potential hazardous substance sites. The source is the California Department of Toxic Substance Control. No longer updated by the state agency. It has been replaced by ENVIROSTOR.

A review of the HIST Cal-Sites list, as provided by EDR, and dated 08/08/2005 has revealed that there is 1 HIST Cal-Sites site within approximately 1 mile of the target property.

Equal/Higher Elevation	Address	Direction / Distance	Map ID	Page
PALOS VERDES LANDFIL	26301 CRENSHAW BLVD	S 1/2 - 1 (0.722 mi.)	F42	103

#### Local Lists of Registered Storage Tanks

CA FID UST: The Facility Inventory Database contains active and inactive underground storage tank locations. The source is the State Water Resource Control Board.

A review of the CA FID UST list, as provided by EDR, and dated 10/31/1994 has revealed that there are 3 CA FID UST sites within approximately 0.25 miles of the target property.

Lower Elevation	Address	Direction / Distance	Map ID	Page
<i>MOBIL SERVICE STATIO</i> Facility Id: 19007051 Status: A	24510 S HAWTHORNE BL	N 0 - 1/8 (0.055 mi.)	B6	20
CHEVRON STATION #908 Facility Id: 19037182 Status: A	24505 S HAWTHORNE BL	N 0 - 1/8 (0.062 mi.)	B13	28

Lower Elevation	Address	Direction / Distance	Map ID	Page
UNION SERVICE STATIO Facility Id: 19023171 Status: A	24467 S HAWTHORNE BL	N 0 - 1/8 (0.114 mi.)	C20	35

HIST UST: Historical UST Registered Database.

A review of the HIST UST list, as provided by EDR, and dated 10/15/1990 has revealed that there are 5 HIST UST sites within approximately 0.25 miles of the target property.

Lower Elevation	Address	Direction / Distance	Map ID	Page
MOBIL 11-MRK Facility Id: 00000039699	24510 HAWTHORNE BLVD	N 0 - 1/8 (0.055 mi.)	B5	16
90826 Facility Id: 00000061910	24505 HAWTHORNE BLVD	N 0 - 1/8 (0.062 mi.)	B10	26
UNION OIL SERVICE ST Facility Id: 00000055422	24467 HAWTHORNE BLVD	N 0 - 1/8 (0.114 mi.)	C18	33
SERVICE STATION 6116 Facility Id: 00000007708	24467 HAWTHORNE BLVD	N 0 - 1/8 (0.114 mi.)	C19	34
CHOI'S UNION SER. Facility Id: 00000055544	24467 HAWTHORNE BLVD	N 0 - 1/8 (0.114 mi.)	C23	37

SWEEPS UST: Statewide Environmental Evaluation and Planning System. This underground storage tank listing was updated and maintained by a company contacted by the SWRCB in the early 1990's. The listing is no longer updated or maintained. The local agency is the contact for more information on a site on the SWEEPS list.

A review of the SWEEPS UST list, as provided by EDR, and dated 06/01/1994 has revealed that there are 3 SWEEPS UST sites within approximately 0.25 miles of the target property.

Lower Elevation	Address	Direction / Distance	Map ID	Page
MOBIL SERVICE STATIO Comp Number: 39699 Status: A Tank Status: A	24510 S HAWTHORNE BL	N 0 - 1/8 (0.055 mi.)	B6	20
CHEVRON STATION #908 Comp Number: 61910 Status: A Tank Status: A	24505 S HAWTHORNE BL	N 0 - 1/8 (0.062 mi.)	B13	28
UNION SERVICE STATIO Comp Number: 7708 Status: A Tank Status: A	24467 S HAWTHORNE BL	N 0 - 1/8 (0.114 mi.)	C20	35

#### Local Land Records

DEED: The use of recorded land use restrictions is one of the methods the DTSC uses to protect the public from unsafe exposures to hazardous substances and wastes .

A review of the DEED list, as provided by EDR, and dated 03/09/2015 has revealed that there is 1 DEED site within approximately 0.5 miles of the target property.

Equal/Higher Elevation	Address	Direction / Distance	Map ID	Page
PALOS VERDES LANDFIL	25706 HAWTHORNE BOUL	SSW 1/4 - 1/2 (0.367 mi.)	35	48
Status: CERTIFIED / OPERATION & MAII	NTENANCE			
Envirostor ID: 19490181				

#### Other Ascertainable Records

RCRA NonGen / NLR: RCRAInfo is EPA's comprehensive information system, providing access to data supporting the Resource Conservation and Recovery Act (RCRA) of 1976 and the Hazardous and Solid Waste Amendments (HSWA) of 1984. The database includes selective information on sites which generate, transport, store, treat and/or dispose of hazardous waste as defined by the Resource Conservation and Recovery Act (RCRA). Non-Generators do not presently generate hazardous waste.

A review of the RCRA NonGen / NLR list, as provided by EDR, and dated 03/10/2015 has revealed that there is 1 RCRA NonGen / NLR site within approximately 0.25 miles of the target property.

Lower Elevation	Address	Direction / Distance	Map ID	Page
HILLSIDE AUTO REPAIR	24505 HAWTHORNE BLVD	N 0 - 1/8 (0.062 mi.)	B9	23

CA BOND EXP. PLAN: Department of Health Services developed a site-specific expenditure plan as the basis for an appropriation of Hazardous Substance Cleanup Bond Act funds. It is not updated.

A review of the CA BOND EXP. PLAN list, as provided by EDR, and dated 01/01/1989 has revealed that there is 1 CA BOND EXP. PLAN site within approximately 1 mile of the target property.

Equal/Higher Elevation	Address	Direction / Distance	Map ID	Page
PALOS VERDES LANDFIL	26301 CRENSHAW BOULE	S 1/2 - 1 (0.722 mi.)	F41	103

Cortese: The sites for the list are designated by the State Water Resource Control Board (LUST), the Integrated Waste Board (SWF/LS), and the Department of Toxic Substances Control (Cal-Sites).

A review of the Cortese list, as provided by EDR, and dated 03/10/2015 has revealed that there is 1 Cortese site within approximately 0.5 miles of the target property.

Equal/Higher Elevation	Address	Direction / Distance	Map ID	Page
PALOS VERDES LANDFIL	25706 HAWTHORNE BOUL	SSW 1/4 - 1/2 (0.367 mi.)	35	48
Envirostor Id: 19490181				
CLEARUP Status CERTIFIER / OPERATION & MAINTENANCE - LAND LISE RESTRICTIONS				

Cleanup Status: CERTIFIED / OPERATION & MAINTENANCE - LAND USE RESTRICTIONS

HIST CORTESE: The sites for the list are designated by the State Water Resource Control Board [LUST], the Integrated Waste Board [SWF/LS], and the Department of Toxic Substances Control [CALSITES]. This listing is no longer updated by the state agency.

A review of the HIST CORTESE list, as provided by EDR, and dated 04/01/2001 has revealed that there are 2 HIST CORTESE sites within approximately 0.5 miles of the target property.

Equal/Higher Elevation	Address	Direction / Distance	Map ID	Page
HAWTHORNE CANYON LAN Reg ld: 19490231	MOCCASIN LANE	WSW 1/4 - 1/2 (0.468 mi.)	40	99
Lower Elevation	Address	Direction / Distance	Map ID	Page
SHELL SERVICE STATIO Reg Id: 902740025	25535 HAWTHORNE BLVD	SSE 0 - 1/8 (0.030 mi.)	A2	9

DRYCLEANERS: A list of drycleaner related facilities that have EPA ID numbers. These are facilities with certain SIC codes: power laundries, family and commercial; garment pressing and cleaners' agents; linen supply; coin-operated laundries and cleaning; drycleaning plants except rugs; carpet and upholster cleaning; industrial launderers; laundry and garment services.

A review of the DRYCLEANERS list, as provided by EDR, and dated 02/18/2015 has revealed that there is 1 DRYCLEANERS site within approximately 0.25 miles of the target property.

Lower Elevation	Address	Direction / Distance	Map ID	Page
WALTERIA CLEANERS EPA Id: CAL000289237	24410 HAWTHORNE BLVD	N 1/8 - 1/4 (0.208 mi.)	D30	40

#### EDR HIGH RISK HISTORICAL RECORDS

#### EDR Exclusive Records

EDR US Hist Auto Stat: EDR has searched selected national collections of business directories and has collected listings of potential gas station/filling station/service station sites that were available to EDR researchers. EDR's review was limited to those categories of sources that might, in EDR's opinion, include gas station/filling station/service station establishments. The categories reviewed included, but were not limited to gas, gas station, gasoline station, filling station, auto, automobile repair, auto service station, service station, etc. This database falls within a category of information EDR classifies as "High Risk Historical Records", or HRHR. EDR's HRHR effort presents unique and sometimes proprietary data about past sites and operations that typically create environmental concerns, but may not show up in current government records searches.

A review of the EDR US Hist Auto Stat list, as provided by EDR, has revealed that there are 4 EDR US Hist Auto Stat sites within approximately 0.25 miles of the target property.

Lower Elevation	Address	Direction / Distance	Map ID	Page
Not reported	24510 HAWTHORNE BLV	N 0 - 1/8 (0.055 mi.)	B7	22
Not reported	24505 HAWTHORNE BLV	N 0 - 1/8 (0.062 mi.)	B11	27
Not reported	3735 NEWTON ST	NNE 0 - 1/8 (0.079 mi.)	B16	33
Not reported	24467 HAWTHORNE BLV	N 0 - 1/8 (0.114 mi.)	C22	36

EDR US Hist Cleaners: EDR has searched selected national collections of business directories and has collected listings of potential dry cleaner sites that were available to EDR researchers. EDR's review was limited to those categories of sources that might, in EDR's opinion, include dry cleaning establishments. The categories reviewed included, but were not limited to dry cleaners, cleaners, laundry, laundromat, cleaning/laundry, wash & dry etc. This database falls within a category of information EDR classifies as "High Risk Historical Records", or HRHR. EDR's HRHR effort presents unique and sometimes proprietary data about past sites and operations that typically create environmental concerns, but may not show up in current government records searches.

A review of the EDR US Hist Cleaners list, as provided by EDR, has revealed that there are 5 EDR US Hist Cleaners sites within approximately 0.25 miles of the target property.

Lower Elevation	Address	Direction / Distance	Map ID	Page
Not reported	25550 HAWTHORNE BLV	SE 0 - 1/8 (0.076 mi.)	14	31
Not reported	24454 HAWTHORNE BLV	N 1/8 - 1/4 (0.161 mi.)	C24	37
Not reported	24433 HAWTHORNE BLV	N 1/8 - 1/4 (0.163 mi.)	C25	38
Not reported	3915 PASEO DE LAS T	NW 1/8 - 1/4 (0.173 mi.)	26	38
Not reported	24410 HAWTHORNE BLV	N 1/8 - 1/4 (0.208 mi.)	D31	45

Due to poor or inadequate address information, the following sites were not mapped. Count: 2 records.

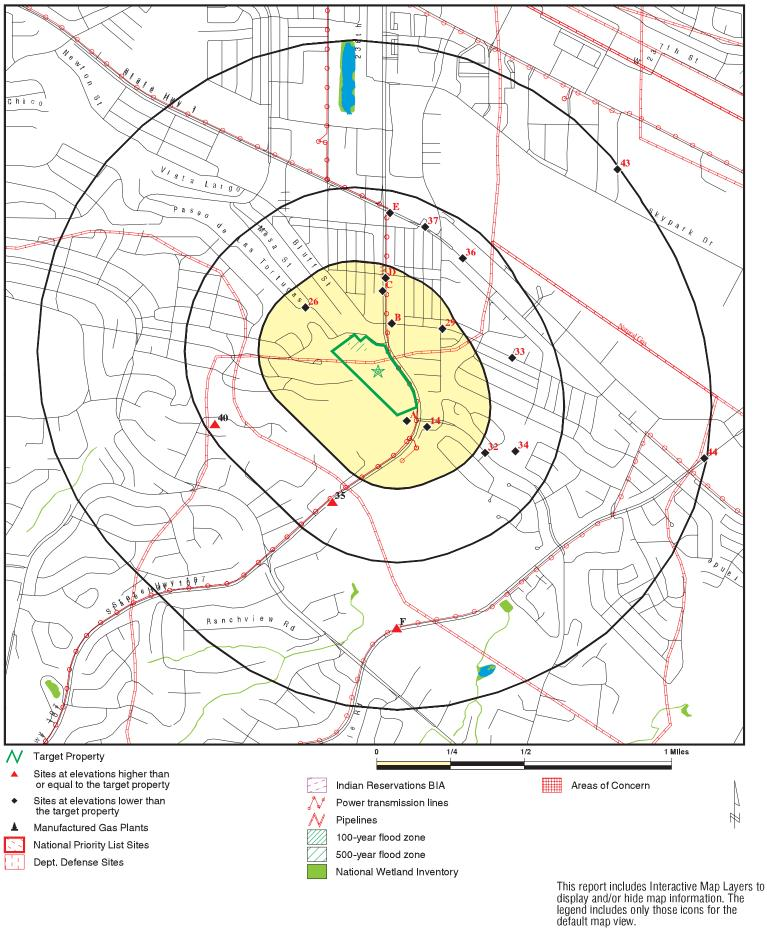
Site Name

WATT FAMILY PROPERTIES

Database(s)

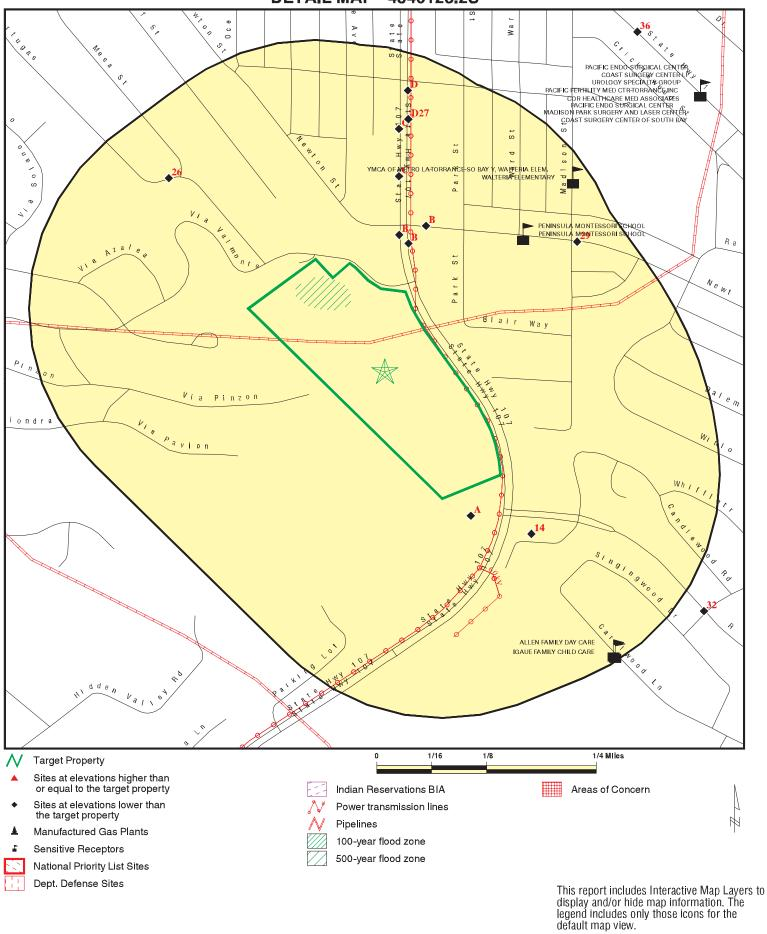
SLIC, ENF CDL

### **OVERVIEW MAP - 4340128.2S**



SITE NAME:	Solana Torrance	CLIENT:	Kennedy/Jenks Consultants
ADDRESS:	Via Valmonte	CONTACT:	Robert Šia
	Torrance CA 90505	INQUIRY #:	4340128.2s
LAT/LONG:	33.797 / 118.3515	DATE:	June 29, 2015 4:38 pm

**DETAIL MAP - 4340128.2S** 



	SITE NAME:	Solana Torrance	CLIENT:	Kennedy/Jenks Consultants
	ADDRESS:	Via Valmonte	CONTACT:	Robert Šia
l		Torrance CA 90505	INQUIRY #:	4340128.2s
	LAT/LONG:	33.797 / 118.3515	DATE:	June 29, 2015 4:40 pm

Database	Search Distance (Miles)	Target Property	< 1/8	1/8 - 1/4	1/4 - 1/2	1/2 - 1	> 1	Total Plotted
STANDARD ENVIRONMEN	TAL RECORDS							
Federal NPL site list								
NPL Proposed NPL NPL LIENS	1.000 1.000 0.001		0 0 0	0 0 NR	0 0 NR	0 0 NR	NR NR NR	0 0 0
Federal Delisted NPL sit	e list							
Delisted NPL	1.000		0	0	0	0	NR	0
Federal CERCLIS list								
CERCLIS FEDERAL FACILITY	0.500 0.500		0 0	0 0	0 0	NR NR	NR NR	0 0
Federal CERCLIS NFRA	P site List							
CERC-NFRAP	0.500		0	0	0	NR	NR	0
Federal RCRA CORRAC	TS facilities li	st						
CORRACTS	1.000		0	0	0	0	NR	0
Federal RCRA non-COR	RACTS TSD f	acilities list						
RCRA-TSDF	0.500		0	0	0	NR	NR	0
Federal RCRA generator	rs list							
RCRA-LQG RCRA-SQG RCRA-CESQG	0.250 0.250 0.250		0 2 0	0 1 0	NR NR NR	NR NR NR	NR NR NR	0 3 0
Federal institutional con engineering controls reg								
US ENG CONTROLS US INST CONTROL LUCIS	0.500 0.500 0.500		0 0 0	0 0 0	0 0 0	NR NR NR	NR NR NR	0 0 0
Federal ERNS list								
ERNS	0.001		0	NR	NR	NR	NR	0
State- and tribal - equiva	alent NPL							
RESPONSE	1.000		0	0	2	0	NR	2
State- and tribal - equiva	alent CERCLIS	;						
ENVIROSTOR	1.000		0	0	3	2	NR	5
State and tribal landfill a solid waste disposal site								
SWF/LF	0.500		0	0	4	NR	NR	4
State and tribal leaking	storage tank l	ists						
LUST	0.500		3	0	3	NR	NR	6

Database	Search Distance (Miles)	Target Property	< 1/8	1/8 - 1/4	1/4 - 1/2	1/2 - 1	> 1	Total Plotted
SLIC INDIAN LUST	0.500 0.500		0 0	0 0	0 0	NR NR	NR NR	0 0
State and tribal register	red storage ta	nk lists						
UST AST INDIAN UST FEMA UST	0.250 0.250 0.250 0.250		5 0 0 0	2 0 0 0	NR NR NR NR	NR NR NR NR	NR NR NR NR	7 0 0 0
State and tribal volunta	ry cleanup sit	es						
INDIAN VCP VCP	0.500 0.500		0 0	0 0	0 1	NR NR	NR NR	0 1
ADDITIONAL ENVIRONME	NTAL RECORD	s						
Local Brownfield lists								
US BROWNFIELDS	0.500		0	0	0	NR	NR	0
Local Lists of Landfill / Waste Disposal Sites	Solid							
ODI DEBRIS REGION 9 SWRCY HAULERS INDIAN ODI WMUDS/SWAT	0.500 0.500 0.001 0.500 0.500 0.500		0 0 0 0 0	0 0 NR 0 1	0 0 NR 0 1	NR NR NR NR NR	NR NR NR NR NR	0 0 0 0 2
Local Lists of Hazardou Contaminated Sites	is waste /							
US CDL HIST Cal-Sites SCH Toxic Pits AOCONCERN CDL US HIST CDL	0.001 1.000 0.250 1.000 1.000 0.001 0.001		0 0 0 0 0 0	NR 0 0 0 NR NR	NR 0 NR 0 NR NR	NR 1 NR 0 NR NR	NR NR NR NR NR NR	0 1 0 0 0 0 0
Local Lists of Registere	ed Storage Tai	nks						
CA FID UST HIST UST SWEEPS UST	0.250 0.250 0.250		3 5 3	0 0 0	NR NR NR	NR NR NR	NR NR NR	3 5 3
Local Land Records								
LIENS 2 LIENS DEED	0.001 0.001 0.500		0 0 0	NR NR 0	NR NR 1	NR NR NR	NR NR NR	0 0 1
Records of Emergency	Release Repo	orts						
HMIRS CHMIRS	0.001 0.001		0 0	NR NR	NR NR	NR NR	NR NR	0 0

Database	Search Distance (Miles)	Target Property	< 1/8	1/8 - 1/4	1/4 - 1/2	1/2 - 1	> 1	Total Plotted
LDS MCS SPILLS 90	0.001 0.001 0.001		0 0 0	NR NR NR	NR NR NR	NR NR NR	NR NR NR	0 0 0
Other Ascertainable Reco	ords							
			1 0 0 0 0 0 0 0 0 0 0 0 0 0 0 0 0 0 0 0	OROOORRRRRRRRRRRORROOOO	NR NR 0 0 0 0 0 RR RR RR RR RR RR R NR 0 NR 1 1 R 0 NR 1 1 NR 0 NR 1 1 NR 0 NR 1 1 NR 0	NR NR 0 0 0 0 NR RR NR R R R R R R NR N N N N N N N N	NR NR NR R R R R R R R R R R R R R R R R	$     \begin{array}{c}       1 \\       0 \\       1 \\       2 \\       0 \\     $
INOLITY 65 LA Co. Site Mitigation DRYCLEANERS WIP LOS ANGELES CO. HMS ENF HAZNET EMI INDIAN RESERV SCRD DRYCLEANERS WDS Financial Assurance PROC HWT HWP MWMP LEAD SMELTERS US AIRS EPA WATCH LIST US FIN ASSUR	1.000 0.001 0.250 0.250 0.001 0.001 0.001 1.000 0.500 0.001 0.001 0.250 0.001 0.250 0.001 0.001 0.001 0.001			0 R 1 0 R R R R O 0 R R O 0 0 0 R R R R R R R	ORRRRRRR OORRORORRRRR ORRRRRRRRRRR ORRORRRRRRRR	OR NR NR NR NR NR NR NR NR NR NR NR NR NR	NR NR NR NR NR NR NR NR NR NR NR NR NR N	

Database	Search Distance (Miles)	Target Property	< 1/8	1/8 - 1/4	1/4 - 1/2	1/2 - 1	> 1	Total Plotted
COAL ASH EPA	0.500		0	0	0	NR	NR	0
PCB TRANSFORMER	0.001		0	NR	NR	NR	NR	0
COAL ASH DOE	0.001		0	NR	NR	NR	NR	0
2020 COR ACTION	0.250		0	0	NR	NR	NR	0
PRP	0.001		0	NR	NR	NR	NR	0
EDR HIGH RISK HISTORICAL RECORDS								
EDR Exclusive Records								
EDR MGP	1.000		0	0	0	0	NR	0
EDR US Hist Auto Stat	0.250		4	0	NR	NR	NR	4
EDR US Hist Cleaners	0.250		1	4	NR	NR	NR	5
EDR RECOVERED GOVERNMENT ARCHIVES								
Exclusive Recovered Go	vt. Archives							
RGA LUST	0.001		0	NR	NR	NR	NR	0
RGA LF	0.001		0	NR	NR	NR	NR	0
- Totals		0	28	9	17	4	0	58

### NOTES:

TP = Target Property

NR = Not Requested at this Search Distance

Sites may be listed in more than one database

Database(s)

EDR ID Number EPA ID Number

160 ft. Site 1 of 4 in cluster A Relative: Lower Regional Board: 0 4 Actual: County: Los Angeles 245 ft. County: Los Angeles Status: Case Closed Substance: Gasoline Substance: Gasoline Date Leak Fisteported Date Leak Reported: Mol reported Date Leak Stopped: Not reported Date Cost: Gustabase: 11/19/1996 Date Case of Leak: UNK Leak Source: UNK Case of Leak: UNK Leak Source: UNK Coperator: OLD CASE #083189-02 Water System: Not reported Approx. Dist To Froduction Well (11): 8036.82769369744712756719321 Source of Caseol Funding: UNK Preliminary Ste Assessment Workplan Submitted: Not reported Approx. Dist To Froduction Well (11): 8036.82769369744712756719321 Source of Caseol Funding: UNK Preliminary Ste Assessment Workplan Submitted: Not reported Approx. Dist To Froduction Well (11): Not reported Polition Characterization Began: Not report	A1 SSE < 1/8 0.030 mi.	SHELL SERVICE STATION 25535 HAWTHORNE BLVD TORRANCE, CA 90274			LUST	S102437276 N/A
Lower       Regional Boari:       0 4         Actual:       County:       Los Angeles         245 ft.       Status:       Case Closed         Substance:       Gascoline         Substance:       Gascoline         Substance:       Gascoline         Substance:       Gascoline         Substance:       Gascoline         Substance:       Savine         Case Type:       Soil         Actament Method Used at the Stre:       Not reported         Case Street:       Focosofit         Vi Global ID:       Not reported         Local Agency:       19000         Cross Street:       Rol treported         Date Leak Record Entered:       Not reported         Date Leak Record Entered:       Not reported         Date Leak Record Entered:       8/2/1989         Date Confirmation Began:       Not reported         Date Leak Stopped:       Not reported         Date Leak Stopped:       Not reported         Date Leak Stopped:       Not reported         Cause of Leak:       UNK         Cause of Leak:       UNK         Cause of Leak:       UNK         Cause of Leak:       UNK         Cause o	160 ft.	Site 1 of 4 in cluster A				
Remedial Action Underway:Not reportedPost Remedial Action Monitoring Began:Not reportedEnforcement Action Date:Not reportedHistorical Max MTBE Date:Not reportedHist Max MTBE Conc in Groundwater:Not reportedHist Max MTBE Conc in Soil:Not reportedSignificant Interim Remedial Action Taken:Not reportedGW Qualifier:Not reportedSoil Qualifier:Not reportedOrganization:Not reportedOwner Contact:Not reportedResponsible Party:SHELL OIL PRODUCTS COMPANYRP Address:P.O. BOX 25370, SANTA ANA CA 92799Program:LUSTLat/Long:33.7946245 / -1	SSE < 1/8 0.030 mi. 160 ft. Relative: Lower Actual:	25535 HAWTHORNE BLVD TORRANCE, CA 90274 Site 1 of 4 in cluster A LUST REG 4: Regional Board: County: Facility Id: Status: Substance: Substance Quantity: Local Case No: Case Type: Abatement Method Used at Global ID: W Global ID: Staff: Local Agency: Cross Street: Enforcement Type: Date Leak Discovered: Date Leak First Reported: Date Leak First Reported: Date Leak Stopped: Date Leak Stopped: Date Case usa Closed: How Leak Stopped: Cause of Leak: Leak Source: Operator: Water System: Well Name: Approx. Dist To Production Source of Cleanup Funding Preliminary Site Assessmer	04 Los Angeles 902740025 Case Closed Gasoline Not reported Not reported Soil the Site: T0603701316 Not reported UNK 19000 ROLLING HILLS RD Not reported Not reported Not reported Not reported Not reported Not reported Not reported OM Not reported UNK UNK OLD CASE #083189- Not reported Not reported Vot reported UNK UNK OLD CASE #083189- Not reported Not reported Vot reported Vot reported Vot reported UNK UNK OLD CASE #083189- Not reported Vot reported Vot reported Not reported Vot reported Vot reported Vot reported Vot reported Not repore	8/22/1989 11/19/1996 9/26/1996 02 8036.827693969744712756719321 UNK Not reported Not reported Not reported	LUST	
Post Remedial Action Monitoring Began:Not reportedEnforcement Action Date:Not reportedHistorical Max MTBE Date:Not reportedHist Max MTBE Conc in Good Water:Not reportedHist Max MTBE Conc in Soil:Not reportedSignificant Interim Remedial Action Taken:Not reportedGW Qualifier:Not reportedSoil Qualifier:Not reportedOrganization:Not reportedOwner Contact:Not reportedResponsible Party:SHELL OIL PRODUCTS COMPANYRP Address:P.O. BOX 25370, SANTA ANA CA 92799Program:LUSTLat/Long:33.7946245 / -1				· · ·		
Enforcement Action Date:Not reportedHistorical Max MTBE Date:Not reportedHist Max MTBE Conc in Groundwater:Not reportedHist Max MTBE Conc in Soil:Not reportedSignificant Interim Remedial Action Taken:Not reportedGW Qualifier:Not reportedSoil Qualifier:Not reportedOrganization:Not reportedOwner Contact:Not reportedResponsible Party:SHELL OIL PRODUCTS COMPANYRP Address:P.O. BOX 25370, SANTA ANA CA 92799Program:LUSTLat/Long:33.7946245 / -1				•		
Historical Max MTBE Date:Not reportedHist Max MTBE Conc in Goundwater:Not reportedHist Max MTBE Conc in Soil:Not reportedSignificant Interim Remedial Action Taken:Not reportedGW Qualifier:Not reportedSoil Qualifier:Not reportedOrganization:Not reportedOwner Contact:Not reportedResponsible Party:SHELL OIL PRODUCTS COMPANYRP Address:P.O. BOX 25370, SANTA ANA CA 92799Program:LUSTLat/Long:33.7946245 / -1			onng began:			
Hist Max MTBE Conc in Soil:Not reportedSignificant Interim Remedial Action Taken:Not reportedGW Qualifier:Not reportedSoil Qualifier:Not reportedOrganization:Not reportedOwner Contact:Not reportedResponsible Party:SHELL OIL PRODUCTS COMPANYRP Address:P.O. BOX 25370, SANTA ANA CA 92799Program:LUSTLat/Long:33.7946245 / -1		Historical Max MTBE Date:		Not reported		
Significant Interim Remedial Action Taken:Not reportedGW Qualifier:Not reportedSoil Qualifier:Not reportedOrganization:Not reportedOwner Contact:Not reportedResponsible Party:SHELL OIL PRODUCTS COMPANYRP Address:P.O. BOX 25370, SANTA ANA CA 92799Program:LUSTLat/Long:33.7946245 / -1				•		
GW Qualifier:Not reportedSoil Qualifier:Not reportedOrganization:Not reportedOwner Contact:Not reportedResponsible Party:SHELL OIL PRODUCTS COMPANYRP Address:P.O. BOX 25370, SANTA ANA CA 92799Program:LUSTLat/Long:33.7946245 / -1				•		
Soil Qualifier:Not reportedOrganization:Not reportedOwner Contact:Not reportedResponsible Party:SHELL OIL PRODUCTS COMPANYRP Address:P.O. BOX 25370, SANTA ANA CA 92799Program:LUSTLat/Long:33.7946245 / -1		5		Notropolieu		
Owner Contact:Not reportedResponsible Party:SHELL OIL PRODUCTS COMPANYRP Address:P.O. BOX 25370, SANTA ANA CA 92799Program:LUSTLat/Long:33.7946245 / -1		Soil Qualifier:	Not reported			
Responsible Party:SHELL OIL PRODUCTS COMPANYRP Address:P.O. BOX 25370, SANTA ANA CA 92799Program:LUSTLat/Long:33.7946245 / -1		5	•			
RP Address:         P.O. BOX 25370, SANTA ANA CA 92799           Program:         LUST           Lat/Long:         33.7946245 / -1			•	TS COMPANY		
Program:         LUST           Lat/Long:         33.7946245 / -1						
		Program:				
Local Agency Staff: Not reported						
		Local Agency Staff:	Not reported			

Database(s)

EDR ID Number EPA ID Number

	SHELL SERVICE STATION (Continu		S102437276	
	Beneficial Use:Not rPriority:Not rCleanup Fund Id:Not rSuspended:Not rAssigned Name:Not r	eported eported eported eported eported eported		5102437276
A2 SSE < 1/8 0.030 mi. 160 ft.	SHELL SERVICE STATION (FORMER 25535 HAWTHORNE BLVD. TORRANCE, CA 90505 Site 2 of 4 in cluster A	)	HIST CORTESE LUST	S103991218 N/A
Relative:	HIST CORTESE:			
Lower	5	DRTESE		
Actual:	Facility County Code: 19 Reg By: LT	NKA		
245 ft.	0,1	2740025		
	LUST: Region: Global Id: Latitude: Longitude: Case Type: Status: Status Date: Lead Agency: Case Worker: Local Agency: RB Case Number: LOC Case Number: File Location: Potential Media Affect: Potential Media Affect: Potential Contaminants of Concert Site History: Click here to access the California	STATE T0603701316 33.7943898 -118.3491173 LUST Cleanup Site Completed - Case Closed 09/26/1996 LOS ANGELES RWQCB (REGION 4) YR LOS ANGELES COUNTY 902740025 Not reported Not reported Soil n: Gasoline Not reported		
	Contact:	,		
	Global Id: Contact Type: Contact Name: Organization Name: Address: City: Email: Phone Number:	T0603701316 Regional Board Caseworker YUE RONG LOS ANGELES RWQCB (REGION 4) 320 W. 4TH ST., SUITE 200 Los Angeles yrong@waterboards.ca.gov Not reported		
	Global Id: Contact Type: Contact Name: Organization Name: Address: City: Email: Phone Number:	T0603701316 Local Agency Caseworker JOHN AWUJO LOS ANGELES COUNTY 900 S FREMONT AVE ALHAMBRA jawujo@dpw.lacounty.gov 6264583507		

Database(s)

EDR ID Number **EPA ID Number** 

#### SHELL

S103991218

HELL SERVICE STATION (FORMER) (Continued)					
Status History: Global Id: Status: Status Date:	T0603701316 Open - Case Begin Date 08/22/1989				
Global Id: Status: Status Date:	T0603701316 Open - Site Assessment 03/31/1994				
Global Id: Status: Status Date:	T0603701316 Completed - Case Closed 09/26/1996				
Regulatory Activities: Global Id: Action Type: Date: Action:	T0603701316 Other 08/22/1989 Leak Reported				
Region: Global Id: Latitude: Longitude: Case Type: Status: Status Date: Lead Agency: Case Worker: Local Agency: RB Case Number: LOC Case Number: File Location: Potential Media Affect: Potential Contaminants of Concern: Site History:	Not reported				
Click here to access the California G Contact: Global Id: Contact Type: Contact Name: Organization Name: Address: City: Email: Phone Number: Global Id:	T0603723424 Local Agency Caseworker KENNETH LEW TORRANCE, CITY OF 3031 TORRANCE BLVD. TORRANCE Not reported 3106182973 T0603723424				
Contact Type:	Regional Board Caseworker				

G Contact Type: Contact Name: Organization Name: Address: City: Email: Phone Number:

### Regional Board Caseworker DAVID M. BJOSTAD LOS ANGELES RWQCB (REGION 4) 320 W. 4th Street, Suite 200 Los Angeles dbjostad@waterboards.ca.gov Not reported

Database(s)

EDR ID Number EPA ID Number

S103991218

#### SHELL SERVICE STATION (FORMER) (Continued)

Status History: Global Id:

Status:

Status Date:

Status Date:

Status Date:

Global Id:

Global Id:

Global Id:

Global Id: Status:

Global Id: Status:

Status Date:

Status Date:

Regulatory Activities: Global Id:

Action Type:

Action Type:

Global Id:

Action Type:

Date:

Date: Action:

Date:

Action:

Date:

Action:

Global Id:

Action Type: Date:

Global Id:

Action Type:

Action: Global Id:

Status Date:

Status:

Status: Status Date:

Status:

Global Id:

Status:

T0603723424 Open - Site Assessment

T0603723424 Open - Site Assessment 12/11/2007

08/02/2007

T0603723424 Open - Site Assessment 02/08/2008

T0603723424 Completed - Case Closed 03/17/2010

T0603723424 Open - Verification Monitoring 07/24/2008

T0603723424 Open - Case Begin Date 07/04/2007

T0603723424 Open - Remediation 07/04/2007

T0603723424 ENFORCEMENT 03/17/2010 State Water Board Closure Order

T0603723424 Other 08/02/2007 Leak Discovery

T0603723424 REMEDIATION 11/06/2006 Excavation

T0603723424 REMEDIATION 07/04/2007 Excavation

T0603723424 ENFORCEMENT 08/17/2007 Staff Letter

Action:

T0603723424

TC4340128.2s Page 11

Database(s)

EDR ID Number EPA ID Number

#### SHELL SERVICE STATION (FORMER) (Continued)

LL SERVICE STATION (FORMER)	(Continued)
Action Type:	ENFORCEMENT
Date:	11/09/2007
Action:	Staff Letter
Global Id:	T0603723424
Action Type:	ENFORCEMENT
Date:	12/14/2007
Action:	Staff Letter
Global Id:	T0603723424
Action Type:	RESPONSE
Date:	09/17/2007
Action:	Other Report / Document
Global Id:	T0603723424
Action Type:	ENFORCEMENT
Date:	01/23/2008
Action:	Site Visit / Inspection / Sampling
Global Id:	T0603723424
Action Type:	ENFORCEMENT
Date:	02/11/2008
Action:	Staff Letter
Global Id:	T0603723424
Action Type:	Other
Date:	08/02/2007
Action:	Leak Reported
Global Id:	T0603723424
Action Type:	ENFORCEMENT
Date:	10/29/2008
Action:	Staff Letter
Global Id:	T0603723424
Action Type:	ENFORCEMENT
Date:	07/15/2008
Action:	Staff Letter
Global Id:	T0603723424
Action Type:	RESPONSE
Date:	09/07/2007
Action:	Other Report / Document
Global Id:	T0603723424
Action Type:	RESPONSE
Date:	10/15/2007
Action:	Interim Remedial Action Report
Global Id:	T0603723424
Action Type:	RESPONSE
Date:	02/11/2008
Action:	Other Workplan
Global Id:	T0603723424
Action Type:	RESPONSE
Date:	12/15/2007

#### MAP FINDINGS

Database(s)

EDR ID Number EPA ID Number

#### SHELL SERVICE STATION (FORMER) (Continued)

	(communed)
Action:	Soil and Water Investigation Workplan
Global Id:	T0603723424
Action Type:	RESPONSE
Date:	01/15/2009
Action:	Monitoring Report - Quarterly
	and any appendix addition y
Global Id:	T0603723424
Action Type:	RESPONSE
Date:	04/15/2008
Action:	Monitoring Report - Quarterly
Global Id:	T0603723424
Action Type:	RESPONSE
Date:	01/15/2010
Action:	Monitoring Report - Semi-Annually
Action.	Workering Report Community
Global Id:	T0603723424
Action Type:	RESPONSE
Date:	04/30/2008
Action:	Soil and Water Investigation Report
Global Id:	T0603723424
Action Type:	RESPONSE
Date:	04/30/2008
Action:	Soil and Water Investigation Report
	T0000700/0/
Global Id:	T0603723424
Action Type:	RESPONSE
Date:	02/08/2008
Action:	Soil and Water Investigation Workplan
Global Id:	T0603723424
Action Type:	ENFORCEMENT
Date:	06/15/2009
Action:	Staff Letter
	T0000700404
Global Id:	
Action Type:	ENFORCEMENT 10/12/2009
Date: Action:	Technical Correspondence / Assistance / Other
Action.	recifical correspondence / Assistance / Other
Global Id:	T0603723424
Action Type:	RESPONSE
Date:	09/26/2008
Action:	Other Workplan
Global Id:	T0602722424
Action Type:	T0603723424 RESPONSE
Date:	10/15/2008
Action:	Monitoring Report - Quarterly
	5
Global Id:	T0603723424
Action Type:	RESPONSE
Date:	07/15/2008
Action:	Monitoring Report - Quarterly

#### MAP FINDINGS

T0603723424

Database(s)

EDR ID Number EPA ID Number

#### SHELL SERVICE STATION (FORMER) (Continued)

Global Id:

	Global Id:	10603723424	
	Action Type:	ENFORCEMENT	
	Date:	09/15/2009	
	Action:	Technical Correspondence / Assistance / Other	
	Global Id:	T0603723424	
	Action Type:	ENFORCEMENT	
	Date:	02/25/2010	
	Action:	Notification - Preclosure	
	Global Id:	T0603723424	
	Action Type:	RESPONSE	
	Date:	07/15/2009	
	Action:	Monitoring Report - Semi-Annually	
	Global Id:	T0603723424	
	Action Type:	RESPONSE	
	Date:	10/15/2009	
	Action:	Monitoring Report - Quarterly	
	Global Id:	T0603723424	
	Action Type:	RESPONSE	
	Date:	04/15/2009	
	Action:	Monitoring Report - Quarterly	
		Monitoring report additiony	
Δ3	SOUTH BAY AUTO CARE	RCRA-SQG	1000404977
A3 SSE < 1/8 0 030 mi	SOUTH BAY AUTO CARE 25535 HAWTHORNE BLVD TORRANCE, CA 90505	RCRA-SQG FINDS	1000404977 CAD981653108
SSE	25535 HAWTHORNE BLVD		
SSE < 1/8 0.030 mi.	25535 HAWTHORNE BLVD TORRANCE, CA 90505		
SSE < 1/8 0.030 mi. 160 ft.	25535 HAWTHORNE BLVD TORRANCE, CA 90505 Site 3 of 4 in cluster A	FINDS	
SSE < 1/8 0.030 mi. 160 ft. Relative:	25535 HAWTHORNE BLVD TORRANCE, CA 90505 Site 3 of 4 in cluster A RCRA-SQG:	FINDS	
SSE < 1/8 0.030 mi. 160 ft. Relative: Lower Actual:	25535 HAWTHORNE BLVD TORRANCE, CA 90505 Site 3 of 4 in cluster A RCRA-SQG: Date form received by agen	FINDS acy: 09/10/1986 SOUTH BAY AUTO CARE 25535 HAWTHORNE BLVD	
SSE < 1/8 0.030 mi. 160 ft. Relative: Lower	25535 HAWTHORNE BLVD TORRANCE, CA 90505 Site 3 of 4 in cluster A RCRA-SQG: Date form received by agen Facility name: Facility address:	FINDS acy: 09/10/1986 SOUTH BAY AUTO CARE 25535 HAWTHORNE BLVD TORRANCE, CA 90505	
SSE < 1/8 0.030 mi. 160 ft. Relative: Lower Actual:	25535 HAWTHORNE BLVD TORRANCE, CA 90505 Site 3 of 4 in cluster A RCRA-SQG: Date form received by agen Facility name: Facility address: EPA ID:	FINDS acy: 09/10/1986 SOUTH BAY AUTO CARE 25535 HAWTHORNE BLVD TORRANCE, CA 90505 CAD981653108	
SSE < 1/8 0.030 mi. 160 ft. Relative: Lower Actual:	25535 HAWTHORNE BLVD TORRANCE, CA 90505 Site 3 of 4 in cluster A RCRA-SQG: Date form received by agen Facility name: Facility address:	FINDS acy: 09/10/1986 SOUTH BAY AUTO CARE 25535 HAWTHORNE BLVD TORRANCE, CA 90505 CAD981653108 HAWTHORNE BLVD	
SSE < 1/8 0.030 mi. 160 ft. Relative: Lower Actual:	25535 HAWTHORNE BLVD TORRANCE, CA 90505 Site 3 of 4 in cluster A RCRA-SQG: Date form received by agen Facility name: Facility address: EPA ID: Mailing address:	rcy: 09/10/1986 SOUTH BAY AUTO CARE 25535 HAWTHORNE BLVD TORRANCE, CA 90505 CAD981653108 HAWTHORNE BLVD TORRANCE, CA 90505	
SSE < 1/8 0.030 mi. 160 ft. Relative: Lower Actual:	25535 HAWTHORNE BLVD TORRANCE, CA 90505 Site 3 of 4 in cluster A RCRA-SQG: Date form received by agen Facility name: Facility address: EPA ID: Mailing address: Contact:	FINDS acy: 09/10/1986 SOUTH BAY AUTO CARE 25535 HAWTHORNE BLVD TORRANCE, CA 90505 CAD981653108 HAWTHORNE BLVD TORRANCE, CA 90505 ENVIRONMENTAL MANAGER	
SSE < 1/8 0.030 mi. 160 ft. Relative: Lower Actual:	25535 HAWTHORNE BLVD TORRANCE, CA 90505 Site 3 of 4 in cluster A RCRA-SQG: Date form received by agen Facility name: Facility address: EPA ID: Mailing address:	rcy: 09/10/1986 SOUTH BAY AUTO CARE 25535 HAWTHORNE BLVD TORRANCE, CA 90505 CAD981653108 HAWTHORNE BLVD TORRANCE, CA 90505 ENVIRONMENTAL MANAGER 25535 HAWTHORNE BLVD	
SSE < 1/8 0.030 mi. 160 ft. Relative: Lower Actual:	25535 HAWTHORNE BLVD TORRANCE, CA 90505 Site 3 of 4 in cluster A RCRA-SQG: Date form received by agen Facility name: Facility address: EPA ID: Mailing address: Contact: Contact:	rcy: 09/10/1986 SOUTH BAY AUTO CARE 25535 HAWTHORNE BLVD TORRANCE, CA 90505 CAD981653108 HAWTHORNE BLVD TORRANCE, CA 90505 ENVIRONMENTAL MANAGER 25535 HAWTHORNE BLVD TORRANCE, CA 90505	
SSE < 1/8 0.030 mi. 160 ft. Relative: Lower Actual:	25535 HAWTHORNE BLVD TORRANCE, CA 90505 Site 3 of 4 in cluster A RCRA-SQG: Date form received by agen Facility name: Facility address: EPA ID: Mailing address: Contact: Contact: Contact country:	FINDS acy: 09/10/1986 SOUTH BAY AUTO CARE 25535 HAWTHORNE BLVD TORRANCE, CA 90505 CAD981653108 HAWTHORNE BLVD TORRANCE, CA 90505 ENVIRONMENTAL MANAGER 25535 HAWTHORNE BLVD TORRANCE, CA 90505 US	
SSE < 1/8 0.030 mi. 160 ft. Relative: Lower Actual:	25535 HAWTHORNE BLVD TORRANCE, CA 90505 Site 3 of 4 in cluster A RCRA-SQG: Date form received by agen Facility name: Facility address: EPA ID: Mailing address: Contact: Contact country: Contact country: Contact telephone:	FINDS acy: 09/10/1986 SOUTH BAY AUTO CARE 25535 HAWTHORNE BLVD TORRANCE, CA 90505 CAD981653108 HAWTHORNE BLVD TORRANCE, CA 90505 ENVIRONMENTAL MANAGER 25535 HAWTHORNE BLVD TORRANCE, CA 90505 US (213) 373-6357	
SSE < 1/8 0.030 mi. 160 ft. Relative: Lower Actual:	25535 HAWTHORNE BLVD TORRANCE, CA 90505 Site 3 of 4 in cluster A RCRA-SQG: Date form received by agen Facility name: Facility address: EPA ID: Mailing address: Contact: Contact address: Contact country: Contact country: Contact telephone: Contact email:	FINDS acy: 09/10/1986 SOUTH BAY AUTO CARE 25535 HAWTHORNE BLVD TORRANCE, CA 90505 CAD981653108 HAWTHORNE BLVD TORRANCE, CA 90505 ENVIRONMENTAL MANAGER 25535 HAWTHORNE BLVD TORRANCE, CA 90505 US (213) 373-6357 Not reported	
SSE < 1/8 0.030 mi. 160 ft. Relative: Lower Actual:	25535 HAWTHORNE BLVD TORRANCE, CA 90505 Site 3 of 4 in cluster A RCRA-SQG: Date form received by agen Facility name: Facility address: EPA ID: Mailing address: Contact: Contact address: Contact country: Contact telephone: Contact telephone: Contact email: EPA Region:	FINDS ACY: 09/10/1986 SOUTH BAY AUTO CARE 25535 HAWTHORNE BLVD TORRANCE, CA 90505 CAD981653108 HAWTHORNE BLVD TORRANCE, CA 90505 ENVIRONMENTAL MANAGER 25535 HAWTHORNE BLVD TORRANCE, CA 90505 US (213) 373-6357 Not reported 09	
SSE < 1/8 0.030 mi. 160 ft. Relative: Lower Actual:	25535 HAWTHORNE BLVD TORRANCE, CA 90505 Site 3 of 4 in cluster A RCRA-SQG: Date form received by agen Facility name: Facility address: EPA ID: Mailing address: Contact: Contact address: Contact address: Contact country: Contact telephone: Contact telephone: Contact email: EPA Region: Classification:	FINDS Acy: 09/10/1986 SOUTH BAY AUTO CARE 25535 HAWTHORNE BLVD TORRANCE, CA 90505 CAD981653108 HAWTHORNE BLVD TORRANCE, CA 90505 ENVIRONMENTAL MANAGER 25535 HAWTHORNE BLVD TORRANCE, CA 90505 US (213) 373-6357 Not reported 09 Small Small Quantity Generator	
SSE < 1/8 0.030 mi. 160 ft. Relative: Lower Actual:	25535 HAWTHORNE BLVD TORRANCE, CA 90505 Site 3 of 4 in cluster A RCRA-SQG: Date form received by agen Facility name: Facility address: EPA ID: Mailing address: Contact: Contact address: Contact country: Contact telephone: Contact telephone: Contact email: EPA Region:	FINDS Acy: 09/10/1986 SOUTH BAY AUTO CARE 25535 HAWTHORNE BLVD TORRANCE, CA 90505 CAD981653108 HAWTHORNE BLVD TORRANCE, CA 90505 ENVIRONMENTAL MANAGER 25535 HAWTHORNE BLVD TORRANCE, CA 90505 US (213) 373-6357 Not reported 09 Small Small Quantity Generator Handler: generates more than 100 and less than 1000 kg of hazardous	
SSE < 1/8 0.030 mi. 160 ft. Relative: Lower Actual:	25535 HAWTHORNE BLVD TORRANCE, CA 90505 Site 3 of 4 in cluster A RCRA-SQG: Date form received by agen Facility name: Facility address: EPA ID: Mailing address: Contact: Contact address: Contact address: Contact country: Contact telephone: Contact telephone: Contact email: EPA Region: Classification:	FINDS Acy: 09/10/1986 SOUTH BAY AUTO CARE 25535 HAWTHORNE BLVD TORRANCE, CA 90505 CAD981653108 HAWTHORNE BLVD TORRANCE, CA 90505 ENVIRONMENTAL MANAGER 25535 HAWTHORNE BLVD TORRANCE, CA 90505 US (213) 373-6357 Not reported 09 Small Small Quantity Generator Handler: generates more than 100 and less than 1000 kg of hazardous waste during any calendar month and accumulates less than 6000 kg of	
SSE < 1/8 0.030 mi. 160 ft. Relative: Lower Actual:	25535 HAWTHORNE BLVD TORRANCE, CA 90505 Site 3 of 4 in cluster A RCRA-SQG: Date form received by agen Facility name: Facility address: EPA ID: Mailing address: Contact: Contact address: Contact address: Contact country: Contact telephone: Contact telephone: Contact email: EPA Region: Classification:	FINDS Acy: 09/10/1986 SOUTH BAY AUTO CARE 25535 HAWTHORNE BLVD TORRANCE, CA 90505 CAD981653108 HAWTHORNE BLVD TORRANCE, CA 90505 ENVIRONMENTAL MANAGER 25535 HAWTHORNE BLVD TORRANCE, CA 90505 US (213) 373-6357 Not reported 09 Small Small Quantity Generator Handler: generates more than 100 and less than 1000 kg of hazardous waste during any calendar month and accumulates less than 6000 kg of hazardous waste at any time; or generates 100 kg or less of hazardous	CAD981653108
SSE < 1/8 0.030 mi. 160 ft. Relative: Lower Actual:	25535 HAWTHORNE BLVD TORRANCE, CA 90505 Site 3 of 4 in cluster A RCRA-SQG: Date form received by agen Facility name: Facility address: EPA ID: Mailing address: Contact: Contact address: Contact address: Contact country: Contact telephone: Contact telephone: Contact email: EPA Region: Classification:	FINDS Acy: 09/10/1986 SOUTH BAY AUTO CARE 25535 HAWTHORNE BLVD TORRANCE, CA 90505 CAD981653108 HAWTHORNE BLVD TORRANCE, CA 90505 ENVIRONMENTAL MANAGER 25535 HAWTHORNE BLVD TORRANCE, CA 90505 US (213) 373-6357 Not reported 09 Small Small Quantity Generator Handler: generates more than 100 and less than 1000 kg of hazardous waste during any calendar month and accumulates less than 6000 kg of hazardous waste at any time; or generates 100 kg or less of hazardous waste during any calendar month, and accumulates more than 1000 kg of	CAD981653108
SSE < 1/8 0.030 mi. 160 ft. Relative: Lower Actual:	25535 HAWTHORNE BLVD TORRANCE, CA 90505 Site 3 of 4 in cluster A RCRA-SQG: Date form received by agen Facility name: Facility address: EPA ID: Mailing address: Contact: Contact address: Contact address: Contact country: Contact telephone: Contact telephone: Contact email: EPA Region: Classification:	FINDS Acy: 09/10/1986 SOUTH BAY AUTO CARE 25535 HAWTHORNE BLVD TORRANCE, CA 90505 CAD981653108 HAWTHORNE BLVD TORRANCE, CA 90505 ENVIRONMENTAL MANAGER 25535 HAWTHORNE BLVD TORRANCE, CA 90505 US (213) 373-6357 Not reported 09 Small Small Quantity Generator Handler: generates more than 100 and less than 1000 kg of hazardous waste during any calendar month and accumulates less than 6000 kg of hazardous waste at any time; or generates 100 kg or less of hazardous	CAD981653108
SSE < 1/8 0.030 mi. 160 ft. Relative: Lower Actual:	25535 HAWTHORNE BLVD TORRANCE, CA 90505 Site 3 of 4 in cluster A RCRA-SQG: Date form received by agen Facility name: Facility address: EPA ID: Mailing address: Contact: Contact address: Contact country: Contact telephone: Contact telephone: Contact email: EPA Region: Classification: Description:	FINDS Acy: 09/10/1986 SOUTH BAY AUTO CARE 25535 HAWTHORNE BLVD TORRANCE, CA 90505 CAD981653108 HAWTHORNE BLVD TORRANCE, CA 90505 ENVIRONMENTAL MANAGER 25535 HAWTHORNE BLVD TORRANCE, CA 90505 US (213) 373-6357 Not reported 09 Small Small Quantity Generator Handler: generates more than 100 and less than 1000 kg of hazardous waste during any calendar month and accumulates less than 6000 kg of hazardous waste at any time; or generates 100 kg or less of hazardous waste during any calendar month, and accumulates more than 1000 kg of	CAD981653108
SSE < 1/8 0.030 mi. 160 ft. Relative: Lower Actual:	25535 HAWTHORNE BLVD TORRANCE, CA 90505 Site 3 of 4 in cluster A RCRA-SQG: Date form received by agen Facility name: Facility address: EPA ID: Mailing address: Contact: Contact address: Contact country: Contact telephone: Contact telephone: Contact email: EPA Region: Classification: Description:	FINDS NCY: 09/10/1986 SOUTH BAY AUTO CARE 25535 HAWTHORNE BLVD TORRANCE, CA 90505 CAD981653108 HAWTHORNE BLVD TORRANCE, CA 90505 ENVIRONMENTAL MANAGER 25535 HAWTHORNE BLVD TORRANCE, CA 90505 US (213) 373-6357 Not reported 09 Small Small Quantity Generator Handler: generates more than 100 and less than 1000 kg of hazardous waste during any calendar month and accumulates less than 6000 kg of hazardous waste at any time; or generates 100 kg or less of hazardous waste during any calendar month, and accumulates more than 1000 kg of hazardous waste at any time; or generates 100 kg or less of hazardous waste during any calendar month, and accumulates more than 1000 kg of hazardous waste at any time; or generates 100 kg or less of hazardous waste during any calendar month, and accumulates more than 1000 kg of hazardous waste at any time; or generates 100 kg or less of hazardous waste during any calendar month, and accumulates more than 1000 kg of hazardous waste at any time; or generates 100 kg or less of hazardous waste during any calendar month, and accumulates more than 1000 kg of hazardous waste at any time; or generates 100 kg or less of hazardous	CAD981653108
SSE < 1/8 0.030 mi. 160 ft. Relative: Lower Actual:	25535 HAWTHORNE BLVD TORRANCE, CA 90505 Site 3 of 4 in cluster A RCRA-SQG: Date form received by agen Facility name: Facility address: EPA ID: Mailing address: Contact: Contact address: Contact country: Contact telephone: Contact telephone: Contact email: EPA Region: Classification: Description: Owner/Operator Summary: Owner/Operator name:	FINDS Acy: 09/10/1986 SOUTH BAY AUTO CARE 25535 HAWTHORNE BLVD TORRANCE, CA 90505 CAD981653108 HAWTHORNE BLVD TORRANCE, CA 90505 ENVIRONMENTAL MANAGER 25535 HAWTHORNE BLVD TORRANCE, CA 90505 US (213) 373-6357 Not reported 09 Small Small Quantity Generator Handler: generates more than 100 and less than 1000 kg of hazardous waste during any calendar month and accumulates less than 6000 kg of hazardous waste at any time; or generates 100 kg or less of hazardous waste during any calendar month, and accumulates more than 1000 kg or hazardous waste at any time; or generates 100 kg or less of hazardous waste during any calendar month, and accumulates more than 1000 kg or hazardous waste at any time	CAD981653108
SSE < 1/8 0.030 mi. 160 ft. Relative: Lower Actual:	25535 HAWTHORNE BLVD TORRANCE, CA 90505 Site 3 of 4 in cluster A RCRA-SQG: Date form received by agen Facility name: Facility address: EPA ID: Mailing address: Contact: Contact address: Contact country: Contact telephone: Contact telephone: Contact email: EPA Region: Classification: Description:	FINDS NCY: 09/10/1986 SOUTH BAY AUTO CARE 25535 HAWTHORNE BLVD TORRANCE, CA 90505 CAD981653108 HAWTHORNE BLVD TORRANCE, CA 90505 ENVIRONMENTAL MANAGER 25535 HAWTHORNE BLVD TORRANCE, CA 90505 US (213) 373-6357 Not reported 09 Small Small Quantity Generator Handler: generates more than 100 and less than 1000 kg of hazardous waste during any calendar month and accumulates less than 6000 kg of hazardous waste at any time; or generates 100 kg or less of hazardous waste during any calendar month, and accumulates more than 1000 kg of hazardous waste at any time; or generates 100 kg or less of hazardous waste during any calendar month, and accumulates more than 1000 kg of hazardous waste at any time; or generates 100 kg or less of hazardous waste during any calendar month, and accumulates more than 1000 kg of hazardous waste at any time; or generates 100 kg or less of hazardous waste during any calendar month, and accumulates more than 1000 kg of hazardous waste at any time; or generates 100 kg or less of hazardous waste during any calendar month, and accumulates more than 1000 kg of hazardous waste at any time; or generates 100 kg or less of hazardous	CAD981653108

Database(s)

EDR ID Number EPA ID Number

#### SOUTH BAY AUTO CARE (Continued)

Owner/operator country: Owner/operator telephone: Legal status: Owner/Operator Type: Owner/Op start date: Owner/Op end date:	NOT REQUIRED, ME 99999 Not reported (415) 555-1212 Private Owner Not reported Not reported
Owner/operator name: Owner/operator address:	NOT REQUIRED NOT REQUIRED NOT REQUIRED, ME 99999
Owner/operator country:	Not reported
Owner/operator telephone:	(415) 555-1212
Legal status:	Private
Owner/Operator Type:	Operator
Owner/Op start date:	Not reported
Owner/Op end date:	Not reported
landler Activities Summary:	
U.S. importer of hazardous wa	
Mixed waste (haz. and radioad	,
Recycler of hazardous waste:	No
Transporter of hazardous was	
Treater, storer or disposer of H	
Underground injection activity:	No
On-site burner exemption:	No
Furnace exemption:	No
Used oil fuel burner:	No
Used oil processor:	No
User oil refiner:	No
Used oil fuel marketer to burne	er: No

Violation Status:

No violations found

No

No

No

110002738477

FINDS:

Н

Registry ID:

Used oil Specification marketer:

Used oil transfer facility:

Used oil transporter:

Environmental Interest/Information System

RCRAInfo is a national information system that supports the Resource Conservation and Recovery Act (RCRA) program through the tracking of events and activities related to facilities that generate, transport, and treat, store, or dispose of hazardous waste. RCRAInfo allows RCRA program staff to track the notification, permit, compliance, and corrective action activities required under RCRA.

1000404977

Map ID		MAP FINDINGS		
Map ID Direction	L	MAF FINDINGS		
Distance Elevation	Site		Database(s)	EDR ID Number EPA ID Number
A4 SSE < 1/8 0.030 mi.	SHELL SERVICE STATION 25535 HAWTHORNE BLVD , CA		UST	U003998303 N/A
160 ft.	Site 4 of 4 in cluster A			
Relative: Lower	TORRANCE UST: Region: TORRANCE			
Actual:	Facility ID: 99978 Suite: Not reported			
245 ft.	Facility Status: Inactive			
В5	MOBIL 11-MRK		LUST	U001564233
North	24510 HAWTHORNE BLVD		HIST UST	N/A
< 1/8 0.055 mi.	TORRANCE, CA 90505		CHMIRS	
292 ft.	Site 1 of 12 in cluster B			
Relative:	LUST:			
Lower	Region: Global Id:	STATE T0603782028		
Actual:	Latitude:	33.798998		
160 ft.	Longitude:	-118.350666		
	Case Type:	LUST Cleanup Site		
	Status:	Completed - Case Closed		
	Status Date:	10/15/2007		
	Lead Agency:	TORRANCE, CITY OF		
	Case Worker:	KL		
	Local Agency:	TORRANCE, CITY OF		
	RB Case Number:	905050243		
	LOC Case Number:	Not reported		
	File Location: Potential Media Affect:	Not reported Soil		
	Potential Contaminants of Concern:			
	Site History:	Not reported		
	-			
	Click here to access the California G	ieo I racker records for this facility:		
	Contact:	T0000700000		
	Global Id:	T0603782028		
	Contact Type: Contact Name:	Local Agency Caseworker KENNETH LEW		
	Organization Name:	TORRANCE, CITY OF		
	Address:	3031 TORRANCE BLVD.		
	City:	TORRANCE		
	Email:	Not reported		
	Phone Number:	3106182973		
	Global Id:	T0603782028		
	Contact Type:	Regional Board Caseworker		
	Contact Name:	CURT M. CHARMLEY		
	Organization Name:	LOS ANGELES RWQCB (REGION 4)		
	Address:	320 W. 4TH ST., SUITE 200		
	City:	LOS ANGELES		
	Email: Phone Number:	ccharmley@waterboards.ca.gov		
		Not reported		
	Status History:			
	Global Id:	T0603782028		
	Status:	Completed - Case Closed		

T0603782028 Completed - Case Closed

Status:

Database(s)

EDR ID Number **EPA ID Number** 

#### MOBI

OBIL 11-MRK (Continued)	
Status Date:	10/15/2007
Global Id: Status: Status Date:	T0603782028 Open - Case Begin Date 07/29/2002
Global Id: Status: Status Date:	T0603782028 Open - Site Assessment 07/30/2002
Regulatory Activities: Global Id: Action Type: Date: Action: Global Id: Action Type: Date: Action:	T0603782028 Other 07/29/2002 Leak Discovery T0603782028 Other 07/30/2002 Leak Reported
LUST REG 4: Region: Regional Board:	4 04

#### County: Los Angeles Facility Id: 905050243 Status: Preliminary site assessment underway Substance: Gasoline Substance Quantity: Not reported Local Case No: Not reported Case Type: Soil Abatement Method Used at the Site: Not reported Global ID: T0603782028 W Global ID: Not reported Staff: Not reported 19038 Local Agency: Cross Street: NEWTON ST. Enforcement Type: Not reported 7/29/2002 Date Leak Discovered: Date Leak First Reported: 7/30/2002 Date Leak Record Entered: Not reported Date Confirmation Began: Not reported Date Leak Stopped: Not reported Date Case Last Changed on Database: Not reported Date the Case was Closed: Not reported How Leak Discovered: OM How Leak Stopped: Other Means Cause of Leak: UNK Leak Source: UNK Operator: Not reported Water System: Not reported Well Name: Not reported Approx. Dist To Production Well (ft): Not reported Source of Cleanup Funding: UNK Preliminary Site Assessment Workplan Submitted: Not reported

#### U001564233

Database(s)

EDR ID Number EPA ID Number

#### U001564233

#### MOBIL 11-MRK (Continued)

Preliminary Site Assessme Pollution Characterization B Remediation Plan Submitte Remedial Action Underway Post Remedial Action Moni Enforcement Action Date: Historical Max MTBE Date: Hist Max MTBE Conc in Gr Hist Max MTBE Conc in So Significant Interim Remedia GW Qualifier: Soil Qualifier:	Began: ed: /: itoring Be : roundwate pil:	gan: er: Taken:	7/30/2002 Not reported Not reported Not reported Not reported Not reported Not reported 77000 Not reported
Organization:	Not rep		
Owner Contact:	Not rep		
Responsible Party:	NICK P		
RP Address:		. 190TH ST., <sup>-</sup>	TPT2
Program:	LUST		
Lat/Long:	0/0		
Local Agency Staff:	Not rep		
Beneficial Use:	Not rep		
Priority:	Not rep		
Cleanup Fund Id: Suspended:	Not rep		
Assigned Name:	Not rep		
Summary:	Not rep		
Cuminary.	notrop	ontou	
HIST UST:		07475	
Region: Facility ID:		STATE	0
Facility Type:		0000003969 Gas Station	9
Other Type:		Not reported	
Contact Name:		SAME	
Telephone:		2133752830	
Owner Name:		MOBIL OIL C	CORP
Owner Address:		612 S. FLOV	
Owner City, St, Zip:			ES, CA 90017
Total Tanks:		0004	
Tank Num:		001	
Container Num:		U	
Year Installed:		Not reported	
Tank Capacity:		00000280	
Tank Used for:		WASTE	
Type of Fuel:		WASTE OIL	
Container Construction Thi Leak Detection:	CKNESS:	Not reported Stock Invent	~*
Leak Detection.		Slock Invento	
Tank Num:		002	
Container Num:		4	
Year Installed:		Not reported	
Tank Capacity:		00010000	
Tank Used for:		PRODUCT	
Type of Fuel:		Not reported	
	Container Construction Thickness:		
Leak Detection:	0.0.000.	Not reported	
		Stock Invento	or
Tank Num:		•	or

Database(s)

EDR ID Number EPA ID Number

#### MOBIL 11-MRK (Continued)

Container Num:	3
Year Installed:	1968
Tank Capacity:	00008000
Tank Used for:	PRODUCT
Type of Fuel:	REGULAR
Container Construction Thickness:	Not reported
Leak Detection:	Stock Inventor
Tank Num:	004
Container Num:	2
Year Installed:	1971
Tank Capacity:	00006000
Tank Used for:	PRODUCT
Type of Fuel:	PREMIUM
Container Construction Thickness:	Not reported
Leak Detection:	Stock Inventor
CHMIRS: OES Incident Number: OES notification: OES Date: OES Time: Incident Date: <b>Date Completed:</b> Property Use: Agency Id Number: Agency Incident Number: Time Notified: Time Completed: Surrounding Area: Estimated Temperature: Property Management: More Than Two Substances Involve Resp Agncy Personel # Of Decontan Responding Agency Personel # Of I Responding Agency Personel # Of I Others Number Of Decontaminated: Others Number Of Fatalities: Vehicle License Number: Vehicle License Number: Vehicle Id Number: CA DOT PUC/ICC Number: Company Name: Reporting Officer Name/ID: Report Date: Facility Telephone: Waterway: Spill Site: Cleanup By: Containment: What Happened: Type: Measure: Other:	minated: Not reported njuries: Not reported Fatalities: Not reported

#### U001564233

Database(s)

EDR ID Number **EPA ID Number** 

#### MOBIL 11-MRK (Continued)

U001564233

0001
Not reported
2002
Vederoot
7/29/200212:00:00 AM
Torrance Fire Department
Not reported
Unknown
Service Station
Not reported
petroleum products
0.000000
0
Not reported
Not reported
0
0
0
Not reported
Soil samples were taken on July 2nd & 3rd. Results of the soil
samples came back today. The soil is contaminated with MTBE,
hydrocarbons and toluene

#### **MOBIL SERVICE STATION 11-MRK B6** 24510 S HAWTHORNE BLVD North < 1/8 TORRANCE, CA 90505

#### 0.055 mi. 292 ft. Site 2 of 12 in cluster B

CA FID UST: Relative: Facility ID: 19007051 Lower Regulated By: UTNKA Actual: Regulated ID: 00039699 160 ft. Cortese Code: Not reported . Not reported SIC Code: Facility Phone: 3103733931 Mail To: Not reported 3225 GALLOWS RD Mailing Address: Mailing Address 2: Not reported **TORRANCE 90505** Mailing City, St, Zip: Contact: Not reported Contact Phone: Not reported DUNs Number: Not reported Not reported NPDES Number: EPA ID: Not reported Not reported Comments: Status: Active

S101583885 CA FID UST SWEEPS UST N/A

SWEEPS UST:

Database(s)

EDR ID Number EPA ID Number

### MOBIL SERVICE STATION 11-MRK (Continued)

	· · · ·
Status:	Active
Comp Number:	39699
Number:	1
Board Of Equalization:	44-000400
Referral Date:	03-11-92
Action Date:	03-11-92
Created Date:	02-29-88
Owner Tank Id:	SS123UN01
SWRCB Tank Id:	19-038-039699-000001
Tank Status:	A
Capacity:	10000
Active Date:	06-20-91
Tank Use:	M.V. FUEL
STG:	P
Content:	REG UNLEADED
Number Of Tanks:	4
Status:	Active
Comp Number:	39699
Number:	1
Board Of Equalization:	44-000400
Referral Date:	03-11-92
Action Date:	03-11-92
Created Date:	02-29-88
Owner Tank Id:	SS123UP02
SWRCB Tank Id:	19-038-039699-000002
Tank Status:	A
Capacity:	8000
Active Date:	03-11-92
Tank Use:	M.V. FUEL
STG:	P
Content:	REG UNLEADED
Number Of Tanks:	Not reported
Status:	Active
Comp Number:	39699
Number:	1
Board Of Equalization:	44-000400
Referral Date:	03-11-92
Action Date:	03-11-92
Created Date:	02-29-88
Owner Tank Id:	SS123SU03
SWRCB Tank Id:	19-038-039699-000003
Tank Status:	A
Capacity:	8000
Active Date:	06-20-91
Tank Use:	M.V. FUEL
STG:	P
Content:	REG UNLEADED
Number Of Tanks:	Not reported
Status:	Active
Comp Number:	39699
Number:	1
Board Of Equalization:	44-000400
Referral Date:	03-11-92
Action Date:	03-11-92

Database(s)

EDR ID Number **EPA ID Number** 

S101583885

Created Date:	02-29-88
Owner Tank Id:	SS123WA04
SWRCB Tank Id:	19-038-039699-000004
Tank Status:	А
Capacity:	550
Active Date:	06-20-91
Tank Use:	OIL
STG:	W
Content:	WASTE OIL
Number Of Tanks:	Not reported

B7

North 24510 HAWTHORNE BLVD TORRANCE, CA 90505 < 1/8 0.055 mi. 292 ft. Site 3 of 12 in cluster B EDR Historical Auto Stations: Relative: PARADISE MOBIL Lower Name: Year: 1999 Actual: Address: 24510 HAWTHORNE BLVD 160 ft. PARADISE MOBIL SERVICE Name: Year: 2001 24510 HAWTHORNE BLVD Address: PARADISE MOBIL SERVICE Name: Year: 2002

Address:	24510 HAWTHORNE BLVD
Name: Year	HILLSIDE MOBIL AUTO CTR 2003
Address:	24510 HAWTHORNE BLVD

B8	MOBIL SERVICE STATION 11-MRK
North	24510 HAWTHORNE BLVD
< 1/8	TORRANCE, CA 90505

292 ft. Site 4 of 12 in cluster B UST:

## **Relative:**

0.055 mi.

Lower	Facility ID: Permitting Agency:	39699 TORRANCE, CITY OF
Actual:	Latitude:	33.8005699
160 ft.	Longitude:	-118.3495113

## TORRANCE UST:

Region:	TORRANCE
Facility ID:	39699
Suite:	Not reported
Facility Status:	Inactive

EDR US Hist Auto Stat 1015359223 N/A

> UST U003659434 N/A

TC4340128.2s Page 22

Database(s)

B9 North < 1/8	HILLSIDE AUTO REPAIR 24505 HAWTHORNE BLVD TORRANCE, CA 90505	RCRA NonGen / NLR 1005441171 FINDS CAR000116327 HAZNET
0.062 mi. 325 ft.	Site 5 of 12 in cluster B	
Relative:	RCRA NonGen / NLR:	
Lower	Date form received by agency	<i>y</i> :03/13/2013
	Facility name:	CHEVRON STATION 90826
Actual:	Facility address:	24505 HAWTHORNE BLVD
157 ft.		TORRANCE, CA 90505
	EPA ID: Mailing address:	CAR000116327 PO BOX 6004
	Maining address.	SAN RAMON, CA 94583
	Contact:	KATHY NORRIS SLUSHER
	Contact address:	PO BOX 6004
		SAN RAMON, CA 94583
	Contact country:	US
	Contact telephone:	877-386-6044
	Contact email:	NAWTDESK@CHEVRON.COM
	EPA Region:	09 Nua Casarata
	Classification: Description:	Non-Generator Handler: Non-Generators do not presently generate hazardous waste
	Description.	Tranuler. Non-Generators do not presently generate nazardous waste
	Owner/Operator Summary:	
	Owner/operator name:	KATHY NORRIS SLUSHER
	Owner/operator address:	Not reported Not reported
	Owner/operator country:	US
	Owner/operator telephone:	Not reported
	Legal status:	Private
	Owner/Operator Type:	Operator
	Owner/Op start date:	04/13/1984
	Owner/Op end date:	Not reported
	Owner/operator name:	CHEVRON USA
	Owner/operator address:	PO BOX 6004
		SAN RAMON, CA 94583
	Owner/operator country:	US
	Owner/operator telephone:	877-386-6044 Briveto
	Legal status: Owner/Operator Type:	Private Owner
	Owner/Op start date:	04/13/1984
	Owner/Op end date:	Not reported
	Liste allow Antibility of Ocean and	
	Handler Activities Summary: U.S. importer of hazardous wa	aste: No
	Mixed waste (haz. and radioa	
	Recycler of hazardous waste:	,
	Transporter of hazardous waste	
	Treater, storer or disposer of	
	Underground injection activity	
	On-site burner exemption:	No
	Furnace exemption:	No
	Used oil fuel burner:	No
	Used oil processor: User oil refiner:	No No
	Used oil fuel marketer to burn	

Database(s)

EDR ID Number EPA ID Number

1005441171

ation marketer: facility: ter:	No No
CHE	6/2002 VRON STATION 90826 Il Quantity Generator
	1 TABLE WASTE
-	8 IZENE
Νον	riolations found
1100	055691700
	•
1100	012538058
California Hazard provides Caliform generators, trans facilities. RCRAInfo is a na Conservation and events and activi and treat, store, o program staff to t corrective action UORS (California Waste Managem	System dous Waste Tracking System - Datamart (HWTS-DATAMART) ia with information on hazardous waste shipments for porters, and treatment, storage, and disposal ational information system that supports the Resource d Recovery Act (RCRA) program through the tracking of ties related to facilities that generate, transport, or dispose of hazardous waste. RCRAInfo allows RCRA rack the notification, permit, compliance, and activities required under RCRA. a - Used Oil Recycling System). California Integrated ent Board (CIWMB) helps communities establish and promote ction opportunities for used oil and used oil filters.
Kathy Norris 9258425931 Not reported PO BOX 6004 p: San Ramon, ( Not reported	I CA 94583
	facility: ter: s: ed by agency: 05/1 CHE Sma D00 IGNI D01 BEN No v 1100 terest/Information STATE MASTER 1100 terest/Information California Hazard provides Californ generators, trans facilities. RCRAInfo is a na Conservation and events and activi and treat, store, o program staff to t corrective action UORS (California Waste Managem convenient colled 1005441171 2006 CAR0001163 Kathy Norris 9258425931 Not reported PO BOX 6002 p: San Ramon, 0 Not reported CAD0970309

EDR ID Number Database(s) EPA ID Number

# HILLSIDE AUTO REPAIR (Continued)

Disposal Method:	Discharge To Sewer/Potw Or Npdes(With Prior StorageWith Or Without Treatment)
Tons:	0.31
Facility County:	Los Angeles
envid: Year: GEPAID: Contact: Telephone: Mailing Name: Mailing Address: Mailing City,St,Zip: Gen County: TSD EPA ID: TSD County: Waste Category: Disposal Method: Tons: Facility County:	1005441171 2006 CAR000116327 Kathy Norris 9258425931 Not reported PO BOX 6004 San Ramon, CA 94583 Not reported CAD097030993 Not reported Aqueous solution with total organic residues less than 10 percent Discharge To Sewer/Potw Or Npdes(With Prior StorageWith Or Without Treatment) 0.2 Los Angeles
envid:	1005441171
Year:	2005
GEPAID:	CAR000116327
Contact:	Kathy Norris
Telephone:	9258425931
Mailing Name:	Not reported
Mailing Address:	PO BOX 6004
Mailing City,St,Zip:	San Ramon, CA 94583
Gen County:	Not reported
TSD EPA ID:	CAD008302903
TSD County:	Not reported
Waste Category:	Aqueous solution with total organic residues less than 10 percent
Disposal Method:	Recycler
Tons:	0.37
Facility County:	Los Angeles
envid:	1005441171
Year:	2003
GEPAID:	CAR000116327
Contact:	Kathy Norris
Telephone:	9258425931
Mailing Name:	Not reported
Mailing Address:	PO BOX 6004
Mailing City,St,Zip:	San Ramon, CA 94583
Gen County:	Not reported
TSD EPA ID:	CAD008302903
TSD County:	Not reported
Waste Category:	Aqueous solution with total organic residues less than 10 percent
Disposal Method:	Recycler
Tons:	0.02
Facility County:	Los Angeles

1005441171

Database(s)

B10 North < 1/8	90826 24505 HAWTHORNE BLVD TORRANCE, CA 90505		HIST UST	U001564196 N/A
0.062 mi. 325 ft.	Site 6 of 12 in cluster B			
< 1/8 0.062 mi.	TORRANCE, CA 90505	STATE 00000061910 Gas Station Not reported CARNEY, DAVID G 2133789152 CHEVRON U.S.A. INC. 575 MARKET SAN FRANCISCO, CA 94105 0004 001 1 1965 0001000 PRODUCT Not reported 000250 Stock Inventor 002 2 1965 0001000 PRODUCT Not reported 0000250 Stock Inventor 003 3 1965 0000500 PRODUCT Not reported 0000250 Stock Inventor 003 3 1965 00005000 PRODUCT Not reported 0000250 Stock Inventor		
	Container Num: Year Installed: Tank Capacity: Tank Used for: Type of Fuel: Container Construction Thickness: Leak Detection:	4 1965 00000550 WASTE Not reported 0000100 Stock Inventor		

EDR ID Number Database(s) EPA ID Number

B11 North < 1/8 0.062 mi.	24505 HAWTHORNE BLVE TORRANCE, CA 90505		EDR US Hist Auto Stat	1015359176 N/A
325 ft.	Site 7 of 12 in cluster B			
Relative: Lower Actual: 157 ft.	EDR Historical Auto Static Name: Year: Address:	ons: CHEVRON STATIONS 1999 24505 HAWTHORNE BLVD		
157 ft.	Name: Year: Address: Name: Year: Address: Name: Year: Address: Name: Year: Address: Name: Year: Address: Name: Year: Address: Name: Year: Address:	HILLSIDE CHEVRON 2001 24505 HAWTHORNE BLVD HILLSIDE CHEVRON 2005 24505 HAWTHORNE BLVD HILLSIDE CHEVRON 2006 24505 HAWTHORNE BLVD CHEVRON 2007 24505 HAWTHORNE BLVD HILLSIDE CHEVRON 2010 24505 HAWTHORNE BLVD HILLSIDE CHEVRON 2011 24505 HAWTHORNE BLVD HILLSIDE CHEVRON		
	Name: Year: Address:	HILLSIDE CHEVRON 2012 24505 HAWTHORNE BLVD		

## B12 CHEVRON STATION #90826

North < 1/8 0.062 mi. 325 ft.	24505 HAWTHORNE BLVD TORRANCE, CA 90505 Site 8 of 12 in cluster B	
525 11.	Site 0 01 12 in cluster D	
Relative:	UST:	
Lower	Facility ID:	61910
	Permitting Agency:	TORRANCE, CITY OF
Actual:	Latitude:	33.8004936
157 ft.	Longitude:	-118.3502003
	TORRANCE UST:	

Region:	TORRANCE
Facility ID:	61910
Suite:	Not reported
Facility Status:	Active

UST U003799351 N/A

Database(s)

B13 North < 1/8 0.062 mi.	CHEVRON STATION #9082 24505 S HAWTHORNE BLV TORRANCE, CA 90505		CA FID UST SWEEPS UST	S101586060 N/A
325 ft.	Site 9 of 12 in cluster B			
Relative: Lower Actual: 157 ft.	Regulated By:URegulated ID:0Cortese Code:NSIC Code:NFacility Phone:2Mail To:NMailing Address:PMailing Address 2:NMailing City,St,Zip:TContact:NDUNs Number:NNPDES Number:NEPA ID:N	9037182 TNKA 0061910 ot reported ot reported 133789231 ot reported .O. BOX ot reported ORRANCE 90505 ot reported ot reported		
	Status: A	ctive		
	SWEEPS UST: Status: Comp Number: Number: Board Of Equalization: Referral Date: Action Date: Created Date: Owner Tank Id: SWRCB Tank Id: Tank Status: Capacity: Active Date: Tank Use: STG: Content: Number Of Tanks: Status: Comp Number: Number: Board Of Equalization: Referral Date: Action Date: Created Date: Owner Tank Id: SWRCB Tank Id: Tank Status: Capacity:	01-03-91 01-03-91 02-29-88 SS125UN06 19-038-061910-000006 A 10000 01-10-92 M.V. FUEL P REG UNLEADED 4 Active 61910 1		
	Active Date: Tank Use: STG: Content: Number Of Tanks:	01-10-92 M.V. FUEL P REG UNLEADED Not reported		

Database(s)

EDR ID Number EPA ID Number

WRON STATION #90620	(Continued)
Status:	Active
Comp Number:	61910
Number: Board Of Equalization: Referral Date: Action Date: Created Date: Owner Tank Id: SWRCB Tank Id: Tank Status: Capacity: Active Date: Tank Use: STG: Content: Number Of Tanks:	1 44-010727 01-03-91 02-29-88 SS125UP08 19-038-061910-000008 A 10000 01-10-92 M.V. FUEL P LEADED Not reported
Status:	Active
Comp Number:	61910
Number:	1
Board Of Equalization:	44-010727
Referral Date:	01-03-91
Action Date:	01-03-91
Created Date:	02-29-88
Owner Tank Id:	SS125WA09
SWRCB Tank Id:	19-038-061910-000009
Tank Status:	A
Capacity:	1000
Active Date:	01-10-92
Tank Use:	OIL
STG:	W
Content:	WASTE OIL
Number Of Tanks:	Not reported
Status: Comp Number: Number: Board Of Equalization: Referral Date: Action Date: Created Date: Owner Tank Id: SWRCB Tank Id: Tank Status: Capacity: Active Date: Tank Use: STG: Content: Number Of Tanks:	Not reported 61910 Not reported 44-010727 Not reported Not reported Not reported 19-038-061910-000001 Not reported 8000 Not reported M.V. FUEL PRODUCT REG UNLEADED 5
Status:	Not reported
Comp Number:	61910
Number:	Not reported
Board Of Equalization:	44-010727
Referral Date:	Not reported
Action Date:	Not reported

Database(s)

EDR ID Number EPA ID Number

# CHEVRON STATION #90826 (Continued)

Created Date: Owner Tank Id: SWRCB Tank Id: Tank Status: Capacity: Active Date: Tank Use: STG: Content: Number Of Tanks:	Not reported Not reported 19-038-061910-000002 Not reported 8000 Not reported M.V. FUEL PRODUCT LEADED Not reported
Status: Comp Number: Number: Board Of Equalization: Referral Date: Action Date: Created Date: Owner Tank Id: SWRCB Tank Id: Tank Status: Capacity: Active Date: Tank Use: STG: Content: Number Of Tanks:	Not reported 61910 Not reported 44-010727 Not reported Not reported Not reported 19-038-061910-000003 Not reported 10000 Not reported M.V. FUEL PRODUCT REG UNLEADED Not reported
Status: Comp Number: Number: Board Of Equalization: Referral Date: Action Date: Created Date: Owner Tank Id: SWRCB Tank Id: Tank Status: Capacity: Active Date: Tank Use: STG: Content: Number Of Tanks:	Not reported 61910 Not reported 44-010727 Not reported Not reported Not reported 19-038-061910-000004 Not reported 280 Not reported OIL WASTE WASTE OIL Not reported
Status: Comp Number: Number: Board Of Equalization: Referral Date: Action Date: Created Date: Owner Tank Id: SWRCB Tank Id: Tank Status: Capacity: Active Date:	Not reported 61910 Not reported 44-010727 Not reported Not reported Not reported 19-038-061910-000005 Not reported 15000 Not reported

Map ID Direction		MAP FINDINGS	
Distance Elevation	Site	Database(s)	EDR ID Number EPA ID Number
	CHEVRON STATION #90820 Tank Use: STG:	M.V. FUEL PRODUCT	S101586060
	Content: Number Of Tanks:	REG UNLEADED Not reported	
14 SE < 1/8 0.076 mi. 400 ft.	25550 HAWTHORNE BLVD TORRANCE, CA 90505	EDR US Hist Cleaners	1015029226 N/A
Relative: Lower	EDR Historical Cleaners: Name: Year:	RIGHTWAY CARPET CLEANING 2005	
Actual: 221 ft.	Address:	25550 HAWTHORNE BLVD	
B15 NNE < 1/8 0.079 mi.	ALS JAGUAR INC 3735 NEWTON TORRANCE, CA 90505	RCRA-SQG FINDS HAZNET	1000120583 CAD982049702
417 ft.	Site 10 of 12 in cluster B		
Relative: Lower Actual: 151 ft.	RCRA-SQG: Date form received by a Facility name: Facility address: EPA ID: Contact: Contact address: Contact country: Contact country: Contact telephone: Contact email: EPA Region: Classification: Description:	ALS JAGUAR INC 3735 NEWTON TORRANCE, CA 90505 CAD982049702 ENVIRONMENTAL MANAGER 3735 NEWTON TORRANCE, CA 90505 US (213) 326-4110 Not reported 09 Small Small Quantity Generator Handler: generates more than 100 and less than 1000 kg of hazardous waste during any calendar month and accumulates less than 6000 kg of hazardous waste at any time; or generates 100 kg or less of hazardous waste during any calendar month, and accumulates more than 1000 kg of hazardous waste at any time	
	Owner/Operator Summary Owner/operator name: Owner/operator addres: Owner/operator country Owner/operator telepho Legal status: Owner/Operator Type: Owner/Op start date: Owner/Op end date: Owner/operator name: Owner/operator addres:	AL RUCHS s: NOT REQUIRED NOT REQUIRED, ME 99999 r: Not reported one: (415) 555-1212 Private Owner Not reported Not reported NOT REQUIRED	

Database(s)

EDR ID Number **EPA ID Number** 

## 1000120583

## ALS JAGUAR INC (Continued)

Owner/operator country:	Not reported
Owner/operator telephone:	(415) 555-1212
Legal status:	Private
Owner/Operator Type:	Operator
Owner/Op start date:	Not reported
Owner/Op end date:	Not reported

Handler Activities Summary:	
U.S. importer of hazardous waste:	No
Mixed waste (haz. and radioactive):	No
Recycler of hazardous waste:	No
Transporter of hazardous waste:	No
Treater, storer or disposer of HW:	No
Underground injection activity:	No
On-site burner exemption:	No
Furnace exemption:	No
Used oil fuel burner:	No
Used oil processor:	No
User oil refiner:	No
Used oil fuel marketer to burner:	No
Used oil Specification marketer:	No
Used oil transfer facility:	No
Used oil transporter:	No

Violation Status:

No violations found

#### FINDS:

Registry ID:

110002788396

Environmental Interest/Information System

 $\ensuremath{\mathsf{RCRAInfo}}$  is a national information system that supports the Resource Conservation and Recovery Act (RCRA) program through the tracking of events and activities related to facilities that generate, transport, and treat, store, or dispose of hazardous waste. RCRAInfo allows RCRA program staff to track the notification, permit, compliance, and corrective action activities required under RCRA.

#### STATE MASTER

#### HAZNET:

envid:	1000120583
Year:	2001
GEPAID:	CAD982049702
Contact:	KENT BUECHS
Telephone:	3103738266
Mailing Name:	Not reported
Mailing Address:	3735 NEWTON ST
Mailing City,St,Zip:	TORRANCE, CA 905056553
Gen County:	Not reported
TSD EPA ID:	CAT000613893
TSD County:	Not reported
Waste Category:	Aqueous solution with total organic residues less than 10 percent
Disposal Method:	Transfer Station
Tons:	0.12
Facility County:	Los Angeles

B16 NNE < 1/8 0.079 mi.	3735 NEWTON ST TORRANCE, CA 905	05	EDR US Hist Auto Stat	1015455616 N/A
417 ft.	Site 11 of 12 in cluste	er B		
Relative: Lower	EDR Historical Auto Name: Year:	Stations: JAGUAR ALS SERVICE & REPAIR 2006		
Actual: 151 ft.	Address:	3735 NEWTON ST		
	Name: Year: Address: Name: Year: Address: Name: Year: Address:	JAGUARALS SVC & REPAIR 2010 3735 NEWTON ST ALS JAGUAR SERVICE & REPAIR 2011 3735 NEWTON ST ALS JAGUAR SERVICE & REPAIR 2012 3735 NEWTON ST		
B17 NNE < 1/8 0.079 mi.	UNKNOWN 3733 NEWTON ST , CA		UST	U003998373 N/A
417 ft. Relative: Lower	Site 12 of 12 in cluste TORRANCE UST: Region: Facility ID:	TORRANCE 99992		
Actual	Cultor	Nature estad		

602 ft.       Site 1 of 8 in cluster C         Relative:       HIST UST:         Lower       Region:       STATE         Facility ID:       00000055422         Actual:       Facility Type:       Gas Station	C18 North < 1/8 0.114 mi.	UNION OIL SERVICE STATION 6116 24467 HAWTHORNE BLVD TORRANCE, CA 90505	
Lower Region: STATE Facility ID: 00000055422	602 ft.	Site 1 of 8 in cluster C	
140 ft.       Other Type:       Not reported         Contact Name:       SEUNG KUL CHOI         Telephone:       2133785766         Owner Name:       UNION OIL COMPANY OF CALIFORNI         Owner Address:       3701 WILSHIRE BOULEVARD-SUITE         Owner City,St,Zip:       LOS ANGELES, CA 90010         Total Tanks:       001         Container Num:       6116-00         Year Installed:       Not reported         Tank Capacity:       00000007         Tank Used for:       WASTE	Lower Actual:	Region: Facility ID: Facility Type: Other Type: Contact Name: Telephone: Owner Name: Owner Address: Owner City,St,Zip: Total Tanks: Tank Num: Container Num: Year Installed: Tank Capacity:	00000055422 Gas Station Not reported SEUNG KUL CHOI 2133785766 UNION OIL COMPANY OF CALIFORNI 3701 WILSHIRE BOULEVARD-SUITE LOS ANGELES, CA 90010 0001 001 6116-00 Not reported 00000607

Not reported

Inactive

Actual: 151 ft.

Suite:

Facility Status:

HIST UST U001564242 N/A

Map ID Direction		MAP FINDINGS			
Distance Elevation	Site		Database(s)	EDR ID Number EPA ID Number	
	UNION OIL SERVICE STATION 6116 (0 Type of Fuel:	Continued) WASTE OIL		U001564242	
	Container Construction Thickness: Leak Detection:	Not reported None			
C19 North < 1/8 0.114 mi. 602 ft.	SERVICE STATION 6116 24467 HAWTHORNE BLVD TORRANCE, CA 90505 Site 2 of 8 in cluster C		HIST UST	U001564228 N/A	
Relative: Lower	HIST UST: Region:	STATE			
Actual: 140 ft.	Facility ID: Facility Type: Other Type: Contact Name: Telephone: Owner Name: Owner Address: Owner City,St,Zip: Total Tanks:	0000007708 Gas Station Not reported SEUNG KUL CHOI 2133785766 UNION OIL COMPANY OF CALIFORNI 3701 WILSHIRE BOULEVARD-SUITE LOS ANGELES, CA 90010 0003			
	Tank Num: Container Num: Year Installed: Tank Capacity: Tank Used for: Type of Fuel: Container Construction Thickness: Leak Detection:	001 6616-4 1969 00000550 WASTE WASTE OIL Not reported Stock Inventor, Pressure Test			
	Tank Num: Container Num: Year Installed: Tank Capacity: Tank Used for: Type of Fuel: Container Construction Thickness: Leak Detection:	002 6616-2 1969 00009940 PRODUCT PREMIUM Not reported Stock Inventor, Pressure Test			
	Tank Num: Container Num: Year Installed: Tank Capacity: Tank Used for: Type of Fuel: Container Construction Thickness: Leak Detection:	003 6116-1 1969 00009940 PRODUCT UNLEADED Not reported Stock Inventor, Pressure Test			

Database(s)

C20 North < 1/8 0.114 mi. 602 ft.	UNION SERVICE STATION 24467 S HAWTHORNE BL TORRANCE, CA 90505 Site 3 of 8 in cluster C		CA FID UST SWEEPS UST	S101585395 N/A
Relative: Lower Actual: 140 ft.	Regulated By: L Regulated ID: C Cortese Code: N	9023171 JTNKA 00007708 Vot reported Vot reported		
	Mail To: N Mailing Address: S Mailing Address 2: N Mailing City,St,Zip: T Contact: N	2133785766 Not reported D11 WILSHIRE BLVD Not reported FORRANCE 90505 Not reported Not reported		
	DUNs Number: N NPDES Number: N EPA ID: N Comments: N	Not reported Not reported Not reported Not reported Active		
	SWEEPS UST: Status: Comp Number: Number: Board Of Equalization: Referral Date: Action Date: Created Date: Owner Tank Id: SWRCB Tank Id: Tank Status: Capacity: Active Date: Tank Use: STG: Content: Number Of Tanks:	Active 7708 1 44-010624 04-22-92 04-22-92 02-29-88 SS122WA01 19-038-007708-000001 A 550 08-09-90 OIL W WASTE OIL 3		
	Status: Comp Number: Number: Board Of Equalization: Referral Date: Action Date: Created Date: Owner Tank Id: SWRCB Tank Id: Tank Status: Capacity: Active Date: Tank Use: STG: Content: Number Of Tanks:	Active 7708 1 44-010624 04-22-92 02-29-88 SS122UN02 19-038-007708-000002 A 9940 08-09-90 M.V. FUEL P REG UNLEADED Not reported		

## MAP FINDINGS

UNION SERVICE STATION #6116/WALTERIA UNION (Continued)

2010

Year:

Database(s)

EDR ID Number EPA ID Number

S101585395

	Status: Comp Number: Number: Board Of Equalization: Referral Date: Action Date: Created Date: Owner Tank Id: SWRCB Tank Id: Tank Status: Capacity: Active Date: Tank Use: STG: Content: Number Of Tanks:	Active 7708 1 44-010624 04-22-92 02-29-88 SS122SU03 19-038-007708-000003 A 9940 08-09-90 M.V. FUEL P REG UNLEADED Not reported		
C21 North < 1/8 0.114 mi.	UNION SERVICE STATION 24467 HAWTHORNE BLVD TORRANCE, CA 90505		UST	U003949172 N/A
602 ft.	Site 4 of 8 in cluster C			
Relative: Lower	UST: Facility ID:	7708		
Actual: 140 ft.	Permitting Agency: Latitude: Longitude:	TORRANCE, CITY OF 33.8010141 -118.3501859		
	Facility ID: 7708	eported		
C22 North < 1/8 0.114 mi.	24467 HAWTHORNE BLVD TORRANCE, CA 90505		DR US Hist Auto Stat	1015358655 N/A
602 ft.	Site 5 of 8 in cluster C			
Relative:	EDR Historical Auto Static	ons:		
Lower	Name: Year:	CHOIS UNION SERVICE STATION 1999		
Actual: 140 ft.	Address:	24467 HAWTHORNE BLVD		
	Name:	HILLSIDE AUTOMOTIVE76		
	Year: Address:	2006 24467 HAWTHORNE BLVD		
	Auu 633.			
	Name:	HILLSIDE AUTOMOTIVE76		
	Year: Address:	2008 24467 HAWTHORNE BLVD		
	Name: Year	DAVE CARNEYS HILLSIDE AUTO		

TC4340128.2s Page 36

Database(s)

	(Continued)					1015358655
	Address:	24467 HA	WTHORNE BLVD			
	Name:	HILLSIDE	AUTO REPAIR			
	Year:	2011				
	Address:	24467 HA	WTHORNE BLVD			
	Name:	HILLSIDE	AUTO REPAIR			
	Year:	2012				
	Address:	24467 HA	WTHORNE BLVD			
					_	
C23	CHOI'S UNION SER.				HIST UST	U001564203
North < 1/8	24467 HAWTHORNE BLVD TORRANCE, CA 90505	)				N/A
0.114 mi.	TORRANCE, CA 90303					
602 ft.	Site 6 of 8 in cluster C					
Relative:	HIST UST:					
Lower	Region:		STATE			
Actual:	Facility ID:		00000055544			
140 ft.	Facility Type:		Gas Station			
	Other Type: Contact Name:		Not reported SEUNG K. CHOI			
	Telephone:		2133785766			
	Owner Name:		SEUNG KUL CHOI			
	Owner Address:		24467 HAWTHORNE BLVD.			
	Owner City,St,Zip:		TORRANCE, CA 90505			
	Total Tanks:		0002			
	Tank Num:		001			
	Container Num:		2 Not reported			
	Year Installed: Tank Capacity:		Not reported			
	Tank Used for:		00010000 PRODUCT			
	Type of Fuel:		UNLEADED			
	Container Construction	Thickness:	Not reported			
	Leak Detection:		Sensor Instrument			
	Tank Num:		002			
	Container Num:		1			
	Year Installed:		Not reported			
	Tank Capacity:		0000000			
	Tank Used for:		PRODUCT			
	Type of Fuel: Container Constructior	Thicknoss	PREMIUM Not reported			
	Leak Detection:	T THICKNESS.	None			
					_	
C24				EDR US His	t Cleaners	1015026818
North 1/8-1/4 0.161 mi.	24454 HAWTHORNE BLVI TORRANCE, CA 90505	כ				N/A
848 ft.	Site 7 of 8 in cluster C					
Relative:	EDR Historical Cleaners:					
Lower	Name:	ESSENCE	CLEANERS			
	Year:	2001				
Actual: 132 ft.	Address:	24454 HA	WTHORNE BLVD			

Map ID Direction		MAP FINDINGS		
Distance Elevation	Site		Database(s)	EDR ID Number EPA ID Number
	(Continued)			1015026818
	Name: Year: Address:	ESSENCE CLEANERS 2002 24454 HAWTHORNE BLVD		
	Name: Year: Address:	ESSENCE CLEANERS 2003 24454 HAWTHORNE BLVD		
C25 North 1/8-1/4 0.163 mi.	24433 HAWTHORNE BLVE TORRANCE, CA 90505	•	EDR US Hist Cleaners	1015026787 N/A
861 ft.	Site 8 of 8 in cluster C			
Relative: Lower	EDR Historical Cleaners: Name: Year:	HILLVIEW CLEANERS & LAUNDRY 2011		
Actual: 131 ft.	Address:	24433 HAWTHORNE BLVD		
	Name: Year: Address:	HILLVIEW CLEANERS & LAUNDRY 2012 24433 HAWTHORNE BLVD		
26 NW 1/8-1/4 0.173 mi. 915 ft.	3915 PASEO DE LAS TOR TORRANCE, CA 90505	TUGAS	EDR US Hist Cleaners	1015053182 N/A
Relative: Lower	EDR Historical Cleaners: Name: Year:	AQUATECH CARPET CLEANING 2001		
Actual: 226 ft.	Address:	3915 PASEO DE LAS TORTUGAS		
220 11.	Name: Year:	AQUATECH CARPET CLEANING 2002		
	Address:	3915 PASEO DE LAS TORTUGAS		
	Name: Year:	AQUATECH CARPET CLEANING 2003		
	Address:	3915 PASEO DE LAS TORTUGAS		
	Name: Year:	AQUATECH CARPET CLEANING 2004		
	Address:	3915 PASEO DE LAS TORTUGAS		
	Name: Year:	AQUATECH CARPET CLEANING 2006		
	Address:	3915 PASEO DE LAS TORTUGAS		
	Name: Year:	AQUATECH CARPET CLEANING 2007		
	Address:	3915 PASEO DE LAS TORTUGAS		

Map ID		MAP FINDINGS	
Direction Distance Elevation	Site	Database(s)	EDR ID Number EPA ID Number
D27 North 1/8-1/4 0.177 mi. 937 ft.	J. R. WARE PLUMBING CO. 24442 HAWTHORNE BLVD , CA Site 1 of 4 in cluster D	UST	U003998266 N/A
Relative: Lower	TORRANCE UST: Region: TORRANCE		
Actual:	Facility ID: 99977		
128 ft.	Suite: Not reported Facility Status: Inactive		
D28 North 1/8-1/4 0.197 mi. 1040 ft.	J.R. WARE, PLUMBING CO. 24422 HAWTHORNE BLVD , CA Site 2 of 4 in cluster D	UST	U003998267 N/A
	TORRANCE UST:		
Relative: Lower	Region: TORRANCE Facility ID: 99872		
Actual: 125 ft.	Suite: Not reported Facility Status: Inactive		
29 NE 1/8-1/4 0.200 mi. 1056 ft.	TORRANCE GRAVEL PIT SE OF MADISON & NEWTON TORRANCE, CA	WMUDS/SWAT	S103441382 N/A
NE 1/8-1/4 0.200 mi.	SE OF MADISON & NEWTON		
NE 1/8-1/4 0.200 mi. 1056 ft. Relative:	SE OF MADISON & NEWTON TORRANCE, CA WMUDS/SWAT: Edit Date: Not re Complexity: Not re	ported	
NE 1/8-1/4 0.200 mi. 1056 ft. Relative: Lower	SE OF MADISON & NEWTON TORRANCE, CA WMUDS/SWAT: Edit Date: Not re Complexity: Not re Primary Waste: Not re Primary Waste Type: Not re	ported ported ported ported	
NE 1/8-1/4 0.200 mi. 1056 ft. Relative: Lower Actual:	SE OF MADISON & NEWTON TORRANCE, CA WMUDS/SWAT: Edit Date: Not re Complexity: Not re Primary Waste: Not re	ported ported ported ported ported	
NE 1/8-1/4 0.200 mi. 1056 ft. Relative: Lower Actual:	SE OF MADISON & NEWTON TORRANCE, CA WMUDS/SWAT: Edit Date: Not re Complexity: Not re Primary Waste: Not re Primary Waste Type: Not re Secondary Waste Type: Not re Secondary Waste Type: Not re Base Meridian: Not re	ported ported ported ported ported ported ported ported	
NE 1/8-1/4 0.200 mi. 1056 ft. Relative: Lower Actual:	SE OF MADISON & NEWTON TORRANCE, CA WMUDS/SWAT: Edit Date: Not re Complexity: Not re Primary Waste: Not re Primary Waste Type: Not re Secondary Waste Type: Not re Secondary Waste Type: Not re Base Meridian: Not re NPID: Not re Tonnage: 0	ported ported ported ported ported ported ported ported ported	
NE 1/8-1/4 0.200 mi. 1056 ft. Relative: Lower Actual:	SE OF MADISON & NEWTON TORRANCE, CA WMUDS/SWAT: Edit Date: Not re Complexity: Not re Primary Waste: Not re Primary Waste Type: Not re Secondary Waste Type: Not re Secondary Waste Type: Not re Base Meridian: Not re NPID: Not re	ported ported ported ported ported ported ported ported ported	
NE 1/8-1/4 0.200 mi. 1056 ft. Relative: Lower Actual:	SE OF MADISON & NEWTON TORRANCE, CA WMUDS/SWAT: Edit Date: Not re Complexity: Not re Primary Waste: Not re Primary Waste Type: Not re Secondary Waste Type: Not re Secondary Waste Type: Not re Base Meridian: Not re NPID: Not re Tonnage: 0 Regional Board ID: Not re Municipal Solid Waste: False Superorder: False	ported ported ported ported ported ported ported ported ported	
NE 1/8-1/4 0.200 mi. 1056 ft. Relative: Lower Actual:	SE OF MADISON & NEWTON TORRANCE, CA WMUDS/SWAT: Edit Date: Not re Complexity: Not re Primary Waste: Not re Primary Waste Type: Not re Secondary Waste Type: Not re Secondary Waste Type: Not re Base Meridian: Not re NPID: Not re Tonnage: 0 Regional Board ID: Not re Municipal Solid Waste: False Superorder: False Open To Public: False Waste List: False	borted borted borted borted borted borted borted borted borted borted	
NE 1/8-1/4 0.200 mi. 1056 ft. Relative: Lower Actual:	SE OF MADISON & NEWTON TORRANCE, CA         WMUDS/SWAT:         Edit Date:       Not re         Complexity:       Not re         Primary Waste:       Not re         Primary Waste:       Not re         Primary Waste:       Not re         Secondary Waste:       Not re         Secondary Waste Type:       Not re         Base Meridian:       Not re         NPID:       Not re         Tonnage:       0         Regional Board ID:       Not re         Municipal Solid Waste:       False         Open To Public:       False         Waste List:       False         Agency Type:       Not re	borted borted borted borted borted borted borted borted borted borted	
NE 1/8-1/4 0.200 mi. 1056 ft. Relative: Lower Actual:	SE OF MADISON & NEWTON TORRANCE, CA         WMUDS/SWAT:         Edit Date:       Not re         Complexity:       Not re         Primary Waste:       Not re         Primary Waste:       Not re         Primary Waste:       Not re         Secondary Waste:       Not re         Secondary Waste Type:       Not re         Base Meridian:       Not re         NPID:       Not re         Tonnage:       0         Regional Board ID:       Not re         Municipal Solid Waste:       False         Superorder:       False         Open To Public:       False         Waste List:       False         Agency Type:       Not re         Agency Name:       Not re	borted borted borted borted borted borted borted borted borted borted	
NE 1/8-1/4 0.200 mi. 1056 ft. Relative: Lower Actual:	SE OF MADISON & NEWTON TORRANCE, CA         WMUDS/SWAT:         Edit Date:       Not re         Complexity:       Not re         Primary Waste:       Not re         Primary Waste:       Not re         Primary Waste:       Not re         Secondary Waste:       Not re         Secondary Waste Type:       Not re         Base Meridian:       Not re         NPID:       Not re         Tonnage:       0         Regional Board ID:       Not re         Municipal Solid Waste:       False         Superorder:       False         Open To Public:       False         Waste List:       False         Agency Type:       Not re         Agency Department:       Not re	borted borted borted borted borted borted borted borted borted borted borted borted	
NE 1/8-1/4 0.200 mi. 1056 ft. Relative: Lower Actual:	SE OF MADISON & NEWTON TORRANCE, CA WMUDS/SWAT: Edit Date: Not re Complexity: Not re Primary Waste: Not re Primary Waste Type: Not re Secondary Waste Type: Not re Secondary Waste Type: Not re Base Meridian: Not re NPID: Not re Tonnage: 0 Regional Board ID: Not re Municipal Solid Waste: False Superorder: False Open To Public: False Waste List: False Waste List: False Agency Type: Not re Agency Department: Not re Agency Address: Not re Agency City, St, Zip: Not re	ported po	
NE 1/8-1/4 0.200 mi. 1056 ft. Relative: Lower Actual:	SE OF MADISON & NEWTON TORRANCE, CA         WMUDS/SWAT:         Edit Date:       Not re         Complexity:       Not re         Primary Waste:       Not re         Primary Waste:       Not re         Primary Waste:       Not re         Secondary Waste:       Not re         Secondary Waste Type:       Not re         Secondary Waste Type:       Not re         NPID:       Not re         Tonnage:       0         Regional Board ID:       Not re         Municipal Solid Waste:       False         Superorder:       False         Open To Public:       False         Waste List:       False         Agency Type:       Not re         Agency Department:       Not re         Agency Address:       Not re	ported po	
NE 1/8-1/4 0.200 mi. 1056 ft. Relative: Lower Actual:	SE OF MADISON & NEWTON TORRANCE, CA WMUDS/SWAT: Edit Date: Not re Complexity: Not re Primary Waste: Not re Primary Waste: Not re Secondary Waste Type: Not re Secondary Waste Type: Not re Base Meridian: Not re NPID: Not re Tonnage: 0 Regional Board ID: Not re Municipal Solid Waste: False Superorder: False Superorder: False Waste List: False Waste List: False Waste List: False Agency Type: Not re Agency Department: Not re Agency Contact: Not re Agency Contact: Not re Agency Telephone: Not re Land Owner Address: Not re	ported po	
NE 1/8-1/4 0.200 mi. 1056 ft. Relative: Lower Actual:	SE OF MADISON & NEWTON TORRANCE, CA WMUDS/SWAT: Edit Date: Not re Complexity: Not re Primary Waste: Not re Primary Waste Type: Not re Secondary Waste Type: Not re Base Meridian: Not re NPID: Not re Tonnage: 0 Regional Board ID: Not re Municipal Solid Waste: False Superorder: False Open To Public: False Waste List: False Waste List: False Agency Type: Not re Agency Department: Not re Agency Cottact: Not re Agency Cottact: Not re Agency Telephone: Not re	ported po	

Region:

4

Database(s)

EDR ID Number EPA ID Number

S103441382

# **TORRANCE GRAVEL PIT (Continued)**

Facility Type:	Not reported	
Facility Description:	Not reported	
Facility Telephone:	Not reported	
SWAT Facility Name:	Not reported	
Primary SIC:	Not reported	
Secondary SIC:	Not reported	
Comments:	Not reported	
Last Facility Editors:	Not reported	
Waste Discharge System:	False	
Solid Waste Assessment T	est Program:	True
Toxic Pits Cleanup Act Pro	gram:	False
Resource Conservation Re	covery Act:	False
Department of Defence:		False
Solid Waste Assessment T	est Program:	Not re
Threat to Water Quality:		Not re
Sub Chapter 15:		False
Regional Board Project Off	icer:	LT
Number of WMUDS at Fac	ility:	1
Section Range:		Not rep
RCRA Facility:		Not rep
Waste Discharge Requirem	nents:	Not rep
Self-Monitoring Rept. Freq	uency:	Not rep
Waste Discharge System I	D:	4 1901
Solid Waste Information ID	:	Not rep

True False False False Not reported False LT 1
Not reported Not reported Not reported Not reported 4 190116NUR Not reported

D30 North 1/8-1/4 0.208 mi. 1098 ft.	WALTERIA CLEANERS 24410 HAWTHORNE BLVD TORRANCE, CA 90505 Site 3 of 4 in cluster D	RCRA-SQG FINDS DRYCLEANERS HAZNET EMI	1000401929 CAD981964224
Relative: Lower Actual: 123 ft.	RCRA-SQG: Date form received by agenc Facility name: Facility address: EPA ID: Contact: Contact address: Contact country: Contact telephone: Contact telephone: Contact email: EPA Region: Classification: Description:	y: 12/06/1993 WALTERIA CLEANERS 24410 HAWTHORNE BLVD TORRANCE, CA 90505 CAD981964224 LEE YOUNG 24410 HAWTHORNE BLVD TORRANCE, CA 90505 US (310) 375-1519 Not reported 09 Small Small Quantity Generator Handler: generates more than 100 and less than 1000 kg of hazardous waste during any calendar month and accumulates less than 6000 kg of hazardous waste at any time; or generates 100 kg or less of hazardous waste during any calendar month, and accumulates more than 1000 kg of hazardous waste at any time	
	Owner/Operator Summary: Owner/operator name: Owner/operator address: Owner/operator country: Owner/operator telephone:	SE YOUNG LEE 24410 HAWTHORNE BLVD TORRANCE, CA 90505 Not reported (310) 375-1519	

Database(s)

EDR ID Number EPA ID Number

#### WALTERIA CLEANERS (Continued)

Legal status: Owner/Operator Type: Owner/Op start date: Owner/Op end date:	Private Owner Not reported Not reported
Owner/operator name: Owner/operator address: Owner/operator country: Owner/operator telephone: Legal status: Owner/Operator Type: Owner/Op start date: Owner/Op end date:	NOT REQUIRED NOT REQUIRED NOT REQUIRED, ME 99999 Not reported (415) 555-1212 Private Operator Not reported Not reported
Handler Activities Summary: U.S. importer of hazardous w Mixed waste (haz. and radioa Recycler of hazardous waste: Transporter of hazardous wast Treater, storer or disposer of Underground injection activity On-site burner exemption: Furnace exemption: Used oil fuel burner: Used oil fuel burner: Used oil processor: User oil refiner: Used oil fuel marketer to burn Used oil fuel marketer to burn Used oil Specification market Used oil transfer facility: Used oil transporter:	ictive): No : No ste: No HW: No Y: No No No No No No No No No

Violation Status:

#### FINDS:

#### Registry ID: 110002757240

Environmental Interest/Information System

RCRAInfo is a national information system that supports the Resource Conservation and Recovery Act (RCRA) program through the tracking of events and activities related to facilities that generate, transport, and treat, store, or dispose of hazardous waste. RCRAInfo allows RCRA program staff to track the notification, permit, compliance, and corrective action activities required under RCRA.

No violations found

## STATE MASTER

DRYCLEANERS: EPA Id: NAICS Code: NAICS Description: SIC Code: SIC Description: Create Date: Facility Active:

CAL000289237 81232 Drycleaning and Laundry Services (except Coin-Operated) 7211 Power Laundries, Family and Commercial 12/16/2004 Yes

## 1000401929

Database(s)

EDR ID Number EPA ID Number

# WALTERIA CLEANERS (Continued)

Inactive Date:	Not reported
Facility Addr2: Owner Name:	Not reported DAVID KIM
Owner Address:	26814 HYTE RD
Owner Address 2:	Not reported
Owner Telephone: Contact Name:	3107078201 DAVID KIM
Contact Address:	26814 HYTE RD
Contact Address 2:	Not reported
Contact Telephone: Mailing Name:	3107078201 Not reported
Mailing Address 1:	24410 HAWTHORNE BLVD
Mailing Address 2:	Not reported TORRANCE
Mailing City: Mailing State:	CA
Mailing Zip:	905056507
Owner Fax:	Not reported
Region Code:	000000000
HAZNET:	
envid:	1000401929
Year: GEPAID:	2004 CAD981964224
Contact:	
Telephone: Mailing Name:	 Not reported
Mailing Address:	Not reported 24410 HAWTHORNE BLVD
Mailing City,St,Zip:	TORRANCE, CA 905056507
Gen County: TSD EPA ID:	Not reported NVR000076158
TSD County:	Not reported
Waste Category:	Not reported
Disposal Method: Tons:	Not reported Not reported
Facility County:	Los Angeles
envid:	1000401929
Year:	2004
GEPAID:	CAD981964224
Contact: Telephone:	
Mailing Name:	Not reported
Mailing Address: Mailing City,St,Zip:	24410 HAWTHORNE BLVD TORRANCE, CA 905056507
Gen County:	Not reported
TSD EPA ID:	NVT330010000
TSD County: Waste Category:	Not reported Other organic solids
Disposal Method:	Treatment, Incineration
Tons: Facility County:	20 Los Angeles
r domty Odditty.	
envid: Year:	1000401929
GEPAID:	2004 CAD981964224
Contact:	
Telephone:	

## 1000401929

Database(s)

EDR ID Number EPA ID Number

1000401929

#### WALTERIA CLEANERS (Continued)

Mailing Name: Not reported 24410 HAWTHORNE BLVD Mailing Address: Mailing City, St, Zip: TORRANCE, CA 905056507 Gen County: Not reported TSD EPA ID: NVR000076158 TSD County: Not reported Waste Category: Halogenated solvents (chloroforms, methyl chloride, perchloroethylene, etc) Disposal Method: Not reported Tons: 0.25 Facility County: Los Angeles 1000401929 envid: Year: 2004 GEPAID: CAD981964224 Contact: ---Telephone: ---Mailing Name: Not reported Mailing Address: 24410 HAWTHORNE BLVD Mailing City, St, Zip: TORRANCE, CA 905056507 Gen County: Not reported NVR000076158 TSD EPA ID: TSD County: Not reported Waste Category: Aqueous solution with total organic residues less than 10 percent **Disposal Method:** Not reported Tons: Not reported Facility County: Los Angeles 1000401929 envid: Year: 1997 GEPAID: CAD981964224 Contact: Not reported Telephone: 000000000 Mailing Name: Not reported 24410 HAWTHORNE BLVD Mailing Address: Mailing City, St, Zip: TORRANCE, CA 905056507 Gen County: Not reported TSD EPA ID: CAD981397417 TSD County: Not reported Waste Category: Halogenated solvents (chloroforms, methyl chloride, perchloroethylene, etc) **Disposal Method:** Recycler Tons: .7841 Facility County: Los Angeles

<u>Click this hyperlink</u> while viewing on your computer to access 3 additional CA\_HAZNET: record(s) in the EDR Site Report.

#### EMI:

Year:	2002
County Code:	19
Air Basin:	SC
Facility ID:	118992
Air District Name:	SC
SIC Code:	7216
Air District Name:	SOUTH COAST AQMD
Community Health Air Pollution Info System:	Not reported

Database(s)

EDR ID Number EPA ID Number

WALTERIA CLEANERS (Continued)	
Consolidated Emission Reporting Rule: Total Organic Hydrocarbon Gases Tons/Yr: Reactive Organic Gases Tons/Yr: Carbon Monoxide Emissions Tons/Yr: NOX - Oxides of Nitrogen Tons/Yr: SOX - Oxides of Sulphur Tons/Yr: Particulate Matter Tons/Yr: Part. Matter 10 Micrometers & Smllr Tons/Yr:	Not reported 0 0 0 0 0 0 0 0
Year: County Code: Air Basin: Facility ID: Air District Name: SIC Code: Air District Name: Community Health Air Pollution Info System: Consolidated Emission Reporting Rule: Total Organic Hydrocarbon Gases Tons/Yr: Reactive Organic Gases Tons/Yr: Reactive Organic Gases Tons/Yr: Carbon Monoxide Emissions Tons/Yr: NOX - Oxides of Nitrogen Tons/Yr: SOX - Oxides of Sulphur Tons/Yr: Particulate Matter Tons/Yr: Part. Matter 10 Micrometers & Smllr Tons/Yr:	2003 19 SC 118992 SC 7216 SOUTH COAST AQMD Not reported Not reported 0 0 0 0 0 0 0 0 0 0 0 0 0
Year: County Code: Air Basin: Facility ID: Air District Name: SIC Code: Air District Name: Community Health Air Pollution Info System: Consolidated Emission Reporting Rule: Total Organic Hydrocarbon Gases Tons/Yr: Reactive Organic Gases Tons/Yr: Reactive Organic Gases Tons/Yr: Carbon Monoxide Emissions Tons/Yr: NOX - Oxides of Nitrogen Tons/Yr: SOX - Oxides of Sulphur Tons/Yr: Particulate Matter Tons/Yr: Part. Matter 10 Micrometers & Smllr Tons/Yr:	2004 19 SC 118992 SC 7216 SOUTH COAST AQMD Not reported Not reported 0.00703 0 0.0453 0.054 0.000324 0.00041 0
Year: County Code: Air Basin: Facility ID: Air District Name: SIC Code: Air District Name: Community Health Air Pollution Info System: Consolidated Emission Reporting Rule: Total Organic Hydrocarbon Gases Tons/Yr: Reactive Organic Gases Tons/Yr: Carbon Monoxide Emissions Tons/Yr: NOX - Oxides of Nitrogen Tons/Yr: SOX - Oxides of Sulphur Tons/Yr:	2006 19 SC 118992 SC 7216 SOUTH COAST AQMD Not reported Not reported .0071056371387967787 .003 .052 .062 0

## 1000401929

Database(s)

EDR ID Number EPA ID Number

WALTERIA CLEANERS (Continued)		1000401929
Particulate Matter Tons/Yr:	.005	
Part. Matter 10 Micrometers & Smllr Tons/Yr:	.005	
Year:	2007	
County Code:	19	
Air Basin:	SC	
Facility ID:	118992	
Air District Name:	SC	
SIC Code:	7216	
Air District Name:	SOUTH COAST AQMD	
Community Health Air Pollution Info System:	Not reported	
Consolidated Emission Reporting Rule:	Not reported	
Total Organic Hydrocarbon Gases Tons/Yr:	.0071056371387967787	
Reactive Organic Gases Tons/Yr:	.003	
Carbon Monoxide Emissions Tons/Yr:	.052	
NOX - Oxides of Nitrogen Tons/Yr:	.062	
SOX - Oxides of Sulphur Tons/Yr:	0	
Particulate Matter Tons/Yr:	.005	

D31

## North 24410 HAWTHORNE BLVD

## TORRANCE, CA 90505

1/8-1/4 0.208 mi. 1098 ft.

Site 4 of 4 in cluster D

Relative: Lower Actual: 123 ft.	EDR Historical Cleaners: Name: Year: Address:	WALTERIA CLEANERS 2001 24410 HAWTHORNE BLVD
	Name: Year: Address:	WALTERIA CLEANERS 2002 24410 HAWTHORNE BLVD
	Name: Year: Address:	WALTERIA CLEANERS 2004 24410 HAWTHORNE BLVD
	Name: Year: Address:	WALTERIA CLEANERS 2005 24410 HAWTHORNE BLVD
	Name: Year: Address:	WALTERIA CLEANERS 2006 24410 HAWTHORNE BLVD
	Name: Year: Address:	WALTERIA CLEANERS 2007 24410 HAWTHORNE BLVD
	Name: Year: Address:	WALTERIA DRY CLEANERS 2008 24410 HAWTHORNE BLVD
	Name: Year: Address:	WALTERIA CLEANERS 2010 24410 HAWTHORNE BLVD

Part. Matter 10 Micrometers & Smllr Tons/Yr: .005

EDR US Hist Cleaners 1015026764 N/A

Beginning Operation Date:

Local Enforcement Agency:

Remaining Capacity(Million):

Ending Operation Date:

Maximun Depth Fill(Ft):

Permitted Capacity:

Waste Accepted: Hours of Operation:

Detail As Of 01/2014:

**Operator Name: Operator Address:** 

**Operator Contact:** 

Operator Email:

Owner Address:

**Owner Contact:** 

Owner Email:

Owner Telephone:

Owner Name:

Operator Telephone:

Owner City/State/Zip:

Disposal Area (Acre):

Operator City/State/Zip:

Present Use:

Status:

1940s

200

Not reported

Not reported

Not reported De Portola Park

Not reported

Contamited Soil; Organics

Multiple Operators (See Notes)

Multiple Owners (See Notes)

Closed

12

MAP FINDINGS

Database(s)

EDR ID Number **EPA ID Number** 

	(Continued) Name: Year: Address: Name: Year: Address:	WALTERIA CLEANERS 2011 24410 HAWTHORNE BLVD WALTERIA CLEANERS 2012 24410 HAWTHORNE BLVD		1015026764
32 SE 1/4-1/2 0.279 mi. 1473 ft.	SOUTH TORRANCE DUMP ROLLING HILLS ROAD AN TORRANCE, CA		SWF/LF	S111076098 N/A
Relative: Lower Actual: 310 ft.	LOS ANGELES CO. LF: Site ID: Alt. Address: Site Contact: Site Contact Phone: Site Email: Site Website: Site Type: Site SWIS Number:	2218 Not reported Not reported Not reported Not reported Unknown 19-AA-5217: 19-AA-5233		

TC4340128.2s Page 46

Database(s)

33 East 1/4-1/2 0.354 mi. 1870 ft.	CASSIDY-TORRANCE (DE PO 3300 NEWTON STREET TORRANCE, CA	RTOLLA		WMUDS/SWAT	S103441308 N/A
	WMUDS/SWAT: Edit Date: Complexity: Primary Waste: Primary Waste Type: Secondary Waste Type: Base Meridian: NPID: Tonnage: Regional Board ID: Municipal Solid Waste: Superorder: Open To Public: Waste List: Agency Type: Agency Name: Agency Department: Agency Department: Agency Contact: Agency Contact: Agency Telephone: Land Owner Address: Land Owner Contact: Land Owner Contact: Land Owner Contact: Land Owner Contact: Land Owner Contact: Land Owner Contact: Land Owner Phone: Region: Facility Type: Facility Type: Facility Type: Facility Telephone: SWAT Facility Name: Primary SIC: Secondary SIC: Comments: Last Facility Editors: Waste Discharge System: Solid Waste Assessment T Toxic Pits Cleanup Act Proc Resource Conservation Re Department of Defence: Solid Waste Assessment T Toxic Pits Cleanup Act Proc Resource Conservation Re Department of Defence: Solid Waste Assessment T Toxic Pits Cleanup Act Proc Resource Conservation Re Department of Defence: Solid Waste Assessment T Toxic Pits Cleanup Act Proc Resource Conservation Re Department of Defence: Solid Waste Assessment T Threat to Water Quality: Sub Chapter 15: Regional Board Project Of Number of WMUDS at Fac Section Range: RCRA Facility: Waste Discharge Requirer Self-Monitoring Rept. Freq	TORRANCE, RALPH C. GI Not reported 4 Not reported Not reported Not reported Not reported Not reported Not reported Not reported False Fest Program: acovery Act: Fest Program: ficer: cility:	RRANCE NCE BOULEVARD , CA 90503 RIPPO, DIRECTOR		
	Solid Waste Information ID	):	Not reported		

Database(s)

34 ESE 1/4-1/2 0.367 mi. 1937 ft.	DISPOSAL GARDENS AKA TORF WHIFFLE TREE LN TORRANCE, CA	RANCE SAND&GVL	SWF/LF	S102360786 N/A
Relative:	SWF/LF (SWIS):			
Lower	Region:	STATE		
Actual:	Facility ID:	19-AA-5233 33.7947899 / -118.34468		
193 ft.	Lat/Long: Owner Name:	Several Land Owners (Home Owners)		
	Owner Telephone:	Not reported		
	Owner Address:	Not reported		
	Owner Address2:	Not reported		
	Owner City,St,Zip:	Not reported		
	Operational Status:	Closed		
	Operator:	Not reported		
	Operator Phone:	Not reported		
	Operator Address: Operator Address2:	Not reported		
	Operator City,St,Zip:	Not reported Not reported		
	Permit Date:	Not reported		
	Permit Status:	Not reported		
	Permitted Acreage:	0		
	Activity:	Solid Waste Disposal Site		
	Regulation Status:	Pre-regulations		
	Landuse Name:	Residential,Park,Commercial		
	GIS Source:	GPS Dispage		
	Category: Unit Number:	Disposal 01		
	Inspection Frequency:	Quarterly		
	Accepted Waste:	Not reported		
	Closure Date:	Not reported		
	Closure Type:	Not reported		
	Disposal Acreage:	0		
	SWIS Num:	19-AA-5233		
	Waste Discharge Requiremer			
	Program Type: Permitted Throughput with Ur	Not reported its: Not reported		
	Actual Throughput with Units:			
	Permitted Capacity with Units			
	Remaining Capacity:	Not reported		
	Remaining Capacity with Unit	s: Not reported		
	Lat/Long:	33.7947899 / -118.34468		
35	PALOS VERDES LANDFILL		SWF/LF	S105654721
SSW	25706 HAWTHORNE BOULEVAR	D	NPDES	N/A
1/4-1/2	ROLLING HILLS ESTATES, CA 9	0274	Cortese	
0.367 mi.			CHMIRS	
1938 ft.			DEED	
Relative:			RESPONSE	
Higher			EMI ENVIROSTOR	
A 04-1-0-1-			LIVINGTOR	
Actual: 384 ft.	LOS ANGELES CO. LF:	1008		
	Site ID: Alt. Address:	1998 25706 Hawthorne Boulevard, Rolling Hills	Estates CA 90274. 26300-263	01 Crepshaw Boulevard, Rolling L
	Site Contact:	Not reported	Louiso, On Jozi 4, 2000-200	or orenanaw boulevaru, rolling i
	Site Contact Phone:	Not reported		
	Site Email:	Not reported		

Database(s)

EDR ID Number EPA ID Number

#### PALOS VERDES LANDFILL (Continued)

Site Website: n/a Hazardous Waste Landfill Site Type: Site SWIS Number: 19-AE-0001 Beginning Operation Date: May-57 Ending Operation Date: Jun-81 Local Enforcement Agency: **County Public Health** Maximun Depth Fill(Ft): 220 Permitted Capacity: Not reported Ernie Howlett Park, South Coast Botanical Gardens Present Use: Remaining Capacity(Million): n/a Status: Closed Waste Accepted: Not reported Hours of Operation: Not reported Disposal Area (Acre): 208 Detail As Of 01/2014: **Operator Name:** County of Los Angeles Sanitation Districts **Operator Address:** 1955 Workman Mill Road Operator City/State/Zip: Whittier, CA 90601 **Operator Contact:** Willy Mejia Operator Telephone: (562) 699-7411x6069 wmejia@lacsd.org Operator Email: **Owner Name:** Multiple Owners (See Notes) Owner Address: Not reported Owner City/State/Zip: Not reported **Owner Contact:** Not reported Owner Telephone: Not reported Owner Email: Not reported NPDES: Npdes Number: Not reported Facility Status: Not reported Agency Id: Not reported Region: 4 Regulatory Measure Id: 189584 Order No: Not reported Regulatory Measure Type: Industrial Place Id: Not reported 4 191006194 WDID: Program Type: Not reported Adoption Date Of Regulatory Measure: Not reported Effective Date Of Regulatory Measure: Not reported Expiration Date Of Regulatory Measure: Not reported Termination Date Of Regulatory Measure: Not reported Discharge Name: Not reported **Discharge Address:** Not reported **Discharge City:** Not reported **Discharge State:** Not reported Discharge Zip: Not reported RECEIVED DATE: 05/09/2008 PROCESSED DATE: 04/22/1992 STATUS CODE NAME: Active 05/13/2015 STATUS DATE: PLACE SIZE: 409 PLACE SIZE UNIT: Acres FACILITY CONTACT NAME: Kristen Ruffell FACILITY CONTACT TITLE: Section Head

Database(s) E

EDR ID Number EPA ID Number

S105654721

## PALOS VERDES LANDFILL (Continued)

FACILITY CONTACT PHONE: FACILITY CONTACT PHONE EXT: FACILITY CONTACT EMAIL: OPERATOR NAME: **OPERATOR ADDRESS: OPERATOR CITY: OPERATOR STATE:** OPERATOR ZIP: **OPERATOR CONTACT NAME:** OPERATOR CONTACT TITLE: **OPERATOR CONTACT PHONE:** OPERATOR CONTACT PHONE EXT: **OPERATOR CONTACT EMAIL: OPERATOR TYPE:** DEVELOPER NAME: **DEVELOPER ADDRESS:** DEVELOPER CITY: **DEVELOPER STATE:** DEVELOPER ZIP: DEVELOPER CONTACT NAME: DEVELOPER CONTACT TITLE: CONSTYPE LINEAR UTILITY IND: EMERGENCY PHONE NO: EMERGENCY PHONE EXT: CONSTYPE ABOVE GROUND IND: CONSTYPE BELOW GROUND IND: CONSTYPE CABLE LINE IND: CONSTYPE COMM LINE IND: CONSTYPE COMMERTIAL IND: CONSTYPE ELECTRICAL LINE IND: CONSTYPE GAS LINE IND: CONSTYPE INDUSTRIAL IND: CONSTYPE OTHER DESRIPTION: CONSTYPE OTHER IND: CONSTYPE RECONS IND: CONSTYPE RESIDENTIAL IND: CONSTYPE TRANSPORT IND: CONSTYPE UTILITY DESCRIPTION: CONSTYPE UTILITY IND: CONSTYPE WATER SEWER IND: DIR DISCHARGE USWATER IND: RECEIVING WATER NAME: CERTIFIER NAME: CERTIFIER TITLE: CERTIFICATION DATE: PRIMARY SIC: SECONDARY SIC: TERTIARY SIC:

Npdes Number: Facility Status: Agency Id: Region: Regulatory Measure Id: Order No: Regulatory Measure Type: Place Id:

0

4

437848

Enrollee

Not reported

2009-0009-DWQ

562-908-4288 2826 kruffell@lacsd.org Los Angeles County Sanitation Districts PO Box 4998 Whittier California 90607 Bob Asgian Not reported 562-908-4288 6002 basgian@lacsd.org Special District Not reported Not reported Not reported California Not reported N Long Beach Harbor, Pacific Ocean Kristen Ruffell Not reported 25-MAY-12 4953-Refuse Systems 8422-Arboreta and Botanical or Zoological Gardens 7999-Amusement and Recreation Services, NEC CAS000002 Active

Database(s)

EDR ID Number EPA ID Number

## PALOS VERDES LANDFILL (Continued)

WDID: Program Type: Adoption Date Of Regulatory Measure: Effective Date Of Regulatory Measure: Expiration Date Of Regulatory Measure: Termination Date Of Regulatory Measure: Discharge Name: Discharge Address: **Discharge City: Discharge State:** Discharge Zip: RECEIVED DATE: PROCESSED DATE: STATUS CODE NAME: STATUS DATE: PLACE SIZE: PLACE SIZE UNIT: FACILITY CONTACT NAME: FACILITY CONTACT TITLE: FACILITY CONTACT PHONE: FACILITY CONTACT PHONE EXT: FACILITY CONTACT EMAIL: **OPERATOR NAME: OPERATOR ADDRESS:** OPERATOR CITY: **OPERATOR STATE:** OPERATOR ZIP: **OPERATOR CONTACT NAME:** OPERATOR CONTACT TITLE: OPERATOR CONTACT PHONE: OPERATOR CONTACT PHONE EXT: **OPERATOR CONTACT EMAIL:** OPERATOR TYPE: DEVELOPER NAME: DEVELOPER ADDRESS: DEVELOPER CITY: **DEVELOPER STATE:** DEVELOPER ZIP: DEVELOPER CONTACT NAME: DEVELOPER CONTACT TITLE: CONSTYPE LINEAR UTILITY IND: EMERGENCY PHONE NO: EMERGENCY PHONE EXT: CONSTYPE ABOVE GROUND IND: CONSTYPE BELOW GROUND IND: CONSTYPE CABLE LINE IND: CONSTYPE COMM LINE IND: CONSTYPE COMMERTIAL IND: CONSTYPE ELECTRICAL LINE IND: CONSTYPE GAS LINE IND: CONSTYPE INDUSTRIAL IND: CONSTYPE OTHER DESRIPTION: CONSTYPE OTHER IND: CONSTYPE RECONS IND: CONSTYPE RESIDENTIAL IND: CONSTYPE TRANSPORT IND: CONSTYPE UTILITY DESCRIPTION:

4 19C366792 Construction Not reported 06/14/2013 Not reported Not reported Los Angeles County Sanitation Districts PO Box 4998 Whittier California 90607 Not reported Not reported

Database(s)

EDR ID Number EPA ID Number

## PALOS VERDES LANDFILL (Continued)

CONSTYPE UTILITY IND: Not reported CONSTYPE WATER SEWER IND: Not reported DIR DISCHARGE USWATER IND: Not reported Not reported RECEIVING WATER NAME: CERTIFIER NAME: Not reported CERTIFIER TITLE: CERTIFICATION DATE: PRIMARY SIC: SECONDARY SIC: TERTIARY SIC: Npdes Number: Facility Status: Agency Id: Region: Regulatory Measure Id: 437848 Order No: Regulatory Measure Type: Place Id: WDID: Program Type: Adoption Date Of Regulatory Measure: Effective Date Of Regulatory Measure: Expiration Date Of Regulatory Measure: Termination Date Of Regulatory Measure: Discharge Name: **Discharge Address: Discharge City: Discharge State:** Discharge Zip: RECEIVED DATE: PROCESSED DATE: STATUS CODE NAME: Active STATUS DATE: PLACE SIZE: 4.5 PLACE SIZE UNIT: Acres FACILITY CONTACT NAME: FACILITY CONTACT TITLE: FACILITY CONTACT PHONE: FACILITY CONTACT PHONE EXT: 5824 FACILITY CONTACT EMAIL: OPERATOR NAME: OPERATOR ADDRESS: Whittier OPERATOR CITY: **OPERATOR STATE: OPERATOR ZIP:** 90607 OPERATOR CONTACT NAME: OPERATOR CONTACT TITLE: OPERATOR CONTACT PHONE: OPERATOR CONTACT PHONE EXT: 2440 **OPERATOR CONTACT EMAIL:** OPERATOR TYPE: DEVELOPER NAME: DEVELOPER ADDRESS: DEVELOPER CITY: **DEVELOPER STATE:** DEVELOPER ZIP:

Not reported Construction Not reported 4 19C366792 Not reported 06/12/2013 06/14/2013 06/14/2013 Chris Larson Senior Engineer 562-908-4288 clarson@lacsd.org Los Angeles County Sanitation Districts PO Box 4998 California Beth Bax Supervising Engineer II 562-908-4288 bbax@lacsd.org **Special District** MMC Inc 5901 Fresca Drive La Palma California 90623

Database(s)

EDR ID Number EPA ID Number

#### PALOS VERDES LANDFILL (Continued)

DEVELOPER CONTACT NAME: DEVELOPER CONTACT TITLE: CONSTYPE LINEAR UTILITY IND: **EMERGENCY PHONE NO:** EMERGENCY PHONE EXT: CONSTYPE ABOVE GROUND IND: CONSTYPE BELOW GROUND IND: CONSTYPE CABLE LINE IND: CONSTYPE COMM LINE IND: CONSTYPE COMMERTIAL IND: CONSTYPE ELECTRICAL LINE IND: CONSTYPE GAS LINE IND: CONSTYPE INDUSTRIAL IND: CONSTYPE OTHER DESRIPTION: CONSTYPE OTHER IND: CONSTYPE RECONS IND: CONSTYPE RESIDENTIAL IND: CONSTYPE TRANSPORT IND: CONSTYPE UTILITY DESCRIPTION: CONSTYPE UTILITY IND: CONSTYPE WATER SEWER IND: **DIR DISCHARGE USWATER IND:** RECEIVING WATER NAME: CERTIFIER NAME: CERTIFIER TITLE: CERTIFICATION DATE: PRIMARY SIC: SECONDARY SIC: TERTIARY SIC: Npdes Number: Facility Status: Agency Id: Region: Regulatory Measure Id: Order No: Regulatory Measure Type: Place Id: WDID: Program Type: Adoption Date Of Regulatory Measure: Effective Date Of Regulatory Measure: Expiration Date Of Regulatory Measure: Termination Date Of Regulatory Measure: Discharge Name: **Discharge Address: Discharge City: Discharge State:** Discharge Zip: RECEIVED DATE: PROCESSED DATE: STATUS CODE NAME: STATUS DATE: PLACE SIZE: PLACE SIZE UNIT: FACILITY CONTACT NAME: FACILITY CONTACT TITLE:

Jay Mehta President Ν Not reported Not reported Ν Ν Ν Ν Ν Ν Ν Υ Not reported Ν Ν Ν Ν Not reported Ν Ν Ν Los Angeles Harbor/Pacific Ocean Beth Bax Not reported 12-JUN-13 Not reported Not reported Not reported CAS000001 Active 0 4 189584 97-03-DWQ Enrollee Not reported 4 191006194 Industrial Not reported 04/22/1992 Not reported Not reported Los Angeles County Sanitation Districts PO Box 4998 Whittier California 90607 Not reported Not reported Not reported Not reported Not reported Not reported Not reported

Not reported

Not reported

Not reported

Database(s)

EDR ID Number EPA ID Number

## S105654721

#### PALOS VERDES LANDFILL (Continued)

FACILITY CONTACT PHONE: FACILITY CONTACT PHONE EXT: FACILITY CONTACT EMAIL: OPERATOR NAME: **OPERATOR ADDRESS: OPERATOR CITY: OPERATOR STATE:** OPERATOR ZIP: **OPERATOR CONTACT NAME:** OPERATOR CONTACT TITLE: **OPERATOR CONTACT PHONE:** OPERATOR CONTACT PHONE EXT: **OPERATOR CONTACT EMAIL: OPERATOR TYPE:** DEVELOPER NAME: DEVELOPER ADDRESS: DEVELOPER CITY: **DEVELOPER STATE:** DEVELOPER ZIP: DEVELOPER CONTACT NAME: DEVELOPER CONTACT TITLE: CONSTYPE LINEAR UTILITY IND: EMERGENCY PHONE NO: EMERGENCY PHONE EXT: CONSTYPE ABOVE GROUND IND: CONSTYPE BELOW GROUND IND: CONSTYPE CABLE LINE IND: CONSTYPE COMM LINE IND: CONSTYPE COMMERTIAL IND: CONSTYPE ELECTRICAL LINE IND: CONSTYPE GAS LINE IND: CONSTYPE INDUSTRIAL IND: CONSTYPE OTHER DESRIPTION: CONSTYPE OTHER IND: CONSTYPE RECONS IND: CONSTYPE RESIDENTIAL IND: CONSTYPE TRANSPORT IND: CONSTYPE UTILITY DESCRIPTION: CONSTYPE UTILITY IND: CONSTYPE WATER SEWER IND: DIR DISCHARGE USWATER IND: RECEIVING WATER NAME: CERTIFIER NAME: CERTIFIER TITLE: CERTIFICATION DATE: PRIMARY SIC: SECONDARY SIC: TERTIARY SIC:

## Not reported Not reported

#### CORTESE:

Region: Envirostor Id: Site/Facility Type: Cleanup Status: Status Date: Site Code: Latitude: CORTESE 19490181 STATE RESPONSE CERTIFIED / OPERATION & MAINTENANCE - LAND USE RESTRICTIONS 04/13/1999 400116 33.784775

Database(s)

EDR ID Number EPA ID Number

## PALOS VERDES LANDFILL (Continued)

Longitude:	-118.34836
Owner:	Not reported
Enf Type:	Not reported
Swat R:	Not reported
Flag:	envirostor
Order No:	Not reported
Waste Discharge System No:	Not reported
Effective Date:	Not reported
Region 2:	Not reported
WID Id:	Not reported
Solid Waste Id No:	Not reported
Waste Management Uit Name:	Not reported

## CHMIRS:

HMIRS:	
OES Incident Number:	00-0862
OES notification:	02/23/2000
OES Date:	Not reported
OES Time:	Not reported
Incident Date:	Not reported
Date Completed:	Not reported
Property Use:	Not reported
Agency Id Number:	Not reported
Agency Incident Number:	Not reported
Time Notified:	Not reported
Time Completed:	Not reported
Surrounding Area:	Not reported
Estimated Temperature:	Not reported
Property Management:	Not reported
More Than Two Substances Involved?:	Not reported
Resp Agncy Personel # Of Decontaminated:	Not reported
Responding Agency Personel # Of Injuries:	Not reported
Responding Agency Personel # Of Fatalities:	Not reported
Others Number Of Decontaminated:	Not reported
Others Number Of Injuries:	Not reported
Others Number Of Fatalities:	Not reported
Vehicle Make/year:	Not reported
Vehicle License Number:	Not reported
Vehicle State:	Not reported
Vehicle Id Number:	Not reported
CA DOT PUC/ICC Number:	Not reported
Company Name:	Not reported
Reporting Officer Name/ID:	Not reported
Report Date:	Not reported
Facility Telephone:	Not reported
Waterway Involved:	No
Waterway:	Not reported
Spill Site:	Not reported
Cleanup By:	Reporting Party
Containment:	Not reported
What Happened:	Not reported
Туре:	Not reported
Measure:	Not reported
Other:	Not reported
Date/Time:	Not reported
Year:	2000
Agency:	Los Angeles Co Sanitation Dist
Incident Date:	2/23/200012:00:00 AM

Not reported

L. A. County Fire Prevention

Database(s)

EDR ID Number **EPA ID Number** 

S105654721

#### PALOS VERDES LANDFILL (Continued)

Admin Agency: Amount: Contained: Site Type: E Date: Substance: Gallons: Unknown: Substance #2: Substance #3: Evacuations: Number of Injuries: Number of Fatalities: #1 Pipeline: #2 Pipeline: #3 Pipeline: #1 Vessel >= 300 Tons: #2 Vessel >= 300 Tons: #3 Vessel >= 300 Tons: Evacs: Injuries: Fatals: Comments: Description:

**OES Incident Number:** OES notification: OES Date: OES Time: Incident Date: Date Completed: Property Use: Agency Id Number: Agency Incident Number: Time Notified: Time Completed: Surrounding Area: Estimated Temperature: Property Management: More Than Two Substances Involved?: Resp Agncy Personel # Of Decontaminated: Responding Agency Personel # Of Injuries: Responding Agency Personel # Of Fatalities: Not reported Others Number Of Decontaminated: Others Number Of Injuries: Others Number Of Fatalities: Vehicle Make/year: Vehicle License Number: Vehicle State: Vehicle Id Number: CA DOT PUC/ICC Number: Company Name: Reporting Officer Name/ID:

Yes Other Not reported Landfill Waste Water mixed w/rain water 50 0 Not reported Not reported 0 0 0 Not reported The waste water is pumped into a polyethylene line. The line has some valves in it and the "o" ring for one of the valves failed and consequently was released and mixed with the rain water. The nearest storm drain was 1000' away and they do not bellieve the spill got that far but if it did it was very diluted.

98-3712 08/13/1998 Not reported Not reported

Database(s)

EDR ID Number EPA ID Number

#### PALOS VERDES LANDFILL (Continued)

Report Date: Facility Telephone: Waterway Involved: Waterway: Spill Site: Cleanup By: Containment: What Happened: Type: Measure: Other: Date/Time: Year: Agency: Incident Date: Admin Agency: Amount: Contained: Site Type: E Date: Substance: Gallons: Unknown: Substance #2: Substance #3: Evacuations: Number of Injuries: Number of Fatalities: #1 Pipeline: #2 Pipeline: #3 Pipeline: #1 Vessel >= 300 Tons: #2 Vessel >= 300 Tons: #3 Vessel >= 300 Tons: Evacs: Injuries: Fatals: Comments: Description:

OES Incident Number: OES notification: OES Date: OES Time: Incident Date: **Date Completed:** Property Use: Agency Id Number: Agency Incident Number: Time Notified: Time Completed: Surrounding Area: Estimated Temperature: Property Management: More Than Two Substances Involved?: Not reported Not reported Yes Ocean Not reported **Responsible Party** Not reported Not reported Not reported Not reported Not reported Not reported 1998 LA Co Sanitation Dist 8/12/199812:00:00 AM L. A. County Fire Prevention Not reported Yes Other Not reported Ground Water/Landfill Gas Condensate 200 0 Not reported Not reported 0 0 0 Not reported At a closed landfill, a weld slit at a joint on a liquid discharge poly-ethyline pipeline.. Drained into a storm drain from there, storm drain emptys into ocean.

98-1650 04/07/1998 Not reported Not reported

Database(s)

EDR ID Number EPA ID Number

S105654721

### PALOS VERDES LANDFILL (Continued)

Resp Agncy Personel # Of Decontaminated: Responding Agency Personel # Of Injuries: Responding Agency Personel # Of Fatalities: Others Number Of Decontaminated: Others Number Of Injuries: Others Number Of Fatalities: Vehicle Make/year: Vehicle License Number: Vehicle State: Vehicle Id Number: CA DOT PUC/ICC Number: Company Name: Reporting Officer Name/ID: Report Date: Facility Telephone: Waterway Involved: Waterway: Spill Site: Cleanup By: Containment: What Happened: Type: Measure: Other: Date/Time: Year: Agency: Incident Date: Admin Agency: Amount: Contained: Site Type: E Date: Substance: Gallons: Unknown: Substance #2: Substance #3: Evacuations: Number of Injuries: Number of Fatalities: #1 Pipeline: #2 Pipeline: #3 Pipeline: #1 Vessel >= 300 Tons: #2 Vessel >= 300 Tons: #3 Vessel >= 300 Tons: Evacs: Injuries: Fatals: Comments: Description:

OES Incident Number: OES notification:

Not reported Yes storm drain Not reported Reporting Party Not reported Not reported Not reported Not reported Not reported Not reported 1998 LA County Sanitation Dist 4/6/199812:00:00 AM L. A. County Fire Prevention Not reported Yes Other Not reported Natural gas condensate 250 0 Not reported Not reported 0 0 0 Not reported Not reported

At a closed waste disposal site and over a three day period, a pump fiting failed and leaked. A small amount may have gane into a storm drain, but test proved negitave.

03-0420 01/22/2003

Database(s)

EDR ID Number EPA ID Number

### PALOS VERDES LANDFILL (Continued)

OES Date: Not reported OES Time: Not reported Incident Date: **Date Completed:** Property Use: Agency Id Number: Agency Incident Number: Time Notified: Time Completed: Surrounding Area: Estimated Temperature: Property Management: More Than Two Substances Involved?: Resp Agncy Personel # Of Decontaminated: Responding Agency Personel # Of Injuries: Responding Agency Personel # Of Fatalities: Others Number Of Decontaminated: Others Number Of Injuries: Others Number Of Fatalities: Vehicle Make/year: Vehicle License Number: Vehicle State: Vehicle Id Number: CA DOT PUC/ICC Number: Company Name: Reporting Officer Name/ID: Report Date: Facility Telephone: Waterway Involved: Waterway: Spill Site: Cleanup By: Containment: What Happened: Type: Measure: Other: Date/Time: Year: Agency: Incident Date: Admin Agency: Amount: Contained: Site Type: E Date: Substance: Gallons: Unknown: 0 Substance #2: Substance #3: Evacuations: 0 Number of Injuries: 0 Number of Fatalities: 0 #1 Pipeline: #2 Pipeline: #3 Pipeline:

Not reported No Not reported Not reported **Reporting Party** Not reported Not reported Not reported Not reported Not reported Not reported 2003 LA Co Sanitation 1/22/200312:00:00 AM L. A. County Fire Prevention Not reported Yes Other Not reported sewage 0.000000 Not reported Not reported Not reported Not reported Not reported

Database(s)

EDR ID Number EPA ID Number

### S105654721

### PALOS VERDES LANDFILL (Continued)

OS VERDES LANDFILL (Continued)	
#1 Vessel >= 300 Tons:	Not reported
#2 Vessel >= 300 Tons:	Not reported
#3 Vessel >= 300 Tons:	Not reported
Evacs:	Not reported
Injuries:	Not reported
Fatals:	Not reported
Comments:	Not reported
Description:	Pipefitting broke causing the spill.
OES Incident Number:	03-4623
OES notification:	09/08/2003
OES Date:	Not reported
OES Time:	Not reported
Incident Date:	Not reported
Date Completed:	Not reported
Property Use:	Not reported
Agency Id Number:	Not reported
Agency Incident Number:	Not reported
Time Notified:	Not reported
Time Completed:	Not reported
Surrounding Area:	Not reported
Estimated Temperature:	Not reported
Property Management:	Not reported
More Than Two Substances Involved?:	Not reported
Resp Agncy Personel # Of Decontaminated:	Not reported
Responding Agency Personel # Of Injuries:	Not reported
Responding Agency Personel # Of Fatalities:	Not reported
Others Number Of Decontaminated:	Not reported
Others Number Of Injuries:	Not reported
Others Number Of Fatalities:	Not reported
Vehicle Make/year:	Not reported
Vehicle License Number:	Not reported
Vehicle State:	Not reported
Vehicle Id Number:	Not reported
CA DOT PUC/ICC Number:	Not reported
Company Name:	Not reported
Reporting Officer Name/ID:	Not reported
Report Date:	Not reported
Facility Telephone:	Not reported
Waterway Involved: Waterway:	Yes Harbor Lake
Spill Site:	Not reported
	Reporting Party
Cleanup By: Containment:	
What Happened:	Not reported Not reported
Type:	Not reported
Measure:	Not reported
Other:	Not reported
Date/Time:	Not reported
Year:	2003
Agency:	Los Angeles Co Sanitation Dist
Incident Date:	9/6/200312:00:00 AM
Admin Agency:	L. A. County Fire Prevention
Amount:	Not reported
Contained:	Yes
Site Type:	Other
E Date:	Not reported

Database(s)

EDR ID Number EPA ID Number

S105654721

### PALOS VERDES LANDFILL (Continued)

Substance: Gas Fill Condensate and Leachate 0.000000 Gallons: Unknown: 0 Not reported Substance #2: Substance #3: Not reported Evacuations: 0 Number of Injuries: 0 Number of Fatalities: 0 #1 Pipeline: Not reported #2 Pipeline: Not reported #3 Pipeline: Not reported #1 Vessel >= 300 Tons: Not reported #2 Vessel >= 300 Tons: Not reported #3 Vessel >= 300 Tons: Not reported Evacs: Not reported Injuries: Not reported Fatals: Not reported Comments: Not reported Description: Substance was released due to failure of flange due to excessive pipe pressure. This is the Palace Verde land fill site. **OES Incident Number:** 98-3867 OES notification: 08/24/1998 OES Date: Not reported OES Time: Not reported Incident Date: Not reported Date Completed: Not reported Property Use: Not reported Agency Id Number: Not reported Not reported Agency Incident Number: Time Notified: Not reported Time Completed: Not reported Surrounding Area: Not reported Estimated Temperature: Not reported Not reported **Property Management:** More Than Two Substances Involved?: Not reported Resp Agncy Personel # Of Decontaminated: Not reported Responding Agency Personel # Of Injuries: Not reported Responding Agency Personel # Of Fatalities: Not reported Others Number Of Decontaminated: Not reported Others Number Of Injuries: Not reported Others Number Of Fatalities: Not reported Vehicle Make/year: Not reported Vehicle License Number: Not reported Vehicle State: Not reported Vehicle Id Number: Not reported CA DOT PUC/ICC Number: Not reported Company Name: Not reported Reporting Officer Name/ID: Not reported Not reported Report Date: Facility Telephone: Not reported Waterway Involved: Yes Waterway: storm drain Spill Site: Not reported Cleanup By: Reporting Party Containment: Not reported What Happened: Not reported

Database(s)

EDR ID Number EPA ID Number

S105654721

### PALOS VERDES LANDFILL (Continued)

Vehicle Id Number:

Type: Not reported Measure: Not reported Other: Not reported Date/Time: Not reported Year: 1998 LA county Sanitation Agency: Incident Date: Admin Agency: Not reported Amount: Contained: Yes Site Type: Other E Date: Not reported Substance: Gallons: 50 Unknown: Substance #2: Not reported Not reported Substance #3: Evacuations: 0 Number of Injuries: 0 Number of Fatalities: 0 #1 Pipeline: Not reported #2 Pipeline: Not reported #3 Pipeline: Not reported #1 Vessel >= 300 Tons: Not reported #2 Vessel >= 300 Tons: Not reported #3 Vessel >= 300 Tons: Not reported Evacs: Not reported Injuries: Not reported Fatals: Not reported Comments: Not reported Description: **OES Incident Number:** 02-2770 **OES** notification: 05/23/2002 OES Date: Not reported OES Time: Not reported Incident Date: Not reported Date Completed: Not reported Property Use: Not reported Agency Id Number: Not reported Not reported Agency Incident Number: Time Notified: Not reported Time Completed: Not reported Surrounding Area: Not reported Estimated Temperature: Not reported Property Management: Not reported More Than Two Substances Involved?: Not reported Resp Agncy Personel # Of Decontaminated: Not reported Responding Agency Personel # Of Injuries: Not reported Responding Agency Personel # Of Fatalities: Not reported Others Number Of Decontaminated: Not reported Others Number Of Injuries: Not reported Not reported Others Number Of Fatalities: Vehicle Make/year: Not reported Vehicle License Number: Not reported Vehicle State: Not reported

Not reported

<sup>8/24/199812:00:00</sup> AM L. A. County Fire Prevention Ground Water and Condensate Discharge line developed a leak. Line elbow replaced.

Not reported

Database(s)

EDR ID Number EPA ID Number

#### S105654721

### PALOS VERDES LANDFILL (Continued)

CA DOT PUC/ICC Number: Company Name: Reporting Officer Name/ID: Report Date: Facility Telephone: Waterway Involved: Waterway: Spill Site: Cleanup By: Containment: What Happened: Type: Measure: Other: Date/Time: Year: Agency: Incident Date: Admin Agency: Amount: Contained: Site Type: E Date: Substance: Gallons: Unknown: Substance #2: Substance #3: Evacuations: Number of Injuries: Number of Fatalities: #1 Pipeline: #2 Pipeline: #3 Pipeline: #1 Vessel >= 300 Tons: #2 Vessel >= 300 Tons: #3 Vessel >= 300 Tons: Evacs: Injuries: Fatals: Comments: Description:

Not reported Not reported Not reported Not reported Yes Storm drain Not reported **Responsible Party** Not reported Not reported Not reported Not reported Not reported Not reported 2002 Los Angeles Co Sanitation Dist 5/22/200212:00:00 AM L. A. County Fire Prevention Not reported Yes Other Not reported Ground water / Condensate mixture 400 0 Not reported Not reported 0 0 0 Not reported \*\*\*\*\*\*HISTORICAL\*\*\*\*\*\* PER CALLER, A BLOCKAGE AT A DISCHARGE PIPE CAUSED THE RELEASE.

### DEED:

Envirostor ID:19490181Area:PROJECT WIDESub Area:Not reportedSite Type:STATE RESPONSEStatus:CERTIFIED / OPERATION & MAINTENANCEAgency:Not reportedCovenant UploadetNot reportedDeed Date(s):12/28/1998

Envirostor ID: 19490181 Area: PROJECT WIDE Sub Area: Not reported

Database(s)

EDR ID Number EPA ID Number

S105654721

### PALOS VERDES LANDFILL (Continued)

 Site Type:
 STATE RESPONSE

 Status:
 CERTIFIED / OPERATION & MAINTENANCE

 Agency:
 Not reported

 Covenant UploadeNot reported
 Deed Date(s):

 12/28/1998

### RESPONSE:

ESPONSE:	
Facility ID:	19490181
Site Type:	State Response
Site Type Detail:	State Response or NPL
Acres:	291
National Priorities List:	NO
Cleanup Oversight Agencies:	SMBRP
Lead Agency Description:	DTSC - Site Cleanup Program
Project Manager:	Daniel Zogaib
Supervisor:	Emad Yemut
Division Branch:	Southern California Schools & Brownfields Outreach
Site Code:	400116
Site Mgmt. Req.:	REM, DAY, ELD, HOS, LUC, MON, EX, OIL, NOWN, NDAM, NUSE, NDEV, NSUB, EXT, HS, FOOD, RES
Assembly:	66
Senate:	26
Special Program Status:	Not reported
Status:	Certified / Operation & Maintenance
Status Date:	04/13/1999
Restricted Use:	YES
Funding:	Responsible Party
Latitude:	33.78477
	-118.3483
APN:	7548-008-900, 7548-008-901, 7548-008-902, 7548008900, 7548008901,
	7548008902
Past Use:	LANDFILL - HAZARDOUS WASTE
Potential COC :	* HALOGENATED SOLVENTS * HOUSEHOLD WASTES * HYDROCARBON SOLVENTS * OILWATER SEPARATION SLUDGE * OTHER ORGANIC SOLIDS * OTHER STILL BOTTOM WASTE * OXYGENATED SOLVENTS * Pesticides - Wastes From Production * AQUEOUS SOLUTION WITH METALS * AQUEOUS SOLUTION WITH TOTAL ORGANIC RESIDUES >= 10 * CONTAMINATED SOIL * ACID SOLUTION 2>PH WITH METALS * Sludge - Degreasing * Sludge - Paint * Sludge - Sewage * UNSPECIFIED ACID SOLUTION * UNSPECIFIED ALKALINE SOLUTIONS * UNSPECIFIED AQUEOUS SOLUTION * UNSPECIFIED OIL CONTAINING WASTE * UNSPECIFIED SLUDGE WASTE * UNSPECIFIED SOLVENT MIXTURES * WASTE OIL & MIXED OIL * AQUEOUS SOLUTION 2 <ph<12.5, *<br="" anions="" reactive="" with="">DRILLING MUD * LATEX WASTE * OFF-SPECIFICATION, AGED, OR SURPLUS INORGANICS * OTHER PESTICIDE CONTAINERS, 30 GALLONS OR MORE * UNSPECIFIED ORGANIC LIQUID MIXTURE * CHEMICAL TOILET WASTE * TETRAETHYL LEAD SLUDGE Lead</ph<12.5,>
Confirmed COC: Potential Description:	NONE SPECIFIED
Potential Description: Alias Name:	OTH, SOIL KAZARIAN AND SON WASTE DISPOSAL
Alias Type:	Alternate Name
	LOS ANGELES CO PALOS VERDES LANDFILL
	Alternate Name
Alias Type: Alias Name:	SOUTH COAST BOTANICAL GARDEN
Alias Type:	Alternate Name
Alias Name:	7548-008-900
Alias Type:	APN 7548.008.004
Alias Name:	7548-008-901

Database(s)

EDR ID Number EPA ID Number

Alias Type:	APN
Alias Name:	7548-008-902
Alias Type:	APN
Alias Name:	7548008900
Alias Type:	APN
Alias Name:	7548008901
Alias Type:	APN
Alias Name:	7548008902
Alias Type:	APN
Alias Name:	CAT000624320
Alias Type:	EPA Identification Number
Alias Name:	110002944495
Alias Type:	EPA (FRS #)
Alias Name:	401101
Alias Type:	Site Code - Historical
Alias Name:	CAT000624320
Alias Type:	HWTS Identification Code
Alias Name:	P42030
Alias Type:	PCode
Alias Name:	400116
Alias Type:	Project Code (Site Code)
Alias Name:	19490181
Alias Type:	Envirostor ID Number
ompleted Info:	
Completed Area Name:	
Completed Area Name: Completed Sub Area Name:	PROJECT WIDE
Completed Sub Area Name. Completed Document Type:	Not reported Annual Oversight Cost Estimate
Completed Document Type.	11/30/2011
Completed Date:	2012 Annual Cost Estimate letter sent to RP.
Commenta.	
Completed Area Name:	PROJECT WIDE
Completed Sub Area Name:	Not reported
Completed Document Type:	Other Report
Completed Date:	11/15/2005
Comments:	Courtesy copy received for DTSC file. No comments were made
Completed Area Name:	PROJECT WIDE
Completed Sub Area Name:	Not reported
Completed Document Type:	Other Report
Completed Date:	02/15/2006
Comments:	Courtesy copy received for DTSC file. No comments were made
Completed Area Name:	PROJECT WIDE
Completed Sub Area Name:	Not reported
Completed Document Type:	Other Report
Completed Date:	05/15/2006
Comments:	Courtesy copy received for DTSC file. No comments were made
Completed Area Name:	PROJECT WIDE
Completed Sub Area Name:	Not reported
Completed Document Type:	Other Report
Completed Date:	08/15/2006
Comments:	Courtesy copy received for DTSC file. No comments were made
Completed Area Name:	PROJECT WIDE
Completed Sub Area Name:	Not reported

EDR ID Number Database(s) EPA ID Number

#### PALOS VERDES LANDFILL (Continued) Completed Date: 02/15/2007 Comments: Courtesy copy received for DTSC file. No comments were made. Completed Area Name: PROJECT WIDE Completed Sub Area Name: Not reported Completed Document Type: Other Report Completed Date: 11/15/2013 Comments: Courtesy copy of Rule 1150.1 Monitoring Report received by DTSC. Completed Area Name: PROJECT WIDE Completed Sub Area Name: Not reported Monitoring Report Completed Document Type: Completed Date: 03/15/2014 Comments: Completed Completed Area Name: PROJECT WIDE Completed Sub Area Name: Not reported Completed Document Type: Monitoring Report Completed Date: 02/15/2014 Comments: Completed Completed Area Name: PROJECT WIDE Completed Sub Area Name: Not reported Completed Document Type: 5 Year Review Workplan Completed Date: 07/15/2014 Comments: **Conditional Approval** Completed Area Name: PROJECT WIDE Completed Sub Area Name: Not reported Completed Document Type: 5 Year Review Reports Completed Date: 01/06/2015 Comments: Approved Completed Area Name: PROJECT WIDE Completed Sub Area Name: Not reported Completed Document Type: Long Term Monitoring Report Completed Date: 01/21/2015 Comments: Approved Completed Area Name: PROJECT WIDE Completed Sub Area Name: Not reported Completed Document Type: Design/Implementation Workplan Completed Date: 04/26/1996 Comments: Not reported PROJECT WIDE Completed Area Name: Completed Sub Area Name: Not reported Completed Document Type: **Remedial Action Plan** Completed Date: 11/30/1995 Comments: DTSC approved the final RAP for the Palos Verdes Landfill site. The proposed remediation includes continued operation of existing landfill control and monitoring systems, and installation of additional control measures to prevent further off site migration of ground water contamination. Completed Area Name: PROJECT WIDE Completed Sub Area Name: Not reported

Database(s) EPA

EDR ID Number EPA ID Number

S105654721

## PALOS VERDES LANDFILL (Continued)

OS VERDES LANDFILL (Continued)		Э
Completed Document Type: Completed Date: Comments:	Remedial Investigation / Feasibility Study 06/30/1995 Not reported	
Completed Area Name: Completed Sub Area Name: Completed Document Type: Completed Date: Comments:	PROJECT WIDE Not reported Public Participation Plan / Community Relations Plan 06/30/1990 Not reported	
Completed Area Name: Completed Sub Area Name: Completed Document Type: Completed Date: Comments:	PROJECT WIDE Not reported Removal Action Completion Report 12/30/1986 Removal Action: Groundwater subsurface barrier.	
Completed Area Name: Completed Sub Area Name: Completed Document Type: Completed Date: Comments:	PROJECT WIDE Not reported Preliminary Assessment Report 05/01/1984 Preliminary Assessment completed (RCRA 3012) and submitted to EPA.	
Completed Area Name: Completed Sub Area Name: Completed Document Type: Completed Date: Comments:	PROJECT WIDE Not reported Long Term Monitoring Report 04/28/2000 Not reported	
Completed Area Name: Completed Sub Area Name: Completed Document Type: Completed Date: Comments:	PROJECT WIDE Not reported Long Term Monitoring Report 07/27/2000 Not reported	
Completed Area Name: Completed Sub Area Name: Completed Document Type: Completed Date: Comments:	PROJECT WIDE Not reported Long Term Monitoring Report 10/31/2000 Not reported	
Completed Area Name: Completed Sub Area Name: Completed Document Type: Completed Date: Comments:	PROJECT WIDE Not reported Long Term Monitoring Report 01/30/2001 Not reported	
Completed Area Name: Completed Sub Area Name: Completed Document Type: Completed Date: Comments:	PROJECT WIDE Not reported Long Term Monitoring Report 04/30/2001 First Quarter Monitoring Report	
Completed Area Name: Completed Sub Area Name: Completed Document Type: Completed Date: Comments:	PROJECT WIDE Not reported Long Term Monitoring Report 07/30/2001 Finished 2001	

Database(s)

EDR ID Number EPA ID Number

### PALOS VERDES LANDFILL (Continued)

LOS VERDES LANDFILL (COI	ninueu)
Completed Area Name:	PROJECT WIDE
Completed Sub Area Name:	Not reported
Completed Document Type:	Long Term Monitoring Report
Completed Date:	10/16/2001
Comments:	Completed
Completed Area Name:	PROJECT WIDE
Completed Sub Area Name:	Not reported
Completed Document Type:	Long Term Monitoring Report
Completed Date:	01/31/2002
Comments:	Completed
Completed Area Name:	PROJECT WIDE
Completed Sub Area Name:	Not reported
Completed Document Type:	Long Term Monitoring Report
Completed Date:	04/30/2002
Comments:	Completed
Completed Area Name:	PROJECT WIDE
Completed Sub Area Name:	Not reported
Completed Document Type:	Correspondence
Completed Date:	01/11/2010
Comments:	New project manager assigned to project
Completed Area Name:	PROJECT WIDE
Completed Sub Area Name:	Not reported
Completed Document Type:	Annual Oversight Cost Estimate
Completed Date:	10/25/2012
Comments:	2013 Annual Cost Estimate letter sent to RP.
Completed Area Name:	PROJECT WIDE
Completed Sub Area Name:	Not reported
Completed Document Type:	Annual Oversight Cost Estimate
Completed Date:	11/04/2013
Comments:	Document accepted
Completed Area Name: Completed Sub Area Name: Completed Document Type: Completed Date: Comments:	PROJECT WIDE Not reported Annual Oversight Cost Estimate 10/20/2010 2011 Cost Estimate and Schedule sent to RP. The letter/schedule/cost estimate represent all estimated work and costs associated with oversight work that DTSC will provide for the PV Landfill project for the 2011 calendar year. Changes in the schedule and costs may occur if new activities are added.
Completed Area Name:	PROJECT WIDE
Completed Sub Area Name:	Not reported
Completed Document Type:	Long Term Monitoring Report
Completed Date:	10/30/2006
Comments:	Completed
Completed Area Name:	PROJECT WIDE
Completed Sub Area Name:	Not reported
Completed Document Type:	Long Term Monitoring Report
Completed Date:	01/31/2007
Comments:	Completed

Database(s)

EDR ID Number EPA ID Number

#### PALOS VERDES LANDFILL (Continued) Completed Area Name: PROJECT WIDE Completed Sub Area Name: Not reported Long Term Monitoring Report Completed Document Type: 04/30/2007 Completed Date: Comments: Completed Completed Area Name: PROJECT WIDE Completed Sub Area Name: Not reported Completed Document Type: Long Term Monitoring Report 08/30/2007 Completed Date: Comments: Completed PROJECT WIDE Completed Area Name: Completed Sub Area Name: Not reported Completed Document Type: Long Term Monitoring Report Completed Date: 12/05/2007 Comments: Report was acceptable. Therefore, no letter was sent as we have an agreement that unless there is a problem, we will not send a letter regarding the monitoring reports. Completed Area Name: PROJECT WIDE Completed Sub Area Name: Not reported Completed Document Type: Other Report Completed Date: 11/01/2005 Comments: Completed and accepted Completed Area Name: PROJECT WIDE Completed Sub Area Name: Not reported Completed Document Type: Other Report Completed Date: 11/26/2007 Comments: Accepted Completed Area Name: PROJECT WIDE Completed Sub Area Name: Not reported Completed Document Type: Long Term Monitoring Report Completed Date: 05/07/2008 Comments: Approved with no comments or letter. PROJECT WIDE Completed Area Name: Completed Sub Area Name: Not reported Completed Document Type: Other Report Completed Date: 04/14/2007 Comments: Document was reviewed and approved for use in the updated Human Health Risk Assessment which is part of the overall Five-Year Review. Completed Area Name: PROJECT WIDE Completed Sub Area Name: Not reported Completed Document Type: **Technical Report** Completed Date: 01/18/2008 Comments: Reviewed document and approved the use of the ISC3 air dispersion modeling software in the place of the AERMOD model due to lack of meteorological data for the later model. PROJECT WIDE Completed Area Name: Completed Sub Area Name: Not reported Long Term Monitoring Report Completed Document Type: Completed Date: 07/02/2008

PALOS VERDES LANDFILL (Continued)

### MAP FINDINGS

Database(s) E

EDR ID Number EPA ID Number

S105654721

#### Comments: Approved with no comments. PROJECT WIDE Completed Area Name: Completed Sub Area Name: Not reported Completed Document Type: Annual Oversight Cost Estimate Completed Date: 09/02/2014 Comments: Annual Cost Estimate letter for FY 14/15 mailed to RP. PROJECT WIDE Completed Area Name: Completed Sub Area Name: Not reported Completed Document Type: Land Use Restriction - Site Inspection/Visit Completed Date: 09/22/2014 Comments: Completed Completed Area Name: PROJECT WIDE Completed Sub Area Name: Not reported **Operation & Maintenance Order/Agreement** Completed Document Type: Completed Date: 12/23/1998 Comments: An O&M Agreement was signed for groundwater remediation. Completed Area Name: PROJECT WIDE Completed Sub Area Name: Not reported Completed Document Type: Land Use Restriction Completed Date: 12/28/1998 Comments: Signed a Land Use Covenant and Deed Restriction. Completed Area Name: PROJECT WIDE Completed Sub Area Name: Not reported Completed Document Type: Certification Completed Date: 04/13/1999 Comments: Not reported Completed Area Name: PROJECT WIDE Completed Sub Area Name: Not reported Completed Document Type: \* CEQA Completed Date: 12/08/1995 Comments: DTSC finds that the Proposed Negative Declaration prepared by the County Sanitation District has adequately complied with the provisions of CEQA. Completed Area Name: PROJECT WIDE Completed Sub Area Name: Not reported Completed Document Type: Final Determination of Non-Compliance Completed Date: 10/20/1992 Comments: Not reported Completed Area Name: PROJECT WIDE Completed Sub Area Name: Not reported Completed Document Type: Consent Order Completed Date: 03/30/1988 Comments: Not reported PROJECT WIDE Completed Area Name: Completed Sub Area Name: Not reported Completed Document Type: \* Discovery Completed Date: 10/19/1981 Comments: Facility Identified: LA County 630-series Base Coordinate Maps

# TC4340128.2s Page 70

EDR ID Number Database(s) EPA ID Number

#### PALOS VERDES LANDFILL (Continued)

#### S105654721

(1973). Records Search: 06/23/52 IW Permit #378 - County of LA, denied 1956. 01/01/57 IW Permit #1806. 01/02/69 RWQCB compliance; control ponding and erosion in landfill. 03/23/81 DHS report to RWQCB referred to harmful levels of escaping gas at homes near the site. 06/10/81 SWMB Inspection - One soil and several well water samples taken. Water pollution was caused by Palos Verdes Landfill. Completed Area Name: PROJECT WIDE Completed Sub Area Name: Not reported Completed Document Type: Land Use Restriction Completed Date: 12/28/1998 Completed in 1998. Comments: Completed Area Name: PROJECT WIDE Completed Sub Area Name: Not reported Completed Document Type: 5 Year Review Reports Completed Date: 11/04/2009 Comments: The Five Year Review has been approved. PROJECT WIDE Completed Area Name: Completed Sub Area Name: Not reported Completed Document Type: Remedy Constructed: Operating Properly & Successfully Completed Date: 06/26/1997 Comments: Five additional extraction wells and three monitoring wells were installed as an addition to the existing groundwater extraction/ monitoring system pursuant to a RAP approved in October 1995. A completion report indicates the wells are pumping as designed. PROJECT WIDE Completed Area Name: Not reported Completed Sub Area Name: Long Term Monitoring Report Completed Document Type: Completed Date: 07/31/2002 Comments: Completed PROJECT WIDE Completed Area Name: Completed Sub Area Name: Not reported Long Term Monitoring Report Completed Document Type: Completed Date: 10/31/2002 Comments: Completed Completed Area Name: PROJECT WIDE Completed Sub Area Name: Not reported Completed Document Type: Long Term Monitoring Report Completed Date: 01/31/2003 Comments: Completed Completed Area Name: PROJECT WIDE Completed Sub Area Name: Not reported Completed Document Type: Long Term Monitoring Report Completed Date: 04/30/2003 Comments: Completed PROJECT WIDE Completed Area Name: Completed Sub Area Name: Not reported Completed Document Type: Long Term Monitoring Report Completed Date: 07/31/2003 Comments: Completed

Database(s)

EDR ID Number EPA ID Number

## PALOS VERDES LANDFILL (Continued)

05 VERDES EANDI ILE (COI	innueu)
Completed Area Name:	PROJECT WIDE
Completed Sub Area Name:	Not reported
Completed Document Type:	Long Term Monitoring Report
Completed Date:	10/28/2003
Comments:	Completed
Completed Area Name:	PROJECT WIDE
Completed Sub Area Name:	Not reported
Completed Document Type:	Long Term Monitoring Report
Completed Date:	01/31/2004
Comments:	Completed
Completed Area Name:	PROJECT WIDE
Completed Sub Area Name:	Not reported
Completed Document Type:	Long Term Monitoring Report
Completed Date:	04/26/2004
Comments:	Completed
Completed Area Name:	PROJECT WIDE
Completed Sub Area Name:	Not reported
Completed Document Type:	Long Term Monitoring Report
Completed Date:	07/30/2004
Comments:	Completed
Completed Area Name:	PROJECT WIDE
Completed Sub Area Name:	Not reported
Completed Document Type:	Long Term Monitoring Report
Completed Date:	10/29/2004
Comments:	Completed
Completed Area Name:	PROJECT WIDE
Completed Sub Area Name:	Not reported
Completed Document Type:	Long Term Monitoring Report
Completed Date:	01/31/2005
Comments:	Completed
Completed Area Name:	PROJECT WIDE
Completed Sub Area Name:	Not reported
Completed Document Type:	Long Term Monitoring Report
Completed Date:	04/29/2005
Comments:	Completed
Completed Area Name:	PROJECT WIDE
Completed Sub Area Name:	Not reported
Completed Document Type:	Long Term Monitoring Report
Completed Date:	07/21/2005
Comments:	Completed
Completed Area Name:	PROJECT WIDE
Completed Sub Area Name:	Not reported
Completed Document Type:	Long Term Monitoring Report
Completed Date:	10/31/2005
Comments:	Completed
Completed Area Name:	PROJECT WIDE
Completed Sub Area Name:	Not reported
Completed Document Type:	Long Term Monitoring Report

Database(s)

EDR ID Number EPA ID Number

### PALOS VERDES LANDFILL (Continued)

ALOS VERDES LANDFILL (Cor	itinued)
Completed Date:	01/31/2006
Comments:	Completed
Completed Area Name:	PROJECT WIDE
Completed Sub Area Name:	Not reported
Completed Document Type:	Long Term Monitoring Report
Completed Date:	04/26/2006
Comments:	Completed
Completed Area Name:	PROJECT WIDE
Completed Sub Area Name:	Not reported
Completed Document Type:	Long Term Monitoring Report
Completed Date:	07/31/2006
Comments:	Completed
Completed Area Name:	PROJECT WIDE
Completed Sub Area Name:	Not reported
Completed Document Type:	Long Term Monitoring Report
Completed Date:	10/10/2008
Comments:	Approved.
Completed Area Name:	PROJECT WIDE
Completed Sub Area Name:	Not reported
Completed Document Type:	Long Term Monitoring Report
Completed Date:	01/12/2009
Comments:	Approved.
Completed Area Name:	PROJECT WIDE
Completed Sub Area Name:	Not reported
Completed Document Type:	Fact Sheets
Completed Date:	11/04/2009
Comments:	Fact Sheet completed.
Completed Area Name:	PROJECT WIDE
Completed Sub Area Name:	Not reported
Completed Document Type:	Long Term Monitoring Report
Completed Date:	03/17/2010
Comments:	document accepted
Completed Area Name:	PROJECT WIDE
Completed Sub Area Name:	Not reported
Completed Document Type:	Long Term Monitoring Report
Completed Date:	01/28/2009
Comments:	document accepted
Completed Area Name: Completed Sub Area Name: Completed Document Type: Completed Date: Comments:	PROJECT WIDE Not reported *Correspondence - Received 04/07/2010 DTSC concurs with the addition of monitoring wells M52B and M59B to replace wells SW8 and SW9 in the Groundwater Sampling Program for the PV Landfill.
Completed Area Name:	PROJECT WIDE
Completed Sub Area Name:	Not reported
Completed Document Type:	Long Term Monitoring Report
Completed Date:	07/31/2009

Database(s)

EDR ID Number EPA ID Number

#### PALOS VERDES LANDFILL (Continued) S105654721 Comments: Document accepted. Completed Area Name: PROJECT WIDE Completed Sub Area Name: Not reported Completed Document Type: Long Term Monitoring Report Completed Date: 04/30/2009 Comments: Document accepted. PROJECT WIDE Completed Area Name: Completed Sub Area Name: Not reported Completed Document Type: Long Term Monitoring Report Completed Date: 05/28/2010 Comments: Document accepted Completed Area Name: PROJECT WIDE Completed Sub Area Name: Not reported Well Decommissioning Report Completed Document Type: Completed Date: 05/24/2010 Comments: Document accepted Completed Area Name: PROJECT WIDE Completed Sub Area Name: Not reported Completed Document Type: Long Term Monitoring Report Completed Date: 08/13/2010 Comments: Document accepted with comments. Revisions to Figure 2 need to be made. Final revised document will be uploaded once received. Completed Area Name: PROJECT WIDE Completed Sub Area Name: Not reported Completed Document Type: Long Term Monitoring Report Completed Date: 11/22/2010 Comments: Document reviewed by DTSC and comments provided to the LACSD. Completed Area Name: PROJECT WIDE Completed Sub Area Name: Not reported Long Term Monitoring Report Completed Document Type: Completed Date: 03/08/2011 Comments: Comment letter sent to RP. Completed Area Name: PROJECT WIDE Completed Sub Area Name: Not reported Completed Document Type: Long Term Monitoring Report Completed Date: 05/24/2011 Comments: Report approved. PROJECT WIDE Completed Area Name: Completed Sub Area Name: Not reported Completed Document Type: Long Term Monitoring Report Completed Date: 09/12/2011 Comments: Document accepted. Completed Area Name: PROJECT WIDE Completed Sub Area Name: Not reported Completed Document Type: Long Term Monitoring Report Completed Date: 10/31/2011 Comments: Document accepted

Database(s)

EDR ID Number EPA ID Number

#### PALOS VERDES LANDFILL (Continued) Completed Area Name: PROJECT WIDE Completed Sub Area Name: Not reported Long Term Monitoring Report Completed Document Type: Completed Date: 02/15/2012 Comments: Document accepted Completed Area Name: PROJECT WIDE Completed Sub Area Name: Not reported Completed Document Type: Long Term Monitoring Report Completed Date: 04/30/2012 Comments: Document accepted Completed Area Name: PROJECT WIDE Completed Sub Area Name: Not reported Completed Document Type: Long Term Monitoring Report Completed Date: 07/31/2012 Comments: Document accepted Completed Area Name: PROJECT WIDE Completed Sub Area Name: Not reported Completed Document Type: Long Term Monitoring Report Completed Date: 12/17/2012 Comments: Document accepted Completed Area Name: PROJECT WIDE Completed Sub Area Name: Not reported Completed Document Type: Long Term Monitoring Report Completed Date: 03/11/2013 Comments: Document accepted without revisions. Minor comments emailed to LA Sanitation District regarding continued updates on the new extraction well installation expected in Summer 2013 and that care is taken in designing the extraction well network to consider effects from the nearby Palos Verdes Fault. PROJECT WIDE Completed Area Name: Completed Sub Area Name: Not reported Completed Document Type: Long Term Monitoring Report Completed Date: 06/17/2013 Comments: Document received and reviewed. No comments pertaining to the O&M Report made. PROJECT WIDE Completed Area Name: Completed Sub Area Name: Not reported Completed Document Type: Long Term Monitoring Report Completed Date: 08/31/2013 Comments: PVLF Second Quarter 2013 O&M Summary Report received and reviewed. No comments made. Completed Area Name: PROJECT WIDE Completed Sub Area Name: Not reported Completed Document Type: Long Term Monitoring Report Completed Date: 12/02/2013 Comments: Document accepted. Completed Area Name: PROJECT WIDE Completed Sub Area Name: Not reported Completed Document Type: Long Term Monitoring Report

Database(s)

EDR ID Number EPA ID Number

PALOS VERDES LANDFILL (Cor	ntinued)	S105654721
Completed Date: Comments:	05/19/2014 Approved	
Completed Area Name: Completed Sub Area Name: Completed Document Type: Completed Date: Comments:	PROJECT WIDE Not reported Long Term Monitoring Report 07/17/2014 Approved	
Completed Area Name: Completed Sub Area Name: Completed Document Type: Completed Date: Comments:	PROJECT WIDE Not reported Long Term Monitoring Report 09/05/2014 Completed	
Completed Area Name: Completed Sub Area Name: Completed Document Type: Completed Date: Comments:	PROJECT WIDE Not reported Long Term Monitoring Report 03/23/2015 Approved	
Completed Area Name: Completed Sub Area Name: Completed Document Type: Completed Date: Comments:	PROJECT WIDE Not reported Other Report 02/15/2012 Document received by DTSC.	
Completed Area Name: Completed Sub Area Name: Completed Document Type: Completed Date: Comments:	PROJECT WIDE Not reported Technical Workplan 04/05/2013 Document reviewed by DTSC and no comments were made at the current time. The document is accepted as final. DTSC will continue to receive updates on the status of the extraction well installation as the project progresses.	
Completed Area Name: Completed Sub Area Name: Completed Document Type: Completed Date: Comments:	PROJECT WIDE Not reported Other Report 02/15/2004 Courtesy copy received for DTSC file. No comments were made.	
Completed Area Name: Completed Sub Area Name: Completed Document Type: Completed Date: Comments:	PROJECT WIDE Not reported Other Report 05/15/2004 Courtesy copy received for DTSC file. No comments were made.	
Completed Area Name: Completed Sub Area Name: Completed Document Type: Completed Date: Comments:	PROJECT WIDE Not reported Other Report 08/15/2004 Courtesy copy received for DTSC file. No comments were made.	
Completed Area Name: Completed Sub Area Name: Completed Document Type:	PROJECT WIDE Not reported Other Report	

Database(s) EPA ID N

EDR ID Number EPA ID Number

S105654721

### PALOS VERDES LANDFILL (Continued)

Site Type Detailed:

Completed Date: Comments:	11/15/2004 Courtesy copy	received for DTSC file. No comments were made.
Completed Area Name: Completed Sub Area Name: Completed Document Type: Completed Date: Comments:	PROJECT WID Not reported Other Report 02/15/2005 Courtesy copy	E received for DTSC file. No comments were made.
Completed Area Name: Completed Sub Area Name: Completed Document Type: Completed Date: Comments:	PROJECT WID Not reported Other Report 05/15/2005 Courtesy copy	E received for DTSC file. No comments were made.
Completed Area Name: Completed Sub Area Name: Completed Document Type: Completed Date: Comments:	PROJECT WID Not reported Other Report 08/15/2005 Courtesy copy	E received for DTSC file. No comments were made.
Future Area Name: Future Sub Area Name: Future Document Type: Future Due Date: Schedule Area Name: Schedule Sub Area Name: Schedule Document Type: Schedule Due Date: Schedule Revised Date:	PROJECT WID Not reported 5 Year Review 2018 Not reported Not reported Not reported Not reported Not reported Not reported	
EMI: Year: County Code: Air Basin: Facility ID: Air District Name: SIC Code: Air District Name: Community Health Air Pollutio Consolidated Emission Repor Total Organic Hydrocarbon Ga Reactive Organic Gases Tons Carbon Monoxide Emissions NOX - Oxides of Nitrogen Ton SOX - Oxides of Sulphur Tons Particulate Matter Tons/Yr: Part. Matter 10 Micrometers 8	ting Rule: ases Tons/Yr: s/Yr: Tons/Yr: as/Yr: s/Yr:	1990 19 SC 71753 SC 9631 SOUTH COAST AQMD Not reported Not reported 0 0 1 2 0 0 0
Status:CerStatus Date:04/1Site Code:400	90181 lified / Operation  3/1999 116 æ Response	& Maintenance

State Response or NPL

Database(s)

EDR ID Number EPA ID Number

### PALOS VERDES LANDFILL (Continued)

Acres:	291
NPL:	NO
Regulatory Agencies:	SMBRP
Lead Agency:	SMBRP
Program Manager:	Daniel Zogaib
Supervisor:	Emad Yemut
Division Branch:	Southern California Schools & Brownfields Outreach
Assembly:	66
Senate:	26
Special Program:	Not reported
Restricted Use:	YES
Site Mgmt Req:	REM, DAY, ELD, HOS, LUC, MON, EX, OIL, NOWN, NDAM, NUSE, NDEV, NSUB,
	EXT, HS, FOOD, RES
Funding:	Responsible Party
Latitude:	33.78477
Longitude:	-118.3483
APN:	7548-008-900, 7548-008-901, 7548-008-902, 7548008900, 7548008901,
	7548008902
Past Use:	LANDFILL - HAZARDOUS WASTE
Potential COC:	* HALOGENATED SOLVENTS * HOUSEHOLD WASTES * HYDROCARBON SOLVENTS *
	OIL/WATER SEPARATION SLUDGE * OTHER ORGANIC SOLIDS * OTHER STILL
	BOTTOM WASTE * OXYGENATED SOLVENTS * Pesticides - Wastes From
	Production * AQUEOUS SOLUTION WITH METALS * AQUEOUS SOLUTION WITH
	TOTAL ORGANIC RESIDUES >= 10 * CONTAMINATED SOIL * ACID SOLUTION 2>PH
	WITH METALS * Sludge - Degreasing * Sludge - Paint * Sludge - Sewage
	* UNSPECIFIED ACID SOLUTION * UNSPECIFIED ALKALINE SOLUTIONS *
	UNSPECIFIED AQUEOUS SOLUTION * UNSPECIFIED OIL CONTAINING WASTE *
	UNSPECIFIED SLUDGE WASTE * UNSPECIFIED SOLVENT MIXTURES * WASTE OIL &
	MIXED OIL * AQUEOUS SOLUTION 2 <ph<12.5, *<="" anions="" reactive="" th="" with=""></ph<12.5,>
	DRILLING MUD * LATEX WASTE * OFF-SPECIFICATION, AGED, OR SURPLUS
	INORGANICS * OTHER PESTICIDE CONTAINERS, 30 GALLONS OR MORE *
	UNSPECIFIED ORGANIC LIQUID MIXTURE * CHEMICAL TOILET WASTE *
Confirmed COC:	TETRAETHYL LEAD SLUDGE Lead
Confirmed COC:	NONE SPECIFIED
Potential Description:	
Alias Name:	KAZARIAN AND SON WASTE DISPOSAL
Alias Type:	
Alias Name:	LOS ANGELES CO PALOS VERDES LANDFILL
Alias Type:	Alternate Name
Alias Name:	SOUTH COAST BOTANICAL GARDEN
Alias Type:	Alternate Name
Alias Name:	7548-008-900
Alias Type:	APN
Alias Name:	7548-008-901
Alias Type:	APN
Alias Name:	7548-008-902
Alias Type:	APN
Alias Name:	7548008900
Alias Type:	APN
Alias Name:	7548008901
Alias Type:	APN
Alias Name:	7548008902
Alias Type:	APN
Alias Name:	CAT000624320
Alias Type:	EPA Identification Number
Alias Name:	110002944495
Alias Type:	EPA (FRS #)
7 mao 1 ypo.	

PALOS VERDES LANDFILL (Continued)

# MAP FINDINGS

Database(s)

EDR ID Number EPA ID Number

Alias Name:	401101
Alias Type:	Site Code - Historical
Alias Name:	CAT000624320
Alias Type:	HWTS Identification Code
Alias Name:	P42030
Alias Type:	PCode
Alias Name:	400116
Alias Type:	Project Code (Site Code)
Alias Name:	19490181
Alias Type:	Envirostor ID Number
Completed Info: Completed Area Name: Completed Sub Area Name: Completed Document Type: Completed Date: Comments:	PROJECT WIDE Not reported Annual Oversight Cost Estimate 11/30/2011 2012 Annual Cost Estimate letter sent to RP.
Completed Area Name:	PROJECT WIDE
Completed Sub Area Name:	Not reported
Completed Document Type:	Other Report
Completed Date:	11/15/2005
Comments:	Courtesy copy received for DTSC file. No comments were made.
Completed Area Name:	PROJECT WIDE
Completed Sub Area Name:	Not reported
Completed Document Type:	Other Report
Completed Date:	02/15/2006
Comments:	Courtesy copy received for DTSC file. No comments were made.
Completed Area Name:	PROJECT WIDE
Completed Sub Area Name:	Not reported
Completed Document Type:	Other Report
Completed Date:	05/15/2006
Comments:	Courtesy copy received for DTSC file. No comments were made.
Completed Area Name:	PROJECT WIDE
Completed Sub Area Name:	Not reported
Completed Document Type:	Other Report
Completed Date:	08/15/2006
Comments:	Courtesy copy received for DTSC file. No comments were made.
Completed Area Name:	PROJECT WIDE
Completed Sub Area Name:	Not reported
Completed Document Type:	Other Report
Completed Date:	02/15/2007
Comments:	Courtesy copy received for DTSC file. No comments were made.
Completed Area Name:	PROJECT WIDE
Completed Sub Area Name:	Not reported
Completed Document Type:	Other Report
Completed Date:	11/15/2013
Comments:	Courtesy copy of Rule 1150.1 Monitoring Report received by DTSC.
Completed Area Name:	PROJECT WIDE
Completed Sub Area Name:	Not reported
Completed Document Type:	Monitoring Report
Completed Date:	03/15/2014

Database(s)

EDR ID Number EPA ID Number

Comments:	Completed	
Completed Area Name:	PROJECT WIDE	
Completed Sub Area Name:	Not reported	
Completed Document Type:	Monitoring Report	
	<b>0</b>	
Completed Date:	02/15/2014	
Comments:	Completed	
Completed Area Name:	PROJECT WIDE	
Completed Sub Area Name:	Not reported	
Completed Document Type:	5 Year Review Workplan	
Completed Date:	07/15/2014	
Comments:	Conditional Approval	
Completed Area Nema	PROJECT WIDE	
Completed Area Name:		
Completed Sub Area Name:	Not reported	
Completed Document Type:	5 Year Review Reports	
Completed Date:	01/06/2015	
Comments:	Approved	
Completed Area Name:	PROJECT WIDE	
Completed Sub Area Name:	Not reported	
Completed Document Type:	Long Term Monitoring Report	
Completed Date:	01/21/2015	
Comments:	Approved	
Completed Area Name:	PROJECT WIDE	
Completed Sub Area Name:	Not reported	
Completed Document Type:	•	
	Design/Implementation Workplan	
Completed Date:	04/26/1996	
Comments:	Not reported	
Completed Area Name:	PROJECT WIDE	
Completed Sub Area Name:	Not reported	
Completed Document Type:	Remedial Action Plan	
Completed Date:	11/30/1995	
Comments:	DTSC approved the final RAP for the Palos Verdes Landfill site. The	
e en mente.	proposed remediation includes continued operation of existing	
	landfill control and monitoring systems, and installation of	
	additional control measures to prevent further off site migration of	
	ground water contamination.	
Completed Area Name:	PROJECT WIDE	
Completed Area Name:		
Completed Sub Area Name:	Not reported	
Completed Document Type:	Remedial Investigation / Feasibility Study	
Completed Date:	06/30/1995	
Comments:	Not reported	
Completed Area Name:	PROJECT WIDE	
Completed Sub Area Name:	Not reported	
Completed Document Type:	Public Participation Plan / Community Relations Plan	
Completed Date:	06/30/1990	
Comments:	Not reported	
Completed Area Name:	PROJECT WIDE	
Completed Sub Area Name:	Not reported	
JUNDELEU JUD ALEA MAILLE.		

#### ntii **الہ**

Database(s) EPA ID N

EDR ID Number EPA ID Number

#### PALOS VERDES LANDFILL (Continued) S105654721 Completed Date: 12/30/1986 Comments: Removal Action: Groundwater subsurface barrier. Completed Area Name: PROJECT WIDE Completed Sub Area Name: Not reported Completed Document Type: Preliminary Assessment Report Completed Date: 05/01/1984 Comments: Preliminary Assessment completed (RCRA 3012) and submitted to EPA. Completed Area Name: PROJECT WIDE Completed Sub Area Name: Not reported Completed Document Type: Long Term Monitoring Report Completed Date: 04/28/2000 Comments: Not reported Completed Area Name: PROJECT WIDE Completed Sub Area Name: Not reported Completed Document Type: Long Term Monitoring Report Completed Date: 07/27/2000 Comments: Not reported Completed Area Name: PROJECT WIDE Completed Sub Area Name: Not reported Completed Document Type: Long Term Monitoring Report Completed Date: 10/31/2000 Comments: Not reported Completed Area Name: PROJECT WIDE Completed Sub Area Name: Not reported Completed Document Type: Long Term Monitoring Report Completed Date: 01/30/2001 Comments: Not reported Completed Area Name: PROJECT WIDE Completed Sub Area Name: Not reported Completed Document Type: Long Term Monitoring Report Completed Date: 04/30/2001 Comments: First Quarter Monitoring Report Completed Area Name: PROJECT WIDE Completed Sub Area Name: Not reported Completed Document Type: Long Term Monitoring Report Completed Date: 07/30/2001 Comments: Finished 2001 PROJECT WIDE Completed Area Name: Completed Sub Area Name: Not reported Completed Document Type: Long Term Monitoring Report Completed Date: 10/16/2001 Comments: Completed Completed Area Name: PROJECT WIDE Completed Sub Area Name: Not reported Long Term Monitoring Report Completed Document Type: Completed Date: 01/31/2002 Comments: Completed

Database(s)

EDR ID Number EPA ID Number

### PALOS VERDES LANDFILL (Continued)

OS VERDES LANDFILL (Cor	
Completed Area Name:	PROJECT WIDE
Completed Sub Area Name:	Not reported
Completed Document Type:	Long Term Monitoring Report
Completed Date:	04/30/2002
Comments:	Completed
Completed Area Name:	PROJECT WIDE
Completed Sub Area Name:	Not reported
Completed Document Type:	Correspondence
Completed Date:	01/11/2010
Comments:	New project manager assigned to project
Completed Area Name:	PROJECT WIDE
Completed Sub Area Name:	Not reported
Completed Document Type:	Annual Oversight Cost Estimate
Completed Date:	10/25/2012
Comments:	2013 Annual Cost Estimate letter sent to RP.
Completed Area Name:	PROJECT WIDE
Completed Sub Area Name:	Not reported
Completed Document Type:	Annual Oversight Cost Estimate
Completed Date:	11/04/2013
Comments:	Document accepted
Completed Area Name: Completed Sub Area Name: Completed Document Type: Completed Date: Comments:	PROJECT WIDE Not reported Annual Oversight Cost Estimate 10/20/2010 2011 Cost Estimate and Schedule sent to RP. The letter/schedule/cost estimate represent all estimated work and costs associated with oversight work that DTSC will provide for the PV Landfill project for the 2011 calendar year. Changes in the schedule and costs may occur if new activities are added.
Completed Area Name:	PROJECT WIDE
Completed Sub Area Name:	Not reported
Completed Document Type:	Long Term Monitoring Report
Completed Date:	10/30/2006
Comments:	Completed
Completed Area Name:	PROJECT WIDE
Completed Sub Area Name:	Not reported
Completed Document Type:	Long Term Monitoring Report
Completed Date:	01/31/2007
Comments:	Completed
Completed Area Name:	PROJECT WIDE
Completed Sub Area Name:	Not reported
Completed Document Type:	Long Term Monitoring Report
Completed Date:	04/30/2007
Comments:	Completed
Completed Area Name:	PROJECT WIDE
Completed Sub Area Name:	Not reported
Completed Document Type:	Long Term Monitoring Report
Completed Date:	08/30/2007
Comments:	Completed

Database(s) E

EDR ID Number EPA ID Number

### PALOS VERDES LANDFILL (Continued)

Completed Area Name: Completed Sub Area Name: Completed Document Type: Completed Date: Comments:	PROJECT WIDE Not reported Long Term Monitoring Report 12/05/2007 Report was acceptable. Therefore, no letter was sent as we have an agreement that unless there is a problem, we will not send a letter regarding the monitoring reports.
Completed Area Name:	PROJECT WIDE
Completed Sub Area Name:	Not reported
Completed Document Type:	Other Report
Completed Date:	11/01/2005
Comments:	Completed and accepted
Completed Area Name:	PROJECT WIDE
Completed Sub Area Name:	Not reported
Completed Document Type:	Other Report
Completed Date:	11/26/2007
Comments:	Accepted
Completed Area Name:	PROJECT WIDE
Completed Sub Area Name:	Not reported
Completed Document Type:	Long Term Monitoring Report
Completed Date:	05/07/2008
Comments:	Approved with no comments or letter.
Completed Area Name: Completed Sub Area Name: Completed Document Type: Completed Date: Comments:	PROJECT WIDE Not reported Other Report 04/14/2007 Document was reviewed and approved for use in the updated Human Health Risk Assessment which is part of the overall Five-Year Review.
Completed Area Name: Completed Sub Area Name: Completed Document Type: Completed Date: Comments:	PROJECT WIDE Not reported Technical Report 01/18/2008 Reviewed document and approved the use of the ISC3 air dispersion modeling software in the place of the AERMOD model due to lack of meteorological data for the later model.
Completed Area Name:	PROJECT WIDE
Completed Sub Area Name:	Not reported
Completed Document Type:	Long Term Monitoring Report
Completed Date:	07/02/2008
Comments:	Approved with no comments.
Completed Area Name:	PROJECT WIDE
Completed Sub Area Name:	Not reported
Completed Document Type:	Annual Oversight Cost Estimate
Completed Date:	09/02/2014
Comments:	Annual Cost Estimate letter for FY 14/15 mailed to RP.
Completed Area Name:	PROJECT WIDE
Completed Sub Area Name:	Not reported
Completed Document Type:	Land Use Restriction - Site Inspection/Visit
Completed Date:	09/22/2014

Database(s)

EDR ID Number EPA ID Number

# PALOS VERDES LANDFILL (Continued)

Comments:	Completed
Completed Area Name:	PROJECT WIDE
Completed Sub Area Name:	Not reported
Completed Document Type:	Operation & Maintenance Order/Agreement
Completed Date:	12/23/1998
Comments:	An O&M Agreement was signed for groundwater remediation.
Completed Area Name:	PROJECT WIDE
Completed Sub Area Name:	Not reported
Completed Document Type:	Land Use Restriction
Completed Date:	12/28/1998
Comments:	Signed a Land Use Covenant and Deed Restriction.
Completed Area Name:	PROJECT WIDE
Completed Sub Area Name:	Not reported
Completed Document Type:	Certification
Completed Date:	04/13/1999
Comments:	Not reported
Completed Area Name: Completed Sub Area Name: Completed Document Type: Completed Date: Comments:	PROJECT WIDE Not reported * CEQA 12/08/1995 DTSC finds that the Proposed Negative Declaration prepared by the County Sanitation District has adequately complied with the provisions of CEQA.
Completed Area Name:	PROJECT WIDE
Completed Sub Area Name:	Not reported
Completed Document Type:	Final Determination of Non-Compliance
Completed Date:	10/20/1992
Comments:	Not reported
Completed Area Name:	PROJECT WIDE
Completed Sub Area Name:	Not reported
Completed Document Type:	Consent Order
Completed Date:	03/30/1988
Comments:	Not reported
Completed Area Name: Completed Sub Area Name: Completed Document Type: Completed Date: Comments:	PROJECT WIDE Not reported * Discovery 10/19/1981 Facility Identified: LA County 630-series Base Coordinate Maps (1973). Records Search: 06/23/52 IW Permit #378 - County of LA, denied 1956. 01/01/57 IW Permit #1806. 01/02/69 RWQCB compliance; control ponding and erosion in landfill. 03/23/81 DHS report to RWQCB referred to harmful levels of escaping gas at homes near the site. 06/10/81 SWMB Inspection - One soil and several well water samples taken. Water pollution was caused by Palos Verdes Landfill.
Completed Area Name:	PROJECT WIDE
Completed Sub Area Name:	Not reported
Completed Document Type:	Land Use Restriction
Completed Date:	12/28/1998
Comments:	Completed in 1998.

Database(s)

А

EDR ID Number EPA ID Number

PALOS VERDES LANDFILL (Continued)		
Completed Area Name:	PROJECT WIDE	
Completed Sub Area Name:	Not reported	
Completed Document Type:	5 Year Review Reports	
Completed Date:	11/04/2009	
Comments:	The Five Year Review has been approved.	
Completed Area Name: Completed Sub Area Name: Completed Document Type: Completed Date: Comments:	PROJECT WIDE Not reported Remedy Constructed: Operating Properly & Successfully 06/26/1997 Five additional extraction wells and three monitoring wells were installed as an addition to the existing groundwater extraction/ monitoring system pursuant to a RAP approved in October 1995. completion report indicates the wells are pumping as designed.	
Completed Area Name:	PROJECT WIDE	
Completed Sub Area Name:	Not reported	
Completed Document Type:	Long Term Monitoring Report	
Completed Date:	07/31/2002	
Comments:	Completed	
Completed Area Name:	PROJECT WIDE	
Completed Sub Area Name:	Not reported	
Completed Document Type:	Long Term Monitoring Report	
Completed Date:	10/31/2002	
Comments:	Completed	
Completed Area Name:	PROJECT WIDE	
Completed Sub Area Name:	Not reported	
Completed Document Type:	Long Term Monitoring Report	
Completed Date:	01/31/2003	
Comments:	Completed	
Completed Area Name:	PROJECT WIDE	
Completed Sub Area Name:	Not reported	
Completed Document Type:	Long Term Monitoring Report	
Completed Date:	04/30/2003	
Comments:	Completed	
Completed Area Name:	PROJECT WIDE	
Completed Sub Area Name:	Not reported	
Completed Document Type:	Long Term Monitoring Report	
Completed Date:	07/31/2003	
Comments:	Completed	
Completed Area Name:	PROJECT WIDE	
Completed Sub Area Name:	Not reported	
Completed Document Type:	Long Term Monitoring Report	
Completed Date:	10/28/2003	
Comments:	Completed	
Completed Area Name:	PROJECT WIDE	
Completed Sub Area Name:	Not reported	
Completed Document Type:	Long Term Monitoring Report	
Completed Date:	01/31/2004	
Comments:	Completed	

Database(s)

EDR ID Number EPA ID Number

## PALOS VERDES LANDFILL (Continued)

03 VERDES LANDFILL (CON	unueu)
Completed Area Name:	PROJECT WIDE
Completed Sub Area Name:	Not reported
Completed Document Type:	Long Term Monitoring Report
Completed Date:	04/26/2004
Comments:	Completed
Completed Area Name:	PROJECT WIDE
Completed Sub Area Name:	Not reported
Completed Document Type:	Long Term Monitoring Report
Completed Date:	07/30/2004
Comments:	Completed
Completed Area Name:	PROJECT WIDE
Completed Sub Area Name:	Not reported
Completed Document Type:	Long Term Monitoring Report
Completed Date:	10/29/2004
Comments:	Completed
Completed Area Name:	PROJECT WIDE
Completed Sub Area Name:	Not reported
Completed Document Type:	Long Term Monitoring Report
Completed Date:	01/31/2005
Comments:	Completed
Completed Area Name:	PROJECT WIDE
Completed Sub Area Name:	Not reported
Completed Document Type:	Long Term Monitoring Report
Completed Date:	04/29/2005
Comments:	Completed
Completed Area Name:	PROJECT WIDE
Completed Sub Area Name:	Not reported
Completed Document Type:	Long Term Monitoring Report
Completed Date:	07/21/2005
Comments:	Completed
Completed Area Name:	PROJECT WIDE
Completed Sub Area Name:	Not reported
Completed Document Type:	Long Term Monitoring Report
Completed Date:	10/31/2005
Comments:	Completed
Completed Area Name:	PROJECT WIDE
Completed Sub Area Name:	Not reported
Completed Document Type:	Long Term Monitoring Report
Completed Date:	01/31/2006
Comments:	Completed
Completed Area Name:	PROJECT WIDE
Completed Sub Area Name:	Not reported
Completed Document Type:	Long Term Monitoring Report
Completed Date:	04/26/2006
Comments:	Completed
Completed Area Name:	PROJECT WIDE
Completed Sub Area Name:	Not reported
Completed Document Type:	Long Term Monitoring Report

Database(s)

EDR ID Number **EPA ID Number** 

#### PALOS VERDES LANDFILL (Continued) Completed Date: 07/31/2006 Comments: Completed Completed Area Name: PROJECT WIDE Completed Sub Area Name: Not reported Completed Document Type: Long Term Monitoring Report . Completed Date: 10/10/2008 Comments: Approved. Completed Area Name: PROJECT WIDE Not reported Completed Sub Area Name: Completed Document Type: Long Term Monitoring Report Completed Date: 01/12/2009 Comments: Approved. Completed Area Name: PROJECT WIDE Not reported Completed Sub Area Name: Completed Document Type: Fact Sheets Completed Date: 11/04/2009 Comments: Fact Sheet completed. Completed Area Name: PROJECT WIDE Completed Sub Area Name: Not reported Completed Document Type: Long Term Monitoring Report Completed Date: 03/17/2010 Comments: document accepted Completed Area Name: PROJECT WIDE Completed Sub Area Name: Not reported Completed Document Type: Long Term Monitoring Report Completed Date: 01/28/2009 Comments: document accepted Completed Area Name: PROJECT WIDE Completed Sub Area Name: Not reported Completed Document Type: \*Correspondence - Received Completed Date: 04/07/2010 Comments: DTSC concurs with the addition of monitoring wells M52B and M59B to replace wells SW8 and SW9 in the Groundwater Sampling Program for the PV Landfill. PROJECT WIDE Completed Area Name: Completed Sub Area Name: Not reported Completed Document Type: Long Term Monitoring Report Completed Date: 07/31/2009 Comments: Document accepted. PROJECT WIDE Completed Area Name: Completed Sub Area Name: Not reported Long Term Monitoring Report Completed Document Type: Completed Date: 04/30/2009 Comments: Document accepted. Completed Area Name: PROJECT WIDE Completed Sub Area Name: Not reported Long Term Monitoring Report Completed Document Type: Completed Date: 05/28/2010

Database(s)

EDR ID Number **EPA ID Number** 

### PALOS VERDES LANDFILL (Continued)

S105654721 Comments: Document accepted Completed Area Name: PROJECT WIDE Completed Sub Area Name: Not reported Completed Document Type: Well Decommissioning Report Completed Date: 05/24/2010 Comments: Document accepted PROJECT WIDE Completed Area Name: Completed Sub Area Name: Not reported Completed Document Type: Long Term Monitoring Report Completed Date: 08/13/2010 Comments: Document accepted with comments. Revisions to Figure 2 need to be made. Final revised document will be uploaded once received. Completed Area Name: PROJECT WIDE Not reported Completed Sub Area Name: Completed Document Type: Long Term Monitoring Report Completed Date: 11/22/2010 Document reviewed by DTSC and comments provided to the LACSD. Comments: Completed Area Name: PROJECT WIDE Completed Sub Area Name: Not reported Completed Document Type: Long Term Monitoring Report Completed Date: 03/08/2011 Comments: Comment letter sent to RP. Completed Area Name: PROJECT WIDE Completed Sub Area Name: Not reported Completed Document Type: Long Term Monitoring Report Completed Date: 05/24/2011 Comments: Report approved. Completed Area Name: PROJECT WIDE Completed Sub Area Name: Not reported Long Term Monitoring Report Completed Document Type: Completed Date: 09/12/2011 Comments: Document accepted. Completed Area Name: PROJECT WIDE Completed Sub Area Name: Not reported Completed Document Type: Long Term Monitoring Report Completed Date: 10/31/2011 Document accepted Comments: Completed Area Name: PROJECT WIDE Completed Sub Area Name: Not reported Completed Document Type: Long Term Monitoring Report Completed Date: 02/15/2012 Comments: Document accepted Completed Area Name: PROJECT WIDE Completed Sub Area Name: Not reported Completed Document Type: Long Term Monitoring Report Completed Date: 04/30/2012 Comments: Document accepted

Database(s)

EDR ID Number **EPA ID Number** 

#### PALOS VERDES LANDFILL (Continued) Completed Area Name: PROJECT WIDE Completed Sub Area Name: Not reported Long Term Monitoring Report Completed Document Type: Completed Date: 07/31/2012 Comments: Document accepted Completed Area Name: PROJECT WIDE Completed Sub Area Name: Not reported Completed Document Type: Long Term Monitoring Report Completed Date: 12/17/2012 Comments: Document accepted Completed Area Name: PROJECT WIDE Completed Sub Area Name: Not reported Completed Document Type: Long Term Monitoring Report Completed Date: 03/11/2013 Comments: Document accepted without revisions. Minor comments emailed to LA Sanitation District regarding continued updates on the new extraction well installation expected in Summer 2013 and that care is taken in designing the extraction well network to consider effects from the nearby Palos Verdes Fault. PROJECT WIDE Completed Area Name: Completed Sub Area Name: Not reported Completed Document Type: Long Term Monitoring Report Completed Date: 06/17/2013 Comments: Document received and reviewed. No comments pertaining to the O&M Report made. Completed Area Name: PROJECT WIDE Completed Sub Area Name: Not reported Completed Document Type: Long Term Monitoring Report Completed Date: 08/31/2013 Comments: PVLF Second Quarter 2013 O&M Summary Report received and reviewed. No comments made. PROJECT WIDE Completed Area Name: Completed Sub Area Name: Not reported Completed Document Type: Long Term Monitoring Report Completed Date: 12/02/2013 Comments: Document accepted. Completed Area Name: PROJECT WIDE Completed Sub Area Name: Not reported Completed Document Type: Long Term Monitoring Report Completed Date: 05/19/2014 Comments: Approved Completed Area Name: PROJECT WIDE Completed Sub Area Name: Not reported Completed Document Type: Long Term Monitoring Report Completed Date: 07/17/2014 Comments: Approved Completed Area Name: PROJECT WIDE Completed Sub Area Name: Not reported Completed Document Type: Long Term Monitoring Report

Database(s)

EDR ID Number EPA ID Number

PALOS VERDES LANDFILL (C	ontinued)	S105654721
Completed Date:	09/05/2014	
Comments:	Completed	
Completed Area Name: Completed Sub Area Name Completed Document Type Completed Date: Comments:		
Completed Area Name: Completed Sub Area Name Completed Document Type Completed Date: Comments:		
Completed Area Name: Completed Sub Area Name Completed Document Type Completed Date: Comments:	•	t
Completed Area Name: Completed Sub Area Name Completed Document Type Completed Date: Comments:	•	
Completed Area Name: Completed Sub Area Name Completed Document Type Completed Date: Comments:	•	
Completed Area Name: Completed Sub Area Name Completed Document Type Completed Date: Comments:	•	
Completed Area Name: Completed Sub Area Name Completed Document Type Completed Date: Comments:	•	
Completed Area Name: Completed Sub Area Name Completed Document Type Completed Date: Comments:	•	
Completed Area Name: Completed Sub Area Name Completed Document Type	•	

EDR ID Number Database(s) EPA ID Number

### PALOS VERDES LANDFILL (Continued)

Completed Date:	05/15/2005
Comments:	Courtesy copy received for DTSC file. No comments were made.
Completed Area Name:	PROJECT WIDE
Completed Sub Area Name:	Not reported
Completed Document Type:	Other Report
Completed Date:	08/15/2005
Comments:	Courtesy copy received for DTSC file. No comments were made.
Future Area Name:	PROJECT WIDE
Future Sub Area Name:	Not reported
Future Document Type:	5 Year Review Reports
Future Due Date:	2018
Schedule Area Name:	Not reported
Schedule Sub Area Name:	Not reported
Schedule Document Type:	Not reported

### 36 ULTIMATE CLEANERS

### NE 3525 PACIFIC COAST HIGHWAY 1/4-1/2 TORRANCE, CA 90505

Schedule Due Date:

Schedule Revised Date:

### 1/4-1/2 0.397 mi. 2097 ft.

Relative: Lower

Actual: 117 ft.

VCP:	
Facility ID:	19720017
Site Type:	Voluntary Cleanup
Site Type Detail:	Voluntary Cleanup
Site Mgmt. Req.:	NONE SPECIFIED
Acres:	8
National Priorities List:	NO
Cleanup Oversight Agencies:	SMBRP
Lead Agency:	SMBRP
Lead Agency Description:	DTSC - Site Cleanup Program
Project Manager:	Not reported
Supervisor:	Eileen Mananian
Division Branch:	Cleanup Cypress
Site Code:	400663
Assembly:	66
Senate:	26
Special Programs Code:	Voluntary Cleanup Program
Status:	No Further Action
Status Date:	03/25/1998
Restricted Use:	NO
Funding:	Responsible Party
Lat/Long:	33.80222 / -118.3463
APN:	NONE SPECIFIED
Past Use:	DRY CLEANING
Potential COC:	30022
Confirmed COC:	30022
Potential Description:	SOIL, SV
Alias Name:	MADISON PARK RETAIL CENTER
Alias Type:	Alternate Name
Alias Name:	110033608898
Alias Type:	EPA (FRS #)
Alias Name:	400663
Alias Type:	Project Code (Site Code)

Not reported

Not reported

# S105654721

VCP S102811863 ENVIROSTOR N/A

Database(s)

EDR ID Number EPA ID Number

ULTIMATE CLEANERS (Cont	nued) \$10281186	63
Alias Name:	19720017	
Alias Type:	Envirostor ID Number	
Completed Info: Completed Area Name: Completed Sub Area Nam Completed Document Typ Completed Date: Comments:	•	
Completed Area Name: Completed Sub Area Nam Completed Document Typ Completed Date: Comments:		
Completed Area Name: Completed Sub Area Nam Completed Document Typ Completed Date: Comments:	•	
Completed Area Name: Completed Sub Area Nam Completed Document Typ Completed Date: Comments:	•	
Completed Area Name: Completed Sub Area Nam Completed Document Typ Completed Date: Comments:	•	
Future Area Name: Future Sub Area Name: Future Document Type: Future Due Date: Schedule Area Name: Schedule Sub Area Name Schedule Document Type Schedule Due Date: Schedule Revised Date:		
Status: Status Date: Site Code: Site Type: Site Type Detailed: Acres:	19720017 No Further Action )3/25/1998 400663 /oluntary Cleanup /oluntary Cleanup 3	

Database(s)

EDR ID Number EPA ID Number

S102811863

#### **ULTIMATE CLEANERS (Continued)**

**Regulatory Agencies:** SMBRP SMBRP Lead Agency: Program Manager: Not reported Supervisor: Eileen Mananian **Division Branch: Cleanup Cypress** Assembly: 66 Senate: 26 Special Program: Voluntary Cleanup Program Restricted Use: NO NONE SPECIFIED Site Mgmt Req: Funding: **Responsible Party** 33.80222 Latitude: Longitude: -118.3463 APN: NONE SPECIFIED Past Use: DRY CLEANING Potential COC: Tetrachloroethylene (PCE Confirmed COC: Tetrachloroethylene (PCE Potential Description: SOIL, SV Alias Name: MADISON PARK RETAIL CENTER Alias Type: Alternate Name Alias Name: 110033608898 Alias Type: EPA (FRS #) 400663 Alias Name: Alias Type: Project Code (Site Code) Alias Name: 19720017 Envirostor ID Number Alias Type: Completed Info: Completed Area Name: PROJECT WIDE Completed Sub Area Name: Not reported Completed Document Type: Voluntary Cleanup Agreement Completed Date: 07/16/1997 Comments: DTSC and Aspen Property Management signed a Voluntary Cleanup Agreement to provide for DTSC review and comment on a risk assessment document prepared by Harding Lawson Associates. Completed Area Name: PROJECT WIDE Completed Sub Area Name: Not reported Completed Document Type: \*Voluntary Cleanup Agreement Completion 03/25/1998 Completed Date: Regulatory review of site risk assessment. Project proponent did not Comments: amend the risk assessment per DTSC comments. Agreement was terminated. Not reported Completed Area Name: PROJECT WIDE Completed Sub Area Name: Not reported Completed Document Type: **Risk Assessment Report** Completed Date: 03/05/1998 **Risk Assessment Report Final** Comments: Completed Area Name: PROJECT WIDE Completed Sub Area Name: Not reported Completed Document Type: Phase 1 Completed Date: 03/18/1996 Comments: Phase I Assessment Completed. Risk Assessment Needed Completed Area Name: PROJECT WIDE Completed Sub Area Name: Not reported

Database(s)

EDR ID Number **EPA ID Number** 

### **ULTIMATE CLEANERS (Continued)**

Completed Document Type: Completed Date: Comments:	Site Characterization Report 03/25/1996 Phase II Site Assessment Completed
Future Area Name:	Not reported
Future Sub Area Name:	Not reported
Future Document Type:	Not reported
Future Due Date:	Not reported
Schedule Area Name:	Not reported
Schedule Sub Area Name:	Not reported
Schedule Document Type:	Not reported
Schedule Due Date:	Not reported
Schedule Revised Date:	Not reported

37

DIGAS 3635 PACIFIC COAST HWY

TORRANCE, CA 90505

NNE 1/4-1/2 0.421 mi.

2222 ft.

Relative:	LUST:	
Lower	Region:	STATE
	Global Id:	T1000005400
Actual:	Latitude:	33.8056457
105 ft.	Longitude:	-118.3471626
	Case Type:	LUST Cleanup Site
	Status:	Completed - Case Closed
	Status Date:	08/01/1994
	Lead Agency:	TORRANCE, CITY OF
	Case Worker:	Not reported
	Local Agency:	Not reported
	RB Case Number:	Not reported
	LOC Case Number:	Not reported
	File Location:	Not reported
	Potential Media Affect:	Not reported
	Potential Contaminants of Concern:	Not reported
	Site History:	Not reported
	Click here to access the California G	eoTracker records for this facility:

Status History: T1000005400 Global Id: Completed - Case Closed Status: Status Date: . 08/01/1994 T1000005400 Global Id: Open - Case Begin Date Status: 11/16/1993 Status Date: Regulatory Activities: Global Id: T1000005400 Action Type: Other Date: 11/16/1993 Action: Leak Began T1000005400 Global Id: Other Action Type: 11/16/1993 Date:

### S102811863

U001564206 LUST HIST UST N/A

**DIGAS (Continued)** 

Global Id:

Action:

MAP FINDINGS

Leak Discovery

T1000005400

Database(s)

EDR ID Number EPA ID Number

Relative: Lower Actual: 99 ft.	LUST: Region: Global Id: Latitude:	STATE T0603701515 33.804653	
E38 North 1/4-1/2 0.425 mi. 2246 ft.	SHELL OIL (FORMER) 3744 PACIFIC COAST HWY TORRANCE, CA 90505 Site 1 of 2 in cluster E		LUST HIST UST
	Container Num: Year Installed: Tank Capacity: Tank Used for: Type of Fuel: Container Construction Thickness: Leak Detection:	3 Not reported 00012000 PRODUCT REGULAR Not reported Stock Inventor	
	Leak Detection: Tank Num:	Stock Inventor 003	
	Tank Num: Container Num: Year Installed: Tank Capacity: Tank Used for: Type of Fuel: Container Construction Thickness:	002 2 Not reported 00012000 PRODUCT UNLEADED Not reported	
	Container Num: Year Installed: Tank Capacity: Tank Used for: Type of Fuel: Container Construction Thickness: Leak Detection:	1 ???? 00012000 PRODUCT PREMIUM Not reported Stock Inventor	
	Other Type: Contact Name: Telephone: Owner Name: Owner Address: Owner City,St,Zip: Total Tanks: Tank Num:	Not reported HENSLEY BARBOUR 2132782160 TESORO GASOLINE MARKETING CO. 9201 W. OLYMPIC BLVD. BEVERLY HILLS, CA 90212 0003 001	
	HIST UST: Region: Facility ID: Facility Type:	STATE 00000029614 Gas Station	
	Global Id: Action Type: Date: Action:	Other 08/01/1994 Leak Reported	

### U001564206

TC4340128.2s Page 95

U001564234

N/A

Database(s)

EDR ID Number EPA ID Number

### SHELL OIL (FORMER) (Continued)

Longitude:	-118.350788
Case Type:	LUST Cleanup Site
Status:	Completed - Case Closed
Status Date:	05/13/1996
Lead Agency:	TORRANCE, CITY OF
Case Worker:	RVB
Local Agency:	TORRANCE, CITY OF
RB Case Number:	905050152
LOC Case Number:	Not reported
File Location:	Not reported
Potential Media Affect:	Soil
Potential Contaminants of Concern:	Gasoline
Site History:	Not reported

Click here to access the California GeoTracker records for this facility:

### Contact:

Global Id: Contact Type: Contact Name: Organization Name: Address: City: Email: Phone Number: Global Id: Contact Type: Contact Name: Organization Name: Address: City: Email: Phone Number: Status History: Global Id: Status: Status Date: Global Id: Status: Status Date: Global Id: Status: Status Date: **Regulatory Activities:** Global Id: Action Type: Date: Action: Global Id:

Global Id: Action Type: Date: T0603701515 Regional Board Caseworker YUE RONG LOS ANGELES RWQCB (REGION 4) 320 W. 4TH ST., SUITE 200 Los Angeles yrong@waterboards.ca.gov Not reported

T0603701515 Local Agency Caseworker RICHARD V. BONGARD TORRANCE, CITY OF Not reported R4 UNKNOWN Not reported 3106182973

T0603701515 Open - Case Begin Date 01/01/1989

T0603701515 Open - Remediation 06/22/1989

T0603701515 Completed - Case Closed 05/13/1996

T0603701515 Other 01/01/1989 Leak Discovery

T0603701515 Other 01/01/1989

### U001564234

Database(s)

EDR ID Number EPA ID Number

SHELL OIL (FORMER) (Continued)		U00156
Action:	Leak Stopped	
Global Id:	T0603701515	
Action Type:	Other	
Date:	07/01/1989	
Action:	Leak Reported	
HIST UST:		
Region:	STATE	
Facility ID:	0000005089	
Facility Type:	Gas Station	
Other Type:	Not reported	
Contact Name:	SAME	
Telephone:	2133750097	
Owner Name:	SHELL OIL COMPANY	
Owner Address:	P.O. BOX 4848	
Owner City,St,Zip:	ANAHEIM, CA 92803	
Total Tanks:	0004	
Tank Num:	001	
Container Num:	1	
Year Installed:	1973	
Tank Capacity:	00000550	
Tank Used for:	WASTE	
Type of Fuel:	WASTE OIL	
Container Construction Thickness:	12 Stock Inventor, 10	
Leak Detection:	Stock Inventor, 10	
Tank Num:	002	
Container Num:	2	
Year Installed:	1983	
Tank Capacity:	00010000	
Tank Used for:	PRODUCT	
Type of Fuel:	UNLEADED	
Container Construction Thickness:	1/4	
Leak Detection:	Stock Inventor, Groundwater Monitoring Well, 10	
Tank Num:	003	
Container Num:	3	
Year Installed:	1983	
Tank Capacity:	00010000	
Tank Used for:	PRODUCT	
Type of Fuel:	REGULAR	
Container Construction Thickness:	1/4	
Leak Detection:	Stock Inventor, Groundwater Monitoring Well, 10	
Tank Num:	004	
Container Num:	4	
Year Installed:	1983	
Tank Capacity:	00010000	
Tank Used for:	PRODUCT	
Type of Fuel:	PREMIUM	
Container Construction Thickness:	1/4 Stock Inventor, Croundwater Menitoring Well, 10	
Leak Detection:	Stock Inventor, Groundwater Monitoring Well, 10	

Database(s)

EDR ID Number EPA ID Number

E39 North 1/4-1/2 0.425 mi. 2246 ft	SHELL OIL (FORMER) 3744 PACIFIC COAST HWY TORRANCE, CA 90505 Site 2 of 2 in cluster E		LUST	S102437147 N/A
2246 ft.	Site 2 of 2 in cluster E			
North 1/4-1/2	3744 PACIFIC COAST HWY TORRANCE, CA 90505 Site 2 of 2 in cluster E LUST REG 4: Regional Board: 04 County: Los Angeles Facility Id: 905050152 Status: Case Closed Substance: Gasoline Substance Quantity: Not reported Local Case No: Not reported Local Case No: Not reported Case Type: Soil Abatement Method Used at the Site: Global ID: T0603701515 W Global ID: Not reported Staff: UNK Local Agency: 19038 Cross Street: HAWTHORNE BLVD Enforcement Type: Not reported Date Leak First Reported: Date Leak First Reported: Date Leak Stopped: 1/1/1989 Date Confirmation Began: Not reported Date Leak Stopped: 1/1/1989 Date Case Last Changed on Database: Date the Case was Closed: How Leak Stopped: Not reported Cause of Leak: Not reported Cause of Cleanup Funding: Preliminary Site Assessment Workplan Submitted Preliminary Site Assessment Workplan Submitted Preliminary Site Assessment Workplan Submitted Preliminary Site Assessment Began: Pollution Characterization Began: Remedial Action Underway: Post Remedial Action Monitoring Began: Enforcement Action Date: Historical Max MTBE Date: Hist Max MTBE Conc in Groundwater:	Not reported Not reported 6/22/1989 Not reported Not reported Not reported Not reported Not reported	LUST	
	Hist Max MTBE Conc in Soil:	Not reported		
	Significant Interim Remedial Action Taken:	Not reported		
	GW Qualifier: Not reported			
	Soil Qualifier: Not reported			
	Organization: Not reported Owner Contact: Not reported			
	Responsible Party: BLANK RP			
	RP Address: Not reported			
	Program: LUST			
	Lat/Long: 33.8049173 / -1 Local Agency Staff: RVB			
	Local Agency Stall. RVD			

Database(s)

EDR ID Number EPA ID Number

	SHELL OIL (FORMER) (Continued)			S102437147
	Beneficial Use:	Not reported		
	Priority:	Not reported		
	Cleanup Fund Id:	Not reported		
	Suspended:	Not reported		
	Assigned Name:	Not reported		
	Summary:	Not reported		
40 WSW 1/4-1/2 0.468 mi. 2471 ft.	HAWTHORNE CANYON LAND MOCCASIN LANE ROLLING HILLS, CA 90274	FILL	SWF/LF HIST CORTESE RESPONSE ENVIROSTOR	S100714943 N/A
Deletive	SWF/LF (SWIS):			
Relative: Higher	Region:	STATE		
riigilei	Facility ID:	19-AE-0005		
Actual:	Lat/Long:	33.7944400 / -118.36111		
442 ft.	Owner Name:	Sanitation District L.A. County		
	Owner Telephone:	2136855217		
	Owner Address:	Not reported		
	Owner Address2:	1995 Workman Mill Rd.		
	Owner City,St,Zip:	Whittier, CA		
	Operational Status:	Closed		
	Operator:	Not reported		
	Operator Phone:	Not reported		
	Operator Address:	Not reported		
	Operator Address2:	Not reported		
	Operator City,St,Zip:	Not reported		
	Permit Date:	Not reported		
	Permit Status:	Not reported		
	Permitted Acreage:	0		
	Activity:	Solid Waste Disposal Site		
	Regulation Status:	Unpermitted		
	Landuse Name:	Residential,Park		
	GIS Source:	Мар		
	Category:	Disposal		
	Unit Number:	01		
	Inspection Frequency:	Quarterly		
	Accepted Waste:	Not reported		
	Closure Date:	Not reported		
	Closure Type:	Not reported		
	Disposal Acreage:	0		
	SWIS Num:	19-AE-0005		
	Waste Discharge Requiren			
	Program Type:	Not reported		
	Permitted Throughput with			
	Actual Throughput with Un			
	Permitted Capacity with Ur	•		
	Remaining Capacity:	Not reported		
	Remaining Capacity with L Lat/Long:	Inits: Not reported 33.7944400 / -118.36111		
	HIST CORTESE:			
	Region:	CORTESE		
	Facility County Code:	19		
	Reg By:	CALSI		
	Reg Id:	19490231		

Database(s)

EDR ID Number EPA ID Number

### HAWTHORNE CANYON LANDFILL (Continued)

**RESPONSE:** Facility ID: 19490231 Site Type: State Response Site Type Detail: State Response or NPL Acres: Not reported National Priorities List: NO DTSC Cleanup Oversight Agencies: \* DTSC Lead Agency Description: Project Manager: Not reported Supervisor: \* Greg Holmes **Division Branch:** Cleanup Cypress Site Code: 400436 NONE SPECIFIED Site Mgmt. Req.: Assembly: 66 26 Senate: Special Program Status: Not reported Status: No Further Action Status Date: 03/04/1997 **Restricted Use:** NO Funding: **Responsible Party** 33.78675 Latitude: Longitude: -118.3572APN: NONE SPECIFIED LANDFILL - DOMESTIC Past Use: Potential COC : Methane Tetrachloroethylene (PCE Trichloroethylene (TCE Confirmed COC: Tetrachloroethylene (PCE Trichloroethylene (TCE Methane Potential Description: SOIL. SV Alias Name: HAWTHORNE CANYON LANDFILL Alias Type: Alternate Name 110033613800 Alias Name: EPA (FRS #) Alias Type: Alias Name: 400436 Alias Type: Project Code (Site Code) Alias Name: 19490231 Envirostor ID Number Alias Type: Completed Info: Completed Area Name: PROJECT WIDE Completed Sub Area Name: Not reported Completed Document Type: Design/Implementation Workplan Completed Date: 03/19/1996 Comments: Not reported PROJECT WIDE Completed Area Name: Completed Sub Area Name: Not reported Completed Document Type: Preliminary Endangerment Assessment Report Completed Date: 05/18/1995 Comments: DTSC has reviewed and approved the revised Health Risk Assessment for the Hawthorne Canyon Landfill site. Further, DTSC determines that the Health Risk Assessment meets the minimum requirements of a Preliminary Endangerment Assessment, isapproved as such and warrants a "No Further Action" (NFA) determination. Completed Area Name: PROJECT WIDE Completed Sub Area Name: Not reported Risk Assessment Report Completed Document Type: Completed Date: 03/04/1997

Database(s)

EDR ID Number EPA ID Number

## HAWTHORNE CANYON LANDFILL (Continued)

Comments:	Approved	
Completed Area Name: Completed Sub Area Na Completed Document Ty Completed Date: Comments:		
Completed Area Name: Completed Sub Area Na Completed Document Ty Completed Date: Comments:		
Completed Area Name: Completed Sub Area Na Completed Document Ty Completed Date: Comments:		
Future Area Name: Future Sub Area Name: Future Document Type: Future Due Date: Schedule Area Name: Schedule Sub Area Nam Schedule Document Typ Schedule Due Date: Schedule Revised Date:		
ENVIROSTOR:		
Facility ID:	19490231	
Status:	No Further Action	
Status Date:	03/04/1997	
Site Code:	400436	
Site Type:	State Response	
Site Type Detailed:	State Response or NPL	
Acres:	Not reported	
NPL:	NO	
Regulatory Agencies:	DTSC	
Lead Agency:	DTSC	
Program Manager:	Not reported	
Supervisor:	* Greg Holmes	
Division Branch:	Cleanup Cypress	
Assembly:	66	
Senate:	26	
Special Program:	Not reported	
Restricted Use:		
Site Mgmt Req:	NONE SPECIFIED	
Funding: Latitude:	Responsible Party	
Latitude: Longitude:	33.78675 -118.3572	
APN:	NONE SPECIFIED	
Past Use:	LANDFILL - DOMESTIC	
Potential COC:	Methane Tetrachloroethylene (PCE Trichloroethylene (TCE	
Confirmed COC:	Tetrachloroethylene (PCE Trichloroethylene (TCE Methane	
oommid 000.		

Database(s)

EDR ID Number EPA ID Number

### Potential Description: SOIL, SV HAWTHORNE CANYON LANDFILL Alias Name: Alias Type: Alternate Name 110033613800 Alias Name: Alias Type: EPA (FRS #) 400436 Alias Name: Alias Type: Project Code (Site Code) Alias Name: 19490231 Envirostor ID Number Alias Type: Completed Info: Completed Area Name: PROJECT WIDE Completed Sub Area Name: Not reported Completed Document Type: Design/Implementation Workplan Completed Date: 03/19/1996 Comments: Not reported Completed Area Name: PROJECT WIDE Completed Sub Area Name: Not reported Completed Document Type: Preliminary Endangerment Assessment Report Completed Date: 05/18/1995 Comments: DTSC has reviewed and approved the revised Health Risk Assessment for the Hawthorne Canyon Landfill site. Further, DTSC determines that the Health Risk Assessment meets the minimum requirements of a Preliminary Endangerment Assessment, isapproved as such and warrants a "No Further Action" (NFA) determination. PROJECT WIDE Completed Area Name: Completed Sub Area Name: Not reported Completed Document Type: **Risk Assessment Report** Completed Date: 03/04/1997 Comments: Approved PROJECT WIDE Completed Area Name: Completed Sub Area Name: Not reported Completed Document Type: **Technical Report**

HAWTHORNE CANYON LANDFILL (Continued)

Schedule Area Name:

Schedule Sub Area Name:

Completed Date: 11/01/1994 Comments: Completed PROJECT WIDE Completed Area Name: Completed Sub Area Name: Not reported Completed Document Type: **Technical Report** Completed Date: 11/19/1993 Comments: Completed Completed Area Name: PROJECT WIDE Completed Sub Area Name: Not reported Completed Document Type: \* Delisting Document Completed Date: 03/04/1997 Comments: System installed/tested and inspected on 2/97. Sent NFA letter on 3/4/97. Future Area Name: Not reported Future Sub Area Name: Not reported Future Document Type: Not reported Future Due Date: Not reported

Not reported

Not reported

Map ID Direction		MAP FINDINGS		
Distance Elevation	Site		Database(s)	EDR ID Number EPA ID Number
	HAWTHORNE CANYON LANDFILL (Co	•		S100714943
	Schedule Due Date: Not re	eported eported eported		
F41 South 1/2-1 0.722 mi.	PALOS VERDES LANDFILL 26301 CRENSHAW BOULEVARD ROLLING HILLS ESTATES, CA 90274 Site 1 of 2 in eluptor E	CA BO	ND EXP. PLAN	S100833317 N/A
3813 ft.	Site 1 of 2 in cluster F CA BOND EXP. PLAN:			
Relative: Higher	Reponsible Party:	RESPONSIBLE PARTY LEAD SITE CLEANUP W	ORKPLAN	
Actual:	Project Revenue Source Company: Project Revenue Source Addr:	Not reported Not reported		
395 ft.	Project Revenue Source City,St,Zip: Project Revenue Source Desc:		conduct remedia as also provided	al investigations advance
	Site Description:	The site is a closed Class I Landfill located in a res Palos Verdes Hills of Los Angeles County. The fac solid waste, including Class I hazardous waste, fro	idential area in th	he uid and
	Hazardous Waste Desc:	The total amount of hazardous and non-hazardous between 1957 and 1980 was 25,573,729 tons. App hazardous waste were disposed of at the landfill fr 1980. Some of the hazardous wastes include acid pesticides, solvents, tetraethyl lead sludges, hazar wastes, drilling muds, and many others.	waste received proximately 364,4 om July, 1974 to wastes, alkaline	at the landfill 431 tons of December, wastes,
	Threat To Public Health & Env:	Hazardous waste at the site may be migrating through and ground water to impact public health and the effectiveness of the landfill cover in preventing release the air remains undetermined. Prior to closure of the soil and sediment may have been transported offs leachate containing hazardous substances may be beneath the site. Residences exist within 100 feet	environment. At the eases of contamir he landfill, contamir te to adjacent are e migrating to gro	his time, the hants to hinated eas. Landfill und water
	Site Activity Status:	The landfill closed in December of 1980. A site clo December, 1980 and amended in March, 1983. Fin delayed by the lead agency (RWQCB), pending im measures. A slurry wall, gas collection system and designed to contain landfill gas, canyon waters and completed. In January, 1986, low levels of organic offsite ground water. A ground water detection and approved by RWQCB and is now being implement	sure plan was su nal approval of th plementation of r series of extract d/or leachate has compounds were I monitoring prog	bmitted in e plan was remedial ion wells s been e detected in

F42	PALOS VERDES LANDFILL RECYCLING CENTER
South	26301 CRENSHAW BLVD
1/2-1	ROLLING HILLS ESTATES, CA 90274
0.722 mi.	
3813 ft.	Site 2 of 2 in cluster F
Relative:	
Higher	Calsite:

nigner	Gaisile.	
-	Region:	CYPRESS
Actual:	Facility ID:	19490181
395 ft.	Facility Type:	RP
	Type:	RESPONSIBLE PARTY

HIST Cal-Sites S101272764 SWF/LF N/A HIST CORTESE SWRCY LA Co. Site Mitigation WMUDS/SWAT

EDR ID Number Database(s) EPA ID Number

## PALOS VERDES LANDFILL RECYCLING CENTER (Continued)

Branch:	SB	
Branch Name:	SO CAL -	CYPRESS
File Name:	Not report	ed
State Senate District:	04131999	
Status:	CERTIFIE	D OPERATION AND MAINTENANCE, ALL PLANNED ACTIVITIES
		NTED, REMEDIATION CONTINUES
Status Name:		D / OPERATION & MAINTENANCE
Lead Agency:		TOXIC SUBSTANCES CONTROL
NPL:	Not Listed	
SIC Code:	49 51 5 6 7 5 10	
SIC Name:		C, GAS & SANITARY SERVICES
Access:	Not report	
Cortese:	Not report	
Hazardous Ranking Sco		Not reported
Date Site Hazard Ranke Groundwater Contamina		Not reported Confirmed
Staff Member Responsit		DZOGAIB
Supervisor Responsible		Not reported
Region Water Control Bo		LA
Region Water Control Bo		
Lat/Long Direction:	Jara Hamo.	Not reported
Lat/Long (dms):		000/000
Lat/long Method:		Not reported
Lat/Long Description:		Not reported
State Assembly District	Code:	54
State Senate District Co	de:	25
Facility ID:		19490181
Activity:		DISC
Activity Name:		DISCOVERY
AWP Code:		Not reported
Proposed Budget:		0
AWP Completion Date:		Not reported
Revised Due Date:		Not reported
Comments Date:		10191981
Est Person-Yrs to compl	ete:	0 National and
Estimated Size:	h. /.	Not reported
Request to Delete Activity	ly.	Not reported COM
Activity Status: Definition of Status:		CERTIFIED / OPERATION & MAINTENANCE
Liquids Removed (Gals)		0
Liquids Treated (Gals):	•	0
Action Included Capping	•	Not reported
Well Decommissioned:		Not reported
Action Included Fencing		Not reported
Removal Action Certifica		Not reported
Activity Comments:		Not reported
For Commercial Reuse:		0
For Industrial Reuse:		0
For Residential Reuse:		0
Unknown Type:		0
Facility ID:		19490181
Activity:		RA
Activity Name:		REMOVAL ACTION
AWP Code:		GW
Proposed Budget:		0 Not reported
AWP Completion Date: Revised Due Date:		Not reported Not reported
Revised Due Dale.		

Map ID	
Direction	
Distance	
Elevation	Site

Database(s)

EDR ID Number EPA ID Number

## PALOS VERDES LANDFILL RECYCLING CENTER (Continued)

OS VERDES LANDFILL RECYCLIN	G CENTER (Continued)
Comments Date:	12301986
Est Person-Yrs to complete:	0
Estimated Size:	Not reported
Request to Delete Activity:	Not reported
Activity Status:	COM
Definition of Status:	CERTIFIED / OPERATION & MAINTENANCE
Liquids Removed (Gals):	0
Liquids Treated (Gals):	0
Action Included Capping:	Not reported
Well Decommissioned:	Not reported
Action Included Fencing:	Not reported
Removal Action Certification:	Not reported
Activity Comments:	Not reported
For Commercial Reuse:	0
For Industrial Reuse:	0
For Residential Reuse:	0
Unknown Type:	0
Facility ID:	19490181
Activity:	ORDER
Activity Name:	I/SE, IORSE, FFA, FFSRA, VCA, EA
AWP Code:	AGREE
Proposed Budget:	0
AWP Completion Date:	Not reported
Revised Due Date:	Not reported
Comments Date:	03301988
Est Person-Yrs to complete:	0
Estimated Size:	Not reported
Request to Delete Activity:	Not reported
Activity Status:	
Definition of Status:	CERTIFIED / OPERATION & MAINTENANCE
Liquids Removed (Gals):	0
Liquids Treated (Gals):	0 Not reported
Action Included Capping: Well Decommissioned:	Not reported
Action Included Fencing:	Not reported
Removal Action Certification:	Not reported Not reported
Activity Comments:	Not reported
For Commercial Reuse:	0
For Industrial Reuse:	0
For Residential Reuse:	0
Unknown Type:	0
Facility ID:	19490181
Activity:	PPP
Activity Name:	PUBLIC PARTICIPATION PLAN
AWP Code:	Not reported
Proposed Budget:	0
AWP Completion Date:	Not reported
Revised Due Date:	Not reported
Comments Date:	06301990
Est Person-Yrs to complete:	0
Estimated Size:	Not reported
Request to Delete Activity:	Not reported
Activity Status:	СОМ
Definition of Status:	<b>CERTIFIED / OPERATION &amp; MAINTENANCE</b>
Liquids Removed (Gals):	0
Liquids Treated (Gals):	0
Action Included Capping:	Not reported

Map ID Direction Distance Elevation Site

### MAP FINDINGS

Database(s)

EDR ID Number EPA ID Number

### PALOS VERDES LANDFILL RECYCLING CENTER (Continued)

Well Decommissioned: Not reported Not reported Action Included Fencing: Removal Action Certification: Activity Comments: For Commercial Reuse: 0 For Industrial Reuse: 0 For Residential Reuse: 0 Unknown Type: 0 Facility ID: 19490181 Activity: FDNC Activity Name: AWP Code: Proposed Budget: 0 AWP Completion Date: Revised Due Date: Comments Date: 10201992 Est Person-Yrs to complete: 0 Estimated Size: Request to Delete Activity: Activity Status: COM Definition of Status: Liquids Removed (Gals): 0 Liquids Treated (Gals): 0 Action Included Capping: Well Decommissioned: Action Included Fencing: **Removal Action Certification:** Activity Comments: For Commercial Reuse: 0 For Industrial Reuse: 0 For Residential Reuse: 0 Unknown Type: 0 Facility ID: 19490181 Activity: RIFS Activity Name: AWP Code: Proposed Budget: 0 AWP Completion Date: Revised Due Date: Comments Date: 01231995 Est Person-Yrs to complete: 0 Estimated Size: Request to Delete Activity: Activity Status: COM Definition of Status: Liquids Removed (Gals): 0 Liquids Treated (Gals): 0 Action Included Capping: Well Decommissioned: Action Included Fencing: **Removal Action Certification:** Activity Comments: For Commercial Reuse: 0 For Industrial Reuse: 0 For Residential Reuse: 0 Unknown Type: 0 Facility ID:

Not reported Not reported FINAL DETERMINATION OF NON-COMPLIANCE Not reported Not reported Not reported Not reported Not reported **CERTIFIED / OPERATION & MAINTENANCE** Not reported Not reported Not reported Not reported Not reported **REMEDIAL INVESTIGATION / FEASIBILITY STUDY** Not reported Not reported Not reported Not reported Not reported **CERTIFIED / OPERATION & MAINTENANCE** Not reported Not reported Not reported Not reported Not reported 19490181

Database(s)

EDR ID Number EPA ID Number

## PALOS VERDES LANDFILL RECYCLING CENTER (Continued)

OS VERDES LANDFILL RECYCLING CENTER (Continued)				
Activity:	CEQA			
Activity Name:	CEQA INCLUDING NEGATIVE DECS			
AWP Code:	NOD			
Proposed Budget:	0			
AWP Completion Date:	Not reported			
Revised Due Date:	Not reported			
Comments Date:	12081995			
Est Person-Yrs to complete:	0			
Estimated Size:	Not reported			
Request to Delete Activity:	Not reported COM			
Activity Status: Definition of Status:	CERTIFIED / OPERATION & MAINTENANCE			
Liquids Removed (Gals):	0			
Liquids Treated (Gals):	0			
Action Included Capping:	Not reported			
Well Decommissioned:	Not reported			
Action Included Fencing:	Not reported			
Removal Action Certification:	Not reported			
Activity Comments:	Not reported			
For Commercial Reuse:	0			
For Industrial Reuse:	0			
For Residential Reuse:	0			
Unknown Type:	0			
Facility ID:	19490181			
Activity:	RAP			
Activity Name:	REMEDIAL ACTION PLAN / RECORD OF DECISION			
AWP Code:	Not reported			
Proposed Budget:	0			
AWP Completion Date:	Not reported			
Revised Due Date:	Not reported			
Comments Date:	11301995			
Est Person-Yrs to complete: Estimated Size:	0 X			
Request to Delete Activity:	Not reported			
Activity Status:	COM			
Definition of Status:	CERTIFIED / OPERATION & MAINTENANCE			
Liquids Removed (Gals):	0			
Liquids Treated (Gals):	0			
Action Included Capping:	Not reported			
Well Decommissioned:	Not reported			
Action Included Fencing:	Not reported			
Removal Action Certification:	Not reported			
Activity Comments:	Not reported			
For Commercial Reuse:	0			
For Industrial Reuse:	0			
For Residential Reuse:	0			
Unknown Type:	0			
Facility ID:	19490181			
Activity:	DES			
Activity Name: AWP Code:	DESIGN Net reported			
AWP Code: Proposed Budget:	Not reported 0			
AWP Completion Date:	Not reported			
Revised Due Date:	Not reported			
Comments Date:	04261996			
Est Person-Yrs to complete:	0			
Estimated Size:	X			

Map ID	
Direction	
Distance	
Elevation	Site

Database(s)

EDR ID Number EPA ID Number

## PALOS VERDES LANDFILL RECYCLING CENTER (Continued)

Request to Delete Activity:	Not reported
Activity Status:	COM
Definition of Status:	CERTIFIED / OPERATION & MAINTENANCE
Liquids Removed (Gals):	0
Liquids Treated (Gals):	0
Action Included Capping:	Not reported
Well Decommissioned:	Not reported
Action Included Fencing:	Not reported
Removal Action Certification:	Not reported
Activity Comments:	Not reported
For Commercial Reuse:	0
For Industrial Reuse:	0
For Residential Reuse:	0
Unknown Type:	0
Facility ID:	19490181
Activity:	CERT
Activity Name:	CERTIFICATION
AWP Code:	Not reported
Proposed Budget:	0
AWP Completion Date:	Not reported
Revised Due Date:	Not reported
Comments Date:	04131999
Est Person-Yrs to complete:	0
Estimated Size:	Х
Request to Delete Activity:	Not reported
Activity Status:	COM
Definition of Status:	CERTIFIED / OPERATION & MAINTENANCE
Liquids Removed (Gals):	0
Liquids Treated (Gals):	0
Action Included Capping:	Not reported
Well Decommissioned:	Not reported
Action Included Fencing:	Not reported
Removal Action Certification:	Ν
Activity Comments:	GMP (5-7) FOR THE NEW SYSTEM.58.1 MILLIOIN GALLONS FOR THE OLD AND
	NEW SYSTEMS.
For Commercial Reuse:	0
For Industrial Reuse:	0
For Residential Reuse:	0
Unknown Type:	0
Facility ID:	19490181
Activity:	RMDL
Activity Name:	REMEDIAL ACTION (RAP REQUIRED)
AWP Code:	Not reported
Proposed Budget:	0
AWP Completion Date:	Not reported
Revised Due Date:	Not reported
Comments Date:	06261997
Est Person-Yrs to complete:	0
Estimated Size:	Not reported
Request to Delete Activity:	Not reported
Activity Status:	
Definition of Status:	CERTIFIED / OPERATION & MAINTENANCE
Liquids Removed (Gals):	0
Liquids Treated (Gals):	0 Nations attack
Action Included Capping:	Not reported
Well Decommissioned:	Not reported
Action Included Fencing:	Not reported

Map ID		MAP FINDINGS		
Direction Distance Elevation	Site		Database(s)	EDR ID Number EPA ID Number
	PALOS VERDES LANDFILL RECYC	LING CENTER (Continued)		S101272764
	Removal Action Certification:	Ν		
	Activity Comments:	FIVE ADDITIONAL EXTRACTION WELLS A WEREINSTALLED.	ND THREE MONITOR	RING WELLS
	For Commercial Reuse:	0		
	For Industrial Reuse:	0		
	For Residential Reuse: Unknown Type:	0 261		
	Facility ID:	19490181		
	Activity:	DEED		
	Activity Name:	DEED RESTRICTIONS		
	AWP Code:	DEED		
	Proposed Budget:	0		
	AWP Completion Date:	Not reported		
	Revised Due Date:	Not reported		
	Comments Date:	12281998		
	Est Person-Yrs to complete: Estimated Size:	0 Not reported		
	Request to Delete Activity:	Not reported		
	Activity Status:	COM		
	Definition of Status:	CERTIFIED / OPERATION & MAINTENANC	E	
	Liquids Removed (Gals):	0		
	Liquids Treated (Gals):	0		
	Action Included Capping:	Not reported		
	Well Decommissioned:	Not reported		
	Action Included Fencing:	Not reported		
	Removal Action Certification: Activity Comments:	Not reported Not reported		
	For Commercial Reuse:	0		
	For Industrial Reuse:	0		
	For Residential Reuse:	0		
	Unknown Type:	0		
	Facility ID:	19490181		
	Activity:			
	Activity Name: AWP Code:	OPERATION & MAINTENANCE		
	Proposed Budget:	Not reported 0		
	AWP Completion Date:	06302032		
	Revised Due Date:	Not reported		
	Comments Date:	Not reported		
	Est Person-Yrs to complete:	0		
	Estimated Size:	Not reported		
	Request to Delete Activity:	Not reported		
	Activity Status: Definition of Status:	COM CERTIFIED / OPERATION & MAINTENANC	<b>۲</b>	
	Liquids Removed (Gals):	0	<u>,</u>	
	Liquids Treated (Gals):	0		
	Action Included Capping:	Not reported		
	Well Decommissioned:	Not reported		
	Action Included Fencing:	Not reported		
	Removal Action Certification:	Not reported		
	Activity Comments:	Not reported		
	For Commercial Reuse: For Industrial Reuse:	0 0		
	For Residential Reuse:	0		
	Unknown Type:	0		
	Facility ID:	19490181		
	Activity:	ORDER		

ORDER

Activity:

Map ID	
Direction	
Distance	
Elevation	Site

PALOS VERDES LANDFILL RECYCLING CENTER (Continued)

I/SE, IORSE, FFA, FFSRA, VCA, EA Activity Name: AWP Code: O&M Proposed Budget: 0 AWP Completion Date: Not reported Revised Due Date: Not reported Comments Date: 12231998 Est Person-Yrs to complete: 0 Estimated Size: Not reported Request to Delete Activity: Not reported Activity Status: COM **CERTIFIED / OPERATION & MAINTENANCE** Definition of Status: Liquids Removed (Gals): 0 Liquids Treated (Gals): 0 Action Included Capping: Not reported Not reported Well Decommissioned: Action Included Fencing: Not reported **Removal Action Certification:** Not reported Activity Comments: Not reported For Commercial Reuse: 0 0 For Industrial Reuse: For Residential Reuse: 0 Unknown Type: 0 Facility ID: 19490181 Activity: 5YEAR FIVE-YEAR REVIEW REQUIRED BY CERCLA Activity Name: AWP Code: Not reported Proposed Budget: 0 AWP Completion Date: 12312004 Revised Due Date: Not reported Comments Date: Not reported Est Person-Yrs to complete: 0 Estimated Size: Not reported Request to Delete Activity: Not reported Activity Status: COM Definition of Status: **CERTIFIED / OPERATION & MAINTENANCE** Liquids Removed (Gals): 0 Liquids Treated (Gals): 0 Action Included Capping: Not reported Not reported Well Decommissioned: Action Included Fencing: Not reported **Removal Action Certification:** Not reported Activity Comments: Not reported For Commercial Reuse: 0 For Industrial Reuse: 0 For Residential Reuse: 0 Unknown Type: 0 Alternate Address: CRENSHAW BLVD/PALOS VERDES DRIVE NORTH Alternate City, St, Zip: ROLLING HILLS ES, CA Alternate Address: 26301 CRENSHAW BLVD Alternate City, St, Zip: ROLLING HILLS ES. CA 90274 Palos Verdes Landfill is a former 291 acre Class I hazardous Background Info: waste landfill. The County Sanitation Districts of Los Angeles County operated the landfill from 1957 to 1980. Hazardous waste was accepted from 1964 to 1980. Prior to the closure of the landfill, contaminated soil and sediment may have been transported offsite to adjacent areas. Disposal methods included injection wells, liquid disposal pits, and drum burial.

EDR ID Number EPA ID Number

S101272764

Database(s)

Map ID Direction Distance Elevation Site MAP FINDINGS

EDR ID Number Database(s) EPA ID Number

PALOS VERDES LANDFILL	RECYCLING CENTER (Continued)
	These activities occured at the main landfill. BKK Corporation operated a section of the landfill from 1952 until 1957. Prior to its operation as a landfill, the diatomite mine. Not reported
	The types of hazardous waste accepted during the operation of the landfill include: refinery wastes, pesticides, acid wastes, solvents, tetraethyl lead sludges, chemical toilet wastes, hazardous tank bottoms, contaminated soil, caustics, brine, and oily wastes. Not reported
	The landfill wastes generate a gas (mainly methane and carbon dioxide) which is collected via an extensive gas extraction and trench system. The collected gas is then piped to a gas-to-energy facility operated by the County Sanitation Districts. The gas is burned to create electrical energy for use by over 10,000 homes. In addition, the County Sanitation Districts have installed 255 gas monitoring probes to assess the effectiveness of the gas collection system in and around the landfill. Not reported
	In 1985, groundwater contamination was found along the northwest corner of the landfill. Some of the contaminants found included trichlorethylene (TCE), tetrachloroethylene, vinyl chloride, benzene, and toluene. In 1986, a subsurface barrier was constructed, under the oversight of RWQCB, to control the contaminated groundwater. Not reported
	The landfill has not undergone formal closure procedures pursuant to Health and Safety Code, Chapter 15. Landfill leachate containing hazardous substances may be migrating to groundwater beneath the site. Residences exist within 100 feet of the site boundary. Not reported
	The Department entered into an enforceable agreement with the County Sanitation Districts on March 31, 1988. The Districts agreed to conduct remedial investigations and remediation activities.
Comments Date: Comments: Comments Date:	04101984 1956, the County Board of Supervisors denied the business 04101984
Comments: Comments Date: Comments:	license of the operator. County sanitation studies show 04101984 naturally occurring mud and silt in wells. Other native
Comments Date: Comments: Comments Date: Comments:	04101984 soil samples show high levels of metals. Landfill has a 04101984 great capacity to hold liquids.
Comments Date: Comments: Comments Date: Comments:	05011984 Preliminary Assessment completed (RCRA 3012) and submitted 05011984 to EPA.
Comments Date: Comments: Comments Date: Comments:	05011986 This is the date the site was first listed pursuant to 05011986 section 25356.
Comments Date: Comments: Comments Date:	06231995 The Department reviewed and approved the Remedial Investiga- 06231995

EDR ID Number **EPA ID Number** Database(s)

S101272764

### PALOS VERDES LANDFILL RECYCLING CENTER (Continued)

Comments: tion/Feasibility Study for the Palos Verdes Landfill site. Comments Date: 06231995 During the course of the remedial investigation, 2000 Comments: Comments Date: 06231995 Comments: samples were collected and analyzed. 44 soil borings were Comments Date: 06231995 Comments: drilled and 50 monitoring wells were established. Metals Comments Date: 06231995 Comments: and VOCs were detected in the groundwater. A risk Comments Date: 06231995 assessment and feasibility study, which evaluated Comments: Comments Date: 06231995 Comments: alternatives based on nine criteria, were also conducted. Comments Date: 06261997 Comments: Five additional extraction wells and three monitoring wells were Comments Date: 06261997 installed as an addition to the existing groundwater extraction/ Comments: Comments Date: 06261997 Comments: monitoring system pursuant to a RAP approved in October 1995. A Comments Date: 06261997 completion report indicates the wells are pumping as designed. Comments: Comments Date: 09011987 Comments: Site reported for Proposition 65. Comments Date: 10191981 Comments: Facility Identified: LA County 630-series Base Coordinate 10191981 Comments Date: Comments: Maps (1973). Comments Date: 10191981 Comments: Records Search: 06/23/52 IW Permit #378 - County of LA, Comments Date: 10191981 denied 1956. 01/01/57 IW Permit #1806. 01/02/69 RWQCB Comments: Comments Date: 10191981 compliance; control ponding and erosion in landfill. Comments: Comments Date: 10191981 03/23/81 DHS report to RWQCB referred to harmful levels of Comments: Comments Date: 10191981 Comments: escaping gas at homes near the site. 06/10/81 SWMB Comments Date: 10191981 Comments: Inspection - One soil and several well water samples taken. Comments Date: 10191981 Water pollution was caused by Palos Verdes Landfill. Comments: Comments Date: 11192001 Comments: DTSC sent a letter to the County Sanitation District approving Comments Date: 11192001 Comments: its revised O&M plan for the groundwater. Comments Date: 11301995 DTSC approved the final RAP for the Palos Verdes Landfill Comments: Comments Date: 11301995 Comments: site. The proposed remediation includes continued Comments Date: 11301995 Comments: operation of existing landfill control and monitoring Comments Date: 11301995 Comments: systems, and installation of additional control measures Comments Date: 11301995 Comments: to prevent further off site migration of ground water Comments Date: 11301995

Comments:

Database(s) E

EDR ID Number EPA ID Number

## PALOS VERDES LANDFILL RECYCLING CENTER (Continued)

	(Continued)	51012/2/04
Comments Date:	12081995	
Comments:	DTSC finds that the Proposed Negative Declaration prepared	
Comments Date:	12081995	
Comments:	by the County Sanitation District has adequately complied	
Comments Date:	12081995	
Comments:	with the provisions of CEQA.	
Comments Date:	12231998	
Comments:	An O&M Agreement was signed for groundwater remediation.	
Comments Date:	12281998	
Comments:	Signed a Land Use Covenant and Deed Restriction.	
Comments Date:	12301986	
Comments:	Removal Action: Groundwater subsurface barrier.	
Comments Date:	01091985	
Comments:	Site referred to SCS.	
Comments Date:	02141994	
Comments:	The draft RI/FS report was submitted.	
Comments Date:	02241984 Solf Magitaring: Developed evotors of wells to magitar	
Comments:	Self-Monitoring: Developed system of wells to monitor 02241984	
Comments Date: Comments:	leachates.	
Comments Date:	03131986	
Comments:	EPA FIT Inspection E&E REP C(86)C225. Groundwater under	
Comments Date:	03131986	
Comments:	site is contaminated with volatile organics. Aquifer in the	
Comments Date:	03131986	
Comments:	area is threatened. Air samples show benzene, toluene,	
Comments Date:	03131986	
Comments:	xylenes, and methyl chlorine.	
Comments Date:	03311988	
Comments:	The enforcement agreement was signed with DTSC.	
Comments Date:	04011999	
Comments:	Certification of Remediation.	
Comments Date:	04101984	
Comments:	Operator & RWQCB monitor groundwater monthly and quarterly.	
Comments Date:	04101984	
Comments:	Compliance inspections. Class II landfill problems include	
Comments Date:	04101984	
Comments:	suface permeability, surface subsidence, gas evolution and	
Comments Date:	04101984	
Comments:	migration, and the possible movement of leachates to the	
Comments Date:	04101984	
Comments:	groundwater.	
Comments Date:	04101984	
Comments:	Incident: Complaints from neighbors about smell of landfill,	
Comments Date:	04101984	
Comments:	gas leaving site about 12 years ago, occasional fires. In	
ID Name:	CALSTARS CODE	
ID Value:		
ID Name:	EPA IDENTIFICATION NUMBER	
ID Value:		
ID Name:	HWIS IDENTIFICATION CODE	
ID Value:		
ID Name:	BEP DATABASE PCODE	
ID Value: Alternate Name:	P42030 PALOS VERDES LANDFILLSOUTH COAST BOTANICAL GARDENLOS ANG	
Allemale Name.	LANDFILLKAZARIAN AND SON WASTE DISPOSALPALOS VERDES LANDFI	
Special Programs Code:		
opeolari rograms coue.		

Database(s)

EDR ID Number EPA ID Number

## PALOS VERDES LANDFILL RECYCLING CENTER (Continued)

Special Programs Name: RCRA 3012

SWF/LF (SWIS): Region: STATE Facility ID: 19-AE-0001 33.7944400 / -118.33333 Lat/Long: Owner Name: County Of Los Angeles Sanitation Dist Owner Telephone: 5629084288 Owner Address: Not reported Owner Address2: P.O. Box 4998 Whittier, CA 90607 Owner City, St, Zip: **Operational Status:** Closed Operator: Not reported **Operator Phone:** Not reported **Operator Address:** Not reported Operator Address2: Not reported Operator City,St,Zip: Not reported 01/02/1979 Permit Date: Permit Status: Permitted Permitted Acreage: 0 Activity: Solid Waste Disposal Site Permitted **Regulation Status:** Landuse Name: Residential, Recreational, Park GIS Source: Map Disposal Category: Unit Number: 01 Inspection Frequency: Quarterly Accepted Waste: Not reported Closure Date: Not reported Not reported Closure Type: Disposal Acreage: 0 SWIS Num: 19-AE-0001 Waste Discharge Requirement Num: Not reported Program Type: Not reported Permitted Throughput with Units: 0 Actual Throughput with Units: Not reported Permitted Capacity with Units: 0 **Remaining Capacity:** 0 Remaining Capacity with Units: Not reported 33.7944400 / -118.33333 Lat/Long: HIST CORTESE: CORTESE Region: Facility County Code: 19 Reg By: WB-LF Reg Id: 19-AE-0001 CORTESE Region: Facility County Code: 19

CALSI

19490181

## S101272764

SWRCY:
Reg Id:
Cert Id:
Mailing Address:

Reg By: Reg Id:

> 27578 RC5145 1955 S Workman Mill Rd

Database(s)

EDR ID Number EPA ID Number

PALOS VERDES LANDFILL	RECYCLING	CENTER	(Continued)
			(

Mailing City: Whittier Mailing State: CA Mailing Zip Code: 90601 Website: Not reported Email: Not reported Phone Number: (310) 375-6094 Grand Father: Ν Rural: Ν **Operation Begin Date:** 12/01/1992 Aluminium: Y Y Glass: Plastic: Y Y **Bimetal:** Agency: N/A CLOSED Monday Hours Of Operation: CLOSED Tuesday Hours Of Operation: Wednesday Hours Of Operation: 8:00 am - 4:00 pm Thursday Hours Of Operation: 8:00 am - 4:00 pm Friday Hours Of Operation: 8:00 am - 4:00 pm Saturday Hours Of Operation: 8:00 am - 4:00 pm Sunday Hours Of Operation: CLOSED Organization ID: 19267 Organization Name: Los Angeles County Sanitation Districts LA Co. Site Mitigation: Facility ID: Not reported Site ID: SD0011041 Jurisdiction: State RO0001056 Case ID: Not reported Abated: Not reported Assigned To: Entered Date: 05/11/2004 WMUDS/SWAT: 19950113 Edit Date: Complexity: Not reported Primary Waste: Not reported Primary Waste Type: Not reported Secondary Waste: Not reported Secondary Waste Type: Not reported Base Meridian: SB NPID: Not reported 5000 Tonnage: Regional Board ID: 57-28 Municipal Solid Waste: False Superorder: False Open To Public: False Waste List: False Not reported Agency Type: Agency Name: COUNTY SAN DISTRICTS OF LA COU Agency Department: CHIEF ENGINEER AND GENERAL MAN P.O. BOX 4998 Agency Address: Agency City, St, Zip: WHITTIER 90607 Agency Contact: MR. CHARLES W. CARRY Agency Telephone: 2136997411 Land Owner Name: LA CO & ROLLING HILLS ESTATES

PROCESSED DATE:

## MAP FINDINGS

PALOS VERDES LANDFILL RECYCLING CENTER (Continued)

Database(s)

EDR ID Number EPA ID Number

S101272764

S103645368

N/A

	Land Owner City, St, Zip: LC Land Owner Contact: No Land Owner Phone: 21 Region: 4 Facility Type: No Facility Description: No Facility Telephone: No SWAT Facility Name: PA Primary SIC: No Secondary SIC: No Comments: No	S ANGELE t reported 33771577 t reported t reported t reported t reported t reported t reported t reported MJHMJHM lse Program: ery Act: Program:	PLE STREET ES, CA 90012 DES LANDFILL True False False False COUNTY SAN DISTRICTS OF LA COUNTY Not reported False B_P 1 04S14W Not reported Not repor	
43 NE 1/2-1 0.990 mi. 5228 ft.	HI SHEAR TECHNOLOGY CORP 24225 GARNIER ST TORRANCE, CA 90505			NPDES ENVIROSTOR
Relative: Lower	NPDES: Npdes Number:		Not reported	
Actual: 81 ft.	Facility Status: Agency Id: Region:		Not reported Not reported 4	
	Regulatory Measure Id:		417244	
	Order No: Regulatory Messure Type:		Not reported	
	Regulatory Measure Type: Place Id:		Industrial Not reported	
	WDID:		4 191023243	
	Program Type:		Not reported	
	Adoption Date Of Regulatory M		Not reported	
	Effective Date Of Regulatory N		Not reported	
	Expiration Date Of Regulatory Termination Date Of Regulator		Not reported : 07/07/2014	
	Discharge Name:	y wicasule	Not reported	
	Discharge Address:		Not reported	
	Discharge City:		Not reported	
	Discharge State:		Not reported	
	Discharge Zin:		Notroported	
	Discharge Zip: RECEIVED DATE:		Not reported 07/18/2011	

07/18/2011

Database(s)

EDR ID Number EPA ID Number

S103645368

### HI SHEAR TECHNOLOGY CORP (Continued)

STATUS CODE NAME: STATUS DATE: PLACE SIZE: PLACE SIZE UNIT: FACILITY CONTACT NAME: FACILITY CONTACT TITLE: FACILITY CONTACT PHONE: FACILITY CONTACT PHONE EXT: FACILITY CONTACT EMAIL: OPERATOR NAME: OPERATOR ADDRESS: OPERATOR CITY: **OPERATOR STATE: OPERATOR ZIP:** OPERATOR CONTACT NAME: OPERATOR CONTACT TITLE: OPERATOR CONTACT PHONE: OPERATOR CONTACT PHONE EXT: OPERATOR CONTACT EMAIL: OPERATOR TYPE: DEVELOPER NAME: DEVELOPER ADDRESS: **DEVELOPER CITY: DEVELOPER STATE:** DEVELOPER ZIP: DEVELOPER CONTACT NAME: DEVELOPER CONTACT TITLE: CONSTYPE LINEAR UTILITY IND: EMERGENCY PHONE NO: EMERGENCY PHONE EXT: CONSTYPE ABOVE GROUND IND: CONSTYPE BELOW GROUND IND: CONSTYPE CABLE LINE IND: CONSTYPE COMM LINE IND: CONSTYPE COMMERTIAL IND: CONSTYPE ELECTRICAL LINE IND: CONSTYPE GAS LINE IND: CONSTYPE INDUSTRIAL IND: CONSTYPE OTHER DESRIPTION: CONSTYPE OTHER IND: CONSTYPE RECONS IND: CONSTYPE RESIDENTIAL IND: CONSTYPE TRANSPORT IND: CONSTYPE UTILITY DESCRIPTION: CONSTYPE UTILITY IND: CONSTYPE WATER SEWER IND: DIR DISCHARGE USWATER IND: RECEIVING WATER NAME: CERTIFIER NAME: CERTIFIER TITLE: CERTIFICATION DATE: PRIMARY SIC: SECONDARY SIC: TERTIARY SIC:

Terminated 08/01/2014 77000 SqFt **Belen Fernandez** EHS Manager 310-784-2100 Not reported bfernandez@ced.us.com Hi Shear Technology Corp 24225 Garnier St Torrance California 90505 **Belen Fernandez** EHS Manager 310-784-2100 Not reported bfernandez@ced.us.com **Private Business** Not reported Not reported Not reported California Not reported Ν Bixby Lake Jan Hauhe Not reported 20-JUN-14 3489-Ordnance and Accessories, NEC 3452-Bolts, Nuts, Screws, Rivets, and Washers Not reported CAS000001

Terminated

Npdes Number: Facility Status:

TC4340128.2s Page 117

0

4 417244

97-03-DWQ

Not reported

4 191023243

Not reported

Not reported

24225 Garnier St

Hi Shear Technology Corp

07/07/2014

Torrance

California

Not reported

Not reported

Not reported Not reported

Not reported

Not reported

Not reported

Not reported

Not reported

Not reported

Not reported

Not reported

Not reported

Not reported

Not reported

Not reported

Not reported

Not reported

Not reported

Not reported

Not reported

Not reported

Not reported Not reported

Not reported

Not reported Not reported

Not reported

Not reported

Not reported

Not reported

Not reported

Not reported

Not reported

Not reported

Not reported

Not reported

Not reported

Not reported

Not reported

90505

07/18/2011

Enrollee

Industrial

Database(s)

EDR ID Number EPA ID Number

### HI SHEAR TECHNOLOGY CORP (Continued)

Agency Id: Region: Regulatory Measure Id: Order No: Regulatory Measure Type: Place Id: WDID: Program Type: Adoption Date Of Regulatory Measure: Effective Date Of Regulatory Measure: Expiration Date Of Regulatory Measure: Termination Date Of Regulatory Measure: Discharge Name: **Discharge Address: Discharge City: Discharge State:** Discharge Zip: RECEIVED DATE: PROCESSED DATE: STATUS CODE NAME: STATUS DATE: PLACE SIZE: PLACE SIZE UNIT: FACILITY CONTACT NAME: FACILITY CONTACT TITLE: FACILITY CONTACT PHONE: FACILITY CONTACT PHONE EXT: FACILITY CONTACT EMAIL: **OPERATOR NAME: OPERATOR ADDRESS: OPERATOR CITY: OPERATOR STATE: OPERATOR ZIP: OPERATOR CONTACT NAME:** OPERATOR CONTACT TITLE: **OPERATOR CONTACT PHONE:** OPERATOR CONTACT PHONE EXT: OPERATOR CONTACT EMAIL: OPERATOR TYPE: DEVELOPER NAME: DEVELOPER ADDRESS: **DEVELOPER CITY: DEVELOPER STATE:** DEVELOPER ZIP: DEVELOPER CONTACT NAME: DEVELOPER CONTACT TITLE: CONSTYPE LINEAR UTILITY IND: EMERGENCY PHONE NO: EMERGENCY PHONE EXT: CONSTYPE ABOVE GROUND IND: CONSTYPE BELOW GROUND IND: CONSTYPE CABLE LINE IND: CONSTYPE COMM LINE IND: CONSTYPE COMMERTIAL IND: CONSTYPE ELECTRICAL LINE IND: CONSTYPE GAS LINE IND: CONSTYPE INDUSTRIAL IND:

<b>S</b> 1	03645368	

Database(s)

EDR ID Number EPA ID Number

### HI SHEAR TECHNOLOGY CORP (Continued)

CONSTYPE OTHER DESRIPTION: CONSTYPE OTHER IND: CONSTYPE RECONS IND: CONSTYPE RESIDENTIAL IND: CONSTYPE TRANSPORT IND: CONSTYPE UTILITY DESCRIPTION: CONSTYPE UTILITY IND: CONSTYPE WATER SEWER IND: **DIR DISCHARGE USWATER IND:** RECEIVING WATER NAME: CERTIFIER NAME: CERTIFIER TITLE: CERTIFICATION DATE: PRIMARY SIC: SECONDARY SIC: TERTIARY SIC: Npdes Number: Facility Status: Agency Id: Region: Regulatory Measure Id: Order No: Regulatory Measure Type: Place Id: WDID: Program Type: Adoption Date Of Regulatory Measure: Effective Date Of Regulatory Measure: Expiration Date Of Regulatory Measure: Termination Date Of Regulatory Measure: Discharge Name: **Discharge Address: Discharge City:** Discharge State: Discharge Zip: RECEIVED DATE: PROCESSED DATE: STATUS CODE NAME: STATUS DATE: PLACE SIZE: PLACE SIZE UNIT: FACILITY CONTACT NAME: FACILITY CONTACT TITLE: FACILITY CONTACT PHONE: FACILITY CONTACT PHONE EXT: FACILITY CONTACT EMAIL: OPERATOR NAME: **OPERATOR ADDRESS:** OPERATOR CITY: **OPERATOR STATE:** OPERATOR ZIP: OPERATOR CONTACT NAME: OPERATOR CONTACT TITLE: **OPERATOR CONTACT PHONE:** OPERATOR CONTACT PHONE EXT: OPERATOR CONTACT EMAIL:

Not reported CAS000001 Active 0 4 448018 97-03-DWQ Enrollee Not reported 4 191024955 Industrial Not reported 07/16/2014 Not reported Not reported **Chemring Energetic Devices** 24225 Garnier Street Torrance California 90505 Not reported Not reported

Not reported

Not reported

Not reported Not reported

Not reported

Database(s)

EDR ID Number EPA ID Number

### HI SHEAR TECHNOLOGY CORP (Continued)

**OPERATOR TYPE:** DEVELOPER NAME: DEVELOPER ADDRESS: **DEVELOPER CITY:** DEVELOPER STATE: DEVELOPER ZIP: DEVELOPER CONTACT NAME: DEVELOPER CONTACT TITLE: CONSTYPE LINEAR UTILITY IND: EMERGENCY PHONE NO: EMERGENCY PHONE EXT: CONSTYPE ABOVE GROUND IND: CONSTYPE BELOW GROUND IND: CONSTYPE CABLE LINE IND: CONSTYPE COMM LINE IND: CONSTYPE COMMERTIAL IND: CONSTYPE ELECTRICAL LINE IND: CONSTYPE GAS LINE IND: CONSTYPE INDUSTRIAL IND: CONSTYPE OTHER DESRIPTION: CONSTYPE OTHER IND: CONSTYPE RECONS IND: CONSTYPE RESIDENTIAL IND: CONSTYPE TRANSPORT IND: CONSTYPE UTILITY DESCRIPTION: CONSTYPE UTILITY IND: CONSTYPE WATER SEWER IND: **DIR DISCHARGE USWATER IND:** RECEIVING WATER NAME: CERTIFIER NAME: CERTIFIER TITLE: CERTIFICATION DATE: PRIMARY SIC: SECONDARY SIC: TERTIARY SIC: Npdes Number: Facility Status: Agency Id: Region: Regulatory Measure Id: Order No: Regulatory Measure Type: Place Id: WDID: Program Type: Adoption Date Of Regulatory Measure: Effective Date Of Regulatory Measure: Expiration Date Of Regulatory Measure: Termination Date Of Regulatory Measure: **Discharge Name: Discharge Address: Discharge City: Discharge State:** Discharge Zip:

RECEIVED DATE:

PROCESSED DATE:

Not reported 4 448018 Not reported Industrial Not reported 4 191024955 Not reported 07/16/2014

07/16/2014

Database(s) E

EDR ID Number EPA ID Number

S103645368

### HI SHEAR TECHNOLOGY CORP (Continued)

STATUS CODE NAME: STATUS DATE: PLACE SIZE: PLACE SIZE UNIT: FACILITY CONTACT NAME: FACILITY CONTACT TITLE: FACILITY CONTACT PHONE: FACILITY CONTACT PHONE EXT: FACILITY CONTACT EMAIL: OPERATOR NAME: OPERATOR ADDRESS: OPERATOR CITY: **OPERATOR STATE: OPERATOR ZIP:** OPERATOR CONTACT NAME: **OPERATOR CONTACT TITLE: OPERATOR CONTACT PHONE:** OPERATOR CONTACT PHONE EXT: OPERATOR CONTACT EMAIL: OPERATOR TYPE: DEVELOPER NAME: DEVELOPER ADDRESS: **DEVELOPER CITY: DEVELOPER STATE:** DEVELOPER ZIP: DEVELOPER CONTACT NAME: DEVELOPER CONTACT TITLE: CONSTYPE LINEAR UTILITY IND: EMERGENCY PHONE NO: EMERGENCY PHONE EXT: CONSTYPE ABOVE GROUND IND: CONSTYPE BELOW GROUND IND: CONSTYPE CABLE LINE IND: CONSTYPE COMM LINE IND: CONSTYPE COMMERTIAL IND: CONSTYPE ELECTRICAL LINE IND: CONSTYPE GAS LINE IND: CONSTYPE INDUSTRIAL IND: CONSTYPE OTHER DESRIPTION: CONSTYPE OTHER IND: CONSTYPE RECONS IND: CONSTYPE RESIDENTIAL IND: CONSTYPE TRANSPORT IND: CONSTYPE UTILITY DESCRIPTION: CONSTYPE UTILITY IND: CONSTYPE WATER SEWER IND: DIR DISCHARGE USWATER IND: RECEIVING WATER NAME: CERTIFIER NAME: CERTIFIER TITLE: CERTIFICATION DATE: PRIMARY SIC: SECONDARY SIC: TERTIARY SIC:

Active 07/16/2014 77000 SqFt Jan Hauhe Vuice President and General Manager 310-784-2100 Not reported Not reported **Chemring Energetic Devices** 24225 Garnier Street Torrance California 90505 **Belen Fernandez** Not reported 310-784-7890 Not reported Not reported **Private Business** Not reported Not reported Not reported California Not reported Ν Santa Clarita River Not reported Not reported Not reported 3489-Ordnance and Accessories, NEC 3452-Bolts, Nuts, Screws, Rivets, and Washers

Not reported

ENVIROSTOR: Facility ID:

71002174

Database(s)

EDR ID Number EPA ID Number

I SHEAR TECHNOLOGY CORP (Continued)					
Status:	Refer: Other Agency				
Status Date:	Not reported				
Site Code:	Not reported				
Site Type:	Tiered Permit				
Site Type Detailed:	Tiered Permit				
Acres:	Not reported				
NPL:	NO				
Regulatory Agencies:	NONE SPECIFIED				
Lead Agency:	NONE SPECIFIED				
Program Manager:	Not reported				
Supervisor:	Not reported				
Division Branch:	Cleanup Chatsworth				
Assembly:	66				
Senate:	26				
Special Program:	Not reported				
Restricted Use:	NO				
Site Mgmt Req:	NONE SPECIFIED				
Funding:	Not reported				
Latitude:	33.80633				
Longitude:	-118.3373				
APN:	NONE SPECIFIED				
Past Use:	NONE SPECIFIED				
Potential COC:	NONE SPECIFIED				
Confirmed COC:	NONE SPECIFIED				
Potential Description:	NONE SPECIFIED				
Alias Name:	CAD008288936				
Alias Type:	EPA Identification Number				
Alias Name:	71002174				
Alias Type:	Envirostor ID Number				
Completed Info:					
Completed Area Name:	Not reported				
Completed Sub Area Nar					
Completed Document Ty					
Completed Date:	Not reported				
Comments:	Not reported				
Future Area Name:	Not reported				
Future Sub Area Name:	Not reported				
Future Document Type:	Not reported				
Future Due Date:	Not reported				
Schedule Area Name:	Not reported				
Schedule Sub Area Nam	•				
Schedule Document Type					
Schedule Due Date:	Not reported				
Schedule Revised Date:	Not reported				

## 44 ESE

1/2-1 0.991 mi. 5231 ft.

 Relative:
 VCP:

 Lower
 Facility ID:

 Site Type:

 Actual:
 Site Type Detail:

 134 ft.
 Site Mgmt. Req.:

PETER WEBER EQUESTRIAN CENTER

**ROLLING HILLS ESTATES, CA 90274** 

25401 CRENSHAW BOULEVARD

60001629 Voluntary Cleanup Voluntary Cleanup NONE SPECIFIED VCP S111464697 ENVIROSTOR N/A

Database(s)

EDR ID Number EPA ID Number

## PETER WEBER EQUESTRIAN CENTER (Continued)

	Acres:	5
	National Priorities List:	NO
	Cleanup Oversight Agencies:	
	Lead Agency: Lead Agency Description:	SMBRP DTSC - Site Cleanup Program
	Project Manager:	Daniel Zogaib
	Supervisor:	Emad Yemut
	Division Branch:	Southern California Schools & Brownfields Outreach
	Site Code:	401609
	Assembly:	54
	Senate:	26
	Special Programs Code:	Voluntary Cleanup Program
	Status: Status Date:	Active 02/09/2012
	Restricted Use:	NO
	Funding:	Responsible Party
	Lat/Long:	33.79233 / -118.3328
	APN:	NONE SPECIFIED
	Past Use:	LANDFILL - HAZARDOUS WASTE
	Potential COC:	NONE SPECIFIED,31000
	Confirmed COC:	31000
	Potential Description:	OTH, SOIL, SV
	Alias Name: Alias Type:	401609 Project Code (Site Code)
	Alias Name:	60001629
	Alias Type:	Envirostor ID Number
C	ompleted Info:	
U	Completed Area Name:	PROJECT WIDE
	Completed Sub Area Name:	Not reported
	Completed Document Type:	Fieldwork
	Completed Date:	02/28/2012
	Comments:	Completed
	Completed Area Name	
	Completed Area Name: Completed Sub Area Name:	PROJECT WIDE Not reported
	Completed Document Type:	Technical Report
	Completed Date:	10/01/2014
	Comments:	DTSC comments were accepted and clarifier will be lined. No plan
		changes are necessary.
	Completed Area Name:	PROJECT WIDE
	Completed Sub Area Name: Completed Document Type:	Not reported Monitoring Plan
	Completed Document Type.	12/09/2014
	Comments:	Completed. No letter necessary. They are going to submit the draft
		AAMP.
	Completed Area Name:	PROJECT WIDE
	Completed Sub Area Name:	Not reported
	Completed Document Type: Completed Date:	Monitoring Plan 01/21/2015
	Comments:	Conditionally approved.
	Comments.	
	Completed Area Name:	PROJECT WIDE
	Completed Sub Area Name:	Not reported
	Completed Document Type:	Reimbursement Agreement
	Completed Date:	02/09/2012

Database(s)

EDR ID Number EPA ID Number

## PETER WEBER EQUESTRIAN CENTER (Continued)

ETER WEBER EQUESTRIAN CENTER (Continued)				
Comments:	Agreement was fully executed.			
Completed Area Name:	PROJECT WIDE			
Completed Sub Area Na				
Completed Document Ty	•			
Completed Date:	09/08/2014			
Comments:	Not reported			
Commonto.	Notreported			
Future Area Name:	Not reported			
Future Sub Area Name:	Not reported			
Future Document Type:	Not reported			
Future Due Date:	Not reported			
Schedule Area Name:	Not reported			
Schedule Sub Area Nam	•			
Schedule Document Typ				
Schedule Due Date:	Not reported			
Schedule Revised Date:	Not reported			
ENVIROSTOR:				
Facility ID:	60001629			
Status:	Active			
Status Date:	02/09/2012			
Site Code:	401609			
Site Type:	Voluntary Cleanup			
Site Type Detailed:	Voluntary Cleanup			
Acres:	5			
NPL:	NO			
	-			
Regulatory Agencies:	SMBRP			
Lead Agency:	SMBRP			
Program Manager:	Daniel Zogaib			
Supervisor:	Emad Yemut			
Division Branch:	Southern California Schools & Brownfields Outreach			
Assembly:	54			
Senate:	26			
Special Program:	Voluntary Cleanup Program			
Restricted Use:	NO			
Site Mgmt Req:	NONE SPECIFIED			
Funding:	Responsible Party			
Latitude:	33.79233			
Longitude:	-118.3328			
APN:	NONE SPECIFIED			
Past Use:	LANDFILL - HAZARDOUS WASTE			
Potential COC:	NONE SPECIFIED No Contaminants found			
Confirmed COC:	No Contaminants found			
Potential Description:	OTH, SOIL, SV			
Alias Name:	401609			
Alias Type:	Project Code (Site Code)			
Alias Name:	60001629			
Alias Type:	Envirostor ID Number			
Completed Info:				
Completed Area Name:	PROJECT WIDE			
Completed Sub Area Na				
Completed Document Ty	•			
Completed Document Ty	02/28/2012			
Comments:	Completed			
Commenta.	Completed			

Database(s) E

EDR ID Number EPA ID Number

## PETER WEBER EQUESTRIAN CENTER (Continued)

Completed Area Name: Completed Sub Area Name: Completed Document Type: Completed Date: Comments:	PROJECT WIDE Not reported Technical Report 10/01/2014 DTSC comments were accepted and clarifier will be lined. No plan changes are necessary.
Completed Area Name: Completed Sub Area Name: Completed Document Type: Completed Date: Comments:	PROJECT WIDE Not reported Monitoring Plan 12/09/2014 Completed. No letter necessary. They are going to submit the draft AAMP.
Completed Area Name:	PROJECT WIDE
Completed Sub Area Name:	Not reported
Completed Document Type:	Monitoring Plan
Completed Date:	01/21/2015
Comments:	Conditionally approved.
Completed Area Name:	PROJECT WIDE
Completed Sub Area Name:	Not reported
Completed Document Type:	Reimbursement Agreement
Completed Date:	02/09/2012
Comments:	Agreement was fully executed.
Completed Area Name:	PROJECT WIDE
Completed Sub Area Name:	Not reported
Completed Document Type:	Annual Oversight Cost Estimate
Completed Date:	09/08/2014
Comments:	Not reported
Future Area Name:	Not reported
Future Sub Area Name:	Not reported
Future Document Type:	Not reported
Future Due Date:	Not reported
Schedule Area Name:	Not reported
Schedule Sub Area Name:	Not reported
Schedule Document Type:	Not reported
Schedule Due Date:	Not reported

### ORPHAN SUMMARY

City	EDR ID	Site Name	Site Address	Zip	Database(s)
RANCHO PALOS VERDES TORRANCE		WATT FAMILY PROPERTIES	6500 BLOCK OF VIA LA PALOMA 2209 ROLLING HILLS	90275 90505	CDL SLIC, ENF

# **GOVERNMENT RECORDS SEARCHED / DATA CURRENCY TRACKING**

To maintain currency of the following federal and state databases, EDR contacts the appropriate governmental agency on a monthly or quarterly basis, as required.

**Number of Days to Update:** Provides confirmation that EDR is reporting records that have been updated within 90 days from the date the government agency made the information available to the public.

### STANDARD ENVIRONMENTAL RECORDS

### Federal NPL site list

### NPL: National Priority List

National Priorities List (Superfund). The NPL is a subset of CERCLIS and identifies over 1,200 sites for priority cleanup under the Superfund Program. NPL sites may encompass relatively large areas. As such, EDR provides polygon coverage for over 1,000 NPL site boundaries produced by EPA's Environmental Photographic Interpretation Center (EPIC) and regional EPA offices.

Date of Government Version: 03/26/2015 Date Data Arrived at EDR: 04/08/2015 Date Made Active in Reports: 06/22/2015 Number of Days to Update: 75 Source: EPA Telephone: N/A Last EDR Contact: 04/08/2015 Next Scheduled EDR Contact: 07/20/2015 Data Release Frequency: Quarterly

NPL Site Boundaries

Sources:

EPA's Environmental Photographic Interpretation Center (EPIC) Telephone: 202-564-7333

EPA Region 1 Telephone 617-918-1143

EPA Region 3 Telephone 215-814-5418

EPA Region 4 Telephone 404-562-8033

EPA Region 5 Telephone 312-886-6686

EPA Region 10 Telephone 206-553-8665

Proposed NPL: Proposed National Priority List Sites

A site that has been proposed for listing on the National Priorities List through the issuance of a proposed rule in the Federal Register. EPA then accepts public comments on the site, responds to the comments, and places on the NPL those sites that continue to meet the requirements for listing.

EPA Region 6

EPA Region 7

EPA Region 8

**EPA Region 9** 

Telephone: 214-655-6659

Telephone: 913-551-7247

Telephone: 303-312-6774

Telephone: 415-947-4246

Date of Government Version: 03/26/2015 Date Data Arrived at EDR: 04/08/2015 Date Made Active in Reports: 06/22/2015 Number of Days to Update: 75

Source: EPA Telephone: N/A Last EDR Contact: 04/08/2015 Next Scheduled EDR Contact: 07/20/2015 Data Release Frequency: Quarterly

### NPL LIENS: Federal Superfund Liens

Federal Superfund Liens. Under the authority granted the USEPA by CERCLA of 1980, the USEPA has the authority to file liens against real property in order to recover remedial action expenditures or when the property owner received notification of potential liability. USEPA compiles a listing of filed notices of Superfund Liens.

Date of Government Version: 10/15/1991 Date Data Arrived at EDR: 02/02/1994 Date Made Active in Reports: 03/30/1994 Number of Days to Update: 56 Source: EPA Telephone: 202-564-4267 Last EDR Contact: 08/15/2011 Next Scheduled EDR Contact: 11/28/2011 Data Release Frequency: No Update Planned

### Federal Delisted NPL site list

Delisted NPL: National Priority List Deletions

The National Oil and Hazardous Substances Pollution Contingency Plan (NCP) establishes the criteria that the EPA uses to delete sites from the NPL. In accordance with 40 CFR 300.425.(e), sites may be deleted from the NPL where no further response is appropriate.

Date of Government Version: 03/26/2015 Date Data Arrived at EDR: 04/08/2015 Date Made Active in Reports: 06/22/2015 Number of Days to Update: 75 Source: EPA Telephone: N/A Last EDR Contact: 04/08/2015 Next Scheduled EDR Contact: 07/20/2015 Data Release Frequency: Quarterly

### Federal CERCLIS list

CERCLIS: Comprehensive Environmental Response, Compensation, and Liability Information System CERCLIS contains data on potentially hazardous waste sites that have been reported to the USEPA by states, municipalities, private companies and private persons, pursuant to Section 103 of the Comprehensive Environmental Response, Compensation, and Liability Act (CERCLA). CERCLIS contains sites which are either proposed to or on the National Priorities List (NPL) and sites which are in the screening and assessment phase for possible inclusion on the NPL.

Date of Government Version: 10/25/2013 Date Data Arrived at EDR: 11/11/2013 Date Made Active in Reports: 02/13/2014 Number of Days to Update: 94 Source: EPA Telephone: 703-412-9810 Last EDR Contact: 05/29/2015 Next Scheduled EDR Contact: 09/07/2015 Data Release Frequency: Quarterly

### FEDERAL FACILITY: Federal Facility Site Information listing

A listing of National Priority List (NPL) and Base Realignment and Closure (BRAC) sites found in the Comprehensive Environmental Response, Compensation and Liability Information System (CERCLIS) Database where EPA Federal Facilities Restoration and Reuse Office is involved in cleanup activities.

Date of Government Version: 03/26/2015 Date Data Arrived at EDR: 04/08/2015 Date Made Active in Reports: 06/11/2015 Number of Days to Update: 64 Source: Environmental Protection Agency Telephone: 703-603-8704 Last EDR Contact: 04/08/2015 Next Scheduled EDR Contact: 07/20/2015 Data Release Frequency: Varies

### Federal CERCLIS NFRAP site List

### CERCLIS-NFRAP: CERCLIS No Further Remedial Action Planned

Archived sites are sites that have been removed and archived from the inventory of CERCLIS sites. Archived status indicates that, to the best of EPA's knowledge, assessment at a site has been completed and that EPA has determined no further steps will be taken to list this site on the National Priorities List (NPL), unless information indicates this decision was not appropriate or other considerations require a recommendation for listing at a later time. This decision does not necessarily mean that there is no hazard associated with a given site; it only means that, based upon available information, the location is not judged to be a potential NPL site.

Date of Government Version: 10/25/2013 Date Data Arrived at EDR: 11/11/2013 Date Made Active in Reports: 02/13/2014 Number of Days to Update: 94 Source: EPA Telephone: 703-412-9810 Last EDR Contact: 05/29/2015 Next Scheduled EDR Contact: 09/07/2015 Data Release Frequency: Quarterly

### Federal RCRA CORRACTS facilities list

CORRACTS: Corrective Action Report

CORRACTS identifies hazardous waste handlers with RCRA corrective action activity.

# **GOVERNMENT RECORDS SEARCHED / DATA CURRENCY TRACKING**

Date of Government Version: 03/10/2015 Date Data Arrived at EDR: 03/31/2015 Date Made Active in Reports: 06/11/2015 Number of Days to Update: 72 Source: EPA Telephone: 800-424-9346 Last EDR Contact: 03/31/2015 Next Scheduled EDR Contact: 07/13/2015 Data Release Frequency: Quarterly

### Federal RCRA non-CORRACTS TSD facilities list

RCRA-TSDF: RCRA - Treatment, Storage and Disposal

RCRAInfo is EPA's comprehensive information system, providing access to data supporting the Resource Conservation and Recovery Act (RCRA) of 1976 and the Hazardous and Solid Waste Amendments (HSWA) of 1984. The database includes selective information on sites which generate, transport, store, treat and/or dispose of hazardous waste as defined by the Resource Conservation and Recovery Act (RCRA). Transporters are individuals or entities that move hazardous waste from the generator offsite to a facility that can recycle, treat, store, or dispose of the waste. TSDFs treat, store, or dispose of the waste.

Date of Government Version: 03/10/2015 Date Data Arrived at EDR: 03/31/2015 Date Made Active in Reports: 06/11/2015 Number of Days to Update: 72 Source: Environmental Protection Agency Telephone: (415) 495-8895 Last EDR Contact: 03/31/2015 Next Scheduled EDR Contact: 07/13/2015 Data Release Frequency: Quarterly

### Federal RCRA generators list

### RCRA-LQG: RCRA - Large Quantity Generators

RCRAInfo is EPA's comprehensive information system, providing access to data supporting the Resource Conservation and Recovery Act (RCRA) of 1976 and the Hazardous and Solid Waste Amendments (HSWA) of 1984. The database includes selective information on sites which generate, transport, store, treat and/or dispose of hazardous waste as defined by the Resource Conservation and Recovery Act (RCRA). Large quantity generators (LQGs) generate over 1,000 kilograms (kg) of hazardous waste, or over 1 kg of acutely hazardous waste per month.

Date of Government Version: 03/10/2015 Date Data Arrived at EDR: 03/31/2015 Date Made Active in Reports: 06/11/2015 Number of Days to Update: 72 Source: Environmental Protection Agency Telephone: (415) 495-8895 Last EDR Contact: 03/31/2015 Next Scheduled EDR Contact: 07/13/2015 Data Release Frequency: Quarterly

### RCRA-SQG: RCRA - Small Quantity Generators

RCRAInfo is EPA's comprehensive information system, providing access to data supporting the Resource Conservation and Recovery Act (RCRA) of 1976 and the Hazardous and Solid Waste Amendments (HSWA) of 1984. The database includes selective information on sites which generate, transport, store, treat and/or dispose of hazardous waste as defined by the Resource Conservation and Recovery Act (RCRA). Small quantity generators (SQGs) generate between 100 kg and 1,000 kg of hazardous waste per month.

Date of Government Version: 03/10/2015 Date Data Arrived at EDR: 03/31/2015 Date Made Active in Reports: 06/11/2015 Number of Days to Update: 72 Source: Environmental Protection Agency Telephone: (415) 495-8895 Last EDR Contact: 03/31/2015 Next Scheduled EDR Contact: 07/13/2015 Data Release Frequency: Quarterly

### RCRA-CESQG: RCRA - Conditionally Exempt Small Quantity Generators

RCRAInfo is EPA's comprehensive information system, providing access to data supporting the Resource Conservation and Recovery Act (RCRA) of 1976 and the Hazardous and Solid Waste Amendments (HSWA) of 1984. The database includes selective information on sites which generate, transport, store, treat and/or dispose of hazardous waste as defined by the Resource Conservation and Recovery Act (RCRA). Conditionally exempt small quantity generators (CESQGs) generate less than 100 kg of hazardous waste, or less than 1 kg of acutely hazardous waste per month.

Date of Government Version: 03/10/2015 Date Data Arrived at EDR: 03/31/2015 Date Made Active in Reports: 06/11/2015 Number of Days to Update: 72 Source: Environmental Protection Agency Telephone: (415) 495-8895 Last EDR Contact: 03/31/2015 Next Scheduled EDR Contact: 07/13/2015 Data Release Frequency: Varies

#### Federal institutional controls / engineering controls registries

### US ENG CONTROLS: Engineering Controls Sites List

A listing of sites with engineering controls in place. Engineering controls include various forms of caps, building foundations, liners, and treatment methods to create pathway elimination for regulated substances to enter environmental media or effect human health.

Date of Government Version: 03/16/2015	Source: Environmental Protection Agency
Date Data Arrived at EDR: 03/17/2015	Telephone: 703-603-0695
Date Made Active in Reports: 06/02/2015	Last EDR Contact: 06/01/2015
Number of Days to Update: 77	Next Scheduled EDR Contact: 09/14/2015
	Data Release Frequency: Varies

#### US INST CONTROL: Sites with Institutional Controls

A listing of sites with institutional controls in place. Institutional controls include administrative measures, such as groundwater use restrictions, construction restrictions, property use restrictions, and post remediation care requirements intended to prevent exposure to contaminants remaining on site. Deed restrictions are generally required as part of the institutional controls.

Date of Government Version: 03/16/2015 Date Data Arrived at EDR: 03/17/2015 Date Made Active in Reports: 06/02/2015 Number of Days to Update: 77 Source: Environmental Protection Agency Telephone: 703-603-0695 Last EDR Contact: 06/01/2015 Next Scheduled EDR Contact: 09/14/2015 Data Release Frequency: Varies

### LUCIS: Land Use Control Information System

LUCIS contains records of land use control information pertaining to the former Navy Base Realignment and Closure properties.

Date of Government Version: 05/28/2015 Date Data Arrived at EDR: 05/29/2015 Date Made Active in Reports: 06/11/2015 Number of Days to Update: 13 Source: Department of the Navy Telephone: 843-820-7326 Last EDR Contact: 05/18/2015 Next Scheduled EDR Contact: 08/31/2015 Data Release Frequency: Varies

### Federal ERNS list

ERNS: Emergency Response Notification System

Emergency Response Notification System. ERNS records and stores information on reported releases of oil and hazardous substances.

Date of Government Version: 03/30/2015 Date Data Arrived at EDR: 03/31/2015 Date Made Active in Reports: 06/02/2015 Number of Days to Update: 63 Source: National Response Center, United States Coast Guard Telephone: 202-267-2180 Last EDR Contact: 03/31/2015 Next Scheduled EDR Contact: 07/13/2015 Data Release Frequency: Annually

### State- and tribal - equivalent NPL

RESPONSE: State Response Sites

Identifies confirmed release sites where DTSC is involved in remediation, either in a lead or oversight capacity. These confirmed release sites are generally high-priority and high potential risk.

Date of Government Version: 05/04/2015	Source: Department of Toxic Substances Control
Date Data Arrived at EDR: 05/05/2015	Telephone: 916-323-3400
Date Made Active in Reports: 05/14/2015	Last EDR Contact: 05/05/2015
Number of Days to Update: 9	Next Scheduled EDR Contact: 08/17/2015
	Data Release Frequency: Quarterly

State- and tribal - equivalent CERCLIS

#### ENVIROSTOR: EnviroStor Database

The Department of Toxic Substances Control's (DTSC's) Site Mitigation and Brownfields Reuse Program's (SMBRP's) EnviroStor database identifes sites that have known contamination or sites for which there may be reasons to investigate further. The database includes the following site types: Federal Superfund sites (National Priorities List (NPL)); State Response, including Military Facilities and State Superfund; Voluntary Cleanup; and School sites. EnviroStor provides similar information to the information that was available in CalSites, and provides additional site information, including, but not limited to, identification of formerly-contaminated properties that have been released for reuse, properties where environmental deed restrictions have been recorded to prevent inappropriate land uses, and risk characterization information that is used to assess potential impacts to public health and the environment at contaminated sites.

Date of Government Version: 05/04/2015 Date Data Arrived at EDR: 05/05/2015 Date Made Active in Reports: 05/14/2015 Number of Days to Update: 9 Source: Department of Toxic Substances Control Telephone: 916-323-3400 Last EDR Contact: 05/05/2015 Next Scheduled EDR Contact: 08/17/2015 Data Release Frequency: Quarterly

## State and tribal landfill and/or solid waste disposal site lists

#### SWF/LF (SWIS): Solid Waste Information System

Active, Closed and Inactive Landfills. SWF/LF records typically contain an inventory of solid waste disposal facilities or landfills. These may be active or inactive facilities or open dumps that failed to meet RCRA Section 4004 criteria for solid waste landfills or disposal sites.

Date of Government Version: 05/18/2015Source: DepDate Data Arrived at EDR: 05/20/2015Telephone: 9Date Made Active in Reports: 06/05/2015Last EDR CoNumber of Days to Update: 16Next Schedul

Source: Department of Resources Recycling and Recovery Telephone: 916-341-6320 Last EDR Contact: 05/20/2015 Next Scheduled EDR Contact: 08/31/2015 Data Release Frequency: Quarterly

### State and tribal leaking storage tank lists

LUST REG 9: Leaking Underground Storage Tank Report

Orange, Riverside, San Diego counties. For more current information, please refer to the State Water Resources Control Board's LUST database.

Date of Government Version: 03/01/2001 Date Data Arrived at EDR: 04/23/2001 Date Made Active in Reports: 05/21/2001 Number of Days to Update: 28 Source: California Regional Water Quality Control Board San Diego Region (9) Telephone: 858-637-5595 Last EDR Contact: 09/26/2011 Next Scheduled EDR Contact: 01/09/2012 Data Release Frequency: No Update Planned

## LUST REG 8: Leaking Underground Storage Tanks

California Regional Water Quality Control Board Santa Ana Region (8). For more current information, please refer to the State Water Resources Control Board's LUST database.

Date of Government Version: 02/14/2005	Source: California Regional Water Quality Control Board Santa Ana Region (8)
Date Data Arrived at EDR: 02/15/2005	Telephone: 909-782-4496
Date Made Active in Reports: 03/28/2005	Last EDR Contact: 08/15/2011
Number of Days to Update: 41	Next Scheduled EDR Contact: 11/28/2011
	Data Release Frequency: Varies

## LUST REG 6V: Leaking Underground Storage Tank Case Listing

Leaking Underground Storage Tank locations. Inyo, Kern, Los Angeles, Mono, San Bernardino counties.

Date of Government Version: 06/07/2005	Source: California Regional Water Quality Control Board Victorville Branch Office (6)
Date Data Arrived at EDR: 06/07/2005	Telephone: 760-241-7365
Date Made Active in Reports: 06/29/2005	Last EDR Contact: 09/12/2011
Number of Days to Update: 22	Next Scheduled EDR Contact: 12/26/2011
	Data Release Frequency: No Update Planned

LUST REG 7: Leaking Underground Storage Tank	
Leaking Underground Storage Tank locations	s. Imperial, Riverside, San Diego, Santa Barbara counties.
Date of Government Version: 02/26/2004 Date Data Arrived at EDR: 02/26/2004 Date Made Active in Reports: 03/24/2004 Number of Days to Update: 27	Source: California Regional Water Quality Control Board Colorado River Basin Region (7 Telephone: 760-776-8943 Last EDR Contact: 08/01/2011 Next Scheduled EDR Contact: 11/14/2011 Data Release Frequency: No Update Planned
	Data Release Frequency. No opuale France
LUST REG 6L: Leaking Underground Storage Tar For more current information, please refer to	nk Case Listing the State Water Resources Control Board's LUST database.
Date of Government Version: 09/09/2003 Date Data Arrived at EDR: 09/10/2003 Date Made Active in Reports: 10/07/2003 Number of Days to Update: 27	Source: California Regional Water Quality Control Board Lahontan Region (6) Telephone: 530-542-5572 Last EDR Contact: 09/12/2011 Next Scheduled EDR Contact: 12/26/2011 Data Release Frequency: No Update Planned
Dorado, Fresno, Glenn, Kern, Kings, Lake, La	s Database s. Alameda, Alpine, Amador, Butte, Colusa, Contra Costa, Calveras, El assen, Madera, Mariposa, Merced, Modoc, Napa, Nevada, Placer, Plumas, stanislaus, Sutter, Tehama, Tulare, Tuolumne, Yolo, Yuba counties.
Date of Government Version: 07/01/2008 Date Data Arrived at EDR: 07/22/2008 Date Made Active in Reports: 07/31/2008 Number of Days to Update: 9	Source: California Regional Water Quality Control Board Central Valley Region (5) Telephone: 916-464-4834 Last EDR Contact: 07/01/2011 Next Scheduled EDR Contact: 10/17/2011 Data Release Frequency: No Update Planned
LUST REG 4: Underground Storage Tank Leak Lis Los Angeles, Ventura counties. For more cur Board's LUST database.	st rent information, please refer to the State Water Resources Control
Date of Government Version: 09/07/2004 Date Data Arrived at EDR: 09/07/2004 Date Made Active in Reports: 10/12/2004 Number of Days to Update: 35	Source: California Regional Water Quality Control Board Los Angeles Region (4) Telephone: 213-576-6710 Last EDR Contact: 09/06/2011 Next Scheduled EDR Contact: 12/19/2011 Data Release Frequency: No Update Planned
LUST REG 3: Leaking Underground Storage Tank Leaking Underground Storage Tank locations	s Database s. Monterey, San Benito, San Luis Obispo, Santa Barbara, Santa Cruz counties.
Date of Government Version: 05/19/2003 Date Data Arrived at EDR: 05/19/2003 Date Made Active in Reports: 06/02/2003 Number of Days to Update: 14	Source: California Regional Water Quality Control Board Central Coast Region (3) Telephone: 805-542-4786 Last EDR Contact: 07/18/2011 Next Scheduled EDR Contact: 10/31/2011 Data Release Frequency: No Update Planned
LUST REG 2: Fuel Leak List Leaking Underground Storage Tank locations Clara, Solano, Sonoma counties.	s. Alameda, Contra Costa, Marin, Napa, San Francisco, San Mateo, Santa
Date of Government Version: 09/30/2004 Date Data Arrived at EDR: 10/20/2004 Date Made Active in Reports: 11/19/2004 Number of Days to Update: 30	Source: California Regional Water Quality Control Board San Francisco Bay Region (2) Telephone: 510-622-2433 Last EDR Contact: 09/19/2011 Next Scheduled EDR Contact: 01/02/2012 Data Release Frequency: Quarterly
LUST REG 1: Active Toxic Site Investigation Del Norte, Humboldt, Lake, Mendocino, Modo please refer to the State Water Resources Co	oc, Siskiyou, Sonoma, Trinity counties. For more current information, ontrol Board's LUST database.

TC4340128.2s Page GR-6

Date of Government Version: 02/01/2001 Date Data Arrived at EDR: 02/28/2001 Date Made Active in Reports: 03/29/2001 Number of Days to Update: 29	Source: California Regional Water Quality Control Board North Coast (1) Telephone: 707-570-3769 Last EDR Contact: 08/01/2011 Next Scheduled EDR Contact: 11/14/2011
	Data Release Frequency: No Update Planned
storage tank incidents. Not all states maintain	nk Report Reports. LUST records contain an inventory of reported leaking underground these records, and the information stored varies by state. For rground storage tank sites, please contact the appropriate regulatory
Date of Government Version: 03/13/2015 Date Data Arrived at EDR: 03/18/2015 Date Made Active in Reports: 03/24/2015 Number of Days to Update: 6	Source: State Water Resources Control Board Telephone: see region list Last EDR Contact: 06/17/2015 Next Scheduled EDR Contact: 09/28/2015 Data Release Frequency: Quarterly
SLIC: Statewide SLIC Cases The SLIC (Spills, Leaks, Investigations and C from spills, leaks, and similar discharges.	leanup) program is designed to protect and restore water quality
Date of Government Version: 03/13/2015 Date Data Arrived at EDR: 03/18/2015 Date Made Active in Reports: 03/24/2015 Number of Days to Update: 6	Source: State Water Resources Control Board Telephone: 866-480-1028 Last EDR Contact: 06/17/2015 Next Scheduled EDR Contact: 09/28/2015 Data Release Frequency: Varies
SLIC REG 1: Active Toxic Site Investigations The SLIC (Spills, Leaks, Investigations and C from spills, leaks, and similar discharges.	leanup) program is designed to protect and restore water quality
Date of Government Version: 04/03/2003 Date Data Arrived at EDR: 04/07/2003 Date Made Active in Reports: 04/25/2003 Number of Days to Update: 18	Source: California Regional Water Quality Control Board, North Coast Region (1) Telephone: 707-576-2220 Last EDR Contact: 08/01/2011 Next Scheduled EDR Contact: 11/14/2011 Data Release Frequency: No Update Planned
SLIC REG 2: Spills, Leaks, Investigation & Cleanu The SLIC (Spills, Leaks, Investigations and C from spills, leaks, and similar discharges.	o Cost Recovery Listing leanup) program is designed to protect and restore water quality
Date of Government Version: 09/30/2004 Date Data Arrived at EDR: 10/20/2004 Date Made Active in Reports: 11/19/2004 Number of Days to Update: 30	Source: Regional Water Quality Control Board San Francisco Bay Region (2) Telephone: 510-286-0457 Last EDR Contact: 09/19/2011 Next Scheduled EDR Contact: 01/02/2012 Data Release Frequency: Quarterly
SLIC REG 3: Spills, Leaks, Investigation & Cleanu The SLIC (Spills, Leaks, Investigations and C from spills, leaks, and similar discharges.	o Cost Recovery Listing leanup) program is designed to protect and restore water quality
Date of Government Version: 05/18/2006 Date Data Arrived at EDR: 05/18/2006 Date Made Active in Reports: 06/15/2006 Number of Days to Update: 28	Source: California Regional Water Quality Control Board Central Coast Region (3) Telephone: 805-549-3147 Last EDR Contact: 07/18/2011 Next Scheduled EDR Contact: 10/31/2011 Data Release Frequency: Semi-Annually
SLIC REG 4: Spills, Leaks, Investigation & Cleanu The SLIC (Spills, Leaks, Investigations and C from spills, leaks, and similar discharges.	o Cost Recovery Listing leanup) program is designed to protect and restore water quality

Date of Government Version: 11/17/2004 Date Data Arrived at EDR: 11/18/2004 Date Made Active in Reports: 01/04/2005 Number of Days to Update: 47	Source: Region Water Quality Control Board Los Angeles Region (4) Telephone: 213-576-6600 Last EDR Contact: 07/01/2011 Next Scheduled EDR Contact: 10/17/2011 Data Release Frequency: Varies
SLIC REG 5: Spills, Leaks, Investigation & Cleanu The SLIC (Spills, Leaks, Investigations and C from spills, leaks, and similar discharges.	p Cost Recovery Listing leanup) program is designed to protect and restore water quality
Date of Government Version: 04/01/2005 Date Data Arrived at EDR: 04/05/2005 Date Made Active in Reports: 04/21/2005 Number of Days to Update: 16	Source: Regional Water Quality Control Board Central Valley Region (5) Telephone: 916-464-3291 Last EDR Contact: 09/12/2011 Next Scheduled EDR Contact: 12/26/2011 Data Release Frequency: Semi-Annually
SLIC REG 6V: Spills, Leaks, Investigation & Clean The SLIC (Spills, Leaks, Investigations and C from spills, leaks, and similar discharges.	up Cost Recovery Listing leanup) program is designed to protect and restore water quality
Date of Government Version: 05/24/2005 Date Data Arrived at EDR: 05/25/2005 Date Made Active in Reports: 06/16/2005 Number of Days to Update: 22	Source: Regional Water Quality Control Board, Victorville Branch Telephone: 619-241-6583 Last EDR Contact: 08/15/2011 Next Scheduled EDR Contact: 11/28/2011 Data Release Frequency: Semi-Annually
SLIC REG 6L: SLIC Sites The SLIC (Spills, Leaks, Investigations and C from spills, leaks, and similar discharges.	leanup) program is designed to protect and restore water quality
Date of Government Version: 09/07/2004 Date Data Arrived at EDR: 09/07/2004 Date Made Active in Reports: 10/12/2004 Number of Days to Update: 35	Source: California Regional Water Quality Control Board, Lahontan Region Telephone: 530-542-5574 Last EDR Contact: 08/15/2011 Next Scheduled EDR Contact: 11/28/2011 Data Release Frequency: No Update Planned
SLIC REG 7: SLIC List The SLIC (Spills, Leaks, Investigations and C from spills, leaks, and similar discharges.	leanup) program is designed to protect and restore water quality
Date of Government Version: 11/24/2004 Date Data Arrived at EDR: 11/29/2004 Date Made Active in Reports: 01/04/2005 Number of Days to Update: 36	Source: California Regional Quality Control Board, Colorado River Basin Region Telephone: 760-346-7491 Last EDR Contact: 08/01/2011 Next Scheduled EDR Contact: 11/14/2011 Data Release Frequency: No Update Planned
SLIC REG 8: Spills, Leaks, Investigation & Cleanu The SLIC (Spills, Leaks, Investigations and C from spills, leaks, and similar discharges.	p Cost Recovery Listing leanup) program is designed to protect and restore water quality
Date of Government Version: 04/03/2008 Date Data Arrived at EDR: 04/03/2008 Date Made Active in Reports: 04/14/2008 Number of Days to Update: 11	Source: California Region Water Quality Control Board Santa Ana Region (8) Telephone: 951-782-3298 Last EDR Contact: 09/12/2011 Next Scheduled EDR Contact: 12/26/2011 Data Release Frequency: Semi-Annually
SLIC REG 9: Spills, Leaks, Investigation & Cleanu	p Cost Recovery Listing

SLIC REG 9: Spills, Leaks, Investigation & Cleanup Cost Recovery Listing The SLIC (Spills, Leaks, Investigations and Cleanup) program is designed to protect and restore water quality from spills, leaks, and similar discharges.

Date of Government Version: 09/10/2007 Date Data Arrived at EDR: 09/11/2007 Date Made Active in Reports: 09/28/2007 Number of Days to Update: 17	Source: California Regional Water Quality Control Board San Diego Region (9) Telephone: 858-467-2980 Last EDR Contact: 08/08/2011 Next Scheduled EDR Contact: 11/21/2011 Data Release Frequency: Annually	
INDIAN LUST R5: Leaking Underground Storage T Leaking underground storage tanks located o	Fanks on Indian Land n Indian Land in Michigan, Minnesota and Wisconsin.	
Date of Government Version: 04/30/2015 Date Data Arrived at EDR: 05/29/2015 Date Made Active in Reports: 06/22/2015 Number of Days to Update: 24	Source: EPA, Region 5 Telephone: 312-886-7439 Last EDR Contact: 04/27/2015 Next Scheduled EDR Contact: 08/10/2015 Data Release Frequency: Varies	
INDIAN LUST R1: Leaking Underground Storage Tanks on Indian Land A listing of leaking underground storage tank locations on Indian Land.		
Date of Government Version: 02/03/2015 Date Data Arrived at EDR: 04/30/2015 Date Made Active in Reports: 06/22/2015 Number of Days to Update: 53	Source: EPA Region 1 Telephone: 617-918-1313 Last EDR Contact: 04/03/2015 Next Scheduled EDR Contact: 08/10/2015 Data Release Frequency: Varies	
INDIAN LUST R4: Leaking Underground Storage Tanks on Indian Land LUSTs on Indian land in Florida, Mississippi and North Carolina.		
Date of Government Version: 09/30/2014 Date Data Arrived at EDR: 03/03/2015 Date Made Active in Reports: 03/13/2015 Number of Days to Update: 10	Source: EPA Region 4 Telephone: 404-562-8677 Last EDR Contact: 04/27/2015 Next Scheduled EDR Contact: 08/10/2015 Data Release Frequency: Semi-Annually	
INDIAN LUST R6: Leaking Underground Storage Tanks on Indian Land LUSTs on Indian land in New Mexico and Oklahoma.		
Date of Government Version: 03/17/2015 Date Data Arrived at EDR: 05/01/2015 Date Made Active in Reports: 06/22/2015 Number of Days to Update: 52	Source: EPA Region 6 Telephone: 214-665-6597 Last EDR Contact: 01/26/2015 Next Scheduled EDR Contact: 05/11/2015 Data Release Frequency: Varies	
INDIAN LUST R7: Leaking Underground Storage Tanks on Indian Land LUSTs on Indian land in Iowa, Kansas, and Nebraska		
Date of Government Version: 03/30/2015 Date Data Arrived at EDR: 04/28/2015 Date Made Active in Reports: 06/22/2015 Number of Days to Update: 55	Source: EPA Region 7 Telephone: 913-551-7003 Last EDR Contact: 04/27/2015 Next Scheduled EDR Contact: 08/10/2015 Data Release Frequency: Varies	
INDIAN LUST R8: Leaking Underground Storage Tanks on Indian Land LUSTs on Indian land in Colorado, Montana, North Dakota, South Dakota, Utah and Wyoming.		
Date of Government Version: 04/30/2015 Date Data Arrived at EDR: 05/05/2015 Date Made Active in Reports: 06/22/2015 Number of Days to Update: 48	Source: EPA Region 8 Telephone: 303-312-6271 Last EDR Contact: 04/27/2015 Next Scheduled EDR Contact: 08/10/2015 Data Release Frequency: Quarterly	

INDIAN LUST R9: Leaking Underground Storage Tanks on Indian Land LUSTs on Indian land in Arizona, California, New Mexico and Nevada		
Date of Government Version: 01/08/2015 Date Data Arrived at EDR: 01/08/2015 Date Made Active in Reports: 02/09/2015 Number of Days to Update: 32	Source: Environmental Protection Agency Telephone: 415-972-3372 Last EDR Contact: 01/08/2015 Next Scheduled EDR Contact: 05/11/2015 Data Release Frequency: Quarterly	
INDIAN LUST R10: Leaking Underground Storage Tanks on Indian Land LUSTs on Indian land in Alaska, Idaho, Oregon and Washington.		
Date of Government Version: 02/03/2015 Date Data Arrived at EDR: 02/12/2015 Date Made Active in Reports: 03/13/2015 Number of Days to Update: 29	Source: EPA Region 10 Telephone: 206-553-2857 Last EDR Contact: 04/27/2015 Next Scheduled EDR Contact: 08/10/2015 Data Release Frequency: Quarterly	
State and tribal registered storage tank lists		
UST: Active UST Facilities Active UST facilities gathered from the local re	egulatory agencies	
Date of Government Version: 03/13/2015 Date Data Arrived at EDR: 03/18/2015 Date Made Active in Reports: 03/26/2015 Number of Days to Update: 8	Source: SWRCB Telephone: 916-341-5851 Last EDR Contact: 06/17/2015 Next Scheduled EDR Contact: 09/28/2015 Data Release Frequency: Semi-Annually	
AST: Aboveground Petroleum Storage Tank Facilities A listing of aboveground storage tank petroleum storage tank locations.		
Date of Government Version: 08/01/2009 Date Data Arrived at EDR: 09/10/2009 Date Made Active in Reports: 10/01/2009 Number of Days to Update: 21	Source: California Environmental Protection Agency Telephone: 916-327-5092 Last EDR Contact: 06/22/2015 Next Scheduled EDR Contact: 10/12/2015 Data Release Frequency: Quarterly	
INDIAN UST R8: Underground Storage Tanks on Indian Land The Indian Underground Storage Tank (UST) database provides information about underground storage tanks on Indian land in EPA Region 8 (Colorado, Montana, North Dakota, South Dakota, Utah, Wyoming and 27 Tribal Nations).		
Date of Government Version: 04/30/2015 Date Data Arrived at EDR: 05/05/2015 Date Made Active in Reports: 06/22/2015 Number of Days to Update: 48	Source: EPA Region 8 Telephone: 303-312-6137 Last EDR Contact: 04/27/2015 Next Scheduled EDR Contact: 08/10/2015 Data Release Frequency: Quarterly	
INDIAN UST R1: Underground Storage Tanks on Indian Land The Indian Underground Storage Tank (UST) database provides information about underground storage tanks on Indian land in EPA Region 1 (Connecticut, Maine, Massachusetts, New Hampshire, Rhode Island, Vermont and ten Tribal		

Date of Government Version: 02/03/2015 Date Data Arrived at EDR: 04/30/2015 Date Made Active in Reports: 06/22/2015 Number of Days to Update: 53

Nations).

Source: EPA, Region 1 Telephone: 617-918-1313 Last EDR Contact: 04/28/2015 Next Scheduled EDR Contact: 08/10/2015 Data Release Frequency: Varies

## INDIAN UST R4: Underground Storage Tanks on Indian Land

The Indian Underground Storage Tank (UST) database provides information about underground storage tanks on Indian land in EPA Region 4 (Alabama, Florida, Georgia, Kentucky, Mississippi, North Carolina, South Carolina, Tennessee and Tribal Nations)

Date of Government Version: 09/30/2014	Source: EPA Region 4
Date Data Arrived at EDR: 03/03/2015	Telephone: 404-562-9424
Date Made Active in Reports: 03/13/2015	Last EDR Contact: 04/27/2015
Number of Days to Update: 10	Next Scheduled EDR Contact: 08/10/2015
	Data Release Frequency: Semi-Annually

#### INDIAN UST R5: Underground Storage Tanks on Indian Land

The Indian Underground Storage Tank (UST) database provides information about underground storage tanks on Indian land in EPA Region 5 (Michigan, Minnesota and Wisconsin and Tribal Nations).

Date of Government Version: 04/30/2015	Source: EPA Region 5
Date Data Arrived at EDR: 05/26/2015	Telephone: 312-886-6136
Date Made Active in Reports: 06/22/2015	Last EDR Contact: 04/27/2015
Number of Days to Update: 27	Next Scheduled EDR Contact: 08/10/2015
	Data Release Frequency: Varies

#### INDIAN UST R10: Underground Storage Tanks on Indian Land

The Indian Underground Storage Tank (UST) database provides information about underground storage tanks on Indian land in EPA Region 10 (Alaska, Idaho, Oregon, Washington, and Tribal Nations).

Date of Government Version: 05/06/2015	Source: EPA Region 10
Date Data Arrived at EDR: 05/19/2015	Telephone: 206-553-2857
Date Made Active in Reports: 06/22/2015	Last EDR Contact: 04/27/2015
Number of Days to Update: 34	Next Scheduled EDR Contact: 08/10/2015
	Data Release Frequency: Quarterly

### INDIAN UST R9: Underground Storage Tanks on Indian Land

The Indian Underground Storage Tank (UST) database provides information about underground storage tanks on Indian land in EPA Region 9 (Arizona, California, Hawaii, Nevada, the Pacific Islands, and Tribal Nations).

Date of Government Version: 12/14/2014 Date Data Arrived at EDR: 02/13/2015 Date Made Active in Reports: 03/13/2015 Number of Days to Update: 28 Source: EPA Region 9 Telephone: 415-972-3368 Last EDR Contact: 01/26/2015 Next Scheduled EDR Contact: 05/11/2015 Data Release Frequency: Quarterly

## INDIAN UST R7: Underground Storage Tanks on Indian Land

The Indian Underground Storage Tank (UST) database provides information about underground storage tanks on Indian land in EPA Region 7 (Iowa, Kansas, Missouri, Nebraska, and 9 Tribal Nations).

Date of Government Version: 09/23/2014	Source: EPA Region 7
Date Data Arrived at EDR: 11/25/2014	Telephone: 913-551-7003
Date Made Active in Reports: 01/29/2015	Last EDR Contact: 04/27/2015
Number of Days to Update: 65	Next Scheduled EDR Contact: 08/10/2015
	Data Release Frequency: Varies

#### INDIAN UST R6: Underground Storage Tanks on Indian Land

The Indian Underground Storage Tank (UST) database provides information about underground storage tanks on Indian land in EPA Region 6 (Louisiana, Arkansas, Oklahoma, New Mexico, Texas and 65 Tribes).

S
Те
La
N

Source: EPA Region 6 Telephone: 214-665-7591 Last EDR Contact: 01/26/2015 Next Scheduled EDR Contact: 05/11/2015 Data Release Frequency: Semi-Annually

## FEMA UST: Underground Storage Tank Listing A listing of all FEMA owned underground storage tanks.

Date of Government Version: 01/01/2010	Source: FEMA
Date Data Arrived at EDR: 02/16/2010	Telephone: 202-646-5797
Date Made Active in Reports: 04/12/2010	Last EDR Contact: 04/13/2015
Number of Days to Update: 55	Next Scheduled EDR Contact: 07/27/2015
	Data Release Frequency: Varies

#### State and tribal voluntary cleanup sites

#### VCP: Voluntary Cleanup Program Properties

Contains low threat level properties with either confirmed or unconfirmed releases and the project proponents have request that DTSC oversee investigation and/or cleanup activities and have agreed to provide coverage for DTSC's costs.

Date of Government Version: 05/04/2015 Date Data Arrived at EDR: 05/05/2015 Date Made Active in Reports: 05/14/2015 Number of Days to Update: 9

Source: Department of Toxic Substances Control Telephone: 916-323-3400 Last EDR Contact: 05/05/2015 Next Scheduled EDR Contact: 08/17/2015 Data Release Frequency: Quarterly

INDIAN VCP R1: Voluntary Cleanup Priority Listing

A listing of voluntary cleanup priority sites located on Indian Land located in Region 1.

Date of Government Version: 09/29/2014	Source: EPA, Region 1
Date Data Arrived at EDR: 10/01/2014	Telephone: 617-918-1102
Date Made Active in Reports: 11/06/2014	Last EDR Contact: 04/02/2015
Number of Days to Update: 36	Next Scheduled EDR Contact: 07/13/2015
	Data Release Frequency: Varies

#### INDIAN VCP R7: Voluntary Cleanup Priority Lisitng

A listing of voluntary cleanup priority sites located on Indian Land located in Region 7.

Date of Government Version: 03/20/2008	Source: EPA, Region 7
Date Data Arrived at EDR: 04/22/2008	Telephone: 913-551-7365
Date Made Active in Reports: 05/19/2008	Last EDR Contact: 04/20/2009
Number of Days to Update: 27	Next Scheduled EDR Contact: 07/20/2009
	Data Release Frequency: Varies

#### ADDITIONAL ENVIRONMENTAL RECORDS

#### Local Brownfield lists

US BROWNFIELDS: A Listing of Brownfields Sites

Brownfields are real property, the expansion, redevelopment, or reuse of which may be complicated by the presence or potential presence of a hazardous substance, pollutant, or contaminant. Cleaning up and reinvesting in these properties takes development pressures off of undeveloped, open land, and both improves and protects the environment. Assessment, Cleanup and Redevelopment Exchange System (ACRES) stores information reported by EPA Brownfields grant recipients on brownfields properties assessed or cleaned up with grant funding as well as information on Targeted Brownfields Assessments performed by EPA Regions. A listing of ACRES Brownfield sites is obtained from Cleanups in My Community. Cleanups in My Community provides information on Brownfields properties for which information is reported back to EPA, as well as areas served by Brownfields grant programs.

Date of Government Version: 03/23/2015 Date Data Arrived at EDR: 03/24/2015 Date Made Active in Reports: 06/02/2015 Number of Days to Update: 70

Source: Environmental Protection Agency Telephone: 202-566-2777 Last EDR Contact: 03/24/2015 Next Scheduled EDR Contact: 07/06/2015 Data Release Frequency: Semi-Annually

Local Lists of Landfill / Solid Waste Disposal Sites

	ODI: Open Dump Inventory An open dump is defined as a disposal facility Subtitle D Criteria.	that does not comply with one or more of the Part 257 or Part 258
	Date of Government Version: 06/30/1985 Date Data Arrived at EDR: 08/09/2004 Date Made Active in Reports: 09/17/2004 Number of Days to Update: 39	Source: Environmental Protection Agency Telephone: 800-424-9346 Last EDR Contact: 06/09/2004 Next Scheduled EDR Contact: N/A Data Release Frequency: No Update Planned
DEBRIS REGION 9: Torres Martinez Reservation Illegal Dump Site Locations A listing of illegal dump sites location on the Torres Martinez Indian Reservation located in eastern Riversic County and northern Imperial County, California.		orres Martinez Indian Reservation located in eastern Riverside
	Date of Government Version: 01/12/2009 Date Data Arrived at EDR: 05/07/2009 Date Made Active in Reports: 09/21/2009 Number of Days to Update: 137	Source: EPA, Region 9 Telephone: 415-947-4219 Last EDR Contact: 04/23/2015 Next Scheduled EDR Contact: 08/10/2015 Data Release Frequency: No Update Planned
	SWRCY: Recycler Database A listing of recycling facilities in California.	
	Date of Government Version: 03/16/2015 Date Data Arrived at EDR: 03/18/2015 Date Made Active in Reports: 03/26/2015 Number of Days to Update: 8	Source: Department of Conservation Telephone: 916-323-3836 Last EDR Contact: 06/17/2015 Next Scheduled EDR Contact: 09/28/2015 Data Release Frequency: Quarterly
	HAULERS: Registered Waste Tire Haulers Listing A listing of registered waste tire haulers.	
	Date of Government Version: 05/26/2015 Date Data Arrived at EDR: 05/28/2015 Date Made Active in Reports: 06/05/2015 Number of Days to Update: 8	Source: Integrated Waste Management Board Telephone: 916-341-6422 Last EDR Contact: 05/18/2015 Next Scheduled EDR Contact: 08/31/2015 Data Release Frequency: Varies
	INDIAN ODI: Report on the Status of Open Dumps Location of open dumps on Indian land.	on Indian Lands
		October Frederic Andrews

Source: Environmental Protection Agency
Telephone: 703-308-8245
Last EDR Contact: 05/01/2015
Next Scheduled EDR Contact: 08/17/2015
Data Release Frequency: Varies

#### WMUDS/SWAT: Waste Management Unit Database

ODI: Open Dump Inventory

Waste Management Unit Database System. WMUDS is used by the State Water Resources Control Board staff and the Regional Water Quality Control Boards for program tracking and inventory of waste management units. WMUDS is composed of the following databases: Facility Information, Scheduled Inspections Information, Waste Management Unit Information, SWAT Program Information, SWAT Report Summary Information, SWAT Report Summary Data, Chapter 15 (formerly Subchapter 15) Information, Chapter 15 Monitoring Parameters, TPCA Program Information, RCRA Program Information, Closure Information, and Interested Parties Information.

Date of Government Version: 04/01/2000 Date Data Arrived at EDR: 04/10/2000 Date Made Active in Reports: 05/10/2000 Number of Days to Update: 30 Source: State Water Resources Control Board Telephone: 916-227-4448 Last EDR Contact: 05/06/2015 Next Scheduled EDR Contact: 08/24/2015 Data Release Frequency: No Update Planned

#### Local Lists of Hazardous waste / Contaminated Sites

#### US CDL: Clandestine Drug Labs

A listing of clandestine drug lab locations. The U.S. Department of Justice ("the Department") provides this web site as a public service. It contains addresses of some locations where law enforcement agencies reported they found chemicals or other items that indicated the presence of either clandestine drug laboratories or dumpsites. In most cases, the source of the entries is not the Department, and the Department has not verified the entry and does not guarantee its accuracy. Members of the public must verify the accuracy of all entries by, for example, contacting local law enforcement and local health departments.

Date of Government Version: 02/25/2015	Source: Drug Enforcement Administration
Date Data Arrived at EDR: 03/10/2015	Telephone: 202-307-1000
Date Made Active in Reports: 03/25/2015	Last EDR Contact: 05/29/2015
Number of Days to Update: 15	Next Scheduled EDR Contact: 09/14/2015
	Data Release Frequency: Quarterly

#### HIST CAL-SITES: Calsites Database

The Calsites database contains potential or confirmed hazardous substance release properties. In 1996, California EPA reevaluated and significantly reduced the number of sites in the Calsites database. No longer updated by the state agency. It has been replaced by ENVIROSTOR.

Date of Government Version: 08/08/2005 Date Data Arrived at EDR: 08/03/2006 Date Made Active in Reports: 08/24/2006 Number of Days to Update: 21

Source: Department of Toxic Substance Control Telephone: 916-323-3400 Last EDR Contact: 02/23/2009 Next Scheduled EDR Contact: 05/25/2009 Data Release Frequency: No Update Planned

## SCH: School Property Evaluation Program

This category contains proposed and existing school sites that are being evaluated by DTSC for possible hazardous materials contamination. In some cases, these properties may be listed in the CalSites category depending on the level of threat to public health and safety or the environment they pose.

Date of Government Version: 05/04/2015 Date Data Arrived at EDR: 05/05/2015 Date Made Active in Reports: 05/14/2015 Number of Days to Update: 9

Source: Department of Toxic Substances Control Telephone: 916-323-3400 Last EDR Contact: 05/05/2015 Next Scheduled EDR Contact: 08/17/2015 Data Release Frequency: Quarterly

#### TOXIC PITS: Toxic Pits Cleanup Act Sites

Toxic PITS Cleanup Act Sites. TOXIC PITS identifies sites suspected of containing hazardous substances where cleanup has not yet been completed.

Date of Government Version: 07/01/1995	Source: State Water Resources Control Board
Date Data Arrived at EDR: 08/30/1995	Telephone: 916-227-4364
Date Made Active in Reports: 09/26/1995	Last EDR Contact: 01/26/2009
Number of Days to Update: 27	Next Scheduled EDR Contact: 04/27/2009
	Data Release Frequency: No Update Planned

### CDL: Clandestine Drug Labs

A listing of drug lab locations. Listing of a location in this database does not indicate that any illegal drug lab materials were or were not present there, and does not constitute a determination that the location either requires or does not require additional cleanup work.

Date of Government Version: 12/31/2014 Date Data Arrived at EDR: 03/10/2015 Date Made Active in Reports: 03/18/2015 Number of Days to Update: 8

Source: Department of Toxic Substances Control Telephone: 916-255-6504 Last EDR Contact: 04/13/2015 Next Scheduled EDR Contact: 07/27/2015 Data Release Frequency: Varies

#### US HIST CDL: National Clandestine Laboratory Register

A listing of clandestine drug lab locations. The U.S. Department of Justice ("the Department") provides this web site as a public service. It contains addresses of some locations where law enforcement agencies reported they found chemicals or other items that indicated the presence of either clandestine drug laboratories or dumpsites. In most cases, the source of the entries is not the Department, and the Department has not verified the entry and does not guarantee its accuracy. Members of the public must verify the accuracy of all entries by, for example, contacting local law enforcement and local health departments.

Date of Government Version: 02/25/2015	Source: Drug Enforcement Administration
Date Data Arrived at EDR: 03/10/2015	Telephone: 202-307-1000
Date Made Active in Reports: 03/25/2015	Last EDR Contact: 05/29/2015
Number of Days to Update: 15	Next Scheduled EDR Contact: 09/14/2015
	Data Release Frequency: No Update Planned

#### Local Lists of Registered Storage Tanks

#### CA FID UST: Facility Inventory Database

The Facility Inventory Database (FID) contains a historical listing of active and inactive underground storage tank locations from the State Water Resource Control Board. Refer to local/county source for current data.

Date of Government Version: 10/31/1994	Source: California Environmental Protection Agency
Date Data Arrived at EDR: 09/05/1995	Telephone: 916-341-5851
Date Made Active in Reports: 09/29/1995	Last EDR Contact: 12/28/1998
Number of Days to Update: 24	Next Scheduled EDR Contact: N/A
	Data Release Frequency: No Update Planned

## UST MENDOCINO: Mendocino County UST Database

A listing of underground storage tank locations in Mendocino County.

Date of Government Version: 09/23/2009	Source: Department of Public Health
Date Data Arrived at EDR: 09/23/2009	Telephone: 707-463-4466
Date Made Active in Reports: 10/01/2009	Last EDR Contact: 06/01/2015
Number of Days to Update: 8	Next Scheduled EDR Contact: 09/14/2015
	Data Release Frequency: Annually

#### HIST UST: Hazardous Substance Storage Container Database

The Hazardous Substance Storage Container Database is a historical listing of UST sites. Refer to local/county source for current data.

Date of Government Version: 10/15/1990 Date Data Arrived at EDR: 01/25/1991 Date Made Active in Reports: 02/12/1991 Number of Days to Update: 18 Source: State Water Resources Control Board Telephone: 916-341-5851 Last EDR Contact: 07/26/2001 Next Scheduled EDR Contact: N/A Data Release Frequency: No Update Planned

#### SWEEPS UST: SWEEPS UST Listing

Statewide Environmental Evaluation and Planning System. This underground storage tank listing was updated and maintained by a company contacted by the SWRCB in the early 1990's. The listing is no longer updated or maintained. The local agency is the contact for more information on a site on the SWEEPS list.

Date of Government Version: 06/01/1994	Source: State Water Resources Control Board
Date Data Arrived at EDR: 07/07/2005	Telephone: N/A
Date Made Active in Reports: 08/11/2005	Last EDR Contact: 06/03/2005
Number of Days to Update: 35	Next Scheduled EDR Contact: N/A
	Data Release Frequency: No Update Planned

#### Local Land Records

LIENS 2: CERCLA Lien Information

A Federal CERCLA ('Superfund') lien can exist by operation of law at any site or property at which EPA has spent Superfund monies. These monies are spent to investigate and address releases and threatened releases of contamination. CERCLIS provides information as to the identity of these sites and properties.

Date of Government Version: 02/18/2014 Date Data Arrived at EDR: 03/18/2014 Date Made Active in Reports: 04/24/2014 Number of Days to Update: 37

Source: Environmental Protection Agency Telephone: 202-564-6023 Last EDR Contact: 04/27/2015 Next Scheduled EDR Contact: 08/10/2015 Data Release Frequency: Varies

LIENS: Environmental Liens Listing

A listing of property locations with environmental liens for California where DTSC is a lien holder.

Date of Government Version: 03/11/2015	Source: Department of Toxic Substances Control
Date Data Arrived at EDR: 03/13/2015	Telephone: 916-323-3400
Date Made Active in Reports: 03/24/2015	Last EDR Contact: 06/05/2015
Number of Days to Update: 11	Next Scheduled EDR Contact: 09/21/2015
	Data Release Frequency: Varies

#### DEED: Deed Restriction Listing

Site Mitigation and Brownfields Reuse Program Facility Sites with Deed Restrictions & Hazardous Waste Management Program Facility Sites with Deed / Land Use Restriction. The DTSC Site Mitigation and Brownfields Reuse Program (SMBRP) list includes sites cleaned up under the program's oversight and generally does not include current or former hazardous waste facilities that required a hazardous waste facility permit. The list represents deed restrictions that are active. Some sites have multiple deed restrictions. The DTSC Hazardous Waste Management Program (HWMP) has developed a list of current or former hazardous waste facilities that have a recorded land use restriction at the local county recorder's office. The land use restrictions on this list were required by the DTSC HWMP as a result of the presence of hazardous substances that remain on site after the facility (or part of the facility) has been closed or cleaned up. The types of land use restriction include deed notice, deed restriction, or a land use restriction that binds current and future owners.

Date of Government Version: 03/09/2015 Date Data Arrived at EDR: 03/10/2015 Date Made Active in Reports: 03/18/2015 Number of Days to Update: 8

Source: DTSC and SWRCB Telephone: 916-323-3400 Last EDR Contact: 06/09/2015 Next Scheduled EDR Contact: 09/21/2015 Data Release Frequency: Semi-Annually

#### Records of Emergency Release Reports

HMIRS: Hazardous Materials Information Reporting System Hazardous Materials Incident Report System. HMIRS contains hazardous material spill incidents reported to DOT.

Date of Government Version: 03/30/2015	Source: U.S. Department of Transportation
Date Data Arrived at EDR: 03/31/2015	Telephone: 202-366-4555
Date Made Active in Reports: 06/11/2015	Last EDR Contact: 03/31/2015
Number of Days to Update: 72	Next Scheduled EDR Contact: 07/13/2015
	Data Release Frequency: Annually

CHMIRS: California Hazardous Material Incident Report System California Hazardous Material Incident Reporting System. CHMIRS contains information on reported hazardous material incidents (accidental releases or spills).

Date of Government Version: 04/14/2015	
Date Data Arrived at EDR: 04/29/2015	
Date Made Active in Reports: 05/21/2015	
Number of Days to Update: 22	

Source: Office of Emergency Services Telephone: 916-845-8400 Last EDR Contact: 04/27/2015 Next Scheduled EDR Contact: 08/10/2015 Data Release Frequency: Varies

#### LDS: Land Disposal Sites Listing

The Land Disposal program regulates of waste discharge to land for treatment, storage and disposal in waste management units.

Date of Government Version: 03/13/2015	Source: State Water Qualilty Control Board
Date Data Arrived at EDR: 03/18/2015	Telephone: 866-480-1028
Date Made Active in Reports: 03/24/2015	Last EDR Contact: 06/17/2015
Number of Days to Update: 6	Next Scheduled EDR Contact: 09/28/2015
	Data Release Frequency: Quarterly

#### MCS: Military Cleanup Sites Listing

The State Water Resources Control Board and nine Regional Water Quality Control Boards partner with the Department of Defense (DoD) through the Defense and State Memorandum of Agreement (DSMOA) to oversee the investigation and remediation of water quality issues at military facilities.

Date of Government Version: 03/13/2015 Date Data Arrived at EDR: 03/18/2015 Date Made Active in Reports: 03/24/2015 Number of Days to Update: 6 Source: State Water Resources Control Board Telephone: 866-480-1028 Last EDR Contact: 06/17/2015 Next Scheduled EDR Contact: 09/28/2015 Data Release Frequency: Quarterly

#### SPILLS 90: SPILLS90 data from FirstSearch

Spills 90 includes those spill and release records available exclusively from FirstSearch databases. Typically, they may include chemical, oil and/or hazardous substance spills recorded after 1990. Duplicate records that are already included in EDR incident and release records are not included in Spills 90.

Date of Government Version: 06/06/2012Source: FinDate Data Arrived at EDR: 01/03/2013Telephone:Date Made Active in Reports: 02/22/2013Last EDR CNumber of Days to Update: 50Next Sched

Source: FirstSearch Telephone: N/A Last EDR Contact: 01/03/2013 Next Scheduled EDR Contact: N/A Data Release Frequency: No Update Planned

#### Other Ascertainable Records

## RCRA NonGen / NLR: RCRA - Non Generators / No Longer Regulated

RCRAInfo is EPA's comprehensive information system, providing access to data supporting the Resource Conservation and Recovery Act (RCRA) of 1976 and the Hazardous and Solid Waste Amendments (HSWA) of 1984. The database includes selective information on sites which generate, transport, store, treat and/or dispose of hazardous waste as defined by the Resource Conservation and Recovery Act (RCRA). Non-Generators do not presently generate hazardous waste.

Date of Government Version: 03/10/2015 Date Data Arrived at EDR: 03/31/2015 Date Made Active in Reports: 06/11/2015 Number of Days to Update: 72 Source: Environmental Protection Agency Telephone: (415) 495-8895 Last EDR Contact: 03/31/2015 Next Scheduled EDR Contact: 07/13/2015 Data Release Frequency: Varies

DOT OPS: Incident and Accident Data

Department of Transporation, Office of Pipeline Safety Incident and Accident data.

Date of Government Version: 07/31/2012 Date Data Arrived at EDR: 08/07/2012 Date Made Active in Reports: 09/18/2012 Number of Days to Update: 42 Source: Department of Transporation, Office of Pipeline Safety Telephone: 202-366-4595 Last EDR Contact: 05/05/2015 Next Scheduled EDR Contact: 08/17/2015 Data Release Frequency: Varies

## DOD: Department of Defense Sites

This data set consists of federally owned or administered lands, administered by the Department of Defense, that have any area equal to or greater than 640 acres of the United States, Puerto Rico, and the U.S. Virgin Islands.

Date of Government Version: 12/31/2005
Date Data Arrived at EDR: 11/10/2006
Date Made Active in Reports: 01/11/2007
Number of Days to Update: 62

Source: USGS Telephone: 888-275-8747 Last EDR Contact: 04/14/2015 Next Scheduled EDR Contact: 07/27/2015 Data Release Frequency: Semi-Annually

#### FUDS: Formerly Used Defense Sites

The listing includes locations of Formerly Used Defense Sites properties where the US Army Corps of Engineers is actively working or will take necessary cleanup actions.

Date of Government Version: 06/06/2014 Date Data Arrived at EDR: 09/10/2014 Date Made Active in Reports: 09/18/2014 Number of Days to Update: 8 Source: U.S. Army Corps of Engineers Telephone: 202-528-4285 Last EDR Contact: 06/12/2015 Next Scheduled EDR Contact: 09/21/2015 Data Release Frequency: Varies

CONSENT: Superfund (CERCLA) Consent Decrees

Major legal settlements that establish responsibility and standards for cleanup at NPL (Superfund) sites. Released periodically by United States District Courts after settlement by parties to litigation matters.

Date of Government Version: 12/31/2014	Source: Department of Justice, Consent Decree Library
Date Data Arrived at EDR: 04/17/2015	Telephone: Varies
Date Made Active in Reports: 06/02/2015	Last EDR Contact: 06/22/2015
Number of Days to Update: 46	Next Scheduled EDR Contact: 10/12/2015
	Data Release Frequency: Varies

ROD: Records Of Decision

Record of Decision. ROD documents mandate a permanent remedy at an NPL (Superfund) site containing technical and health information to aid in the cleanup.

Date of Government Version: 11/25/2013	Source: EPA
Date Data Arrived at EDR: 12/12/2013	Telephone: 703-416-0223
Date Made Active in Reports: 02/24/2014	Last EDR Contact: 06/12/2015
Number of Days to Update: 74	Next Scheduled EDR Contact: 09/21/2015
	Data Release Frequency: Annually

## UMTRA: Uranium Mill Tailings Sites

Uranium ore was mined by private companies for federal government use in national defense programs. When the mills shut down, large piles of the sand-like material (mill tailings) remain after uranium has been extracted from the ore. Levels of human exposure to radioactive materials from the piles are low; however, in some cases tailings were used as construction materials before the potential health hazards of the tailings were recognized.

Date of Government Version: 09/14/2010	Source: Department of Energy
Date Data Arrived at EDR: 10/07/2011	Telephone: 505-845-0011
Date Made Active in Reports: 03/01/2012	Last EDR Contact: 05/26/2015
Number of Days to Update: 146	Next Scheduled EDR Contact: 09/07/2015
	Data Release Frequency: Varies

US MINES: Mines Master Index File

Contains all mine identification numbers issued for mines active or opened since 1971. The data also includes violation information.

Date of Government Version: 12/30/2014 Date Data Arrived at EDR: 12/31/2014	Source: Department of Labor, Mine Safety and Health Administration Telephone: 303-231-5959
Date Made Active in Reports: 01/29/2015	Last EDR Contact: 06/03/2015
Number of Days to Update: 29	Next Scheduled EDR Contact: 09/14/2015
	Data Release Frequency: Semi-Annually

#### TRIS: Toxic Chemical Release Inventory System

Toxic Release Inventory System. TRIS identifies facilities which release toxic chemicals to the air, water and land in reportable quantities under SARA Title III Section 313.

Date of Government Version: 12/31/2013	
Date Data Arrived at EDR: 02/12/2015	
Date Made Active in Reports: 06/02/2015	
Number of Days to Update: 110	

Source: EPA Telephone: 202-566-0250 Last EDR Contact: 01/29/2015 Next Scheduled EDR Contact: 06/08/2015 Data Release Frequency: Annually

## TSCA: Toxic Substances Control Act

Toxic Substances Control Act. TSCA identifies manufacturers and importers of chemical substances included on the TSCA Chemical Substance Inventory list. It includes data on the production volume of these substances by plant site.

Date of Government Version: 12/31/2012 Date Data Arrived at EDR: 01/15/2015 Date Made Active in Reports: 01/29/2015 Number of Days to Update: 14 Source: EPA Telephone: 202-260-5521 Last EDR Contact: 03/27/2015 Next Scheduled EDR Contact: 07/06/2015 Data Release Frequency: Every 4 Years

FTTS: FIFRA/ TSCA Tracking System - FIFRA (Federal Insecticide, Fungicide, & Rodenticide Act)/TSCA (Toxic Substances Control Act) FTTS tracks administrative cases and pesticide enforcement actions and compliance activities related to FIFRA, TSCA and EPCRA (Emergency Planning and Community Right-to-Know Act). To maintain currency, EDR contacts the Agency on a quarterly basis.

Date of Government Version: 04/09/2009	Source: EPA/Office of Prevention, Pesticides and Toxic Substances
Date Data Arrived at EDR: 04/16/2009	Telephone: 202-566-1667
Date Made Active in Reports: 05/11/2009	Last EDR Contact: 05/20/2015
Number of Days to Update: 25	Next Scheduled EDR Contact: 09/07/2015
	Data Release Frequency: Quarterly

FTTS INSP: FIFRA/ TSCA Tracking System - FIFRA (Federal Insecticide, Fungicide, & Rodenticide Act)/TSCA (Toxic Substances Control Act) A listing of FIFRA/TSCA Tracking System (FTTS) inspections and enforcements.

Date of Government Version: 04/09/2009	Source: EPA
Date Data Arrived at EDR: 04/16/2009	Telephone: 202-566-1667
Date Made Active in Reports: 05/11/2009	Last EDR Contact: 05/20/2015
Number of Days to Update: 25	Next Scheduled EDR Contact: 09/07/2015
	Data Release Frequency: Quarterly

HIST FTTS: FIFRA/TSCA Tracking System Administrative Case Listing

A complete administrative case listing from the FIFRA/TSCA Tracking System (FTTS) for all ten EPA regions. The information was obtained from the National Compliance Database (NCDB). NCDB supports the implementation of FIFRA (Federal Insecticide, Fungicide, and Rodenticide Act) and TSCA (Toxic Substances Control Act). Some EPA regions are now closing out records. Because of that, and the fact that some EPA regions are not providing EPA Headquarters with updated records, it was decided to create a HIST FTTS database. It included records that may not be included in the newer FTTS database updates. This database is no longer updated.

Date of Government Version: 10/19/2006 Date Data Arrived at EDR: 03/01/2007 Date Made Active in Reports: 04/10/2007 Number of Days to Update: 40 Source: Environmental Protection Agency Telephone: 202-564-2501 Last EDR Contact: 12/17/2007 Next Scheduled EDR Contact: 03/17/2008 Data Release Frequency: No Update Planned

HIST FTTS INSP: FIFRA/TSCA Tracking System Inspection & Enforcement Case Listing

A complete inspection and enforcement case listing from the FIFRA/TSCA Tracking System (FTTS) for all ten EPA regions. The information was obtained from the National Compliance Database (NCDB). NCDB supports the implementation of FIFRA (Federal Insecticide, Fungicide, and Rodenticide Act) and TSCA (Toxic Substances Control Act). Some EPA regions are now closing out records. Because of that, and the fact that some EPA regions are not providing EPA Headquarters with updated records, it was decided to create a HIST FTTS database. It included records that may not be included in the newer FTTS database updates. This database is no longer updated.

Date of Government Version: 10/19/2006 Date Data Arrived at EDR: 03/01/2007 Date Made Active in Reports: 04/10/2007 Number of Days to Update: 40 Source: Environmental Protection Agency Telephone: 202-564-2501 Last EDR Contact: 12/17/2008 Next Scheduled EDR Contact: 03/17/2008 Data Release Frequency: No Update Planned

## SSTS: Section 7 Tracking Systems

Section 7 of the Federal Insecticide, Fungicide and Rodenticide Act, as amended (92 Stat. 829) requires all registered pesticide-producing establishments to submit a report to the Environmental Protection Agency by March 1st each year. Each establishment must report the types and amounts of pesticides, active ingredients and devices being produced, and those having been produced and sold or distributed in the past year.

Date of Government Version: 12/31/2009 Date Data Arrived at EDR: 12/10/2010 Date Made Active in Reports: 02/25/2011 Number of Days to Update: 77 Source: EPA Telephone: 202-564-4203 Last EDR Contact: 04/10/2015 Next Scheduled EDR Contact: 08/10/2015 Data Release Frequency: Annually

ICIS: Integrated Compliance Information System

The Integrated Compliance Information System (ICIS) supports the information needs of the national enforcement and compliance program as well as the unique needs of the National Pollutant Discharge Elimination System (NPDES) program.

Date of Government Version: 01/23/2015 Date Data Arrived at EDR: 02/06/2015 Date Made Active in Reports: 03/09/2015 Number of Days to Update: 31 Source: Environmental Protection Agency Telephone: 202-564-5088 Last EDR Contact: 04/09/2015 Next Scheduled EDR Contact: 07/27/2015 Data Release Frequency: Quarterly

## PADS: PCB Activity Database System

PCB Activity Database. PADS Identifies generators, transporters, commercial storers and/or brokers and disposers of PCB's who are required to notify the EPA of such activities.

Date of Government Version: 07/01/2014	Source: EPA
Date Data Arrived at EDR: 10/15/2014	Telephone: 202-566-0500
Date Made Active in Reports: 11/17/2014	Last EDR Contact: 04/17/2015
Number of Days to Update: 33	Next Scheduled EDR Contact: 07/27/2015
	Data Release Frequency: Annually

### MLTS: Material Licensing Tracking System

MLTS is maintained by the Nuclear Regulatory Commission and contains a list of approximately 8,100 sites which possess or use radioactive materials and which are subject to NRC licensing requirements. To maintain currency, EDR contacts the Agency on a quarterly basis.

Date of Government Version: 03/31/2015	Source: Nuclear Regulatory Commission
Date Data Arrived at EDR: 04/09/2015	Telephone: 301-415-7169
Date Made Active in Reports: 06/11/2015	Last EDR Contact: 06/04/2015
Number of Days to Update: 63	Next Scheduled EDR Contact: 09/21/2015
	Data Release Frequency: Quarterly

#### **RADINFO:** Radiation Information Database

The Radiation Information Database (RADINFO) contains information about facilities that are regulated by U.S. Environmental Protection Agency (EPA) regulations for radiation and radioactivity.

Date of Government Version: 04/07/2015	Source: Environmental Protection Agency
Date Data Arrived at EDR: 04/09/2015	Telephone: 202-343-9775
Date Made Active in Reports: 06/11/2015	Last EDR Contact: 04/09/2015
Number of Days to Update: 63	Next Scheduled EDR Contact: 07/20/2015
	Data Release Frequency: Quarterly

### FINDS: Facility Index System/Facility Registry System

Facility Index System. FINDS contains both facility information and 'pointers' to other sources that contain more detail. EDR includes the following FINDS databases in this report: PCS (Permit Compliance System), AIRS (Aerometric Information Retrieval System), DOCKET (Enforcement Docket used to manage and track information on civil judicial enforcement cases for all environmental statutes), FURS (Federal Underground Injection Control), C-DOCKET (Criminal Docket System used to track criminal enforcement actions for all environmental statutes), FFIS (Federal Facilities Information System), STATE (State Environmental Laws and Statutes), and PADS (PCB Activity Data System).

Date of Government Version: 01/18/2015 Date Data Arrived at EDR: 02/27/2015 Date Made Active in Reports: 03/25/2015 Number of Days to Update: 26 Source: EPA Telephone: (415) 947-8000 Last EDR Contact: 06/10/2015 Next Scheduled EDR Contact: 09/21/2015 Data Release Frequency: Quarterly

#### RAATS: RCRA Administrative Action Tracking System

RCRA Administration Action Tracking System. RAATS contains records based on enforcement actions issued under RCRA pertaining to major violators and includes administrative and civil actions brought by the EPA. For administration actions after September 30, 1995, data entry in the RAATS database was discontinued. EPA will retain a copy of the database for historical records. It was necessary to terminate RAATS because a decrease in agency resources made it impossible to continue to update the information contained in the database.

Date of Government Version: 04/17/1995 Date Data Arrived at EDR: 07/03/1995 Date Made Active in Reports: 08/07/1995 Number of Days to Update: 35 Source: EPA Telephone: 202-564-4104 Last EDR Contact: 06/02/2008 Next Scheduled EDR Contact: 09/01/2008 Data Release Frequency: No Update Planned

#### RMP: Risk Management Plans

When Congress passed the Clean Air Act Amendments of 1990, it required EPA to publish regulations and guidance for chemical accident prevention at facilities using extremely hazardous substances. The Risk Management Program Rule (RMP Rule) was written to implement Section 112(r) of these amendments. The rule, which built upon existing industry codes and standards, requires companies of all sizes that use certain flammable and toxic substances to develop a Risk Management Program, which includes a(n): Hazard assessment that details the potential effects of an accidental release, an accident history of the last five years, and an evaluation of worst-case and alternative accidental releases; Prevention program that includes safety precautions and maintenance, monitoring, and employee training measures; and Emergency response program that spells out emergency health care, employee training measures and procedures for informing the public and response agencies (e.g the fire department) should an accident occur.

Date of Government Version: 02/01/2015 Date Data Arrived at EDR: 02/13/2015 Date Made Active in Reports: 03/25/2015 Number of Days to Update: 40 Source: Environmental Protection Agency Telephone: 202-564-8600 Last EDR Contact: 04/27/2015 Next Scheduled EDR Contact: 08/10/2015 Data Release Frequency: Varies

#### BRS: Biennial Reporting System

The Biennial Reporting System is a national system administered by the EPA that collects data on the generation and management of hazardous waste. BRS captures detailed data from two groups: Large Quantity Generators (LQG) and Treatment, Storage, and Disposal Facilities.

Date of Government Version: 12/31/2011 Date Data Arrived at EDR: 02/26/2013 Date Made Active in Reports: 04/19/2013 Number of Days to Update: 52 Source: EPA/NTIS Telephone: 800-424-9346 Last EDR Contact: 05/29/2015 Next Scheduled EDR Contact: 09/07/2015 Data Release Frequency: Biennially

## CA BOND EXP. PLAN: Bond Expenditure Plan

Department of Health Services developed a site-specific expenditure plan as the basis for an appropriation of Hazardous Substance Cleanup Bond Act funds. It is not updated.

Date of Government Version: 01/01/1989 Date Data Arrived at EDR: 07/27/1994 Date Made Active in Reports: 08/02/1994 Number of Days to Update: 6 Source: Department of Health Services Telephone: 916-255-2118 Last EDR Contact: 05/31/1994 Next Scheduled EDR Contact: N/A Data Release Frequency: No Update Planned

#### UIC: UIC Listing

A listing of wells identified as underground injection wells, in the California Oil and Gas Wells database.

Date of Government Version: 11/19/2014Source: Deaprtment of ConservationDate Data Arrived at EDR: 12/15/2014Telephone: 916-445-2408Date Made Active in Reports: 01/29/2015Last EDR Contact: 06/19/2015Number of Days to Update: 45Next Scheduled EDR Contact: 09/28/2015Data Release Frequency: Varies

## NPDES: NPDES Permits Listing

A listing of NPDES permits, including stormwater.

Date of Government Version: 05/18/2015	Source: State Water Resources Control Board
Date Data Arrived at EDR: 05/20/2015	Telephone: 916-445-9379
Date Made Active in Reports: 06/11/2015	Last EDR Contact: 05/20/2015
Number of Days to Update: 22	Next Scheduled EDR Contact: 08/31/2015
· ·	Data Release Frequency: Quarterly

CORTESE: "Cortese" Hazardous Waste & Substances Sites List

The sites for the list are designated by the State Water Resource Control Board (LUST), the Integrated Waste Board (SWF/LS), and the Department of Toxic Substances Control (Cal-Sites).

Date of Government Version: 03/10/2015	Source: CAL EPA/Office of Emergency Information
Date Data Arrived at EDR: 03/31/2015	Telephone: 916-323-3400
Date Made Active in Reports: 04/10/2015	Last EDR Contact: 03/31/2015
Number of Days to Update: 10	Next Scheduled EDR Contact: 07/13/2015
	Data Release Frequency: Quarterly

## HIST CORTESE: Hazardous Waste & Substance Site List

The sites for the list are designated by the State Water Resource Control Board [LUST], the Integrated Waste Board [SWF/LS], and the Department of Toxic Substances Control [CALSITES]. This listing is no longer updated by the state agency.

Date of Government Version: 04/01/2001 Date Data Arrived at EDR: 01/22/2009 Date Made Active in Reports: 04/08/2009 Number of Days to Update: 76 Source: Department of Toxic Substances Control Telephone: 916-323-3400 Last EDR Contact: 01/22/2009 Next Scheduled EDR Contact: N/A Data Release Frequency: No Update Planned

## NOTIFY 65: Proposition 65 Records

Listings of all Proposition 65 incidents reported to counties by the State Water Resources Control Board and the Regional Water Quality Control Board. This database is no longer updated by the reporting agency.

Date of Government Version: 10/21/1993 Date Data Arrived at EDR: 11/01/1993 Date Made Active in Reports: 11/19/1993 Number of Days to Update: 18 Source: State Water Resources Control Board Telephone: 916-445-3846 Last EDR Contact: 06/17/2015 Next Scheduled EDR Contact: 10/05/2015 Data Release Frequency: No Update Planned

## **DRYCLEANERS:** Cleaner Facilities

A list of drycleaner related facilities that have EPA ID numbers. These are facilities with certain SIC codes: power laundries, family and commercial; garment pressing and cleaner's agents; linen supply; coin-operated laundries and cleaning; drycleaning plants, except rugs; carpet and upholster cleaning; industrial launderers; laundry and garment services.

Date of Government Version: 02/18/2015 Date Data Arrived at EDR: 02/20/2015 Date Made Active in Reports: 03/12/2015 Number of Days to Update: 20 Source: Department of Toxic Substance Control Telephone: 916-327-4498 Last EDR Contact: 06/05/2015 Next Scheduled EDR Contact: 09/21/2015 Data Release Frequency: Annually

## WIP: Well Investigation Program Case List

Well Investigation Program case in the San Gabriel and San Fernando Valley area.

Date of Government Version: 07/03/2009	Source: Los Angeles Water Quality Control Board
Date Data Arrived at EDR: 07/21/2009	Telephone: 213-576-6726
Date Made Active in Reports: 08/03/2009	Last EDR Contact: 06/22/2015
Number of Days to Update: 13	Next Scheduled EDR Contact: 10/12/2015
	Data Release Frequency: Varies

#### ENF: Enforcement Action Listing

A listing of Water Board Enforcement Actions. Formal is everything except Oral/Verbal Communication, Notice of Violation, Expedited Payment Letter, and Staff Enforcement Letter.

Date of Government Version: 04/30/201 Date Data Arrived at EDR: 05/01/2015 Date Made Active in Reports: 05/13/201 Number of Days to Update: 12	Telephone: 916-445-9379	
HAZNET: Facility and Manifest Data Facility and Manifest Data. The data is extracted from the copies of hazardous waste manifests received each year by the DTSC. The annual volume of manifests is typically 700,000 - 1,000,000 annually, representing approximately 350,000 - 500,000 shipments. Data are from the manifests submitted without correction, and therefore many contain some invalid values for data elements such as generator ID, TSD ID, waste category, and disposal method. This database begins with calendar year 1993.		
Date of Government Version: 12/31/201 Date Data Arrived at EDR: 10/15/2014 Date Made Active in Reports: 11/19/201 Number of Days to Update: 35	Telephone: 916-255-1136	
EMI: Emissions Inventory Data Toxics and criteria pollutant emissions d	ata collected by the ARB and local air pollution agencies.	
Date of Government Version: 12/31/201 Date Data Arrived at EDR: 03/25/2014 Date Made Active in Reports: 04/28/201 Number of Days to Update: 34	Telephone: 916-322-2990	
INDIAN RESERV: Indian Reservations This map layer portrays Indian administered lands of the United States that have any area equal to or greater than 640 acres.		
Date of Government Version: 12/31/200 Date Data Arrived at EDR: 12/08/2006 Date Made Active in Reports: 01/11/200 Number of Days to Update: 34	Telephone: 202-208-3710	

## SCRD DRYCLEANERS: State Coalition for Remediation of Drycleaners Listing

The State Coalition for Remediation of Drycleaners was established in 1998, with support from the U.S. EPA Office of Superfund Remediation and Technology Innovation. It is comprised of representatives of states with established drycleaner remediation programs. Currently the member states are Alabama, Connecticut, Florida, Illinois, Kansas, Minnesota, Missouri, North Carolina, Oregon, South Carolina, Tennessee, Texas, and Wisconsin.

Date of Government Version: 03/07/2011 Date Data Arrived at EDR: 03/09/2011 Date Made Active in Reports: 05/02/2011 Number of Days to Update: 54 Source: Environmental Protection Agency Telephone: 615-532-8599 Last EDR Contact: 05/21/2015 Next Scheduled EDR Contact: 08/31/2015 Data Release Frequency: Varies

Data Release Frequency: Semi-Annually

LEAD SMELTER 1: Lead Smelter Sites

A listing of former lead smelter site locations.

Date of Government Version: 11/25/2014 Date Data Arrived at EDR: 11/26/2014 Date Made Active in Reports: 01/29/2015 Number of Days to Update: 64 Source: Environmental Protection Agency Telephone: 703-603-8787 Last EDR Contact: 04/10/2015 Next Scheduled EDR Contact: 07/20/2015 Data Release Frequency: Varies

#### EPA WATCH LIST: EPA WATCH LIST

EPA maintains a "Watch List" to facilitate dialogue between EPA, state and local environmental agencies on enforcement matters relating to facilities with alleged violations identified as either significant or high priority. Being on the Watch List does not mean that the facility has actually violated the law only that an investigation by EPA or a state or local environmental agency has led those organizations to allege that an unproven violation has in fact occurred. Being on the Watch List does not represent a higher level of concern regarding the alleged violations that were detected, but instead indicates cases requiring additional dialogue between EPA, state and local agencies - primarily because of the length of time the alleged violation has gone unaddressed or unresolved.

Date of Government Version: 08/30/2013 Date Data Arrived at EDR: 03/21/2014	Source: Environmental Protection Agency Telephone: 617-520-3000
Date Made Active in Reports: 06/17/2014	Last EDR Contact: 05/07/2015
Number of Days to Update: 88	Next Scheduled EDR Contact: 08/24/2015 Data Release Frequency: Quarterly

### HWP: EnviroStor Permitted Facilities Listing

Detailed information on permitted hazardous waste facilities and corrective action ("cleanups") tracked in EnviroStor.

Date of Government Version: 05/26/2015	Source: Department of Toxic Substances Control
Date Data Arrived at EDR: 05/28/2015	Telephone: 916-323-3400
Date Made Active in Reports: 06/05/2015	Last EDR Contact: 05/28/2015
Number of Days to Update: 8	Next Scheduled EDR Contact: 09/07/2015
	Data Release Frequency: Quarterly

## HWT: Registered Hazardous Waste Transporter Database

A listing of hazardous waste transporters. In California, unless specifically exempted, it is unlawful for any person to transport hazardous wastes unless the person holds a valid registration issued by DTSC. A hazardous waste transporter registration is valid for one year and is assigned a unique registration number.

Date of Government Version: 04/13/2015 Date Data Arrived at EDR: 04/15/2015 Date Made Active in Reports: 04/23/2015 Number of Days to Update: 8 Source: Department of Toxic Substances Control Telephone: 916-440-7145 Last EDR Contact: 04/15/2015 Next Scheduled EDR Contact: 07/27/2015 Data Release Frequency: Quarterly

## COAL ASH DOE: Steam-Electric Plant Operation Data A listing of power plants that store ash in surface ponds.

Date of Government Version: 12/31/2005	Source: Department of Energy
Date Data Arrived at EDR: 08/07/2009	Telephone: 202-586-8719
Date Made Active in Reports: 10/22/2009	Last EDR Contact: 04/15/2015
Number of Days to Update: 76	Next Scheduled EDR Contact: 07/27/2015
	Data Release Frequency: Varies

## MWMP: Medical Waste Management Program Listing

The Medical Waste Management Program (MWMP) ensures the proper handling and disposal of medical waste by permitting and inspecting medical waste Offsite Treatment Facilities (PDF) and Transfer Stations (PDF) throughout the state. MWMP also oversees all Medical Waste Transporters.

Date of Government Version: 01/16/2015	Source: Department of Public Health
Date Data Arrived at EDR: 03/10/2015	Telephone: 916-558-1784
Date Made Active in Reports: 03/18/2015	Last EDR Contact: 06/09/2015
Number of Days to Update: 8	Next Scheduled EDR Contact: 09/21/2015
	Data Release Frequency: Varies

## COAL ASH EPA: Coal Combustion Residues Surface Impoundments List

A listing of coal combustion residues surface impoundments with high hazard potential ratings.

Date of Government Version: 07/01/2014 Date Data Arrived at EDR: 09/10/2014 Date Made Active in Reports: 10/20/2014 Number of Days to Update: 40 Source: Environmental Protection Agency Telephone: N/A Last EDR Contact: 06/12/2015 Next Scheduled EDR Contact: 09/21/2015 Data Release Frequency: Varies

#### PRP: Potentially Responsible Parties A listing of verified Potentially Responsible Parties Date of Government Version: 10/25/2013 Source: EPA Date Data Arrived at EDR: 10/17/2014 Telephone: 202-564-6023 Date Made Active in Reports: 10/20/2014 Last EDR Contact: 05/14/2015 Number of Days to Update: 3 Next Scheduled EDR Contact: 08/24/2015 Data Release Frequency: Quarterly PROC: Certified Processors Database A listing of certified processors Date of Government Version: 03/16/2015 Source: Department of Conservation Date Data Arrived at EDR: 03/18/2015 Telephone: 916-323-3836 Last EDR Contact: 06/17/2015 Date Made Active in Reports: 03/24/2015 Number of Days to Update: 6 Next Scheduled EDR Contact: 09/28/2015 Data Release Frequency: Quarterly PCB TRANSFORMER: PCB Transformer Registration Database The database of PCB transformer registrations that includes all PCB registration submittals. Date of Government Version: 02/01/2011 Source: Environmental Protection Agency Date Data Arrived at EDR: 10/19/2011 Telephone: 202-566-0517 Date Made Active in Reports: 01/10/2012 Last EDR Contact: 05/01/2015 Number of Days to Update: 83 Next Scheduled EDR Contact: 08/10/2015 Data Release Frequency: Varies Financial Assurance 1: Financial Assurance Information Listing Financial Assurance information Date of Government Version: 04/30/2015 Source: Department of Toxic Substances Control Date Data Arrived at EDR: 05/01/2015 Telephone: 916-255-3628 Date Made Active in Reports: 05/13/2015 Last EDR Contact: 04/27/2015 Number of Days to Update: 12 Next Scheduled EDR Contact: 08/10/2015 Data Release Frequency: Varies Financial Assurance 2: Financial Assurance Information Listing A listing of financial assurance information for solid waste facilities. Financial assurance is intended to ensure that resources are available to pay for the cost of closure, post-closure care, and corrective measures if the owner or operator of a regulated facility is unable or unwilling to pay. Date of Government Version: 05/18/2015 Source: California Integrated Waste Management Board Telephone: 916-341-6066 Date Data Arrived at EDR: 05/22/2015 Date Made Active in Reports: 06/05/2015 Last EDR Contact: 05/18/2015 Number of Days to Update: 14 Next Scheduled EDR Contact: 08/31/2015 Data Release Frequency: Varies US FIN ASSUR: Financial Assurance Information All owners and operators of facilities that treat, store, or dispose of hazardous waste are required to provide proof that they will have sufficient funds to pay for the clean up, closure, and post-closure care of their facilities. Date of Government Version: 03/09/2015 Source: Environmental Protection Agency Date Data Arrived at EDR: 03/10/2015 Telephone: 202-566-1917 Date Made Active in Reports: 03/25/2015 Last EDR Contact: 05/14/2015 Number of Days to Update: 15 Next Scheduled EDR Contact: 08/31/2015

Data Release Frequency: Quarterly

US AIRS MINOR: Air Facility System Data A listing of minor source facilities.

Date of Government Version: 10/16/2014 Date Data Arrived at EDR: 10/31/2014 Date Made Active in Reports: 11/17/2014 Number of Days to Update: 17 Source: EPA Telephone: 202-564-2496 Last EDR Contact: 06/22/2015 Next Scheduled EDR Contact: 10/22/2015 Data Release Frequency: Annually

### US AIRS (AFS): Aerometric Information Retrieval System Facility Subsystem (AFS)

The database is a sub-system of Aerometric Information Retrieval System (AIRS). AFS contains compliance data on air pollution point sources regulated by the U.S. EPA and/or state and local air regulatory agencies. This information comes from source reports by various stationary sources of air pollution, such as electric power plants, steel mills, factories, and universities, and provides information about the air pollutants they produce. Action, air program, air program pollutant, and general level plant data. It is used to track emissions and compliance data from industrial plants.

Date of Government Version: 10/16/2014	Source: EPA
Date Data Arrived at EDR: 10/31/2014	Telephone: 202-564-2496
Date Made Active in Reports: 11/17/2014	Last EDR Contact: 06/22/2015
Number of Days to Update: 17	Next Scheduled EDR Contact: 10/05/2015
	Data Release Frequency: Annually

WDS: Waste Discharge System

Sites which have been issued waste discharge requirements.

Date of Government Version: 06/19/2007	Source: State Water Resources Control Board
Date Data Arrived at EDR: 06/20/2007	Telephone: 916-341-5227
Date Made Active in Reports: 06/29/2007	Last EDR Contact: 05/20/2015
Number of Days to Update: 9	Next Scheduled EDR Contact: 09/07/2015
	Data Release Frequency: Quarterly

### FEDLAND: Federal and Indian Lands

Federally and Indian administrated lands of the United States. Lands included are administrated by: Army Corps of Engineers, Bureau of Reclamation, National Wild and Scenic River, National Wildlife Refuge, Public Domain Land, Wilderness, Wilderness Study Area, Wildlife Management Area, Bureau of Indian Affairs, Bureau of Land Management, Department of Justice, Forest Service, Fish and Wildlife Service, National Park Service.

Date of Government Version: 12/31/2005 Date Data Arrived at EDR: 02/06/2006 Date Made Active in Reports: 01/11/2007 Number of Days to Update: 339 Source: U.S. Geological Survey Telephone: 888-275-8747 Last EDR Contact: 04/14/2015 Next Scheduled EDR Contact: 07/27/2015 Data Release Frequency: N/A

#### LEAD SMELTER 2: Lead Smelter Sites

A list of several hundred sites in the U.S. where secondary lead smelting was done from 1931and 1964. These sites may pose a threat to public health through ingestion or inhalation of contaminated soil or dust

Date of Government Version: 04/05/2001 Date Data Arrived at EDR: 10/27/2010 Date Made Active in Reports: 12/02/2010 Number of Days to Update: 36 Source: American Journal of Public Health Telephone: 703-305-6451 Last EDR Contact: 12/02/2009 Next Scheduled EDR Contact: N/A Data Release Frequency: No Update Planned

## 2020 COR ACTION: 2020 Corrective Action Program List

The EPA has set ambitious goals for the RCRA Corrective Action program by creating the 2020 Corrective Action Universe. This RCRA cleanup baseline includes facilities expected to need corrective action. The 2020 universe contains a wide variety of sites. Some properties are heavily contaminated while others were contaminated but have since been cleaned up. Still others have not been fully investigated yet, and may require little or no remediation. Inclusion in the 2020 Universe does not necessarily imply failure on the part of a facility to meet its RCRA obligations.

Date of Government Version: 04/22/2013 Date Data Arrived at EDR: 03/03/2015 Date Made Active in Reports: 03/09/2015 Number of Days to Update: 6 Source: Environmental Protection Agency Telephone: 703-308-4044 Last EDR Contact: 05/14/2015 Next Scheduled EDR Contact: 08/24/2015 Data Release Frequency: Varies

## EDR HIGH RISK HISTORICAL RECORDS

#### EDR Exclusive Records

EDR MGP: EDR Proprietary Manufactured Gas Plants

The EDR Proprietary Manufactured Gas Plant Database includes records of coal gas plants (manufactured gas plants) compiled by EDR's researchers. Manufactured gas sites were used in the United States from the 1800's to 1950's to produce a gas that could be distributed and used as fuel. These plants used whale oil, rosin, coal, or a mixture of coal, oil, and water that also produced a significant amount of waste. Many of the byproducts of the gas production, such as coal tar (oily waste containing volatile and non-volatile chemicals), sludges, oils and other compounds are potentially hazardous to human health and the environment. The byproduct from this process was frequently disposed of directly at the plant site and can remain or spread slowly, serving as a continuous source of soil and groundwater contamination.

Date of Government Version: N/A Date Data Arrived at EDR: N/A Date Made Active in Reports: N/A Number of Days to Update: N/A Source: EDR, Inc. Telephone: N/A Last EDR Contact: N/A Next Scheduled EDR Contact: N/A Data Release Frequency: No Update Planned

### EDR US Hist Auto Stat: EDR Exclusive Historic Gas Stations

EDR has searched selected national collections of business directories and has collected listings of potential gas station/filling station/service station sites that were available to EDR researchers. EDR's review was limited to those categories of sources that might, in EDR's opinion, include gas station/filling station/service station establishments. The categories reviewed included, but were not limited to gas, gas station, gasoline station, filling station, auto, automobile repair, auto service station, service station, etc. This database falls within a category of information EDR classifies as "High Risk Historical Records", or HRHR. EDR's HRHR effort presents unique and sometimes proprietary data about past sites and operations that typically create environmental concerns, but may not show up in current government records searches.

Date of Government Version: N/A Date Data Arrived at EDR: N/A Date Made Active in Reports: N/A Number of Days to Update: N/A Source: EDR, Inc. Telephone: N/A Last EDR Contact: N/A Next Scheduled EDR Contact: N/A Data Release Frequency: Varies

### EDR US Hist Cleaners: EDR Exclusive Historic Dry Cleaners

EDR has searched selected national collections of business directories and has collected listings of potential dry cleaner sites that were available to EDR researchers. EDR's review was limited to those categories of sources that might, in EDR's opinion, include dry cleaning establishments. The categories reviewed included, but were not limited to dry cleaners, cleaners, laundry, laundromat, cleaning/laundry, wash & dry etc. This database falls within a category of information EDR classifies as "High Risk Historical Records", or HRHR. EDR's HRHR effort presents unique and sometimes proprietary data about past sites and operations that typically create environmental concerns, but may not show up in current government records searches.

Date of Government Version: N/A Date Data Arrived at EDR: N/A Date Made Active in Reports: N/A Number of Days to Update: N/A Source: EDR, Inc. Telephone: N/A Last EDR Contact: N/A Next Scheduled EDR Contact: N/A Data Release Frequency: Varies

## EDR RECOVERED GOVERNMENT ARCHIVES

## Exclusive Recovered Govt. Archives

RGA LF: Recovered Government Archive Solid Waste Facilities List

The EDR Recovered Government Archive Landfill database provides a list of landfills derived from historical databases and includes many records that no longer appear in current government lists. Compiled from Records formerly available from the Department of Resources Recycling and Recovery in California.

Date of Government Version: N/A Date Data Arrived at EDR: 07/01/2013 Date Made Active in Reports: 01/13/2014 Number of Days to Update: 196 Source: Department of Resources Recycling and Recovery Telephone: N/A Last EDR Contact: 06/01/2012 Next Scheduled EDR Contact: N/A Data Release Frequency: Varies

RGA LUST: Recovered Government Archive Leaking Underground Storage Tank

The EDR Recovered Government Archive Leaking Underground Storage Tank database provides a list of LUST incidents derived from historical databases and includes many records that no longer appear in current government lists. Compiled from Records formerly available from the State Water Resources Control Board in California.

Date of Government Version: N/A Date Data Arrived at EDR: 07/01/2013 Date Made Active in Reports: 12/30/2013 Number of Days to Update: 182 Source: State Water Resources Control Board Telephone: N/A Last EDR Contact: 06/01/2012 Next Scheduled EDR Contact: N/A Data Release Frequency: Varies

## COUNTY RECORDS

### ALAMEDA COUNTY:

#### **Contaminated Sites**

A listing of contaminated sites overseen by the Toxic Release Program (oil and groundwater contamination from chemical releases and spills) and the Leaking Underground Storage Tank Program (soil and ground water contamination from leaking petroleum USTs).

Date of Government Version: 01/21/2015 Date Data Arrived at EDR: 01/28/2015 Date Made Active in Reports: 02/26/2015 Number of Days to Update: 29 Source: Alameda County Environmental Health Services Telephone: 510-567-6700 Last EDR Contact: 06/22/2015 Next Scheduled EDR Contact: 10/12/2015 Data Release Frequency: Semi-Annually

#### Underground Tanks

Underground storage tank sites located in Alameda county.

Date of Government Version: 01/21/2015	Source: Alameda County Environmental Health Services
Date Data Arrived at EDR: 01/28/2015	Telephone: 510-567-6700
Date Made Active in Reports: 02/26/2015	Last EDR Contact: 06/22/2015
Number of Days to Update: 29	Next Scheduled EDR Contact: 10/12/2015
	Data Release Frequency: Semi-Annually

## AMADOR COUNTY:

CUPA Facility List Cupa Facility List

> Date of Government Version: 03/09/2015 Date Data Arrived at EDR: 03/24/2015 Date Made Active in Reports: 03/31/2015

Number of Days to Update: 7

Source: Amador County Environmental Health Telephone: 209-223-6439 Last EDR Contact: 06/05/2015 Next Scheduled EDR Contact: 09/21/2015 Data Release Frequency: Varies

BUTTE COUNTY:

CUPA Facility Listing Cupa facility list.

Date of Government Version: 11/20/2014 Date Data Arrived at EDR: 11/24/2014 Date Made Active in Reports: 01/07/2015 Number of Days to Update: 44 Source: Public Health Department Telephone: 530-538-7149 Last EDR Contact: 04/14/2015 Next Scheduled EDR Contact: 04/27/2015 Data Release Frequency: No Update Planned

## CALVERAS COUNTY:

CUPA Facility Listing Cupa Facility Listing

> Date of Government Version: 04/17/2015 Date Data Arrived at EDR: 04/21/2015 Date Made Active in Reports: 05/07/2015 Number of Days to Update: 16

Source: Calveras County Environmental Health Telephone: 209-754-6399 Last EDR Contact: 06/22/2015 Next Scheduled EDR Contact: 10/12/2015 Data Release Frequency: Quarterly

## COLUSA COUNTY:

## CUPA Facility List

Cupa facility list.

Date of Government Version: 06/11/2014 Date Data Arrived at EDR: 06/13/2014 Date Made Active in Reports: 07/07/2014 Number of Days to Update: 24 Source: Health & Human Services Telephone: 530-458-0396 Last EDR Contact: 06/12/2015 Next Scheduled EDR Contact: 08/24/2015 Data Release Frequency: Varies

## CONTRA COSTA COUNTY:

#### Site List

List includes sites from the underground tank, hazardous waste generator and business plan/2185 programs.

Date of Government Version: 05/26/2015 Date Data Arrived at EDR: 05/29/2015 Date Made Active in Reports: 06/11/2015 Number of Days to Update: 13 Source: Contra Costa Health Services Department Telephone: 925-646-2286 Last EDR Contact: 05/04/2015 Next Scheduled EDR Contact: 08/17/2015 Data Release Frequency: Semi-Annually

#### DEL NORTE COUNTY:

CUPA Facility List

Cupa Facility list

Date of Government Version: 05/19/2015 Date Data Arrived at EDR: 05/22/2015 Date Made Active in Reports: 06/05/2015 Number of Days to Update: 14 Source: Del Norte County Environmental Health Division Telephone: 707-465-0426 Last EDR Contact: 05/18/2015 Next Scheduled EDR Contact: 08/17/2015 Data Release Frequency: Varies

### EL DORADO COUNTY:

CUPA Facility List CUPA facility list.

Date of Government Version: 05/26/2015 Date Data Arrived at EDR: 05/29/2015 Date Made Active in Reports: 06/05/2015 Number of Days to Update: 7 Source: El Dorado County Environmental Management Department Telephone: 530-621-6623 Last EDR Contact: 05/04/2015 Next Scheduled EDR Contact: 08/17/2015 Data Release Frequency: Varies

## FRESNO COUNTY:

**CUPA Resources List** 

Certified Unified Program Agency. CUPA's are responsible for implementing a unified hazardous materials and hazardous waste management regulatory program. The agency provides oversight of businesses that deal with hazardous materials, operate underground storage tanks or aboveground storage tanks.

Date of Government Version: 03/31/2015 Date Data Arrived at EDR: 04/15/2015 Date Made Active in Reports: 04/23/2015 Number of Days to Update: 8 Source: Dept. of Community Health Telephone: 559-445-3271 Last EDR Contact: 04/06/2015 Next Scheduled EDR Contact: 07/20/2015 Data Release Frequency: Semi-Annually

### HUMBOLDT COUNTY:

CUPA Facility List

CUPA facility list.

Date of Government Version: 03/11/2015 Date Data Arrived at EDR: 03/13/2015 Date Made Active in Reports: 03/24/2015 Number of Days to Update: 11 Source: Humboldt County Environmental Health Telephone: N/A Last EDR Contact: 05/26/2015 Next Scheduled EDR Contact: 09/07/2015 Data Release Frequency: Varies

### IMPERIAL COUNTY:

CUPA Facility List Cupa facility list.

> Date of Government Version: 04/27/2015 Date Data Arrived at EDR: 04/28/2015 Date Made Active in Reports: 05/13/2015 Number of Days to Update: 15

Source: San Diego Border Field Office Telephone: 760-339-2777 Last EDR Contact: 04/27/2015 Next Scheduled EDR Contact: 08/10/2015 Data Release Frequency: Varies

### INYO COUNTY:

CUPA Facility List

Cupa facility list.

Date of Government Version: 09/10/2013 Date Data Arrived at EDR: 09/11/2013 Date Made Active in Reports: 10/14/2013 Number of Days to Update: 33 Source: Inyo County Environmental Health Services Telephone: 760-878-0238 Last EDR Contact: 05/21/2015 Next Scheduled EDR Contact: 09/07/2015 Data Release Frequency: Varies

KERN COUNTY:

Underground Storage Tank Sites & Tank Listing Kern County Sites and Tanks Listing.

> Date of Government Version: 07/22/2014 Date Data Arrived at EDR: 11/12/2014 Date Made Active in Reports: 12/19/2014 Number of Days to Update: 37

Source: Kern County Environment Health Services Department Telephone: 661-862-8700 Last EDR Contact: 06/12/2015 Next Scheduled EDR Contact: 08/24/2015 Data Release Frequency: Quarterly

### KINGS COUNTY:

#### **CUPA Facility List**

A listing of sites included in the county's Certified Unified Program Agency database. California's Secretary for Environmental Protection established the unified hazardous materials and hazardous waste regulatory program as required by chapter 6.11 of the California Health and Safety Code. The Unified Program consolidates the administration, permits, inspections, and enforcement activities.

Date of Government Version: 05/26/2015 Date Data Arrived at EDR: 05/28/2015 Date Made Active in Reports: 06/15/2015 Number of Days to Update: 18

Source: Kings County Department of Public Health Telephone: 559-584-1411 Last EDR Contact: 05/21/2015 Next Scheduled EDR Contact: 09/07/2015 Data Release Frequency: Varies

## LAKE COUNTY:

## **CUPA Facility List**

Cupa facility list

Date of Government Version: 05/05/2015 Date Data Arrived at EDR: 05/07/2015 Date Made Active in Reports: 05/20/2015 Number of Days to Update: 13

Source: Lake County Environmental Health Telephone: 707-263-1164 Last EDR Contact: 04/16/2015 Next Scheduled EDR Contact: 08/03/2015 Data Release Frequency: Varies

## LOS ANGELES COUNTY:

San Gabriel Valley Areas of Concern

San Gabriel Valley areas where VOC contamination is at or above the MCL as designated by region 9 EPA office.

Date of Government Version: 03/30/2009	Source: EPA Region 9
Date Data Arrived at EDR: 03/31/2009	Telephone: 415-972-3178
Date Made Active in Reports: 10/23/2009	Last EDR Contact: 06/17/2015
Number of Days to Update: 206	Next Scheduled EDR Contact: 10/05/2015
	Data Release Frequency: No Update Planned

### HMS: Street Number List

Industrial Waste and Underground Storage Tank Sites.

Date of Government Version: 11/24/2014
Date Data Arrived at EDR: 01/30/2015
Date Made Active in Reports: 03/04/2015
Number of Days to Update: 33

Source: Department of Public Works Telephone: 626-458-3517 Last EDR Contact: 04/13/2015 Next Scheduled EDR Contact: 07/27/2015 Data Release Frequency: Semi-Annually

List of Solid Waste Facilities

Solid Waste Facilities in Los Angeles County.

Date of Government Version: 04/20/2015 Date Data Arrived at EDR: 04/20/2015 Date Made Active in Reports: 05/07/2015 Number of Days to Update: 17

Source: La County Department of Public Works Telephone: 818-458-5185 Last EDR Contact: 04/20/2015 Next Scheduled EDR Contact: 08/03/2015 Data Release Frequency: Varies

City of Los Angeles Landfills

Landfills owned and maintained by the City of Los Angeles.

Date of Government Version: 03/05/2009	Source: Engineering & Construction Division
Date Data Arrived at EDR: 03/10/2009	Telephone: 213-473-7869
Date Made Active in Reports: 04/08/2009	Last EDR Contact: 04/15/2015
Number of Days to Update: 29	Next Scheduled EDR Contact: 08/03/2015
	Data Release Frequency: Varies

Site Mitigation List

Industrial sites that have had some sort of spill or complaint.

Date of Government Version: 01/15/2015	Source: Community Health Services
Date Data Arrived at EDR: 01/29/2015	Telephone: 323-890-7806
Date Made Active in Reports: 03/10/2015	Last EDR Contact: 04/16/2015
Number of Days to Update: 40	Next Scheduled EDR Contact: 08/03/2015
	Data Release Frequency: Annually

City of El Segundo Underground Storage Tank

Underground storage tank sites located in El Segundo city.

Date of Government Version: 03/30/2015 Date Data Arrived at EDR: 04/02/2015 Date Made Active in Reports: 04/13/2015 Number of Days to Update: 11

Source: City of El Segundo Fire Department Telephone: 310-524-2236 Last EDR Contact: 03/06/2015 Next Scheduled EDR Contact: 08/03/2015 Data Release Frequency: Semi-Annually

#### City of Long Beach Underground Storage Tank

Underground storage tank sites located in the city of Long Beach.

Date of Government Version: 03/03/2015	Source: City of Long Beach Fire Department
Date Data Arrived at EDR: 05/26/2015	Telephone: 562-570-2563
Date Made Active in Reports: 06/11/2015	Last EDR Contact: 04/27/2015
Number of Days to Update: 16	Next Scheduled EDR Contact: 08/10/2015
	Data Release Frequency: Annually

### City of Torrance Underground Storage Tank

Underground storage tank sites located in the city of Torrance.

Date of Government Version: 04/14/2015 Date Data Arrived at EDR: 04/23/2015 Date Made Active in Reports: 05/11/2015 Number of Days to Update: 18

Source: City of Torrance Fire Department Telephone: 310-618-2973 Last EDR Contact: 04/13/2015 Next Scheduled EDR Contact: 07/27/2015 Data Release Frequency: Semi-Annually

### MADERA COUNTY:

**CUPA Facility List** 

A listing of sites included in the county's Certified Unified Program Agency database. California's Secretary for Environmental Protection established the unified hazardous materials and hazardous waste regulatory program as required by chapter 6.11 of the California Health and Safety Code. The Unified Program consolidates the administration, permits, inspections, and enforcement activities.

Date of Government Version: 05/28/2015 Date Data Arrived at EDR: 05/29/2015 Date Made Active in Reports: 06/15/2015 Number of Days to Update: 17 Source: Madera County Environmental Health Telephone: 559-675-7823 Last EDR Contact: 05/22/2015 Next Scheduled EDR Contact: 09/07/2015 Data Release Frequency: Varies

## MARIN COUNTY:

Underground Storage Tank Sites Currently permitted USTs in Marin County.

> Date of Government Version: 10/08/2014 Date Data Arrived at EDR: 10/22/2014 Date Made Active in Reports: 12/15/2014 Number of Days to Update: 54

Source: Public Works Department Waste Management Telephone: 415-499-6647 Last EDR Contact: 05/05/2015 Next Scheduled EDR Contact: 07/20/2015 Data Release Frequency: Semi-Annually

### MERCED COUNTY:

CUPA Facility List CUPA facility list.

> Date of Government Version: 05/22/2015 Date Data Arrived at EDR: 05/26/2015 Date Made Active in Reports: 06/05/2015 Number of Days to Update: 10

Source: Merced County Environmental Health Telephone: 209-381-1094 Last EDR Contact: 05/22/2015 Next Scheduled EDR Contact: 09/07/2015 Data Release Frequency: Varies

### MONO COUNTY:

CUPA Facility List

CUPA Facility List

Date of Government Version: 02/27/2015 Date Data Arrived at EDR: 03/06/2015 Date Made Active in Reports: 03/10/2015 Number of Days to Update: 4 Source: Mono County Health Department Telephone: 760-932-5580 Last EDR Contact: 06/01/2015 Next Scheduled EDR Contact: 09/14/2015 Data Release Frequency: Varies

#### MONTEREY COUNTY:

**CUPA Facility Listing** 

CUPA Program listing from the Environmental Health Division.

Date of Government Version: 03/19/2015 Date Data Arrived at EDR: 03/20/2015 Date Made Active in Reports: 03/31/2015 Number of Days to Update: 11 Source: Monterey County Health Department Telephone: 831-796-1297 Last EDR Contact: 05/26/2015 Next Scheduled EDR Contact: 09/07/2015 Data Release Frequency: Varies

#### NAPA COUNTY:

Sites With Reported Contamination

A listing of leaking underground storage tank sites located in Napa county.

Date of Government Version: 12/05/2011 Date Data Arrived at EDR: 12/06/2011 Date Made Active in Reports: 02/07/2012 Number of Days to Update: 63 Source: Napa County Department of Environmental Management Telephone: 707-253-4269 Last EDR Contact: 06/01/2015 Next Scheduled EDR Contact: 09/14/2015 Data Release Frequency: No Update Planned

Closed and Operating Underground Storage Tank Sites Underground storage tank sites located in Napa county.

Date of Government Version: 01/15/2008	Source: Napa County Department of Environmental Management
Date Data Arrived at EDR: 01/16/2008	Telephone: 707-253-4269
Date Made Active in Reports: 02/08/2008	Last EDR Contact: 06/01/2015
Number of Days to Update: 23	Next Scheduled EDR Contact: 09/14/2015
	Data Release Frequency: No Update Planned

## NEVADA COUNTY:

CUPA Facility List CUPA facility list.

> Date of Government Version: 02/12/2015 Date Data Arrived at EDR: 02/13/2015 Date Made Active in Reports: 03/03/2015 Number of Days to Update: 18

Source: Community Development Agency Telephone: 530-265-1467 Last EDR Contact: 05/04/2015 Next Scheduled EDR Contact: 08/17/2015 Data Release Frequency: Varies

## ORANGE COUNTY:

List of Industrial Site Cleanups

Petroleum and non-petroleum spills.

Date of Government Version: 05/01/2015 Date Data Arrived at EDR: 05/12/2015 Date Made Active in Reports: 06/05/2015 Number of Days to Update: 24 Source: Health Care Agency Telephone: 714-834-3446 Last EDR Contact: 05/06/2015 Next Scheduled EDR Contact: 08/24/2015 Data Release Frequency: Annually

#### List of Underground Storage Tank Cleanups Orange County Underground Storage Tank Cleanups (LUST).

Date of Government Version: 05/01/2015 Date Data Arrived at EDR: 05/12/2015 Date Made Active in Reports: 06/08/2015 Number of Days to Update: 27

Source: Health Care Agency Telephone: 714-834-3446 Last EDR Contact: 05/06/2015 Next Scheduled EDR Contact: 08/24/2015 Data Release Frequency: Quarterly

List of Underground Storage Tank Facilities

Orange County Underground Storage Tank Facilities (UST).

Date of Government Version: 05/01/2015	
Date Data Arrived at EDR: 05/12/2015	
Date Made Active in Reports: 06/11/2015	
Number of Days to Update: 30	

Source: Health Care Agency Telephone: 714-834-3446 Last EDR Contact: 05/12/2015 Next Scheduled EDR Contact: 08/24/2015 Data Release Frequency: Quarterly

PLACER COUNTY:

#### Master List of Facilities

List includes aboveground tanks, underground tanks and cleanup sites.

Date of Government Version: 03/10/2015	Source: Placer County Health and Human Services
Date Data Arrived at EDR: 03/12/2015	Telephone: 530-745-2363
Date Made Active in Reports: 03/18/2015	Last EDR Contact: 06/22/2015
Number of Days to Update: 6	Next Scheduled EDR Contact: 09/21/2015
	Data Release Frequency: Semi-Annually

#### RIVERSIDE COUNTY:

#### Listing of Underground Tank Cleanup Sites

Riverside County Underground Storage Tank Cleanup Sites (LUST).

Date of Government Version: 04/28/2015 Date Data Arrived at EDR: 04/30/2015 Date Made Active in Reports: 05/13/2015 Number of Days to Update: 13 Source: Department of Environmental Health Telephone: 951-358-5055 Last EDR Contact: 06/22/2015 Next Scheduled EDR Contact: 10/05/2015 Data Release Frequency: Quarterly

Underground Storage Tank Tank List

Underground storage tank sites located in Riverside county.

Date of Government Version: 04/28/2015	Source: Department of Environmental Health
Date Data Arrived at EDR: 04/30/2015	Telephone: 951-358-5055
Date Made Active in Reports: 05/13/2015	Last EDR Contact: 06/22/2015
Number of Days to Update: 13	Next Scheduled EDR Contact: 10/05/2015
	Data Release Frequency: Quarterly

## SACRAMENTO COUNTY:

Toxic Site Clean-Up List

List of sites where unauthorized releases of potentially hazardous materials have occurred.

Date of Government Version: 02/02/2015	Source: Sacramento County Environmental Management
Date Data Arrived at EDR: 04/08/2015	Telephone: 916-875-8406
Date Made Active in Reports: 04/16/2015	Last EDR Contact: 04/08/2015
Number of Days to Update: 8	Next Scheduled EDR Contact: 07/20/2015
	Data Release Frequency: Quarterly

#### Master Hazardous Materials Facility List

Any business that has hazardous materials on site - hazardous material storage sites, underground storage tanks, waste generators.

Date of Government Version: 02/02/2015 Date Data Arrived at EDR: 04/08/2015 Date Made Active in Reports: 04/16/2015 Number of Days to Update: 8 Source: Sacramento County Environmental Management Telephone: 916-875-8406 Last EDR Contact: 04/08/2015 Next Scheduled EDR Contact: 07/20/2015 Data Release Frequency: Quarterly

## SAN BERNARDINO COUNTY:

Hazardous Material Permits

This listing includes underground storage tanks, medical waste handlers/generators, hazardous materials handlers, hazardous waste generators, and waste oil generators/handlers.

Date of Government Version: 03/02/2015 Date Data Arrived at EDR: 03/03/2015 Date Made Active in Reports: 03/10/2015 Number of Days to Update: 7 Source: San Bernardino County Fire Department Hazardous Materials Division Telephone: 909-387-3041 Last EDR Contact: 05/12/2015 Next Scheduled EDR Contact: 08/24/2015 Data Release Frequency: Quarterly

## SAN DIEGO COUNTY:

Hazardous Materials Management Division Database

The database includes: HE58 - This report contains the business name, site address, business phone number, establishment 'H' permit number, type of permit, and the business status. HE17 - In addition to providing the same information provided in the HE58 listing, HE17 provides inspection dates, violations received by the establishment, hazardous waste generated, the quantity, method of storage, treatment/disposal of waste and the hauler, and information on underground storage tanks. Unauthorized Release List - Includes a summary of environmental contamination cases in San Diego County (underground tank cases, non-tank cases, groundwater contamination, and soil contamination are included.)

Date of Government Version: 09/23/2013Source: Hazardous Materials Management DivisionDate Data Arrived at EDR: 09/24/2013Telephone: 619-338-2268Date Made Active in Reports: 10/17/2013Last EDR Contact: 06/05/2015Number of Days to Update: 23Next Scheduled EDR Contact: 09/21/2015Data Release Frequency: Quarterly

Solid Waste Facilities

San Diego County Solid Waste Facilities.

Date of Government Version: 10/31/2014 Date Data Arrived at EDR: 11/21/2014 Date Made Active in Reports: 12/29/2014 Number of Days to Update: 38 Source: Department of Health Services Telephone: 619-338-2209 Last EDR Contact: 04/27/2015 Next Scheduled EDR Contact: 08/10/2015 Data Release Frequency: Varies

Environmental Case Listing

The listing contains all underground tank release cases and projects pertaining to properties contaminated with hazardous substances that are actively under review by the Site Assessment and Mitigation Program.

Date of Government Version: 03/23/2010 Date Data Arrived at EDR: 06/15/2010 Date Made Active in Reports: 07/09/2010 Number of Days to Update: 24 Source: San Diego County Department of Environmental Health Telephone: 619-338-2371 Last EDR Contact: 06/03/2015 Next Scheduled EDR Contact: 09/21/2015 Data Release Frequency: No Update Planned

#### SAN FRANCISCO COUNTY:

#### Local Oversite Facilities

A listing of leaking underground storage tank sites located in San Francisco county.

Date of Government Version: 09/19/2008	Source: Department Of Public Health San Francisco County
Date Data Arrived at EDR: 09/19/2008	Telephone: 415-252-3920
Date Made Active in Reports: 09/29/2008	Last EDR Contact: 05/06/2015
Number of Days to Update: 10	Next Scheduled EDR Contact: 08/24/2015
	Data Release Frequency: Quarterly

#### **Underground Storage Tank Information**

Underground storage tank sites located in San Francisco county.

Date of Government Version: 11/29/2010 Date Data Arrived at EDR: 03/10/2011 Date Made Active in Reports: 03/15/2011 Number of Days to Update: 5 Source: Department of Public Health Telephone: 415-252-3920 Last EDR Contact: 05/06/2015 Next Scheduled EDR Contact: 08/24/2015 Data Release Frequency: Quarterly

SAN JOAQUIN COUNTY:

#### San Joaquin Co. UST

A listing of underground storage tank locations in San Joaquin county.

Date of Government Version: 03/24/2015 Date Data Arrived at EDR: 03/25/2015 Date Made Active in Reports: 03/31/2015 Number of Days to Update: 6 Source: Environmental Health Department Telephone: N/A Last EDR Contact: 06/17/2015 Next Scheduled EDR Contact: 10/05/2015 Data Release Frequency: Semi-Annually

### SAN LUIS OBISPO COUNTY:

## CUPA Facility List

Cupa Facility List.

Date of Government Version: 05/22/2015 Date Data Arrived at EDR: 05/26/2015 Date Made Active in Reports: 06/10/2015 Number of Days to Update: 15 Source: San Luis Obispo County Public Health Department Telephone: 805-781-5596 Last EDR Contact: 05/20/2015 Next Scheduled EDR Contact: 09/07/2015 Data Release Frequency: Varies

## SAN MATEO COUNTY:

#### Business Inventory

List includes Hazardous Materials Business Plan, hazardous waste generators, and underground storage tanks.

Date of Government Version: 04/13/2015 Date Data Arrived at EDR: 04/15/2015 Date Made Active in Reports: 04/23/2015 Number of Days to Update: 8 Source: San Mateo County Environmental Health Services Division Telephone: 650-363-1921 Last EDR Contact: 06/15/2015 Next Scheduled EDR Contact: 09/28/2015 Data Release Frequency: Annually

#### Fuel Leak List

A listing of leaking underground storage tank sites located in San Mateo county.

Date of Government Version: 03/16/2015Source: San Mateo County Environmental Health Services DivisionDate Data Arrived at EDR: 03/17/2015Telephone: 650-363-1921Date Made Active in Reports: 03/24/2015Last EDR Contact: 06/10/2015Number of Days to Update: 7Next Scheduled EDR Contact: 06/29/2015Data Release Frequency: Semi-Annually

## SANTA BARBARA COUNTY:

#### CUPA Facility Listing

CUPA Program Listing from the Environmental Health Services division.

Date of Government Version: 09/08/2011Source: Santa BDate Data Arrived at EDR: 09/09/2011Telephone: 805-Date Made Active in Reports: 10/07/2011Last EDR ContactNumber of Days to Update: 28Next Scheduled

Source: Santa Barbara County Public Health Department Telephone: 805-686-8167 Last EDR Contact: 05/22/2015 Next Scheduled EDR Contact: 09/07/2015 Data Release Frequency: Varies

#### SANTA CLARA COUNTY:

Cupa Facility List Cupa facility list

Date of Government Version: 02/23/2015 Date Data Arrived at EDR: 02/25/2015 Date Made Active in Reports: 03/03/2015 Number of Days to Update: 6 Source: Department of Environmental Health Telephone: 408-918-1973 Last EDR Contact: 06/05/2015 Next Scheduled EDR Contact: 09/07/2015 Data Release Frequency: Varies

HIST LUST - Fuel Leak Site Activity Report

A listing of open and closed leaking underground storage tanks. This listing is no longer updated by the county. Leaking underground storage tanks are now handled by the Department of Environmental Health.

Date of Government Version: 03/29/2005 Date Data Arrived at EDR: 03/30/2005 Date Made Active in Reports: 04/21/2005 Number of Days to Update: 22 Source: Santa Clara Valley Water District Telephone: 408-265-2600 Last EDR Contact: 03/23/2009 Next Scheduled EDR Contact: 06/22/2009 Data Release Frequency: No Update Planned

LOP Listing

A listing of leaking underground storage tanks located in Santa Clara county.

Date of Government Version: 03/03/2014 Date Data Arrived at EDR: 03/05/2014 Date Made Active in Reports: 03/18/2014 Number of Days to Update: 13 Source: Department of Environmental Health Telephone: 408-918-3417 Last EDR Contact: 06/01/2015 Next Scheduled EDR Contact: 09/14/2015 Data Release Frequency: Annually

#### Hazardous Material Facilities

Hazardous material facilities, including underground storage tank sites.

Date of Government Version: 05/07/2015	Source: City of
Date Data Arrived at EDR: 05/12/2015	Telephone: 40
Date Made Active in Reports: 06/08/2015	Last EDR Cont
Number of Days to Update: 27	Next Scheduled
	Data Roloaso F

Source: City of San Jose Fire Department Telephone: 408-535-7694 Last EDR Contact: 05/07/2015 Next Scheduled EDR Contact: 08/24/2015 Data Release Frequency: Annually

## SANTA CRUZ COUNTY:

CUPA Facility List CUPA facility listing.

> Date of Government Version: 05/22/2015 Date Data Arrived at EDR: 05/26/2015 Date Made Active in Reports: 06/08/2015 Number of Days to Update: 13

Source: Santa Cruz County Environmental Health Telephone: 831-464-2761 Last EDR Contact: 05/22/2015 Next Scheduled EDR Contact: 09/07/2015 Data Release Frequency: Varies

## SHASTA COUNTY:

## CUPA Facility List

Cupa Facility List.

Date of Government Version: 03/11/2015 Date Data Arrived at EDR: 03/13/2015 Date Made Active in Reports: 03/24/2015 Number of Days to Update: 11 Source: Shasta County Department of Resource Management Telephone: 530-225-5789 Last EDR Contact: 05/26/2015 Next Scheduled EDR Contact: 09/07/2015 Data Release Frequency: Varies

#### SOLANO COUNTY:

#### Leaking Underground Storage Tanks A listing of leaking underground storage tank sites located in Solano county. Date of Government Version: 03/13/2015 Source: Solano County Department of Environmental Management Date Data Arrived at EDR: 03/19/2015 Telephone: 707-784-6770 Date Made Active in Reports: 03/24/2015 Last EDR Contact: 06/10/2015 Next Scheduled EDR Contact: 09/28/2015 Number of Days to Update: 5 Data Release Frequency: Quarterly Underground Storage Tanks Underground storage tank sites located in Solano county. Date of Government Version: 03/13/2015 Source: Solano County Department of Environmental Management Date Data Arrived at EDR: 03/20/2015 Telephone: 707-784-6770 Last EDR Contact: 06/10/2015 Date Made Active in Reports: 03/31/2015 Number of Days to Update: 11 Next Scheduled EDR Contact: 09/28/2015 Data Release Frequency: Quarterly SONOMA COUNTY: Cupa Facility List Cupa Facility list Date of Government Version: 03/31/2015 Source: County of Sonoma Fire & Emergency Services Department Date Data Arrived at EDR: 04/02/2015 Telephone: 707-565-1174 Last EDR Contact: 06/22/2015 Date Made Active in Reports: 04/10/2015 Next Scheduled EDR Contact: 10/12/2015 Number of Days to Update: 8 Data Release Frequency: Varies Leaking Underground Storage Tank Sites A listing of leaking underground storage tank sites located in Sonoma county. Date of Government Version: 04/01/2015 Source: Department of Health Services Date Data Arrived at EDR: 04/02/2015 Telephone: 707-565-6565 Date Made Active in Reports: 04/13/2015 Last EDR Contact: 06/22/2015 Next Scheduled EDR Contact: 10/12/2015 Number of Days to Update: 11 Data Release Frequency: Quarterly SUTTER COUNTY: **Underground Storage Tanks** Underground storage tank sites located in Sutter county. Date of Government Version: 03/09/2015 Source: Sutter County Department of Agriculture Date Data Arrived at EDR: 03/10/2015 Telephone: 530-822-7500 Last EDR Contact: 06/05/2015 Date Made Active in Reports: 03/18/2015

### TUOLUMNE COUNTY:

## CUPA Facility List

## Cupa facility list

Number of Days to Update: 8

Date of Government Version: 05/05/2015 Date Data Arrived at EDR: 05/07/2015 Date Made Active in Reports: 05/13/2015 Number of Days to Update: 6 Source: Divison of Environmental Health Telephone: 209-533-5633 Last EDR Contact: 04/27/2015 Next Scheduled EDR Contact: 08/10/2015 Data Release Frequency: Varies

Next Scheduled EDR Contact: 09/21/2015

Data Release Frequency: Semi-Annually

#### VENTURA COUNTY:

# **GOVERNMENT RECORDS SEARCHED / DATA CURRENCY TRACKING**

Business Plan, Hazardous Waste Producers, and C The BWT list indicates by site address whethe Producer (W), and/or Underground Tank (T) in	er the Environmental Health Division has Business Plan (B), Waste
Date of Government Version: 04/27/2015 Date Data Arrived at EDR: 05/22/2015 Date Made Active in Reports: 06/05/2015 Number of Days to Update: 14	Source: Ventura County Environmental Health Division Telephone: 805-654-2813 Last EDR Contact: 05/18/2015 Next Scheduled EDR Contact: 08/31/2015 Data Release Frequency: Quarterly
Inventory of Illegal Abandoned and Inactive Sites Ventura County Inventory of Closed, Illegal Al	bandoned, and Inactive Sites.
Date of Government Version: 12/01/2011 Date Data Arrived at EDR: 12/01/2011 Date Made Active in Reports: 01/19/2012 Number of Days to Update: 49	Source: Environmental Health Division Telephone: 805-654-2813 Last EDR Contact: 04/02/2015 Next Scheduled EDR Contact: 07/20/2015 Data Release Frequency: Annually
Listing of Underground Tank Cleanup Sites Ventura County Underground Storage Tank C	Cleanup Sites (LUST).
Date of Government Version: 05/29/2008 Date Data Arrived at EDR: 06/24/2008 Date Made Active in Reports: 07/31/2008 Number of Days to Update: 37	Source: Environmental Health Division Telephone: 805-654-2813 Last EDR Contact: 05/18/2015 Next Scheduled EDR Contact: 08/31/2015 Data Release Frequency: Quarterly
	ivironment from potential exposure to disease causing agents, the Program regulates the generation, handling, storage, treatment and inty.
Date of Government Version: 04/27/2015 Date Data Arrived at EDR: 04/29/2015 Date Made Active in Reports: 05/13/2015 Number of Days to Update: 14	Source: Ventura County Resource Management Agency Telephone: 805-654-2813 Last EDR Contact: 04/27/2015 Next Scheduled EDR Contact: 08/10/2015 Data Release Frequency: Quarterly
Underground Tank Closed Sites List Ventura County Operating Underground Stora	age Tank Sites (UST)/Underground Tank Closed Sites List.
Date of Government Version: 02/27/2015 Date Data Arrived at EDR: 03/18/2015 Date Made Active in Reports: 03/26/2015 Number of Days to Update: 8	Source: Environmental Health Division Telephone: 805-654-2813 Last EDR Contact: 06/17/2015 Next Scheduled EDR Contact: 09/28/2015 Data Release Frequency: Quarterly
YOLO COUNTY:	
Underground Storage Tank Comprehensive Facility Underground storage tank sites located in Yol	
Date of Government Version: 03/26/2015 Date Data Arrived at EDR: 04/01/2015 Date Made Active in Reports: 04/13/2015 Number of Days to Lipdate: 12	Source: Yolo County Department of Health Telephone: 530-666-8646 Last EDR Contact: 06/17/2015 Next Scheduled EDR Contact: 10/05/2015

Next Scheduled EDR Contact: 10/05/2015 Data Release Frequency: Annually

YUBA COUNTY:

Number of Days to Update: 12

CUPA Facility List

CUPA facility listing for Yuba County.

Date of Government Version: 05/18/2015 Date Data Arrived at EDR: 05/19/2015 Date Made Active in Reports: 06/05/2015 Number of Days to Update: 17 Source: Yuba County Environmental Health Department Telephone: 530-749-7523 Last EDR Contact: 05/18/2015 Next Scheduled EDR Contact: 08/17/2015 Data Release Frequency: Varies

#### **OTHER DATABASE(S)**

Depending on the geographic area covered by this report, the data provided in these specialty databases may or may not be complete. For example, the existence of wetlands information data in a specific report does not mean that all wetlands in the area covered by the report are included. Moreover, the absence of any reported wetlands information does not necessarily mean that wetlands do not exist in the area covered by the report.

Facility and manifest data. Manifest is a document that lists and tracks hazardous waste from the generator through transporters to a tsd facility.

Date of Government Version: 07/30/2013 Date Data Arrived at EDR: 08/19/2013 Date Made Active in Reports: 10/03/2013 Number of Days to Update: 45	Source: Department of Energy & Environmental Protection Telephone: 860-424-3375 Last EDR Contact: 05/18/2015 Next Scheduled EDR Contact: 08/31/2015 Data Release Frequency: No Update Planned		
NJ MANIFEST: Manifest Information Hazardous waste manifest information.			
Date of Government Version: 12/31/2012 Date Data Arrived at EDR: 04/29/2015 Date Made Active in Reports: 05/29/2015 Number of Days to Update: 30	Source: Department of Environmental Protection Telephone: N/A Last EDR Contact: 04/14/2015 Next Scheduled EDR Contact: 07/27/2015 Data Release Frequency: Annually		
NY MANIFEST: Facility and Manifest Data Manifest is a document that lists and tracks hazardous waste from the generator through transporters to a TSD facility.			
Date of Government Version: 05/01/2015 Date Data Arrived at EDR: 05/06/2015 Date Made Active in Reports: 05/20/2015 Number of Days to Update: 14	Source: Department of Environmental Conservation Telephone: 518-402-8651 Last EDR Contact: 05/06/2015 Next Scheduled EDR Contact: 08/17/2015 Data Release Frequency: Annually		
PA MANIFEST: Manifest Information Hazardous waste manifest information.			
Date of Government Version: 12/31/2013 Date Data Arrived at EDR: 07/21/2014 Date Made Active in Reports: 08/25/2014 Number of Days to Update: 35	Source: Department of Environmental Protection Telephone: 717-783-8990 Last EDR Contact: 04/16/2015 Next Scheduled EDR Contact: 08/03/2015 Data Release Frequency: Annually		
RI MANIFEST: Manifest information Hazardous waste manifest information			

Date of Government Version: 12/31/2013 Date Data Arrived at EDR: 07/15/2014 Date Made Active in Reports: 08/13/2014 Number of Days to Update: 29 Source: Department of Environmental Management Telephone: 401-222-2797 Last EDR Contact: 05/26/2015 Next Scheduled EDR Contact: 09/07/2015 Data Release Frequency: Annually

# **GOVERNMENT RECORDS SEARCHED / DATA CURRENCY TRACKING**

WI MANIFEST: Manifest Information Hazardous waste manifest information.

> Date of Government Version: 12/31/2014 Date Data Arrived at EDR: 03/19/2015 Date Made Active in Reports: 04/07/2015 Number of Days to Update: 19

Source: Department of Natural Resources Telephone: N/A Last EDR Contact: 06/11/2015 Next Scheduled EDR Contact: 09/28/2015 Data Release Frequency: Annually

**Oil/Gas Pipelines** 

Source: PennWell Corporation Telephone: 281-546-1505

Petroleum Bundle (Crude Oil, Refined Products, Petrochemicals, Gas Liquids (LPG/NGL), and Specialty Gases (Miscellaneous)) N = Natural Gas Bundle (Natural Gas, Gas Liquids (LPG/NGL), and Specialty Gases (Miscellaneous)). This map includes information copyrighted by PennWell Corporation. This information is provided on a best effort basis and PennWell Corporation does not guarantee its accuracy nor warrant its fitness for any particular purpose. Such information has been reprinted with the permission of PennWell.

Electric Power Transmission Line Data

Source: PennWell Corporation

Telephone: 800-823-6277

This map includes information copyrighted by PennWell Corporation. This information is provided on a best effort basis and PennWell Corporation does not guarantee its accuracy nor warrant its fitness for any particular purpose. Such information has been reprinted with the permission of PennWell.

Sensitive Receptors: There are individuals deemed sensitive receptors due to their fragile immune systems and special sensitivity to environmental discharges. These sensitive receptors typically include the elderly, the sick, and children. While the location of all sensitive receptors cannot be determined, EDR indicates those buildings and facilities - schools, daycares, hospitals, medical centers, and nursing homes - where individuals who are sensitive receptors are likely to be located.

AHA Hospitals:

Source: American Hospital Association, Inc.

Telephone: 312-280-5991

The database includes a listing of hospitals based on the American Hospital Association's annual survey of hospitals. Medical Centers: Provider of Services Listing

Source: Centers for Medicare & Medicaid Services

Telephone: 410-786-3000

A listing of hospitals with Medicare provider number, produced by Centers of Medicare & Medicaid Services,

a federal agency within the U.S. Department of Health and Human Services.

Nursing Homes

Source: National Institutes of Health

Telephone: 301-594-6248

Information on Medicare and Medicaid certified nursing homes in the United States.

Public Schools

Source: National Center for Education Statistics

Telephone: 202-502-7300

The National Center for Education Statistics' primary database on elementary

and secondary public education in the United States. It is a comprehensive, annual, national statistical

database of all public elementary and secondary schools and school districts, which contains data that are comparable across all states.

Private Schools

Source: National Center for Education Statistics

Telephone: 202-502-7300

The National Center for Education Statistics' primary database on private school locations in the United States.

Daycare Centers: Licensed Facilities

Source: Department of Social Services

Telephone: 916-657-4041

Flood Zone Data: This data, available in select counties across the country, was obtained by EDR in 2003 & 2011 from the Federal Emergency Management Agency (FEMA). Data depicts 100-year and 500-year flood zones as defined by FEMA.

# **GOVERNMENT RECORDS SEARCHED / DATA CURRENCY TRACKING**

NWI: National Wetlands Inventory. This data, available in select counties across the country, was obtained by EDR in 2002, 2005 and 2010 from the U.S. Fish and Wildlife Service.

Scanned Digital USGS 7.5' Topographic Map (DRG)

Source: United States Geologic Survey

- A digital raster graphic (DRG) is a scanned image of a U.S. Geological Survey topographic map. The map images are made by scanning published paper maps on high-resolution scanners. The raster image
- is georeferenced and fit to the Universal Transverse Mercator (UTM) projection.

#### STREET AND ADDRESS INFORMATION

© 2010 Tele Atlas North America, Inc. All rights reserved. This material is proprietary and the subject of copyright protection and other intellectual property rights owned by or licensed to Tele Atlas North America, Inc. The use of this material is subject to the terms of a license agreement. You will be held liable for any unauthorized copying or disclosure of this material.

# **GEOCHECK ®- PHYSICAL SETTING SOURCE ADDENDUM**

#### TARGET PROPERTY ADDRESS

SOLANA TORRANCE VIA VALMONTE TORRANCE, CA 90505

#### TARGET PROPERTY COORDINATES

Latitude (North):	33.797 - 33° 47' 49.20"
Longitude (West):	118.3515 - 118° 21' 5.40"
Universal Tranverse Mercator:	Zone 11
UTM X (Meters):	374888.5
UTM Y (Meters):	3740275.2
Elevation:	332 ft. above sea level

#### USGS TOPOGRAPHIC MAP

Target Property Map:	33118-G3 TORRANCE, CA
Most Recent Revision:	1981

EDR's GeoCheck Physical Setting Source Addendum is provided to assist the environmental professional in forming an opinion about the impact of potential contaminant migration.

Assessment of the impact of contaminant migration generally has two principal investigative components:

- 1. Groundwater flow direction, and
- 2. Groundwater flow velocity.

Groundwater flow direction may be impacted by surface topography, hydrology, hydrogeology, characteristics of the soil, and nearby wells. Groundwater flow velocity is generally impacted by the nature of the geologic strata.

#### **GROUNDWATER FLOW DIRECTION INFORMATION**

Groundwater flow direction for a particular site is best determined by a qualified environmental professional using site-specific well data. If such data is not reasonably ascertainable, it may be necessary to rely on other sources of information, such as surface topographic information, hydrologic information, hydrogeologic data collected on nearby properties, and regional groundwater flow information (from deep aquifers).

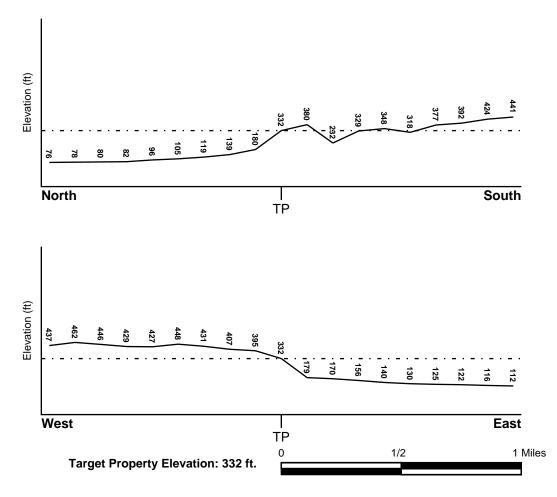
#### **TOPOGRAPHIC INFORMATION**

Surface topography may be indicative of the direction of surficial groundwater flow. This information can be used to assist the environmental professional in forming an opinion about the impact of nearby contaminated properties or, should contamination exist on the target property, what downgradient sites might be impacted.

#### TARGET PROPERTY TOPOGRAPHY

General Topographic Gradient: General ENE

#### SURROUNDING TOPOGRAPHY: ELEVATION PROFILES



Source: Topography has been determined from the USGS 7.5' Digital Elevation Model and should be evaluated on a relative (not an absolute) basis. Relative elevation information between sites of close proximity should be field verified.

#### HYDROLOGIC INFORMATION

Surface water can act as a hydrologic barrier to groundwater flow. Such hydrologic information can be used to assist the environmental professional in forming an opinion about the impact of nearby contaminated properties or, should contamination exist on the target property, what downgradient sites might be impacted.

Refer to the Physical Setting Source Map following this summary for hydrologic information (major waterways and bodies of water).

#### FEMA FLOOD ZONE

Target Property County LOS ANGELES, CA	FEMA Flood <u>Electronic Data</u> YES - refer to the Overview Map and Detail Map
Flood Plain Panel at Target Property:	06037C - FEMA DFIRM Flood data
Additional Panels in search area:	Not Reported
NATIONAL WETLAND INVENTORY	NWI Electronic
NWI Quad at Target Property TORRANCE	<u>Data Coverage</u> YES - refer to the Overview Map and Detail Map

#### HYDROGEOLOGIC INFORMATION

Hydrogeologic information obtained by installation of wells on a specific site can often be an indicator of groundwater flow direction in the immediate area. Such hydrogeologic information can be used to assist the environmental professional in forming an opinion about the impact of nearby contaminated properties or, should contamination exist on the target property, what downgradient sites might be impacted.

#### Site-Specific Hydrogeological Data\*:

1.25 miles
1/2 - 1 Mile SSE
PALOS VERDES LDFL
CAT000624320
NE ON THE LANDFILL SIDE OF THE PALOS VERDES FAULT AND SE ON THE WEST
COAST BASIN SIDE OF THE PALOS VERDES FAULT.
20 feet to 70 feet.
There is no aquifer interconnection in the area underlying the site.
No information about a sole source aquifer is available
Information based on site-specific subsurface investigations is
documented in the CERCLIS investigation report(s)

#### **AQUIFLOW®**

Search Radius: 1.000 Mile.

EDR has developed the AQUIFLOW Information System to provide data on the general direction of groundwater flow at specific points. EDR has reviewed reports submitted by environmental professionals to regulatory authorities at select sites and has extracted the date of the report, groundwater flow direction as determined hydrogeologically, and the depth to water table.

MAP ID Not Reported LOCATION FROM TP GENERAL DIRECTION GROUNDWATER FLOW

nornoponou

©1996 Site-specific hydrogeological data gathered by CERCLIS Alerts, Inc., Bainbridge Island, WA. All rights reserved. All of the information and opinions presented are those of the cited EPA report(s), which were completed under a Comprehensive Environmental Response Compensation and Liability Information System (CERCLIS) investigation.

#### **GROUNDWATER FLOW VELOCITY INFORMATION**

Groundwater flow velocity information for a particular site is best determined by a qualified environmental professional using site specific geologic and soil strata data. If such data are not reasonably ascertainable, it may be necessary to rely on other sources of information, including geologic age identification, rock stratigraphic unit and soil characteristics data collected on nearby properties and regional soil information. In general, contaminant plumes move more quickly through sandy-gravelly types of soils than silty-clayey types of soils.

#### **GEOLOGIC INFORMATION IN GENERAL AREA OF TARGET PROPERTY**

Geologic information can be used by the environmental professional in forming an opinion about the relative speed at which contaminant migration may be occurring.

#### **ROCK STRATIGRAPHIC UNIT**

#### **GEOLOGIC AGE IDENTIFICATION**

Era:	Cenozoic Category: Stratifed Seque	ence	
System:	Quaternary		
Series:	Quaternary		
Code:	Q (decoded above as Era, System & Series)		

Geologic Age and Rock Stratigraphic Unit Source: P.G. Schruben, R.E. Arndt and W.J. Bawiec, Geology of the Conterminous U.S. at 1:2,500,000 Scale - a digital representation of the 1974 P.B. King and H.M. Beikman Map, USGS Digital Data Series DDS - 11 (1994).

#### DOMINANT SOIL COMPOSITION IN GENERAL AREA OF TARGET PROPERTY

The U.S. Department of Agriculture's (USDA) Soil Conservation Service (SCS) leads the National Cooperative Soil Survey (NCSS) and is responsible for collecting, storing, maintaining and distributing soil survey information for privately owned lands in the United States. A soil map in a soil survey is a representation of soil patterns in a landscape. Soil maps for STATSGO are compiled by generalizing more detailed (SSURGO) soil survey maps. The following information is based on Soil Conservation Service STATSGO data.

a hydric soil.

Soil Component Name:	URBAN LAND			
Soil Surface Texture:	variable			
Hydrologic Group:	Not reported			
Soil Drainage Class:	Not reported			
Hydric Status: Soil does not meet the requirements for				
Corrosion Potential - Uncoated Steel:	Not Reported			
Depth to Bedrock Min:	> 10 inches			

Depth to Bedrock Max: > 10 inches

Soil Layer Information							
	Bou	ndary		Classif	ication		
Layer	Upper	Lower	Soil Texture Class	AASHTO Group		Permeability Rate (in/hr)	Soil Reaction (pH)
1	0 inches	6 inches	variable	Not reported	Not reported	Max: 0.00 Min: 0.00	Max: 0.00 Min: 0.00

#### OTHER SOIL TYPES IN AREA

Based on Soil Conservation Service STATSGO data, the following additional subordinant soil types may appear within the general area of target property.

Soil Surface Textures:	sandy loam gravelly - sandy loam silt loam clay fine sand gravelly - sand sand fine sandy loam
Surficial Soil Types:	sandy loam gravelly - sandy loam silt loam clay fine sand gravelly - sand sand fine sandy loam
Shallow Soil Types:	fine sandy loam gravelly - loam sandy clay sandy clay loam clay silty clay sand
Deeper Soil Types:	gravelly - sandy loam sandy loam very gravelly - sandy loam stratified very fine sandy loam weathered bedrock sand gravelly - fine sandy loam silty clay loam clay loam

#### LOCAL / REGIONAL WATER AGENCY RECORDS

EDR Local/Regional Water Agency records provide water well information to assist the environmental professional in assessing sources that may impact ground water flow direction, and in forming an opinion about the impact of contaminant migration on nearby drinking water wells.

#### WELL SEARCH DISTANCE INFORMATION

DATABASE	SEARCH DISTANCE (miles)
Federal USGS	1.000
Federal FRDS PWS	Nearest PWS within 0.001 miles
State Database	1.000

#### FEDERAL USGS WELL INFORMATION

WELL ID	LOCATION FROM TP
USGS40000138247	1/8 - 1/4 Mile East
USGS40000138319	1/2 - 1 Mile NNW
USGS40000138206	1/2 - 1 Mile ESE
	USGS40000138247 USGS40000138319

#### FEDERAL FRDS PUBLIC WATER SUPPLY SYSTEM INFORMATION

MAP ID	WELL ID	LOCATION FROM TP
No PWS System Found		

Note: PWS System location is not always the same as well location.

#### STATE DATABASE WELL INFORMATION

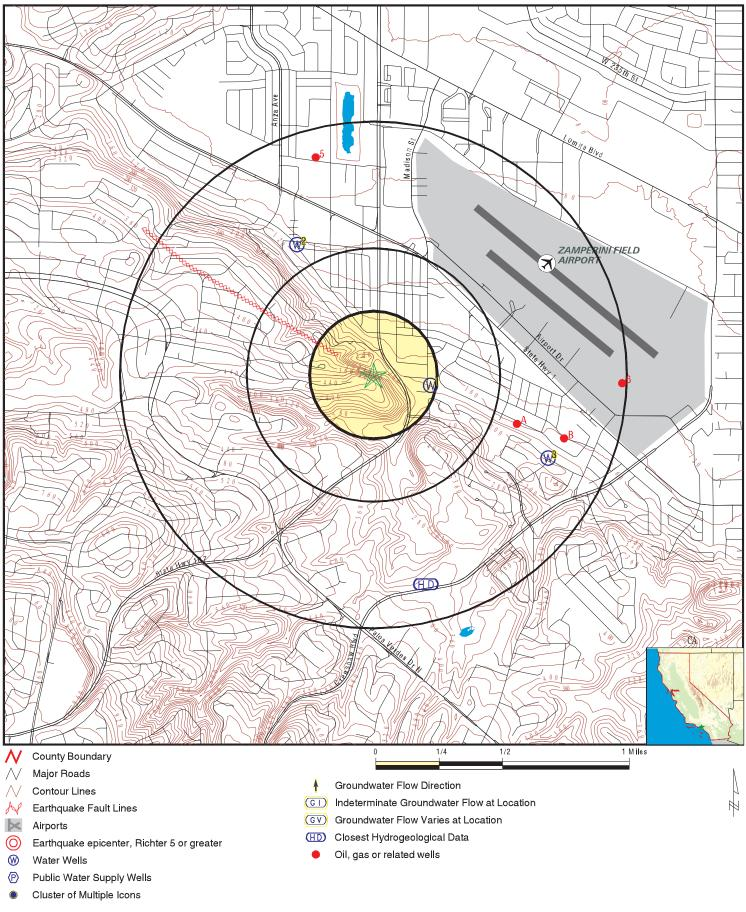
		LOCATION
MAP ID	WELL ID	FROM TP
No Wells Found		

#### OTHER STATE DATABASE INFORMATION

#### STATE OIL/GAS WELL INFORMATION

MAP ID	WELL ID	LOCATION FROM TP
A1	CAOG11000204665	1/2 - 1 Mile ESE
A2	CAOG11000204811	1/2 - 1 Mile ESE
B3	CAOG11000204719	1/2 - 1 Mile ESE
B4	CAOG11000204718	1/2 - 1 Mile ESE
5	CAOG11000204856	1/2 - 1 Mile NNW
6	CAOG11000204817	1/2 - 1 Mile East

# **PHYSICAL SETTING SOURCE MAP - 4340128.2s**



ADDRESS:	Via Valmonte Torrance CA 90505	CONTACT: INQUIRY #:	······································
Copyright © 2015 EDR, Inc. © 2010 Tele Atlas Rel. 07/2009.		nt © 2015 EDR, Inc. © 2010 Tele Atlas Rel. 07/2009.	

Map ID				
Direction				
Distance Elevation			Database	EDR ID Number
1 East 1/8 - 1/4 Mile Lower			FED USGS	USGS40000138247
Org. Identifier:	USGS-CA			
Formal name:	USGS California Water Scie	ence Center		
Monloc Identifier:	USGS-334747118204801			
Monloc name:	004S014W28J001S			
Monloc type:	Well			
Monloc desc:	Not Reported			
Huc code:	18070104	Drainagearea value:	Not Reported	
Drainagearea Units:	Not Reported	Contrib drainagearea:	Not Reported	
Contrib drainagearea units:		Latitude:	33.7964054	
Longitude:	-118.3475728	Sourcemap scale:	24000	
Horiz Acc measure:	1	Horiz Acc measure units:	seconds	
Horiz Collection method:	Interpolated from map			
Horiz coord refsys:	NAD83	Vert measure val:	Not Reported	
Vert measure units:	Not Reported	Vertacc measure val:	Not Reported	
Vert accmeasure units:	Not Reported			
Vertcollection method:	Not Reported	Countrated	110	
Vert coord refsys:	Not Reported	Countrycode:	US	
Aquifername:	Other aquifers			
Formation type:	Not Reported			
Aquifer type: Construction date:	Not Reported Not Reported	Walldonth:	500	
Welldepth units:	ft	Welldepth: Wellholedepth:	500	
Wellholedepth units:	ft		500	
Ground-water levels, Numb	er of Measurements: 0			
2				11000 40004 20240
NNW 1/2 - 1 Mile Lower			FED USGS	USGS40000138319
Org. Identifier:	USGS-CA			
Formal name:	USGS California Water Scie	ence Center		
Monloc Identifier:	USGS-334816118212101			
Monloc name:	004S014W21N001S			
Monloc type:	Well			
Monloc desc:	Not Reported	Dreinensensenselver	Net Demented	
Huc code:	18070104	Drainagearea value:	Not Reported	
Drainagearea Units: Contrib drainagearea units:	Not Reported	Contrib drainagearea: Latitude:	Not Reported 33.8044607	
Longitude:	•	Sourcemap scale:	24000	
Longitude.	-118 3567308		27000	
Horiz Acc measure	-118.3567398 1	-		
Horiz Acc measure: Horiz Collection method:	1	Horiz Acc measure units:	seconds	
Horiz Collection method:	1 Interpolated from map	Horiz Acc measure units:	seconds	
	1 Interpolated from map NAD83	-	seconds Not Reported	
Horiz Collection method: Horiz coord refsys:	1 Interpolated from map	Horiz Acc measure units: Vert measure val:	seconds	
Horiz Collection method: Horiz coord refsys: Vert measure units:	1 Interpolated from map NAD83 Not Reported	Horiz Acc measure units: Vert measure val:	seconds Not Reported	
Horiz Collection method: Horiz coord refsys: Vert measure units: Vert accmeasure units:	1 Interpolated from map NAD83 Not Reported Not Reported	Horiz Acc measure units: Vert measure val:	seconds Not Reported	
Horiz Collection method: Horiz coord refsys: Vert measure units: Vert accmeasure units: Vertcollection method:	1 Interpolated from map NAD83 Not Reported Not Reported Not Reported	Horiz Acc measure units: Vert measure val: Vertacc measure val:	seconds Not Reported Not Reported	

Aquifer type: Construction date: Welldepth units: Wellholedepth units: Ground-water levels, Numb	Not Reported Not Reported ft ft per of Measurements: 0	Welldepth: Wellholedepth:	342 342	
`				
3 ESE 1/2 - 1 Mile Lower			FED USGS	USGS40000138206
Org. Identifier:	USGS-CA			
Formal name:	USGS California Water Science	ce Center		
Monloc Identifier:	USGS-334732118201901			
Monloc name:	004S014W27N001S			
Monloc type:	Well			
Monloc desc:	Not Reported			
Huc code:	18070104	Drainagearea value:	Not Reported	
Drainagearea Units:	Not Reported	Contrib drainagearea:	Not Reported	
Contrib drainagearea units:	•	Latitude:	33.7922389	
Longitude:	-118.339517	Sourcemap scale:	24000	
Horiz Acc measure:	1	Horiz Acc measure units:	seconds	
Horiz Collection method:	Interpolated from map			
Horiz coord refsys:	NAD83	Vert measure val:	Not Reported	
Vert measure units:	Not Reported	Vertacc measure val:	Not Reported	
Vert accmeasure units:	Not Reported			
Vertcollection method:	Not Reported			
Vert coord refsys:	Not Reported	Countrycode:	US	
Aquifername:	Other aquifers			
Formation type:	Not Reported			
Aquifer type:	Not Reported	\//alldaath.	Not Donortod	
Construction date:	Not Reported	Welldepth:	Not Reported	
Welldepth units:	Not Reported	Wellholedepth:	Not Reported	
Wellholedepth units:	Not Reported			

Ground-water levels, Number of Measurements: 0

Map ID
Direction
Distance

A1 ESE

Database EDR ID Number OIL\_GAS CAOG11000204665 1/2 - 1 Mile District nun: 1 Api number: 03705424 Blm well: Ν Redrill can: Not Reported Υ Ρ Dryhole: Well status: Chevron U.S.A. Inc. Operator name: Any Field Los Angeles Fieldname: County name: Area name: Any Area Section: 27 Township: 04S Range: 14W Base meridian: SB Elevation: Not Reported Locationde: Not Reported Gissourcec: hud Not Reported Comments: Weston Wellnumber: 1 Leasename: Epawell: Hydraulica: Ν Ν Confidenti: Ν Spuddate: 30-DEC-99 Welldeptha: 0 Redrillfoo: 0 30-DEC-99 Completion: 30-DEC-99 Abandonedd: Unknown Directiona: Gissymbol: PDH

Site id:

A2 ESE 1/2 - 1 Mile			OIL_GAS	CAOG11000204811
District nun:	1	Api number:	03705636	
Blm well:	Ν	Redrill can:	Not Reported	
Dryhole:	Y	Well status:	Р	
Operator name:	Eugene C. McClaran			
County name:	Los Angeles	Fieldname:	Any Field	
Area name:	Any Area	Section:	27	
Township:	04S	Range:	14W	
Base meridian:	SB	Elevation:	Not Reported	
Locationde:	Not Reported			
Gissourcec:	hud			
Comments:	Not Reported			
Leasename:	Not Reported	Wellnumber:	1	
Epawell:	Ν	Hydraulica:	N	
Confidenti:	Ν	Spuddate:	30-DEC-99	
Welldeptha:	0			
Redrillfoo:	0			
Abandonedd:	30-DEC-99	Completion:	30-DEC-99	
Directiona:	Unknown	Gissymbol:	PDH	
Site id:	CAOG11000204811	·		

CAOG11000204665

B3 ESE 1/2 - 1 Mile

OIL\_GAS CAOG11000204719

District nun:	1	Api number:	03705507
Blm well:	Ν	Redrill can:	Not Reported
Dryhole:	Y	Well status:	P
Operator name:	Daniel M Hunsaker & Geo C At	ha	
County name:	Los Angeles	Fieldname:	Any Field
Area name:	Any Area	Section:	27
Township:	04S	Range:	14W
Base meridian:	SB	Elevation:	Not Reported
Locationde:	Not Reported		
Gissourcec:	hud		
Comments:	Not Reported		
Leasename:	Rolling Ball	Wellnumber:	1
Epawell:	Ν	Hydraulica:	Ν
Confidenti:	Ν	Spuddate:	30-DEC-99
Welldeptha:	0		
Redrillfoo:	0		
Abandonedd:	30-DEC-99	Completion:	30-DEC-99
Directiona:	Unknown	Gissymbol:	PDH
Site id:	CAOG11000204719		

B4 ESE 1/2 - 1 Mile

District n

District nun:	1
Blm well:	Ν
Dryhole:	Y
Operator name:	Hunsaker & Atha
County name:	Los Angeles
Area name:	Any Area
Township:	04S
Base meridian:	SB
Locationde:	Not Reported
Gissourcec:	hud
Comments:	Not Reported
Leasename:	Hunsaker-Atha
Epawell:	Ν
Confidenti:	Ν
Welldeptha:	0
Redrillfoo:	0
Abandonedd:	30-DEC-99
Directiona:	Unknown
Site id:	CAOG11000204718

Redrill can: Well status: Fieldname: Section: Range: Elevation: Wellnumber:

Api number:

Hydraulica: Spuddate:

Completion: Gissymbol:

OIL\_GAS

CAOG11000204718

03705506 Not Reported Ρ

Any Field 27 14W Not Reported

5-4 Ν 30-DEC-99

30-DEC-99 PDH

5 ŇNW 1/2 - 1 Mile

District nun: Blm well: Dryhole: Operator name: County name: Area name: Township: Base meridian: Locationde: Gissourcec:

#### Ν Υ Revo Oil Co. Los Angeles Any Area 04S SB Not Reported hud

1

Api number: Redrill can: Well status:

Fieldname: Section: Range: Elevation:

OIL\_GAS

CAOG11000204856

03705698 Not Reported Ρ

Any Field 21 14W Not Reported

Comments: Leasename: Epawell: Confidenti: Welldeptha: Redrillfoo: Abandonedd: Directiona: Site id:

Kita Ν Ν 0 0 30-DEC-99 Unknown CAOG11000204856

Not Reported

Wellnumber: Hydraulica: Spuddate:

Completion: Gissymbol:

1 Ν 30-DEC-99

30-DEC-99 PDH

OIL\_GAS

CAOG11000204817

#### 6 East 1/2 - 1 Mile

Blm well:

Dryhole:

Epawell:

Site id:

District nun: 03705645 1 Api number: Ν Redrill can: Not Reported Υ Well status: Ρ Operator name: McQuigg Investment Co. County name: Los Angeles Fieldname: Any Field Area name: Any Area Section: 27 14W Township: 04S Range: SB Not Reported Base meridian: Elevation: Locationde: Not Reported Gissourcec: hud Not Reported Comments: Leasename: Weston Wellnumber: 1 Ν Hydraulica: Ν Confidenti: Ν Spuddate: 30-DEC-99 Welldeptha: 0 Redrillfoo: 0 30-DEC-99 30-DEC-99 Abandonedd: Completion: Directiona: Unknown Gissymbol: PDH CAOG11000204817

TC4340128.2s Page A-12

#### AREA RADON INFORMATION

State Database: CA Radon

Radon Test Results

Zipcode	Num Tests	> 4 pCi/L
90505	63	5

Federal EPA Radon Zone for LOS ANGELES County: 2

Note: Zone 1 indoor average level > 4 pCi/L. : Zone 2 indoor average level >= 2 pCi/L and <= 4 pCi/L. : Zone 3 indoor average level < 2 pCi/L.

Federal Area Radon Information for LOS ANGELES COUNTY, CA

Number of sites tested: 63

Area	Average Activity	% <4 pCi/L	% 4-20 pCi/L	% >20 pCi/L
Living Area - 1st Floor	0.711 pCi/L	98%	2%	0%
Living Area - 2nd Floor	Not Reported	Not Reported	Not Reported	Not Reported
Basement	0.933 pCi/L	100%	0%	0%

# PHYSICAL SETTING SOURCE RECORDS SEARCHED

#### **TOPOGRAPHIC INFORMATION**

USGS 7.5' Digital Elevation Model (DEM)

Source: United States Geologic Survey

EDR acquired the USGS 7.5' Digital Elevation Model in 2002 and updated it in 2006. The 7.5 minute DEM corresponds to the USGS 1:24,000- and 1:25,000-scale topographic quadrangle maps. The DEM provides elevation data with consistent elevation units and projection.

Scanned Digital USGS 7.5' Topographic Map (DRG)

Source: United States Geologic Survey

A digital raster graphic (DRG) is a scanned image of a U.S. Geological Survey topographic map. The map images are made by scanning published paper maps on high-resolution scanners. The raster image is georeferenced and fit to the Universal Transverse Mercator (UTM) projection.

#### HYDROLOGIC INFORMATION

Flood Zone Data: This data, available in select counties across the country, was obtained by EDR in 2003 & 2011 from the Federal Emergency Management Agency (FEMA). Data depicts 100-year and 500-year flood zones as defined by FEMA.

NWI: National Wetlands Inventory. This data, available in select counties across the country, was obtained by EDR in 2002, 2005 and 2010 from the U.S. Fish and Wildlife Service.

#### HYDROGEOLOGIC INFORMATION

AQUIFLOW<sup>R</sup> Information System

Source: EDR proprietary database of groundwater flow information

EDR has developed the AQUIFLOW Information System (AIS) to provide data on the general direction of groundwater flow at specific points. EDR has reviewed reports submitted to regulatory authorities at select sites and has extracted the date of the report, hydrogeologically determined groundwater flow direction and depth to water table information.

#### **GEOLOGIC INFORMATION**

Geologic Age and Rock Stratigraphic Unit

Source: P.G. Schruben, R.E. Arndt and W.J. Bawiec, Geology of the Conterminous U.S. at 1:2,500,000 Scale - A digital representation of the 1974 P.B. King and H.M. Beikman Map, USGS Digital Data Series DDS - 11 (1994).

STATSGO: State Soil Geographic Database

Source: Department of Agriculture, Natural Resources Conservation Services

The U.S. Department of Agriculture's (USDA) Natural Resources Conservation Service (NRCS) leads the national Conservation Soil Survey (NCSS) and is responsible for collecting, storing, maintaining and distributing soil survey information for privately owned lands in the United States. A soil map in a soil survey is a representation of soil patterns in a landscape. Soil maps for STATSGO are compiled by generalizing more detailed (SSURGO) soil survey maps.

SSURGO: Soil Survey Geographic Database

Source: Department of Agriculture, Natural Resources Conservation Services (NRCS) Telephone: 800-672-5559

SSURGO is the most detailed level of mapping done by the Natural Resources Conservation Services, mapping scales generally range from 1:12,000 to 1:63,360. Field mapping methods using national standards are used to construct the soil maps in the Soil Survey Geographic (SSURGO) database. SSURGO digitizing duplicates the original soil survey maps. This level of mapping is designed for use by landowners, townships and county natural resource planning and management.

# PHYSICAL SETTING SOURCE RECORDS SEARCHED

#### LOCAL / REGIONAL WATER AGENCY RECORDS

FEDERAL WATER WELLS

PWS: Public Water Systems

Source: EPA/Office of Drinking Water

Telephone: 202-564-3750

Public Water System data from the Federal Reporting Data System. A PWS is any water system which provides water to at least 25 people for at least 60 days annually. PWSs provide water from wells, rivers and other sources.

PWS ENF: Public Water Systems Violation and Enforcement Data

Source: EPA/Office of Drinking Water

Telephone: 202-564-3750

Violation and Enforcement data for Public Water Systems from the Safe Drinking Water Information System (SDWIS) after August 1995. Prior to August 1995, the data came from the Federal Reporting Data System (FRDS).

USGS Water Wells: USGS National Water Inventory System (NWIS) This database contains descriptive information on sites where the USGS collects or has collected data on surface water and/or groundwater. The groundwater data includes information on wells, springs, and other sources of groundwater.

STATE RECORDS

Water Well Database Source: Department of Water Resources Telephone: 916-651-9648

California Drinking Water Quality Database Source: Department of Public Health

Telephone: 916-324-2319

The database includes all drinking water compliance and special studies monitoring for the state of California since 1984. It consists of over 3,200,000 individual analyses along with well and water system information.

#### **OTHER STATE DATABASE INFORMATION**

California Oil and Gas Well Locations Source: Department of Conservation Telephone: 916-323-1779 Oil and Gas well locations in the state.

#### RADON

State Database: CA Radon Source: Department of Health Services Telephone: 916-324-2208 Radon Database for California

Area Radon Information

Source: USGS Telephone: 703-356-4020 The National Radon Database has been developed by the U.S. Environmental Protection Agency (USEPA) and is a compilation of the EPA/State Residential Radon Survey and the National Residential Radon Survey. The study covers the years 1986 - 1992. Where necessary data has been supplemented by information collected at private sources such as universities and research institutions.

EPA Radon Zones Source: EPA Telephone: 703-356-4020 Sections 307 & 309 of IRAA directed EPA to list and identify areas of U.S. with the potential for elevated indoor radon levels.

# PHYSICAL SETTING SOURCE RECORDS SEARCHED

#### OTHER

Airport Landing Facilities: Private and public use landing facilities Source: Federal Aviation Administration, 800-457-6656

Epicenters: World earthquake epicenters, Richter 5 or greater Source: Department of Commerce, National Oceanic and Atmospheric Administration

California Earthquake Fault Lines: The fault lines displayed on EDR's Topographic map are digitized quaternary fault lines, prepared in 1975 by the United State Geological Survey. Additional information (also from 1975) regarding activity at specific fault lines comes from California's Preliminary Fault Activity Map prepared by the California Division of Mines and Geology.

#### STREET AND ADDRESS INFORMATION

© 2010 Tele Atlas North America, Inc. All rights reserved. This material is proprietary and the subject of copyright protection and other intellectual property rights owned by or licensed to Tele Atlas North America, Inc. The use of this material is subject to the terms of a license agreement. You will be held liable for any unauthorized copying or disclosure of this material.

# Appendix D

# Solana Torrance

Via Valmonte Torrance, CA 90505

Inquiry Number: 4340128.4 June 29, 2015

# **EDR Historical Topographic Map Report**



6 Armstrong Road, 4th Floor Shelton, Connecticut 06484 Toll Free: 800.352.0050 www.edrnet.com

# **EDR Historical Topographic Map Report**

Environmental Data Resources, Inc.s (EDR) Historical Topographic Map Report is designed to assist professionals in evaluating potential liability on a target property resulting from past activities. EDRs Historical Topographic Map Report includes a search of a collection of public and private color historical topographic maps, dating back to the early 1900s.

*Thank you for your business.* Please contact EDR at 1-800-352-0050 with any questions or comments.

#### **Disclaimer - Copyright and Trademark Notice**

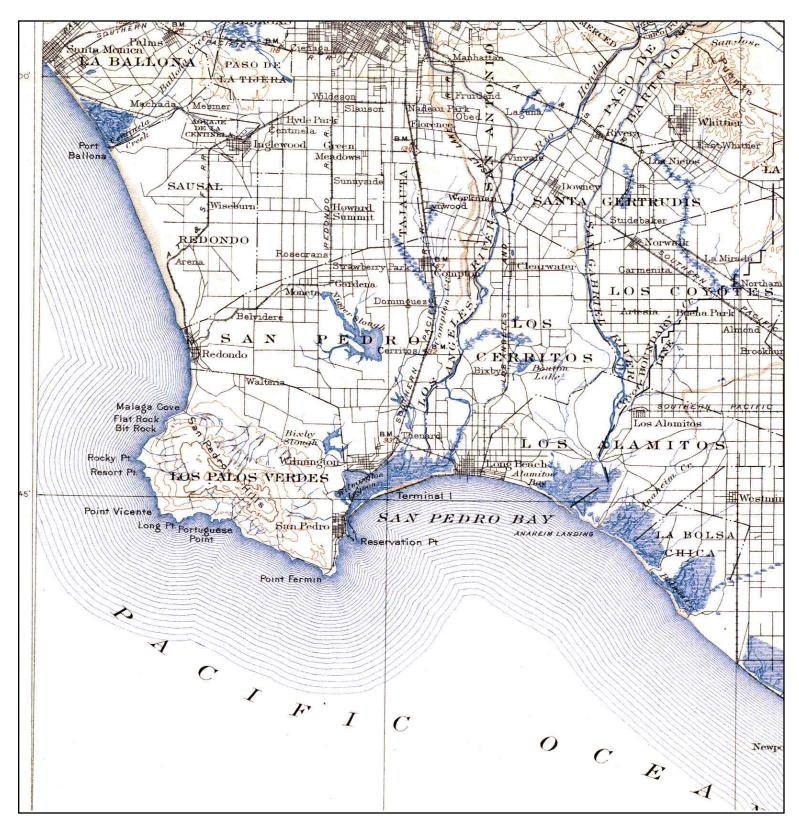
This Report contains certain information obtained from a variety of public and other sources reasonably available to Environmental Data Resources, Inc. It cannot be concluded from this Report that coverage information for the target and surrounding properties does not exist from other sources. **NO WARRANTY EXPRESSED OR IMPLIED, IS MADE WHATSOEVER IN CONNECTION WITH THIS REPORT. ENVIRONMENTAL DATA RESOURCES, INC. SPECIFICALLY DISCLAIMS THE MAKING OF ANY SUCH WARRANTIES, INCLUDING WITHOUT LIMITATION, MERCHANTABILITY OR FITNESS FOR A PARTICULAR USE OR PURPOSE. ALL RISK IS ASSUMED BY THE USER. IN NO EVENT SHALL ENVIRONMENTAL DATA RESOURCES, INC. BE LIABLE TO ANYONE, WHETHER ARISING OUT OF ERRORS OR OMISSIONS, NEGLIGENCE, ACCIDENT OR ANY OTHER CAUSE, FOR ANY LOSS OF DAMAGE, INCLUDING, WITHOUT LIMITATION, SPECIAL, INCIDENTAL, CONSEQUENTIAL, OR EXEMPLARY DAMAGES. ANY LIABILITY ON THE PART OF ENVIRONMENTAL DATA RESOURCES, INC. IS STRICTLY LIMITED TO A REFUND OF THE AMOUNT PAID FOR THIS REPORT.** Purchaser accepts this Report AS IS. Any analyses, estimates, ratings, environmental risk levels or risk codes provided in this Report are provided for illustrative purposes only, and are not intended to provide, nor should they be interpreted as providing any facts regarding, or prediction or forecast of, any environmental risk for any property. Only a Phase I Environmental Site Assessment performed by an environmental professional can provide information regarding the environmental risk for any property. Additionally, the information provided in this Report is not to be construed as legal advice.

Copyright 2015 by Environmental Data Resources, Inc. All rights reserved. Reproduction in any media or format, in whole or in part, of any report or map of Environmental Data Resources, Inc., or its affiliates, is prohibited without prior written permission.

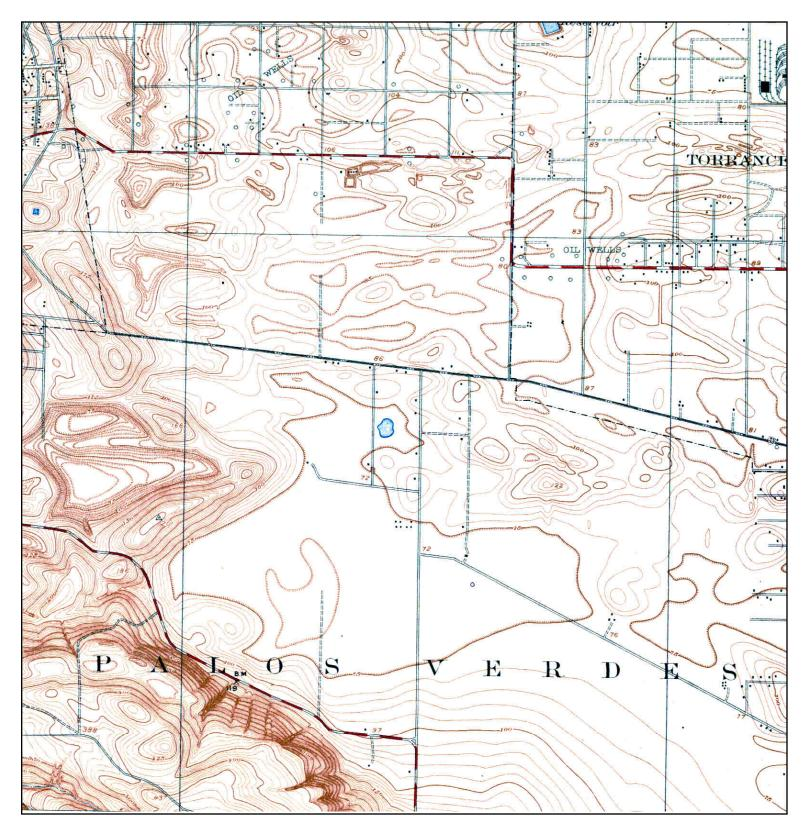
EDR and its logos (including Sanborn and Sanborn Map) are trademarks of Environmental Data Resources, Inc. or its affiliates. All other trademarks used herein are the property of their respective owners.




N A	TARGET QU NAME: MAP YEAR: SERIES: SCALE:	REDONDO	SITE NAME: ADDRESS: LAT/LONG:	Solana Torrance Via Valmonte Torrance, CA 90505 33.797 / -118.3515	CLIENT: CONTACT: INQUIRY#: RESEARCH	Kennedy/Jenks Consultants Robert Sia 4340128.4 DATE: 06/29/2015
-----	--	---------	-------------------------------------	---	--	--



	TARGET QU NAME: MAP YEAR: SERIES: SCALE:	SOUTHERN CA SHEET 1	ADDRESS:	Solana Torrance Via Valmonte Torrance, CA 90505 33.797 / -118.3515	CLIENT: CONTACT: INQUIRY#: RESEARCH I	Kennedy/Jenks Consultants Robert Sia 4340128.4 DATE: 06/29/2015
--	--	---------------------	----------	---	--	--



	ADJOINING					
	NAME:	TORRANCE	SITE NAME:	Solana Torrance	CLIENT:	Kennedy/Jenks Consultants
N	MAP YEAR:	1924	ADDRESS:	Via Valmonte	CONTACT:	Robert Sia
				Torrance, CA 90505	INQUIRY#:	4340128.4
	SERIES:	6	LAT/LONG:	33.797 / -118.3515	RESEARCH	DATE: 06/29/2015
	SCALE:	1:24000				



TARGET QUADNAME:SAN PEDRO HILLSMAP YEAR:1928

SERIES: 7.5 SCALE: 1:24000

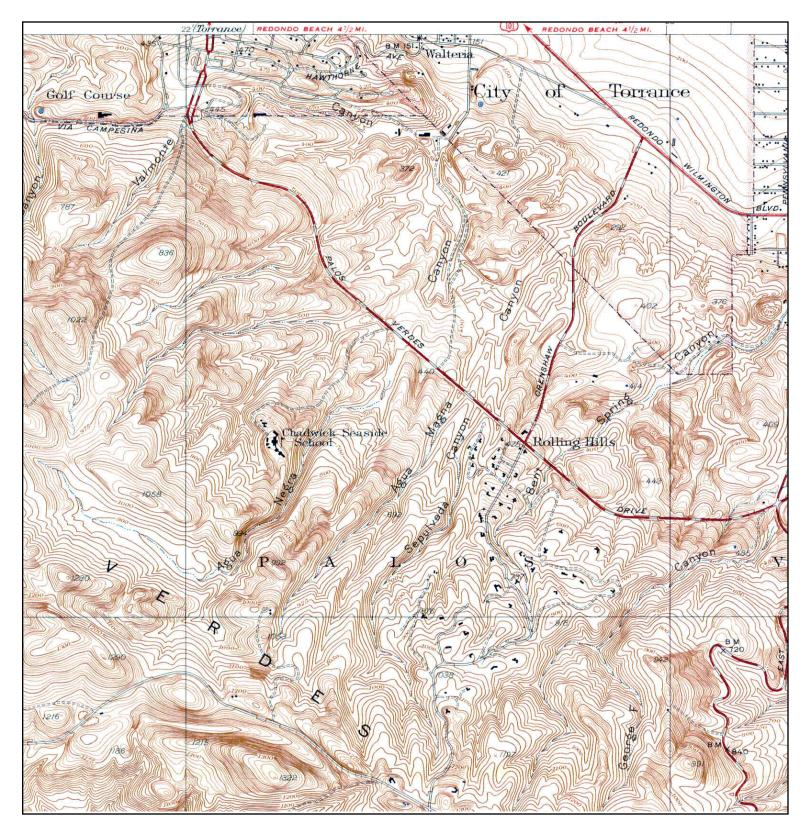
Ν

SITE NAME: Solana Torrance ADDRESS: Via Valmonte Torrance, CA 90505 LAT/LONG: 33.797 / -118.3515

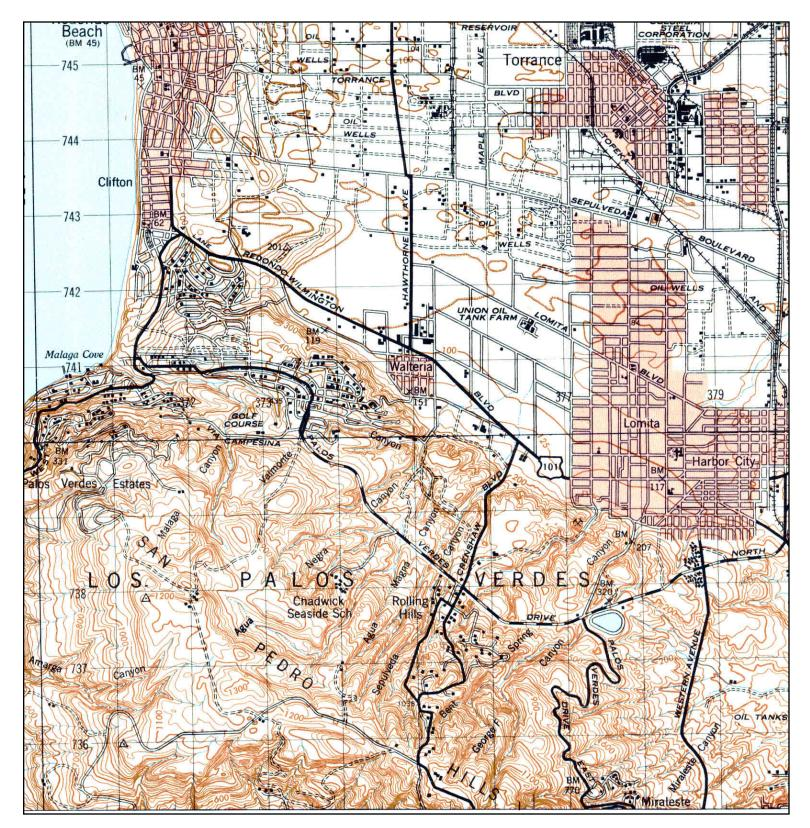
CLIENT: Kennedy/Jenks Consultants CONTACT: Robert Sia INQUIRY#: 4340128.4 RESEARCH DATE: 06/29/2015



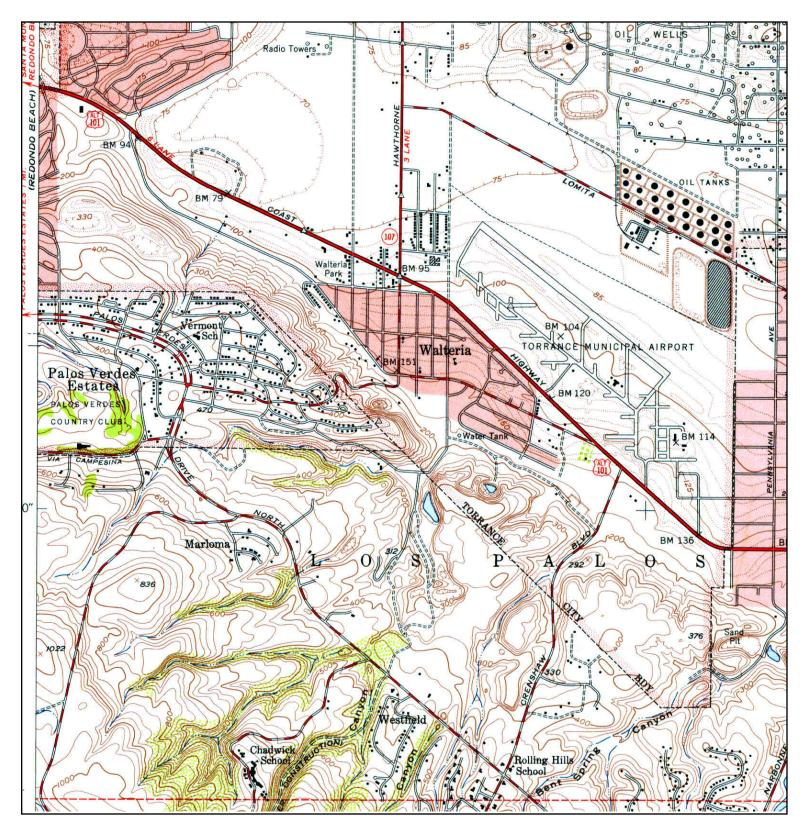
	ADJOINING	QUAD				
	NAME:	TORRANCE	SITE NAME:	Solana Torrance	CLIENT:	Kennedy/Jenks Consultants
N	MAP YEAR:	1934	ADDRESS:	Via Valmonte	CONTACT:	Robert Sia
				Torrance, CA 90505	INQUIRY#:	4340128.4
	SERIES:	6	LAT/LONG:	33.797 / -118.3515	RESEARCH	DATE: 06/29/2015
	SCALE:	1:24000				



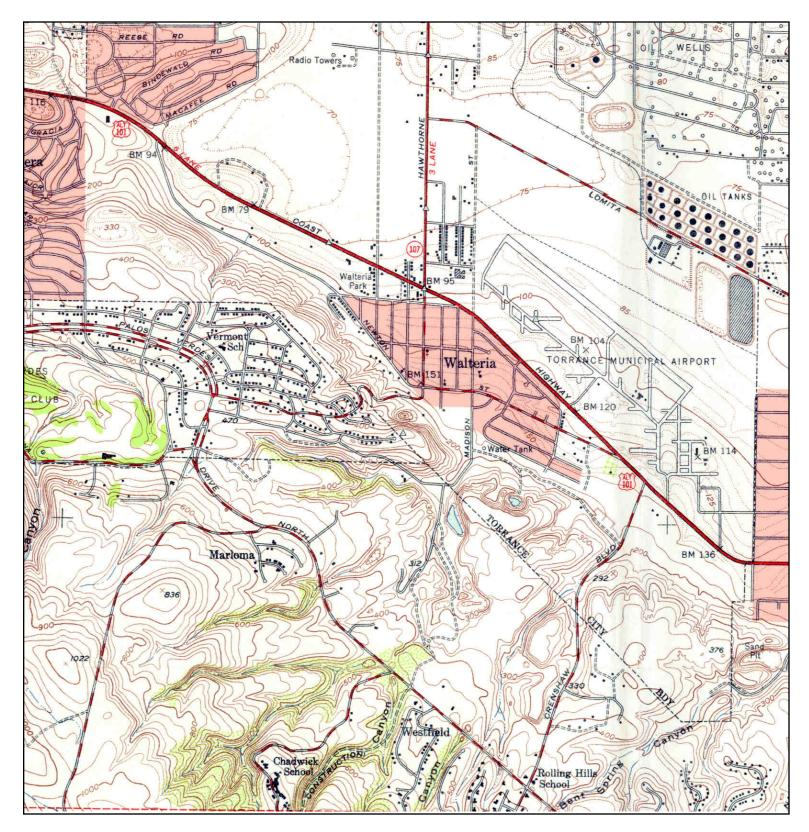
N	TARGET QU NAME: MAP YEAR: SERIES:	SAN PEDRO HILL 1942 6	ADDRESS:	Solana Torrance Via Valmonte Torrance, CA 90505 33.797 / -118.3515	CLIENT: CONTACT: INQUIRY#: RESEARCH	Kennedy/Jenks Consultants Robert Sia 4340128.4 DATE: 06/29/2015
	SCALE:	1:24000				



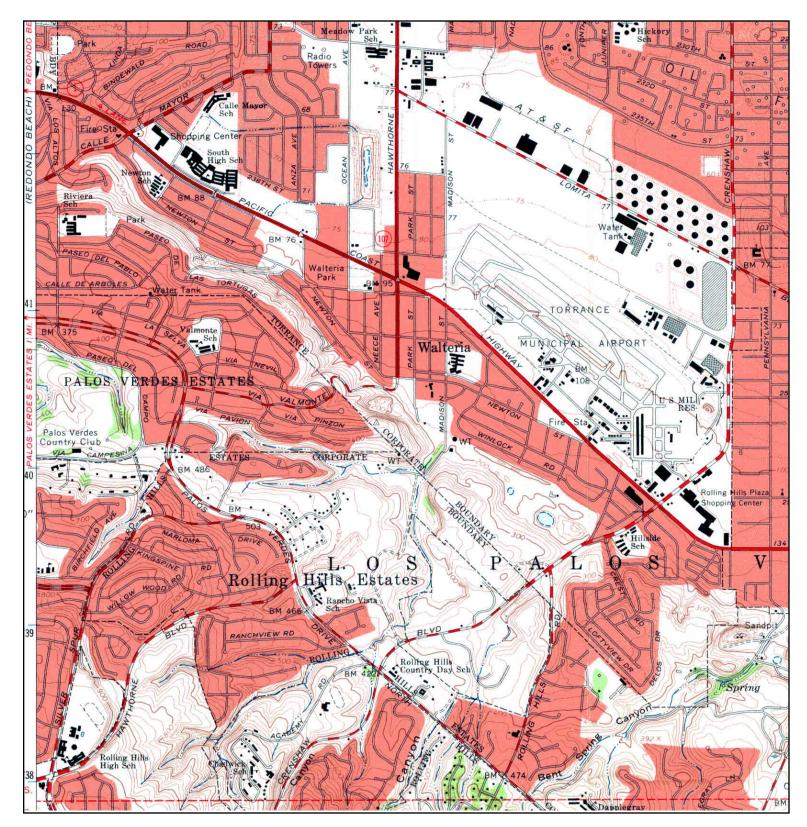
NAME: REDONDO MAP YEAR: 1948 SERIES: 15 SCALE: 1:50000 ADDRESS: Via Valmonte Torrance, CA 90505 LAT/LONG: 33.797 / -118.3515 CONTAC INQUIRY RESEAR	
---	--



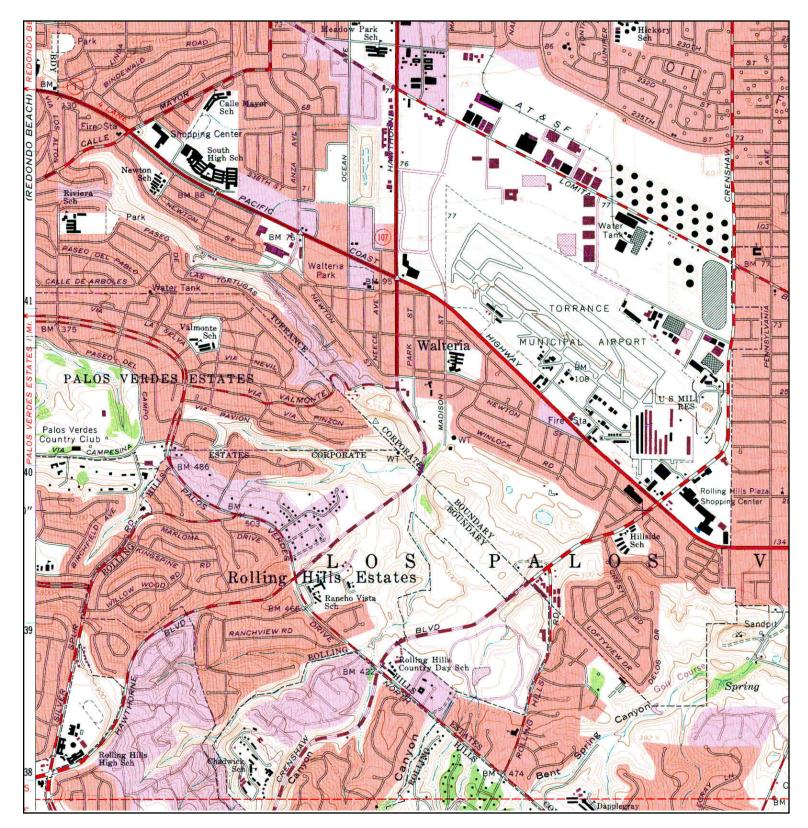
× ▲	TARGET QUAD NAME: TORRANCE MAP YEAR: 1951 SERIES: 7.5 SCALE: 1:24000	SITE NAME: Solana Torrance ADDRESS: Via Valmonte Torrance, CA 90505 LAT/LONG: 33.797 / -118.3515	CLIENT: Kennedy/Jenks Consultants CONTACT: Robert Sia INQUIRY#: 4340128.4 RESEARCH DATE: 06/29/2015
--------	--	---	--



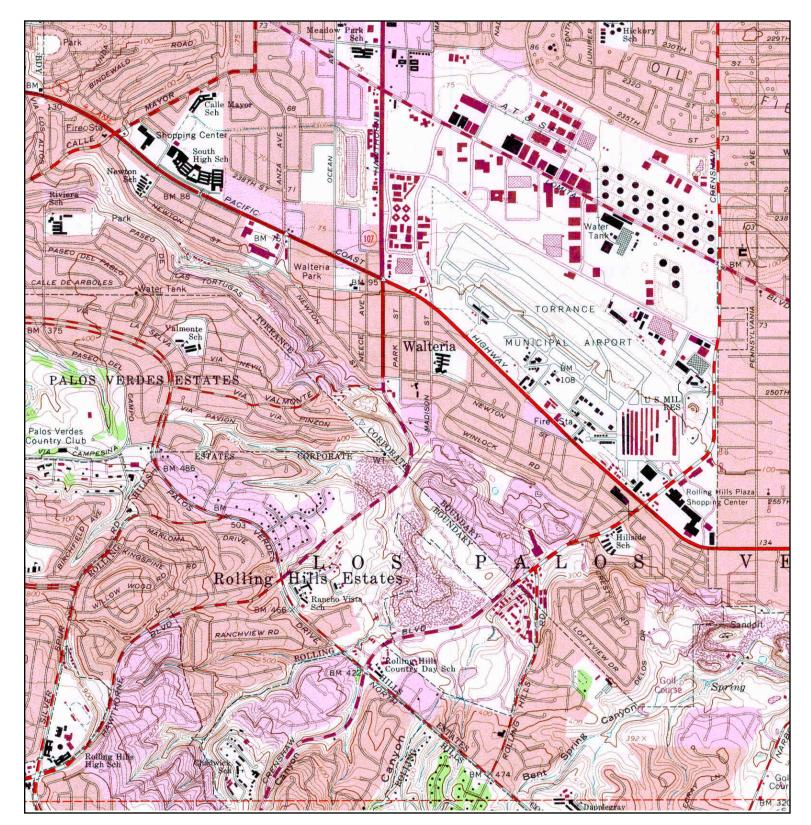
N A	TARGET QU NAME: MAP YEAR:	LONGBEACH VICINITY 30F3	ADDRESS:	Solana Torrance Via Valmonte Torrance, CA 90505 33.797 / -118.3515	CLIENT: CONTACT: INQUIRY#: RESEARCH	Kennedy/Jenks Consultants Robert Sia 4340128.4 DATE: 06/29/2015
	SERIES: SCALE:	7.5 1:24000				



N A	TARGET QUAD NAME: TORRANCE MAP YEAR: 1964 SERIES: 7.5 SCALE: 1:24000	SITE NAME: Solana Torrance ADDRESS: Via Valmonte Torrance, CA 90505 LAT/LONG: 33.797 / -118.3515	CLIENT: Kennedy/Jenks Consultants CONTACT: Robert Sia INQUIRY#: 4340128.4 RESEARCH DATE: 06/29/2015
-----	--	---	--



TARGET QUAD NAME: TORRANCE MAP YEAR: 1972 PHOTOREVISED FROM :1 SERIES: 7.5 SCALE: 1:24000	ADDRESS:	Torrance, CA 90505	CLIENT: CONTACT: INQUIRY#: RESEARCH	Kennedy/Jenks Consultants Robert Sia 4340128.4 DATE: 06/29/2015
SCALE: 1:24000				



# Appendix E

EDR Aerial Photo Decade Package

# Solana Torrance

Via Valmonte Torrance, CA 90505

Inquiry Number: 4340128.12 June 30, 2015

# The EDR Aerial Photo Decade Package



6 Armstrong Road, 4th Floor Shelton, Connecticut 06484 Toll Free: 800.352.0050 www.edrnet.com

# **EDR Aerial Photo Decade Package**

Environmental Data Resources, Inc. (EDR) Aerial Photo Decade Package is a screening tool designed to assist environmental professionals in evaluating potential liability on a target property resulting from past activities. EDR's professional researchers provide digitally reproduced historical aerial photographs, and when available, provide one photo per decade.

When delivered electronically by EDR, the aerial photo images included with this report are for ONE TIME USE ONLY. Further reproduction of these aerial photo images is prohibited without permission from EDR. For more information contact your EDR Account Executive.

*Thank you for your business.* Please contact EDR at 1-800-352-0050 with any questions or comments.

#### **Disclaimer - Copyright and Trademark Notice**

This Report contains certain information obtained from a variety of public and other sources reasonably available to Environmental Data Resources, Inc. It cannot be concluded from this Report that coverage information for the target and surrounding properties does not exist from other sources. **NO WARRANTY EXPRESSED OR IMPLIED, IS MADE WHATSOEVER IN CONNECTION WITH THIS REPORT. ENVIRONMENTAL DATA RESOURCES, INC. SPECIFICALLY DISCLAIMS THE MAKING OF ANY SUCH WARRANTIES, INCLUDING WITHOUT LIMITATION, MERCHANTABILITY OR FITNESS FOR A PARTICULAR USE OR PURPOSE. ALL RISK IS ASSUMED BY THE USER. IN NO EVENT SHALL ENVIRONMENTAL DATA RESOURCES, INC. BE LIABLE TO ANYONE, WHETHER ARISING OUT OF ERRORS OR OMISSIONS, NEGLIGENCE, ACCIDENT OR ANY OTHER CAUSE, FOR ANY LOSS OF DAMAGE, INCLUDING, WITHOUT LIMITATION, SPECIAL, INCIDENTAL, CONSEQUENTIAL, OR EXEMPLARY DAMAGES. ANY LIABILITY ON THE PART OF ENVIRONMENTAL DATA RESOURCES, INC. IS STRICTLY LIMITED TO A REFUND OF THE AMOUNT PAID FOR THIS REPORT.** Purchaser accepts this Report AS IS. Any analyses, estimates, ratings, environmental risk levels or risk codes provided in this Report are provided for illustrative purposes only, and are not intended to provide, nor should they be interpreted as providing any facts regarding, or prediction or forecast of, any environmental risk for any property. Only a Phase I Environmental Site Assessment performed by an environmental professional can provide information regarding the environmental risk for any property. Additionally, the information provided in this Report is not to be construed as legal advice.

Copyright 2015 by Environmental Data Resources, Inc. All rights reserved. Reproduction in any media or format, in whole or in part, of any report or map of Environmental Data Resources, Inc., or its affiliates, is prohibited without prior written permission.

EDR and its logos (including Sanborn and Sanborn Map) are trademarks of Environmental Data Resources, Inc. or its affiliates. All other trademarks used herein are the property of their respective owners.


## **Date EDR Searched Historical Sources:**

Aerial Photography June 30, 2015

## **Target Property:**

Via Valmonte Torrance, CA 90505


<u>Year</u>	<u>Scale</u>	Details	<u>Source</u>
1928	Aerial Photograph. Scale: 1"=500'	Flight Year: 1928	USGS
1947	Aerial Photograph. Scale: 1"=500'	Flight Year: 1947	Fairchild
1954	Aerial Photograph. Scale: 1"=500'	Flight Year: 1954	USGS
1963	Aerial Photograph. Scale: 1"=500'	Flight Year: 1963	USGS
1970	Aerial Photograph. Scale: 1"=500'	Flight Year: 1970	USGS
1977	Aerial Photograph. Scale: 1"=500'	Flight Year: 1977	USGS
1981	Aerial Photograph. Scale: 1"=500'	Flight Year: 1981	USGS
1989	Aerial Photograph. Scale: 1"=500'	Flight Year: 1989	USGS
1990	Aerial Photograph. Scale: 1"=500'	Flight Year: 1990	USGS
1994	Aerial Photograph. Scale: 1"=500'	/DOQQ - acquisition dates: 1994	USGS/DOQQ
2002	Aerial Photograph. Scale: 1"=500'	Flight Year: 2002	USGS
2005	Aerial Photograph. Scale: 1"=500'	Flight Year: 2005	USDA/NAIP
2009	Aerial Photograph. Scale: 1"=500'	Flight Year: 2009	USDA/NAIP
2010	Aerial Photograph. Scale: 1"=500'	Flight Year: 2010	USDA/NAIP
2012	Aerial Photograph. Scale: 1"=500'	Flight Year: 2012	USDA/NAIP















		1 1 1
	<b>治在自然已</b> 然	Alle an and
	<b>学日母的星</b> 星	
	States of the states of the states	
		LIDE SALE ANT
	(二)[[]]]	
		A CONTRACTOR
	ि रिकेन	
	CHES .	TT DE DE SAL
	1 Carlos Carlos	
	A CAR	The Control
	aller -	
		Mar M
INQUIRY #: _4340128.12 ♀ N	1. Calles	
YEAR: 1981	1 2 11 -	
= 500'	and the settled	




INQUIRY #: <u>4340128.12</u> YEAR: <u>1990</u>		
= 500'	A AM /A	













# Appendix F

EDR Sanborn Fire Insurance Maps

# Solana Torrance

Via Valmonte Torrance, CA 90505

Inquiry Number: 4340128.3 June 29, 2015

# **Certified Sanborn® Map Report**



6 Armstrong Road, 4th Floor Shelton, Connecticut 06484 Toll Free: 800.352.0050 www.edrnet.com

# Certified Sanborn® Map Report

Site Name:

Solana Torrance Via Valmonte Torrance, CA 90505

#### **Client Name:**

Kennedy/Jenks Consultants 3210 El Camino Real Suite 150 Irvine, CA 92602-0000

EDR Inquiry # 4340128.3 Contact: Robert Sia

The Sanborn Library has been searched by EDR and maps covering the target property location as provided by Kennedy/Jenks Consultants were identified for the years listed below. The Sanborn Library is the largest, most complete collection of fire insurance maps. The collection includes maps from Sanborn, Bromley, Perris & Browne, Hopkins, Barlow, and others. Only Environmental Data Resources Inc. (EDR) is authorized to grant rights for commercial reproduction of maps by the Sanborn Library LLC, the copyright holder for the collection. Results can be authenticated by visiting www.edrnet.com/sanborn.

The Sanborn Library is continually enhanced with newly identified map archives. This report accesses all maps in the collection as of the day this report was generated.

#### Certified Sanborn Results:

Site Name:	Solana Torrance
Address:	Via Valmonte
City, State, Zip:	Torrance, CA 90505
Cross Street:	
P.O. #	NA
Project:	Solana Torrance Phase I ESA
Certification #	8329-4AA3-ABF2

#### UNMAPPED PROPERTY

This report certifies that the complete holdings of the Sanborn Library, LLC collection have been searched based on client supplied target property information, and fire insurance maps covering the target property were not found.



Sanborn® Library search results Certification # 8329-4AA3-ABF2

The Sanborn Library includes more than 1.2 million fire insurance maps from Sanborn, Bromley, Perris & Browne, Hopkins, Barlow and others which track historical property usage in approximately 12,000 American cities and towns. Collections searched:

Library of Congress
 University Publications of America
 EDR Private Collection

The Sanborn Library LLC Since 1866™

#### Limited Permission To Make Copies

Kennedy/Jenks Consultants (the client) is permitted to make up to FIVE photocopies of this Sanborn Map transmittal and each fire insurance map accompanying this report solely for the limited use of its customer. No one other than the client is authorized to make copies. Upon request made directly to an EDR Account Executive, the client may be permitted to make a limited number of additional photocopies. This permission is conditioned upon compliance by the client, its customer and their agents with EDR's copyright policy; a copy of which is available upon request.

#### **Disclaimer - Copyright and Trademark notice**

This Report contains certain information obtained from a variety of public and other sources reasonably available to Environmental Data Resources, Inc. It cannot be concluded from this Report that coverage information for the target and surrounding properties does not exist from other sources. NO WARRANTY EXPRESSED OR IMPLIED, IS MADE WHATSOEVER IN CONNECTION WITH THIS REPORT. ENVIRONMENTAL DATA RESOURCES, INC. SPECIFICALLY DISCLAIMS THE MAKING OF ANY SUCH WARRANTIES, INCLUDING WITHOUT LIMITATION, MERCHANTABILITY OR FITNESS FOR A PARTICULAR USE OR PURPOSE. ALL RISK IS ASSUMED BY THE USER. IN NO EVENT SHALL ENVIRONMENTAL DATA RESOURCES, INC. BE LIABLE TO ANYONE, WHETHER ARISING OUT OF ERRORS OR OMISSIONS, NEGLIGENCE, ACCIDENT OR ANY OTHER CAUSE, FOR ANY LOSS OF DAMAGE, INCLUDING, WITHOUT LIMITATION, SPECIAL, INCIDENTAL CONSEQUENTIAL, OR EXEMPLARY DAMAGES. ANY LIABILITY ON THE PART OF ENVIRONMENTAL DATA RESOURCES, INC. IS STRICTLY LIMITED TO A REFUND OF THE AMOUNT PAID FOR THIS REPORT. Purchaser accepts this Report "AS IS". Any analyses, estimates, ratings, environmental risk for any property. Only a Phase I Environmental Site Assessment performed by an environmental professional can provide information regarding the environmental risk for any property. Additionally, the information provided in this Report is not to be construed as legal advice.

Copyright 2015 by Environmental Data Resources, Inc. All rights reserved. Reproduction in any media or format, in whole or in part, of any report or map of Environmental Data Resources, Inc., or its affiliates, is prohibited without prior written permission.

EDR and its logos (including Sanborn and Sanborn Map) are trademarks of Environmental Data Resources, Inc. or its affiliates. All other trademarks used herein are the property of their respective owners.

6/29/15

# Appendix G

EDR City Directory

### Solana Torrance

Via Valmonte Torrance, CA 90505

Inquiry Number: 4340128.5 June 30, 2015

# The EDR-City Directory Abstract



6 Armstrong Road Shelton, CT 06484 800.352.0050 www.edrnet.com

### **TABLE OF CONTENTS**

#### **SECTION**

**Executive Summary** 

Findings

**City Directory Images** 

*Thank you for your business.* Please contact EDR at 1-800-352-0050 with any questions or comments.

#### **Disclaimer - Copyright and Trademark Notice**

This Report contains certain information obtained from a variety of public and other sources reasonably available to Environmental Data Resources, Inc. It cannot be concluded from this Report that coverage information for the target and surrounding properties does not exist from other sources. NO WARRANTY EXPRESSED OR IMPLIED, IS MADE WHATSOEVER IN CONNECTION WITH THIS REPORT. ENVIRONMENTAL DATA RESOURCES, INC. SPECIFICALLY DISCLAIMS THE MAKING OF ANY SUCH WARRANTIES, INCLUDING WITHOUT LIMITATION, MERCHANTABILITY OR FITNESS FOR A PARTICULAR USE OR PURPOSE. ALL RISK IS ASSUMED BY THE USER. IN NO EVENT SHALL ENVIRONMENTAL DATA RESOURCES, INC. BE LIABLE TO ANYONE, WHETHER ARISING OUT OF ERRORS OR OMISSIONS, NEGLIGENCE, ACCIDENT OR ANY OTHER CAUSE, FOR ANY LOSS OR DAMAGE, INCLUDING. WITHOUT LIMITATION, SPECIAL, INCIDENTAL, CONSEQUENTIAL, OR EXEMPLARY DAMAGES. ANY LIABILITY ON THE PART OF ENVIRONMENTAL DATA RESOURCES, INC. IS STRICTLY LIMITED TO A REFUND OF THE AMOUNT PAID FOR THIS REPORT. Purchaser accepts this Report "AS IS". Any analyses, estimates, ratings, environmental risk levels or risk codes provided in this Report are provided for illustrative purposes only, and are not intended to provide, nor should they be interpreted as providing any facts regarding, or prediction orforecast of, any environmental risk for any property. Only a Phase I Environmental Site Assessment performed by an environmental professional can provide information regarding the environmental risk for any property. Additionally, the information provided in this Report is not to be construed as legal advice.

Copyright 2015 by Environmental Data Resources, Inc. All rights reserved. Reproduction in any media or format, in whole or in part, of any report or map of Environmental Data Resources, Inc. or its affiliates is prohibited without prior written permission.

EDR and its logos (including Sanborn and Sanborn Map) are trademarks of Environmental Data Resources, Inc. or its affiliates. All other trademarks used herein are the property of their respective owners.

## **EXECUTIVE SUMMARY**

#### DESCRIPTION

Environmental Data Resources, Inc.'s (EDR) City Directory Abstract is a screening tool designed to assist environmental professionals in evaluating potential liability on a target property resulting from past activities. EDR's City Directory Abstract includes a search and abstract of available city directory data. For each address, the directory lists the name of the corresponding occupant at five year intervals.

Business directories including city, cross reference and telephone directories were reviewed, if available, at approximately five year intervals for the years spanning 1920 through 2013. This report compiles information gathered in this review by geocoding the latitude and longitude of properties identified and gathering information about properties within 660 feet of the target property.

A summary of the information obtained is provided in the text of this report.

#### **RESEARCH SUMMARY**

The following research sources were consulted in the preparation of this report. An "X" indicates where information was identified in the source and provided in this report.

<u>Year</u>	<u>Source</u>	<u>TP</u>	<u>Adjoining</u>	<u>Text Abstract</u>	<u>Source Image</u>
2013	Cole Information Services	-	х	Х	-
2008	Cole Information Services	-	х	Х	-
2006	Haines Company	-	-	-	-
2004	Haines Company	-	-	-	-
2003	Haines & Company	-	-	-	-
2001	Haines & Company, Inc.	-	Х	Х	-
2000	Haines	-	-	-	-
1999	Haines Company	-	-	-	-
1996	GTE	-	-	-	-
1995	Pacific Bell Telephone Co	-	Х	Х	-
1992	PACIFIC BELL WHITE PAGES	-	-	-	-
1991	Pacific Bell	-	-	-	-
1990	PACIFIC BELL WHITE PAGES	-	-	-	-
1986	Pacific Bell	-	-	-	-
1985	Pacific Bell	-	х	Х	-
1981	Pacific Telephone	-	-	-	-
1980	Pacific Telephone	-	х	Х	-
1976	R.L. Polk & Co Publishers	-	-	-	-
1975	Pacific Telephone	-	х	Х	-
1972	R. L. Polk & Co.	-	-	-	-
1971	R. L. Polk & Co.	-	-	-	-
1970	Pacific Telephone	-	х	Х	-
1969	Pacific Telephone	-	-	-	-
1967	R. L. Polk & Co.	-	-	-	-
1966	Pacific Telephone	-	-	-	-

## **EXECUTIVE SUMMARY**

<u>Year</u>	<u>Source</u>	<u>TP</u>	<u>Adjoining</u>	<u>Text Abstract</u>	Source Image
1965	GTE	-	-	-	-
1964	Pacific Telephone	-	Х	Х	-
1963	Pacific Telephone	-	-	-	-
1962	Pacific Telephone	-	-	-	-
1961	R. L. Polk & Co.	-	-	-	-
1960	Pacific Telephone	-	-	-	-
1958	Pacific Telephone	-	-	-	-
1957	Pacific Telephone	-	Х	Х	-
1956	Pacific Telephone	-	-	-	-
1955	R. L. Polk & Co.	-	-	-	-
1954	R. L. Polk & Co.	-	-	-	-
1952	Los Angeles Directory Co.	-	-	-	-
1951	Los Angeles Directory Co.	-	-	-	-
1950	Pacific Telephone	-	-	-	-
1949	Los Angeles Directory Co.	-	-	-	-
1948	Associated Telephone Company, Ltd.	-	-	-	-
1947	Pacific Directory Co.	-	-	-	-
1946	Western Directory Co.	-	Х	Х	-
1945	R. L. Polk & Co.	-	-	-	-
1944	R. L. Polk & Co.	-	-	-	-
1942	Los Angeles Directory Co.	-	-	-	-
1940	Los Angeles Directory Co.	-	-	-	-
1939	Los Angeles Directory Co.	-	-	-	-
1938	Los Angeles Directory Company Publishers	-	-	-	-
1937	Los Angeles Directory Co.	-	-	-	-
1936	Los Angeles Directory Co.	-	-	-	-
1935	Los Angeles Directory Co.	-	-	-	-
1934	Los Angeles Directory Co.	-	-	-	-
1933	Los Angeles Directory Co.	-	-	-	-
1932	Los Angeles Directory Co.	-	-	-	-
1931	TRIBUNE-NEWS PUBLISHING CO.	-	-	-	-
1930	Los Angeles Directory Co.	-	-	-	-
1929	Los Angeles Directory Co.	-	-	-	-
1928	Los Angeles Directory Co.	-	-	-	-
1927	Los Angeles Directory Co.	-	-	-	-
1926	Los Angeles Directory Co.	-	-	-	-
1925	Los Angeles Directory Co.	-	-	-	-
1924	Los Angeles Directory Co.	-	-	-	-
1923	Los Angeles Directory Co.	-	-	-	-
1921	Los Angeles Directory Co.	-	-	-	_
1920	Los Angeles Directory Co.	_	-	-	_

## **EXECUTIVE SUMMARY**

#### SELECTED ADDRESSES

The following addresses were selected by the client, for EDR to research. An "X" indicates where information was identified.

#### <u>Address</u>

<u>Type</u>

<u>Findings</u>

Hawthorne Boulevard

Client Entered

#### TARGET PROPERTY INFORMATION

#### ADDRESS

Via Valmonte Torrance, CA 90505

#### **FINDINGS DETAIL**

Target Property research detail.

#### ADJOINING PROPERTY DETAIL

The following Adjoining Property addresses were researched for this report. Detailed findings are provided for each address.

#### HAWTHORNE AVE

24851 HAWTHORNE AVE			
<u>Year</u>	<u>Uses</u>	<u>Source</u>	
1964	DINWIDDIE HOWARD G	Pacific Telephone	
24890 HA	WTHORNE AVE		
<u>Year</u>	<u>Uses</u>	<u>Source</u>	
1964	HERRICK JOHN T	Pacific Telephone	
24900 HA	24900 HAWTHORNE AVE		
<u>Year</u>	<u>Uses</u>	<u>Source</u>	
1957	GLABE DAVID	Pacific Telephone	
25151 HA	WTHORNE AVE		
<u>Year</u>	<u>Uses</u>	<u>Source</u>	
1975	PASS RONALD C ATTY	Pacific Telephone	

#### HAWTHORNE BLVD

#### 24520 HAWTHORNE BLVD

<u>Year</u>	<u>Uses</u>	<u>Source</u>
2013	ANORGA ALINA LCSW	Cole Information Services
	SWORD MEDICAL CENTER	Cole Information Services
	POWER QC INC	Cole Information Services
	MENDELSON SHERRY MD INC	Cole Information Services
	LARGOZA LEO INSURANCE SERVICES	Cole Information Services
	DUSHENKO TERRANCE W PHD PHD	Cole Information Services
	CONCEPTS IN YARN & NEEDLEPOINT	Cole Information Services
	STEPHENSON JOHN PHD	Cole Information Services
	ARCS FOUNDATION INC	Cole Information Services
	DOMINIQUE BENAVIDES PHD	Cole Information Services
	ELAN BENEFITS INC	Cole Information Services
	DORIN PAUL F PHD	Cole Information Services
	EDWARD JONES FINANCIAL ADVISOR CH	Cole Information Services
	INVESTIGATIVE TESTING SERVICES	Cole Information Services

<u>Year</u>	<u>Uses</u>	<u>Source</u>
2013	GREGSON ROBBIN I MFCC	Cole Information Services
	GREGSON ROBBIN I MFT	Cole Information Services
	NAKAMURA LILLY D PHD	Cole Information Services
2008	SWORD MEDICAL HAIR RESTORATION	Cole Information Services
	SHERRY K MENDELSON MD	Cole Information Services
	BUCK G JOSEPH ATTORNEY	Cole Information Services
	E LAN BENEFITS INC	Cole Information Services
	RANDALL S SWORD MD INC	Cole Information Services
	MARK YOUNG	Cole Information Services
	GREGSON ROBBIN I MFCC	Cole Information Services
	FAY TECH SERVICES INC	Cole Information Services
	DION JANET MFT	Cole Information Services
	PATRICK JORDAN	Cole Information Services
	ABDON TECH	Cole Information Services
	ARCS FOUNDATION INC	Cole Information Services
	PEP	Cole Information Services
	MAIN STREET FINANCIAL	Cole Information Services
	EDWARD D JONES & CO LP	Cole Information Services
	POWER QC INC	Cole Information Services
2001	SANDMINTL	Haines & Company, Inc.
	BUILDING ALLPLACES	Haines & Company, Inc.
24530 HA	WTHORNE BLVD	
<u>Year</u>	<u>Uses</u>	<u>Source</u>
2013	RESTAURANT CHRISTINE	Cole Information Services
2008	RESTAURANT CHRISTINE	Cole Information Services
	MICHAEL & ROBERTS MELANGE	Cole Information Services
2001	CHRISTINE	Haines & Company, Inc.
24532 HA	WTHORNE BLVD	
<u>Year</u>	<u>Uses</u>	<u>Source</u>
2001	KASDENSMEMEET	Haines & Company, Inc.
24534 HA	WTHORNE BLVD	
<u>Year</u>	<u>Uses</u>	<u>Source</u>
2001	XXXX	Haines & Company, Inc.
24536 HA	WTHORNE BLVD	
<u>Year</u>	<u>Uses</u>	<u>Source</u>
2013	ELIOPULOS JEWELERS	Cole Information Services

<u>Year</u>	Uses	<u>Source</u>
2008	ELIOPULOS JEWELERS JEWELERS LOUPE	Cole Information Services
2001	KASDENS ANTIQUES	Haines & Company, Inc.
24538 HA	WTHORNE BLVD	
<u>Year</u>	<u>Uses</u>	<u>Source</u>
2001	XXXX	Haines & Company, Inc.
24540 H <i>A</i>	WTHORNE BLVD	
<u>Year</u>	<u>Uses</u>	<u>Source</u>
2001	хххх	Haines & Company, Inc.
24542 HA	WTHORNE BLVD	
<u>Year</u>	<u>Uses</u>	<u>Source</u>
2008	JFI ENTERPRISES INC	Cole Information Services
2001	FLEMING JOHN INTRS	Haines & Company, Inc.
24544 H <i>A</i>	WTHORNE BLVD	
<u>Year</u>	<u>Uses</u>	<u>Source</u>
2008	BAY BODY BALANCE	Cole Information Services
	IMAGE PILATES	Cole Information Services
2001	ME AND MY BABY	Haines & Company, Inc.
24546 H <i>A</i>	WTHORNE BLVD	
<u>Year</u>	<u>Uses</u>	<u>Source</u>
2008	DESIGN PLACE	Cole Information Services
	MH INTERIORS	Cole Information Services
2001	DESIGNPLACETHE	Haines & Company, Inc.
24548 HA	WTHORNE BLVD	
<u>Year</u>	<u>Uses</u>	<u>Source</u>
2013	THERAPEUTICA INC	Cole Information Services
2008	MASTER DESIGN OUTLET	Cole Information Services
2001	ELIOPULOSJEWELERS	Haines & Company, Inc.
24550 H <i>A</i>	WTHORNE BLVD	
<u>Year</u>	<u>Uses</u>	<u>Source</u>
2013	PETER & SEIKO HAIR STUDIO	Cole Information Services
2008	PETER & SEIKO HAIR STUDIO	Cole Information Services

2001

PETER&SEIKOHAIR

Services **Cole Information Services** Haines & Company, Inc.

#### 24552 HAWTHORNE BLVD

2013	LONGSTREET LESA INTERIORS
2008	LONGSTREET LESA INTERIORS
2001	LISA LONGSTRTINTRS

#### 24554 HAWTHORNE BLVD

<u>Year</u>	<u>Uses</u>
0004	

2001 XXXX

#### 24558 HAWTHORNE BLVD

<u>Year</u>	<u>Uses</u>
2013	MISTRO BAKERY
2008	MICHAEL ROBERTS ROGER MELNG
	MISTO CAFE & BAKERY
2001	MISTO CAFFE&BAKERY

#### 24564 HAWTHORNE BLVD

<u>Year</u>	<u>Uses</u>	<u>Source</u>
2013	COASTLINE EQUITY	Cole Inform
	BOONE KYLE PHD	Cole Inform
	CANTOR ELLEN ASID CID	Cole Inform
	CASTLEFORD CONSTRUCTION SERVICES	Cole Inform
	SOUTH BAY LITERACY COUNCIL	Cole Inform
	INTERNATIONAL TECHNOLOGIES & SERVICE	Cole Inform
	MORALESRAYA GLORIA Y LCSW	Cole Inform
2008	MAGIC MUSIC BOX INC	Cole Inform
	CREST RIDGE ROOFING CO	Cole Inform
	MORALES RAYA GLORIA Y LCSW	Cole Inform
	THE MARSHALL AGENCY	Cole Inform
	REED DARLENE MFCC	Cole Inform
	COASTLINE EQUITY INC	Cole Inform
	MIKKOL INC	Cole Inform
	PIERCE LOR LTD	Cole Inform
	INNERFINITY	Cole Inform
	MASTER DESIGN	Cole Inform
	GREEN TECHNOLOGY & SOLUTIONS LLC	Cole Inform
	INTERNATIONAL TECHNOLOGIES & SERVICE	Cole Inform

#### <u>Source</u>

**Cole Information Services Cole Information Services** Haines & Company, Inc.

#### Source

Haines & Company, Inc.

#### Source

**Cole Information Services Cole Information Services Cole Information Services** Haines & Company, Inc.

mation Services mation Services

<u>Year</u>	<u>Uses</u>	<u>Source</u>
2008	ELLEN CANTOR INTERIOR DESIGN INC	Cole Information Services
2001	CANTOR ELLEN	Haines & Company, Inc.
24570 HA	AWTHORNE BLVD	
<u>Year</u>	<u>Uses</u>	<u>Source</u>
2013	LINDA SNYDER ASSOCIATES	Cole Information Services
2008	KUPFER DAVID LAW OFFICES OF	Cole Information Services
2001	XXXX	Haines & Company, Inc.
24572 HA	AWTHORNE BLVD	
<u>Year</u>	<u>Uses</u>	<u>Source</u>
2013	MARK SCHOETTLER STATE FARM INSURAN	Cole Information Services
2008	SCHOETTLER MARK W	Cole Information Services
2001	XXXX	Haines & Company, Inc.
24576 HA	AWTHORNE BLVD	
<u>Year</u>	<u>Uses</u>	<u>Source</u>
2008	LA CHIEN DOG BOUTIQUE	Cole Information Services
	PARKHURST ART GALLERY	Cole Information Services
2001	PARKHURSTART	Haines & Company, Inc.
24578 H	AWTHORNE BLVD	
<u>Year</u>	<u>Uses</u>	<u>Source</u>
2013	LILY SKIN CARE SOLUTIONS	Cole Information Services
2008	LILLIAN ABOISSIERE ADVANCED SKIN	Cole Information Services
2001	FACIAL GLOW	Haines & Company, Inc.
24580 HA	AWTHORNE BLVD	
<u>Year</u>	<u>Uses</u>	<u>Source</u>
2013	LA FLEUR	Cole Information Services
2008	LA FLEUR	Cole Information Services
2001	LAFLEUR	Haines & Company, Inc.
24584 H <i>i</i>	AWTHORNE BLVD	
<u>Year</u>	<u>Uses</u>	<u>Source</u>
2001	KIKUSUIHILLSDVLG	Haines & Company, Inc.
24586 HAWTHORNE BLVD		
<u>Year</u>	<u>Uses</u>	<u>Source</u>
2013	LAKIM INDUSTRIES INC	Cole Information Services

<u>Year</u>	<u>Uses</u>	<u>Source</u>
2013	HILLSIDE VILLAGE LLC	Cole Information Services
	KUPFER DAVID LAW OFFICES OF	Cole Information Services
	STEINBERG SUSAN	Cole Information Services
	KETOLA JARLENE	Cole Information Services
	MAND RACHELLE PHD	Cole Information Services
2008	EBELING VICKI PHD MARRIAGE & FAMILY	Cole Information Services
	HILLSIDE VILLAGE LLC	Cole Information Services
	DR RACHELLE MAND	Cole Information Services
	SOUTH BAY PHONICS	Cole Information Services
	EBELING VICKI PHD MSP CET	Cole Information Services
	YEH JOYCE PHD	Cole Information Services
	SOUTH BAY LITERACY COUNCIL	Cole Information Services
2001	ASIAN PACIFIC	Haines & Company, Inc.
24588 HA	WTHORNE BLVD	
<u>Year</u>	<u>Uses</u>	<u>Source</u>
2001	XXXX	Haines & Company, Inc.
24590 HA	WTHORNE BLVD	
<u>Year</u>	<u>Uses</u>	<u>Source</u>
<u>Year</u> 2008	<u>Uses</u> IL TOSCANO	Source Cole Information Services
2008 2001	IL TOSCANO	Cole Information Services
2008 2001	IL TOSCANO ILTOSCANO	Cole Information Services
2008 2001 24594 HA	IL TOSCANO ILTOSCANO WTHORNE BLVD	Cole Information Services Haines & Company, Inc.
2008 2001 <b>24594 HA</b> <u>Year</u> 2001	IL TOSCANO ILTOSCANO WTHORNE BLVD <u>Uses</u>	Cole Information Services Haines & Company, Inc.
2008 2001 24594 HA <u>Year</u> 2001 HAWTHC	IL TOSCANO ILTOSCANO WTHORNE BLVD <u>Uses</u> MADRONAPARK	Cole Information Services Haines & Company, Inc.
2008 2001 24594 HA <u>Year</u> 2001 HAWTHC	IL TOSCANO ILTOSCANO WTHORNE BLVD Uses MADRONAPARK	Cole Information Services Haines & Company, Inc.
2008 2001 24594 HA <u>Year</u> 2001 HAWTHC 24815 HA	IL TOSCANO ILTOSCANO WTHORNE BLVD Uses MADRONAPARK DRNE BLVD S	Cole Information Services Haines & Company, Inc. Source Haines & Company, Inc.
2008 2001 24594 HA <u>Year</u> 2001 HAWTHC 24815 HA <u>Year</u> 1995	IL TOSCANO ILTOSCANO WTHORNE BLVD Uses MADRONAPARK DRNE BLVD S WTHORNE BLVD S Uses	Cole Information Services Haines & Company, Inc. Source Haines & Company, Inc.
2008 2001 24594 HA <u>Year</u> 2001 HAWTHC 24815 HA <u>Year</u> 1995	IL TOSCANO ILTOSCANO WTHORNE BLVD Uses MADRONAPARK ORNE BLVD S WTHORNE BLVD S Uses BUDGET INK MOTEL	Cole Information Services Haines & Company, Inc. Source Haines & Company, Inc.
2008 2001 24594 HA <u>Year</u> 2001 HAWTHC 24815 HA <u>Year</u> 1995 25226 HA	IL TOSCANO ILTOSCANO WTHORNE BLVD Uses MADRONAPARK ORNE BLVD S WTHORNE BLVD S Uses BUDGET INK MOTEL WTHORNE BLVD S	Cole Information Services Haines & Company, Inc. Source Haines & Company, Inc. Source Pacific Bell Telephone Co
2008 2001 24594 HA <u>Year</u> 2001 HAWTHC 24815 HA <u>Year</u> 1995 25226 HA <u>Year</u>	IL TOSCANO ILTOSCANO WTHORNE BLVD Uses MADRONAPARK ORNE BLVD S WTHORNE BLVD S Uses BUDGET INK MOTEL WTHORNE BLVD S Uses	Cole Information Services Haines & Company, Inc. Source Haines & Company, Inc. Source Pacific Bell Telephone Co Source

Ct AFIT

DVII OF TANDY

### PARK ST

2001

DIMYANMary

#### 24601 PARK ST

<u>Year</u>	<u>Uses</u>	<u>Source</u>	
2001	XXXX	Haines & Company, Inc.	
24610 PARK ST			
<u>Year</u>	<u>Uses</u>	<u>Source</u>	
2001	LEEMyung Su O	Haines & Company, Inc.	
1970	MONAGHAN TOM	Pacific Telephone	
	LONG VINCENT	Pacific Telephone	
	JOHNSTON DAVID L	Pacific Telephone	
24620 PA	RK ST		
<u>Year</u>	<u>Uses</u>	<u>Source</u>	
2001	XXXX	Haines & Company, Inc.	
1970	MEAGHER MARTIN	Pacific Telephone	
	BUTCHER GARY J	Pacific Telephone	
	MONAGHAN B L MRS	Pacific Telephone	
	MERRILL TED	Pacific Telephone	
24630 PA	RK ST		
<u>Year</u>	<u>Uses</u>	<u>Source</u>	
2001	0 GAR 9 NE 0 Theodare	Haines & Company, Inc.	
24636 PA	RK ST		
<u>Year</u>	<u>Uses</u>	<u>Source</u>	
1946	* JM CONNER	Western Directory Co.	
24690 PA	IRK ST		
<u>Year</u>	<u>Uses</u>	<u>Source</u>	
2001	XXXX	Haines & Company, Inc.	
VALMONTE			
24635 VALMONTE			
<u>Year</u>	<u>Uses</u>	<u>Source</u>	
2001	SARBOLIDA Ronald	Haines & Company, Inc.	
24639 VALMONTE			
<u>Year</u>	<u>Uses</u>	<u>Source</u>	

Haines & Company, Inc.

#### 24648 VALMONTE

<u>Year</u>	<u>Uses</u>	<u>Source</u>
2001	XXXX	Haines & Company, Inc.
1985	BARTLETT G L	Pacific Bell
1980	BARTLETT G L	Pacific Telephone
1975	BARTLETT GWEN	Pacific Telephone
1970	BARTLETT GWEN	Pacific Telephone

#### TARGET PROPERTY: ADDRESS NOT IDENTIFIED IN RESEARCH SOURCE

The following Target Property addresses were researched for this report, and the addresses were not identified in the research source.

Address Researched	Address Not Identified in Research Source
Via Valmonte	2013, 2008, 2006, 2004, 2003, 2001, 2000, 1999, 1996, 1995, 1992, 1991, 1990,
	1986, 1985, 1981, 1980, 1976, 1975, 1972, 1971, 1970, 1969, 1967, 1966, 1965,
	1964, 1963, 1962, 1961, 1960, 1958, 1957, 1956, 1955, 1954, 1952, 1951, 1950,
	1949, 1948, 1947, 1946, 1945, 1944, 1942, 1940, 1939, 1938, 1937, 1936, 1935,
	1934, 1933, 1932, 1931, 1930, 1929, 1928, 1927, 1926, 1925, 1924, 1923, 1921, 1920

#### ADJOINING PROPERTY: ADDRESSES NOT IDENTIFIED IN RESEARCH SOURCE

The following Adjoining Property addresses were researched for this report, and the addresses were not identified in research source.

Address Researched	Address Not Identified in Research Source
24520 HAWTHORNE BLVD	2013, 2008, 2006, 2004, 2003, 2000, 1999, 1996, 1995, 1992, 1991, 1990, 1986, 1985, 1981, 1980, 1976, 1975, 1972, 1971, 1970, 1969, 1967, 1966, 1965, 1964, 1963, 1962, 1961, 1960, 1958, 1957, 1956, 1955, 1954, 1952, 1951, 1950, 1949, 1948, 1947, 1946, 1945, 1944, 1942, 1940, 1939, 1938, 1937, 1936, 1935, 1934, 1933, 1932, 1931, 1930, 1929, 1928, 1927, 1926, 1925, 1924, 1923, 1921, 1920
24520 HAWTHORNE BLVD	2006, 2004, 2003, 2001, 2000, 1999, 1996, 1995, 1992, 1991, 1990, 1986, 1985, 1981, 1980, 1976, 1975, 1972, 1971, 1970, 1969, 1967, 1966, 1965, 1964, 1963, 1962, 1961, 1960, 1958, 1957, 1956, 1955, 1954, 1952, 1951, 1950, 1949, 1948, 1947, 1946, 1945, 1944, 1942, 1940, 1939, 1938, 1937, 1936, 1935, 1934, 1933, 1932, 1931, 1930, 1929, 1928, 1927, 1926, 1925, 1924, 1923, 1921, 1920
24530 HAWTHORNE BLVD	2006, 2004, 2003, 2001, 2000, 1999, 1996, 1995, 1992, 1991, 1990, 1986, 1985, 1981, 1980, 1976, 1975, 1972, 1971, 1970, 1969, 1967, 1966, 1965, 1964, 1963, 1962, 1961, 1960, 1958, 1957, 1956, 1955, 1954, 1952, 1951, 1950, 1949, 1948, 1947, 1946, 1945, 1944, 1942, 1940, 1939, 1938, 1937, 1936, 1935, 1934, 1933, 1932, 1931, 1930, 1929, 1928, 1927, 1926, 1925, 1924, 1923, 1921, 1920
24530 HAWTHORNE BLVD	2013, 2008, 2006, 2004, 2003, 2000, 1999, 1996, 1995, 1992, 1991, 1990, 1986, 1985, 1981, 1980, 1976, 1975, 1972, 1971, 1970, 1969, 1967, 1966, 1965, 1964, 1963, 1962, 1961, 1960, 1958, 1957, 1956, 1955, 1954, 1952, 1951, 1950, 1949, 1948, 1947, 1946, 1945, 1944, 1942, 1940, 1939, 1938, 1937, 1936, 1935, 1934, 1933, 1932, 1931, 1930, 1929, 1928, 1927, 1926, 1925, 1924, 1923, 1921, 1920
24532 HAWTHORNE BLVD	2013, 2008, 2006, 2004, 2003, 2000, 1999, 1996, 1995, 1992, 1991, 1990, 1986, 1985, 1981, 1980, 1976, 1975, 1972, 1971, 1970, 1969, 1967, 1966, 1965, 1964, 1963, 1962, 1961, 1960, 1958, 1957, 1956, 1955, 1954, 1952, 1951, 1950, 1949, 1948, 1947, 1946, 1945, 1944, 1942, 1940, 1939, 1938, 1937, 1936, 1935, 1934, 1933, 1932, 1931, 1930, 1929, 1928, 1927, 1926, 1925, 1924, 1923, 1921, 1920
24534 HAWTHORNE BLVD	2013, 2008, 2006, 2004, 2003, 2000, 1999, 1996, 1995, 1992, 1991, 1990, 1986, 1985, 1981, 1980, 1976, 1975, 1972, 1971, 1970, 1969, 1967, 1966, 1965, 1964, 1963, 1962, 1961, 1960, 1958, 1957, 1956, 1955, 1954, 1952, 1951, 1950, 1949, 1948, 1947, 1946, 1945, 1944, 1942, 1940, 1939, 1938, 1937, 1936, 1935, 1934, 1933, 1932, 1931, 1930, 1929, 1928, 1927, 1926, 1925, 1924, 1923, 1921, 1920
24536 HAWTHORNE BLVD	2013, 2008, 2006, 2004, 2003, 2000, 1999, 1996, 1995, 1992, 1991, 1990, 1986, 1985, 1981, 1980, 1976, 1975, 1972, 1971, 1970, 1969, 1967, 1966, 1965, 1964, 1963, 1962, 1961, 1960, 1958, 1957, 1956, 1955, 1954, 1952, 1951, 1950, 1949, 1948, 1947, 1946, 1945, 1944, 1942, 1940, 1939, 1938, 1937, 1936, 1935, 1934, 1933, 1932, 1931, 1930, 1929, 1928, 1927, 1926, 1925, 1924, 1923, 1921, 1920

Address Researched	Address Not Identified in Research Source
24536 HAWTHORNE BLVD	2006, 2004, 2003, 2001, 2000, 1999, 1996, 1995, 1992, 1991, 1990, 1986, 1985, 1981, 1980, 1976, 1975, 1972, 1971, 1970, 1969, 1967, 1966, 1965, 1964, 1963, 1962, 1961, 1960, 1958, 1957, 1956, 1955, 1954, 1952, 1951, 1950, 1949, 1948, 1947, 1946, 1945, 1944, 1942, 1940, 1939, 1938, 1937, 1936, 1935, 1934, 1933, 1932, 1931, 1930, 1929, 1928, 1927, 1926, 1925, 1924, 1923, 1921, 1920
24538 HAWTHORNE BLVD	2013, 2008, 2006, 2004, 2003, 2000, 1999, 1996, 1995, 1992, 1991, 1990, 1986, 1985, 1981, 1980, 1976, 1975, 1972, 1971, 1970, 1969, 1967, 1966, 1965, 1964, 1963, 1962, 1961, 1960, 1958, 1957, 1956, 1955, 1954, 1952, 1951, 1950, 1949, 1948, 1947, 1946, 1945, 1944, 1942, 1940, 1939, 1938, 1937, 1936, 1935, 1934, 1933, 1932, 1931, 1930, 1929, 1928, 1927, 1926, 1925, 1924, 1923, 1921, 1920
24540 HAWTHORNE BLVD	2013, 2008, 2006, 2004, 2003, 2000, 1999, 1996, 1995, 1992, 1991, 1990, 1986, 1985, 1981, 1980, 1976, 1975, 1972, 1971, 1970, 1969, 1967, 1966, 1965, 1964, 1963, 1962, 1961, 1960, 1958, 1957, 1956, 1955, 1954, 1952, 1951, 1950, 1949, 1948, 1947, 1946, 1945, 1944, 1942, 1940, 1939, 1938, 1937, 1936, 1935, 1934, 1933, 1932, 1931, 1930, 1929, 1928, 1927, 1926, 1925, 1924, 1923, 1921, 1920
24542 HAWTHORNE BLVD	2013, 2008, 2006, 2004, 2003, 2000, 1999, 1996, 1995, 1992, 1991, 1990, 1986, 1985, 1981, 1980, 1976, 1975, 1972, 1971, 1970, 1969, 1967, 1966, 1965, 1964, 1963, 1962, 1961, 1960, 1958, 1957, 1956, 1955, 1954, 1952, 1951, 1950, 1949, 1948, 1947, 1946, 1945, 1944, 1942, 1940, 1939, 1938, 1937, 1936, 1935, 1934, 1933, 1932, 1931, 1930, 1929, 1928, 1927, 1926, 1925, 1924, 1923, 1921, 1920
24542 HAWTHORNE BLVD	2013, 2006, 2004, 2003, 2001, 2000, 1999, 1996, 1995, 1992, 1991, 1990, 1986, 1985, 1981, 1980, 1976, 1975, 1972, 1971, 1970, 1969, 1967, 1966, 1965, 1964, 1963, 1962, 1961, 1960, 1958, 1957, 1956, 1955, 1954, 1952, 1951, 1950, 1949, 1948, 1947, 1946, 1945, 1944, 1942, 1940, 1939, 1938, 1937, 1936, 1935, 1934, 1933, 1932, 1931, 1930, 1929, 1928, 1927, 1926, 1925, 1924, 1923, 1921, 1920
24544 HAWTHORNE BLVD	2013, 2006, 2004, 2003, 2001, 2000, 1999, 1996, 1995, 1992, 1991, 1990, 1986, 1985, 1981, 1980, 1976, 1975, 1972, 1971, 1970, 1969, 1967, 1966, 1965, 1964, 1963, 1962, 1961, 1960, 1958, 1957, 1956, 1955, 1954, 1952, 1951, 1950, 1949, 1948, 1947, 1946, 1945, 1944, 1942, 1940, 1939, 1938, 1937, 1936, 1935, 1934, 1933, 1932, 1931, 1930, 1929, 1928, 1927, 1926, 1925, 1924, 1923, 1921, 1920
24544 HAWTHORNE BLVD	2013, 2008, 2006, 2004, 2003, 2000, 1999, 1996, 1995, 1992, 1991, 1990, 1986, 1985, 1981, 1980, 1976, 1975, 1972, 1971, 1970, 1969, 1967, 1966, 1965, 1964, 1963, 1962, 1961, 1960, 1958, 1957, 1956, 1955, 1954, 1952, 1951, 1950, 1949, 1948, 1947, 1946, 1945, 1944, 1942, 1940, 1939, 1938, 1937, 1936, 1935, 1934, 1933, 1932, 1931, 1930, 1929, 1928, 1927, 1926, 1925, 1924, 1923, 1921, 1920
24546 HAWTHORNE BLVD	2013, 2008, 2006, 2004, 2003, 2000, 1999, 1996, 1995, 1992, 1991, 1990, 1986, 1985, 1981, 1980, 1976, 1975, 1972, 1971, 1970, 1969, 1967, 1966, 1965, 1964, 1963, 1962, 1961, 1960, 1958, 1957, 1956, 1955, 1954, 1952, 1951, 1950, 1949, 1948, 1947, 1946, 1945, 1944, 1942, 1940, 1939, 1938, 1937, 1936, 1935, 1934, 1933, 1932, 1931, 1930, 1929, 1928, 1927, 1926, 1925, 1924, 1923, 1921, 1920
24546 HAWTHORNE BLVD	2013, 2006, 2004, 2003, 2001, 2000, 1999, 1996, 1995, 1992, 1991, 1990, 1986, 1985, 1981, 1980, 1976, 1975, 1972, 1971, 1970, 1969, 1967, 1966, 1965, 1964, 1963, 1962, 1961, 1960, 1958, 1957, 1956, 1955, 1954, 1952, 1951, 1950, 1949, 1948, 1947, 1946, 1945, 1944, 1942, 1940, 1939, 1938, 1937, 1936, 1935, 1934, 1933, 1932, 1931, 1930, 1929, 1928, 1927, 1926, 1925, 1924, 1923, 1921, 1920
24548 HAWTHORNE BLVD	2006, 2004, 2003, 2001, 2000, 1999, 1996, 1995, 1992, 1991, 1990, 1986, 1985, 1981, 1980, 1976, 1975, 1972, 1971, 1970, 1969, 1967, 1966, 1965, 1964, 1963, 1962, 1961, 1960, 1958, 1957, 1956, 1955, 1954, 1952, 1951, 1950, 1949, 1948, 1947, 1946, 1945, 1944, 1942, 1940, 1939, 1938, 1937, 1936, 1935, 1934, 1933, 1932, 1931, 1930, 1929, 1928, 1927, 1926, 1925, 1924, 1923, 1921, 1920
24548 HAWTHORNE BLVD	2013, 2008, 2006, 2004, 2003, 2000, 1999, 1996, 1995, 1992, 1991, 1990, 1986, 1985, 1981, 1980, 1976, 1975, 1972, 1971, 1970, 1969, 1967, 1966, 1965, 1964, 1963, 1962, 1961, 1960, 1958, 1957, 1956, 1955, 1954, 1952, 1951, 1950, 1949, 1948, 1947, 1946, 1945, 1944, 1942, 1940, 1939, 1938, 1937, 1936, 1935, 1934, 1933, 1932, 1931, 1930, 1929, 1928, 1927, 1926, 1925, 1924, 1923, 1921, 1920

Address Researched	Address Not Identified in Research Source
24550 HAWTHORNE BLVD	2013, 2008, 2006, 2004, 2003, 2000, 1999, 1996, 1995, 1992, 1991, 1990, 1986, 1985, 1981, 1980, 1976, 1975, 1972, 1971, 1970, 1969, 1967, 1966, 1965, 1964, 1963, 1962, 1961, 1960, 1958, 1957, 1956, 1955, 1954, 1952, 1951, 1950, 1949, 1948, 1947, 1946, 1945, 1944, 1942, 1940, 1939, 1938, 1937, 1936, 1935, 1934, 1933, 1932, 1931, 1930, 1929, 1928, 1927, 1926, 1925, 1924, 1923, 1921, 1920
24550 HAWTHORNE BLVD	2006, 2004, 2003, 2001, 2000, 1999, 1996, 1995, 1992, 1991, 1990, 1986, 1985, 1981, 1980, 1976, 1975, 1972, 1971, 1970, 1969, 1967, 1966, 1965, 1964, 1963, 1962, 1961, 1960, 1958, 1957, 1956, 1955, 1954, 1952, 1951, 1950, 1949, 1948, 1947, 1946, 1945, 1944, 1942, 1940, 1939, 1938, 1937, 1936, 1935, 1934, 1933, 1932, 1931, 1930, 1929, 1928, 1927, 1926, 1925, 1924, 1923, 1921, 1920
24552 HAWTHORNE BLVD	2006, 2004, 2003, 2001, 2000, 1999, 1996, 1995, 1992, 1991, 1990, 1986, 1985, 1981, 1980, 1976, 1975, 1972, 1971, 1970, 1969, 1967, 1966, 1965, 1964, 1963, 1962, 1961, 1960, 1958, 1957, 1956, 1955, 1954, 1952, 1951, 1950, 1949, 1948, 1947, 1946, 1945, 1944, 1942, 1940, 1939, 1938, 1937, 1936, 1935, 1934, 1933, 1932, 1931, 1930, 1929, 1928, 1927, 1926, 1925, 1924, 1923, 1921, 1920
24552 HAWTHORNE BLVD	2013, 2008, 2006, 2004, 2003, 2000, 1999, 1996, 1995, 1992, 1991, 1990, 1986, 1985, 1981, 1980, 1976, 1975, 1972, 1971, 1970, 1969, 1967, 1966, 1965, 1964, 1963, 1962, 1961, 1960, 1958, 1957, 1956, 1955, 1954, 1952, 1951, 1950, 1949, 1948, 1947, 1946, 1945, 1944, 1942, 1940, 1939, 1938, 1937, 1936, 1935, 1934, 1933, 1932, 1931, 1930, 1929, 1928, 1927, 1926, 1925, 1924, 1923, 1921, 1920
24554 HAWTHORNE BLVD	2013, 2008, 2006, 2004, 2003, 2000, 1999, 1996, 1995, 1992, 1991, 1990, 1986, 1985, 1981, 1980, 1976, 1975, 1972, 1971, 1970, 1969, 1967, 1966, 1965, 1964, 1963, 1962, 1961, 1960, 1958, 1957, 1956, 1955, 1954, 1952, 1951, 1950, 1949, 1948, 1947, 1946, 1945, 1944, 1942, 1940, 1939, 1938, 1937, 1936, 1935, 1934, 1933, 1932, 1931, 1930, 1929, 1928, 1927, 1926, 1925, 1924, 1923, 1921, 1920
24558 HAWTHORNE BLVD	2013, 2008, 2006, 2004, 2003, 2000, 1999, 1996, 1995, 1992, 1991, 1990, 1986, 1985, 1981, 1980, 1976, 1975, 1972, 1971, 1970, 1969, 1967, 1966, 1965, 1964, 1963, 1962, 1961, 1960, 1958, 1957, 1956, 1955, 1954, 1952, 1951, 1950, 1949, 1948, 1947, 1946, 1945, 1944, 1942, 1940, 1939, 1938, 1937, 1936, 1935, 1934, 1933, 1932, 1931, 1930, 1929, 1928, 1927, 1926, 1925, 1924, 1923, 1921, 1920
24558 HAWTHORNE BLVD	2006, 2004, 2003, 2001, 2000, 1999, 1996, 1995, 1992, 1991, 1990, 1986, 1985, 1981, 1980, 1976, 1975, 1972, 1971, 1970, 1969, 1967, 1966, 1965, 1964, 1963, 1962, 1961, 1960, 1958, 1957, 1956, 1955, 1954, 1952, 1951, 1950, 1949, 1948, 1947, 1946, 1945, 1944, 1942, 1940, 1939, 1938, 1937, 1936, 1935, 1934, 1933, 1932, 1931, 1930, 1929, 1928, 1927, 1926, 1925, 1924, 1923, 1921, 1920
24564 HAWTHORNE BLVD	2006, 2004, 2003, 2001, 2000, 1999, 1996, 1995, 1992, 1991, 1990, 1986, 1985, 1981, 1980, 1976, 1975, 1972, 1971, 1970, 1969, 1967, 1966, 1965, 1964, 1963, 1962, 1961, 1960, 1958, 1957, 1956, 1955, 1954, 1952, 1951, 1950, 1949, 1948, 1947, 1946, 1945, 1944, 1942, 1940, 1939, 1938, 1937, 1936, 1935, 1934, 1933, 1932, 1931, 1930, 1929, 1928, 1927, 1926, 1925, 1924, 1923, 1921, 1920
24564 HAWTHORNE BLVD	2013, 2008, 2006, 2004, 2003, 2000, 1999, 1996, 1995, 1992, 1991, 1990, 1986, 1985, 1981, 1980, 1976, 1975, 1972, 1971, 1970, 1969, 1967, 1966, 1965, 1964, 1963, 1962, 1961, 1960, 1958, 1957, 1956, 1955, 1954, 1952, 1951, 1950, 1949, 1948, 1947, 1946, 1945, 1944, 1942, 1940, 1939, 1938, 1937, 1936, 1935, 1934, 1933, 1932, 1931, 1930, 1929, 1928, 1927, 1926, 1925, 1924, 1923, 1921, 1920
24570 HAWTHORNE BLVD	2013, 2008, 2006, 2004, 2003, 2000, 1999, 1996, 1995, 1992, 1991, 1990, 1986, 1985, 1981, 1980, 1976, 1975, 1972, 1971, 1970, 1969, 1967, 1966, 1965, 1964, 1963, 1962, 1961, 1960, 1958, 1957, 1956, 1955, 1954, 1952, 1951, 1950, 1949, 1948, 1947, 1946, 1945, 1944, 1942, 1940, 1939, 1938, 1937, 1936, 1935, 1934, 1933, 1932, 1931, 1930, 1929, 1928, 1927, 1926, 1925, 1924, 1923, 1921, 1920
24570 HAWTHORNE BLVD	2006, 2004, 2003, 2001, 2000, 1999, 1996, 1995, 1992, 1991, 1990, 1986, 1985, 1981, 1980, 1976, 1975, 1972, 1971, 1970, 1969, 1967, 1966, 1965, 1964, 1963, 1962, 1961, 1960, 1958, 1957, 1956, 1955, 1954, 1952, 1951, 1950, 1949, 1948, 1947, 1946, 1945, 1944, 1942, 1940, 1939, 1938, 1937, 1936, 1935, 1934, 1933, 1932, 1931, 1930, 1929, 1928, 1927, 1926, 1925, 1924, 1923, 1921, 1920

Address Researched	Address Not Identified in Research Source
24572 HAWTHORNE BLVD	2006, 2004, 2003, 2001, 2000, 1999, 1996, 1995, 1992, 1991, 1990, 1986, 1985, 1981, 1980, 1976, 1975, 1972, 1971, 1970, 1969, 1967, 1966, 1965, 1964, 1963, 1962, 1961, 1960, 1958, 1957, 1956, 1955, 1954, 1952, 1951, 1950, 1949, 1948, 1947, 1946, 1945, 1944, 1942, 1940, 1939, 1938, 1937, 1936, 1935, 1934, 1933, 1932, 1931, 1930, 1929, 1928, 1927, 1926, 1925, 1924, 1923, 1921, 1920
24572 HAWTHORNE BLVD	2013, 2008, 2006, 2004, 2003, 2000, 1999, 1996, 1995, 1992, 1991, 1990, 1986, 1985, 1981, 1980, 1976, 1975, 1972, 1971, 1970, 1969, 1967, 1966, 1965, 1964, 1963, 1962, 1961, 1960, 1958, 1957, 1956, 1955, 1954, 1952, 1951, 1950, 1949, 1948, 1947, 1946, 1945, 1944, 1942, 1940, 1939, 1938, 1937, 1936, 1935, 1934, 1933, 1932, 1931, 1930, 1929, 1928, 1927, 1926, 1925, 1924, 1923, 1921, 1920
24576 HAWTHORNE BLVD	2013, 2008, 2006, 2004, 2003, 2000, 1999, 1996, 1995, 1992, 1991, 1990, 1986, 1985, 1981, 1980, 1976, 1975, 1972, 1971, 1970, 1969, 1967, 1966, 1965, 1964, 1963, 1962, 1961, 1960, 1958, 1957, 1956, 1955, 1954, 1952, 1951, 1950, 1949, 1948, 1947, 1946, 1945, 1944, 1942, 1940, 1939, 1938, 1937, 1936, 1935, 1934, 1933, 1932, 1931, 1930, 1929, 1928, 1927, 1926, 1925, 1924, 1923, 1921, 1920
24576 HAWTHORNE BLVD	2013, 2006, 2004, 2003, 2001, 2000, 1999, 1996, 1995, 1992, 1991, 1990, 1986, 1985, 1981, 1980, 1976, 1975, 1972, 1971, 1970, 1969, 1967, 1966, 1965, 1964, 1963, 1962, 1961, 1960, 1958, 1957, 1956, 1955, 1954, 1952, 1951, 1950, 1949, 1948, 1947, 1946, 1945, 1944, 1942, 1940, 1939, 1938, 1937, 1936, 1935, 1934, 1933, 1932, 1931, 1930, 1929, 1928, 1927, 1926, 1925, 1924, 1923, 1921, 1920
24578 HAWTHORNE BLVD	2006, 2004, 2003, 2001, 2000, 1999, 1996, 1995, 1992, 1991, 1990, 1986, 1985, 1981, 1980, 1976, 1975, 1972, 1971, 1970, 1969, 1967, 1966, 1965, 1964, 1963, 1962, 1961, 1960, 1958, 1957, 1956, 1955, 1954, 1952, 1951, 1950, 1949, 1948, 1947, 1946, 1945, 1944, 1942, 1940, 1939, 1938, 1937, 1936, 1935, 1934, 1933, 1932, 1931, 1930, 1929, 1928, 1927, 1926, 1925, 1924, 1923, 1921, 1920
24578 HAWTHORNE BLVD	2013, 2008, 2006, 2004, 2003, 2000, 1999, 1996, 1995, 1992, 1991, 1990, 1986, 1985, 1981, 1980, 1976, 1975, 1972, 1971, 1970, 1969, 1967, 1966, 1965, 1964, 1963, 1962, 1961, 1960, 1958, 1957, 1956, 1955, 1954, 1952, 1951, 1950, 1949, 1948, 1947, 1946, 1945, 1944, 1942, 1940, 1939, 1938, 1937, 1936, 1935, 1934, 1933, 1932, 1931, 1930, 1929, 1928, 1927, 1926, 1925, 1924, 1923, 1921, 1920
24580 HAWTHORNE BLVD	2013, 2008, 2006, 2004, 2003, 2000, 1999, 1996, 1995, 1992, 1991, 1990, 1986, 1985, 1981, 1980, 1976, 1975, 1972, 1971, 1970, 1969, 1967, 1966, 1965, 1964, 1963, 1962, 1961, 1960, 1958, 1957, 1956, 1955, 1954, 1952, 1951, 1950, 1949, 1948, 1947, 1946, 1945, 1944, 1942, 1940, 1939, 1938, 1937, 1936, 1935, 1934, 1933, 1932, 1931, 1930, 1929, 1928, 1927, 1926, 1925, 1924, 1923, 1921, 1920
24580 HAWTHORNE BLVD	2006, 2004, 2003, 2001, 2000, 1999, 1996, 1995, 1992, 1991, 1990, 1986, 1985, 1981, 1980, 1976, 1975, 1972, 1971, 1970, 1969, 1967, 1966, 1965, 1964, 1963, 1962, 1961, 1960, 1958, 1957, 1956, 1955, 1954, 1952, 1951, 1950, 1949, 1948, 1947, 1946, 1945, 1944, 1942, 1940, 1939, 1938, 1937, 1936, 1935, 1934, 1933, 1932, 1931, 1930, 1929, 1928, 1927, 1926, 1925, 1924, 1923, 1921, 1920
24584 HAWTHORNE BLVD	2013, 2008, 2006, 2004, 2003, 2000, 1999, 1996, 1995, 1992, 1991, 1990, 1986, 1985, 1981, 1980, 1976, 1975, 1972, 1971, 1970, 1969, 1967, 1966, 1965, 1964, 1963, 1962, 1961, 1960, 1958, 1957, 1956, 1955, 1954, 1952, 1951, 1950, 1949, 1948, 1947, 1946, 1945, 1944, 1942, 1940, 1939, 1938, 1937, 1936, 1935, 1934, 1933, 1932, 1931, 1930, 1929, 1928, 1927, 1926, 1925, 1924, 1923, 1921, 1920
24586 HAWTHORNE BLVD	2013, 2008, 2006, 2004, 2003, 2000, 1999, 1996, 1995, 1992, 1991, 1990, 1986, 1985, 1981, 1980, 1976, 1975, 1972, 1971, 1970, 1969, 1967, 1966, 1965, 1964, 1963, 1962, 1961, 1960, 1958, 1957, 1956, 1955, 1954, 1952, 1951, 1950, 1949, 1948, 1947, 1946, 1945, 1944, 1942, 1940, 1939, 1938, 1937, 1936, 1935, 1934, 1933, 1932, 1931, 1930, 1929, 1928, 1927, 1926, 1925, 1924, 1923, 1921, 1920
24586 HAWTHORNE BLVD	2006, 2004, 2003, 2001, 2000, 1999, 1996, 1995, 1992, 1991, 1990, 1986, 1985, 1981, 1980, 1976, 1975, 1972, 1971, 1970, 1969, 1967, 1966, 1965, 1964, 1963, 1962, 1961, 1960, 1958, 1957, 1956, 1955, 1954, 1952, 1951, 1950, 1949, 1948, 1947, 1946, 1945, 1944, 1942, 1940, 1939, 1938, 1937, 1936, 1935, 1934, 1933, 1932, 1931, 1930, 1929, 1928, 1927, 1926, 1925, 1924, 1923, 1921, 1920

Address Researched	Address Not Identified in Research Source
24588 HAWTHORNE BLVD	2013, 2008, 2006, 2004, 2003, 2000, 1999, 1996, 1995, 1992, 1991, 1990, 1986, 1985, 1981, 1980, 1976, 1975, 1972, 1971, 1970, 1969, 1967, 1966, 1965, 1964, 1963, 1962, 1961, 1960, 1958, 1957, 1956, 1955, 1954, 1952, 1951, 1950, 1949, 1948, 1947, 1946, 1945, 1944, 1942, 1940, 1939, 1938, 1937, 1936, 1935, 1934, 1933, 1932, 1931, 1930, 1929, 1928, 1927, 1926, 1925, 1924, 1923, 1921, 1920
24590 HAWTHORNE BLVD	2013, 2008, 2006, 2004, 2003, 2000, 1999, 1996, 1995, 1992, 1991, 1990, 1986, 1985, 1981, 1980, 1976, 1975, 1972, 1971, 1970, 1969, 1967, 1966, 1965, 1964, 1963, 1962, 1961, 1960, 1958, 1957, 1956, 1955, 1954, 1952, 1951, 1950, 1949, 1948, 1947, 1946, 1945, 1944, 1942, 1940, 1939, 1938, 1937, 1936, 1935, 1934, 1933, 1932, 1931, 1930, 1929, 1928, 1927, 1926, 1925, 1924, 1923, 1921, 1920
24590 HAWTHORNE BLVD	2013, 2006, 2004, 2003, 2001, 2000, 1999, 1996, 1995, 1992, 1991, 1990, 1986, 1985, 1981, 1980, 1976, 1975, 1972, 1971, 1970, 1969, 1967, 1966, 1965, 1964, 1963, 1962, 1961, 1960, 1958, 1957, 1956, 1955, 1954, 1952, 1951, 1950, 1949, 1948, 1947, 1946, 1945, 1944, 1942, 1940, 1939, 1938, 1937, 1936, 1935, 1934, 1933, 1932, 1931, 1930, 1929, 1928, 1927, 1926, 1925, 1924, 1923, 1921, 1920
24594 HAWTHORNE BLVD	2013, 2008, 2006, 2004, 2003, 2000, 1999, 1996, 1995, 1992, 1991, 1990, 1986, 1985, 1981, 1980, 1976, 1975, 1972, 1971, 1970, 1969, 1967, 1966, 1965, 1964, 1963, 1962, 1961, 1960, 1958, 1957, 1956, 1955, 1954, 1952, 1951, 1950, 1949, 1948, 1947, 1946, 1945, 1944, 1942, 1940, 1939, 1938, 1937, 1936, 1935, 1934, 1933, 1932, 1931, 1930, 1929, 1928, 1927, 1926, 1925, 1924, 1923, 1921, 1920
24601 PARK ST	2013, 2008, 2006, 2004, 2003, 2000, 1999, 1996, 1995, 1992, 1991, 1990, 1986, 1985, 1981, 1980, 1976, 1975, 1972, 1971, 1970, 1969, 1967, 1966, 1965, 1964, 1963, 1962, 1961, 1960, 1958, 1957, 1956, 1955, 1954, 1952, 1951, 1950, 1949, 1948, 1947, 1946, 1945, 1944, 1942, 1940, 1939, 1938, 1937, 1936, 1935, 1934, 1933, 1932, 1931, 1930, 1929, 1928, 1927, 1926, 1925, 1924, 1923, 1921, 1920
24610 PARK ST	2013, 2008, 2006, 2004, 2003, 2000, 1999, 1996, 1995, 1992, 1991, 1990, 1986, 1985, 1981, 1980, 1976, 1975, 1972, 1971, 1969, 1967, 1966, 1965, 1964, 1963, 1962, 1961, 1960, 1958, 1957, 1956, 1955, 1954, 1952, 1951, 1950, 1949, 1948, 1947, 1946, 1945, 1944, 1942, 1940, 1939, 1938, 1937, 1936, 1935, 1934, 1933, 1932, 1931, 1930, 1929, 1928, 1927, 1926, 1925, 1924, 1923, 1921, 1920
24620 PARK ST	2013, 2008, 2006, 2004, 2003, 2000, 1999, 1996, 1995, 1992, 1991, 1990, 1986, 1985, 1981, 1980, 1976, 1975, 1972, 1971, 1969, 1967, 1966, 1965, 1964, 1963, 1962, 1961, 1960, 1958, 1957, 1956, 1955, 1954, 1952, 1951, 1950, 1949, 1948, 1947, 1946, 1945, 1944, 1942, 1940, 1939, 1938, 1937, 1936, 1935, 1934, 1933, 1932, 1931, 1930, 1929, 1928, 1927, 1926, 1925, 1924, 1923, 1921, 1920
24630 PARK ST	2013, 2008, 2006, 2004, 2003, 2000, 1999, 1996, 1995, 1992, 1991, 1990, 1986, 1985, 1981, 1980, 1976, 1975, 1972, 1971, 1970, 1969, 1967, 1966, 1965, 1964, 1963, 1962, 1961, 1960, 1958, 1957, 1956, 1955, 1954, 1952, 1951, 1950, 1949, 1948, 1947, 1946, 1945, 1944, 1942, 1940, 1939, 1938, 1937, 1936, 1935, 1934, 1933, 1932, 1931, 1930, 1929, 1928, 1927, 1926, 1925, 1924, 1923, 1921, 1920
24635 VALMONTE	2013, 2008, 2006, 2004, 2003, 2000, 1999, 1996, 1995, 1992, 1991, 1990, 1986, 1985, 1981, 1980, 1976, 1975, 1972, 1971, 1970, 1969, 1967, 1966, 1965, 1964, 1963, 1962, 1961, 1960, 1958, 1957, 1956, 1955, 1954, 1952, 1951, 1950, 1949, 1948, 1947, 1946, 1945, 1944, 1942, 1940, 1939, 1938, 1937, 1936, 1935, 1934, 1933, 1932, 1931, 1930, 1929, 1928, 1927, 1926, 1925, 1924, 1923, 1921, 1920
24636 PARK ST	2013, 2008, 2006, 2004, 2003, 2001, 2000, 1999, 1996, 1995, 1992, 1991, 1990, 1986, 1985, 1981, 1980, 1976, 1975, 1972, 1971, 1970, 1969, 1967, 1966, 1965, 1964, 1963, 1962, 1961, 1960, 1958, 1957, 1956, 1955, 1954, 1952, 1951, 1950, 1949, 1948, 1947, 1945, 1944, 1942, 1940, 1939, 1938, 1937, 1936, 1935, 1934, 1933, 1932, 1931, 1930, 1929, 1928, 1927, 1926, 1925, 1924, 1923, 1921, 1920
24639 VALMONTE	2013, 2008, 2006, 2004, 2003, 2000, 1999, 1996, 1995, 1992, 1991, 1990, 1986, 1985, 1981, 1980, 1976, 1975, 1972, 1971, 1970, 1969, 1967, 1966, 1965, 1964, 1963, 1962, 1961, 1960, 1958, 1957, 1956, 1955, 1954, 1952, 1951, 1950, 1949, 1948, 1947, 1946, 1945, 1944, 1942, 1940, 1939, 1938, 1937, 1936, 1935, 1934, 1933, 1932, 1931, 1930, 1929, 1928, 1927, 1926, 1925, 1924, 1923, 1921, 1920

Address Researched	Address Not Identified in Research Source
24648 VALMONTE	2013, 2008, 2006, 2004, 2003, 2000, 1999, 1996, 1995, 1992, 1991, 1990, 1986, 1981, 1976, 1972, 1971, 1969, 1967, 1966, 1965, 1964, 1963, 1962, 1961, 1960, 1958, 1957, 1956, 1955, 1954, 1952, 1951, 1950, 1949, 1948, 1947, 1946, 1945, 1944, 1942, 1940, 1939, 1938, 1937, 1936, 1935, 1934, 1933, 1932, 1931, 1930, 1929, 1928, 1927, 1926, 1925, 1924, 1923, 1921, 1920
24690 PARK ST	2013, 2008, 2006, 2004, 2003, 2000, 1999, 1996, 1995, 1992, 1991, 1990, 1986, 1985, 1981, 1980, 1976, 1975, 1972, 1971, 1970, 1969, 1967, 1966, 1965, 1964, 1963, 1962, 1961, 1960, 1958, 1957, 1956, 1955, 1954, 1952, 1951, 1950, 1949, 1948, 1947, 1946, 1945, 1944, 1942, 1940, 1939, 1938, 1937, 1936, 1935, 1934, 1933, 1932, 1931, 1930, 1929, 1928, 1927, 1926, 1925, 1924, 1923, 1921, 1920
24815 HAWTHORNE BLVD S	2013, 2008, 2006, 2004, 2003, 2001, 2000, 1999, 1996, 1992, 1991, 1990, 1986, 1985, 1981, 1980, 1976, 1975, 1972, 1971, 1970, 1969, 1967, 1966, 1965, 1964, 1963, 1962, 1961, 1960, 1958, 1957, 1956, 1955, 1954, 1952, 1951, 1950, 1949, 1948, 1947, 1946, 1945, 1944, 1942, 1940, 1939, 1938, 1937, 1936, 1935, 1934, 1933, 1932, 1931, 1930, 1929, 1928, 1927, 1926, 1925, 1924, 1923, 1921, 1920
24851 HAWTHORNE AVE	2013, 2008, 2006, 2004, 2003, 2001, 2000, 1999, 1996, 1995, 1992, 1991, 1990, 1986, 1985, 1981, 1980, 1976, 1975, 1972, 1971, 1970, 1969, 1967, 1966, 1965, 1963, 1962, 1961, 1960, 1958, 1957, 1956, 1955, 1954, 1952, 1951, 1950, 1949, 1948, 1947, 1946, 1945, 1944, 1942, 1940, 1939, 1938, 1937, 1936, 1935, 1934, 1933, 1932, 1931, 1930, 1929, 1928, 1927, 1926, 1925, 1924, 1923, 1921, 1920
24890 HAWTHORNE AVE	2013, 2008, 2006, 2004, 2003, 2001, 2000, 1999, 1996, 1995, 1992, 1991, 1990, 1986, 1985, 1981, 1980, 1976, 1975, 1972, 1971, 1970, 1969, 1967, 1966, 1965, 1963, 1962, 1961, 1960, 1958, 1957, 1956, 1955, 1954, 1952, 1951, 1950, 1949, 1948, 1947, 1946, 1945, 1944, 1942, 1940, 1939, 1938, 1937, 1936, 1935, 1934, 1933, 1932, 1931, 1930, 1929, 1928, 1927, 1926, 1925, 1924, 1923, 1921, 1920
24900 HAWTHORNE AVE	2013, 2008, 2006, 2004, 2003, 2001, 2000, 1999, 1996, 1995, 1992, 1991, 1990, 1986, 1985, 1981, 1980, 1976, 1975, 1972, 1971, 1970, 1969, 1967, 1966, 1965, 1964, 1963, 1962, 1961, 1960, 1958, 1956, 1955, 1954, 1952, 1951, 1950, 1949, 1948, 1947, 1946, 1945, 1944, 1942, 1940, 1939, 1938, 1937, 1936, 1935, 1934, 1933, 1932, 1931, 1930, 1929, 1928, 1927, 1926, 1925, 1924, 1923, 1921, 1920
25151 HAWTHORNE AVE	2013, 2008, 2006, 2004, 2003, 2001, 2000, 1999, 1996, 1995, 1992, 1991, 1990, 1986, 1985, 1981, 1980, 1976, 1972, 1971, 1970, 1969, 1967, 1966, 1965, 1964, 1963, 1962, 1961, 1960, 1958, 1957, 1956, 1955, 1954, 1952, 1951, 1950, 1949, 1948, 1947, 1946, 1945, 1944, 1942, 1940, 1939, 1938, 1937, 1936, 1935, 1934, 1933, 1932, 1931, 1930, 1929, 1928, 1927, 1926, 1925, 1924, 1923, 1921, 1920
25226 HAWTHORNE BLVD S	2013, 2008, 2006, 2004, 2003, 2001, 2000, 1999, 1996, 1992, 1991, 1990, 1986, 1985, 1981, 1980, 1976, 1975, 1972, 1971, 1970, 1969, 1967, 1966, 1965, 1964, 1963, 1962, 1961, 1960, 1958, 1957, 1956, 1955, 1954, 1952, 1951, 1950, 1949, 1948, 1947, 1946, 1945, 1944, 1942, 1940, 1939, 1938, 1937, 1936, 1935, 1934, 1933, 1932, 1931, 1930, 1929, 1928, 1927, 1926, 1925, 1924, 1923, 1921, 1920

# Appendix H

EDR Property Tax Report

### Solana Torrance

Via Valmonte Torrance, CA 90505

Inquiry Number: 4340128.6 June 29, 2015

# The EDR Property Tax Map Report



6 Armstrong Road Shelton, CT 06484 800.352.0050 www.edrnet.com

### **EDR Property Tax Map Report**

Environmental Data Resources, Inc.'s EDR Property Tax Map Report is designed to assist environmental professionals in evaluating potential environmental conditions on a target property by understanding property boundaries and other characteristics. The report includes a search of available property tax maps, which include information on boundaries for the target property and neighboring properties, addresses, parcel identification numbers, as well as other data typically used in property location and identification.

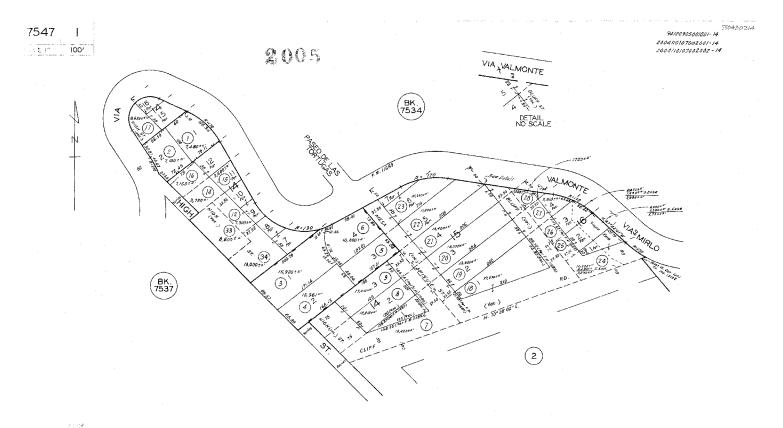
*Thank you for your business.* Please contact EDR at 1-800-352-0050 with any guestions or comments.

#### **Disclaimer - Copyright and Trademark Notice**

This Report contains certain information obtained from a variety of public and other sources reasonably available to Environmental Data Resources, Inc. It cannot be concluded from this Report that coverage information for the target and surrounding properties does not exist from other sources. NO WARRANTY EXPRESSED OR IMPLIED, IS MADE WHATSOEVER IN CONNECTION WITH THIS REPORT. ENVIRONMENTAL DATA RESOURCES, INC. SPECIFICALLY DISCLAIMS THE MAKING OF ANY SUCH WARRANTIES, INCLUDING WITHOUT LIMITATION, MERCHANTABILITY OR FITNESS FOR A PARTICULAR USE OR PURPOSE. ALL RISK IS ASSUMED BY THE USER. IN NO EVENT SHALL ENVIRONMENTAL DATA RESOURCES, INC. BE LIABLE TO ANYONE, WHETHER ARISING OUT OF ERRORS OR OMISSIONS, NEGLIGENCE, ACCIDENT OR ANY OTHER CAUSE, FOR ANY LOSS OR DAMAGE, INCLUDING, WITHOUT LIMITATION, SPECIAL, INCIDENTAL, CONSEQUENTIAL, OR EXEMPLARY DAMAGES. ANY LIABILITY ON THE PART OF ENVIRONMENTAL DATA RESOURCES, INC. IS STRICTLY LIMITED TO A REFUND OF THE AMOUNT PAID FOR THIS REPORT. Purchaser accepts this Report "AS IS". Any analyses, estimates, ratings, environmental risk levels or risk codes provided in this Report are provided for illustrative purposes only, and are not intended to provide, nor should they be interpreted as providing any facts regarding, or prediction orforecast of, any environmental risk for any property. Only a Phase I Environmental Site Assessment performed by an environmental professional can provide information regarding the environmental risk for any property. Additionally, the information provided in this Report is not to be construed as legal advice.

Copyright 2015 by Environmental Data Resources, Inc. All rights reserved. Reproduction in any media or format, in whole or in part, of any report or map of Environmental Data Resources, Inc. or its affiliates is prohibited without prior written permission.


EDR and its logos (including Sanborn and Sanborn Map) are trademarks of Environmental Data Resources, Inc. or its affiliates. All other trademarks used herein are the property of their respective owners.



	9340		
		WALTERIA	M.R. 17-55~56
		RECORD OF SURVEY	R. <u>S</u> . 79 65
10.1033	PUR PRIZ ASCONT (EU) 7549-182	PARCEL MAP	. P.M. 42 - 3

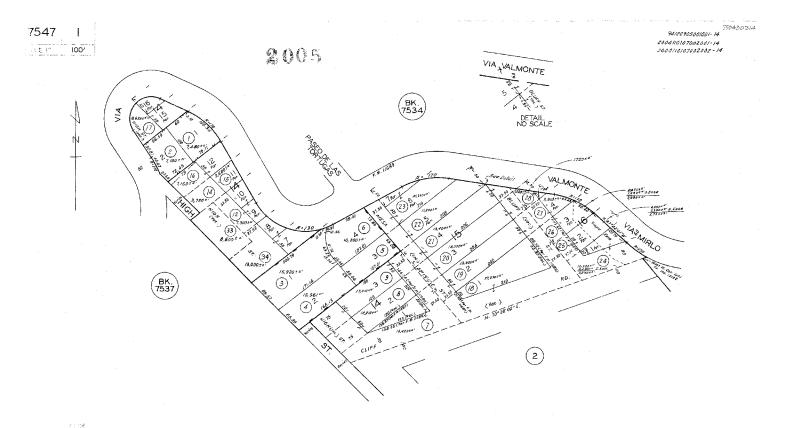
ATSIS, MISHLAR (1996) A DE 10 - ANGEL 35, CALH

. . .




	9340		
		WALTERIA	M.R. 17-55~56
		RECORD OF SURVEY	R. <u>S</u> . 79 65
10.1033	PUR PRIZ ASCONT (EU) 7549-182	PARCEL MAP	. P.M. 42 - 3

ATSIS, MISHLAR (1996) A DE 10 - ANGEL 35, CALH



	9340		
		WALTERIA	M.R. 17-55~56
		RECORD OF SURVEY	R. <u>S</u> . 79 <b></b> 65
10.1033	PUR PRIM ASCORT (FU) 7549-182	PARCEL MAP	. P. M. 42 - 3

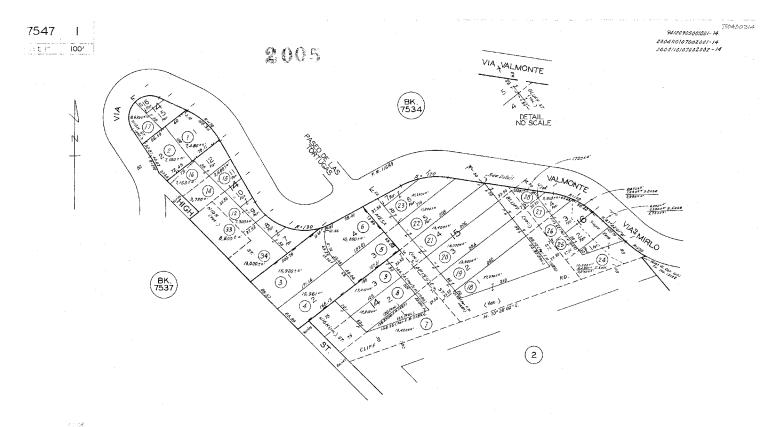
AUSIS, MIRINER CHENTER OF COLEMAN S, CARE



9340		
	WALTERIA	M.R. 17-55-56
	RECORD OF SURVEY	R. <u>S</u> . 79_~ 65
NO.1033 FUR FREM ASCURT (EU) 7549-13,2	PARCEL MAP	P. <u>M</u> . 42 - 3

ATSES, MARTER CHENTA DE COLLANDE, S. CARR


. .



9340		
	WALTERIA	M.R. 17-55-56
	RECORD OF SURVEY	R. <u>S</u> . 79_~ 65
NO.1033 FUR FREM ASCURT (EU) 7549-13,2	PARCEL MAP	P. <u>M</u> . 42 - 3


ATSIS, MARAN CRIMITAN AN AN ANEL S, TALE

. .



	9340		
		WALTERIA	M.R. 17-55-56
		RECORD OF SURVEY	R. <u>S</u> . 79 65
10.1033	PUR PRIZ ASCOTT (EU) 7549-182	PARCEL MAP	. P.M. 42 - 3

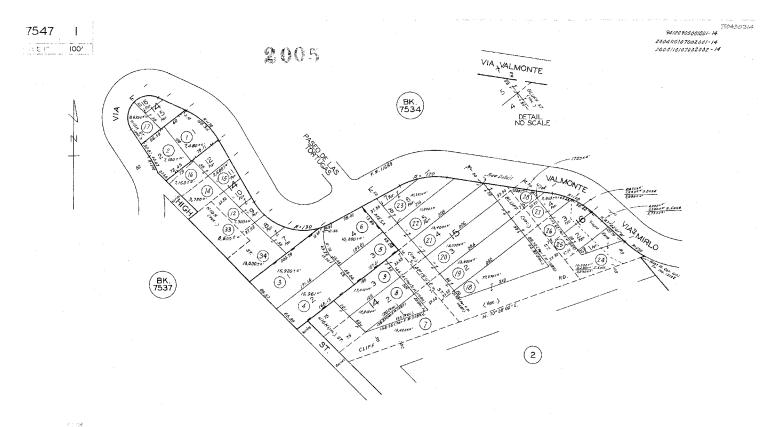
ATSIS, MISHLAR (1996) A DE 10 - ANGEL 35, CALH



9340			
	WALTERIA	M.R. 17-55-56	
	RECORD OF SURVEY	R. <u>S</u> . 79_~ 65	
NO.1033 FUR REIX ASCURT (EU) 7549-18,2	PARCEL MAP	. P. M. 42 - 3	

AUSIS, MIS 15,6 (1936) A DU 1,01 ANGE, IS, UNLA


Commence de la commencia de la



9340			
	WALTERIA	M.R. 17-55-56	
	RECORD OF SURVEY	R. <u>S</u> . 79_~ 65	
NO.1033 FUR REIX ASCURT (EU) 7549-18,2	PARCEL MAP	. P. M. 42 - 3	

AUSIS, MIS 15,6 (1936) A DU 1,01 ANGE, IS, UNLA


Commence de la commencia de la



9340			
	WALTERIA	M.R. 17-55-56	
	RECORD OF SURVEY	R. <u>S</u> . 79_~ 65	
NO.1033 FUR FREM ASCURT (EU) 7549-13,2	PARCEL MAP	P. <u>M</u> . 42 - 3	

アロ813、35% (たき くとはおうそう) くらい かかぶという。 かんた

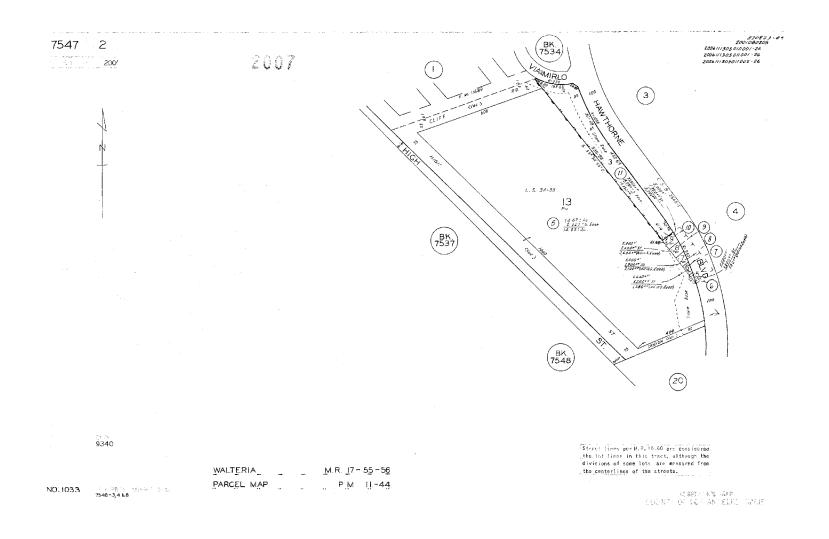
A second of the second





9340			
	WALTERIA	M.R. 17-55-56	
	RECORD OF SURVEY	R. <u>S</u> . 79_~ 65	
NO.1033 FUR REIX ASCURT (EU) 7549-18,2	PARCEL MAP	. P. M. 42 - 3	


アロ813、35% (広子 (1938年) - ○「「○」「本人」を、13、13年4

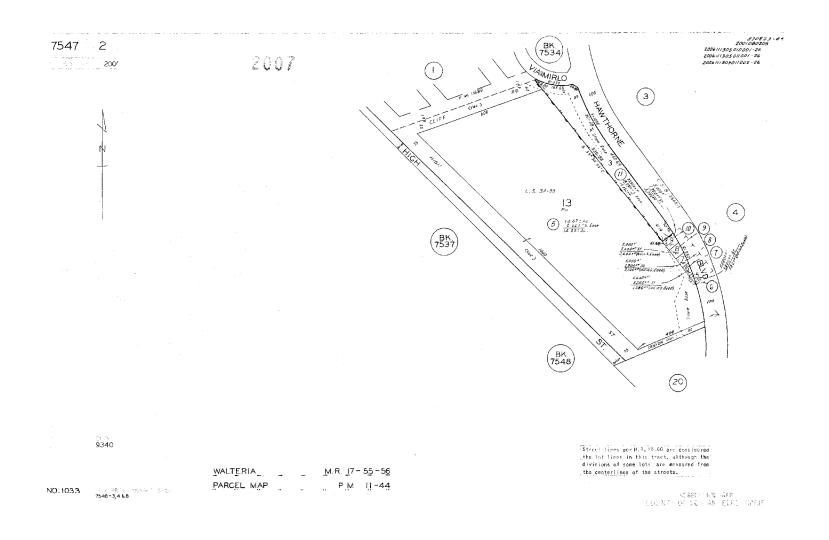
the second second second second

















# Appendix I

EDR Building Department Report

## Solana Torrance

Via Valmonte Torrance, CA 90505

Inquiry Number: 4340128.8 June 29, 2015

# **EDR Building Permit Report**

# **Target Property and Adjoining Properties**



6 Armstrong Road Shelton, CT 06484 800.352.0050 www.edrnet.com

## **TABLE OF CONTENTS**

#### **SECTION**

About This Report Executive Summary Findings Glossary

> *Thank you for your business.* Please contact EDR at 1-800-352-0050 with any questions or comments.

#### **Disclaimer - Copyright and Trademark Notice**

This Report contains certain information obtained from a variety of public and other sources reasonably available to Environmental Data Resources, Inc. It cannot be concluded from this Report that coverage information for the target and surrounding properties does not exist from other sources. NO WARRANTY EXPRESSED OR IMPLIED, IS MADE WHATSOEVER IN CONNECTION WITH THIS REPORT. ENVIRONMENTAL DATA RESOURCES, INC. SPECIFICALLY DISCLAIMS THE MAKING OF ANY SUCH WARRANTIES, INCLUDING WITHOUT LIMITATION, MERCHANTABILITY OR FITNESS FOR A PARTICULAR USE OR PURPOSE. ALL RISK IS ASSUMED BY THE USER. IN NO EVENT SHALL ENVIRONMENTAL DATA RESOURCES, INC. BE LIABLE TO ANYONE, WHETHER ARISING OUT OF ERRORS OR OMISSIONS, NEGLIGENCE, ACCIDENT OR ANY OTHER CAUSE, FOR ANY LOSS OR DAMAGE, INCLUDING. WITHOUT LIMITATION, SPECIAL, INCIDENTAL, CONSEQUENTIAL, OR EXEMPLARY DAMAGES. ANY LIABILITY ON THE PART OF ENVIRONMENTAL DATA RESOURCES, INC. IS STRICTLY LIMITED TO A REFUND OF THE AMOUNT PAID FOR THIS REPORT. Purchaser accepts this Report "AS IS". Any analyses, estimates, ratings, environmental risk levels or risk codes provided in this Report are provided for illustrative purposes only, and are not intended to provide, nor should they be interpreted as providing any facts regarding, or prediction orforecast of, any environmental risk for any property. Only a Phase I Environmental Site Assessment performed by an environmental professional can provide information regarding the environmental risk for any property. Additionally, the information provided in this Report is not to be construed as legal advice.

Copyright 2015 by Environmental Data Resources, Inc. All rights reserved. Reproduction in any media or format, in whole or in part, of any report or map of Environmental Data Resources, Inc. or its affiliates is prohibited without prior written permission.

EDR and its logos (including Sanborn and Sanborn Map) are trademarks of Environmental Data Resources, Inc. or its affiliates. All other trademarks used herein are the property of their respective owners.

## EDR BUILDING PERMIT REPORT

#### About This Report

The EDR Building Permit Report provides a practical and efficient method to search building department records for indications of environmental conditions. Generated via a search of municipal building permit records gathered from more than 1,600 cities nationwide, this report will assist you in meeting the search requirements of EPA's Standards and Practices for All Appropriate Inquiries (40 CFR Part 312), the ASTM Standard Practice for Environmental Site Assessments (E 1527-13), or custom requirements developed for the evaluation of environmental risk associated with a parcel of real estate.

Building permit data can be used to identify current and/or former operations and structures/features of environmental concern. The data can provide information on a target property and adjoining properties such as the presence of underground storage tanks, pump islands, sumps, drywells, etc., as well as information regarding water, sewer, natural gas, electrical connection dates, and current/former septic tanks.

#### **ASTM and EPA Requirements**

ASTM E 1527-13 lists building department records as a "standard historical source," as detailed in § 8.3.4.7: "Building Department Records - The term building department records means those records of the local government in which the property is located indicating permission of the local government to construct, alter, or demolish improvements on the property." ASTM also states that "Uses in the area surrounding the property shall be identified in the report, but this task is required only to the extent that this information is revealed in the course of researching the property itself."

EPA's Standards and Practices for All Appropriate Inquires (AAI) states: "§312.24: Reviews of historical sources of information. (a) Historical documents and records must be reviewed for the purposes of achieving the objectives and performance factors of §312.20(e) and (f). Historical documents and records may include, but are not limited to, aerial photographs, fire insurance maps, building department records, chain of title documents, and land use records."

#### Methodology

EDR has developed the EDR Building Permit Report through our partnership with BuildFax, the nation's largest repository of building department records. BuildFax collects, updates, and manages building department records from local municipal governments. The database now includes 30 million permits, on more than 10 million properties across 1,600 cities in the United States.

The EDR Building Permit Report comprises local municipal building permit records, gathered directly from local jurisdictions, including both target property and adjoining properties. Years of coverage vary by municipality. Data reported includes (where available): date of permit, permit type, permit number, status, valuation, contractor company, contractor name, and description.

Incoming permit data is checked at seven stages in a regimented quality control process, from initial data source interview, to data preparation, through final auditing. To ensure the building department is accurate, each of the seven quality control stages contains, on average, 15 additional quality checks, resulting in a process of approximately 105 quality control "touch points."

For more information about the EDR Building Permit Report, please contact your EDR Account Executive at (800) 352-0050.





## **EXECUTIVE SUMMARY: SEARCH DOCUMENTATION**

A search of building department records was conducted by Environmental Data Resources, Inc (EDR) on behalf of Kennedy/Jenks Consultants on Jun 29, 2015.

#### TARGET PROPERTY

Via Valmonte Torrance, CA 90505

#### SEARCH METHODS

EDR searches available lists for both the Target Property and Surrounding Properties.

#### RESEARCH SUMMARY

#### Building permits identified: NO PERMITS IDENTIFIED

The following research sources were consulted in the preparation of this report. An "X" indicates where information was identified in the source and provided in this report.

#### **BUILDING DEPARTMENT RECORDS SEARCHED**

Name: Years: Source: Phone:	
Name:	Lakewood
Years:	1988-2014
Source:	City of Lakewood, Community Development Department, LAKEWOOD, CA
Phone:	(562) 866-9771 x 235
Name:	Los Angeles
Years:	1988-2015
Source:	City of Los Angeles, Department of Building and Safety, LOS ANGELES, CA
Phone:	(213) 482-6800
Name:	Los Angeles County
Years:	1994-2015
Source:	Los Angeles County, Building and Safety, COMPTON, CA
Phone:	(626) 458-6368
Name:	San Bernardino County
Years:	2002-2015
Source:	San Bernardino County, Land Use, Building & Safety, FONTANA, CA
Phone:	(909) 387-8311
Name:	Long Beach
Years:	2008-2014
Source:	City of Long Beach, Building and Safety, Long Beach, CA
Phone:	(562) 570-LBDS

## TARGET PROPERTY FINDINGS

#### TARGET PROPERTY DETAIL

Via Valmonte Torrance, CA 90505

No Permits Found

## **ADJOINING PROPERTY FINDINGS**

#### ADJOINING PROPERTY DETAIL

The following Adjoining Property addresses were researched for this report. Detailed findings are provided for each address.

No Permits Found

## GLOSSARY

#### **General Building Department concepts**

- ICC: The International Code Council. The governing body for the building/development codes used by all jurisdictions who've adopted the ICC guidelines. MOST of the US has done this. Canada, Mexico, and other countries use ICC codes books and guides as well. There are a few states who have added guidelines to the ICC codes to better fit their needs. For example, California has added seismic retrofit requirements for most commercial structures.
- Building Department (Permitting Authority, Building Codes, Inspections Department, Building and Inspections): This is the department in a jurisdiction where an owner or contractor goes to obtain permits and inspections for building, tearing down, remodeling, adding to, re-roofing, moving or otherwise making changes to any structure, Residential or Commercial.
- Jurisdiction: This is the geographic area representing the properties over which a Permitting Authority has responsibility.
- GC: General Contractor. Usually the primary contractor hired for any Residential or Commercial construction work.
- Sub: Subordinate contracting companies or subcontractors. Usually a "trades" contractor working for the GC. These contractors generally have an area of expertise in which they are licensed like Plumbing, Electrical, Heating and Air systems, Gas Systems, Pools etc. (called "trades").
- Journeymen: Sub contractors who have their own personal licenses in one or more trades and work for different contracting companies, wherever they are needed or there is work.
- HVAC (Mechanical, Heating & Air companies): HVAC = Heating, Ventilation, and Air Conditioning.
- ELEC (Electrical, TempPole, TPole, TPower, Temporary Power, Panel, AMP Change, Power Release): Electrical permits can be pulled for many reasons. The most common reason is to increase the AMPs of power in an electrical power panel. This requires a permit in almost every jurisdiction. Other commons reason for Electrical permits is to insert a temporary power pole at a new construction site. Construction requires electricity, and in a new development, power has yet to be run to the lot. The temporary power pole is usually the very first permit pulled for new development. The power is released to the home owner when construction is complete and this sometimes takes the form of a Power Release permit or inspection.
- "Pull" a permit: To obtain and pay for a building permit.
- CBO: Chief Building Official
- Planning Department: The department in the development process where the building /structural plans are reviewed for their completeness and compliance with building codes
- Zoning Department: The department in the development process where the site plans are reviewed for their compliance with the regulations associated with the zoning district in which they are situated.
- Zoning District: A pre-determined geographic boundary within a jurisdiction where certain types of structures are permitted / prohibited. Examples are Residential structure, Commercial/Retail structures, Industrial/Manufacturing structures etc. Each zoning district has regulations associated with it like the sizes of the lots, the density of the structures on the lots, the number of parking spaces required for certain types of structures on the lots etc.
- PIN (TMS, GIS ID, Parcel#): Property Identification Number and Tax Map System number.
- State Card (Business license): A license card issued to a contractor to conduct business.
- Building Inspector (Inspector): The inspector is a building department employee that inspects building construction for compliance to codes.
- C.O.: Certificate of Occupancy. This is the end of the construction process and designates that the owners now have permission to occupy a structure after its building is complete. Sometimes also referred to as a Certificate of Compliance.

## GLOSSARY

#### Permit Content Definitions

- Permit Number: The alphanumerical designation assigned to a permit for tracking within the building department system. Sometimes the permit number gives clues to its role, e.g. a "PL" prefix may designate a plumbing permit.
- Description: A field on the permit form that allows the building department to give a brief description of the work being done. More often than not, this is the most important field for EP's to find clues to the prior use(s) of the property.
- Permit Type: Generally a brief designation of the type of job being done. For example BLDG-RES, BLDG-COM, ELEC, MECH etc.

#### Sample Building Permit Data

Date: Nov 09, 2000 Permit Type: Bldg -New Permit Number: 10100000405 Status: Valuation: \$1,000,000.00 Contractor Company: OWNER-BUILDER Contractor Name:

Description: New one store retail (SAV-ON) with drive-thru pharmacy. Certificate of Occupancy.

# Appendix J

8 July 2015 Subject Property Reconnaissance Photographic Log



A westward-facing view of the former diatomaceous soil mine entrance at the Hawthorne Boulevard and Via Valmonte intersection.

A southwest-facing view of the former mining and pit area.



Kennedy/Jenks Consultants Engineers & Scientists



A northwest-facing view of Assessor Parcel Numbers (in order from nearest to farthest) along Hawthorne Boulevard: 7547-002-006 7547-002-007 7547-002-008 7547-002-009 7547-002-010

A northwest-facing view of Assessor Parcel Number 7547-002-011 along Hawthorne Boulevard.



Kennedy/Jenks Consultants Engineers & Scientists



A westward-facing view of the southern boundary of Assessor Parcel Number 7547-002-005. The Subject Property boundary is located atop the cliff side. As seen in these pictures, the Assisted Living Building Development Project adjoins the Subject Property to the south.



A small debris pile of household items and an abandoned piece of construction equipment are located in the western portion of the former mine and pit area. Other trash items such as plastic water bottles were observed scattered throughout the mine and pit area.



A southeast-facing view from the top of Assessor Parcel Number 7547-002-005.

# Appendix K

Solana Torrance Design Plans



# SOLANA TORRANCE

TORRANCE, CA

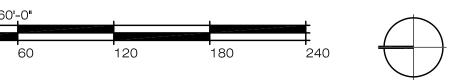
# PROJECT SUMMARY

TOTAL SITE AREA :	1,045,440	S.F. 24 AC	
DEVELOPED SITE AREA :	252,678 S	6.F. 5.8 AC	;
BUILDING I:			
STUDIO:	35 DU	560 S.F.	18 %
1 BEDROOM: 2 BEDROOM:	70 DU 87 DU	700 S.F. 1,000 S.F.	36 % 46 %
TOTAL:	192 DU	384 ST	ALLS (2.00 CAR / DU)
BUILDING II:			
	41 DU	900 S.F.	45 %
2 BEDROOM / 2 BATH: 3 BEDROOM / 2 BATH:	44 DU 5 DU	1,100 S.F. 1,300 S.F.	
TOTAL:	90 DU	180 ST	ALLS (2.00 CAR / DU)
	00 20		
BUILDING III:			
1 BEDROOM :	24 DU	750 S.F.	35 %
2 BEDROOM / 2 BATH:	36 DU	1,100 S.F.	53 %
3 BEDROOM / 2 BATH:	8 DU	1,300 S.F.	12 %
TOTAL:	68 DU	136 ST	ALLS (2.00 CAR / DU)
BUILDING IV (TOWNHOMES):			
3 BDROOM:	11 DU	1,500 S.F.	55 %
3 BDROOM+DEN:	9 DU	1,800 S.F.	45 %
TOTAL:	20 DU	60 ST/	ALLS (3.00 CAR/DU)
	070 511		
TOTAL UNITS	370 DU		
DENSITY (BASED ON TOTAL SITE AREA): 15.4 DU / AC			
· · ·			
DENSITY (BASED ON DEVELOPED AREA): 63.7 DU / AC			

# SITE PLAN



2251 west 190th street torrance | ca 90504 | 310.217.8885 | witheemalcolm.com Job No. B2049 Date. January 2015





# SOLANA TORRANCE

TORRANCE, CA

scale: 1" = 60'-0"

60

120

180


0

# PARKING PLAN



Job No. B2049 Date. January 2015





# SOLANA TORRANCE

TORRANCE, CA

# VIEW 1- LOOKING SOUTH FROM HAWTHORNE BLVD







HAWTHORNE BLVD

VIA VALMONTE

# SOLANA TORRANCE

TORRANCE, CA

# VIEW 2 - LOOKING NORTH FROM HAWTHORNE BLVD







# HAWTHORNE BLVD

VIA VALMONTE

# SOLANA TORRANCE

TORRANCE, CA

VIEW 3 - BIRD'S EYE VIEW LOOKING WEST

