

12 REFERENCES/SOURCES USED IN DOCUMENT PREPARATION

12.1 General

Federal and state legislation are listed in the body of the document following their first use in each chapter (for example: Department of Transportation Act of 1966 (49 U.S. Code § 1653(f)). These public documents are not included in this section but can be found online. Following is a list of these agencies and their abbreviations (as used in this Draft Environmental Impact Report/Environmental Impact Statement):

AB
Cal. Code Regs.
EO
Cal. Fish and Game Code
Cal. Government Code
Cal. Health and Safety Code
Cal. Public Res. Code
California Assembly Bill
California Code of Regulations
California Executive Order
California Fish and Game Code
California Government Code
California Health and Safety Code
California Public Resources Code

SB California Senate Bill Cal. Water Code California Water Code

C.F.R. Code of Federal Regulations

Fed. Reg. Federal Register

USEO U.S. Presidential Executive Order

U.S.C. U.S. Code

12.2 References/Sources by Chapter

Executive Summary

Bay Area Council Economic Institute. 2008. *Impacts in the San Francisco Bay Area*. San Francisco. October 2008. www.bayareaeconomy.org/files/pdf/CaliforniaHigh-SpeedRailOct2008Web.pdf (accessed December 2016).

California Department of Finance (CDOF). 2016. Report E-1: Population Estimates for Cities, Counties, and the State. May 2016.

California Department of Transportation (Caltrans). 2013. *California State Rail Plan.* February 2013.

California High-Speed Rail Authority (Authority). 2014. <i>Palmdale to Burbank Project Section:</i> 2014 Scoping Report. November 2014.	
2015. Open House Meetings Summary Report. April 2015.	
2019a. Palmdale to Burbank Project Section: Preliminary Finding of Effects (PFOE).	
2019b. Palmdale to Burbank Project Section: Transportation Technical Report.	
2020. Bakersfield to Palmdale Project Section: Draft Project Environmental Impact Report/Environmental Impact Statement (EIR/EIS). February 2020.	
California High-Speed Rail Authority and Federal Railroad Administration (Authority and FRA). 2005. Final Program Environmental Impact Report/Environmental Impact Statement (EIR/EIS) for the Proposed California High-Speed Train (HST) System. August 2005.	
2008. Bay Area to Central Valley High-Speed Train (HST) Final Program Environmental Impact Report/Environmental Impact Statement (EIR/EIS). May 2008.	∌/
2010. Preliminary Palmdale to Los Angeles Alternatives Analysis Report. July 2010.	
. 2011. Supplemental Palmdale to Los Angeles Alternatives Analysis Report. Volume 1:	

LAUS-Sylmar Subsection. March 2011.



2012. Palmdale to Los Angeles Supplemental Alternatives Analysis Report. Volumes 1 and 2: Sylmar-Palmdale Subsection. April 2012.
2014. Palmdale to Los Angeles Supplemental Alternatives Analysis Report. June 2014.
2015. Palmdale to Burbank Project Section: Supplemental Alternatives Analysis Report. June 2015.
2016. Palmdale to Burbank Project Section: Supplemental Alternatives Analysis Report. April 2016.
California High-Speed Rail Authority, Federal Railroad Administration, U.S. Army Corps of Engineers, and U.S. Environmental Protection Agency (Authority et al.). 2010. Memorandum of Understanding National Environmental Policy Act (42 U.S.C. 4321 et seq.) and Clean Water Act Section 404 (33 U.S.C. 1344) and Rivers and Harbors Act Section 14 (33 U.S.C. 408) Integration Process for the California High-Speed Train Program. November 2010.
City of Burbank. 2013. Burbank 2035 General Plan. February 19, 2013.
City of Palmdale. 1993. Palmdale General Plan. January 25, 1993.
Federal Railroad Administration and State of California. 2019. Memorandum of Understanding between the Federal Railroad Administration and the State of California, Acting Through Its California State Transportation Agency and Its California High-Speed Rail Authority, for the State of California's Participation in the Surface Transposition Project Delivery Program Pursuant to 23 U.S.C. 327. July 23, 2019.
Southern California Association of Governments (SCAG). 2016. 2016-2040 Regional Transportation Plan/Sustainable Communities Strategy – A Plan for Mobility, Accessibility, Sustainability and a High Quality of Life. http://scagrtpscs.net/Documents/2016/final/f2016RTPSCS.pdf (accessed October 2017).
U.S. Bureau of Labor Statistics (BLS). 2016. Los Angeles County Local Area Unemployment Statistics Map – 2015.
Chapter 1 Project Purpose, Need, and Objectives
Amtrak. 2017. Amtrak FY16 Ridership and Revenue.
2019. Amtrak FY18 Ridership.
2020. Amtrak FY19 Ridership.
Burbank-Glendale-Pasadena Airport Authority. 2016. <i>Hollywood Burbank Airport</i> . http://hollywood_burbankairport.com/ .
Brightline. 2020. <i>XpressWest</i> . https://www.gobrightline.com/west-coast-expansion (accessed December 2020).

California Air Resources Board (CARB). 2008. Climate Change Scoping Plan. Sacramento.

2014. First Update to the Climate Change Scoping Plan. Sacramento. May 2014. 2016. Air Quality Data (PST) Query Tool. www.arb.ca.gov/agmis2/agdselect.php

__. 2017. The 2017 Climate Change Scoping Plan Update. Sacramento. November 2017.

cc/inventory/data/data.htm (accessed December 2020).

_. 2018a. SB 375 Regional Greenhouse Gas Emissions Reduction Targets. March 22, 2018.

. 2018b. California Greenhouse Gas Emission Inventory – 2018 Edition. www.arb.ca.gov/

October 2008.

(accessed November 2016).



- California Department of Conservation. 2014. *California Farmland Conversion Report 2008–2010*. April 2014.
- California Department of Finance (CDOF). 2016. Report E-1: Population Estimates for Cities, Counties, and the State. May 2016.

California Department of Transportation (Caltrans). 2007. Goods Movement Action Plan, Phase 2. January 2007.
2013a. Transportation Concept Report for I-5. June 2013.
2013b. Transportation Concept Report for I-210. June 2013.
2013c. California State Rail Plan. February 2013.
2014a. Transportation Concept Report for SR-14. June 2014.
2014b. California Freight Mobility Plan. December 2014.
2015. Interregional Transportation Strategic Plan 2015. December 2015.
2016. High Desert Corridor Project: Final Environmental Impact Report/ Environmental Impact Statement and Section 4(f) (De Minimis Findings). June 2016.
2018. 2018 California State Rail Plan. September 2018.
California Employment Development Department (EDD). 2016. Historical Unemployment Rate and Labor Force Data Tables. www.labormarketinfo.edd.ca.gov/cgi/dataanalysis/areaselection.asp?tablename=labforce (accessed October 2017).
2017. California's unemployment rate unchanged at 4.7 percent in June. July 20, 2017.
California Energy Commission (CEC). 2013. <i>IEPR Workshop: Transportation Energy Demand Forecast.</i> August 2013.
2015. Joint Lead Commissioner Workshop. Preliminary Transportation Energy Demand Forecasts. March 19, 2015.
California High-Speed Rail Authority (Authority). Bay Area to Central Valley High-Speed Train (HST) Partially Revised Final Program Environmental Impact Report (EIR). April 2012.
2014. California High-Speed Rail 2014 Business Plan: Connecting California. April 30, 2014.
2016. Connecting and Transforming California: 2016 Business Plan. May 1, 2016.
2018. 2018 Business Plan: Connecting California, Expanding Economy, Transforming Travel. June 1, 2018.
2019. Merced to Fresno Section: Central Valley Wye Draft Supplemental Environmental Impact Report/Environmental Impact Statement. Volume 1: Report. May 2019.
2020a. Bakersfield to Palmdale Project Section: Draft Project Environmental Impact Report/Environmental Impact Statement (EIR/EIS). February 2020.
2020b. Burbank to Los Angeles Project Section: Draft Environmental Impact Report/Environmental Impact Statement (EIR/EIS). May 2020.
2020c. San Jose to Merced Project Section. https://hsr.ca.gov/high_speed_rail/project_sections/san_jose_merced.aspx (accessed December 2020).
2020d. San Francisco to San Jose Project Section. https://hsr.ca.gov/programs/environmental/eis_eir/draft_san_francisco_san_jose.aspx (accessed December 2020).
2020d Palmdale to Rurhank Project Section: Transportation Technical Report



California High-Speed Rail Authority and Federal Railroad Administration (Authority and FRA). 2005. Final Program Environmental Impact Report/Environmental Impact Statement (EIR/EIS) for the Proposed California High-Speed Train (HST) System. August 2005. 2008. Bay Area to Central Valley High-Speed Train (HST) Final Program Environmental Impact Report/Environmental Impact Statement (EIR/EIS). May 2008. 2012a. Resolution # HSRA 12-19, Certification of the Merced to Fresno Station Final Environmental Impact Report (EIR)/Environmental Impact Statement (EIS) for Compliance with the California Environmental Quality Act (CEQA). May 3, 2012. 2012b. Resolution # HSRA 12-20, Merced to Fresno Section High-Speed Train Project: Adoption of CEQA Findings of Fact and Statement of Overriding Considerations— Adoption of Mitigation Monitoring and Reporting Program—Approval of the Hybrid Alternative North/South Alignment, Merced Downtown Station Location, and Downtown Fresno Station at the Mariposa Street Location. May 3, 2012. 2012c. Resolution # HSRA 12-17, Certification of the Bay Area to Central Valley High-Speed Train Partially Revised Final Program Environmental Impact Report (EIR) for Compliance with the California Environmental Quality Act (CEQA)—Adoption of CEQA Findings of Fact and Statement of Overriding Considerations—Adoption of Mitigation Monitoring and Reporting Program—Approval of the Pacheco Pass Network Alternative Serving San Francisco via San Jose Preferred Alignment Alternatives and Station Location Options. April 19, 2012. California Highway Patrol (CHP). 2018. 2017 Annual Report California. November 2018. -. 2017. Statewide Integrated Traffic Records System, 2017 Report. www.chp.ca.gov/ programs-services/services-information/switrs-internet-statewide-integrated-trafficrecords-system (accessed August 2019). California Office of the Governor. 2007. The Role of a Low Carbon Fuel Standard in Reducing Greenhouse Gas Emissions and Protecting Our Economy. Sacramento. January 8, 2007. Cambridge Systematics. 2006. Bay Area/California High-Speed Rail Ridership and Revenue Forecasting Study - Draft Report. Prepared for the California High-Speed Rail Authority and the Metropolitan Transportation Commission. August 2006. City of Burbank. 2013. Burbank 2035 General Plan: Housing Element. February 19, 2013. 2020. The 14-Gate Replacement Terminal Project and Protections for Burbank. https://elevatebur.com/wp-content/uploads/2020/02/The14Gate-Replacement-Terminal-Project-Protections-Burbank100416.pdf (accessed August 2021). City of Palmdale. 1993. Palmdale General Plan. January 25, 1993. Federal Aviation Administration (FAA), 2016, FAA Calendar Year 2015 Revenue Enplanements at Commercial Service Airports. October 31, 2016. 2019. FAA Aerospace Forecast Fiscal Years 2019–2039. Federal Railroad Administration (FRA). 2009. Strategic Plan: A Vision for High-Speed Rail in America. April 2009. 2020. DesertXpress "XpressWest" - Las Vegas to Victorville. December 1, 2020. https://railroads.dot.gov/environment/environmental-reviews/desertxpress-xpresswestlas-vegas-victorville (accessed December 2020). Federal Railroad Administration (FRA) and the State of California. 2019. Memorandum of Understanding between the Federal Railroad Administration and the State of California, Acting Through Its California State Transportation Agency and Its California High-Speed Rail Authority, for the State of California's Participation in the Surface Transposition

Project Delivery Program Pursuant to 23 U.S.C. 327. July 23, 2019.



FlightsFrom.com. 2020. <i>Direct (non-stop) flights</i> . http://www.flightsfrom.com (accessed January 2020).
Forbes. 2016. The Best Places for Business and Careers. No. 87. Los Angeles, CA.
Gatlin, Allison. 2019. Palmdale explores return of service to airport. August 2019.
Greater Antelope Valley Economic Alliance (GAVEA). 2014. 2014 Economic Roundtable Report.
2016. 2016 Economic Roundtable Report.
. 2020. Aviation & Airports. https://socalleadingedge.org/industries/aviation-airports/(accessed May 2020).
Los Angeles County. 2015. <i>Los Angeles County General Plan 2035</i> . Los Angeles County Department of Regional Planning. October 6, 2015.
Los Angeles County Metropolitan Transportation Authority (Metro). 2009. 2009 Long Range Transportation Plan.
2013. Regional Airport Connectivity Plan.
2019a. <i>Measure R</i> . <u>www.metro.net/projects/measurer/</u> . (accessed February 2020).
2019b. Independent Taxpayer Oversight Committee - Measure M. www.metro.net/ projects/measurer/ (accessed February 2020).
Los Angeles World Airports (LAWA). 2004. <i>LAX Master Plan Environmental Impact Report</i> . April 2004.
2016. Los Angeles World Airports. http://lawa.org (accessed December 2016).
Southern California Association of Governments (SCAG). 2008. 2008-2012 Regional Transportation Plan/Sustainable Communities Strategy.
2012. 2012-2035 Regional Transportation Plan/Sustainable Communities Strategy. April 4, 2012.
2016. 2016–2040 Regional Transportation Plan/Sustainable Communities Strategy. April 7, 2016.
2019. Profile of the City of Palmdale. May 2019.
Texas Transportation Institute. 2012. TTI's 2012 Urban Mobility Report, Powered by INRIX Traffic Data. December 2012.
2015. 2015 Urban Mobility Scorecard. August 2015.
Thompson, Edward A. Jr. 2009. <i>California Agricultural Land Loss & Conservation: The Basic Facts</i> . July 2009.
U.S. Army Corps of Engineers (USACE). 2017. <i>Nationwide Permit Reissuance</i> . January 6, 2017.
U.S. Bureau of Labor Statistics (BLS). 2016. Los Angeles County Local Area Unemployment Statistics Map.
U.S. Census Bureau. 2015a. <i>Annual Estimates of the Resident Population: April 1, 2010 to July 1, 2015, 2015 Population Estimate</i> . U.S. Census Bureau Population Division.
2015b. 2010–2014 American Community Survey 5-Year Estimates.
2016. Quick Facts Los Angeles County, California.
U.S. Department of Transportation (USDOT). 2015. <i>The Fixing America's Surface Transportation Act or "FAST Act"</i> . https://www.fhwa.dot.gov/fastact/ (accessed December 2016).
. 2016a. Airline Top Domestic Routes. www.transtats.bts.gov/TRAFFIC/ (accessed December 2016).



2016b. DOT Releases 30-Year Freight Projections. March 3, 2016.
2016c. Amtrak Ridership: FY2000–FY2015. October 2016.
2019. Air Travel Consumer Report. December 2019.
U.S. Forest Service (USFS). 2006. Angeles National Forest Land Management Plan.
Chapter 2 Alternatives
Amtrak. 2015. Amtrak Annual Report Fiscal Year 2015.
Burbank-Glendale-Pasadena Airport Authority. 2016. Environmental Impact Report for a Replacement Airline Passenger Terminal at Burbank Bob Hope Airport. June 2016.
California Department of Finance (CDOF). 2016. Report E-1: Population Estimates for Cities, Counties, and the State: January 1, 2015 and 2016. May 2016.
California Department of Transportation (Caltrans). 2007. <i>Use of Highway Crossing Structures Kit Foxes</i> . Prepared by Bremner-Harrison et al. https://westerntransportationinstitute.or/wp-content/uploads/2016/08/4W0610 Final Report.pdf (accessed January 2020).
2016. Caltrans Structures Log for Route Post Mile Determinations.
2018. 2018 California State Rail Plan: Connecting California. September 2018.
California High-Speed Rail Authority (Authority). 2008. <i>Technical Memorandum: Station Platford Geometric Design Guidance, TM 2.2.4.</i> May 16, 2008.
2009a. <i>Memorandum Independent Utility</i> . Memorandum to Federal Railroad Administration, Attention David Valenstein. February 10, 2009.
2009b. Station Program Design Guidelines.
——. 2009c. Notice of Intent and Notice of Preparation. Sacramento. September 4, 2009.
——. 2009d. Summary Description of Requirements and Guidelines for: Heavy Maintenance Facility (HMF), Terminal Layup/Storage & Maintenance Facilities & Right-of-Way Maintenance Facilities TM 5.3. September 23, 2009.
2010. Technical Memorandum: High-Speed Train Tunnel Portal Guidelines, TM 2.4.6. Version 0. June 22, 2010.
2011a. Alternatives Analysis Methods for Project-Level EIR/EIS, Version 3. January 3, 2011.
2011b. <i>Urban Design Guidelines.</i> March 2011.
2012a <i>I-5 Conceptual Corridor Study</i> . January 2012.
2012b <i>Resolution No. HSRA 12-01</i> . January 2012.
2012c. Safety and Security Management Plan. March 1, 2012.
2012d. Technical Memorandum: Fire and Life Safety and System Security Program, TN 500.4.
2013a. Your Rights and Benefits as a Displacee Under the Uniform Relocation Assistan Program (Residential). July 2013.
2013b. Your Rights and Benefits as a Displacee Under the Uniform Relocation Assistan Program (Mobile Home).
2014a. California High-Speed Rail 2014 Business Plan: Connecting California. April 30, 2014.
2014b. Palmdale to Burbank Project Section: 2014 Scoping Report. November 2014.



	. 2014c. HSR: Renewable Energy Feasibility Highlights, 2014.
	. 2014d. Notice of Preparation for the Palmdale to Burbank Project Section.
	. 2016a. Bakersfield to Palmdale Project Section: Light Maintenance Facility Site Identification and Evaluation Report.
	. 2016b. Summary of Requirements for Maintenance Facilities.
·	. 2016c. California High-Speed Rail 2016 Business Plan—Ridership & Revenue Forecasting. Technical Supporting Document. April 22, 2016.
	. 2016d. Connecting and Transforming California: 2016 Business Plan. May 1, 2016.
·	. 2016e. Your Rights and Benefits as a Displacee Under the Uniform Relocation Assistance Program (Business, Farm or Nonprofit Organization).
·	. 2017a. California High-Speed Rail Authority Statewide Operations and Service Plan. February 2017.
·	. 2017b. Project Environmental Impact Report/Environmental Impact Statement: Environmental Methodology Guidelines, Version 5.09. April 2017.
	. 2018. California High-Speed Rail 2018 Business Plan—Ridership and Revenue Forecasting. Technical Supporting Document. June 1, 2018.
	. 2020. Palmdale to Burbank Project Section: Checkpoint B Summary Report.
	. 2021. 2020 Business Plan, Recovery and Transformation. April 2021.
Califor	nia High-Speed Rail Authority and Federal Railroad Administration (Authority and FRA). 2005. Final Program Environmental Impact Report/Environmental Impact Statement (EIR/EIS) for the Proposed California High-Speed Train System. August 2005.
	. 2008. Bay Area to Central Valley High-Speed Train (HST) Program Environmental Impact Report/Environmental Impact Statement (EIR/EIS). May 2008.
	. 2010. Preliminary Palmdale to Los Angeles Alternatives Analysis Report. July 2010.
·	. 2011. Palmdale to Los Angeles Supplemental Alternatives Analysis Report: LAUS to Sylmar.
·	. 2012a. Supplemental Palmdale to Los Angeles Alternatives Analysis Report, Volume 1: LAUS-Sylmar Subsection. April 2012.
	. 2012b. Palmdale to Los Angeles Supplemental Alternatives Analysis Report, Volumes 1 and 2: Sylmar-Palmdale Subsection. April 2012.
	. 2014a. Palmdale to Los Angeles Supplemental Alternatives Analysis Report. May 2014.
	. 2014b. Palmdale to Burbank Project Section: Checkpoint A: Purpose and Need.
	. 2014c. Notice of Intent for the Palmdale to Burbank Project Section.
·	. 2015. <i>Palmdale to Burbank Project Section: Supplemental Alternatives Analysis Report</i> . June 2015.
	. 2016. Palmdale to Burbank Project Section: Supplemental Alternatives Analysis Report. April 2016.
Califor	nia High-Speed Rail Authority, California Natural Resources Agency, California Health and Human Services Agency, and California Environmental Protection Agency (Authority et al.). 2010a. <i>Vision California: Modelling California's Future</i> . Prepared by Calthorpe Associates.



2010b. Memorandum of Understanding National Environmental Policy Act (42 U.S.C. 4321 et seq.) and Clean Water Act Section 404 (33 U.S.C. 1344) and Rivers and Harbors Act Section 14 (33 U.S.C. 408) Integration Process for the California High-Speed Train Program. November 2010.
2011. Memorandum of Understanding for Achieving an Environmentally Sustainable High- Speed Train System in California.
City of Burbank. 2020. <i>Golden State Specific Plan</i> . https://www.goldenstatedistrict.com/home-1 (accessed November 2020).
City of Palmdale. 2010. Drainage Master Plan.
City of Santa Clarita. 2010. Draft Vista Canyon Specific Plan. April 2010.
2011. Mancara at Robinson Ranch Project Draft Environmental Impact Report. December 2011.
2017. Sand Canyon Plaza Mixed-Use Project Final Environmental Impact Report. August 2017.
Federal Aviation Administration (FAA). 2016. Calendar Year 2015 Revenue Enplanements at Commercial Service Airports.
2019. "Bob Hope 'Hollywood Burbank' Airport – Proposed Replacement Terminal Project Environmental Impact Statement Public Scoping Workshop" Public Scoping Workshop. January 29, 2019.
Los Angeles County Metropolitan Transportation Authority (Metro). 2014. <i>Draft XpressWest Project Environmental Impact Report/Environmental Impact Statement.</i>
2016a. Metro Rail and Busway System Map. October 2016.
2016b. Final XpressWest Project Environmental Impact Report/Environmental Impact Statement.
2020a. <i>Regional Connector Transit Project</i> . <u>www.metro.net/projects/connector/</u> (accessed December 2020).
2020b. East San Fernando Light Rail Transit Project. www.metro.net/projects/east-sfv/ (accessed December 2020).
Los Angeles World Airports (LAWA). 2004. <i>LAX Master Plan Environmental Impact Report</i> . April 2004.
2017. LAX Modernization at a Glance. June 2017.
Navigant Consulting, Inc. (Navigant). 2008. The Use of Renewable Energy Sources to Provide Power to California's High-Speed Rail. September 3, 2008.
Port of Long Beach. 1990. Master Plan Update. May 1990.
2008. Master Plan Overview.
2009. Strategic Plan.
2014. 2012-2017 Strategic Plan.
2016. Fiscal Year 2017 Strategic Plan. Southern California Association of Governments.
RS&H, Inc. 2016. Environmental Impact Report for a Replacement Airline Passenger Terminal at Burbank Bob Hope Airport. June 2016.
Southern California Association of Governments (SCAG). 2012. 2012–2035 Regional Transportation Plan/Sustainable Communities Strategy. April 4, 2012.
2016. Regional Transportation Plan/Sustainable Communities Strategy. April 7, 2016.



- Southern California Regional Rail Authority (SCRRA). 2015. Southern California Regional Rail Authority Comprehensive Annual Financial Report for the Fiscal Year ended June 30, 2015.
- Sulouff, D.H. 2011. Memorandum regarding California High-Speed Rail Project, Merced to Bakersfield Section. Alameda, CA. Memorandum to the United States Department of Transportation/Federal Railroad Administration. Bridge Section, United States Coast Guard Island, Alameda, California.
- U.S. Census Bureau. 2015. Annual Estimates of the Resident Population: April 1, 2010 to July 1, 2015, 2015 Population Estimate. U.S. Census Bureau Population Division.

Chapter 3.1 Introduction

- California High-Speed Rail Authority (Authority). 2016. California High-Speed Rail Business Plan 2016: Connecting and Transforming California. May 1, 2016.

 ______. 2018. California High-Speed Rail 2018 Business Plan: Connecting California, Expanding Economy, Transforming Travel. June 1, 2018.

 Chapter 3.2 Transportation

 Airport Land Use Commission (ALUC). 2004. Comprehensive Land Use Plan. December 1, 2004. https://planning.lacounty.gov/assets/upl/data/pd_alup.pdf (accessed July 2021).

 _____. 2009. Airports Los Angeles County. https://planning.lacounty.gov/aluc/airports (accessed November 2020).
- Cambridge Systematics. 2020. California High-Speed Rail Environmental Analysis: Method for Forecasting Vehicle-Miles of Travel Reductions. October 2020.
- California Department of Transportation (Caltrans). 2013. *California State Rail Plan*. February 2013.
- . 2018. 2018 California State Rail Plan. September 2018.
 . 2019. Caltrans Mode Share Action Plan.
 . 2016a. Connecting and Transforming California: 2016 Business Plan. May 1, 2016.
 . 2016b. Ridership and Revenue Forecasting Technical Supporting Document.
 . 2018. California High-Speed Rail 2018 Business Plan. June 1, 2018.
 . 2019. Palmdale to Burbank Project Section: Transportation Technical Report.
- _____. 2008. Bay Area to Central Valley High-Speed Train Program Environmental Impact Report/Environmental Impact Statement (EIR/EIS).
- City of Burbank. 2009. Bicycle Master Plan. December 2009.
- . 2013. Burbank 2035 General Plan. February 19, 2013.
- City of Los Angeles. 2016. Mobility Plan 2035. September 2016.
- _____. 2011. 2010 Bicycle Plan: A Component of the Transportation Element of the General Plan. March 1, 2011.
- City of Palmdale. 1993. Palmdale General Plan. January 25, 1993.
- City of Palmdale. 2019. Palmdale Regional Airport: Unlocking the Future of PMD.2019. https://cityofpalmdale.org/DocumentCenter/View/10189/Palmdale-Regional-Airport-Brochure---Facts-and-Figures-PDF (accessed July 2019).



Federal Aviation Administration. 1996. Record of Decision for Burbank-Glendale-Pasadena Airport, March 1996, https://www.faa.gov/airports/environmental/records_decision/ media/rod burbank.pdf (accessed July 2021). .2020. Proposed Replacement Passenger Terminal Project: Bob Hope "Hollywood Burbank" Airport. August 2020. https://bobhopeairporteis.com/documents-resources-andreports/ (accessed November 2020). Governor's Office of Planning and Research (OPR). 2018a. Technical Advisory on Evaluating Transportation Impacts in CEQA. December 2018. https://opr.ca.gov/docs/20190122-743 Technical Advisory.pdf (accessed October 2020). 2018b. Final Statement of Reasons for Regulatory Action: Amendments to the State CEQA Guidelines, November 2018, https://resources.ca.gov/CNRALegacyFiles/ cega/docs/2018 CEQA Final Statement of%20Reasons 111218.pdf (accessed October 2020). 2018c. CEQA Guidelines Implementing SB 743. https://resources.ca.gov/ CNRALegacyFiles/cega/docs/2018 CEQA FINAL TEXT 122818.pdf#page=11 (accessed October 2020). Los Angeles County. 2015. Los Angeles County General Plan. October 2015. Los Angeles County Metropolitan Transportation Authority (Metro). 2006. Metro Bicycle Transportation Strategic Plan. 2009. Long-Range Transportation Plan. http://media.metro.net/projects_studies/ images/final-2009-LRTP.pdf (accessed January 2018). 2010. Congestion Management Program. http://media.metro.net/docs/cmp_final_2010.pdf (accessed January 2018). 2014a. Short-Range Transportation Plan. https://media.metro.net/projects studies/srtp/ report srtp 2014.pdf (accessed January 2018). . 2014b. First-Last Mile Strategic Plan. . 2014c. Metro Complete Streets Policy. Los Angeles County Public Works. 2020. Transportation Impact Analysis Guidelines. July 2020. https://dpw.lacounty.gov/traffic/docs/Transportation-Impact-Analysis-Guidelines-July-2020-v1.1.pdf (accessed January 2020). RS&H California, Inc. 2016. Proposed Replacement Passenger Terminal Project Measure B. November 2016. Southern California Association of Governments (SCAG). 2012. 2012–2035 Regional Transportation Plan/Sustainable Communities Strategy. April 4, 2012. Transportation Research Board. 2000. Highway Capacity Manual. Fourth Edition. 2000. Chapter 3.3 Air Quality and Global Climate Change Antelope Valley Air Quality Management District (AVAQMD). 2008. Federal 8-Hour Ozone Attainment Plan (Western Mojave Desert Non-attainment Area). May 20, 2008. 2017. Federal 75 ppb Ozone Attainment Plan (Western Mojave Desert Nonattainment Area). March 21, 2017. https://avagmd.ca.gov/files/de07ac191/AVAQMD+2016+ 75ppb+Final+Ozone+Attainment+Plan.pdf (accessed August 2016). California Air Pollution Control Officers Association (CAPCOA). 2009. Health Risk Assessments

for Proposed Land Use Projects. July 2009. www.capcoa.org/wp-content/uploads/2012

/03/CAPCOA HRA LU Guidelines 8-6-09.pdf (accessed August 2016).



2016. California Emissions Estimator Model (CalEEMod). Version 2016.3.2. www.aqmd.gov/caleemod/archive/download-version-2016-3-1 (accessed March 29, 2019).
California Air Resources Board (CARB). 2005. <i>Air Quality and Land Use Handbook: A Community Health Perspective</i> . April 2005. www.arb.ca.gov/ch/handbook.pdf (accessed August 2016).
2013. Almanac Emissions Projection Data (Los Angeles County, Orange County). www.arb.ca.gov/ei/maps/statemap/cntymap.htm (accessed August 2016).
2015. Air Assembly Bill 1493 Climate Change Backgrounder: The Greenhouse Effect and California.
2016. Ambient Air Quality Standards. May 4, 2016. www.arb.ca.gov/research/ aaqs/aaqs2.pdf (accessed June 2019).
2017a. California Toxics Inventory. Updated September 12, 2017. www.arb.ca.gov/toxics/cti/cti.htm (accessed August 2016).
2017b. Area Designations Maps/State and National. October 8, 2017. www.arb.ca.gov/desig/adm/adm.htm (accessed August 2018).
2017c. California's 2017 Climate Change Scoping Plan. November 2017. https://ww2.arb.ca.gov/sites/default/files/classic//cc/scopingplan/scoping_plan_2017.pdf (accessed October 2017).
2018. Quality Assurance Air Monitoring Sites by County. Updated August 8, 2018. https://ww3.arb.ca.gov/qaweb/countyselect.php?c arb_code=70 (accessed December 2020).
California Department of Transportation (Caltrans). 1997. Transportation Project-Level Carbon Monoxide Protocol. University of California, Davis. https://dot.ca.gov/-/media/dot-media/programs/environmental-analysis/documents/env/co-protocol-searchable-a11y.pdf (accessed May 2017).
California Division of Mines and Geology (CDMG). 2000. A General Location Guide for Ultramafic Rocks in California Areas More Likely to Contain Naturally Occurring Asbestos. California Department of Conservation. August 2000. https://ww2.arb.ca.gov/sites/default/files/classic/toxics/asbestos/ofr 2000-019.pdf (accessed July 2016).
California Environmental Protection Agency (Cal-EPA). 2010. Climate Action Team Report to Governor Schwarzenegger and the California Legislature. December 2010.
California High-Speed Rail Authority (Authority). 2008. California High-Speed Rail Authority Board Meeting Minutes. September 3, 2008.
2012. Bay Area to Central Valley High-Speed Train (HST) Partially Revised Final Program Environmental Impact Report (EIR). April 2012.
2013. Policy Directive POLI-PLAN-03: Sustainability Policy.
2016. Connecting and Transforming California: 2016 Business Plan. May 1, 2016.
2017a. Fuel Consumption and Power Usage Matrix.
2017b. Project Environmental Impact Report/Environmental Impact Statement: Environmental Methodology Guidelines, Version 5.09. April 2017.
2018. 2018 Business Plan: Connecting California, Expanding Economy, Transforming Travel. June 1, 2018.
2019. Palmdale to Burbank Project Section: Transportation Technical Report.



2020. Palmdale to Burbank Project Section: Air Quality and Global Climate Change Technical Report. California High-Speed Rail Authority and Federal Railroad Administration (Authority and FRA). 2005. Final Program Environmental Impact Report/Environmental Impact Statement (EIR/EIS) for the Proposed California High-Speed Train System (HST). August 2005. 2008. Bay Area to Central Valley High-Speed Train (HST) Final Program Environmental Impact Report/Environmental Impact Statement (EIR/EIS). May 2008. City of Burbank. 2013. Burbank 2035 General Plan. February 19, 2013. City of Los Angeles. 1992. City of Los Angeles General Plan: Air Quality Element. 2007. Green LA: An Action Plan to Lead the Nation in Fighting Global Warming. May 2007. . 2015. Sustainable City Plan. City of Palmdale. 1993. Palmdale General Plan. January 25, 1993. 2011. City of Palmdale Energy Action Plan. August 3, 2011. Federal Aviation Administration (FAA). 2016. Aviation Environmental Design Tool. Federal Highway Administration (FHWA). 2011. A Methodology for Evaluating Mobile Source Air Toxic Emissions Among Transportation Project Alternatives. www.fhwa.dot.gov/ environment/air quality/air toxics/research and analysis/mobile source air toxics /msatemissions.cfm (accessed August 2016). 2016. Updated Interim Guidance on Mobile Source Air Toxic Analysis in NEPA Documents. www.fhwa.dot.gov/environment/air quality/air toxics/policy and guidance/ agintguidmem.cfm (accessed March 2017). Garza, V. J., P. Graney, and D. Sperling. 1997. The Transportation Project-Level Carbon Monoxide Protocol. University of California, Davis: December 1997. Intergovernmental Panel on Climate Change. 1997. "Summary for Policymakers." In: Climate Change 2007: The Physical Science Basis. Contribution of Working Group I to the Fourth Assessment Report of the Intergovernmental Panel on Climate Change (Solomon, S., D. Qin, M. Manning, Z. Chen, M. Marquis, K.B. Avery, M. Tignor, and H.L. Miller [eds.]). Cambridge University Press, Cambridge, United Kingdom and New York. https://www.ipcc.ch/report/ar4/wg1/ (accessed December 2020). Los Angeles County. 2015. Los Angeles County General Plan 2035. Los Angeles County Department of Regional Planning. October 6, 2015. Mojave Desert Air Quality Management District (MDAQMD). 2017. Federal 75 ppb Ozone Attainment Plan (Western Mojave Desert Nonattainment Area). February 27, 2017. Office of Environmental Health Hazard Assessment (OEHHA). n.d. Health Effects of Diesel Exhaust. https://oehha.ca.gov/air/health-effects-diesel-exhaust#:~:text=In% 20fact%2C%20long%2Dterm%20exposure,air%20contaminant%20evaluated%20by%20 OEHHA.&text=Diesel%20exhaust%20can%20irritate%20the.%2C%20headaches%2C% 20lightheadedness%20and%20nausea (accessed August 2016). 2015. Guidance Manual for Preparation of Health Risk Assessments. Sierra Club, Revive the San Joaquin, and League of Women Voters of Fresno v. County of Fresno and Friant Ranch, L.P. (Sierra Club v. County of Fresno). 2015. Application of the South Coast Air Quality Management District for Leave to File Brief of Amicus Curiae in Support of Neither Party and [Proposed] Brief of Amicus Curiae (case no. F066798).

https://www.courts.ca.gov/documents/9-s219783-ac-south-coast-air-quality-mgt-dist-

041315.pdf (accessed February 2020).



South Coast Air Quality Management District (SCAQMD). 1993. <i>CEQA Air Quality Handbook</i> . November 1993.
. 2017. Final 2016 Air Quality Management Plan. March 2017. https://www.aqmd.gov/docs/default-source/clean-air-plans/air-quality-management-plans/2016-air-quality-management-plan/final-2016-aqmp/final2016aqmp.pdf (accessed December 2017).
2019. South Coast AQMD Air Quality Significance Thresholds. April 2019. http://www.aqmd.gov/docs/default-source/ceqa/handbook/scaqmd-air-quality-significance-thresholds.pdf?sfvrsn=2 (accessed: December 2021).
Southern California Association of Governments (SCAG). 2020. Final 2020–2045 Regional Transportation Plan/Sustainable Communities Strategy: Connect SoCal. September 2020. https://scag.ca.gov/sites/main/files/file-attachments/0903fconnectsocal-plan_0.pdf?1606001176 (accessed November 2020).
U.S. Environmental Protection Agency (USEPA). 2006. <i>Compilation of Air Pollutant Emission Factors, AP 42</i> . Fifth Edition, Volume I, Chapter 13: Miscellaneous Sources, Section 13.2.5 Industrial Wind Erosion. November 2006.
. 2009. Emission Factors for Locomotives. https://nepis.epa.gov/Exe/ ZyPURL.cgi?Dockey=P100500B.TXT (accessed June 2015).
. 2015a. Mobile Source Air Toxics. www.epa.gov/otaq/toxics.htm (accessed January 2015).
2015b. Endangerment and Cause or Contribute Findings for Greenhouse Gases under Section 202(a) of the Clean Air Act.
. 2015c. Transportation Conformity Guidance for Quantitative Hot-spot Analyses in PM2.5 and PM10 Nonattainment and Maintenance Areas. November 2015. https://nepis.epa.gov/Exe/ZyPDF.cgi?Dockey=P100NMXM.pdf (accessed May 2018).
. 2016a. Asbestos. https://www.epa.gov/asbestos (accessed August 2016).
2016b. The Green Book Nonattainment Areas for Criteria Pollutants. www.epa.gov/green-book (accessed September 2016).
. 2017. Outdoor Air Quality Data – Monitor Values Report. December 18, 2017. www.epa .gov/outdoor-air-quality-data/monitor-values-report (accessed December 2017).
. 2019. Overview of the Asbestos National Emissions Standards for Hazardous Air Pollutants (NESHAP). January 30, 2019. https://www.epa.gov/asbestos/overview-asbestos-national-emission-standards-hazardous-air-pollutants-neshap (accessed July 2019).
. 2020. Climate Change Indicators: U.S. and Global Temperature. October 23, 2020. https://www.epa.gov/climate-indicators/climate-change-indicators-us-and-global-temperature (accessed November 2020).
Watson, J. G. 1996. Effectiveness Demonstration of Fugitive Dust Control Methods for Public Unpaved Roads and Unpaved Shoulders on Paved Roads. DRI Document No. 685-5200. IF2. August 2, 1996.
Chapter 3.4 Noise and Vibration
California High-Speed Rail Authority (Authority). 2012. Bay Area to Central Valley High-Speed Train (HST) Partially Revised Final Program Environmental Impact Report (EIR). April 2012.
2016. Palmdale to Burbank Project Section: Long-term Project-related Traffic Noise Impact Assessment.
2019. Palmdale to Burbank Project Section: Noise and Vibration Technical Report. February 2019.

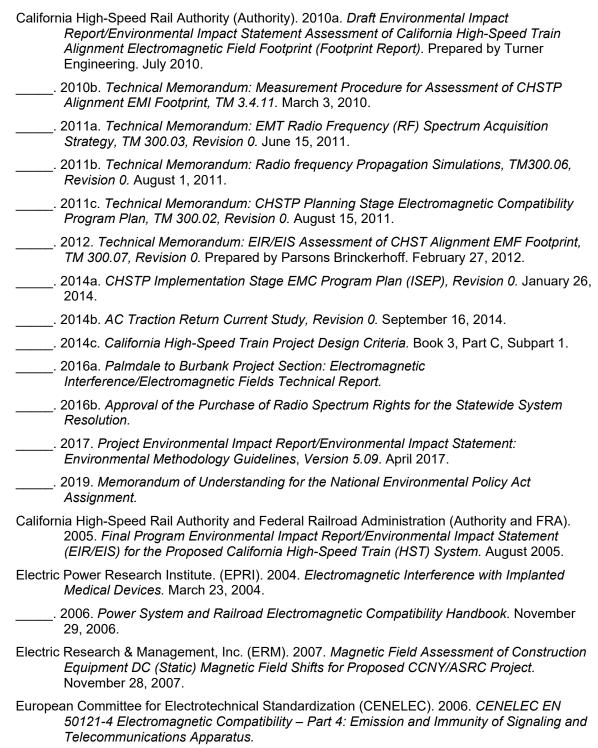


- California High-Speed Rail Authority and Federal Railroad Administration (Authority and FRA). 2005. Final Program Environmental Impact Report/Environmental Impact Statement (EIR/EIS) for the Proposed California High-Speed Train (HST) System. August 2005. 2008. Bay Area to Central Valley High-Speed Train (HST) Program Final Environmental Impact Report/Environmental Impact Statement (EIR/EIS), Volume 1. May 2008. California Department of Transportation (Caltrans). 2009. Technical Noise Supplement. Prepared by ICF Jones & Stokes. November 2009. . 2011. Traffic Noise Analysis Protocol. Division of Environmental Analysis. May 2011. . 2013. Technical Noise Supplement Protocol. September 2013. 2016. Standard Environmental Reference, Environmental Handbook. Volume 1: Guidance for Compliance, Chapter 12 - Noise. . 2020. Traffic Noise Analysis Protocol. Division of Environmental Analysis. April 2020. City of Burbank. 1992. Burbank General Plan: Noise Element. December 8, 1992. City of Glendale. 2007. Glendale General Plan: Noise Element. June 2007. City of Los Angeles. 1999. Los Angeles City General Plan: Noise Element. February 3, 1999. . 2006. Los Angeles CEQA Thresholds Guide. City of Palmdale. 1993. General Plan. January 25, 1993. City of Santa Clarita. 2000. Noise Element Amendment. May 23, 2000. Federal Highway Administration (FHWA). 2006. Roadway Construction Noise Model User's Guide. Final Report FHWA-HEP-05-054. U.S. Department of Transportation. January 2006. 2011. Highway Traffic Noise: Analysis and Abatement Guidance. Report FHWA-HEP-10-025. U.S. Department of Transportation. December 2011. 2012. High-Speed Ground Transportation Noise and Vibration Impact Assessment. Final Report DOT/FRA/ORD-12/15. U.S. Department of Transportation. September 2012. Federal Railroad Administration (FRA). 2012. High-Speed Ground Transportation Noise and Vibration Impact Assessment. Final Report DOT/FRA/ORD-12/15. U.S. Department of Transportation. September 2012. Federal Transit Administration (FTA). 2006. Transit Noise and Vibration Impact Assessment. Final Report FTA-VA-90-1003-06. U.S. Department of Transportation. May 2006. Governor's Office of Planning and Research (OPR). 2003. 2003 General Plan Guidelines. Los Angeles County. 2015. Los Angeles County General Plan. Los Angeles County Department
- of Regional Planning. October 6, 2015.
- San Diego Association of Governments. 1988. Draft Comprehensive Species Management Plan for The Least Bell's Vireo.
- U.S. Department of Agriculture. 2005. Final Environmental Impact Statement, Volume 1: Land Management Plans. September 2005.

Section 3.5 Electromagnetic Fields and Electromagnetic Interference

American Council of Government Industrial Hygienists (ACGIH). 1996, Threshold Limit Values for Chemical Substances and Physical Agents Biological Exposure Indices.





- Exponent. 2008. McGill Research on EMF and Dairy Cattle: Summary of Findings on Significance of Results. December 29, 2008.
- Federal Aviation Administration (FAA). 2014. Federal Aviation Administration Advisory Circular 20-158A The Certification of Aircraft Electrical and Electronic Systems for Operation in the High-Intensity Radiated Fields (HIRF) Environment. May 30, 2014.



- Federal Communications Commission (FCC) 1997. "Evaluating Compliance with FCC Guidelines for Human Exposure to Radiofrequency Electromagnetic Fields." *OET Bulletin* 65, Edition 97-01. Office of Engineering and Technology. August 1997.
- Ferrari, P., A. Mariscotti, A. Motta, and P. Pozzobon (Ferrari et al.). 2001. "Electromagnetic Emissions from Electrical Rotating Machinery." *IEEE Trans. Energy Conv.* 16:1.
- Fetter, J.G., D.G. Benditt, and M.S. Stanton (Fetter et al.). 1996. "Electromagnetic Interference from Welding and Motors on Implantable Cardioverter-Defibrillators as Tested in the Electrically Hostile Workplace," *Journal of the American College of Cardiology*. 28:423–7.
- Field Management Services (FRM). 2009. *University of Minnesota Central Corridor Light Rail Project: EMI Threat Assessment.*
- Golder Associated, Inc. 2009. *EMF Report: A Review of the Current Scientific Literature on Health Effects of Electric and Magnetic Fields*. Submitted to Tom Stoops, Assistant Director, Oregon Department of Energy. November 23, 2009.
- Institute of Electrical and Electronics Engineers (IEEE). 2002. *IEEE C95.6, IEEE Standard for Safety Levels with Respect to Human Exposure to Electromagnetic Fields, 0-3 kHz, IEEE Std. C95.6-2002.* October 23, 2002.
- _____. 2006. IEEE Standard for Safety Levels with Respect to Human Exposure to Radio Frequency Electromagnetic Fields, 3 kHz to 300 GHz. IEEE Std. C95.1 2005, April 19, 2006.
- International Agency for Research on Cancer (IARC). 2002. *IARC Monographs on the Evaluation of Carcinogenic Risks to Humans*. Volume 80: Non-Ionizing Radiation, Part 1: Static and Extremely Low-Frequency Electric and Magnetic Fields.
- Los Angeles County. 2018. Hospitals and Medical Centers. GIS data file. https://hub.arcgis.com/datasets/lacounty::hospitals-and-medical-centers/about (accessed November 2020).
- McGill University. 2006. *McGill University, Department of Animal Science Research Reports* 2006. Faculty of Agricultural and Environmental Sciences.
- National Institute of Environmental Health Safety (NIEHS). 2002. *Electric and Magnetic Fields Associated with the Use of Electric Power*. National Institute of Environmental Health Sciences/National Institute of Health. June 2002.
- Pacifica Hospital of the Valley. 2021. Imaging and Nuclear Medicine. https://pacificahospital.com/services/medical-imaging-nuclear-medicine/ (accessed July 2021).
- Serra Medical Group. 2021. Serra Medical Group. https://www.serramedicalgroup.com/. (Accessed June 2021).
- Shoonan, M. L. 1994. A Study of Occurrence Rates of Electromagnetic Interference (EMI) to Aircraft with a Focus on HIRF (External) High Intensity Radiated Fields. NASA CR 194895. April 1, 1994.
- Savitz, D.A., H. Wachtel, F.A. Barnes, E.M. John, and J.G. Tvrdic (Savitz et al.). 1988. "Case-Control Study of Childhood Cancer and Exposure to 60 Hz Magnetic Fields." *American Journal of Epidemiology* 128(1), pp. 21–38. July 1988.
- Severson, R.K., R.G. Stevens, W.T. Kane, D.B. Thomas, L. Heuser, S. Davis, and L.E. Sever (Severson et al.). 1988. "Acute Nonlymphocytic Leukemia and Residential Exposure to Power Frequency Fields." *American Journal of Epidemiology* 128(1), pp 10–20. July 1988.
- World Health Organization (WHO). 2007. Environmental Health Criteria 238 Extremely Low Frequency Fields.



Chapter 3.6 Public Utilities and Energy

- Antelope Valley-East Kern Water Agency (AVEK). 2016. 2015 Urban Water Management Plan. www.avek.org/files/4f9de0772/UWMP+2015.pdf (accessed February 2017).
- Burbank Water and Power (BWP). 2016. Urban Water Management Plan Update Final Report. June 2016.
- California Air Resources Board (CARB). 2010. California Commits to More Clean Energy. www.arb.ca.gov/newsrel/newsrelease.php?id=155 (accessed February 2017).
- California Building Standards Commission. 2010. California Green Buildings Standards Code Nonresidential Mandatory Measure – 2010 Update. January 12, 2010.
- California Department of Water Resources (DWR). 2013. California Water Plan Update 2013.
- California Energy Commission (CEC). 2014. California Energy Demand 2014-2024 Final Forecast. January 2014. https://efiling.energy.ca.gov/GetDocument.aspx?tn=72022 (accessed February 2017). 2015a. California Energy Demand Updated Forecast 2015-2025. January 2015. https://www.dtsc-ssfl.com/files/lib_ceqa/ref_draft_peir/Chap4_13-Energy Consump/68441 CEC-200-2014-009-SD.pdf (accessed February 2017). 2015b. Guidelines for Certification of Combined Heat and Power Systems. February 2015. https://www.energy.ca.gov/sites/default/files/2020-01/CEC-200-2015-001-CMF ada.pdf (accessed September 2016). . 2016a. California Energy Demand 2016-2026, Revised Electricity Forecast. . 2016b. Renewables Portfolio Standard. www.energy.ca.gov/portfolio/ (accessed September 2016). . 2016c. Summary of California Vehicle and Transportation Energy, www.energy.ca.gov/ almanac/transportation data/summary.html (accessed September 2016). . 2018a. Integrated Energy Policy Report Update. https://www.energy.ca.gov/datareports/reports/integrated-energy-policy-report/2018-integrated-energy-policy-reportupdate (accessed June 2019). . 2018b. California Energy Demand 2018–2030, Revised Forecast. https://efiling. energy.ca.gov/getdocument.aspx?tn=223244 (accessed May 2020). . 2018c. Electricity Consumption by County. https://ecdms.energy.ca.gov/elecbycounty.aspx (accessed November 2020). . 2019a. Oil Supply Sources to California Refineries. https://www.energy.ca.gov/datareports/energy-almanac/californias-petroleum-market/oil-supply-sources-californiarefineries (accessed August 2019). 2019b. 2018 Total System Electric Generation. June 24, 2019. https://www.energy.ca.gov/data-reports/energy-almanac/california-electricity-data/2019total-system-electric-generation/2018 (accessed November 2020). 2020a. Electric Generation Capacity and Energy. April 29, 2020. https://www.energy.ca.gov/data-reports/energy-almanac/california-electricitydata/electric-generation-capacity-and-energy (accessed November 2020). 2020b. California Electrical Energy Generation. June 2020.

https://www.energy.ca.gov/data-reports/energy-almanac/california-electricitydata/california-electrical-energy-generation (accessed November 2020).

2020c. California Energy Commission - Tracking Progress. February 18, 2020. https://www.energy.ca.gov/sites/default/files/2019-12/renewable_ada.pdf (accessed

California High-Speed Rail Authority

November 2020).

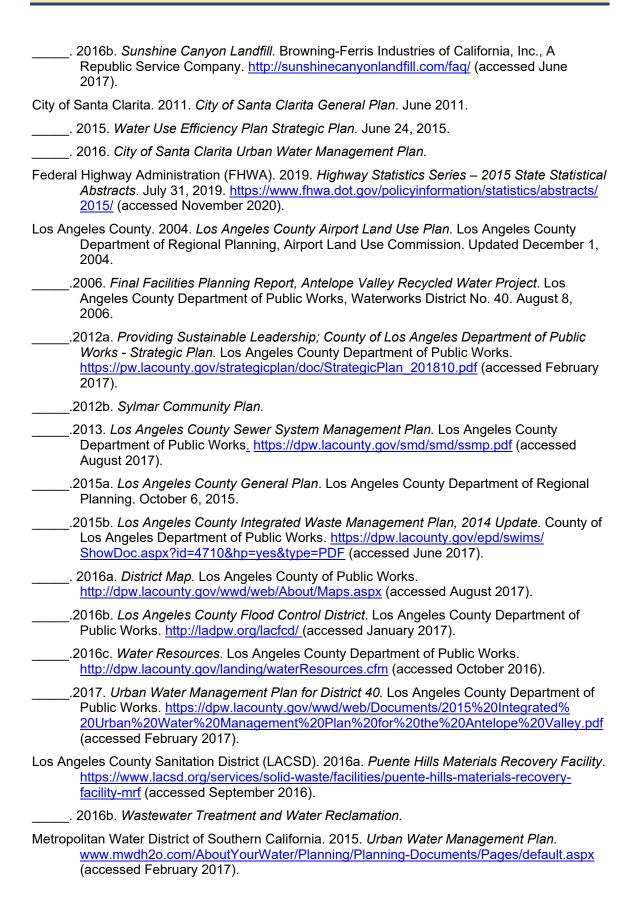


California High-Speed Rail Authority (Authority). 2003. <i>Draft Statewide Energy Technical Evaluation</i> . June 2003.
2004. Draft Program Environmental Impact Report/Environmental Impact Statement (EIR/EIS) for the Proposed California High-Speed Train (HST) System.
2008a. Technical Memorandum 2.7.4, Utility Requirements for 15% Design Level. November 2008.
2008b. California High-Speed Rail Authority Board Meeting Minutes. September 3, 2008
2011. Strategic Energy Plan.
2013. Contribution of the High-Speed Rail Program to Reducing California's Greenhous Gas Emission Levels. June 2013.
2014a. Technical Memorandum: Final EIR/EIS Fresno to Bakersfield Section, Appendix 3.6-B: Water Usage Analysis.
2014b. Renewable Energy Feasibility Highlights Memorandum. April 8, 2014.
2016a. California High-Speed Rail Business Plan: Connecting and Transforming California. May 1, 2016.
2016b. Sustainability Policy (POLI-PLAN-03). July 29, 2016.
2017a. Fuel Consumption and Power Usage Matrix.
2017b. Water Demand/Wastewater Production Estimates.
2017c. Slimmed Down Utility Matrix.
2017d. Solid Waste Projections.
2017e. Statewide Emissions/Energy Summaries.
2017f. HSR Palmdale to Burbank Project Section Power Usage Summaries.
2017g. Technical Memorandum: Bakersfield to Palmdale Project Section, Appendix 3.6 Water Usage Analysis.
2019. High Risk and Major Utility Impact Reports.
California High-Speed Rail Authority and Federal Railroad Administration (Authority and FRA). 2005. Final Program Environmental Impact Report/Environmental Impact Statement (EIR/EIS) for the Proposed California High-Speed Train (HST) System. August 2005.
California Independent System Operator (CAISO). 2016. 2016-2017 Transmission Planning Process. March 2016. www.caiso.com/Documents/Final2016-2017StudyPlan.pdf (accessed November 2016).
CalRecycle. 2010. Local Government Construction and Demolition (C&D) Guide. www.calrecycle.ca.gov/LGCentral/Library/ (accessed June 2017).
2015. Chiquita Canyon Sanitary Landfill Summary Details. (accessed June 2017).
City of Burbank. 1997. <i>Burbank Center Plan</i> . June 1997. https://www.burbankca.gov/documents/173607/0/Burbank+Center+Plan.pdf/5bb74fe2-250b-7b21-7b8e-d9174668ca53?t=1612453815040 (accessed June 2017).
2008. Sustainability Action Plan.
. 2009. Sewer System Management Plan. http://burbank.granicus.com/ http://burbank.granicus.com/



·	. 2012. North San Fernando Boulevard Master Plan. September 2012.
	https://www.burbankca.gov/documents/173607/0/North+San+Fernando+Blvd+Master+Plan.pdf/4f76eeb0-670a-9a71-d92e-8ef380e23ad5?t=1612453877511 (accessed February
	2017).
	. 2013. <i>Burbank 2035 General Plan</i> . February 19, 2013.
	. 2015. City of Burbank Urban Water Management Plan.
	. 2016. Solid Waste Facility Permit - Burbank Landfill Site No. 3.
City of	Los Angeles. 1995. City of Los Angeles Citywide General Plan Framework Final Environmental Impact Report. https://planning.lacity.org/odocument/6aa45676-e431-43ab-8621-dd493e64d2ea/FrameworkFEIR.pdf (accessed February 2017).
	. 1996. Los Angeles General Plan: Safety Element.
	. 1997a. Sunland-Tujunga-Lake View Terrace-Shadow Hills-East La Tuna Canyon Community Plan. November 18, 1997. http://stnc.org/attachments/newsletter_docs_121.pdf (accessed February 2017).
	. 1997b. <i>Sylmar Community Plan.</i>
	. 1999. Sun Valley-La Tuña Canyon Community Plan. August 12, 1999.
	. 2001. City of Los Angeles General Plan: Conservation Element. September 26, 2001.
	. 2004. San Gabriel/Verdugo Mountains Scenic Preservation Specific Plan. February 8, 2004. www.stnc.org/attachments/newsletter_docs_123.pdf (accessed February 2017).
<u> </u>	. 2015a. Power Integrated Resource Plan. www.ladwp.com/ladwp/faces/ladwp/aboutus/a-power/a-p-integratedresourceplanning? adf.ctrl-state=1co5mcglxc 4& afrLoop=406425370488324 (accessed September 2016).
·	. 2015b. City of Los Angeles Urban Water Management Plan. https://planning.lacity.org/eir/CrossroadsHwd/deir/files/references/M217.pdf (accessed June 2017).
·	. 2015c. City of Los Angeles Sewer System Management Plan. February 2015 https://planning.lacity.org/eir/CrossroadsHwd/deir/files/references/M215.pdf (accessed August 2017).
City of	Palmdale. 1992. Specific Plan: Plant 10 Palmdale. Lockheed Advanced Development Company. September 10, 1992. www.cityofpalmdale.org/DocumentCenter/View/615/Lockheed-Plant-10-PDF (accessed February 2017).
	. 1993. <i>Palmdale General Plan.</i> January 25, 1993.
	. 1998. City of Palmdale Avenue S Corridor Area Plan. June 10, 1998.
	. 2009. Sewer System Management Plan. May 2009 https://www.cityofpalmdale.org/ DocumentCenter/View/130/Palmdale-Sewer-System-Management-Plan-PDF (accessed February 2017).
·	. 2010. <i>Urban Water Management Plan</i> . http://www.palmdalewater.org/wp-content/uploads/2014/08/Final_2010_UWMP.pdf (accessed September 2016).
	. 2011. City of Palmdale Energy Action Plan. City of Palmdale RFP for Integrated Solid Waste Management Services. August 3, 2011. www.cityofpalmdale.org/ DocumentCenter/View/195/Palmdale-Energy-Action-Plan-PEAP-PDF (accessed June 2017).
	. 2016a. Antelope Valley Recycling & Disposal Facility. www.wm.com/location/california/ antelope-valley/palmdale-landfill/index.jsp (accessed September 2016).







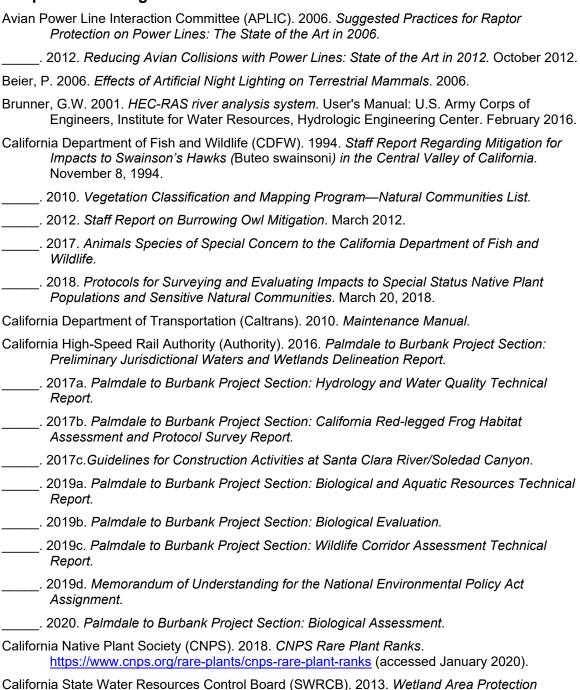
. 2016. Potential Regional Recycled Water Program Feasibility Study. November 20, 2016. www.mwdh2o.com/PDF About Your Water/Potential RRWP Feasibility Study Rpt.pdf (accessed August 2017). Palmdale Recycled Water Authority. 2015. Recycled Water Facilities Master Plan. January 2015. www.palmdalewater.org/wp-content/uploads/2017/03/PRWA Recycled Water Master Plan Jan2015.pdf (accessed August 2017). Palmdale Water District (PWD). 2015. Urban Water Management Plan. https://www. palmdalewater.org/wp-content/uploads/2016/10/PWD 2015UWMP Final June2016.pdf (accessed February 2017). . 2016a. Water Supply. https://www.palmdalewater.org/about/water-supply/ (accessed December 2016). . 2016b. Water System Master Plan. December 2016. www.palmdalewater.org/wpcontent/uploads/2017/01/2016 WSMP Final 20161216 opt.pdf (accessed January 2017). San Luis Obispo Chamber of Commerce. 2016. PG&E to Increase Energy Efficiency, Renewables and Storage while Phasing out Nuclear Power. June 27, 2016. https://slochamber.org/pge-increase-energy-efficiency-renewables-storage-closingdiablo/ (accessed May 2017). Southern California Association of Governments (SCAG). 2016. 2016–2040 Regional Transportation Plan/Sustainable Communities Strategy: A Plan for Mobility, Accessibility, Sustainability and a High Quality of Life. April 2016. Southern California Gas Company (SoCalGas). 2016. Gas Transmission and High Pressure Distribution Pipeline Interactive Map - LA. www.socalgas.com/safety/pipeline-maps/ LA.shtml (accessed November 2016). Sprint. 2016. Sprint: Nationwide Coverage. https://coverage.sprint.com/IMPACT.jsp? (accessed December 2016). U.S. Energy Information Administration (EIA). 2013. U.S. Crude Oil, Natural Gas, and Natural Gas Liquids Proved Reserves. www.eia.gov/special/qulf of mexico/data.cfm#year end nat gas reserves (accessed October 2016). . 2016. Motor Gasoline Consumption Expected to Remain Below 2007 Peak Despite Increase in Travel. February 23, 2016. www.eia.gov/todayinenergy/detail. php?id=25072# (accessed November 2016). _. 2018. California Profile Analysis. November 15, 2018. www.eia.gov/state/ analysis.cfm?sid=CA (accessed July 2019). . 2019a, Crude Oil Production, June 28, 2019, https://www.eia.gov/dnay/ pet/pet crd crpdn adc mbbl m.htm (accessed July 2019). . 2019b. Natural Gas Consumption by End Use. July 31, 2019. https://www.eia.gov/ dnav/ng/NG CONS SUM DCU SCA A.htm (accessed August 2019). _. 2020a. California State Profile and Energy Estimates. January 16, 2020. https://www.eia.gov/state/?sid=CA#tabs-1 (accessed November 2020). . 2020b. U.S. Energy Facts Explained. April 2020. https://www.eia.gov/energyexplained/usenergy-facts/ (accessed November 2020). 2020c. Natural Gas Consumption by End Use. October 30, 2020. https://www.eia.gov/dnav/ng/NG CONS SUM DCU SCA A.htm (accessed November 2020).



_____. 2020d. Motor Gasoline Accounted for Almost Half of U.S. Petroleum Consumption in 2019. June 22, 2020. https://www.eia.gov/todayinenergy/detail.php?id=44176 (accessed November 2020).

U.S. Forest Service (USFS). 2006. Angeles National Forest Land Management Plan.

Chapter 3.7 Biological Resources and Wetlands



Policy.



- Center for Biological Diversity. 2019. A Petition to List the Southern California/Central Coast Evolutionarily Significant Unit (ESU) of Mountain Lions as Threatened under the California Endangered Species Act (CESA). https://www.biologicaldiversity.org/species/mammals/California-mountainlion/pdfs/CESA-petition-for-Southern-California-Central-Coast-Mountain-Lions.pdf (accessed May 2021).
- City of Burbank. 2013. Burbank 2035 General Plan. February 19, 2013.
- City of Palmdale. 1993. Palmdale General Plan. January 25, 1993.
- City of Santa Clarita. 2011. City of Santa Clarita General Plan.
- Dooling, Robert J, and Arthur N. Popper (Dooling and Popper). 2007. *The Effects of Highway Noise on Birds*. Prepared for the California Department of Transportation, Sacramento, CA. September 30, 2007.
- Environmental Laboratory. 1987. Corps of Engineers Wetland Delineation Manual. January 1987.
- Eamus, D., Fu, B., Springer, A., and Stevens, L.E (Eamus et al.). 2016. *Groundwater Dependent Ecosystems: Classification, Identification Techniques and Threats*. January 2016.
- Federal Highway Administration (FHWA). 2011. Wildlife Crossing Structure Handbook: Design and Evaluation in North America. March 2011.
- Federal Railroad Administration (FRA). 2012. *High-Speed Ground Transportation Noise and Vibration Impact Assessment Manual.* September 2012.
- Francis, C.D., and J.R. Barber. 2013. "A Framework for Understanding Noise Impacts on Wildlife: an Urgent Conservation Priority." Frontiers in Ecology and the Environment. August 8, 2013.
- Gaston, K. J., and L.A. Holt. 2018. *Nature, Extent and Ecological Implications of Night-Time Light from Road Vehicles*. April 2, 2018.
- Gustafson, K.D., R.B. Gagne, T.W. Vickers, S.P.D. Riley, C.C. Wilmers, V.C. Bleich, B.M. Pierce, M. Kenyon, T.L. Drazenovich, J.A. Sikich, W.M. Boyce, H.B. Ernest. (Gustafson et al.). 2018. Genetic source–sink dynamics among naturally structured and anthropogenically fragmented puma populations.
- Halterman, M., M.J. Johnson, J.A. Holmes and S.A. Laymon (Halterman et al.). 2015. A Natural History Summary and Survey Protocol for the Western Distinct Population Segment of the Yellow-billed Cuckoo: U.S. Fish and Wildlife Techniques and Methods. 45 p. April 22, 2015.
- Life Impacto Cero. 2015. Development and Demonstration of an Anti-Bird Strike Tubular Screen for High Speed Rail Lines.
- Longcore, T., and C. Rich. 2016. Artificial Night Lighting and Protected Lands: Ecological Effects and Management Approaches. May 2016.
- Los Angeles County. 2012. Santa Clarita Valley Area Plan, SEA Program. Los Angeles County Department of Regional Planning. http://planning.lacounty.gov/sea (accessed February 2018).
- ____. 2015a. *Antelope Valley Area Plan*. Los Angeles County Department of Public Works. July 16, 2015.
- _____. 2015b. Los Angeles County General Plan 2035. Los Angeles County Department of Regional Planning. October 6, 2015.
- _____. 2017. Water Resources. Los Angeles County Department of Public Works. https://dpw.lacounty.gov/landing/waterResources.cfm (accessed June 2017).
- Santos, S.M., F. Carvalho, and A. Mira (Santos et al.). 2017. *Current Knowledge on Wildlife Mortality in Railways*. September 19, 2017.



- Sogge M. K., D. Ahlers, and S. J. Sferra (Sogge et al.). 2010. A Natural History Summary and Survey Protocol for the Southwestern Willow Flycatcher United States Geological Survey Techniques and Methods 2A-10.
- Swainson's Hawk Technical Advisory Committee (SHTAC). 2000. Recommended Timing and Methodology for Swainson's Hawk Nesting Surveys in California's Central Valley. Prepared for the California Department of Fish and Game.
- U.S. Army Corps of Engineers (USACE). 2008. Regional Supplement to the Corps of Engineers Wetland Delineation Manual: Arid West Region. Version 2.0. September 2008.
 ______. 2013. Approved Jurisdictional Determination. Sunlight Partners Solar Array Project. SPL-2011-01084-SLP. Los Angeles District. June 2013.
 ______. 2016. Regulatory Guidance Letter No. 16-01, Jurisdictional Determinations. October 2016.
 U.S. Fish and Wildlife Service (USFWS). 1997. Coastal California Gnatcatcher (Polioptila californica californica) Presence/Absence Survey Guideline. February 28, 1997.
 _____. Guidelines for Conducting and Reporting Botanical Inventories for Federally Listed, Proposed and Candidate Plants. January 2000.
 _____. 2001. Least Bell's Vireo Survey Guidelines. January 1, 2001.
- December 15, 2005.

 . 2005b. Revised Guidance on Site Assessments and Field Surveys for the California Red-

2005a. Recovery Plan for Vernal Pool Ecosystems of California and Southern Oregon.

- legged Frog. August 2005.
- _____. 2010. Interim Golden Eagle Inventory and Monitoring Protocols. February 2010.
- _____. 2018. Recommended Best Practices for Communication Tower Design, Siting, Construction, Operation, Maintenance, and Decommissioning. April 2018.
- _____. 2021. Informal Section 7 Consultation for the California High Speed Rail Burbank to Los Angeles Section, Los Angeles County, California. Carlsbad, California.
- U.S. Forest Service (USFS). 2006. Angeles National Forest Land Management Plan.

Chapter 3.8 Hydrology and Water Resources

- California Department of Water Resources (CDWR). 2003. *Bulletin 118 California's Groundwater*. October 2003.
- California High-Speed Rail Authority (Authority). 2016. *Palmdale to Burbank Project Section:*Preliminary Jurisdictional Waters and Wetlands Delineation Report.
- _____. 2017a. Palmdale to Burbank Project Section: Hydrology and Water Resources Technical Report.
- _____. 2017b. Palmdale to Burbank Project Section: Geology, Soils and Seismicity Technical Report.
- _____. 2017c. Palmdale to Burbank Project Section: Preliminary Geotechnical Data Report for Tunnel Feasibility, Angeles National Forest.
- _____. 2017d. Palmdale to Burbank Project Section: Draft Geotechnical Tunnel Feasibility Evaluation for High Speed Rail Tunnels. March 2017.
- _____. 2019. Memorandum of Understanding for the National Environmental Policy Act Assignment.
- _____.2019b. Geotechnical Tunnel Feasibility Evaluation for High-Speed Rail Tunnels Beneath the Angeles National Forest.



.2020a. Preliminary Floodplain Impacts Assessment Report. California High-Speed Rail Authority and Federal Railroad Administration (Authority and FRA). 2005. Final Program Environmental Impact Report/Environmental Impact Statement (EIR/EIS) for the Proposed California High-Speed Train (HST) System. August 2005. City of Burbank. 2013. Burbank 2035 General Plan. February 19, 2013. City of Los Angeles. 2009. Water Quality Compliance Master Plan. May 2009. City of Palmdale. 1993. Palmdale General Plan. January 25, 1993. . 2003. City of Palmdale Stormwater Management Plan. August 2003. City of Santa Clarita. 2014. City of Santa Clarita Enhanced Watershed Management Program. 2019. City of Santa Clarita General Plan. Amended February 22, 2019. Campbell, R.H., C.J. Willis, P.J. Irvine, and B.J. Swanson. 2014. Preliminary Geologic Map of the Los Angeles 30'x60' Quadrangle, California, version 2.1: California Geological Survey (CGS), Scale 1:100,000. Federal Emergency Management Agency (FEMA). 2017. 2017 Definitions. Federal Railroad Administration, California High-Speed Rail Authority, U.S. Environmental Protection Agency, and U.S. Army Corps of Engineers (Authority et al.). 2010. Section 404 Memorandum of Understanding. Los Angeles County. 2006. County of Los Angeles Standard Urban Stormwater Mitigation Plan. Los Angeles County Department of Public Works. 2012. Santa Clarita Valley Area Plan Update - One Valley, One Vision. Los Angeles County Department of Regional Planning. November 27, 2012. http://planning. lacounty.gov/ovov (accessed November 2016). . 2015. Los Angeles County General Plan 2035. Los Angeles County Department of Regional Planning. October 6, 2015. . 2017. Water Resources. Los Angeles County Department of Public Works. https://dpw.lacounty.gov/landing/waterResources.cfm (accessed June 2017). . 2019. Sustainable Groundwater Management Act. Los Angeles County Department of Public Works. https://dpw.lacounty.gov/wwd/web/About/SGMA.aspx (accessed September 2019). Regional Water Quality Control Board (RWQCB). 1994. Los Angeles Region, 1994. Water Quality Control Plan: Los Angeles Region. June 13, 1994. . 1995. Water Quality Control Plan for the Lahontan Region. March 31, 1995. Santa Clarita Valley Groundwater Sustainability Agency (SV-GSA). 2019. Santa Clarita Valley Groundwater Sustainability Agency. https://scvgsa.org/. (accessed September 2019). State Water Resources Control Board (SWRCB). 2003. Statewide General Waste Discharge Requirements (WDRs) for Discharges to Land with a Low Threat to Water Quality. Order No. 2003-0003-DWQ. 2013. Phase II MS4 General Permit. Water Quality Order No. 2013- 0001-DWQ, NPDES No. CAS000004. February 5, 2013. Swartz, S., H. Lum, M. McRae, D.J. Curtis, and J. Shamma. 2002. "Structural design and testing of a bolted and gasketed pre-cast segmental lining for high external hydrostatic pressure." In: Proceedings of the North American Tunneling Conference, pp. 141-150, Swets, & Zeitlinger, The Netherlands.



- U.S. Department of Agriculture (USDA). 2005. USDA Land Management Plan for the Pacific Southwest Region Part 3: Design Criteria for the Southern California National Forests. September 2005. www.fs.usda.gov/Internet/FSE DOCUMENTS/stelprdb5166878.pdf (accessed October 2016).
- U.S. Fish and Wildlife Service (USFWS). 2019. *National Wetlands Inventory, California*. October 1, 2019.
- U.S. Forest Service (USFS). 2006. Angeles National Forest Land Management Plan. 2012, Arrowhead Tunnels Project, Special Use Permit, Geosciences Specialist Report, Geotechnical-Geology-Hydrogeology. Prepared by Michelle Bearmar, P.E. September 2012. U.S. Geological Survey (USGS). 2011. The National Hydrography Dataset, California. June 6, 2011. 2012. The National Hydrography Dataset, California. February 21, 2012. .2016a. National Water Information System: Web Interface. Peak Streamflow for the Nation, USGS 11107700 Soledad Cyn Trib NR Acton CA. http://nwis.waterdata. usgs.gov/nwis/peak?site no=11107700&agency cd=USGS&format=html. (accessed April 2016). 2016b. National Water Information System: Web Interface. USGS Surface-Water Monthly Statistics for the Nation. USGS 11093000 Pacoima C NR San Fernando CA. http://waterdata.usgs.gov/nwis/rt (accessed 2016). 2016c. National Water Information System: Web Interface. USGS Surface-Water Monthly Statistics for the Nation. USGS 11097000 Big Tujunga C BL Hansen Dam CA. http://waterdata.usgs.gov/nwis/rt (accessed April 2016). 2016d. National Water Information System: Web Interface. USGS Surface-Water Monthly Statistics for the Nation. USGS 11096500 Little Tujunga C NR San Fernando CA. http://waterdata.usgs.gov/nwis/rt (accessed April 2016). 2016e. National Water Information System: Web Interface. USGS Surface-Water Monthly Statistics for the Nation. USGS 11095500 Big Tujunga C NR Sunland CA. http://waterdata.usgs.gov/nwis/rt (accessed April 2016). 2016f. National Water Information System: Web Interface. USGS Surface-Water Monthly Statistics for the Nation. USGS 11107745 Santa Clara R AB RR Station NR Lang CA. http://waterdata.usgs.gov/nwis/rt (accessed May 2016).
- wildfires/wildfires-debris-flow.html (accessed August 2019).

 Yerkes, R.F. and R.H. Campbell. 2005. Preliminary Geologic Map of the Los Angeles 30'x60' Quadrangle, Southern California: U.S. Geological Survey Open File Report 2005-1019.

2018. Post-Fire Flooding and Debris Flow. October 31, 2018. https://ca.water.usgs.gov/

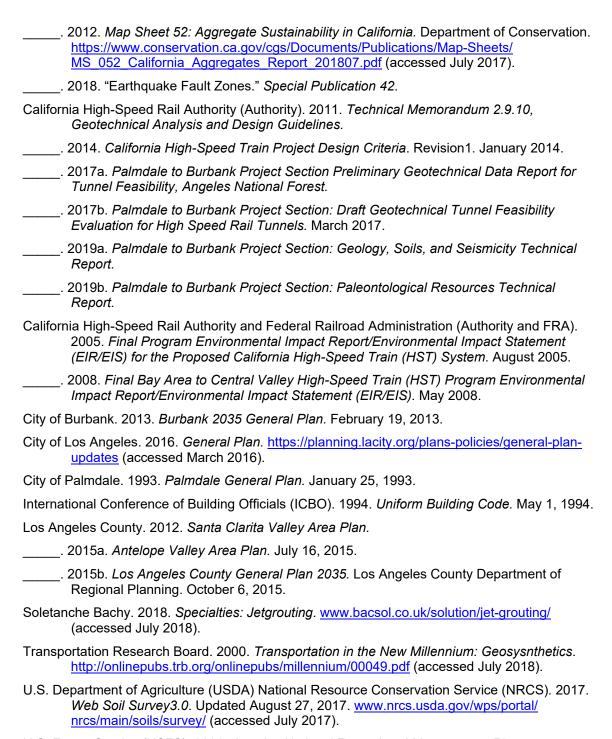
2 Sheets, Scale 1:100,000.

Chapter 3.9 Geology, Soils, Seismicity, and Paleontological Resources

- California Department of Transportation (Caltrans). 2007. Construction Manual. www.dot.ca.gov/hq/construc/constmanual/construction_manual.pdf (accessed July 2017).
- _____. 2014. Standard Environmental Reference, Chapter 8.

 https://dot.ca.gov/programs/environmental-analysis/standard-environmental-reference-ser/volume-1-guidance-for-compliance/ch-8-paleontology (accessed April 2018).
- California Geological Survey (CGS). 1997. "Fault-Rupture Hazard Zones in California." *Special Publication 42.*





- U.S. Forest Service (USFS). 2006. Angeles National Forest Land Management Plan.
- University of Illinois at Urbana-Champaign. 2001. *Seismic design and analysis of underground structures*. Youssef Hashash, Jeffery Hook, Birger Schmidt, John Yao.

Chapter 3.10 Hazardous Materials and Wastes

Agency for Toxic Substances and Disease Registry. 2001. Landfill Gas Primer. www.atsdr.cdc.gov/hac/landfill/html/ch3.html (accessed April 2018).



- California Department of Transportation (Caltrans). 2006a. *Hazardous Materials, Hazardous Waste, and Contamination. Initial Site Assessment*. Chapter 10. Guidance document from the Caltrans Standard Environmental Reference, Environmental Handbook. Volume I.
- ——. 2006b. *Project Development Procedures Manual*. Chapter 18. California Office of State Project Development Procedures and Quality Improvement in Division of Design.
- California High-Speed Rail Authority (Authority). 2019. Palmdale to Burbank Project Section: Hazardous Materials and Wastes Technical Report.
- California High-Speed Rail Authority and Federal Railroad Administration (Authority and FRA). 2005. Final Program Environmental Impact Report/Environmental Impact Statement (EIR/EIS) for the Proposed California High-Speed Train (HST) System. August 2005.
- City of Burbank. 2013. Burbank 2035 General Plan. February 19, 2013.
- City of Palmdale. 1993. Palmdale General Plan. January 25, 1993.
- Los Angeles County. 2012. Santa Clarita Valley Area Plan.
- U.S. Forest Service (USFS). 2006. Angeles National Forest Land Management Plan.

Chapter 3.11 Safety and Security

- Acton-Agua Dulce Unified School District. 2017. *Transportation.* www.aadusd.k12.ca.us/domain/33 (accessed August 2016).
- American Railway Engineering and Maintenance-of-Way Association (AREMA). 2016. 2016 Manual for Railway Engineering.
- American Public Transportation Association. 2016. Ridership.
- Areddy, J.T. 2011. "China Train Crash Spurs Safety Fears." Wall Street Journal. December 29, 2011. http://online.wsj.com/article/SB1000142405297020463220457712612168 3353312.html (accessed August 2016).
- Association of Environmental Professionals (AEP). 2019. 2019 California Environmental Quality Act Statutes and Guidelines.
- Burbank Fire Department (BFD). 2016. Fire Suppression Division, Fire Stations. www.burbankfire.us/divisions/fire-suppression/fire-stations (accessed August 2016).
- _____. 2017. Strategic Plan 2017–2022. www.burbankfire.us/home/showdocument?id=28 (accessed November 2019).
- Burbank-Glendale-Pasadena Airport Authority. 2017. Environmental Impact Report for a Replacement Airline Passenger Terminal at Burbank Bob Hope Airport. June 2017.
- _____. 2017. Bob Hope Airport (BUR) Airport Layout Plan Drawing Set. https://elevatebur.com/wp-content/uploads/2020/02/ALP-page-1.pdf. June 30, 2017.
- Burbank Police Department (BPD). 2016. *Burbank Police Department Directory*. https://www.burbankpd.org/directory/ (accessed November 2016).
- Cable News Network (CNN). 2013. *July 7 2005 London Bombings Fast Facts*. CNN Library. June 29, 2016. www.cnn.com/2013/11/06/world/europe/july-7-2005-london-bombings-fast-facts/ (accessed April 2017).
- California Department of Finance (CDOF). 2016. Report E-1: Population Estimates for Cities, Counties, and the State: January 1, 2015 and 2016. May 2016.
- California Department of Forestry and Fire Protection (CAL FIRE). 2018. Strategic Fire Plan for California. August 22, 2018. https://osfm.fire.ca.gov/media/5590/2018-strategic-fire-plan-approved-08 22 18.pdf (accessed August 2019).



. 2019. CAL FIRE State Responsibility Areas (SRA) (GIS Shapefiles). https://frap.fire. ca.gov/mapping/gis-data/ (accessed August 2019). California Department of Public Health (CDPH). 2019. Yearly Summaries of Selected General Communicable Diseases in California, 2011-2017. Sacramento. February 2019. https://www.cdph.ca.gov/Programs/CID/DCDC/CDPH%20Document%20Library/YearlyS ummariesofSelectedCommDiseasesinCA.pdf (accessed June 2019). California Department of Transportation (Caltrans). 2002. California Airport Land Use Planning Handbook. Caltrans Division of Aeronautics. October 2002. . 2016. Caltrans Highway Design Manual. . 2017. Toward an Active California: State and Bicycle Pedestrian Plan. May 2017. https://altago.com/wp-content/uploads/Toward-an-Active-California.pdf (accessed November 2020). California Energy Commission (CEC). 2017. Air Force Plant 42 Air Installation Compatible Use Zone Study. California High-Speed Rail Authority (Authority). 2008. Technical Memorandum 2.1.7, Rolling Stock and Vehicle Intrusion Protection for High-Speed Rail and Adjacent Transportation Systems. October 25, 2008. . 2010a. Technical Memorandum: ATC Concept of System, TM 3.3.1. . 2010b. Technical Memorandum: ATC Site Requirements, TM 3.3.2. . 2013. Technical Memorandum: Safety and Security Design Requirements for Infrastructure Elements. TM 2.8.1. . 2014a. California High-Speed Train Project Design Criteria. Revision 1. January 2014. . 2014b. CHSTS Safety and Security Management Plan. June 30, 2014. . 2017. Project Environmental Impact Report/Environmental Impact Statement: Environmental Methodology Guidelines, Version 5.09. April 2017. . 2019a. Palmdale to Burbank Project Section: Hazards and Hazardous Materials Technical Report. . 2019b. Palmdale to Burbank Project Section: Transportation Technical Report. California High-Speed Rail Authority (Authority) and Federal Railroad Administration (FRA). 2005. Final Program Environmental Impact Report/Environmental Impact Statement (EIR/EIS) for the Proposed California High-Speed Train (HST) System. Volume I: Report. August 2005. Sacramento, CA and Washington, D.C. California Public Utilities Commission (CPUC). 2017. Section 190 Grade Separation Program. August 2017. California Department of Public Health, Center for Infectious Diseases, Division of Communicable Disease Control, and Infectious Disease Branch (CDPH et al.). 2017. Epidemiologic Summary of Coccidioidomycosis in California. p. 6. California Occupational Safety and Health Administration (Cal-OSHA). 2013a. Pocket Guide for the Construction Industry. 2013b. Users' Guide to California Occupational Safety and Health Administration. www.dir.ca.gov/dosh/dosh publications/osha userguide.pdf (accessed March 2020). Central Japan Railway Company. 2016. About the Shinkansen - Safety. http://english.jrcentral.co.jp/about/safety.html (accessed August 2016). City of Burbank. 2001. Consolidated Contingency Plan. January 2001. www.burbankfire.us/ home/showdocument?id=183 (accessed August 2019).







2017b. National Uniform Crime Reporting Program: 2017 Crime in the United States. Table 6, "Crime in the United States by Metropolitan Statistical Area". https://ucr.fbi.gov/crime-in-the-u.s/2017/crime-in-the-u.s2017 (accessed August 2019)).
2017c. National Uniform Crime Reporting Program: 2017 Crime in the United States. Table 4, "Crime in the U.S. by Region Geographic Division State". https://ucr.fbi.gov/crime-in-the-u.s/2017/crime-in-the-u.s2017 (accessed August 2019)).
Federal Emergency Management Agency (FEMA). n.d. Section I: Understanding the Hazards. www.fema.gov/pdf/library/ism2 s1.pdf (accessed August 2019).	
Federal Railroad Administration (FRA). 1994. Safety of High Speed Guided Ground Transportation Systems: Intrusion Barrier Design Study. https://railroads.dot.gov/sites/fra_dot.gov/files/fra_net/2874/ord9504.pdf (accessed August 2016).	
2005. Railroad Safety Statistics, 2004 Annual Report.	
2019. Office of Safety Analysis. http://safetydata.fra.dot.gov (accessed August 2019).	
FireDepartment.net. 2015. Fire Department Directory: Los Angeles County, CA Fire Department (accessed August 2016).	ıts.
Gibson, Christopher. 2018. Officer, Los Angeles Police Department, Valley Bureau. Email communication with Andrew Metzger, Associate Planner, Circlepoint, March 15, 2018.	
Google Crisis Response Team. 2017 Statewide Fire Map. www.google.com/maps/d/viewer?mid=1TOEFA857tOVxtewW1DH6neG1Sm0&hl=en≪=34.022555531308626% C-118.25217373046877&z=9 (accessed April 2017).	<u>2</u>
Google. 2019. Google Earth. https://earth.google.com/web/ (accessed August 2019).	
Hollywood Burbank Airport. 2018. <i>Airport Authority</i> . http://hollywoodburbankairport.com/airport-authority/ (accessed January 2018).	
Kneer, Dennis M. 2016. Captain, Palmdale Sheriff's Station, Los Angeles County Sheriff's Department. Email communication with Andrew Metzger, Associate Planner, Circlepoin January 17, 2017.	ıt.
Kumagai, Norimichi. 2008. <i>Keystone of High Speed Rail: Safety & Environment.</i> 6th World Congress on High Speed Rail. Amsterdam, Netherlands: World Congress on High-Spe Rail, 2008.	ed
Los Angeles County. 1998. Operational Area Emergency Response Plan. www.caloes.ca . gov/AccessFunctionalNeedsSite/Documents/LA%20County%20OA%20Emergency%2esponse%20Plan.pdf">www.caloes.ca . gov/AccessFunctionalNeedsSite/Documents/LA%20County%20OA%20Emergency%2esponse%20Plan.pdf">www.caloes.ca . gov/AccessFunctionalNeedsSite/Documents/LA%20County%20OA%20Emergency%2esponse%20Plan.pdf">www.caloes.ca . gov/AccessFunctionalNeedsSite/Documents/LA%20County%20OA%20Emergency%2esponse%20Plan.pdf">www.caloes.ca .	<u>0R</u>
2004. Los Angeles County Airport Land Use Plan. Los Angeles County Department of Regional Planning, Airport Land Use Commission. Updated December 1, 2004.	
2011. Whiteman Airport Master Plan Final Report. February 2011.	
2012a. Very High Fire Hazard Severity Zones as Recommended by CAL FIRE.	
2012b. Bicycle Master Plan. Los Angeles County Department of Public Works.	
2014. Los Angeles County Strategic Plan for Emergency Management. June 2014.	
2015a. Los Angeles County General Plan 2035. Los Angeles County Department of Regional Planning. October 6, 2015.	
2015b. Antelope Valley Area Plan. June 16, 2015.	
2016. Local/Points of Interest (GIS Shapefiles). January 2016. https://data.lacounty.gov/Community/Locations-Points-of-Interest-LMS-Data-/eu43-s7vm (accessed September 2019).	



- 2019a. All-Hazard Mitigation Plan. http://file.lacounty.gov/SDSInter/lac/
 2019b. Fire Hazard Severity Zones Local Responsibility Area (LRA) (GIS Shapefiles). https://osfm.fire.ca.gov/divisions/community-wildfire-preparedness-and-mitigation/wildland-hazards-building-codes/fire-hazard-severity-zones-maps/ (accessed August 2019).
 2019c. Vision Zero Los Angeles County A Plan for Safer Streets (2019–2024). https://pw.lacounty.gov/visionzero/docs/LosAngelesCountyVZDraftActionPlan.pdf (accessed November 2020).
- Losacco, Claudio. 2017. Lieutenant/Press Information Officer/Community Outreach, Burbank Police Department. Email communication with Andrew Metzger, Assistant Planner. Circlepoint, January 17, 2017.
- Los Angeles County Department of Health Services (DHS). 2016. Find Department of Health Services Facilities in Los Angeles County. http://dhs.lacounty.gov/wps/portal/dhs/locations/ (accessed March 2020).
- Los Angeles County Sheriff's Department (LASD). 2016. Los Angeles County Sheriff's Department Patrol Stations. https://lasd.org/stations/ (accessed November 2016).
- Los Angeles Fire Department (LAFD). 2016. *Community Police Station Address Directory*. www.lapdonline.org/our_communities/content_basic_view/6279 (accessed November 2016).
- _____. 2019. Firestat LA. www.lafd.org/fsla/stations-map (accessed August 2019).
- Los Angeles Police Department (LAPD), 2016. Community Police Station Address Directory. www.lapdonline.org/our_communities/content_basic_view/6279 (accessed November 2016).
- Los Angeles Unified School District (LAUSD). 2016. *Transportation Services Division Fact Sheet*. http://achieve.lausd.net/transportation (accessed November 2016).
- Metrolink. 2017. Safety & Security.
- National Fire Protection Association (NFPA). 2014. Standard for Fixed Guideway and Passenger Rail Systems. NFPA 130-2010.
- _____. 2016. Standards for the Organization and Deployment of Fire Suppression Operations, Emergency Medical Operations, and Special Operations to the Public by Career Fire Departments. NFPA 1710.
- National Highway Traffic Safety Administration (NHTSA). 2016. *Traffic Safety Facts*. U.S. Department of Transportation. October 2016. https://crashstats.nhtsa.dot.gov/Api/Public/ViewPublication/812332 (accessed November 2016).
- National Transportation Safety Board (NTSB). 2002. Aircraft Accident Brief.
- National Wildlife Coordination Group. 2016. Interagency Helicopter Operations Guide. June 2016.
- Pak, Elizabeth. 2017. Special Education Technician, Burbank Unified School District. Phone communication with Andrew Metzger, Assistant Planner, Circlepoint, January 20, 2017.
- Palmdale School District. 2016. *Transportation Department Transportation Contact Information*. www.palmdalesd.org/domain/65 (accessed November 2016).
- Peninsula Corridor Joint Powers Board (PCJPB). 2015. *Peninsula Corridor Electrification Project Final Environmental Impact Report*. Prepared by ICF International. January 2015.
- Rao, Alan, and Thomas Tsai. 2007. *Safety Standards for High-Speed Rail Transportation*. Transportation Research Record: Journal of the Transportation Research Board. Vol. 1995:35–42.



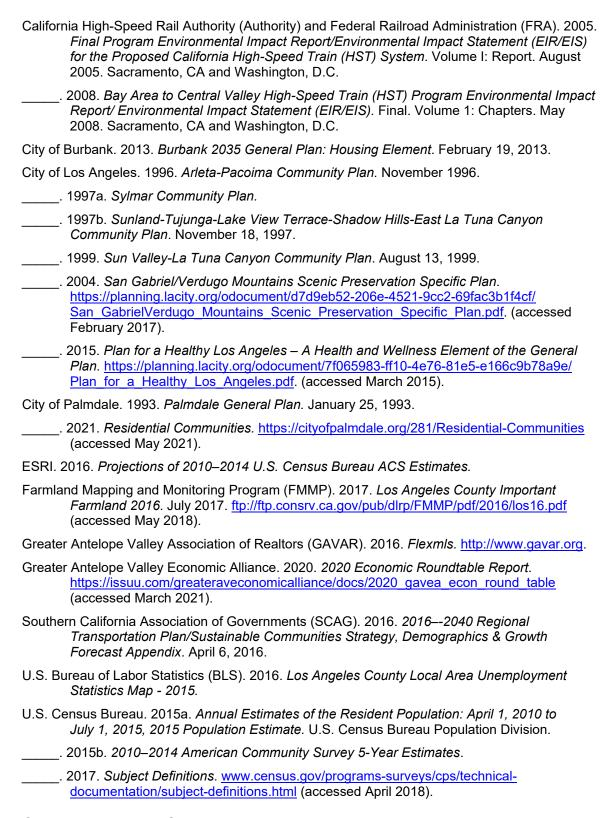
- Railway-Technology.com. 2012. *China's High-Speed Rail Revolution*. November 20, 2012. www.railway-technology.com/features/feature124824/ (accessed November 2016).
- SNCF Group. 2013. Security Operations on the Rail Network Annual Report 2013. http://sncf.com (accessed November 2016).
- Southern California Association of Governments (SCAG). 2008. Final 2008 Regional Comprehensive Plan. October 2, 2008. https://scag.ca.gov/sites/main/files/file-attachments/f2008rcp_complete.pdf (accessed August 2019).
- _____. 2016. 2016–2040 Regional Transportation Plan/Sustainable Communities Strategy. April 7, 2016.
- The World Bank. 2002. Cities on the Move: A World Bank Urban Transport Strategy Review. https://www.gtkp.com/assets/uploads/20091105-144804-7923-cities_on_the_move.pdf (accessed November 2020).
- U.S. Department of Agriculture (USDA). 2005. Land Management Plans, Southern California Forests (Angeles National Forest, Cleveland National Forest, Los Padres National Forest, San Bernardino National Forest). September 2005. www.fs.usda.gov/main/angeles/landmanagement/planning (accessed August 2019).
- U.S. Forest Service. 2006. Angeles National Forest Land Management Plan. www.fs.usda.gov/main/angeles/landmanagement/planning (accessed August 2019).
- Weikel, Dan. 2015. "Safety system for Metrolink trains advances." Los Angeles Times. June 24, 2015.
- Wyre, R. 2011. U.S. Rejects Japan's High Speed Trains. Majirox Partners. February 8, 2011.

Chapter 3.12 Socioeconomics and Communities

- Antelope Valley Unified High School District (AVUHSD). *About*. https://www.rrexparrishs.org/about (accessed July 2019).
- California Department of Education (CDE). 2016. Fiscal, Demographic, and Performance Data on California's K–12 Schools. www.ed-data.org (accessed January 11, 2016).
- California Department of Finance (CDOF). 2016. Report E-1: Population Estimates for Cities, Counties, and the State: January 1, 2015 and 2016. May 2016.
- California Department of Transportation (Caltrans). 2011. Standard Environmental Reference, Volume 4.
- California Employment Development Department (EDD). 2016. *Historical Unemployment Rate and Labor Force Data Tables*. www.labormarketinfo.edd.ca.gov/cgi/dataanalysis/areaselection.asp?tablename=labforce (accessed October 2017).
- California High-Speed Rail Authority (Authority). 2012. Bay Area to Central Valley High-Speed Train (HST) Partially Revised Final Program Environmental Impact Report (EIR). April 2012. Sacramento, CA.

2012. Sacramento, CA.
 . 2016. Connecting and Transforming California: 2016 Business Plan. May 1, 2016.
 . 2017. Project Environmental Impact Report/Environmental Impact Statement: Environmental Methodology Guidelines, Version 5.09. April 2017.
 . 2019a. Palmdale to Burbank Project Section: Community Impact Assessment Technical Report.
 . 2019b. Memorandum of Understanding. National Environmental Policy Act Assignment. July 2019.





Chapter 3.13 Station Planning, Land Use, and Development

Burbank-Glendale-Pasadena Airport Authority. 2016. Environmental Impact Report for a Replacement Airline Passenger Terminal at Burbank Bob Hope Airport. June 2016.



- California Department of Conservation (DOC). 2019. Mine Reclamation Statutes and Regulations. January 2019. www.conservation.ca.gov/index/Documents/DMR-SR-1%20Web%20Copy.pdf (accessed August 2019).
- California Department of Transportation (Caltrans). 2012. California Manual on Uniform Traffic Control Devices. January 2012.
- California High-Speed Rail Authority (Authority). 2011. HST Station Area Development General Principles and Guidelines. February 3, 2011. . 2012. Bay Area to Central Valley High-Speed Train (HST) Partially Revised Final Program Environmental Impact Report (EIR). April 2012. 2013. Aesthetic Review Process for Non-Station Structures TM 200.07. November 1, 2013. California High-Speed Rail Authority and Federal Railroad Administration (Authority and FRA). 2005. Final Program Environmental Impact Report/Environmental Impact Statement (EIR/EIS) for the Proposed California High-Speed Train (HST) System. August 2005. . 2008. Final Bay Area to Central Valley High-Speed Train (HST) Program Environmental Impact Report/Environmental Impact Statement. May 2008. Census Viewer. 2017a. Acton, California Population: Census 2010 and 2000 Interactive Map. Demographics, Statistics, Quick Facts. http://censusviewer.com/city/CA/Acton (accessed February 2017). 2017b. Agua Dulce, California Population: Census 2010 and 2000 Interactive Map. Demographics, Statistics, Quick Facts. http://45.79.181.212:8080/city/TX/Agua%20Dulce (accessed February 2017). City of Burbank. 2013. Burbank 2035 General Plan. February 19, 2013. City of Los Angeles. 1996. Arleta-Pacoima Community Plan. November 1996. . 1997a. Sylmar Community Plan. . 1997b. Sunland-Tujunga-Lake View Terrace-Shadow Hills-East La Tuna Canyon Community Plan. November 18, 1997. . 1999. Sun Valley-La Tuna Canyon Community Plan. . 2001. The Citywide General Plan Framework: An Element of the City of Los Angeles General Plan. August 8, 2001. 2004. San Gabriel/Verdugo Mountains Scenic Preservation Specific Plan. December 19, 2004. 2016. Mobility Plan 2035. September 7, 2016. https://planning.lacity.org/odocument/ 523f2a95-9d72-41d7-aba5-1972f84c1d36/Mobility Plan 2035.pdf (accessed August 2019). City of Palmdale. 1992. Specific Plan: Plant 10 Palmdale Lockheed Advanced Development Company. September 10, 1992. . 1993. Palmdale General Plan. January 25, 1993. . 1998. City of Palmdale Avenue S Corridor Area Plan. June 10, 1998. . 2016. Avenue Q Feasibility Study. October 2016. . 2017. City of Palmdale Active Transportation Program Plan.
- Federal Railroad Administration (FRA). 2012. *High-Speed Ground Transportation Noise and Vibration Impact Assessment*. Final Report DOT/FRA/ORD-12/15. U.S. Department of Transportation. September 2012.







Chapter 3.14 Agricultural Farmland and Forest Land

- California Department of Fish and Wildlife (CDFW). 2019. *Timberland Conservation Program*. https://www.wildlife.ca.gov/Conservation/Timber (accessed August 2019).
- California High-Speed Rail Authority (Authority). 2012. Bay Area to Central Valley High-Speed Train (HST) Partially Revised Final Program Environmental Impact Report (EIR). April 2012.
- California High-Speed Rail Authority and Federal Railroad Administration (Authority and FRA). 2005. A Final Program Environmental Impact Report/Environmental Impact Statement (EIR/EIS) for the Proposed California High-Speed Train (HST) System. August 2005.
- _____. 2008. Final Bay Area to Central Valley High-Speed Train (HST) Program Environmental Impact Report/Environmental Impact Statement (EIR/EIS). May 2008.
- City of Palmdale. 1993. Palmdale General Plan. January 25, 1993.
- .2019. Palmdale Zoning Ordinance. Amended August 6, 2019.
- Farmland Mapping and Monitoring Program (FMMP). 2016a. *Los Angeles County GIS Data*. 2016. ftp://ftp.consrv.ca.gov/pub/dlrp/FMMP/2016/ (accessed October 2016).
- _____. 2016b. Los Angeles County Land Use Conversion, Table 2014-2016.

 www.conservation.ca.gov/dlrp/fmmp/Pages/LosAngeles.aspx (accessed May 2018).
- _____. 2017. Los Angeles County Important Farmland 2016. July 2017. ftp://ftp.consrv.ca.gov/pub/dlrp/FMMP/pdf/2016/los16.pdf (accessed May 2018).
- Los Angeles County. 2009. Zoning Ordinance Summary Agricultural Zones.

 http://planning.lacounty.gov/luz/summary/category/agricultural_zones (accessed October 2016).
- _____. 2012. Santa Clarita Valley Area Plan.
- _____. 2015a. Antelope Valley Area Plan. July 16, 2015.
- _____. 2015b. Los Angeles County General Plan 2035. Los Angeles County Department of Regional Planning. October 6, 2015.
- National Timber Tax Website. 2018. *Tax Management for Timberland Owners*. https://www.timbertax.org/ (accessed August 2019).
- U.S. Department of Agriculture (USDA). 2005a. USDA Land Management Plan for the Pacific Southwest Region Part 1: Southern California National Forests Vision. September 2005. www.fs.usda.gov/Internet/FSE DOCUMENTS/stelprdb5166876.pdf (accessed October 2016).
- . 2005b. USDA Land Management Plan for the Pacific Southwest Region Part 2: Angeles National Forest Strategy. September 2005. www.fs.usda.gov/Internet/
 FSE DOCUMENTS/stelprdb5166877.pdf (accessed October 2016).
- _____. 2005c. USDA Land Management Plan for the Pacific Southwest Region Part 3: Design Criteria for the Southern California National Forests. September 2005. www.fs.usda.gov/ lnternet/FSE_DOCUMENTS/stelprdb5166878.pdf (accessed October 2016).

Chapter 3.15 Parks, Recreation, and Open Space

- Angeles National Forest (ANF). 2014. 2006 Land Management Plan 2014 Amendment. www.fs.usda.gov/Internet/FSE_DOCUMENTS/stelprdb5313167.pdf (accessed June 2017).
- _____. 2016a. 4x4 Trail Maps. www.4x4trailmaps.com/Files/Maps/angeles.jpg (accessed September 2016).

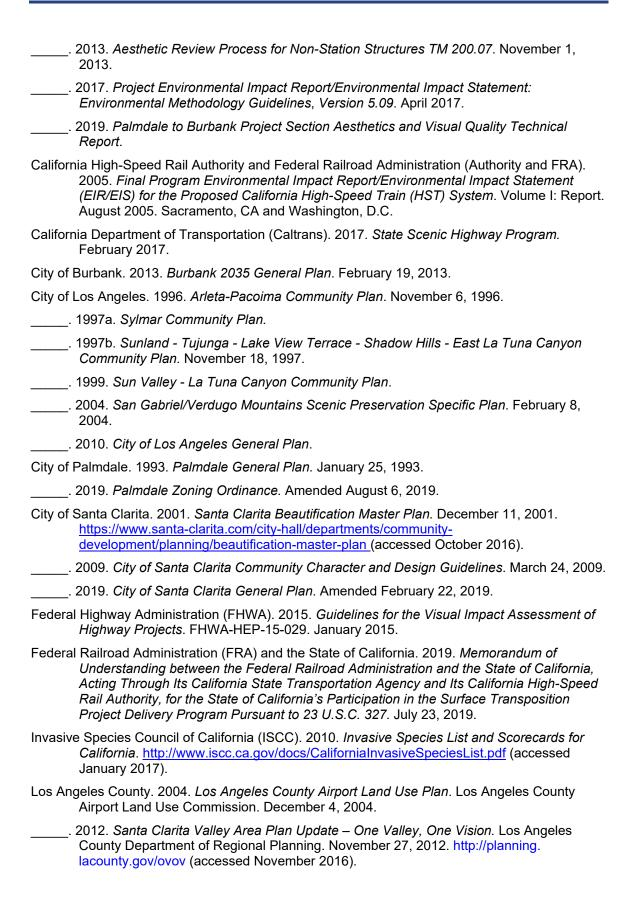


2016b. San Gabriel National Monument Map. www.google.com/maps/d/viewer?mid=1v VfkeMtUUzZvaWC8Un5tZCWLeaw (accessed October 2017). Brown, Julia. 2016. VMA Communications. Email communication with Circlepoint requesting information about the availability of school play areas for public use at Life Source International Charter School, Antelope Valley High School, and R. Rex Parris High School. September 19, 2016. California High-Speed Rail Authority (Authority). 2012. Bay Area to Central Valley High-Speed Train (HST) Partially Revised Final Program Environmental Impact Report (EIR). April 2012. Sacramento, CA. 2019. Memorandum of Understanding, National Environmental Policy Act Assignment. July 2019. California High-Speed Rail Authority and Federal Railroad Administration (Authority and FRA). 2005. Final Program Environmental Impact Report/Environmental Impact Statement (EIR/EIS) for the Proposed California High-Speed Train (HST) System. August 2005. 2008. Bay Area to Central Valley High-Speed Train (HST) Program Environmental Impact Report/ Environmental Impact Statement (EIR/EIS). Final. Volume 1: Chapters. May 2008. Sacramento, CA and Washington, D.C. City of Burbank. 2011. City of Burbank Strategic Plan 2011-2021. www.burbankca.gov/home/ showdocument?id=14016 (accessed October 2017). . 2012. North San Fernando Boulevard Master Plan. . 2013. Burbank 2035 General Plan. February 19, 2013. 2018. Parks & Facilities. City of Burbank Parks and Recreation Department. https://www.burbankca.gov/web/parks-recreation#:~:text=The%20Parks%20and% 20Recreation%20Department,parkway%20trees%20throughout%20the%20City. (accessed January 2018). City of Los Angeles. 1995. City of Los Angeles Citywide General Plan Framework, Final Environmental Impact Report. January 19, 1995. . 1996. Arleta-Pacoima Community Plan. November 6, 1996. _. 1997. Sunland-Tujunga-Lake View Terrace-Shadow Hills-East La Tuña Canyon Community Plan. November 18, 1997. . 1999. Sun Valley-La Tuña Canyon Community Plan. August 13, 1999. . 2001. City of Los Angeles General Plan: Conservation Element. September 26, 2001. _. 2003. San Gabriel/Verdugo Mountains Scenic Preservation Specific Plan. December 19, 2003. 2009. City of Los Angeles Community-Wide Needs Assessment. www.laparks.org/sites/ default/files/projects/2009%20Community%20Needs%20Assessment%20-%20Final.pdf (accessed October 2017). 2012. Sylmar Draft Community Plan. City of Palmdale. 1993. Palmdale General Plan. January 25, 1993. .1998. City of Palmdale Avenue S Corridor Area Plan. June 10, 1998. . 2016a. Palmdale Playhouse. www.palmdaleplayhouse.com/ (accessed September 2016). 2016b. City of Palmdale Department of Recreation and Culture. www.cityofpalmdale.org/ Residents/Recreation-and-Culture/Facility-Rental-Information (accessed October 2017). City of Santa Clarita. 2011. City of Santa Clarita General Plan.



- . 2013. Trails and Open Spaces: Parks and Recreation Planning Map. Los Angeles County. 2010. One Valley One Vision Revised Draft Program Environmental Impact Report. 2015a. Antelope Valley Area Plan: Town and Country Scenic Drives Map. March 31, 2015. http://planning.lacounty.gov/assets/upl/project/tnc_map4-2-20150601.pdf (accessed December 2015). 2015b. Los Angeles County General Plan 2035. Los Angeles County Department of Regional Planning. October 6, 2015. Los Angeles County Department of Parks and Recreation. 2016. Los Angeles County Department of Parks and Recreation. http://parks.lacounty.gov (accessed October 2017). Los Angeles County Department of Public Health. 2011. Pacoima Wash Vision Plan: Imagining a New Multipurpose Greenway for the Northeast San Fernando Valley. http://www.publichealth.lacounty.gov/place/docs/Pacoima Wash Vision Plan%20Book FINAL.pdf (accessed November 2020). Los Angeles County Department of Regional Planning. 2016. Santa Clara River Significant Ecological Area (SEA). January 2016.http://planning.lacounty.gov/view/santa clara river sea/ (accessed October 2017). Los Angeles Unified School District. 2016. Non-Academic Facilities Planning. www.laschools.org/ new-site/facility-use/civic-center-permit (accessed January 2017). Paredes, Angie. 2017. Los Angeles Unified School District. Personal telephone communication with Circlepoint requesting information about the availability of school play areas for public use for schools in the Los Angeles Unified School District. January 9, 2017. Simmons, Willard. 2017. Director of Maintenance and Operations, Acton-Agua Dulce School District. Personal telephone communication with Circlepoint requesting information about the availability of school play areas for public use for schools in the Acton-Agua Dulce School District, January 10, 2017. The White House. 2014. Presidential Proclamation -- San Gabriel Mountains National Monument. October 14. https://obamawhitehouse.archives.gov/the-pressoffice/2014/10/10/presidential-proclamation-san-gabriel-mountains-national-monument (accessed August 2021). U.S. Army Corps of Engineers. 2016. Lopez Dam. www.spl.usace.army.mil/Missions/Asset-Management/Lopez-Dam/ (accessed October 2016). U.S. Department of Agriculture (USDA). 2005. Land Management Plan for the Pacific Southwest Region. 2016. San Gabriel Mountains National Monument Management Plan, Draft Environmental Assessment. August 2016. www.nationalforests.org/assets/pdfs/San-Gabriel-Mtns-Ntl-Monument-Mgmt-Plan-and-Draft-EA-8-2016.pdf (accessed September 2018). U.S. Department of the Interior, National Park Service. 2015. Rim of the Valley Corridor Draft Special Resource Study and Environmental Assessment. https://parkplanning.nps.gov/ documentsList.cfm?projectID=31945 (accessed October 2017).
- Chapter 3.16 Aesthetics and Visual Quality
- California High-Speed Rail Authority (Authority). 2011. *Urban Design Guidelines: California High-Speed Train Project.*
- _____. 2012. Bay Area to Central Valley High-Speed Train (HST) Partially Revised Final Program Environmental Impact Report (EIR). April 2012. Sacramento, CA.







2014a. General Plan Update Draft Environmental Impact Report. Page 5.1-19. June 2014 http://planning.lacounty.gov/assets/upl/project/gp_2035_deir.pdf (accessed December 2015).		
2014b. General Plan Update Draft Environmental Impact Report. Figure 5.1-2: Hillside Management Area and Ridgeline Management Map, Page 5.1-21. June 2014. https://planning.lacounty.gov/assets/upl/project/gp_2035_deir.pdf (accessed September 2016).		
2015a. Antelope Valley Area Plan: Town and Country Scenic Drives Map. Los Angeles County Department of Regional Planning. March 31, 2015. http://planning.lacounty.gov/assets/upl/project/tnc_map4-2-20150601.pdf (accessed December 2015).		
2015b. Los Angeles County General Plan 2035. Los Angeles County Department of Regional Planning. October 6, 2015.		
2019. Los Angeles County Zoning Code. Amended November 8, 2019.		
Chapter 3.17 Cultural Resources		
California Department of Transportation (Caltrans). 2015. Caltrans Statewide Historic Bridge Inventory Update. October 2015. https://doi.ca.gov/-/media/dot-media/programs/environmental-analysis/documents/bridges-inventory-update-2015-a11y.pdf (accessed March 2020).		
California High-Speed Rail Authority (Authority). 2013. Cultural Resources Technical Guidance Memorandum #1: Setting the Area of Potential Effect Relative to Existing Rail Facilities.		
2016. Cultural Resources Technical Guidance Memorandum #7: Integrity Considerations for Streamlining Built-Environment Resources per PA Attachment C.		
2017. Project Environmental Impact Report/Environmental Impact Statement: Environmental Methodology Guidelines, Version 5.09. April 2017.		
2019a. Palmdale to Burbank Project Section: Archaeological Survey Report.		
2019b. Palmdale to Burbank Project Section: Historic Architectural Survey Report.		
2019d. Palmdale to Burbank Project Section: Noise and Vibration Technical Report.		
2019e. Palmdale to Burbank Project Section: Geology, Soils, and Seismicity Technical Report.		
2019f. Palmdale to Burbank Project Section: Paleontological Resources Technical Report		
2019g. Palmdale to Burbank Project Section: Visual Impact Assessment.		
2019h. <i>Memorandum of Understanding, National Environmental Policy Act Assignment.</i> July 2019.		
2021. Palmdale to Burbank Project Section: Draft Section 106 Finding of Effect (FOE).		
California High-Speed Rail Authority and Federal Railroad Administration (Authority and FRA). 2005. Final Program Environmental Impact Report/Environmental Impact Statement (EIR/EIS) for the Proposed California High-Speed Train (HST) System. Volume I: Report August 2005. Sacramento, CA and Washington, D.C. August 2005.		
California State Parks Office of Historic Preservation (OHP). 2020. California Register of Historical Resources. https://ohp.parks.ca.gov/ (accessed March 2020).		
City of Burbank. 1999. City of Burbank Historic Preservation Plan. November 1999. https://www.laconservancy.org/sites/default/files/community_documents/City%20of%20Eurbank%20Historic%20Preservation%20Plan%2C%201999.pdf (accessed April 2017).		
2012. City of Burbank Property Development Standards.		



2013. <i>Burbank 2035 General Plan.</i> February 19, 2013.	
City of Los Angeles. 1996. Arleta-Pacoima Community Plan. November 6, 1996.	
1997a. Sylmar Community Plan.	
1997b. Sunland-Tujunga-Lake View Terrace-Shadow Hills-East La Tuña Canyon Community Plan. November 18, 1997.	
1999. Sun Valley-La Tuña Canyon Community Plan. August 13, 1999.	
2007. SurveyLA – Los Angeles Historic Resources Survey. https://preservation. lacity.org/survey (accessed April 2017).	
2010. City of Los Angeles General Plan.	
City of Palmdale. 1993. <i>Palmdale General Plan</i> . January 25, 1993.	
1998. City of Palmdale Avenue S Corridor Plan. June 10, 1998.	
2019. Palmdale Zoning Ordinance. Amended August 6, 2019.	
City of Santa Clarita. 2009. City of Santa Clarita Community Character and Design Guidelines. March 24, 2009.	
2019. City of Santa Clarita General Plan. Amended February 22, 2019.	
Federal Railroad Administration, Advisory Council on Historic Preservation, California State Historic Preservation Officer, and California High-Speed Rail Authority (FRA et al.). 201 Programmatic Agreement Among the Federal Railroad Administration, Advisory Council on Historic Preservation, California State Historic Preservation Officer, and California High-Speed Rail Authority Regarding Compliance with Section 106 of the National Historic Preservation Act, as it Pertains to the California High-Speed Train Project. June 15, 2011.	
Los Angeles County. 1986. American Beauty Specific Plan No. 1. Prepared for Los Angeles County, Canyon Park. December 23, 1986. www.santa-clarita.com/city-hall/departments/community-development/planning/canyon-park-specific-plan (accessed Ap 2017).	pri
2004. Los Angeles County Airport Land Use Plan. Los Angeles County Airport Land Use Commission. http://planning.lacounty.gov/assets/upl/data/pd_alup.pdf (accessed April 2017).	е
2012. Santa Clarita Valley Area Plan Update – One Valley, One Vision. Los Angeles County Department of Regional Planning. November 27, 2012. http://planning.lacounty.gov/ovov (accessed November 2016).	
2015a. Antelope Valley Areawide General Plan.	
2015b. <i>Los Angeles County General Plan 2035</i> . Los Angeles County Department of Regional Planning. October 6, 2015.	
2019b. Los Angeles County Zoning Code. Amended November 8, 2019.	
Southern California Association of Governments (SCAG). 2016. 2012–2035 Regional Transportation Plan/Sustainable Communities Strategy. April 7, 2016. https://scag.ca.gr/post/2012-2035-regional-transportation-plansustainable-communities-strategy-executive summary (accessed April 2017).	
U.S. Department of the Interior (DOI). 2017. The Secretary of the Interior's Standards for the Treatment of Historic Properties with Guidelines for Preserving, Rehabilitating, Restoring & Reconstructing Historic Buildings, www.nps.gov/tps/standards/treatment-guidelines-	ng

2017.pdf (accessed April 2017).

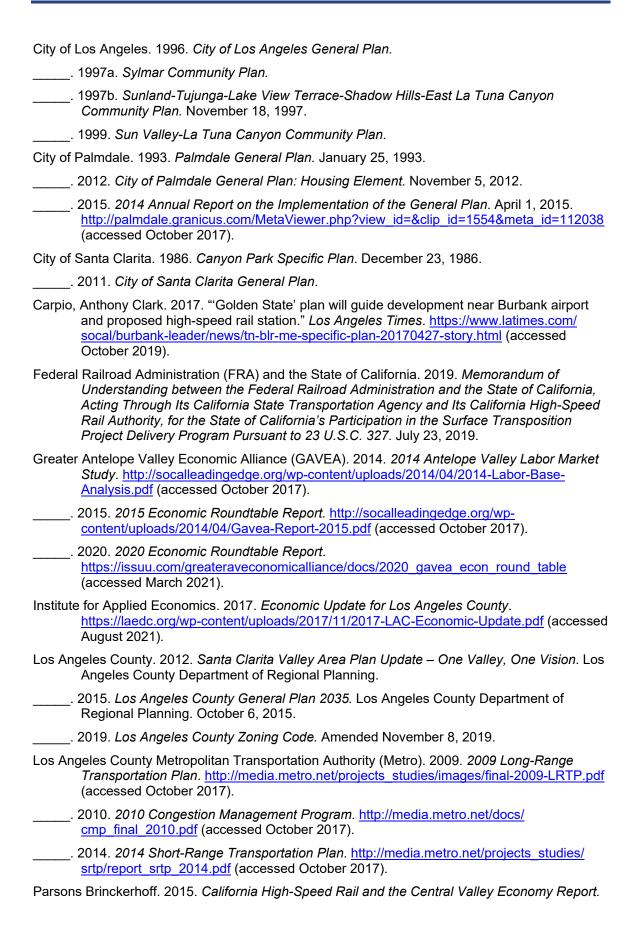


U.S. National Park Service (NPS). 2020. *National Register of Historic Places*. https://www.nps.gov/subjects/nationalregister/index.htm. (accessed March 2020).

Chapter 3.18 Regional Growth

- Antelope Valley Transit Authority. 2010. Antelope Valley Transit Authority Comprehensive Long-Range Transit Plan. August 2010.
- California Department of Finance (CDOF). 2016. Report E-1: Population Estimates for Cities, Counties, and the State. May 2016.
- California Department of Housing and Community Development (HCD). 2000. Raising the Roof: California Housing Development Projections and Constraints, 1997-2020 Statewide Housing Plan Update. https://cloudfront.escholarship.org/dist/prd/content/qt1391n947/qt1391n947.pdf (accessed October 2017).
- California Department of Transportation (Caltrans). 2017. California County-Level Economic Forecast 2017–2050. September 2017.
- California Employment Development Department (EDD). 2016. *Historical Unemployment Rate and Labor Force Data Tables*. https://www.labormarketinfo.edd.ca.gov/data/labor-force-and-unemployment-for-cities-and-census-areas.html (accessed October 2017).
- California High-Speed Rail Authority (Authority). 2012. California High-Speed Rail Project Economic Impact Analysis Report. April 2012. . 2015. California High-Speed Rail and the Central Valley Economy. January 2015. . 2016. Connecting and Transforming California: 2016 Business Plan. May 1, 2016. . 2017. Project Environmental Impact Report/Environmental Impact Statement: Environmental Methodology Guidelines, Version 5.09. June 2017. . 2018. 2018 Business Plan: Connecting California, Expanding Economy, Transforming Travel. June 1, 2018. . 2019a. Palmdale to Burbank Project Section: Community Impact Assessment. . 2019b. Palmdale to Burbank Project Section: Economic Impact Report (Appendix C of the Community Impact Assessment). California High-Speed Rail Authority and Federal Railroad Administration (Authority and FRA). 2005. A Final Program Environmental Impact Report/Environmental Impact Statement (EIR/EIS) for the Proposed California High-Speed Train (HST) System. August 2005. . 2014. Fresno to Bakersfield Section: Final Environmental Impact Report/Environmental Impact Statement (EIR/EIS). April 2014. . 2019. Economic Impact Analysis Report. April 2019. California State Controller's Office. 2016. Government Financial Reports. https://bythenumbers.sco.ca.gov/ (accessed October 2017). City of Burbank. 2013. Burbank 2035 General Plan. February 19, 2013. . 2019. Burbank History. www.burbankca.gov/about-us/burbank-history (accessed October 2019). . 2020. Golden State Specific Plan. https://www.goldenstatedistrict.com/home-1 (accessed November 2020). City of Lancaster, 2009. General Plan 2030. City of Lancaster Planning Department. July 14, 2009. 2013. City of Lancaster General Plan: Housing Element (2014 to 2021). December 31, 2013.







- Southern California Association of Governments (SCAG). 2016. 2016–2040 Regional Transportation Plan/Sustainable Communities Strategy A Plan for Mobility, Accessibility, Sustainability and a High Quality of Life. https://scag.ca.gov/sites/main/files/file-attachments/f2016rtpscs.pdf?1606005557 (accessed October 2017).
- U.S. Bureau of Labor Statistics (BLS). 2016. Los Angeles County Local Area Unemployment Statistics Map 2015.

U.S. Census Bureau. 2000. 2000 Census. Decennial Census.
2010. Analysis of United States Census Bureau 2010 A202113: Travel Time for Workers 16 and Over.
2015a. Annual Estimates of the Resident Population: April 1, 2010 to July 1, 2015, 2015 Population Estimate. U.S. Census Bureau Population Division.
2015b. 2010–2014 American Community Survey 5-Year Estimates.
2016. 2011–2015 American Community Survey 5-Year Estimates.
2018. Selected Housing Characteristics. https://data.census.gov/cedsci/all?q=Los% 20Angeles%20city,%20California%20Housing&table=DP04&tid=ACSDP1Y2018.DP048 =Housing&g=1600000US0644000&vintage=2018&layer=place&cid=DP04_0001E&hide
review=false&lastDisplayedRow=15 (accessed 2019).

Chapter 3.19 Cumulative Impacts

- Antelope Valley Air Quality Management District (AVAQMD). 2016. California Environmental Quality Act and Federal Conformity Guidelines. August 2016. https://avaqmd.ca.gov/files/e5b34d385/AV%20CEQA%20Guides%202016.pdf (accessed August 2017).
- Antelope Valley Integrated Regional Water Management Group (RWMG). 2013. *Antelope Valley Integrated Regional Water Management Plan*. Final.
- Association of California Water Agencies (ACWA). 2016. 2016 Year in Review. December 31, 2016. www.acwa.com/resources/2016-year-in-review/ (accessed August 2017).
- California Department of Conservation (DOC). 2015. *The California Land Conservation Act 2014 Status Report: The Williamson Act.* Division of Land Resource Protection: Land Conservation Act Program. March 2015.
- _____. 2017. 1984–2016 Land Use Summary: Los Angeles County. Division of Land Resource Protection: Farmland Mapping and Monitoring Program.
- California Department of Transportation (Caltrans). 2008. *I-5 HOV/Truck Lanes Project: SR-14 to Parker Road, Draft Environmental Impact Report/Environmental Assessment*. December 2008. www.dot.ca.gov/d7/env-docs/docs/I-5%20HOV Truck %20Lanes%20EIR EA.pdf (accessed August 2017).
- _____. 2016a. Guidance for Preparers of Cumulative Impact Analysis. www.dot.ca.gov/ser/cumulative guidance/purpose.htm (accessed August 2017).
- _____. 2016b. High Desert Corridor Project: Final Environmental Impact Report/Environmental Impact Statement and Section 4(f) (De Minimis Findings).
- . 2017. Northwest State Route 138 Corridor Improvement Project: Final Environmental Impact Report/Environmental Impact Statement and Section 4(f) Evaluation. June 2017. http://libraryarchives.metro.net/DPGTL/eirs/northwest-state-route-138-corridor-improvement-project-final-eir-eis-and-section-4f-evaluation.pdf (accessed August 2017).
 - __. 2018. About Amtrak California. March 8, 2018. http://amtrakcalifornia.com/about/ (accessed March 2018).



- California Department of Water Resources (DWR). 2003. California's Groundwater, Bulletin 118

 Update 2003. https://water.ca.gov/-/media/DWR-Website/Web-Pages/Programs/Groundwater-Management/Bulletin-118/Files/Statewide-Reports/Bulletin_118_Update_2003.pdf (accessed March 2018).
- California Geological Survey (CGS). 2012. Aggregate Sustainability in California.
- California High-Speed Rail Authority (Authority). 2008. California High-Speed Rail Authority Board Meeting Minutes. September 3, 2008. 2010. Draft Environmental Impact Report/Environmental Impact Statement Assessment of California High-Speed Train Alignment Electromagnetic Field Footprint. Prepared by Turner Engineering, July 8, 2010. 2012. Technical Memorandum: EIR/EIS Assessment of CHST Alignment EMF Footprint, TM 300.07, Revision 0. Prepared by Parsons Brinckerhoff. February 27, 2012. . 2014. Renewable Energy Feasibility Highlights Memorandum. April 8, 2014. . 2016a. Connecting and Transforming California: 2016 Business Plan. May 1, 2016. . 2016b. Sustainability Policy (POLI-PLAN-03). . 2019b. Palmdale to Burbank Project Section: Archaeological Survey Report. . 2019c. Palmdale to Burbank Project Section: Historic Architectural Survey Report. . 2019d. Palmdale to Burbank Project Section: Hydrology and Water Resources Technical Report. 2020. Palmdale to Burbank Project Section: Air Quality and Global Climate Change Technical Report. California High-Speed Rail Authority and Federal Transportation Administration (Authority and FRA). 2005. Final Program Environmental Impact Report/Environmental Impact Statement (EIR/EIS) for the Proposed California High-Speed Train (HST) System. August 2005. California Natural Resources Agency (CNRA). 2018. California Water Fix. Castaic Lake Water Agency (CLWA). 2003. Groundwater Management Plan: Santa Clara River Valley Groundwater Basin, East Subbasin, Los Angeles County, California. December 2003. 2013. Burbank 2035 General Plan. February 19, 2013. City of Palmdale. 1993. Palmdale General Plan. January 25, 1993. 2010. Antelope Valley Public Landfill Conditional Use Permit (CUP). Amendment to Draft Environmental Impact Report. May 2010. City of Santa Clarita. 2010. Draft Program EIR for the City of Santa Clarita's Proposed One Valley One Vision General Plan. www.santa-clarita.com/city-hall/departments/communitydevelopment/planning/environmental-impact-reports-completed (accessed May 2017). 2011. City of Santa Clarita General Plan. 2014. City of Santa Clarita Enhanced Watershed Management Program. Council on Environmental Quality (CEQ). 1997. Considering Cumulative Effects Under the

Federal Emergency Management Agency (FEMA). 2017. Definitions. www.fema.gov/national-

National Environmental Policy Act. January 1997.

flood-insurance-program/definitions (accessed July 2017).

August 2022



- Google Crisis Response Team, 2017. 2017 Statewide Fire Map. www.google.com/maps/d/viewer?mid=1TOEFA857tOVxtewW1DH6neG1Sm0&hl=en&ll=34.022555531308626%2 C-118.25217373046877&z=9 (accessed April 2017).
- Greater Los Angeles County Region Integrated Regional Water Management Leadership Committee. 2014. *The Greater Los Angeles County Integrated Regional Water Management Plan*. February 2014.
- Los Angeles County. 2000. Final Master Mitigation Plan for the Big Tujunga Wash Mitigation Bank. Los Angeles County Department of Public Works.
- _____. 2006. Los Angeles County Standard Urban Stormwater Mitigation Plan. Los Angeles County Department of Public Works.
- _____. 2010. One Valley One Vision: Revised Draft Program Environmental Impact Report. http://planning.lacounty.gov/ovov (accessed April 2017).
- _____. 2012. 2012 Santa Clarita Valley Area Plan. http://planning.lacounty.gov/ovov (accessed April 2017).
- _____. 2014a. Antelope Valley Area Plan Draft Environmental Impact Report. August 2014. http://planning.lacounty.gov/tnc/environmental/ (accessed April 2017).
- _____. 2014b. Los Angeles County General Plan Update: Draft Environmental Impact Report. June 2014. http://planning.lacounty.gov/assets/upl/project/gp_2035_deir.pdf (accessed April 2017).
- _____. 2014c. Upper Santa Clara River Integrated Regional Water Management Plan. Los Angeles County Department of Public Works. February 2014. https://yourscvwater.com/wp-content/uploads/2018/03/Integrated-Regional-Water-Management-Plan February-2014.pdf (accessed June 2017).
- _____. 2017. Water Resources. Los Angeles County Department of Public Works. https://dpw.lacounty.gov/landing/waterResources.cfm (accessed June 2017).
- Los Angeles County Flood Control District (LACFCD). 2015. Enhanced Watershed Management Programs Draft Program Environmental Impact Report. January 2015. https://dpw.lacounty.gov/LACFCD/ewmppeir/docs/Entire%20Document.pdf (accessed March 2018).
- Los Angeles World Airports (LAWA). 2018. 10-Year Summary of Passengers. www.lawa.org/ en/lawa-investor-relations/statistics-for-lax/10-year-summary/passengers (accessed March 2018).
- National Drought Mitigation Center. 2018. *United States Drought Monitor*. http://droughtmonitor.unl.edu/CurrentMap/StateDroughtMonitor.aspx?CA (accessed May 2018).
- Open Street Map Wiki. 2018. *California/Railroads*. https://wiki.openstreetmap.org/wiki/California/Railroads (accessed March 2018).
- Regional Water Quality Control Board (RWQCB), Los Angeles Region. 1994. Water Quality Control Plan, Los Angeles Region, Basin Plan for the Coastal Watersheds of Los Angeles and Ventura Counties. June 13, 1994.
- . 1995. Water Quality Control Plan for the Lahontan Region. March 31, 1995.
- Southern California Association of Governments (SCAG). 2016. *Regional Transportation Plan/Sustainable Communities Strategy*. April 7, 2016.
- South Coast Air Quality Management District (SCAQMD). 2015. SCAQMD Air Quality Significance Thresholds. March 2015. www.aqmd.gov/docs/default-source/ceqa/handbook/scaqmd-air-quality-significance-thresholds.pdf?sfvrsn=2 (accessed August 2017).



2017. Final 2016 Air Quality Management Plan. March 2017. www.aqmd.gov/docs/ default-source/clean-air-plans/air-quality-management-plans/2016-air-qualitymanagement-plan/final-2016-agmp/final2016agmp.pdf?sfvrsn=15 (accessed June 2017). U.S. Census Bureau. 2015. Annual Estimates of the Resident Population: April 1, 2010 to July 1, 2015, 2015 Population Estimate. United States Census Bureau Population Division. U.S. Energy Information Administration (EIA). 2020. Frequently Asked Questions: How much electricity does an American home use? April 10, 2020. www.eia.gov/tools/faqs/ faq.php?id=97&t=3 (accessed August 2017). U.S. Drought Monitor. 2020. California. https://droughtmonitor.unl.edu/CurrentMap/ StateDroughtMonitor.aspx?CA (accessed March 2020). U.S. Forest Service (USFS). 2005a. Final Environmental Impact Statement, Volume 1. Land Management Plans: Angeles National Forest, Cleveland National Forest, Los Padres National Forest, San Bernardino National Forest. September 2005. https://www.fs.usda. gov/Internet/FSE DOCUMENTS/stelprdb5166889.pdf (accessed June 2017). 2005b. Land Management Plan: Part 2 Angeles National Forest Strategy. September 2005. www.fs.usda.gov/Internet/FSE DOCUMENTS/stelprdb5166877.pdf (accessed May 2017). 2017. Angeles National Forest: Copper, Ranch, and Sayre Fires Restoration Strategy. March 14, 2017. Water Research Foundation. 2016. Residential End Uses of Water. Version 2: Executive Report. April 2016. www.circleofblue.org/wp-content/uploads/2016/04/WRF REU2016.pdf (accessed August 2017). Section 4(f) and Section 6(f) Evaluations Chapter 4 California High-Speed Rail Authority (Authority). 2019a. _. 2019a. Palmdale to Burbank Project Section: Historic Architectural Survey Report. __. 2019b. Memorandum of Understanding for the National Environmental Policy Act Assignment. 2021. Palmdale to Burbank Project Section: Draft Section 106 Finding of Effect (FOE). California High-Speed Rail Authority and Federal Railroad Administration (Authority and FRA). 2005. Final Program Environmental Impact Report/Environmental Impact Statement (EIR/EIS) for the Proposed California High-Speed Train (HST) System. August 2005. City of Palmdale. 2020. Significance of Dr. Robert C. St. Clair Parkway as a Section 4(f) Resource. October 26, 2020. Federal Highway Administration (FHWA). 2012. Section 4(f) Policy Paper. July 20, 2012. U.S. Forest Service (USFS). 2014. San Gabriel Mountains National Monument Fact Sheet. U.S. Department of Agriculture. October 2014. . 2017. Angeles National Forest, About the Forest. U.S. Department of Agriculture. Chapter 5 **Environmental Justice** California Department of Finance (CDOF). 2016. Report E-1: Population Estimates for Cities, Counties, and the State: January 1, 2015 and 2016. May 2016. California High-Speed Rail Authority (Authority). 2012a. Title VI Program Plan. February 2012. 2012b. Limited English Proficiency Plan. April 2012.



2012c. Bay Area to Central Valley High-Speed Train (HST) Partially Revised Final Program Environmental Impact Report (EIR).
2013. Community Benefits Agreement, California High-Speed Rail Authority and the State Building & Construction Trades Council of California and the Signatory Craft Councils and Local Unions. August 2013.
2017. Project Environmental Impact Report/Environmental Impact Statement: Environmental Methodology Guidelines, Version 5.09. April 2017.
2019a. Palmdale to Burbank Project Section: Community Impact Assessment.
2019b. Palmdale to Burbank Project Section: Draft Relocation Impact Report.
California High-Speed Rail Authority and Federal Railroad Administration (Authority and FRA). 2005. Final Program Environmental Impact Report/Environmental Impact Statement (EIR/EIS) for the Proposed California High-Speed Train (HST) System. August 2005.
2008. Bay Area to Central Valley High-Speed Train (HST) Final Program Environmental Impact Report/Environmental Impact Statement (EIR/EIS). May 2008.
2010. Palmdale to Los Angeles Preliminary Alternatives Analysis Report. July 2010.
2012. Palmdale to Los Angeles Supplemental Alternatives Analysis Report. April 2012.
2014. Palmdale to Los Angeles Supplemental Alternatives Analysis Report. June 2014.
2015. Palmdale to Burbank: Supplemental Alternatives Analysis Report. June 2015.
2016. Palmdale to Burbank: Supplemental Alternatives Analysis Report. April 2016.
Federal Transit Administration (FTA). 2012. FTA Circular 4703.1, Environmental Justice Policy Guidance for Federal Transit Administration Recipients. U.S. Department of Transportation. August 5, 2012.
Southern California Association of Governments (SCAG). 2012. 2012-2016 Regional Transportation Plan.
2016. 2016–2040 Regional Transportation Plan/Sustainable Communities Strategy. April 6, 2016.
U.S. Census Bureau. 2014. 2009–2013 American Community Survey 5-Year Estimates.
2015. 2010-2014 American Community Survey 5-Year Estimates. Revised November 24, 2015.
Chapter 6 Project Costs and Operations
California High-Speed Rail Authority (Authority). 2016. Connecting and Transforming California: 2016 Business Plan. May 1, 2016.
2018. 2018 Business Plan: Connecting California, Expanding Economy, Transforming Travel. June 1, 2018.
2020. Palmdale to Burbank Project Section: Preliminary Engineering for Project Definition Record Set Capital Cost Estimate Report.
California High-Speed Rail Authority and Federal Railroad Administration (Authority and FRA). 2017. High-Speed Rail Operating and Maintenance Cost for Use in EIR/EIS Project Level Analysis Memorandum.
U.S. Department of Transportation. 2011. Inspector General's Best Practices: Operating Costs Estimation Report. Office of the Inspector General. June 2011, www.oig.dot.gov/sites/

default/files/files/OIG-HSR-Best-Practice-Operating-Cost-Report.pdf (accessed August

California High-Speed Rail Authority

2017).



Chapter 7 Other CEQA/NEPA Considerations

- California Air Resources Board (CARB). 2010. *California Commits to More Clean Energy*. www.arb.ca.gov/newsrel/newsrelease.php?id=155 (accessed February 2017).
- California Air Resources Board (CARB). 2017. California's 2017 Climate Change Scoping Plan. https://ww2.arb.ca.gov/sites/default/files/classic/cc/scopingplan/scoping_plan_2017.pdf (Accessed July 2021).
- California Office of the Governor. 2007. The Role of a Low Carbon Fuel Standard in Reducing Greenhouse Gas Emissions and Protecting Our Economy. Sacramento. January 8, 2007.
- U.S. Bureau of Labor Statistics (BLS). 2016. Los Angeles County Local Area Unemployment Statistics Map 2015.

U.S. Census Bureau. 2000. 2000 Census. Decennial Census.
2015b. 2010–2014 American Community Survey 5-Year Estimates.
2016. 2011–2015 American Community Survey 5-Year Estimates. https://data.census
.gov/cedsci/all?q=Los%20Angeles%20city,%20California%20Housing&table=DP04&tid= ACSDP1Y2018.DP04&t=Housing&g=1600000US0644000&vintage=2018&layer=place&c
id=DP04_0001E&hidePreview=false&lastDisplayedRow=15 (accessed 2019).

Chapter 8	Preferred Alternative and Station Site(s)
Draf	gh-Speed Rail Authority (Authority). 2017. Palmdale to Burbank Project Section: t Geotechnical Tunnel Feasibility Evaluation for High-Speed Rail Tunnels Beneath Angeles National Forest. March 2017.
Proje	. Resolution #HSRA 18-19: State's Preferred Alternative for the Palmdale to Burbank ect Section Draft Environmental Impact Report/Environmental Impact Statement. ember 15, 2018.
2019	a. Palmdale to Burbank Project Section: Checkpoint B Summary Report.
2019	b. Palmdale to Burbank Project Section: Preliminary Finding of Effects (PFOE).
2005	gh-Speed Rail Authority and Federal Railroad Administration (Authority and FRA). 5. Final Program Environmental Impact Report/Environmental Impact Statement (/EIS) for the Proposed California High-Speed Train (HST) System. August 2005.
2010	. Preliminary Palmdale to Los Angeles Alternatives Analysis Report. July 2010.
Coul the C Natio	. Programmatic Agreement Among the Federal Railroad Administration, the Advisory ncil on Historic Preservation, the California State Historic Preservation Officer, and California High-Speed Rail Authority Regarding Compliance with Section 106 of the onal Historic Preservation Act, as it Pertains to the California High-Speed Train ect. June 15, 2011.
	a. <i>Supplemental Palmdale to Los Angeles Alternatives Analysis Report</i> , Volume 1: S-Sylmar Subsection. April 2012.
	b. <i>Palmdale to Los Angeles Supplemental Alternatives Analysis Report</i> , Volumes 1 2: Sylmar-Palmdale Subsection. April 2012.
2014	a. Palmdale to Los Angeles Supplemental Alternatives Analysis Report. May 2014.
2014	b. Palmdale to Burbank Project Section: 2014 Scoping Report. November 2014.
2014	c. Palmdale to Burbank Project Section: Checkpoint A: Purpose and Need.
	. Palmdale to Burbank Project Section Supplemental Alternatives Analysis Report. 2015.



- _____. 2016. Palmdale to Burbank Project Section: Supplemental Alternatives Analysis Report.

 April 2016.
- California High-Speed Rail Authority, Federal Railroad Administration, the Advisory Council on Historic Preservation, and the California State Historic Preservation Officer (Authority, FRA, ACHP, and CSHPO). 2011. Compliance with Section 106 of the National Historic Preservation Act, as it Pertains to the California High-Speed Train Project. June 2011.
- California High-Speed Rail Authority, Federal Railroad Administration, and U.S. Forest Service (Authority, FRA, and USFS). 2017. Memorandum of Understanding between the U.S. Department of Transportation, Federal Railroad Administration, and the California High Speed Rail Authority and the U.S. Department of Agriculture Forest Service, Angeles National Forest. September 2017.
- California High-Speed Rail Authority, Federal Railroad Administration, U.S. Army Corps of Engineers, and U.S. Environmental Protection Agency (Authority et al.). 2010.

 Memorandum of Understanding National Environmental Policy Act (42 U.S.C. 4321 et seq.) and Clean Water Act Section 404 (33 U.S.C. 1344) and Rivers and Harbors Act Section 14 (33 U.S.C. 408) Integration Process for the California High-Speed Train Program. November 2010.
- Federal Railroad Administration (FRA) and the State of California. 2019. Memorandum of Understanding between the Federal Railroad Administration and the State of California, Acting Through Its California State Transportation Agency and Its California High-Speed Rail Authority, for the State of California's Participation in the Surface Transposition Project Delivery Program Pursuant to 23 U.S.C. 327. July 23, 2019.

Chapter 9 Public and Agency Involvement

Califorr	nia High-Speed Rail Authority (Authority). 2007. Palmdale to Los Angeles Project Section: Environmental Impact Report/Environmental Impact Statement (EIR/EIS) Draft Scoping Report.
2	2011. <i>Memorandum of Understanding for the National Environmental Policy Act</i> Assignment. August 2011.
	2014a. Palmdale to Burbank Project Section: 2014 Scoping Report. November 2014.
	2014b. Palmdale to Burbank Project Section: Checkpoint A: Purpose and Need.
	2016. Palmdale to Burbank Project Section: Supplemental Alternatives Analysis Report. April 2016.
·	2019. Palmdale to Burbank Project Section: Community Impact Assessment Technical Report.
Califorr	nia High-Speed Rail Authority, Federal Railroad Administration, Advisory Council on Historic Preservation, and California State Historic Preservation Officer (Authority et al.). 2011. Compliance with Section 106 of the National Historic Preservation Act, as it Pertains to the California High-Speed Train Project.
U.S. Ce	ensus Bureau 2010. 2010 Census. Decennial Census.
	2015. 2010–2014 American Community Survey 5-Year Estimates.