# HSR B-LA New Footprint Near Burbank Station

Near Proposed Burbank Airport Station Burbank, CA 91505

Inquiry Number: 5522294.8 January 02, 2019

# **The EDR Aerial Photo Decade Package**



6 Armstrong Road, 4th floor Shelton, CT 06484 Toll Free: 800.352.0050 www.edrnet.com

## Site Name:

### Client Name:

01/02/19

HSR B-LA New Footprint Near Near Proposed Burbank Airpor Burbank, CA 91505 EDR Inquiry # 5522294.8 Diaz-Yourman & Associates 1616 E. Seventeenth Street Santa Ana, CA 92705 Contact: KC



Environmental Data Resources, Inc. (EDR) Aerial Photo Decade Package is a screening tool designed to assist environmental professionals in evaluating potential liability on a target property resulting from past activities. EDR's professional researchers provide digitally reproduced historical aerial photographs, and when available, provide one photo per decade.

Search	Results:		
<u>Year</u>	<u>Scale</u>	Details	Source
2016	1"=875'	Flight Year: 2016	USDA/NAIP
2012	1"=875'	Flight Year: 2012	USDA/NAIP
2009	1"=875'	Flight Year: 2009	USDA/NAIP
2005	1"=875'	Flight Year: 2005	USDA/NAIP
2002	1"=875'	Flight Date: June 10, 2002	USDA
1994	1"=875'	Acquisition Date: May 31, 1994	USGS/DOQQ
1989	1"=875'	Flight Date: August 22, 1989	USDA
1983	1"=875'	Flight Date: November 19, 1983	EDR Proprietary Brewster Pacific
1977	1"=875'	Flight Date: February 14, 1977	EDR Proprietary Brewster Pacific
1964	1"=875'	Flight Date: July 28, 1964	USGS
1954	1"=875'	Flight Date: October 27, 1954	USDA
1952	1"=875'	Flight Date: July 09, 1952	USGS
1948	1"=875'	Flight Date: July 06, 1948	USGS
1938	1"=875'	Flight Date: July 24, 1938	USDA
1928	1"=875'	Flight Date: January 01, 1928	FAIR

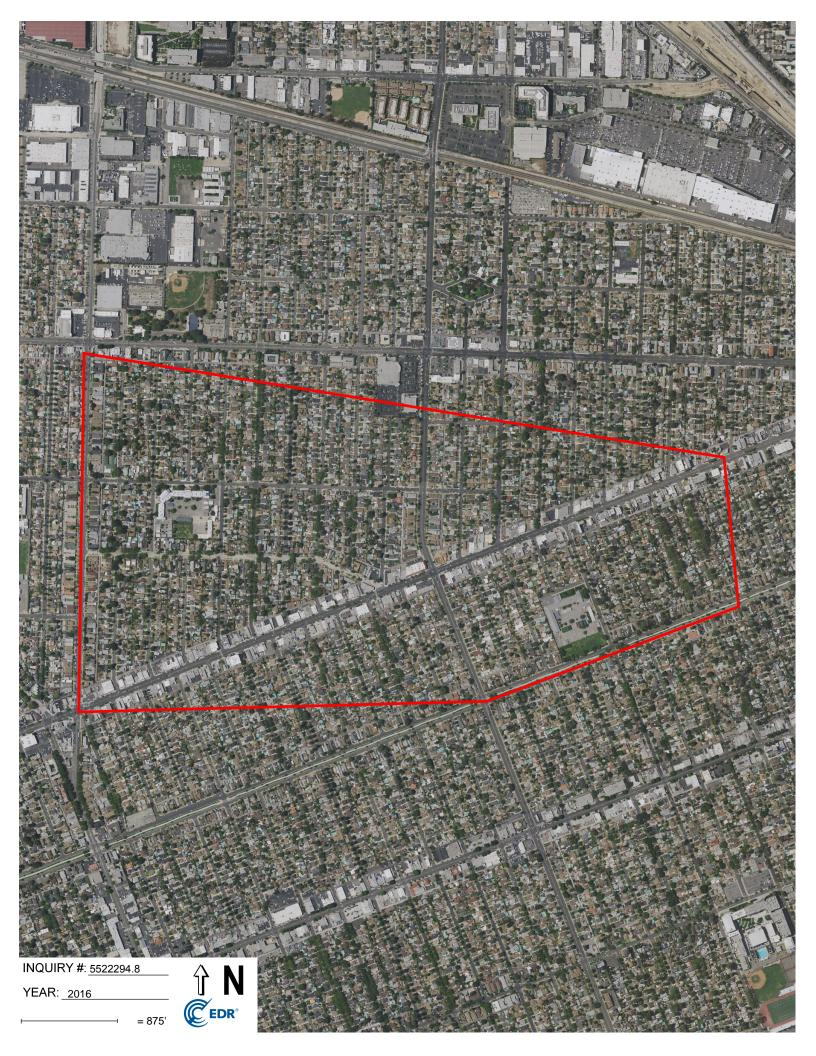
When delivered electronically by EDR, the aerial photo images included with this report are for ONE TIME USE ONLY. Further reproduction of these aerial photo images is prohibited without permission from EDR. For more information contact your EDR Account Executive.

#### **Disclaimer - Copyright and Trademark Notice**

This Report contains certain information obtained from a variety of public and other sources reasonably available to Environmental Data Resources, Inc. It cannot be concluded from this Report that coverage information for the target and surrounding properties does not exist from other sources. NO WARRANTY EXPRESSED OR IMPLIED, IS MADE WHATSOEVER IN CONNECTION WITH THIS REPORT. ENVIRONMENTAL DATA RESOURCES, INC. SPECIFICALLY DISCLAIMS THE MAKING OF ANY SUCH WARRANTIES, INCLUDING WITHOUT LIMITATION, MERCHANTABILITY OR FITNESS FOR A PARTICULAR USE OR PURPOSE. ALL RISK IS ASSUMED BY THE USER. IN NO EVENT SHALL ENVIRONMENTAL DATA RESOURCES, INC. BE LIABLE TO ANYONE, WHETHER ARISING OUT OF ERRORS OR OMISSIONS, NEGLIGENCE, ACCIDENT OR ANY OTHER CAUSE, FOR ANY LOSS OF DAMAGE, INCLUDING, WITHOUT LIMITATION, SPECIAL, INCIDENTAL, CONSEQUENTIAL, OR EXEMPLARY DAMAGES. ANY LIABILITY ON THE PART OF ENVIRONMENTAL DATA RESOURCES, INC. IS STRICTLY LIMITED TO A REFUND OF THE AMOUNT PAID FOR THIS REPORT. Purchaser accepts this Report "AS IS". Any analyses, estimates, ratings, environmental risk levels or risk codes provided in this Report are provided for illustrative purposes only, and are not intended to provide, nor should they be interpreted as providing any facts regarding, or prediction or forecast of, any environmental risk for any property. Only a Phase I Environmental risk for any property is not to be construed as legal advice.

Copyright 2019 by Environmental Data Resources, Inc. All rights reserved. Reproduction in any media or format, in whole or in part, of any report or map of Environmental Data Resources, Inc., or its affiliates, is prohibited without prior written permission.

EDR and its logos (including Sanborn and Sanborn Map) are trademarks of Environmental Data Resources, Inc. or its affiliates. All other trademarks used herein are the property of their respective owners.











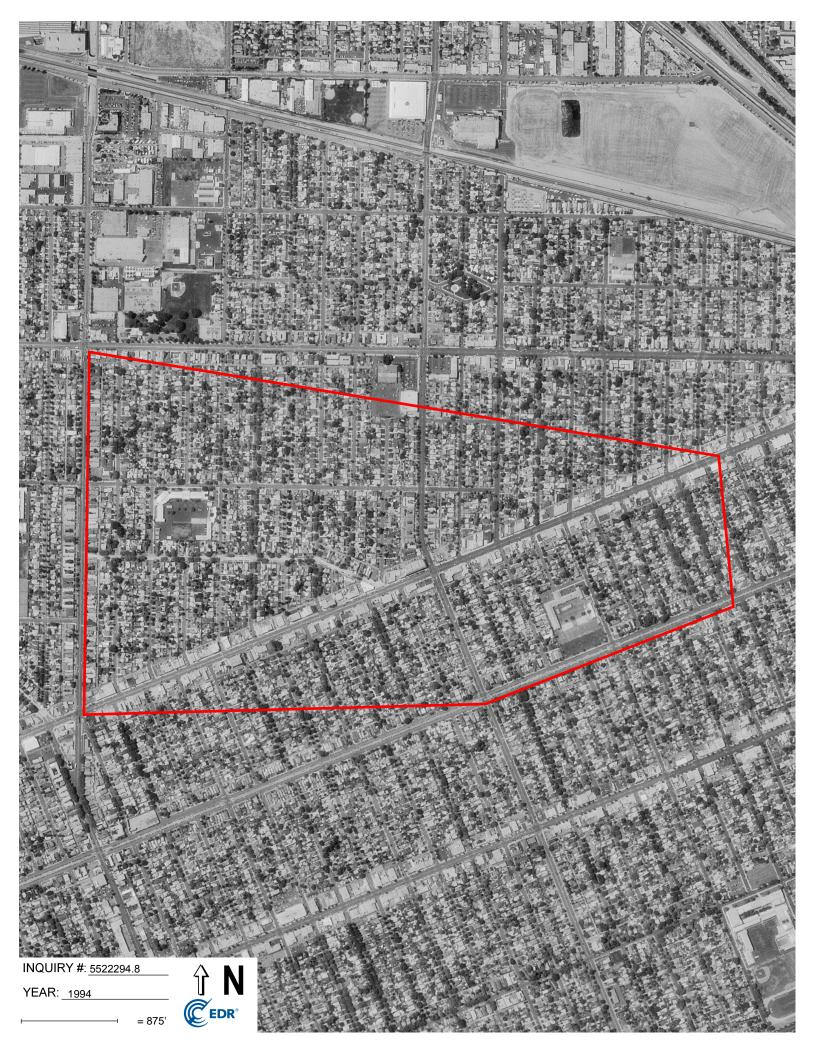
(L) 🛗 🖬

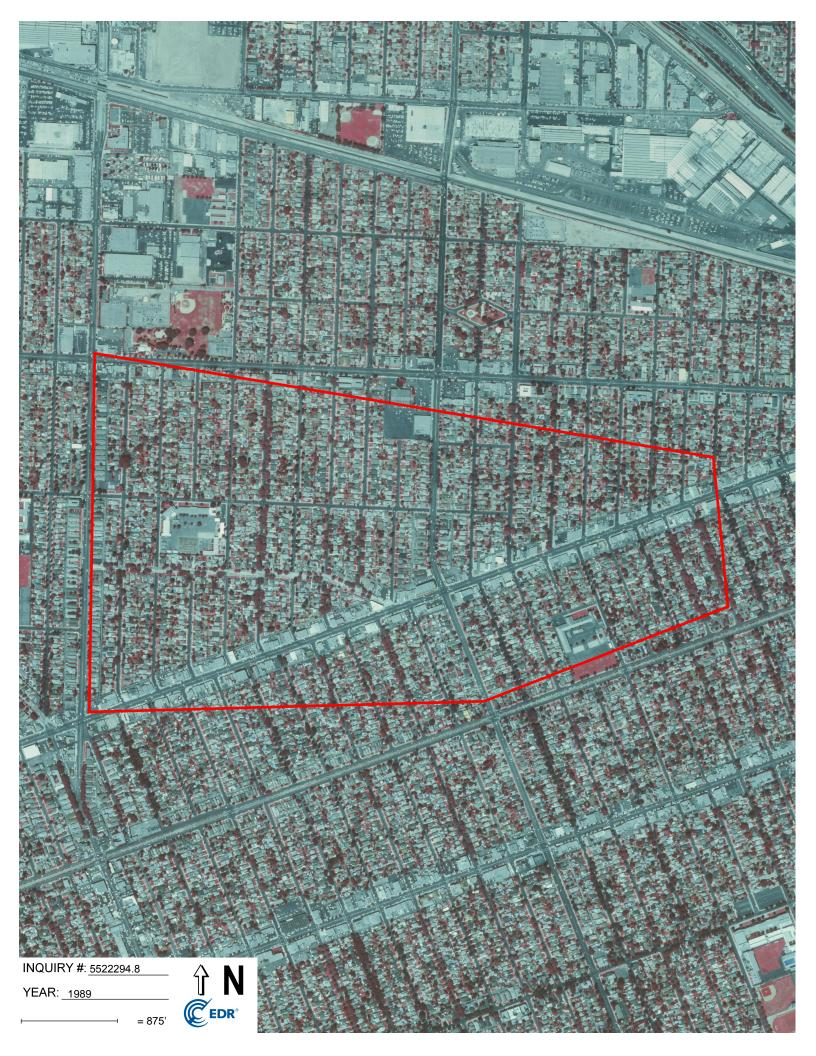
1

17

INQUIRY #: 5522294.8

YEAR: 2002















INQUIRY #: 5522294.8

YEAR: <u>1952</u>

⊣ = 875'



