Lorelei H. Oviatt, AICP, Director 2700 "M" Street, Suite 100

Bakersfield, CA 93301-2323 Phone: (661) 862-8600

Fax: (661) 862-8601 TTY Relay 1-800-735-2929

Email: planning@kerncounty.com Web Address: http://kernplanning.com/



PLANNING AND NATURAL RESOURCES DEPARTMENT

Planning
Community Development
Administrative Operations

DATE: March 22, 2024

TO: See Attached Mailing List

FROM: Kern County Planning and
Natural Resources Department
Attn: Keith Alvidrez
2700 "M" Street, Suite 100
Bakersfield, CA 93301
(661) 862-5015; AlvidrezK@kerncounty.com

SUBJECT: Notice of Preparation of a Draft Second Supplemental Recirculated Environmental Impact Report (SSREIR) (SCH# 2013081079) for Revisions to Title 19 – Kern County Zoning Ordinance (2024) focused on oil and gas local permitting (PP13280).

The Kern County Planning and Natural Resources Department as Lead Agency (per CEQA Guidelines Section 15062) has determined that preparation of an Environmental Impact Report (per CEQA Guidelines 15161) is necessary for the proposed project identified below. The Planning and Natural Resources Department solicits the views of interested parties as to the scope and content of the environmental information which is germane to an agency's statutory responsibilities in connection with the proposed project. When considering another permit or other approvals for the proposed project, an agency may need to use the Draft SSREIR prepared by our Department.

You are invited to view the NOP and submit written comments regarding the scope and content of the environmental information in connection with the proposed project should you wish to do so. Due to the limits mandated by State law, your response must be received by <u>April 22, 2024 at 5:00 p.m.</u>. Comments can be submitted to the Kern County Planning and Natural Resources Department at the address shown above or to <u>OG-SSREIRComments@kerncounty.com</u>. A Scoping Meeting will be held on Wednesday, April 3, 2024 at 1:30 p.m. at the address listed above.

PROJECT TITLE: Second Supplemental Recirculated Environmental Impact Report (SSREIR) for Revisions to Title 19 – Kern County Zoning Ordinance (20204) focused on oil and gas local permitting.

DOCUMENT AVAILABILITY: The Notice of Preparation for the above referenced project is available for public review at the Planning and Natural Resources Department, which is located at 2700 "M" Street, Suite 100, Bakersfield, CA 93301, or it can be accessed on the Kern County Planning and Natural Resources Department website at: https://psbweb.kerncounty.com/planning/pdfs/eirs/oil_gas_ssreir/NOP/oil_gas_ssreir_nop.pdf

PROJECT LOCATION: The proposed project boundary encompasses 3,700 square miles and generally includes the San Joaquin Valley Floor portion of Kern County up to an elevation of 2,000 feet. The boundary is defined by the San Luis Obispo County line on the west; the Kings and Tulare County lines on the north; the 2,000-foot elevation contours, squared off to the nearest section line on the east; and the northern boundary of the Los Padres National Forest on the south.

PROJECT DESCRIPTION: The proposed project is the reconsideration of revisions to Title 19 of the Kern County Zoning Ordinance (Ordinance) for local permitting for oil and gas focused on Chapter 19.98 (Oil and Gas

Production), to address oil and gas exploration and operation activities in greater detail by: (a) establishing updated development, implementation standards, and conditions to address environmental impacts of pre-drilling exploration, well drilling, and the operation of wells and other oil and gas production-related equipment and facilities, including exploration, production, completion, stimulation, reworking, injection, monitoring, and plugging and abandonment; and (b) establishing new "Oil and Gas Conformity Review" and "Minor Activity Review" ministerial permit procedures for County approval of future well drilling and operations to ensure compliance with the updated development and implementation standards and conditions and provide for ongoing tracking and compliance monitoring. In January 2013, the California Independent Petroleum Association, Independent Oil Producers Agency, and Western States Petroleum Association (the "Project Proponents") requested that the County consider amending the Ordinance as summarized above. Under Chapter 19.112 of the Ordinance, amendments to the text of the Zoning Title of the Kem County Zoning Ordinance can only be initiated by the Kem County Board of Supervisors. On November 9, 2015, the County certified a Final Environmental Impact Report (EIR) and approved the proposed Ordinance revisions as amendments to Title 19.

The purpose of the SSREIR is to provide the additional analysis and content required to address the three CEQA issues in the Supplemental Recirculated EIR (SREIR) that were identified in the Appellate Court opinion issued on March 7,2024 for recent litigation.

The SSREIR will have the following Resource Area Chapters for analysis and proposed mitigation.

- Agricultural Resources,
- Air Quality,
- Hydrology and Water,
- Utilities and Service Systems
- Supplemental Analysis

The County Board of Supervisors previously adopted the proposed Ordinance amendments and certified an EIR on November 9, 2015. Several parties filed lawsuits challenging the adequacy of the certified EIR, and the cases were consolidated in the Kern County Superior Court. On April 20, 2018, the Court issued a judgment upholding the EIR except for two issues. The judgment did not vacate any portion of the Ordinance or the EIR. The County subsequently prepared and circulated a Draft Supplemental Environmental Impact Report (SEIR) in response to the judgment. The SEIR was certified by the County Board of Supervisors on December 11, 2018, and was not legally challenged.

Several parties appealed the Superior Court judgment. In October 2019, the Appellate Court rejected constitutional claims against the Ordinance amendments. On February 25, 2020, the Appellate Court issued an opinion that upheld the Superior Court judgment and the adequacy of the certified EIR except for "five areas in which the EIR did not comply with CEQA: (1) mitigation of water supply impacts; (2) impacts from PM2.5 emissions; (3) mitigation of conversion of agricultural land; (4) noise impacts; and (5) recirculation of the Multi-Well Health Risk Assessment for public review and comment." The opinion set aside the previously approved Ordnance amendments and the certification of the EIR. The opinion further directs the County, "in the event it decides to present the Ordinance (in its present or a modified form) to the Board for approval, to correct the CEQA violations identified in this opinion," to prepare "a revised EIR correcting the CEQA violations," and to prepare and publish "responses to the comments received before certifying the revised EIR and reapproving the Ordinance."

In response, the County prepared a Supplemental Recirculated Environmental Impact Report which was circulated twice with a final decision and adoption of a Revised Ordinance and Final Supplemental Recirculated Environmental Impact Report (SREIR) by the Kern County Board of Supervisors on March 8, 2021. Various parties sued to challenge the decision and on March 7, 2024, the Appellate Court issued a second opinion directing

the County to continue to suspend permitting under the ordinance and to correct three "CEQA violations. . . before certifying the revised environmental impact report as complete and approving such an ordinance."

The purpose of this SSREIR is to provide analysis to address the CEQA issues found by the Appellate Court decision and provide compliance for CEQA for the reconsideration by the Planning Commission and Board of Supervisors of the Zoning Ordinance revisions focused on Oil and Gas Local Permitting.

Signature: Keith Alvidrez

Name: Keith Alvidrez, Planner II

SSREIR Oil & Gas NOP

City of Maricopa P.O. Box 548 Maricopa, CA 93252 City of Arvin P.O. Box 548 Arvin, CA 93203

Bakersfield City Planning Dept 1715 Chester Avenue Bakersfield, CA 93301 Bakersfield City Public Works Dept 1501 Chester Avenue Bakersfield, CA 93301 California City Planning Dep 21000 Hacienda Blvd. California City, CA 93515

Delano City Planning Dept P.O. Box 3010 Delano, CA 93216 City of Shafter 336 Pacific Avenue Shafter, CA 93263

City of McFarland 401 West Kern Avenue McFarland, CA 93250

City of Ridgecrest 100 West California Avenue Ridgecrest, CA 93555 City of Wasco 764 E Street Wasco, CA 93280 City of Taft Planning & Building 209 East Kern Street Taft, CA 93268

City of Tehachapi Attn: John Schlosser 115 South Robinson Street Tehachapi, CA 93561-1722

Los Angeles Co Reg Planning Dept 320 West Temple Street Los Angeles, CA 90012 Inyo County Planning Dept P.O. Drawer "L" Independence, CA 93526

Kings County Planning Agency 1400 West Lacey Blvd, Bldg 6 Hanford, CA 93230 Santa Barbara Co Resource Mgt Dept 123 East Anapamu Street Santa Barbara, CA 93101 San Bernardino Co Planning Dept 385 North Arrowhead Avenue, 1st Floor San Bernardino, CA 92415-0182

San Luis Obispo Planning Dept and Building 976 Osos Street San Luis Obispo, CA 93408 U.S. Bureau of Land Management Caliente/Bakersfield 3801 Pegasus Drive Bakersfield, CA 93308-6837

Tulare County Planning & Dev Dept 5961 South Mooney Boulevard Visalia, CA 93291

Ventura County RMA Planning Div 800 South Victoria Avenue, L1740 Ventura, CA 93009-1740 U.S. Forest Service Los Padres National Forest 6755 Hollister Avenue, Suite 150 Goleta, CA 93117 U.S. Bureau of Land Management Ridgecrest Field Office 300 South Richmond Road Ridgecrest, CA 93555

China Lake Naval Weapons Center Tim Fox, RLA - Comm Plans & Liaison 429 E Bowen, Building 981 Mail Stop 4001 China Lake, CA 93555 Edwards AFB Mission Sustainability Liaison 412 TW/XPO, Bldg 2750, Ste 117-14 195 East Popson Avenue Edwards AFB, CA 93524

Federal Aviation Administration Western Reg Office 777 South Aviation Boulevard, Suite 150 El Segundo, CA 90245

Federal Communications Comm 18000 Studebaker Road, #660 Cerritos, CA 90701 U. S. Fish & Wildlife Service Division of Ecological Services 2800 Cottage Way #W-2605 Sacramento, CA 95825-1846

U.S. Fish & Wildlife Service Hopper Mountain (Bitter Creek) 2493 Portola Road, Suite A Ventura, CA 93003 Environmental Protection Agency Region IX Office 75 Hawthorn Street San Francisco, CA 94105

U.S. Dept of Agriculture/NRCS 5080 California Avenue, Ste 150 Bakersfield, CA 93309-0711 U.S. Army Corps of Engineers P.O. Box 997 Lake Isabella, CA 93240

State Air Resources Board Stationary Resource Division P.O. Box 2815 Sacramento, CA 95812 So. San Joaquin Valley Arch Info Ctr California State University of Bkfd 9001 Stockdale Highway Bakersfield, CA 93311 Caltrans District 6 Planning/Land Bank Bldg. P.O. Box 12616 Fresno, CA 93778

Caltrans District 9 Planning Department 500 South Main Street Bishop, CA 93514 Caltrans Division of Aeronautics, MS #40 P.O. Box 942873 Sacramento, CA 94273-0001 Caltrans Division of Structures Attn: Jim Roberts P.O. Box 1499 Sacramento, CA 95807

State Clearinghouse Office of Planning and Research 1400 10th Street, Room 222 Sacramento, CA 95814 State Dept of Conservation Director's Office 801 "K" Street, MS 24-01 Sacramento, CA 95814-3528 State Dept of Conservation Geologic Energy Management Division 4800 Stockdale Highway, Ste 108 Bakersfield, CA 93309

State Dept of Conservation Geologic Energy Management Division 801 "K" Street, MS 20-20 Sacramento, CA 95814-3530

Office of the State Geologist 801 "K" Street, MS 12-30 Sacramento, CA 95814 State Dept of Conservation Office Land Conservation 801 "K" Street, MS 18-01 Sacramento, CA 95814

State Dept of Conservation Office of Mine Reclamation 801"K" Street MS 09-06 Sacramento, CA 95814-3529 State Dept of Conservation Div Recycling Cert. Sec. 801 "K" Street, MS 19-01 Sacramento, CA 95814

State Mining and Geology Board 801 K Street, MS 20-15 Sacramento, CA 95814

California State University Bakersfield – Library 9001 Stockdale Highway Bakersfield, CA 93309

California Energy Commission James W. Reed, Jr. 1516 Ninth Street Mail Stop 17 Sacramento, CA 95814 California Fish & Wildlife 1234 East Shaw Avenue Fresno, CA 93710

State Dept of Food & Agriculture 1220"N" Street Sacramento, CA 95814

California Highway Patrol Planning & Analysis Division P.O. Box 942898 Sacramento, CA 94298-0001 State Office of Historical Pres Attn: Susan Stratton P.O. Box 942896 Sacramento, CA 95296-0001

Integrated Waste Management P.O. Box 4025, MS #15 Sacramento, CA 95812-4025 State Dept of Parks & Recreation Tehachapi District Angeles District Mojave Desert Sector 15701 E. Avenue M Lancaster, CA 93535 State Water Resources Control Board Division of Drinking Water Attn: Jesse Dhaliwal, Sr. Sanitary Eng 4925 Commerce Drive, Suite 120 Bakersfield, CA 93309

Public Utilities Comm Energy Div 505 Van Ness Avenue San Francisco, CA 94102 California Regional Water Quality Control Board/Central Valley Region 1685 E Street Fresno, CA 93706-2020 Sequoia National Forest Kern River Ranger Station 11380 Kernville Road Kernville, CA 93238

State Dept of Toxic Substance Control **Substances Control** State Lands Commission **Environmental Protection Agency** 1000 "I" Street 100 Howe Avenue, Ste 100-South 1515 Tollhouse Road P.O. Box 806 Sacramento, CA 95825-8202 Clovis, CA 93612 Sacramento, CA 95812 State Dept of Water Resources State Dept of Water Resources CalRecycle Department of Resources, San Joaquin Dist. Div. Land & Right-of-Way Recycling, and Recovery 3374 East Shields Avenue, Room A-7 P.O. Box 942836 1001 "I" Street Fresno, CA 93726 Sacramento, CA 94236 Sacramento, CA 95812 Kern County Agriculture Department Kern County Airports Department County Clerk Kern County Public Works Department/ Kern County Administrative Officer Kern County Public Works Department/ Building & Development/Survey Building & Development/Floodplain Kern County Public Health Services Department/ Kern County Fire Dept Kern County Fire Dept Environmental Health Division Aaron Duncan, Fire Chief Michael Nicholas, Assistant Fire Marshal California State Fire Marshall Kern County Library/Beale Local P.O. Box 944246 Kern County Library/Beale Andie Sullivan History Room Sacramento, CA 94244 Kern County Museum 3801 Chester Avenue Kern County Parks & Recreation Kern County Sheriff's Dept Administration Bakersfield, CA 93301 Kern County Public Works Department/ Kern County Public Works Department/ Kern County Public Works Department/ Building & Development/Development Review Building & Development/Code Compliance Operations & Maintenance/Regulatory Monitoring & Reporting KernCOG East Kern Air Pollution Control District Kern County Employer's Training Resource 1401 19th Street - Suite 300 Bakersfield, CA 93301 Kern County Superintendent of Schools Kern High School District Local Agency Formation Comm/LAFCO Attention School District Facility Services

5801 Sundale Avenue

Bakersfield, CA 93309

1300 17th Street

Bakersfield, CA 93301

State Department of Toxic

5300 Lennox Avenue, Suite 303

Bakersfield, CA 93309

California Highway Patrol Shaun C. Crosswhite – Lieutenant, Area Commander Buttonwillow Area 426 29449 Stockdale Highway Bakersfield, CA 93314

California Highway Patrol Scot Loetscher – Captain 9855 Compagnoni Street Bakersfield, CA 93313 California Highway Patrol Jeffrey Briggs, Lieutenant Bakersfield Area 420 9855 Compagnoni Street Bakersfield, CA 93313

Kern County Water Agency P.O. Box 58 Bakersfield, CA 93302-0058 Delano Mosquito Abatement District Attn: John G. Davis P.O. Box 220 Delano, CA 93215 San Joaquin Valley Air Pollution Control District Attn: Morgan Lambert 1990 East Gettysburg Avenue Fresno, CA 93726

Golden Empire Transit 1830 Golden State Avenue Bakersfield, CA 93301

West Side Mosquito Abatement Dist. P.O. Box 205 Taft, CA 93268 Kern Mosquito Abatement District 4705 Allen Road Bakersfield, CA 93314

South Fork Mosquito Abatement Dist P.O. Box 750 Kernville, CA 93238-1298 Mojave Airport 1434 Flightline Mojave, CA 93501 Bakersfield Municipal Airport 4101 Truxtun Avenue Bakersfield, CA 93309

California City Airport 22636 Airport Way, #8 California City, CA 93505 Rosamond Skypark/Airport 4000 Knox Avenue Rosamond, CA 93560 Inyokern Airport P.O. Box 634 Inyokern, CA 93527

Minter Field Airport District 201Aviation Street Shafter, CA 93263 Construction Materials Assoc of CA 1029 "J" Street, Suite 420 Sacramento, CA 95814 East Kern Airport District 1434 Flightline Mojave, CA 93501

East Kern Airport Dist Engineer 3900 Ridgemoor Avenue Bakersfield, CA 93306

Adams, Broadwell, Joseph & Cardozo 601 Gateway Boulevard, Suite 1000 South San Francisco, CA 94080 Mountain Valley Airport P.O. Box 100 Tehachapi, CA 93581

Aero Sports Skypark Corporation P.O. Box 2567 Rosamond, CA 93560 Los Angeles Audubon 926 Citrus Avenue Los Angeles, CA 90036-4929 Tehachapi City Hall/Airport 115 South Robinson Street Tehachapi, CA 93561

Center for Biological Diversity Attn: Adam Lazar 351 California Street, #600 San Francisco, CA 94104 Desert Tortoise Preserve Committee 4067 Mission Inn Avenue Riverside, CA 92501 AT&T California OSP Engineering/ Right-of-Way 4901 Ashe Road Bakersfield, CA 93313

Kern Audubon Society Attn: Frank Bedard, Chairman 4124 Chardonnay Drive Bakersfield, CA 93306

Mojave Chamber of Commerce P.O. Box 935 Mojave, CA 93502

Center Race, Poverty & Environment 1999 Harrison Street – Suite 650 San Francisco, CA 94612 Defenders of Wildlife Kim Delfino, California Director 980 9th Street, Ste 1730 Sacramento, CA 95814 Anitra Kass Pacific Crest Trail Association 41860 Saint Annes Bay Drive Bermuda Dunes, CA 92203

California Farm Bureau 2300 River Plaza Drive, NRED Sacramento, CA 95833

Friant Water Users Authority 854 North Harvard Avenue Lindsay, CA 93247-1715 Sheppard Mullin Attn: Kendra Joy Casper 333 South Hope Street Los Angeles, CA 90071 Native American Heritage Preservation Council of Kern County Attn: Gene Albitre 3401 Aslin Street Bakersfield, CA 93312

Beth Boyst Pacific Crest Trail Program Manager 1323 Club Drive Vallejo, CA 94592

Southern California Edison 120 Woodlands Drive Wofford Heights, CA 93285 PG&E Co. Land Mgt Attn: Matt Coleman 1918 "H" Street Bakersfield, CA 93301

PG&E Co Land Projects 650 "O" Street, First Floor Fresno, CA 93760-0001 So. Cal Edison Planning Dept. 510 S. China Lake Blvd. Ridgecrest, CA 93555 Sierra Club/Kern Kaweah Chapter P.O. Box 3357 Bakersfield, CA 93385

Smart Growth - Tehachapi Valleys P.O. Box 1894 Tehachapi, CA 93581-1894 Southern California Gas Co Transportation Dept 9400 Oakdale Avenue Chatsworth, CA 91313-6511

Southern California Edison P.O. Box 410 Long Beach, CA 90801

So. Cal Edison Planning Dept. 421 West "J" Street Tehachapi, CA 93561 The Gorman Law Firm Attn: Matthew Gorman 1346 E. Walnut Street, Suite 220 Pasadena, CA 91106

So. Cal Edison Planning Dept. 25625 West Rye Canyon Valencia, CA 91355

Southern California Gas Co 35118 McMurtrey Avenue Bakersfield, CA 93308-9477 Santa Rosa Rancheria Ruben Barrios, Chairperson P.O. Box 8 Lemoore, CA 93245 Verizon California, Inc. Attn: Engineering Department 520 South China Lake Boulevard Ridgecrest, CA 93555

Chumash Council of Bakersfield Julio Quair 729 Texas Street Bakersfield, CA 93307 Tubatulabals of Kern County Attn: Robert Gomez, Chairperson P.O. Box 226 Lake Isabella, CA 93240 Kern Valley Indian Council Attn: Robert Robinson, Chairperson P.O. Box 401 Weldon, CA 93283

Kern Valley Indian Council Historic Preservation Office P.O. Box 401 Weldon, CA 93283 Audubon California Garry George Renewable Energy Director 4700 Griffin Ave Los Angeles, CA 90031

Tejon Indian Tribe Attn: Candice Garza 4941 David Road Bakersfield, CA 93307

Kitanemuk & Yowlumne Tejon Indians Attn: Chairperson 115 Radio Street Bakersfield, CA 93305 San Fernando Band of Mission Indians Attn: John Valenzuela, Chairperson P.O. Box 221838 Newhall, CA 91322 Tule River Indian Tribe Neal Peyron, Chairperson P.O. Box 589 Porterville, CA 93258 Bear Valley Community Services Dist 28999 South Lower Valley Road Tehachapi, CA 93561-6529

Carol Bender 13340 Smoke Creek Avenue Bakersfield, CA 93314-9025 Bellanave Corporation George Borba 11461 Taft Highway Bakersfield, CA 93311

Bear Valley Springs Assoc Environmental Control Committee 29541 Rolling Oak Drive Tehachapi, CA 93561

Country Oak Homeowners Assoc PO Box 1424 Tehachapi, CA 93581 Bolthouse Properties Attn: Brad DeBranch 2000 Oak Street, Suite 250 Bakersfield, CA 93301

Capitol Oil Corporation 3840 Watt Avenue, Bldg B Sacramento, CA 95821-2640 Center Race, Poverty & Environmental CA Rural Legal Assistance Foundation 1012 Jefferson Street Delano, CA 93215 Rosamond Skypark Attn: George Fischer 4000 Knox Avenue Rosamond, CA 93560

Clifford, Jenkins & Brown 1430 Truxtun Avenue, Suite 900 Bakersfield, CA 93301 Hurlbutt, Clevenger, Long, Vortmann & Rauber 615 South Atwood Street Visalia, CA 93277

Crimson Resource Management Attn: Kristine Boyer 5001 California Avenue, Suite 206 Bakersfield, CA 93309

Cummings Valley Protective Association P.O. Box 1020 Tehachapi, CA 93581 State Dept of Parks/Hungry Valley PO Box 1360 Lebec, CA 93243 Metro Water Dist. of So. Cal Ms. Rebecca De Leon Envir. Planning Team 700 N. Alameda Street, US3-230 Los Angeles, CA 90012

Kern River Parkway Committee PO Box 1861 Bakersfield, CA 93303 Kern River Valley Chamber of Commerce Attn: Katherine Evans P.O. Box 567 Lake Isabella, CA 93240 Tehachapi Resource Cons Dist. 321 West "C" Street Tehachapi, CA 93561-2011

LIUNA Attn: Danny Zaragoza 2201 "H" Street Bakersfield, CA 93301

Nature Conservancy West Reg Office 201 Mission Street, 4th Floor San Francisco, CA 94105 Tricor Energy, LLC 190 Newport Center Drive, Suite 100 Newport Beach, CA 92660

AE Corporation Planning Dept 901 Via Piemonte, 5th Floor Ontario, CA 91764 WZI, Inc. 1717 - 28th Street Bakersfield, CA 93301 Tulare Basin Wetlands Association Attn: Dennis Slater 5316 Muirfield Drive Bakersfield, CA 93306-9704

Bakersfield City Parks & Rec Dept 4101Truxtun Avenue Bakersfield, CA 93301 Buttonwillow Rec & Parks Dist P.O. Box 434 Buttonwillow, CA 93206-9320 Vintage Petroleum, LLC Attn: Teri Altenburger 10800 Stockdale Highway Bakersfield, CA 93311

Bear Mountain Rec & Parks Dist P.O. Box 658 Lamont, CA 93241 Shafter Rec & Parks Dist 700 East Tulare Avenue Shafter, CA 93263 Tehachapi Parks & Recreation Dist P.O. Box 373 Tehachapi, CA 93561

West Side Rec & Parks Dist P.O. Box 1406 Taft, CA 93268

State Dept of Public Utilities Commission 505 Van Ness Avenue, Rm 2003 San Francisco, CA 94102-3214

Northwest Kern Resource Cons Dist 5080 California Avenue, Suite 150 Bakersfield, CA 93309

So. San Joaquin Muni Utility Dist P.O. Box 279 Delano, CA 93216

Desert Lake Community Service District P.O. Box 567 Boron, CA 93516

Arvin Community Services Dist 309 Campus Drive Arvin, CA 93203

California City Public Works Dept 8190 California City Blvd. California City, CA 93505

Frazier Park Public Utility Dist P.O. Box 1512 Frazier Park, CA 93225

Rosamond Community Serv Dist 3179 - 35th Street West Rosamond, CA 93560

Enos Lane Public Utility Dist P.O. Box 22198 Bakersfield, CA 93390

Lake Isabella Community Serv Dist P.O. Box 647 Lake Isabella, CA 93240

Boron Community Service Dist P.O. Drawer B Boron, CA 93516

Inyokern Community Serv Dist P.O. Box 1418 Inyokern, CA 93527

Mojave Public Utility Dist 15844 "K" Street Mojave, CA 93501

East Niles Community Serv Dist P.O. Box 6038 Bakersfield, CA 93306

Lost Hills Utility Dist P.O. Box 249 Lost Hills, CA 93249

Stallion Springs Community Services Dist 28500 Stallion Springs Drive Tehachapi, CA 93561

Golden Hills Community Serv Dist P.O. Box 637 Tehachapi, CA 93581

Wasco Public Works Dept 801 - 18th Street Wasco, CA 93280

Quail Valley Water Dist 3200 21st Street, Ste 401 Bakersfield, CA 93301

Lamont Public Utility Dist 8624 Segrue Road Lamont, CA 93241

Shafter-Wasco Irrigation Dist P.O. Box 1168 Wasco, CA 93280-8068

P.O. Box 788

Bakersfield, CA 93302

Superior Mutual Water Co 19474 Enos Lane Bakersfield, CA 93312-9501 Indian Wells Valley Groundwater Authority 500 West Ridgecrest Boulevard Ridgecrest, CA 93555

Stockdale Mutual Water Co

Alta Sierra Mutual Water Co 10502 Sequoia Drive, No. 11 Wofford Heights, CA 93285 Semi Tropic Water Storage Dist P.O. Box Z Wasco, CA 93280

Rosedale-Rio Bravo Water Dist 849 Allen Road Bakersfield, CA 93314

Ashe Water Dist - Dept of Water Resources 4101 Truxtun Avenue Bakersfield, CA 93309

Aerial Acres Water System 18110 Avenue B North Edwards, CA 93523 Arvin-Edison Water Storage Dist P.O. Box 175 Arvin, CA 93203 Belridge Water Storage Dist 21908 Seventh Standard Road McKittrick, CA 93251

Tehachapi-Cummings Co Water Dist P.O. Box 326 Tehachapi, CA 93561

Bella Vista Water Co Attn: Gerald Hyneman P.O. Box 15309 Weldon, CA 93283

Brock Mutual Water Co 12001 Brockridge Court Bakersfield, CA 93309

Antelope Valley-E. Kern Water Agency 6500 West Avenue N. Palmdale, CA 93551

Bodfish Water Co P.O. Box 842 Lake Isabella, CA 93240 Tejon-Castaic Water Dist P.O. Box 1000 Lebec, CA 93243 Bakersfield City Water Resource Dept 1000 Buena Vista Road Bakersfield, CA 93311

Buttonwillow County Water Dist P.O. Box 874 Buttonwillow, CA 93206 California Water Service Co 3725 South "H" Street Bakersfield, CA 93304 Berrenda Mesa Water Dist 14823 Highway 33 Lost Hills, CA 93249-9734

Cawelo Water Dist 17207 Industrial Farm Road Bakersfield, CA 93308-9801 Edgemont Acres Water Co P.O. Box 966 North Edwards, CA 93523 Buena Vista Water Storage Dist P.O. Box 756 Buttonwillow, CA 93206

Edmonston Acres Muni Water Co 25465 Barbara Street Arvin, CA 93203 Friant Water Users Authority 854 North Harvard Avenue Lindsay, CA 93247-1715 Casa Loma Water Co 1016 Lomita Drive Bakersfield, CA 93307

Erskine Creek Water Co P.O. Box 656 Lake Isabella, CA 93240 West Kern Water Dist P.O. Box 1105 Taft, CA 93268-1105 Kern River Groundwater Sustainability Agency City Hall North 1600 Truxtun Avenue Bakersfield, CA 93301

Vaughn Water Co. 10014 Glenn Street Bakersfield, CA 93312 Greenfield County Water Dist 551 Taft Highway Bakersfield, CA 93307 Edmonston Acres Muni Water Co 25465 Barbara Street Arvin, CA 93203

Gosford Road Water Assoc 13958 Gosford Road Bakersfield, CA 93313 Kern Delta Water Dist 501 Taft Highway Bakersfield, CA 93307 Goose Lake Water Co 16232 Palm Avenue Bakersfield, CA 93314

California Regional Water Quality Control Board/Lahontan Region 15095 Amargosa Road - Bld 2, Suite 210 Victorville, CA 92392

Kern Water Bank Authority 1620 Mill Rock Way, Suite 500 Bakersfield, CA 93311

Wheeler Ridge-Maricopa Water Dist 12109 Highway 166 Bakersfield, CA 93313-9630 Kern-Tulare Water Dist 5001 California Avenue, Suite 102 Bakersfield, CA 93309-1692 La Hacienda Water Co, Inc. P.O. Box 60679 Bakersfield, CA 93386-0679 Indian Wells Valley Water Dist P.O. Box 1329 Ridgecrest, CA 93556

Lamont Storm Water Dist P.O. Box 543 Lamont, CA 93241 Los Angeles Dept of Water & Power 111 North Hope Street, Rm 1121 Los Angeles, CA 90012 Kern River Valley Water Co P.O. Box 1260 Lake Isabella, CA 93240

Davenport Mutual Water Assn P.O. Box 1503 Rosamond, CA 93560 Mountain Mesa Water Co 12707 Highway 178 Lake Isabella, CA 93240 Lake of Woods Mutual Water Co. 7025 Cuddy Valley Road Frazier Park, CA 93225

Mettler County Water Dist 1822 Steven Drive Bakersfield, CA 93313 North of the River Muni Water Dist P.O. Box 5638 Bakersfield, CA 93388-5638 Lebec County Water Dist P.O. Box 910 Lebec, CA 93243

North Kern Water Storage Dist P.O. Box 81435 Bakersfield, CA 93380-1435 Pinion Pines Mutual Water Co 1467 Tecuya Street Frazier Park, CA 93225 Lost Hills Water Dist 1405 Commercial Way, Suite 125 Bakersfield, CA 93309

Olcese Water Dist P.O. Box 60679 Bakersfield, CA 93386-0679

Riverkern Mutual Water Co P.O. Box 856 Kernville, CA 93238 North Edwards Water Dist 13001 Claymine Road North Edwards, CA 93523

Rand Communities Co Water Dist P.O. Box 198 Randsburg, CA 93554 Eastern Kern Resource Cons Dist 300 South Richmond Road Ridgecrest, CA 93555-4436 Oildale Mutual Water Co P.O. Box 5638 Bakersfield, CA 93388

Arvin Community Services Dist 309 Campus Drive Arvin, CA 93203 Midway School Dist P.O. Box 39 Fellows, CA 93224

Center on Race, Poverty, & Environment 5901 Christie Avenue, Suite 208 Emeryville, CA 94608

Kern Valley Resource Cons Dist P.O. Box 58 Weldon, CA 93283 Muroc Unified School Dist 17100 Foothill Avenue North Edwards, CA 93523 Antelope Valley Resource Cons Dist 44811 Date Avenue, #G Lancaster, CA 93534-3136

Lost Hills Union School Dist P.O. Box 158 Lost Hills, CA 93249 Richland-Lerdo Union School Dist 331 Shafter Avenue Shafter, CA 93263 Lerdo School Dist 331 Shafter Avenue Shafter, CA 93263 Mountain View School Dist 8201 Palm Avenue Lamont, CA 93241 Semi Tropic School Dist 25300 Highway 46 Wasco, CA 93280-9540 Mojave Unified School Dist 3500 Douglas Mojave, CA 93501

Pond Union School District 29585 Pond Road Wasco, CA 93280-9772 South Fork Union School Dist 5225 Kelso Valley Road Weldon, CA 93283 Norris School Dist 6940 Calloway Drive Bakersfield, CA 93312

Rosedale Union School Dist 2553 Old Farm Road Bakersfield, CA 93312 Taft City School Dist 820 North 6th Street Taft, CA 93268

Rio Bravo-Greeley Union School Dist 6521 Enos Lane Bakersfield, CA 93314

Sierra Sands Unified School Dist 113 Felspar Ridgecrest, CA 93555 Vineland School Dist. 8701 Weedpatch Highway Bakersfield, CA 93307 Shafter High School Dist 526 Mannel Avenue Shafter, CA 93263

Standard School Dist 1200 North Chester Avenue Oildale, CA 93308 Maricopa Unified School Dist 955 Stanislaus Street Maricopa, CA 93252 Southern Kern Unified School Dist P.O. Box CC Rosamond, CA 93560

Tehachapi Unified School Dist 300 S Robinson Street Tehachapi, CA 93561 Beardsley School Dist 1001 Roberts Lane Bakersfield, CA 93308 Taft Union High School Dist 701 7th Street Taft, CA 93268

Wasco Union Elementary School Dist 639 Broadway Wasco, CA 93280

Buttonwillow Union School Dist 42600 Highway 58 Buttonwillow, CA 93206 Wasco Union High School Dist P.O. Box 250 Wasco, CA 93280

Bakersfield City School Dist Education Center 1300 Baker Street Bakersfield, CA 93305

Delano Joint Union High School Dist 1720 Norwalk Street Delano, CA 93215-1456 Arvin High School 900 Varsity Street Arvin, CA 93203

Panama-Buena Vista School Dist 4200 Ashe Road Bakersfield, CA 93313 Edison School Dist P.O. Box 368 Edison, CA 93220-0368 Blake School Dist P.O. Box 53 Woody, CA 93287

West Kern Community College Dist Attn: Office of the President 29 Emmons Park Drive Taft, CA 93268

Fairfax Union School Dist 1501 South Fairfax Road Bakersfield, CA 93307

Caliente Union School Dist 12400 Caliente Creek Road Caliente, CA 93518 DiGiorgio School Dist Route 1, Box 34 Arvin, CA 93203 Greenfield Union School Dist Attn: Darrell Hawley, Director of Facilities 1624 Fairview Road Bakersfield, CA 93307

Delano Union School Dist. 1405 12th Avenue Delano, CA 93215

Elk Hills School Dist P.O. Box 129 Tupman, CA 93276 Kern Valley High School 3340 Erskine Creek Road Lake Isabella, CA 93240 El Tejon Unified School Dist P.O. Box 876 Lebec, CA 93243

General Shafter School Dist 1825 Shafter Road Bakersfield, CA 93313 Lamont School Dist 8201 Palm Avenue Lamont, CA 93241 Fruitvale School Dist. 7311 Rosedale Highway Bakersfield, CA 93308-5738

McFarland Unified School Dist 601 Second Street McFarland, CA 93250 U.S. Marine Corps Attn: Patrick Christman W. Regional Environmental Officer Building 1164/Box 555246 Camp Pendleton, CA 92055-5246

Kern Community College Dist 2100 Chester Avenue Bakersfield, CA 93301

Lakeside Union School Dist 14535 Old River Road Bakersfield, CA 93311 Terra-Gen Randy Hoyle, Sr. Vice Pres 11512 El Camino Real, Suite 370 San Diego, CA 92130 Kernville Union School Dist 3240 Erskine Creek Road Lake Isabella, CA 93240

U.S. Army Attn: Tim Kilgannon, Region 9 Office of Strategic Integration 721

19th Street, Room 427 Denver, CO 80202 Congentrix Sunshine, LLC Rick Neff 9405 Arrowpoint Blvd Charlotte, NC 28273

Maple School Dist 29161 Fresno Avenue Shafter, CA 93263

U.S. Navy

Attn: Steve Chung Regional Community & Liaison Officer 1220 Pacific Highway San Diego, CA 92132-5190 Wind Stream, LLC Albert Davies 1275 - 4th Street, No. 107 Santa Rosa, CA 95404 U.S. Army Attn: Philip Crosbie, Chief Strategic Plans, S3, NTC P.O. Box 10172 Fort Irwin, CA 92310

U.S. Air Force

Attn: David Bell/AFCEC CZPW Western Regional/Leg Branch 510 Hickam Avenue, Bld 250-A Travis AFD, CA 94535-2729

Steven Ng, Manager Renewal Dev 77 Beal Street, Room 5361 San Francisco, CA 94105 Buena Vista Resource Cons Dist P.O. Box 756 Buttonwillow, CA 93206

EDP Renewables Company North America, LLC 53 SW Yamhill Street Portland, OR 97204 Kelly Group Kate Kelly P.O. Box 868 Winters, CA 95694

Renewal Resources Group Holding Co. Rupal Patel 113 South La Brea Avenue, 3rd Floor Los Angeles, CA 90036

Bill Barnes, Dir of Asset Mgt AES Midwest Wind Gen P.O. Box 2190 Palm Springs, CA 92263-2190

Recurrent Energy Seth Israel 300 California Street, 8th Floor San Francisco, CA 92109 Fotowatio Renewable Ventures Attn: Sean Kiernan 44 Montgomery Street, Suite 2200 San Francisco, CA 94104 Iberdrola Renewables Michael Strickler, Sr Project Mgr 1125 NW Couch St, Ste 700, 7th Fl Portland. OR 97209

Robert Burgett 9261 - 60th Street, West Mojave, CA 93501 Terra-Gen Power, LLC Darren Kelly, Sr. Business Mgr 1095 Avenue of Americas, 25th Floor, Ste A New York, NY 10036-6797

Beyond Coal Campaign/Sierra Club Sarah K. Friedman 1417 Calumet Avenue Los Angeles, CA 90026 WM Bolthouse Attn: Troy Carrigton 7200 E. Brundage Lane Bakersfield, CA 93307 Iberdrola Renewables Wayne Mayes, Dir Tech Serv 1125 NW Couch St, Ste 700, 7th Fl Portland, OR 97209

Earth Justice, Research & Policy Attn: Adenike Adeyeye 50 California Street, Suite 500 San Francisco, CA 94111 Colliers International Attn: Stephen Haupt 10000 Stockdale Highway, Suite 102 Bakersfield, CA 93311 Tehachapi Area Assoc of Realtors Carol Lawhon, Assoc Exe 803 Tucker Road Tehachapi, CA 93561

Sierra Club Environmental Law Program Attn: Nathan Matthews 85 - 2nd Street, 2nd Floor San Francisco, CA 94105 Santa Barbara County Planning Attn: Gary Kaiser 123 E Anapamu Street, 3rd Fl Santa Barbara, CA 93101 Structure Cast Larry Turpin, Sales Mgr 8261 McCutchen Road Bakersfield, CA 93311

Law Office of Todd Cardiff 19010 First Avenue, Suite 219 San Diego, CA 92101 California Resources Corporation, LLC Attn: Holly Arnold 10800 Stockdale Highway Bakersfield, CA 93311 Ventura Co. Air Pollution Control Dist Attn: Tyler Harris 669 County Square Drive, 2nd Fl Ventura. CA 93003

Sierra Club of Los Angeles Attn: Dr. Tom Williams 4117 Barrett Road Los Angeles, CA 90032 City of Taft Attn: Dave Noerr P.O. Box 206 Taft, CA 93268 San Joaquin Valley Op & Maint Attn: Mark Dedon 3401 Crow Canyon Road San Ramon, CA 94583

SCS Engineers Attn: Jessica O'Brien 4900 California Avenue Bakersfield, CA 93307 California Air Resources Board Industrial Strategic Division Matthew Bohill, Chief P.O. Box 2815 Sacramento, CA 95812 Cal Environmental Protection Agency/ Dept of Toxic Substances Control, Reg 1 Attn: Dave Kereazis, Permit Div - CEQA 8800 Cal Center Drive, 2nd Floor. Sacramento, CA 95826

Moxley Int Attn: Larry Moxley 6208 Timber Creek Bakersfield, CA 93308 Kern County Taxpayers Association Attn: Michael Turnipseed 331 Truxtun Avenue Bakersfield, CA 93301 U.S. Bureau of Land Management Attn: Jeff Prude 3801 Pegasus Drive Bakersfield, CA 93309

Leadership Counsel for Justice & Accountability 1527 - 19th Street, Suite 212 Bakersfield, CA 93301

Jardin Comunitario Attn: Elosia and Arturo Fernandez 670 Ohanneson Avenue Shafter, CA 93263

U.S. Bureau of Land Management Attn: Jeff Prude 3801 Pegasus Drive Bakersfield, CA 93309

AECOM Attn: Sarah Esterton 999 Town and Country Road Orange, CA 92868 Jardin Comunitario Attn: Rodrigo Romo P.O. Box 795 Shafter, CA 93263 Wegis and Young Attn: Mike Young 12816 Johmani Drive Bakersfield, CA 93312 Jardin Comunitario Attn: Amalia Belecher 700 S Shafter Avenue, SP 73

Shafter, CA 93263

Aera Energy Attn: Willie Rivera 10000 Ming Avenue Bakersfield, CA 93311 Day Centery Murphy Attn: Tracy Hunckler 3620 American River Drive, Ste 205

Sacramento, CA 95864

ERM

Attn: Denise Toombs 1277 Treat Boulevard, Suite 500 Walnut Creek, CA 94597

Attn: Sara Acridge 2800 Cottage Way, RM W-1623 Sacramento, CA 95825

U.S. Bureau of Land Management

Jardin Comunitario Attn: Samuel Romo 654 Vasquez Avenue Shafter, CA 93263

Dee Jaspar and Associates, Inc. Attn: Dee Jaspar

2730 Unicorn Road, Suite A Bakersfield, CA 93308

W.M. Beaty & Assoc Attn: Boby Rynearson P.O. Box 990898 Redding, CA 96099-0898 Ramsgate Engineering Attn: Kerrie Roberts 2331 Cepheus Court Bakersfield, CA 93308

CIPA

Attn: Trent Rosenlibe 1200 Discovery Drive, Suite 100 Bakersfield, CA 93309

AERA Energy Attn: Janea Benton 10000 Ming Avenue Bakersfield, CA 93311 Holder Law Group Attn: Jason Holder 339 - 15th Street, Suite 202 Oakland, CA 94612

Leadership Counsel for Justice & Accountability 2210 San Joaquin Street Fresno, CA 93721

California Resources Corporation, LLC Attn: Bill Gillespie 10800 Stockdale Highway Bakersfield, CA 93311

Paul Hastings Attn: Michael Balster 55 Second Street, 24th Floor San Francisco, CA 94105

California Energy Commission Attn: David Hochschild 715 P Street Sacramento, CA 95814

Chevron, USA Attn: John Gruber 9525 Camino Media Bakersfield, CA 93311

IOPA Attn: Les Clark 4520 California Avenue, Suite 230 Bakersfield, CA 93309

Canary, LLC 7778 South Union Avenue Bakersfield, CA 93307

Earth Justice 50 California Street, Suite 500 San Francisco, CA 94111

WSPA Attn: Suzanne Noble 901 Tower Way, Suite 300 Bakersfield, CA 93309

Chevron, USA 9525 Camino Media Bakersfield, CA 93311 Exxon/Mobil Production Company Attn: Troy Tranquada 12000 Calle Real Goleta, CA 93117

California Resources Corporation, LLC Attn: Joe Ashley 10800 Stockdale Highway Bakersfield, CA 93311

EDF Renewable Energy Attn: Rick Miller 505 - 14th Street, Suite 1150 Oakland, CA 94612

Hathaway, LLC Attn: Chad Hathaway P.O. Box 81385 Bakersfield, CA 93380

E&B Natural Resources Management 1600 Norris Road Bakersfield, CA 93309

Halliburton Attn: Steve Pruett 34722 Seventh Standard Road Bakersfield, CA 93314

Macpherson Oil Company P.O. Box 5368 Bakersfield, CA 93388

GE Energy 13000 Jameson Road Tehachapi, CA 93561 Native American Heritage Commission 1550 Harbor Blvd., Suite 100 West Sacramento, CA 95691 Venoco, Inc. Attn: Ian Livett 6267 Carpentaria Avenue, Suite 100 Carpentaria, CA 93013

Hess Corporation 1675 Chester Avenue Bakersfield, CA 93301

Seneca Resources Corporation 2131 Mars Court Bakersfield, CA 93308 Mt Poso CoGen Company, LLC Attn: Paul Sorbet 100 Wilshire Boulevard, Suite 800 Santa Maria. CA 90401 Center for Biological Diversity Victoria Bogdan Tejeda 1212 Broadway, Suite 800 Oakland, CA 94612

Naftex Operating Company P.O. Box 308 Edison, CA 93220 Tricor Refining, LLC 1134 Manor Street Bakersfield, CA 93308

Vintage Production California 9600 Ming Avenue, Suite 300 Bakersfield, CA 93311

San Joaquin Refining 3129 Standard Street Bakersfield, CA 93308 Kern County Cattleman's Assoc. Attn: Austin Snedden 9501 West Lokern Road McKittrick, CA 93251

Kern Oil and Refining 7724 East Panama Lane Bakersfield, CA 93307

Kern County Farm Bureau Rachel Nettleton, Executive Director 1800 30th Street, Suite 390 Bakersfield, CA 93301

Sequoia Riverland Trust 427 South Garden Street Visalia, CA 93277 Western States Petroleum Association 1415 "L" Street, Suite 900 Sacramento, CA 95814

Kern Citizens for Energy 5001 California Avenue, Suite 211 Bakersfield, CA 93309 Greater Bakersfield Chamber of Commerce Janelle Capra, President & CEO 1725 Eye Street Bakersfield, CA 93301

Kern Citizens for Energy Attn: Tracy Leach P.O. Box 558 Bakersfield, CA 93302

Kern County Black Chamber Commerce P.O. Box 81171 Bakersfield, CA 93380

Greater Lamont Chamber of Commerce P.O. Box 593 Lamont, CA 93241 Kern County Hispanic Chamber of Commerce Attn: Jay Tamsi

1601 "H" Street, Suite 201A Bakersfield, CA 93301

Shafter Chamber of Commerce 336 Pacific Avenue Shafter, CA 93263 Wasco Chamber of Commerce 1280 Poplar Avenue Wasco, CA 93280 Arvin Chamber of Commerce P.O. Box 645 Arvin, CA 93203

Kern Citizens for Sustainable Govn't 1801 Oak Street Bakersfield, CA 93301 Kern Economic Development Corporation Attn: Richard Chapman 2700 "M" Street, Suite 200 Bakersfield, CA 93301

Delano Chamber of Commerce 931 High Street Delano, CA 93215

Grazing Advisory c/o Farm & Home Office 1031 South Mount Vernon Bakersfield, CA 93307 Kern County Board of Trade 1115 Truxtun Avenue, 5th Floor Bakersfield, CA 93301

Taft Chamber of Commerce 400 Kern Street Taft, CA 93268 Regional Water Quality Control Board Central Valley Region Attn: Mary Nichols 11020 Sun Center Drive, Suite 200 Rancho Cordova, CA 95670

Kern Ground Water Authority P.O. Box 20820 Bakersfield, CA 93390-0850 State Water Resources Control Board P.O. Box 100 Sacramento, CA 95812-0100

Wonderful Farms 6801 East Lerdo Highway Shafter, CA 93263 California State Geological Survey Attn: Steve Bohlan 801 K Street MS 12-30 Sacramento, CA 95814

Grimmway Farms P.O. Box 81498 Bakersfield, CA 93380

Braum Electric Attn: John Braum 300 East Belle Terrace Bakersfield, CA 93307 Sun Pacific Attn: Bob DiPiazza 1095 East Green Street Pasadena, CA 91106

Tejon Ranch P.O. Box 1000 Lebec, CA 93243

Ensign Attn: Larry Lorenz 7001 Charity Avenue Bakersfield, CA 93308 Earthjustice Attn: Liz Judge 50 California Street, Suite 500 San Francisco, CA 94111 Sunview Cold Storage Attn: Marko Zaninovich 31381 Pond Road, Suite 4 McFarland, CA 93250

PCL Industrial Services 1500 Union Avenue Bakersfield, CA 93307 Braum Electric Attn: Kevin Blakenship 301 East Belle Terrace Bakersfield, CA 93307

Baker Hughes 3901 Fanucchi Way Shafter, CA 93263

Sturgeon Services Int'l 3511 Gilmore Avenue Bakersfield, CA 93308 Key Energy Services, Inc. 5080 California Avenue Bakersfield, CA 93309

William L. Trivitt 4509 Devlin Court Bakersfield, CA 93311

Weatherford Completions Attn: Gregg Hurst 5060 California Avenue, Suite 1150 Bakersfield, CA 93309 PLCL Plus Int'l, Inc. Attn: Bill Scroggins 12418-B Rosedale Highway Bakersfield, CA 93312

Nabors Completion & Production 3651 Pegasus Drive, Suite 101 Bakersfield, CA 93308

Harlan Chappelle Alta Mesa Holdings, LP 15021 Katy Freeway, Suite 400 Houston, TX 77094 Sturgeon Services Int'l Attn: Paul Sturgeon 3511 Gilmore Avenue Bakersfield, CA 93308

Schlumberger Oilfield Services 2157 Mohawk Street Bakersfield, CA 93308

Robert McJilton Axis Petroleum Company 2420 East 28th Street, Suite 5 Signal Hill, CA 90755

Alan Adler ABA Energy Corporation 7612 Meany Avenue Bakersfield, CA 93308

Total Western 2811 Fruitvale Avenue Bakersfield, CA 93308

Bellaire Oil Company Carl Dean 5299 DTC Boulevard, Suite 1300 Greenwood Village, CO 80111 Amrich Energy, Inc. Amiel David 5315 FM 1960 Road West #B132 Houston, TX 77069

Charles Albright 729 W. 16th Street, #B8 Costa Mesa, CA 92627 Robert Ferguson Bob Ferguson - Independent 30448 Rancho Viejo Road, Suite 172 San Juan Capistrano, CA 92675 B&H Energy Partners, LLC Bruce Berwager 335 N. Sierra Vista Road Santa Barbara, CA 93108 Armstrong Petroleum Corporation Casey Armstrong P.O. Box 1547 Newport Beach, CA 92659

Brea Canon Oil Company Rey Javier 23903 South Normandie Harbor City, CA 90710

BFLP (Bentley Family L.P.) Clifton Simonson 1746-F S. Victoria Avenue, #382 Ventura, CA 93003 Bayswater Exploration & Product, LLC Kevin Kane 730 17th Street, Suite 610 Denver, CO 80202

Bud's Oil Company, Inc. Theresa Mitchell P.O. Box 413 Edison, CA 93220 Bodog Resources, LLC Tom Gladney 1835 Riada Drive New Braunfels, TX 78132 BNK Petroleum, Inc. Wolf Regener 760 Paseo Camarillo, Suite 350 Camarillo, CA 93010

Robert Hodges Cal E.D.I., Inc. 2200 Pacific Coast Highway, #302 Hermosa Beach, CA 90254 Rick Niemann Bridgemark Corporation 17671 Irvine Boulevard, Suite 217 Tustin, CA 92780 George Brayton Brayton-Hodges Petroleum P.O. Box 3751 Seal Beach, CA 90740

Andrew Prestridge Cascade Resources, LLC 290 Maple Court, Suite 290 Ventura, CA 93003 James Morrison C&M Oil Company & Investments, LLC P.O. Box 2427 Bakersfield, CA 93303

Bruce Holmes Brittany Oil Co. 23556 Highway 166 Maricopa, CA 93252

Anthony Rausin Cimarron Oil, LLC 9251 Brunello Court Bakersfield, CA 93314 Ted Lamare California Petroleum Holdings, Inc. 506 Santa Monica Boulevard, Suite 218 Santa Monica, CA 90401 Jeanne Case C. Case Company, Inc. 7010 West Cerini Avenue Riverdale, CA 93656

Jeff Collier City of Whittier 13230 Penn Street Whittier, CA 90602

Randall Howard Central Resources, Inc. 1775 Sherman Street, #2600 Denver, CO 80203 Stephen Brooks Capitol Oil Corporation 3840 Watt Avenue, Building B Sacramento, CA 95821

Sherwin Yoelin Columbine Associates 808 Dolphin Circle Encinitas, CA 92024 Robert Sterling Cirque Resources. LP 475 17th Street, Suite 1600 Denver, CO 60202

Mark Plummer Chestnut Petroleum, Inc. 2201 N. Central Expressway, Suite 240 Richardson, TX 75080

Bruce Webster Concordia Resources, Inc. 400 Capitol Mall, Suite 900 Sacramento, CA 95814 Mel Riggs Clayton Williams Energy, Inc. 6 Desta Drive, Suite 6500 Midland, TX 79705 Phil McPherson Citadel Exploration (COIL) 417 31st Street, Unit A Newport Beach, CA 92663

Wayne Estill Drilling Exploration & Operating Co. 30423 Canwood Street, #107 Agoura Hills, CA 91301

Stephen Snow Commander Oil Co., Ltd. 28212 Kelly Johnson Pkwy, #195 Valencia, CA 91355

Julie Blake CMO, Inc. 5001 California Avenue, Suite 105 Bakersfield, CA 93309 Ty Stillman EOG Resources, Inc. 600 - 17th Street, Suite 1100 N Denver. CO 80202

Michael Decker Gasco Energy, Inc. 7979 E. Tufts Avenue, Suite 1150

Richard Field Golden Gate Oil, LLC 2370 Skyway Drive, Suite 101 Santa Maria, CA 93455

Denver, CO 80237

Berry Corporation 11117 River Run Blvd. Bakersfield, CA 93311

David Herley Herley Kelley Company P.O. Box 7397 Long Beach, CA 90807

Fred Holmes Holmes Western Oil Corporation 4300 Midway Road Taft, CA 93268

John Whisler Incremental Oil and Gas, LLC 600 - 17th Street, Suite 2625-S Denver, CO 80202

Jim Kellogg K.M.T. Oil Company P.O. Box 386 Sun City, CA 92586

Bob Shore Kern River Holdings, Inc. 7700 Downing Street Bakersfield, CA 93308

Chris Garner Long Beach Gas & Oil 211 East Ocean Boulevard, Suite 500 Long Beach, CA 90802 Bob Cree Cree Oil Limited 3250 Cherry Avenue Long Beach, CA 90807

Jim Hutchings E&T, Limited Liability Company 21520-G Yorba Linda Boulevard, #554 Yorba Linda, CA 92887

Phillip Sorbet ERG Resources, LLC 333 Clay Street, Suite 4400 Houston, TX 77002

Rusty Risi General Production Service, Inc. P.O. Box 344 Taft, CA 93268

C.E. Olsen H.T. Olsen Oil & Gas P.O. Box 579 Paso Robles, CA 93446

Darren Katic Hawker Energy 326 S. PPCH, Suite 102 Redondo Beach, CA 90277

Joel Noyes Hess Corporation 1501 McKinney Street Houston, TX 77010

Howard Caywood Howard E. Caywood, Inc. 500 Hilliard Street Taft, CA 93268

Dave Jones Island Energy Partners, LLC 5451 South Durango Drive, Suite 110 Las Vegas, NV 89113

Donald Kelly Kelpetro Operating, Inc. P.O. Box 17831 Reno, NV 89511 Terry Budden Compass Global Resources P.O. Box 2858 Carmel, CA 93921

Gary Buntmann Crimson Resources Management 410 Seventeenth Street, #1010 Denver, CO 80202

Jerome Magee Emjayco, L.P. 3189 Danville Boulevard, Suite 240 Alamo, CA 94507

Richard Setser Ferguson Resources, Inc. P.O. Box 2508 Bakersfield, CA 93303

Robert Lee George Kahn Operating Company 25 Fifteenth Place, #601 Long Beach, CA 90802

Bennett Yannkowitz Harmon International Petroleum, LLC P.O. Box 5778 Beverly Hills, CA 90209

Renick Sampson Hellman Properties, LLC P.O. Box 2398 Seal Beach, CA 90407

Bruce Holmes Holmes Oil Company 24115 Western Minerals Road, POB 219 Maricopa, CA 93252

Brian DeWitt Hoyt Energy, LLC 4520 California Avenue, Suite 310 Bakersfield, CA 93309

Rob Graner J. B. Graner Oil Company 3377 California Avenue Long Beach, CA 90755 Terry English Mission Oil Company P.O. Box 81566 Bakersfield, CA 93380

Ernest Filippi Modus, Inc. P.O. Box 1809 Porterville, CA 93258

Alberto Vasquez Optima Conservation Resources 13089 Peyton Drive, #C420 Chino Hills, CA 91709

Bruce Johnston Pacific Operators Offshore, Inc. P.O. Box 5565 Oxnard, CA 93031

Blake Davenport Peak Operator LLC 300 Esplanade Drive, Suite 1810 Oxnard, CA 93036

Joe Rose Petro Resources 1730 Art Street Bakersfield, CA 93312

Rodger Hunt Power Run, LLC P.O. Box 3087 Redondo Beach, CA 90277

Wolf Regener R & R Resources, LLC 760 Paseo Camarillo, Suite 350 Camarillo, CA 93010

Ken Teague Rock Creek Oil, LLC 26000 Commercenter Drive Lake Forest, CA 92630

Louis Witte Salt Creek Oil, LLC 4521 Witte Street Bakersfield, CA 93308 Richard Langdon KMD Operating Company, LLC 2170 Buckthorne Place, Suite 240 Tomball, TX 77380

Gregg Kozlowski MAKOIL, Inc. 25371 Commercentre Drive, Suite 120 Lake Forest, CA 92630

Dick Mitchell Mitchell-Grossu Oil Company 5375 E. 2nd Street, Suite 200 Long Beach, CA 90803

Joe Sill O'Brien-Sill 1508 18th Street, Suite 320 Bakersfield, CA 93301

CE Peter Allen P & M Oil 2109 Gundry Avenue Signal Hill, CA 90755

Vladimir Katic Pacific States Energy, LLC 1500 Rosecrans Avenue, Suite 500 Manhattan Beach, CA 90266

Karen Wicke Pearson-Sibert Oil Company 2304 Huntington Drive, #200 San Marino, CA 91108

Kenneth Hunter PetroRock, LLC 4700 Stockdale Highway, Suite 120 Bakersfield, CA 93309

Mark Choury PRE Resources, LLC 1888 Sherman Street, Suite 200 Denver, CO 80203

Karthik Revana Reef Ridge Energy Company LLC 17418 Ridge Top Drive Houston, TX 77090 Ken Hudson Kern Bluff Resources, LLC PO Box 3262 La Jolla, CA 92038

Ron Bowman LBTH, Inc. 5574 B Everglades Street Ventura, CA 93003

Richard Mertz Mertz, Mr. Richard S. P.O. Box 50250 Eugene, OR 97405

J.M. Kerr MKCA, LLC 901 Tower Way, Suite 302 Bakersfield, CA 93309

Douglas Off Ojai Oil Company 400 W. Ventura Boulevard, Suite 100 Camarillo, CA 93010

Daniel Finley Pacific Operating Company P.O. Box 967 Houston, TX 77001

Steven Coombs Patriot Resources LLC 1565 Las Canoas Road Santa Barbara, CA 93105

Jeff Williams Petro Capital Resources, LLC 3 600 Pegasus Dr., Unit 6 Bakersfield, CA 93308

Peter Dinkelspiel Pioneer Midway Oil Company 29 Tarry Lane Orinda, CA 94563

John Alexander Pyramid Oil Company P.O. Box 832 Bakersfield, CA 93302 LP Brown, III Shale Energy International 1070-B West Causeway Approach Mandeville, LA 70471

Ron Surgener S & S Oil Company 1406 N. Chester Avenue Bakersfield, CA 93308 H.L. Evans Ridgeway Corporation 6500 Meadowglade Moorpark, CA 93021

Gregg Kozlowski Stone Cabin Resources, LLC 25371 Commercentre Drive, Suite 120 Lake Forest, CA 92630 Renick Sampson Sampson Operators 301 Ultimo Avenue Long Beach, CA 90814 Roger Hartley Sacramento Energy, Inc. P.O. Box 2551 Bakersfield, CA 93303

John McKeown Synergy Oil & Gas 6433 E. 2nd Street Long Beach, CA 90803 Alan Rimel Sojitz Energy Venture, Inc. 2000 W Sam Houston Park So, Ste 1450 Houston, TX 77042 Tim Smale Sequoia Exploration, Inc. 7208 St. Andrews Drive Bakersfield, CA 93309

George Witter Temblor Petroleum Company LLC 5201 California Avenue, Suite 340 Bakersfield, CA 93309

Brad DeWitt Summit Energy, LLC 4520 California Avenue, Suite 310 Bakersfield, CA 93309 Pilsbury Winthrop Shaw Pittman LLP Attn: Norman F. Carlin, Blaine I. Green Four Embarcadero Center, 22nd Floor San Francisco, CA 94111

Robert Richardson Towne Exploration Company 5949 Sherry Lane, Suite 1610 Dallas, TX 75255 John Moran Tamarack Oil and Gas LLC 1401 Commercial Way, Suite 100 Bakersfield, CA 93309 David Suek Stephens Production Co - Rockies Div 1825 Lawrence Street, Suite 300 Denver, CO 80202

Richard Woodall Virginia Oil & Land Company P.O. Box 82515 Bakersfield, CA 93380

Deborah Sycamore TGC Resources LLC 770 L Street, Suite 932 Sacramento, CA 95814 Warren Treacher Sun Mountain Oil & Gas 438 Encina Avenue Davis, CA 95616

Daniel Franchi Watt Mineral Resources 2716 Ocean Park Boulevard, Suite 2025 Santa Monica, CA 90405 William Trumbull Trumbull Oil Properties LLC 333 Tigertail Road Los Angeles, CA 90049 Harry Barnum TEG Oil & Gas USA, Inc. 21 S. California Street, Suite 305 Ventura, CA 93001

Joseph Grigg American Energy Operations, Inc. 550 N. Brand Boulevard, #1960 Glendale, CA 91203 Kerry Zemp Vista Energy, LLC 1520 Las Canoas Road Santa Barbara, CA 93105 Rob Thompson Thompson Energy Resources, LLC 28331 Las Cabos Laguna Niguel, CA 92677

Gregory Brown Breitburn Energy 515 S. Flower Street, 48th Floor Los Angeles, CA 90071 Steven Marshall Western Energy Production P.O. Box 7068 Rancho Santa Fe, CA 92067 Tim Smale U.S. Oil & Gas 7208 St. Andrews Drive Bakersfield, CA 93309

Chris Hall Drilling & Production Co. P.O. Box 4120 Torrance, CA 90510 Bruce Conway B.E. Conway Energy, Inc. P.O. Box 2050 Orcutt, CA 93457

Robert Dowell Warren Exploration and Production 100 Oceangate, Suite 950 Long Beach, CA 90802 Donald Macpherson Macpherson Energy Corporation 100 Wilshire Boulevard, Suite 800 Santa Monica, CA 90401 Frank Komin California Resources Corporation 111 W. Ocean Boulevard, Suite 800 Long Beach, CA 90802 Caltrans – Planning South Branch Attn: Alec Kimel 1352 West Olive Ave P.O. Box 12616 Fresno, CA 93778

Naftex Operating Company 1900 Avenue of the Stars, Suite 2450 Los Angeles, CA 90067 Stephen Layton E & B Natural Resources Management 1600 Norris Road Bakersfield, CA 93308

Dave Cosgrove Beta Offshore 111 W. Ocean Boulevard, Suite 1240 Long Beach, CA 90802

Ramon Elias Santa Maria Energy 2811 Airpark Drive Santa Maria, CA 93455 JB Energy Partners Andrew Bremner P.O. Box 82515 Bakersfield, CA 93308 Jeff Cooper Cooper & Brain, Inc. P.O. Box 1177 Wilmington, CA 90748

Bill Buss The Termo Company 3275 Cherry Avenue Long Beach, CA 90807 Jeff Smith Maranatha Petroleum, Inc. 1601 "H" Street, Suite 200 Bakersfield, CA 93301 Rod Eson Foothill Energy LLC P.O. Box 131512 Spring, TX 77393

Kenneth Hunter Vaquero Energy, Inc. P.O. Box 13550 Bakersfield, CA 93389 Marc Traut Renaissance Petroleum, LLC P.O. Box 20456 Bakersfield, CA 93390

Brad Califf Longbow, LLC 1701 Westwind, Suite 126 Bakersfield, CA 93301

Wegis and Young Attn: Greg Wegis 12816 Jomani Dr. Bakersfield CA 93312

Seneca Resources Corp. 1201 Louisiana Street, Suite 400 Houston, TX 77002 Johnny Jordan Matrix Oil Corporation 104 W. Anapamu, Suite C Santa Barbara, CA 93101

California Department of Parks and Recreation 1416 9th Street Sacramento, CA 95814

Charles Comfort TRC Operating Company, Inc. P.O. Box 227 Taft, CA 93268 Mike Kranyak San Joaquin Facilities Management 4520 California Avenue, Suite 300 Bakersfield, CA 93308

California Environmental Protection Agency 1001 I Street P.O Box 2815 Sacramento, CA 95812-2815

Larry Huskins Venoco, Inc. 370 17th Street, Suite 3260 Denver, CO 80202

Craig Barto Signal Hill Petroleum 2633 Cherry Avenue Signal Hill, CA 90755

California Director of Government Affairs Attn: Bill Allayaud 910 K Street, Suite 300 Sacramento, CA 95814 US Army Corps of Engineers Sacramento District Attn.: Tambour Eller 1325 J Street Sacramento, CA 95814-2922

Stanford Eschner Trio Petroleum LLC 5401 Business Park South, Suite 115 Bakersfield, CA 93309

Earthworks Oil and Gas Accountability Project Attn: Jhon Arbelaez 2150 Allston Way, Suite 460 Berkley, CA 94704 California Native American Heritage Commission Capitol Mall, Room 364 Sacramento, CA 95814 Eric Miller South Valley Farms 15443 Beech Avenue Wasco, CA 93280 Office of Planning and Research State Clearinghouse and Planning Unit Attn: Scott Morgan 1400 10th Street P.O. Box 3044 Sacramento, CA 95812

South Coast Air Quality Management District 21865 Copley Drive Diamond Bar, CA 91675 California Natural Resources Agency Secretary Wade Crowfoot 1416 Ninth Street, Suite 1311 Sacramento, CA 95814

Los Padres Forest Watch Attn: Jeff Kuyper P.O. Box 831 Santa Barbara, CA 93102 Nossaman LLP Attn: Gregory W. Sanders 18101 Von Karman Ave, Suite 1800 Irvine, CA 92612

State Department of Water Resources P.O Box 942836 Sacramento, CA 94236-001

Kern County Water Agency James M. Beck, General Manager P.O. Box 58 Bakersfield, CA 93302-0058

Kern County Water Agency 3200 Rio Miranda Dr. Bakersfield, CA 93308 Central Valley Flood Management Planning 3310 El Camino Ave, Rm 151 Sacramento, CA 95821

Bakersfield Association of Realtors Ronda Newport, President 2300 Bahamas Drive Bakersfield, CA 93309 Association of Irritated Residents Attn: Tom Frantz 29389 Fresno Ave Shafter, CA 93263 Natural Resources Defense Council Attn: David Pettit, Senior Attorney 1314 Second Street Santa Monica, CA 90401

Holland & Knight LLP Attn: Jennifer Hernandez, Charles L. Coleman, Daniel Golub 50 California Street, Ste 2800 San Francisco, CA 94611

Manatt, Phelps & Phillips LLP Attn: Craig A. Moyer 695 Towne Center Drive, 14th Floor Costa Mesa, CA 92626

Christian Marsh Downey Brand LLP 455 Market Street, Suite 1500 San Francisco, CA 94105

Hanna & Morton LLP Attn: Edward Renwick 444 South Flower Street, Ste 2530 Los Angeles, CA 90071 Shute, Mihaly & Weinburg LLP Attn: Rachel B. Hooper, Heather Minner 396 Hayes Street San Francisco, CA 94102 Center for Biological Diversity Attn: Hollin N. Kretzmann 1212 Broadway, Ste 800 Oakland, CA 94612

Center Race, Poverty, & Environment Kayla Karimi, Staff Attorney 1012 Jefferson Street Delano, CA 93215 Earthjustice Attn: Byron Jia-Boa, Chan Colin O'Brien 50 California Street, Suite 500 San Francisco, CA 94111 Natural Resources Defense Council Attn: Mary K. Umekubo 111 Sutter Street, 21st Floor San Francisco, CA 94104

Natural Resources Defense Council Attn: Margaret T. Hsieh 40 West 20th Street, 11th Floor New York, NY 10011 Sierra Club Attn: Elizabeth F. Benson 2101 Webster Street, Ste 1300 Oakland, CA 94612 Kern Economic Development Corp Tamara Baker, Investor Relations 2700 M Street, Suite 200 Bakersfield, CA 93301

Kern River Watermaster P.O. Box 81435 Bakersfield, CA 93380-1435 Leland Bell Farms, Inc. David Bell 1499 East Los Angeles St Shafter, CA 93263 Kern Inyo Mono Building Trades Council John Spaulding 200 W Jeffrey St Bakersfield, CA 93305

State Water Resources Control Board John Borkovich, P.G., Groundwater P.O. Box 100 Sacramento, CA 95812-0100 Plains All American Joanne Pruitt, Director 333 Clay Street, Ste. 1200 Houston, TX 77002 Plains All American Pipeline James Buchanan, Sr. Environmental Reg 333 Clay Street, Suite 1600 Houston, TX 77002 SCS Engineers Nathan Eady and Dianna Beck 2370 Skyway Drive, Suite 101 Santa Maria CA 93455 Plains All American Pipeline Steve Greig, Director Government Affairs 5951 Encina Rd., Suite 100 Goleta CA 93110

Home Builders Association of Kern County P.O. Box 21118 Bakersfield, CA 93390

Five America North Combustion Peter Decker 3232 Rio Mirada, Suite C4 Bakersfield, CA 93308 North Kern Water Storage District Richard Diamond, General Manager P.O. Box 81435 Bakersfield, CA 93380-1435

Kern County Superintendent of Schools 1300 17th Street - City Centre Bakersfield, CA 93301-4533

National Association of Royalty Owners Edward S. Hazard, President 179 Niblick Road, #418 Paso Robles, CA 93446-4845 Natural Resource Defense Council Guilia C. S. Good Stephani 111 Sutter St., 20th Floor San Francisco, CA 94104 Earthjustice Yana Garcia 50 California St., Suite 500 San Francisco, CA 94111

San Joaquin Valley Air Pollution Control Dist. Arnaud Marjollet, Director 34946 Flyover Court Bakersfield, CA 93308-9725 California Department of Transportation District 6 Alec Kimmel, Associate Planner 1352 W. Olive Avenue Fresno, CA 93778-2616

Wonderful Orchards Joseph C. MacIlvaine, President 6801 East Lerdo Highway Shafter, CA 93263

Clean Water and Air Matter (CWAM) 12430 Backdrop Court Bakersfield, CA 93306 South Valley Farms Eric Miller, General Manager 15443 Beech Avenue Wasco, CA 93280 Sierra Club Kern-Kaweah Chapter Babak Naficy, Attorney 1504 Marsh St. San Luis Obispo, CA 93401

CA Department of Fish & Wildlife Central Region Julie Vance, Acting Regional Manager 1234 East Shaw Avenue Fresno, CA 93710

LiUNA 2005 W. Pico Boulevard Los Angeles, CA 90006 Center Race, Poverty & Environment Sofia Parino, Senior Attorney 1012 Jefferson Street Delano, CA 93215

D.S. Schroeder OST 11911 Sandy River Ct. Bakersfield, CA 93311 Vaquero Wyatt Shipley, Operations Manager 15545 Hermosa Road Bakersfield, CA 93309 Sequoia Riverland Trust Adam Livingston, 427 South Garden Street Visalia, CA 93277

Carolyn Lozo
Oil and Gas GHG Mitigation Branch
Industrial Strategies Division
P.O. Box 2815
Sacramento, CA 95812

Janet Stockton, 18050 Johnson Rd. Bakersfield, CA 93314 City of Bakersfield Mayor Karen Goh 1501 Truxtun Avenue Bakersfield, CA 93301

Audubon California Garry George Renewable Energy Director 4700 Griffin Ave Los Angeles, CA 90031

Committee for a Better Arvin 1241 Bear Mountain Blvd Arvin, CA 93203 Committee for a Better Shafter 209 Golden West Ave Shafter, CA 93263

North of the River Parks & Rec Dist 405 Galaxy Avenue Bakersfield, CA 93308 Livermore Lab Foundation c/o UC Office of Institutional Advancement 1111 Franklin Street Oakland, CA 94607

Notice of Completion & Env	ironmental Documer	nt Transmitta	al	SCH#_2	2013081079
Mail to: State Clearinghouse, P. O.	Box 3044, Sacramento, Ca	A 95812-3044 (9	16) 445-0613		_
For Hand Delivery/Street Address:	1400 Tenth Street, Sacram	ento, CA 95814			
Project Title: SSREIR for Revisions t	to Title 19 – Kern County Zor	ning Ordinance (20)24) focused on oi	l and gas local	nermitting
Lead Agency: Kern County Planning a			Contact Person:		
Mailing Address: 2700 "M" Street Su			Phone: (661)		
		ip: 93301	County: Kern		
-		·	<u> </u>		
Project Legation: County: Vern		City/Nearest Con	nmunity: Multiple		
Cross Streets: N/A					Zip Code: Multiple
Lat. / Long.: N/A			Total Acres: App	orox 2.3 million	sq acres
Assessor's Parcel No.: Multiple	Se	ection: Multiple	Twp.: Multiple	Range: Mul	tiple Base:
Within 2 Miles: State Hwy #: 99, 58	8, 43, 46, 119, 223, 204, <u>3</u> 3 V	Vaterways: Kern	River		
Airports: Multiple	<u> </u>	Railways: <u>Multipl</u>	le		
Schools: Multiple					
Schools. Wultiple					
Document Type:					
CEQA: NOP	☐ Draft EIR	NEPA:	☐ NOI	Other:	☐ Joint Document
Early Cons	Supplement/Subsequent l	EIR	☐ EA		Final Document
☐ Neg Dec ☐ Mit Neg Dec	(Prior SCH No.) Other		☐ Draft EIS ☐ FONSI		Other
Will rieg Dec		_	TONSI		
Local Action Type:					
General Plan Update	☐ Specific Plan	☐ Rezo₁	ne		Annexation
General Plan Amendment	Master Plan	Prezo			Redevelopment
General Plan Element	☐ Planned Unit Developme ☐ Site Plan			siam ata)	Coastal Permit
Community Plan	Site Pian	Land	Division (Subdivis	sion, etc.)	☑ Other: Zoning Ordinance
Development Type:					
Residential: Units Acre	•\$	☐ Water Fa	acilities: Type		MGD
<u> </u>	es Employees	Transpor			
= - · · · · · · · · · ·	es Employees		Mineral		
☐ Industrial: Sq.ft Acre ☐ Educational		Power:	Type reatment: Type		MW MGD
<u> </u>		Hazardo	us Waste: Type		MOD
		Other: O	il and Gas Explora		ection
Project Issues Discussed in Document					
	Piscal	☐ Recreation/Pa	ırks	☐ Veg	etation
Agricultural Land	Flood Plain/Flooding	☐ Schools/Univ		☐ Wat	er Quality
☐ Air Quality ☐ F	Forest Land/Fire Hazard	Septic System			er Supply/Groundwater
_ =	Geologic/Seismic	Sewer Capaci			land/Riparian
	Minerals Voise	Solid Waste	Compaction/Gradin		wth Inducing
	opulation/Housing Balance	Toxic/Hazard	ous		d Use
Economic/Jobs P	Public Services/Facilities	☐ Traffic/Circul	ation	☐ Cun	nulative Effects

Present Land Use / Zoning / Map Code Designations: Developed and undeveloped land in Kern County. Current Zoning Classifications and General Map Code Designations to remain the same.

Project Description: The proposed project is the preparation of Second Supplemental Recirculated EIR (SSREIR) for reconsideration of Revisions to Title 19 of the Kern County Zoning Ordinance (2020 A) for local permitting for oil and gas focused on Chapter 19.98 (Oil and Gas Production). On November 9, 2015, the Kern County Board of Supervisors approved amendments to Title 19 of the Kern County Zoning Ordinance, Chapter 19.98 (Oil and Gas Production) and related sections of the Kern County Zoning Ordinance to address oil and gas exploration and operation activities within the

proposed project area in greater detail. The Board of Supervisors also certified an Environmental Impact Report (EIR) analyzing the impacts of the amendments, and the implementation of future oil and gas development activities expected to be undertaken pursuant to the amended Ordinance in accordance with the California Environmental Quality Act (CEQA). In response to continued litigation, the Board of Supervisors certified on March 8, 2021, a Final Supplemental Recirculated Environmental Impact Report (SREIR) and adopted a Revised Ordinance. Various parties sued to challenge the decision and on March 7, 2024, the Appellate Court issued a second opinion directing the County to continue to suspend permitting under the ordinance and to correct three CEQA violations... before certifying the revised environmental impact report as complete and approving such an ordinance. The purpose of this SSREIR is to provid analysis to address the CEQA issues found by the Appellate Court decision and provide compliance for CEQA for the reconsideration by the Planning Commission and Board of Supervisors of the Zoning Ordinance revisions focused on oil and gas local permitting.

Reviewing Agencies Checklist Lead Agencies may recommend State Clearinghouse distribution by marking agencies below with and "X". If you have already sent your document to the agency, please denote that with an "S". __S__ Air Resources Board _____ Office of Emergency Services Boating & Waterways, Department of S Office of Historic Preservation ____ California Highway Patrol Office of Public-School Construction S CalFire X Parks & Recreation Pesticide Regulation, Department of S Caltrans District # 6 S Caltrans Division of Aeronautics Public Utilities Commission ____ Caltrans Planning (Headquarters) S Regional WQCB # Central Central Valley Flood Protection Board X Resources Agency Coachella Valley Mountains Conservancy S.F. Bay Conservation & Development Commission Coastal Commission San Gabriel & Lower L.A. Rivers and Mtns Conservancy Colorado River Board ____ San Joaquin River Conservancy S Conservation, Department of Santa Monica Mountains Conservancy ____ Corrections, Department of S State Lands Commission ____ Delta Protection Commission _____ SWRCB: Clean Water Grants Education, Department of S SWRCB: Water Quality S Energy Commission SWRCB: Water Rights S Fish & Game Region # Fresno Tahoe Regional Planning Agency S Toxic Substances Control, Department of S Food & Agriculture, Department of ____ General Services, Department of S Water Resources, Department of _____ Health Services, Department of Housing & Community Development ____ Other ____ S Integrated Waste Management Board ____ Other ____ S Native American Heritage Commission -----Local Public Review Period (to be filled in by lead agency) Starting Date March 22, 2024 Ending Date April 22, 2024 ______ Lead Agency (Complete if applicable): Consulting Firm: _____ Applicant: _____

Keith Alvidrez, Planner II

Authority cited: Section 21083, Public Resources Code. Reference: Section 21161, Public Resources Code.

Contact: _____ Phone ____

NOTICE OF PREPARATION

Second Supplemental Recirculated Environmental Impact Report (SSREIR) for Revisions to Title 19- Kern County Zoning Ordinance (2024) focused on oil and gas local permitting

(SCH# 2013081079)

Requested by: Western States Petroleum Association California Independent Petroleum Association

LEAD AGENCY:



Kern County Planning and Natural Resources Department 2700 M Street, Suite 100 Bakersfield, CA 93301-2370

> Contact: Keith Alvidrez, Staff Planner (661) 862-5015 AlvidrezK@kerncounty.com

> > March 2024

This page intentionally left blank

SSREIR - Revisions to Title 19-Kern County Zoning Ordinance (2024) focused on oil and gas local permitting

INTRODUCTION

Pursuant to the California Environmental Quality Act (CEQA), the Kern County Planning and Natural Resources Department (County) will initiate the preparation of the Second Supplemental Recirculated Environmental Impact Report (SSREIR) for the revisions to Title 19-Kern County Zoning Ordinance (2024) focused on oil and gas local permitting in the western half of Kern County, California.

1. Project Description

1.1. Project Location

The project area is located in the western half of Kern County (County) and encompasses 3,700 square miles, which generally includes most of the San Joaquin Valley Floor portion of Kern County up to an elevation of 2,000 feet and additional areas in the southern portion of the project area. The project boundary is defined by the San Luis Obispo, Monterey, and Santa Barbara County lines on the west; the Kings and Tulare County lines on the north; the 2,000-foot elevation contours, squared off to the nearest section line on the east; and the northern boundary of the Los Padres National Forest and portions of the San Emigdio and Tehachapi Mountains on the south. The project boundary is based on information regarding areas with potential or confirmed oil and gas resources within the County's jurisdiction. The location of the project area is shown in *Figure 1 – Project Area Regional Location*.

Kern County is California's third-largest county in land area, encompassing 8,202 square miles. Located at the southern end of the Central Valley, Kern County serves as the gateway to southern California, the San Joaquin Valley, and California's high desert. The geography of Kern County is diverse, containing mountainous areas, agricultural lands, and desert areas.

Kern County is bounded by Kings, Tulare, and Inyo Counties on the north; San Bernardino County on the east; Los Angeles and Ventura Counties on the south; and Santa Barbara and San Luis Obispo Counties on the west. The County includes 11 incorporated cities within the San Joaquin Valley portion, including Arvin, Bakersfield, Delano, Maricopa, McFarland, Shafter, Taft, and Wasco. Oil and gas exploration and development activities have historically occurred in the San Joaquin Valley Floor portion of the County and are likely to occur within this area in the coming decades. For this reason, the SREIR evaluates potential impacts of future oil and gas exploration and production activities, to be specified, in a defined boundary as shown in *Figure 1 – Project Area Regional Location*. For purposes of this project, this area will be referred to as the Project Boundary Area.

The Project Boundary Area includes all unincorporated lands within the 409-square-mile Metropolitan Bakersfield General Plan. However, the Project Boundary Area excludes portions of Metropolitan Bakersfield that are within the jurisdiction of the City of Bakersfield, and excludes all other city jurisdictions, including: Taft, Delano, Shafter, Arvin, McFarland, Maricopa, and Wasco. The Project Boundary is based on generally available information regarding areas with potential or confirmed oil and gas resources within the County's jurisdiction.



The Kern County General Plan Update describes the San Joaquin Valley region as "the southern San Joaquin Valley below an elevation of 1,000 feet mean sea level (MSL)" within Kern County. The San Joaquin Valley portion is characterized by relatively low rainfall, averaging less than 10 inches per year. Average temperatures are relatively high, and total evaporation exceeds total precipitation. Summers are relatively cloudless, hot, and dry. Winter is generally mild, but an occasional freeze does occur and may cause substantial agricultural damage. The average length of the growing season is 265 days. The San Joaquin Valley region is within the southern end of the San Joaquin Valley Air Basin, managed by the San Joaquin Valley Air Pollution Control District. This district encompasses Fresno, Kings, Madera, Merced, San Joaquin, Stanislaus, and Tulare Counties, as well as the San Joaquin Valley portion of Kern County. Further, the San Joaquin Valley region is within the Tulare Lake Groundwater Basin, which includes the Kern River Hydrographic Unit and the Poso Hydrographic Unit.

A total of 100 active or abandoned oil fields are currently delineated by California Geologic Energy Management Division (CalGEM) are located within the Project Boundary Area, as see in Figure 2 – Administrative Oilfields in the Project Area by Subarea and Oilfield Status (Active or Abandoned). As shown below in Table 1: Oil Field Currently Delineated by CalGEM within Project Boundary Area, these CalGEM-delineated oil fields vary widely in size—from the smallest, Kernsumner and Temblor East Well Fields at 0.2 square miles, to the largest, Midway Sunset Well Field at 99.7 square miles. Oil and gas production also occurs outside of CalGEM-delineated oilfield boundaries.

Table 1: Oil Field Currently Delineated by CalGEM within Project Boundary Area

Count	Administrative Oil Field (Alpha Order)	Square Miles*	Acres*
1	Ant Hill	1.7	1,098.0
2	Antelope Hills	4.4	2,823.7
3	Antelope Plains Gas (Abd)	0.3	160.5
4	Asphalto	4.6	2,975.5
5	Beer Nose	1.0	644.8
6	Belgian Anticline	15.4	9,864.9
7	Bellevue	3.6	2,326.4
8	Blackwells Corner	3.6	2,308.1
9	Bowerbank	16.2	10,352.4
10	Buena Vista	46.9	29,993.3
11	Buttonwillow Gas (Abd)	10.0	6,378.7
12	Cal Canal Gas	5.5	3,515.2
13	Calders Corner	1.5	970.0
14	Canal	3.9	2,476.7

15	Canfield Ranch	13.3	8,536.4
16	Capitola Park	1.0	651.5
17	Carneros Creek	1.5	967.3
18	Chico Martinez	2.6	1,634.8
19	Cienaga Canyon	0.6	402.4
20	Comanche Point	1.9	1,202.7
21	Cymric	21.5	13,757.8
22	Devils Den	12.8	8,175.4
23	Dyer Creek	0.4	239.9
24	Eagle Rest	0.5	309.3
25	Temblor, East (Abd)	0.2	154.6
26	Edison	34.0	21,742.3
27	Elk Hills	72.9	46,630.7
28	English Colony	1.1	681.5
29	Fruitvale	18.3	11,714.2
30	Garrison City Gas (Abd)	4.7	3,017.4
31	Gonyer Anticline (Abd)	0.5	344.9
32	Goosloo	3.0	1,935.4
33	Greeley	9.4	6,022.4
34	Jasmin	10.3	6,607.4
35	Jerry Slough (Abd)	0.5	318.0
36	Kern River	25.8	16,532.6
37	Kern Bluff	4.2	2,668.6
38	Kern Front	19.0	12,136.1
39	Kernsumner (Abd)	0.2	159.7
40	Lakeside	1.3	804.0
41	Landslide	2.1	1,373.9
42	Los Lobos	6.1	3,892.3
43	Lost Hills	33.2	21,273.1
44	McClung (Abd)	0.5	319.6
45	McDonald Anticline	3.7	2,372.4
46	McKittrick	10.6	6,776.8
47	Midway – Sunset **	99.7	63,832.8
48	Monument Junction	3.3	2,085.6

49	Mountain View	28.5	18,251.2
50	Mount Poso	45.9	29,360.5
51	Antelope Hills, North	3.9	2,466.8
52	Belridge, North	9.1	5,800.9
53	Coles Levee, North	15.1	9,671.0
54	Shafter, North	7.5	4,768.3
55	Tejon, North	9.2	5,914.3
56	Edison, Northeast	0.6	408.8
57	Lost Hills, Northwest	8.6	5,507.7
58	Semitropic Gas, Northwest (Abd)	0.5	322.5
59	Paloma	29.7	18,985.0
60	Pioneer	1.0	642.8
61	Pleito	3.0	1,927.3
62	Poso Creek	30.9	19,806.9
63	Railroad Gap	1.7	1,101.2
64	Rio Bravo	6.1	3,925.0
65	Rio Viejo	4.1	2,641.7
66	Rose	5.5	3,522.1
67	Rosedale	3.6	2,321.0
68	Rosedale Ranch	5.0	3,213.3
69	Round Mountain	19.2	12,265.9
70	Round Mountain South	0.4	276.7
71	San Emidio Nose	7.6	4,880.5
72	San Emigdio (Abd)	0.5	306.1
73	San Emigdio Creek (Abd)	0.5	340.7
74	Semitropic	25.1	16,077.3
75	Seventh Standard	0.5	320.3
76	Shafter (Abd)	0.5	321.2
77	Shafter Southeast Gas (Abd)	1.0	641.5
78	Shale Flats Gas (Abd)	1.0	647.1
79	Shale Point Gas	0.6	387.2
80	Bellridge, South	25.3	16,218.0
81	Coles Levee, South	17.7	11,328.4
82	Lakeside, South (Abd)	0.3	160.4
	0		7



SSREIR - Revisions to Title 19-Kern County Zoning Ordinance (2024) focused on oil and gas local permitting

83	Stockdale	2.4	1,567.5
84	Strand	7.9	5,068.5
85	Tejon	11.3	7,227.8
86	Tejon Flats (Abd)	0.3	161.0
87	Tejon Hills	6.7	4,283.2
88	Temblor Hills	1.0	643.9
89	Temblor Ranch	0.5	318.4
90	Ten Section	7.4	4,725.9
91	Trico Gas **	6.8	4,359.4
92	Union Ave.	1.0	655.3
93	Valpredo	0.3	163.1
94	Wasco	4.0	2,575.6
95	Welcome Valley	0.8	490.4
96	Bellevue, West	2.0	1,248.3
97	Jasmin, West (Abd)	0.5	321.6
98	Wheeler Ridge	8.1	5,203.7
99	White Wolf	1.3	846.3
100	Yowlumne	10.1	6,446.8
	TOTAL	931.4	596,198.3

Source: California Division of Oil, Gas and Geothermal Resources, Field Boundaries, March 6, 2013.

Notes:

Key:

Abd = Abandoned

1.2. Project Setting

On November 9, 2015, the Kern County Board of Supervisors approved amendments to Title 19 of the Kern County Zoning Ordinance (Ordinance), Chapter 19.98 (Oil and Gas Production) and related sections of the Ordinance to address oil and gas exploration and operation activities within the project area in greater detail. The Board of Supervisors also certified an EIR analyzing the impacts of the amendments and the implementation of future oil and gas development activities expected to be undertaken pursuant to the amended Ordinance in accordance with CEQA.

^{*} Numbers are approximate

^{**}Oilfield located on the border of Kern County and an adjacent county; acreages within Kern County are approximate.

Cather May

SSREIR - Revisions to Title 19-Kern County Zoning Ordinance (2024) focused on oil and gas local permitting

As discussed in more detail in Section 1.5, below, the previously approved Ordinance amendments and certified EIR were directed to be set aside on March 26, 2020, pursuant to an opinion issued by the Appellate Court on February 25, 2020. The Appellate Court opinion rejected most of the legal challenges to the certified EIR except for five "CEQA violations" that the County must correct "in the event it decides to present the Ordinance (in its present or a modified form) to the Board for reapproval." In response, the County prepared a Supplemental Recirculated Environmental Impact Report which was circulated twice with a final decision and adoption of a Revised Ordinance and Final Supplemental Recirculated Environmental Impact Report (SREIR) by the Kern County Board of Supervisors on March 8, 2021. Various parties sued to challenge the decision and on March 7, 2024, the Appellate Court issued a second opinion directing the County to continue to suspend permitting under the ordinance and to correct three "CEQA violations. . before certifying the revised environmental impact report as complete and approving such an ordinance."

The County is preparing this Second Recirculated EIR to provide analysis addressing the CEQA deficiencies found by the March 7, 2024 Appellate Court decision. The Draft Second SREIR will provide compliance for CEQA for the reconsideration by the Planning Commission and Board of Supervisors of Zoning Ordinance revisions focused on Oil and Gas Local Permitting.

Although the project area encompasses 3,700 square miles, the proposed project includes only unincorporated County land. Therefore, the Project includes unincorporated County land within the 409- square-mile Metropolitan Bakersfield Planning Area (a joint planning area containing both County and City land) but excludes all adjacent City of Bakersfield land. The Project also excludes all other city jurisdictions, such as Taft, Delano, Shafter, Arvin, McFarland, Maricopa, and Wasco. Lands under the jurisdiction of various state and federal agencies, including the Bureau of Land Management, U.S. Fish and Wildlife Service, and the California State Lands Commission, are also included within the 3,700-square-mile project area but are excluded from the Project impact analysis. Ancillary equipment and land uses (e.g., pipelines and access roads on unincorporated County lands) are included in the project area and regulated by the County even though such equipment and land uses may serve wells on non-jurisdictional County lands (e.g., incorporated cities or federal/state lands). The Project impact analysis conservatively assumes that all new well activities in Kern County would occur within the portion of the project area subject to the County's jurisdiction. Non-jurisdictional portions of the project area are included as part of the cumulative Project impact analysis.

To facilitate detailed analysis, the Project impact analysis divides the project area into three Project Subareas, the Western Subarea, the Central Subarea and the Eastern Subarea, which generally reflect major transportation corridors. The locations of the three Project Subareas are shown on *Figure 3 – Project Subareas*.

The Western Subarea consists of 1,714 square miles (1,096,842 acres) and is generally bounded by the Kern County border on the north and west, Los Padres National Forest on the south, and Interstate 5 on the east. The Western Subarea contains many of the large-scale oil and gas extraction-level operations in the project area and includes 37 active oil and gas fields. Five of



SSREIR - Revisions to Title 19-Kern County Zoning Ordinance (2024) focused on oil and gas local permitting

these oil and gas fields are the largest in California by production volume. The Western Subarea also includes dispersed agricultural operations and unincorporated areas around the cities of Taft and Maricopa.

The Central Subarea consists of 1,025 square miles (656,003 acres) and is generally bounded by the Kern County border on the north, Interstate 5 on the west, and State Routes 65 and 223 on the east. The Central Subarea contains 21 active oil and gas fields, some with large-scale production activity. The Central Subarea contains some of the County's deepest wells, with oil operations colocating with predominant agricultural activities in this subarea. The Central Subarea contains parts of the unincorporated Metropolitan Bakersfield area and includes unincorporated areas around the cities of Shafter, Delano, Wasco, and McFarland.

The Eastern Subarea consists of 953 square miles (609,889 acres) and is generally bounded by the County border on the north, State Routes 65 and 223 on the west, and mountain ranges on the east and the south. The Eastern Subarea contains 20 active oil and gas fields, along with several large-scale oil and gas production areas, such as the Kern River Oilfield north of the City of Bakersfield. The Eastern Subarea includes parts of the unincorporated Metropolitan Bakersfield area and unincorporated areas around the city of Arvin.

Kern County is the largest oil-producing county in the state. In 2012, 43,000 active oil and gas, dry gas, and gas storage wells, 78% of all active wells in California, were located in Kern County. In addition, 80% of all oil and natural gas produced in California came from wells in Kern County. The first commercially developed oilfield in Kern County was the McKittrick Field, which was developed in 1898. Development was facilitated by the presence of the Southern Pacific Railroad from Bakersfield to McKittrick. The Kern River Field, north of Bakersfield, was established in 1899 with the discovery of oil at that time. By 1903, 796 wells had produced almost 17 million barrels of oil from the Kern River Field. In the mid-1930s, several oilfields were found in large anticlines in Miocene oil sands beneath the valley floor. These discoveries were made following the advent of the reflection seismograph. Discoveries included the Ten Section, Greeley, Rio Bravo, North Coles Levee, South Coles Levee, and Strand oil fields.

1.3. Project Description

The proposed project consists of the reconsideration of amendments to Title 19 of the Kern County Zoning Ordinance, Chapter 19.98 (Oil and Gas Production) and related sections of the Ordinance, and the implementation of future oil and gas development activities expected to be undertaken pursuant to the amended Ordinance. In January 2013, the California Independent Petroleum Association, Independent Oil Producers Agency and the Western States Petroleum Association (the "Project Proponents") requested that the County consider amending the Ordinance to address oil and gas exploration and operation activities within the project area in greater detail. Under Chapter 19.112 of the Ordinance, amendments to the text of the Zoning Title of the Ordinance can only be initiated by the Kern County Board of Supervisors. On November 9, 2015, the County certified an EIR for the Project and approved the Ordinance amendments. As discussed in more detail in Section 1.5, below, the previously approved Ordinance amendments and certified EIR were directed to be set aside, effective March 26, 2020, pursuant to an Appellate Court opinion

Canada S

SSREIR - Revisions to Title 19-Kern County Zoning Ordinance (2024) focused on oil and gas local permitting

issued on February 25, 2020. In response, the County prepared a Supplemental Environmental Impact Report which was circulated twice with a final decision and adoption of a Revised Ordinance and Final Supplemental Recirculated Environmental Impact Report (SREIR)by the Kern County Board of Supervisors on March 8, 2021. Various parties sued the decision and on March 7, 2024, the Appellate Court opinion directed the County to continue to suspend permitting under the ordinance and to correct three "CEQA violations" "before certifying the revised environmental impact report as complete and approving such an ordinance. The proposed project would amend the Zoning Ordinance to focus on local permitting for oil and gas exploration and operation activities within the project area in greater detail by:

- a) Establishing updated development and implementation standards and conditions to address environmental impacts of pre-drilling exploration, well drilling, and the operation of wells and other oil and gas production-related equipment and facilities, including exploration, production, completion, stimulation, reworking, injection, monitoring, and plugging and abandonment; and
- b) Establishing new "Oil and Gas Conformity Review" and "Minor Activity Review" ministerial permit procedures for County approval of future well drilling and operations to ensure compliance with the updated development and implementation standards and conditions and provide for ongoing tracking and compliance monitoring.

The primary changes that would be made to the Zoning Ordinance if the proposed project is approved by the County are as follows:

- a) Chapter 19.98 of the Ordinance would be comprehensively overhauled to remove the "Unrestricted Drilling" section and to update the "Drilling by Ministerial Permit" and "Drilling by Conditional Use Permit" sections. This update would require that all new oil and gas wells for exploration or production obtain approval from the Kern County Natural Resources and Planning Department prior to commencing drilling.
- b) A Tier System would be incorporated into Chapter 19.98 of the Ordinance to address the different land uses and zone districts where oil and gas activities occur. The Tier System would be made up of five distinct Tiers, including Tier 1, areas primarily consisting of existing oil and gas activities; Tier 2, areas primarily consisting of existing agricultural activities; Tier 3, areas primarily consisting of existing industrial development; Tier 4, areas primarily consisting of existing urban development in which oil and gas activities require a conditional use permit, and Tier 5 areas consisting of existing, and future adopted Specific Plans. The locations of the Tier areas that would be added to the Ordinance are shown in *Figure 4 Oil and Gas Activity Tiers 1–5 Locations*.
- c) An Oil and Gas Conformity Review would be required as part of the "Drilling by Ministerial Permit" Section that would be added to the Ordinance in the proposed amendments to allow for comprehensive review of all drilling activities. The review would require consistent, comprehensive mitigation based on defined Tiers of surrounding land uses, as would be specified in the amended Ordinance and in the Mitigation, Monitoring,

Control of the contro

SSREIR – Revisions to Title 19-Kern County Zoning Ordinance (2024) focused on oil and gas local permitting

- and Reporting Plan (MMRP) that would be adopted with the proposed amendments. An application package would be submitted to the County that includes a site plan and written documentation ensuring compliance with all applicable development and implementation standards and conditions, including the MMRP.
- d) A Minor Activity Review would be required as part of the "Drilling by Ministerial Permit" section that would be added to the Ordinance in the proposed amendments to allow for comprehensive review of minor oil and gas activities. The review would require consistent, comprehensive mitigation based on defined Tiers of surrounding land uses, as would be specified in the amended Ordinance and in the MMRP. An application package would be submitted with written documentation ensuring compliance with all applicable Development and Implementation Standards and Conditions, including the MMRP.
- e) The Development and Implementation Standards and Conditions section of the Ordinance would be updated by the proposed amendments to require compliance with all applicable mitigation measures in the MMRP and additional regulatory requirements. Some of the new standards would include setbacks from sensitive receptors, reductions in the overall footprint of drilling areas, new screening requirements, and measures to avoid or reduce impacts to resources such as biological and cultural areas, groundwater, and air quality.
- f) For all Oil and Gas Conformity Review Site Plans submitted to the County, an applicant would be required to submit a signature block and statement as part of the application package. The signature block would provide for the signatures of the applicant and, if different, the Mineral Owner of the land subject to a proposed Site Plan. In addition, for activities occurring on split estate lands, where the Land/Surface Owner is different from the Mineral Owner, the signature block would provide for the signature of the Land/Surface Owner. For applications submitted with the required signature block and statement, the first review by the County would take place within seven business days. If the County finds the application to be incomplete and requests additional information, a second review would take place within three business days upon receipt of the requested information.
- g) The proposed Ordinance amendments also include a separate application processing procedure for applications on split estate lands that are lacking a signature block signed by the Land/Surface Owner. For applications submitted without the required signature block and statement, the review process would take 30 days to allow time for surface owner consultation, with an automatic 30-day second review period. Should the applicant obtain the Land/Surface Owner's signature during either 30-day review period, the application would be processed within seven days. However, applications would not be rejected for lack of a signature by the Land/Surface Owner.
- h) A new fee structure would be included to ensure that all mitigation is complied with and that the County will be sufficiently staffed to review all new applications.
- i) Other sections of the Ordinance would be updated by the proposed amendments to ensure consistency with the MMRP and other regulatory requirements. These sections include

Carpo Mi

SSREIR - Revisions to Title 19-Kern County Zoning Ordinance (2024) focused on oil and gas local permitting

19.08 – Interpretations and General Standards, 19.48 – Drilling Island (DI) District, 19.50 – Floodplain Primary District, 19.66 – Petroleum Extraction (PE) Combining District, 19.81 – Outdoor Lighting (Dark Skies Ordinance), 19.88 – Hillside Development, 19.102 – Permit Procedures, and 19.108 – Nonconforming Uses, Structures, and Lots.

The proposed project impact analysis conservatively assumes that over a 25-year planning horizon an average of 2,697 new producing wells per year could be drilled in the project area and subject to permitting under the amended Ordinance. The level of well drilling in any given year may be higher or lower than this average, consistent with the variations in well drilling activities that have historically occurred due to market and other conditions. "Producing wells" refers to oil and gas, dry gas, dry hole, and liquid petroleum gas wells. Each well drilled may be associated with a number of other oil and gas activities. For purposes of the Project impact analysis, oil and gas activities are divided into two sets of components: (1) construction activities, which may include but are not limited to geophysical surveys, access road and well pad construction, drilling, well completion and testing, distribution line construction, well re-working and workovers, well decommissioning, and well abandonment; and (2) operational activities, which may include but are not limited to geophysical monitoring, produced fluids and natural gas treatment, water management, well stimulation treatment, enhanced oil recovery activities, and water and waste gas injection via injection well.

Wells may also need to be "re-worked" during the operating life span of the well to adjust for evolving field conditions or new technologies (e.g., well stimulation). Finally, decommissioning and abandonment involves abandoning wells and plugging activities. Accordingly, while construction activities are considered separately from operational activities because of their limited duration, activities categorized as "construction" occur continually throughout exploration, development, production, and closure. Exploration, development, production, and closure involve the following short-term construction activities. At a particular site, these activities may take place in the order listed below or in a different sequence:

- Geophysical Surveys
- Well Pad Preparation;
- Testing;
- Access Road Construction;
- Electrical Distribution Line and Substation Construction:
- Drilling;
- Well Completion;
- Construction of Oil, Gas Treatment Facilities:
- Construction of Water Treatment Facilities:

Entrophy.

SSREIR - Revisions to Title 19-Kern County Zoning Ordinance (2024) focused on oil and gas local permitting

- Steam Generator Construction;
- Construction of Tankage and Containment Structures;
- Pipeline Installation;
- Construction of Sumps, Evaporation Ponds and Percolation Ponds;
- Installation of Produced Water Injection Wells;
- Construction of Fencing;
- Administrative Facility Construction;
- Well Re-Working and Workovers;
- Well Stimulation;
- Decommissioning and Abandonment; and
- Reactivation of Idle Wells.

During well operations, when oil is being produced, the following routine operations and maintenance activities occur at well locations:

- Geophysical monitoring;
- Treatment of Produced Water, Oil and Gas;
- Water Management;
- Enhanced Oil Recovery (EOR) Activities;
- Injection Wells (Class II Fluids);
- Sumps;
- Percolation and Evaporation Ponds;
- Vegetation Control;
- Spill Prevention, Control, and Countermeasure (SPCC) Procedures;
- Non-Hazardous Solid Waste Management;
- Well, Pipeline, Tank and Vessel Testing and Maintenance;
- Centralized Oil/Water Separation;
- Steam Generators;

Cathe Walls

SSREIR – Revisions to Title 19-Kern County Zoning Ordinance (2024) focused on oil and gas local permitting

- Electric Distribution Line and Substation Maintenance;
- Access Road Maintenance;
- Distribution of Crude Oil; and
- Administrative Building and Personnel Housing.

In addition to oil and gas wells, installation and operation of ancillary equipment and facilities are integral components of oil and gas exploration and production. All wells, for example, are connected by pipelines to tanks that separate oil from the other extracted liquids (primarily "produced water" from the same geologic strata as the oil or gas, along with water and additives that may be injected as steam or liquid to help extract the oil). Wells also have monitoring devices, and may have electric and telecommunication equipment, and waste gas collection lines.

"Tank farms" that include tanks for separating oil and water, and storing oil and water, typically serve several wells and vary in size and distance from wells. Produced water collected in tanks is typically re- used for further extraction purposes, stored in surface impoundments where it percolates into groundwater and/or evaporates, or disposed of by injection well. Some produced water requires treatment prior to reuse for extraction, or disposal, and some produced water is treated and reclaimed for other purposes.

Extraction technologies include injecting large volumes of water (water flooding) or steam (steam flooding and cyclic steam injection) into production strata, and managing the time that each well is active and idle to maximize the recovery efficiency. Additional ancillary equipment and facilities required for these enhanced recovery methods include producing steam, and pressurizing steam or water, typically through larger cogeneration plants serving the wellfields where these techniques are utilized. Personnel conducting wellfield construction, maintenance, and operating activities are typically dispatched from centralized facilities (most located in Bakersfield), although some workers are staffed on site, especially at larger oilfields.

1.4. Project Objectives

The Kern County Planning and Natural Resources Department has defined the following objectives for the proposed project:

- Update the County's Zoning Ordinance to create a local permit for oil and gas activities
 so that County development standards and protective mitigation measures can be
 implemented for the purpose of reducing or eliminating potential significant adverse
 environmental impacts, to the extent feasible, of future oil and gas activities and, thereby,
 ensure that current County ordinances implement the Board of Supervisor's policies to
 protect the health, safety, and general welfare of communities, residents, and visitors.
- Encourage ongoing economic development by the oil and gas industry that creates quality, high- paying jobs and promotes capital investment in Kern County, which enables the County to invest in capital improvement projects and social programs, which benefit County residents, retail businesses, and capital industries, which ensures the County's

Catholine.

SSREIR – Revisions to Title 19-Kern County Zoning Ordinance (2024) focused on oil and gas local permitting

fiscal stability.

- Continue Kern County's ongoing commitment to consult and cooperate with federal, state, regional, and local agencies by periodically reviewing adopted regulations to ensure the long-term viability of Kern County's resources.
- Continue to improve and streamline current energy regulations and increase County monitoring and involvement in state and federal energy legislation.
- Protect areas of important mineral, petroleum, and agricultural resource potential for future use by promoting sustainability and encouraging Best Management Practices (BMPs), which are mutually beneficial, through strategic short- and long-range planning.
- Ensure the protection of environmental resources by emphasizing the importance of productive agricultural lands, the encouragement of planned urban growth, the promotion and implementation of clean air strategies to address existing air quality issues, and the promotion of long-term water conservation strategies, which will ensure the quality and adequacy of surface and groundwater supplies for future growth of all of Kern County's industries and communities.
- Contain new development within an area large enough to meet generous projections of foreseeable need but in locations that will not impair the economic strength derived from residential developments, agriculture, rangeland, mineral resources, or diminish the other amenities that exist in Kern County.

The Project Proponents have defined the following objectives for the proposed project:

- Create an effective regulatory and permitting process for oil and gas exploration and production that can be relied on by the County of Kern, as well as CalGEM and other responsible agencies.
- Achieve an efficient and streamlined environmental review and permitting process for all oil and gas operations covered by the proposed Project.
- Provide for economically feasible and environmentally responsible growth of the Kern County oil and gas industry.
- Develop industry-wide best practices, performance standards, and mitigation measures that ensure adequate protection of public health and safety and the environment.
- Increase oil and gas exploration and production in Kern County as a means of reducing California's dependence upon foreign sources of energy.
- Increase oil and gas exploration and production in Kern County as a means of increasing employment opportunities and economic prosperity for Kern County's residents, businesses, and local government.

1.5. SSREIR Purpose

The purpose of the SSREIR is to provide the additional analysis and content required to address the three CEQA deficiencies in the Supplemental Recirculated EIR (SREIR) that were identified in the Appellate Court opinion issued on March 7,2024.

CATHOURIE

SSREIR – Revisions to Title 19-Kern County Zoning Ordinance (2024) focused on oil and gas local permitting

The SSREIR will have the following Resource Area Chapters for analysis and proposed mitigation:

- Agricultural Resources,
- Air Quality,
- Hydrology and Water,
- Utilities and Service Systems
- Supplemental Analysis

The County Board of Supervisors previously adopted the proposed Ordinance amendments and certified an EIR on November 9, 2015. Several parties filed lawsuits challenging the adequacy of the certified EIR, and the cases were consolidated in the Kern County Superior Court. On April 20, 2018, the Court issued a judgment upholding the EIR except for two issues. The judgment did not vacate any portion of the Ordinance or the EIR. The County subsequently prepared and circulated a Draft Supplemental Environmental Impact Report (SEIR) in response to the judgment. The SEIR was certified by the County Board of Supervisors on December 11, 2018, and was not legally challenged.

Several parties appealed the Superior Court judgment. In October 2019, the Appellate Court rejected constitutional claims against the Ordinance amendments. On February 25, 2020, the Appellate Court issued an opinion that upheld the Superior Court judgment and the adequacy of the certified EIR except for "five areas in which the EIR did not comply with CEQA: (1) mitigation of water supply impacts; (2) impacts from PM2.5 emissions; (3) mitigation of conversion of agricultural land; (4) noise impacts; and (5) recirculation of the Multi-Well Health Risk Assessment for public review and comment." The opinion set aside the previously approved Ordnance amendments and the certification of the EIR. The opinion further directs the County, "in the event it decides to present the Ordinance (in its present or a modified form) to the Board for approval, to correct the CEQA violations identified in this opinion," to prepare "a revised EIR correcting the CEQA violations," and to prepare and publish "responses to the comments received before certifying the revised EIR and reapproving the Ordinance."

In response, the County prepared a Supplemental Recirculated Environmental Impact Report which was circulated twice with a final decision and adoption of a Revised Ordinance and Final Supplemental Recirculated Environmental Impact Report (SREIR) by the Kern County Board of Supervisors on March 8, 2021. Various parties sued to challenge the decision and on March 7, 2024, the Appellate Court issued a second opinion directing the County to continue to suspend permitting under the ordinance and to correct three "CEQA violations. . . before certifying the revised environmental impact report as complete and approving such an ordinance."

In compliance with the Appellate Court opinion, the County will prepare and circulate a Second SREIR that will address the following issues to provide analysis on the three CEQA deficiencies in the SREIR identified by the Appellate Court March 7, 2024 opinion inclusive of analysis already provided in the set aside Supplemental Recirculated EIR.

KERN COUNTY PLANNING AND NATURAL RESOURCES DEPARTMENT

- (1) <u>Agricultural easements as partial mitigation</u> Consistent with the opinion, the Second SREIR will consider feasible mitigations for impacts on the conversion of agricultural lands that utilizes agricultural easements.
- (2) <u>Multi-Well Health Risk Assessment and cancer risk</u> The Second SREIR will assess the cancer risks associated with the drilling of multiple wells near sensitive receptors.
- (3) <u>Water Supply Impacts</u> The Second SREIR will assess the impacts of oil and gas use of water on disadvantaged communities and consider feasible mitigation for any identified impacts.

Consistent with the opinion, the County will prepare and publish responses to comments on the Second SREIR prior to the consideration by the Planning Commission and Board of Supervisors of the Final Second SREIR and proposed adoption of the Revised Zoning Ordinance.



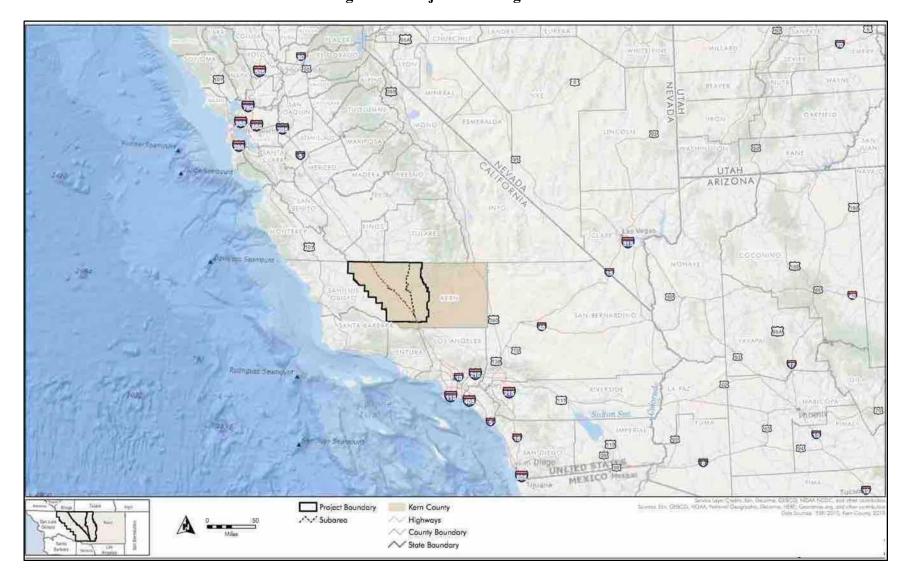


Figure 1 – Project Area Regional Location



Figure 2 – Administrative Oilfields in the Project Area by Subarea and Oilfield Status (Active or Abandoned)

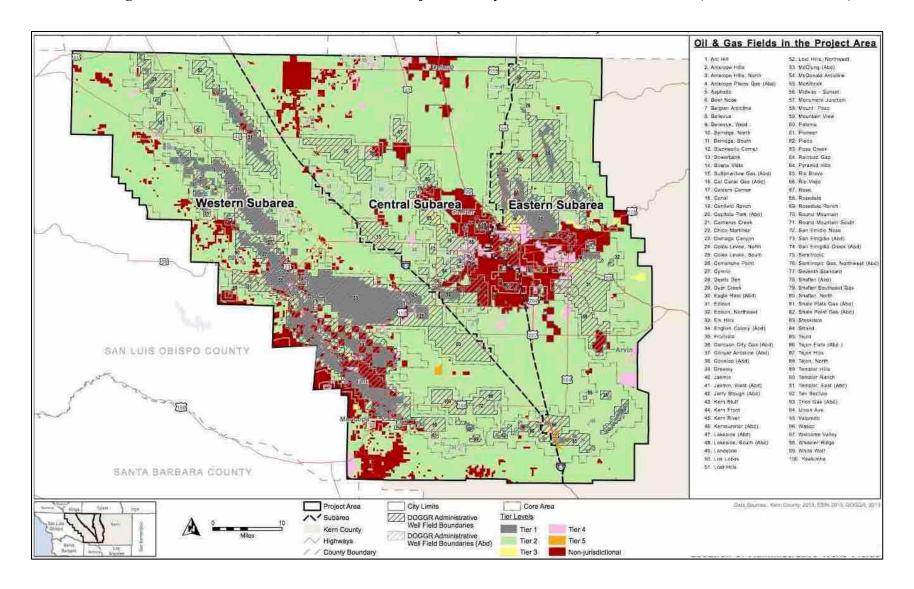
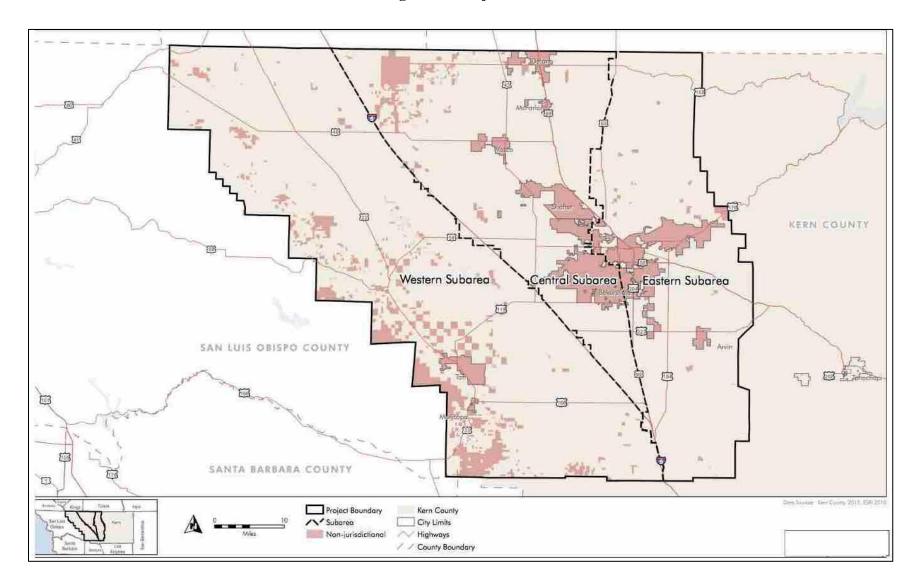




Figure 3 – Project Subareas





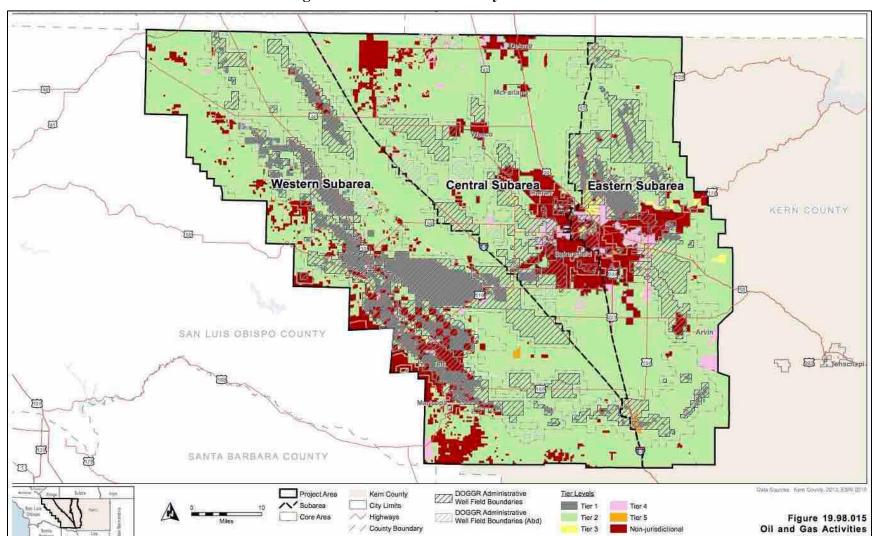


Figure 4 – Oil and Gas Activity Tiers 1 to 5 Location

Boundary Area

/ / County Boundary