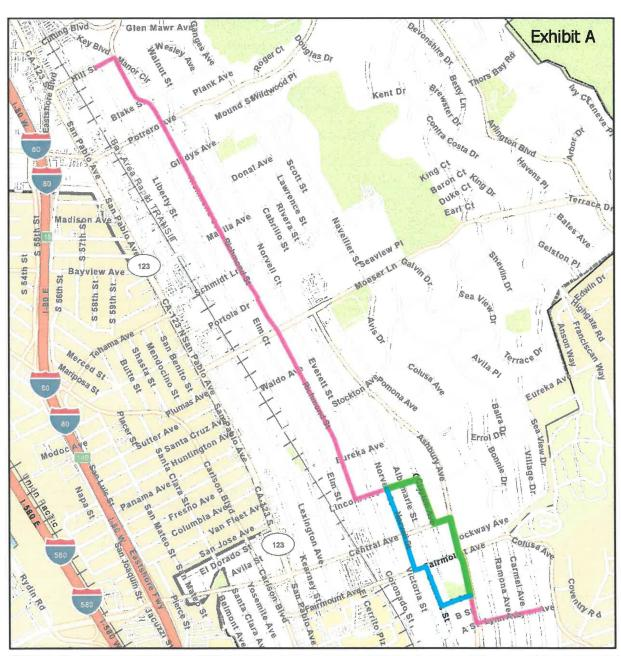



NOTICE OF DETERMINATION

		Date:	March 18, 2022
To:	Office of Planning and Research 1400 Tenth Street, Room 121 Sacramento, CA 95814	From:	East Bay Municipal Utility District (EBMUD) Lead Agency/Project Applicant 375 Eleventh Street, MS 701 Oakland, CA 94607-4240
	County Clerk-Recorder	Contact:	Timothy McGowan
X	Contra Costa County	Phone:	510-287-1981
	555 Escobar Street	Email:	timothy.mcgowan@ebmud.com
Subject: Fili	Martinez, CA 94553 ing of Notice of Determination in compliance w	rith Section 2	21108 or 21152 of the Public Resources Code.
State Cleari	inghouse Number (if submitted to State Clearin	ghouse):	2012022068
Project Title	Addendum to the West of Hills Northe	ern Pipelines	Project Environmental Impact Report (EIR)
Project Loca	ation: El Cerrito, Contra Costa County (see at	tached Exhi	bit A map)
Project Description This is to adv	Street, Richmond Street, Lincoln Avenue, Norvell Street, Richmond Street, Lincoln Avenue, Norvell Street, Richmond Street, Lincoln Avenue, Norvell Street, Avenue in City of El Cerrito. A revised pipeline feet of 48-inch pipeline to be located in Hill Street, Ashbury Avenue, and Lynn Avenue; where the revice, an Addendum to the West of Hills Northern Pipeline revised alignment. An evaluation was conducted, a significant impacts or cause an increase in the seven Hills Northern Pipelines Project EIR. EBMUD will in presented in the certified EIR.	uction of approtreet, Fairmouse alignment (realignment (realignment) and the sed portions of layton Avenue nes Project EIR and it was deterity of previous plement the sed project the sed project entry of previous plement the sed project the sed project entry of previous plement entry plement ent	vater transmission pipelines in the certified West of Hills oximately 13,500 feet of 48-inch pipeline to be located in Hill int Avenue, Behrens Street, C Street, Ashbury Avenue, and evised Project) includes construction of approximately 13,650 eet, Lincoln Avenue, Clayton Avenue, Central Avenue, of the alignment not previously analyzed in the EIR consist of , Central Avenue, and Ashbury Avenue. EBMUD completed to address environmental impacts associated with the ermined that the revised alignment does not result in new usly identified impacts as presented in the certified West of same mitigation measures for the revised Project that are
March 17,			garding the above-described project.
2. An Ao A Mit	ect [will will not] have a significant effect ddendum to the Environmental Impact Report watigated Negative Declaration was prepared for this on measures [were were not] made a contion reporting or monitoring plan [was	s prepared for s project pur dition of the	or this project pursuant to the provisions of CEQA. suant to the provisions of CEQA. approval of the project.
	nent of Overriding Considerations [$igtiez$] was $igcap$ ware $igcap$ were not] made pursuant to the p		
Γhis is to cert	ify that the 🛛 Addendum to the Environmenta	ıl Impact Rep	ort
	☐ Negative/Mitigated Negative De	claration	
with commer	nts and responses to the EIR and record of project	approval is	available to the General Public at:
District we	funicipal Utility District, Office of the Secretary, Rebsite at:		



Wildcat Pipeline (El Cerrito)





State of California-Natural Resources Agency DEPARTMENT OF FISHAND WILDLIFE RECEIPT# 442634 2013 ENVIRONMENTAL FILING FEE CASH RECEIPT STATE CLEARING HOUSE # (# applicable) SEE INSTRUCTIONS ON REVERSE. TYPE OR PRINT CLEARLY **LEAD AGENCY** COUNTY/STATE AGENCY OF FILING PRIJUT Check appropriate box): Local Public Agency School District Other Special District State Agency Private Entity CHEOKAPPLICABLE FEES: Environmental Impact Report (EIR) \$2,995.25 Mitigated/Negative Declaration (ND)(MND) \$2,156.25 Application Fee Water Diversion (State Water Resources Control Board Only) \$850.00 Projects Subject to Certified Regulatory Programs (CRP \$1,018.50 County Administrative Fee \$50.00 Project that is exempt from fees ■ Notice of Exemption DFW No Effect Determination (Form Attached) ☐ Other **PAYMENT METHOD:** Check **TOTAL RECEIVED** Cash □ Other Credit SIGNATURE TITLE DEPUTY COUNTY CLERK

PINK-LEAD AGENCY


GOLDEN ROD-COUNTY CLERK

DFG 753.5a (Rev. 11/12)

0111,00/1/0 ACID EY Check 2423950 JOSEPH CENCIAMILLA, Clerk-Recorder CONTRA COSTA Co Recorder Office THE RESERVE THE PROPERTY OF TH e ownt Tendered... Check 2027933 http://www.surveymonkey.com/s/89KT6HH otal fee recession Envir Bual Fish and Sa by completing a brief web survey at Please tell us how well we Your opinion watters! 2,55.35 \$2,595,25 \$3,045,25 \$5,045.25 10:46:54 4

YELLOW-DFW/ASB

WHITE-PROJECT APPLICANT



NOTICE OF DETERMINATION

December 11, 2013

Date:

From: Office of the Secretary

1400 Tenth Street, Room 121 Sacramento, CA 95814	East Bay Municipal Utility District
Sacramento, CA 93614	375 Eleventh Street,
	Oakland, CA 94607-4240
X County Clerk-Recorder	County Clerk-Recorder
County of Contra Costa County	Alameda County
555 Escobar Street	1106 Madison Street
Martinez, CA 94553	Oakland, CA 94607
Subject: Filing of Notice of Determination in compliance	with Section 21108 or 21152 of the Public Resources Code.
West of the Hills Northern Pipelines Project - Final	EIR
Project Title	
2012022068 Timothy McGowar	n (510) 287- 1981
	/Contact Person Area Code/Phone/Extension
(If submitted to Clearinghouse)	
The cities of Richmond, El Cerrito and San Pablo, County	Contra Costa County and the city of Berkeley, Alameda
Project Location	
aging infrastructure. The four proposed pipeline segments are approximately 1.5 miles long, located along Parkside Drive, TAvenue, Stuart Street, Telegraph Avenue, Ward Street, and D Cerrito), a 36-inch diameter pipeline, approximately 2.5 miles Streets, Fairmount Avenue, Norvell Street, Lincoln Avenue, 13) Central Pressure Zone Pipeline (El Cerrito/Richmond), a 3 along San Pablo Avenue from Central Avenue in the City of Pressure Zone Pipeline (Richmond/San Pablo), a 36-inch diar along 23rd Street from Nevin Avenue in Richmond to Road 2 would occur over an approximately 9 to 14 month period from Zone Pipeline segments would occur over an approximately 1 This is to advise that the East Bay Municipal Water Lead Agency Response	ana Street in the City of Berkeley. 2) Wildcat Pipeline (El s long, located along Lynn and Ashbury Avenues, C and Behrens Richmond, Elm and Hill Streets in the City of El Cerrito. 6-inch diameter pipeline, approximately 2.5 miles long, located El Cerrito to Nevin Avenue in the City of Richmond. 4) Central meter pipeline, approximately 1.9 miles long, located primarily in San Pablo. Construction of both Wildcat Pipeline segments in mid-2015 to mid-2017. Construction of both Central Pressure 0 to 16 month period beginning in 2021.
 The project [will will not] have a significant effect on the e An Environmental Impact Report was prepared for this project p A Mitigated Negative Declaration was prepared for this project 	ursuant to the provisions of CEQA.
3. Mitigation measures [⊠ were □ were not] made a conditions of	•
4. A mitigation reporting or monitoring plan [X was Was not] ad	
5. A statement of Overriding Considerations [was was not] ad	opted for this project.
 Findings [or CEQA. comments and responses and record of project approval is available to the
East Bay Municipal Water District, Office of the Secretar	y, Room 829, 375 11th Street, Oakland, CA 94607
Limello m Leui	

• • •	
5.	A statement of Overriding Considerations [X was was not] adopted for this project.
6.	Findings [were were not] made pursuant to the provisions of CEQA.
This	is to certify that the 🔲 Environmental Impact Report with comments and responses and record of project approval is available to the
Gene	ral Public at:
_Ea:	st Bay Municipal Water District, Office of the Secretary, Room 829, 375 11th Street, Oakland, CA 94607
/	Similife 797 Sollie i
Lyr	leste M. Lewis, Secretary of the District