

TYPE OF SERVICES

Phase I Environmental Site Assessment Update

LOCATION

Block H Development

West Julian, Terrain and Bassett Street Parcels

San Jose, California

CLIENT

Westbank Projects PP (US) Corp

PROJECT NUMBER

1178-6-1

DATE

January 19, 2021





Type of Services Location Phase I Environmental Site Assessment Update Block H Development

West Julian, Terrain and Bassett Street Parcels

San Jose, California

Client Address

Westbank Projects PP (US) Corp 2107 Elliot Avenue, Suite 303 Seattle, WA 98121

Project Number Date 1178-6-1 January 19, 2021

Kurt M. Soenen, P.E.

Principal Engineer



Table of Contents

SECTION 1: INTRODUCTION	
1.1 PURPOSE	1
1.2 SCOPE OF WORK	
1.3 ASSUMPTIONS	2
1.4 ENVIRONMENTAL PROFESSIONAL	
SECTION 2: SITE DESCRIPTION	
2.1 LOCATION AND OWNERSHIP	
2.2 CURRENT/PROPOSED USE OF THE PROPERTY	
2.3 SITE SETTING AND ADJOINING PROPERTY USE	
SECTION 3: USER PROVIDED INFORMATION	
3.1 ENVIRONMENTAL LIENS OR ACTIVITY AND USE LIMITATIONS	4
3.2 SPECIALIZED KNOWLEDGE AND/OR COMMONLY KNOWN OR	
REASONABLY ASCERTAINABLE INFORMATION	4
SECTION 4: RECORDS REVIEW	4
4.1 STANDARD ENVIRONMENTAL RECORD SOURCES	
4.1.1 On-Site Database Listings	
4.1.2 Nearby Spill Incidents	
4.2 REVIEW OF PRIOR REPORTS	
4.2.1 Historical Site Usage	
4.2.2 Chemical Storage and Use	
4.2.3 Soil, Soil Vapor, and Groundwater Quality	7
4.3 ADDITIONAL ENVIRONMENTAL RECORD SOURCES	
4.3.1 City and County Agency File Review	10
SECTION 5: PHYSICAL SETTING	
5.1 RECENT USGS TOPOGRAPHIC MAP	
5.2 HYDROGEOLOGY	
SECTION 6: HISTORICAL USE INFORMATION	
6.1 HISTORICAL SUMMARY OF SITE	
6.1.1 City Directory Review	
6.2 HISTORICAL SUMMARY OF SITE VICINITY	
SECTION 7: SITE RECONNAISSANCE	
7.1 METHODOLOGY AND LIMITING CONDITIONS	
7.2 OBSERVATIONS	
7.2.1 Site Photographs	
SECTION 8: ENVIRONMENTAL QUESTIONNAIRE AND INTERVIEWS	
8.1 ENVIRONMENTAL QUESTIONNAIRE / OWNER INTERVIEW	
8.2 INTERVIEWS WITH PREVIOUS OWNERS AND OCCUPANTS	17
SECTION 9: FINDINGS, OPINIONS AND CONCLUSIONS (WITH	
RECOMMENDATIONS)	17
9.1 HISTORICAL SITE USAGE	
9.2 CHEMICAL STORAGE AND USE	18
9.3 SOIL, SOIL VAPOR, AND GROUNDWATER QUALITY	18
9.4 REGULATORY STATUS	19
9.5 LANDOWNER LIABILITY PROTECTIONS	19
9.6 POTENTIAL ENVIRONMENTAL CONCERNS WITHIN THE SITE VICINITY	
9.7 DATA GAPS	
9.8 DATA FAILURES	20



9.9 RECOGNIZED ENVIRONMENTAL CONDITIONS	21
SECTION 10: LIMITATIONS	21
SECTION 11: REFERENCES	22
FIGURE 1 – VICINITY MAP FIGURE 2 – SITE PLAN	
APPENDIX A – DATABASE SEARCH REPORT APPENDIX B – HISTORICAL AERIAL PHOTOGRAPHS AND MAPS APPENDIX C – LOCAL STREET DIRECTORY SEARCH RESULTS	



Type of Services Location

Phase I Environmental Site Assessment Update Block H Development West Julian, Terrain and Bassett Street Parcels San Jose, California

SECTION 1: INTRODUCTION

This report presents the results of the Phase I Environmental Site Assessment (ESA) Update performed at an approximately 1.5 acre property bordered by Old West Julian Street, Terrain Street, Bassett Street and Highway 87 in San Jose, California (Site) as shown on Figures 1 and 2. The Site is referred to as Lot 9 or Block "H." This report is an update to our prior Phase I ESA report dated February 23, 2015 and was prepared for Westbank Projects PP (US) Corp (Westbank) in accordance with our December 18, 2020 Agreement (Agreement).

1.1 PURPOSE

The scope of work presented in the Agreement was prepared in general accordance with ASTM E 1527-13 titled, "Standard Practice for Environmental Site Assessments: Phase I Environmental Site Assessment Process" (ASTM Standard). The ASTM Standard is in general compliance with the Environmental Protection Agency (EPA) rule titled, "Standards and Practices for All Appropriate Inquiries; Final Rule" (AAI Rule). The purpose of this Phase I ESA is to strive to identify, to the extent feasible pursuant to the scope of work presented in the Agreement, Recognized Environmental Conditions at the property.

As defined by ASTM E 1527-13, the term Recognized Environmental Condition means the presence or likely presence of any hazardous substances or petroleum products in, on, or at a property: (1) due to any release to the environment; (2) under conditions indicative of a release to the environment; or (3) under conditions that pose a material threat of a future release to the environment. De minimis conditions are not Recognized Environmental Conditions.

Cornerstone Earth Group, Inc. (Cornerstone) understands that development of the Site with an 18-story residential tower is planned. An associated parking structure will extend one story below grade. We performed this Phase I ESA Update to support Westbank in evaluation of Recognized Environmental Conditions at the Site. This Phase I ESA is intended to reduce, but not eliminate, uncertainty regarding the potential for Recognized Environmental Conditions at the Site.

1.2 SCOPE OF WORK

As presented in our Agreement, the scope of work performed for this Phase I ESA Update included the following:



- A reconnaissance of the Site to note readily observable indications of significant hazardous materials releases to structures, soil or groundwater.
- Drive-by observation of adjoining properties to note readily apparent hazardous materials activities that have or could significantly impact the Site.
- Acquisition and review of a regulatory agency database report of public records for the general area of the Site to evaluate potential impacts to the Site from reported contamination incidents at nearby facilities.
- Review of readily available information on file at selected governmental agencies to help evaluate past and current Site use and hazardous materials management practices.
- Review of readily available past reports to help evaluate past and current Site uses.
- Preparation of a written report summarizing our findings and recommendations.

The limitations for the Phase I ESA Update are presented in Section 10.

1.3 ASSUMPTIONS

In preparing this Phase I ESA Update, Cornerstone assumed that all information received from interviewed parties is true and accurate. In addition, we assumed that all records obtained by other parties, such as regulatory agency databases, maps, related documents and environmental reports prepared by others are accurate and complete. We also assumed that the boundaries of the Site, based on information provided by Westbank, are as shown on Figure 2. We have not independently verified the accuracy or completeness of any data received.

1.4 ENVIRONMENTAL PROFESSIONAL

This Phase I ESA Update was performed by Stason I. Foster, P.E. and Kurt M. Soenen, P.E., Environmental Professionals who meet the qualification requirements described in ASTM E 1527-13 and 40 CFR 312 § 312.10 based on professional licensing, education, training and experience to assess a property of the nature, history and setting of the Site.

SECTION 2: SITE DESCRIPTION

This section describes the Site as of the date of this Phase I ESA. The location of the Site is shown on Figures 1 and 2. Tables 1 through 3 summarize general characteristics of the Site and adjoining properties. The Site is described in more detail in Section 7, based on our on-Site observations.

2.1 LOCATION AND OWNERSHIP

Table 1 describes the physical location, and ownership of the property, based on information provided by Westbank. The addresses listed in Table 1 include historical addresses obtained from Sanborn fire insurance maps, historical city directories and other documents reviewed during this study.



Table 1. Location and Ownership

Assessor's Parcel No. (APN)	259-24-020, 040, and 041
Reported Addresses	201 to 217 West Julian Street, San Jose
	235 West Julian Street, San Jose (see note below)
	301 to 359 Terraine Street, San Jose
	200 to 226 Bassett Street, San Jose
Owner	NSP Block H Development LLC
Approximate Lot Size	1.5 acres
Approximate Bldg. Size	None

Note that the 235 West Julian Street address is shown on historical Sanborn fire insurance maps as having been located off-Site to the west, in the general vicinity of the present day Highway 87. This address was referenced as being on-Site in prior reports by Secor (2005) and was subsequently used by the City of San Jose Redevelopment Agency (RDA) in 2007 when applying to the Regional Water Quality Control Board (Water Board) for agency oversight for a previously planned development on a portion of the Site. The 235 West Julian Street address does not otherwise appear to have historically been affiliated with the Site.

2.2 CURRENT/PROPOSED USE OF THE PROPERTY

The current and proposed uses of the property are summarized in Table 2.

Table 2. Current and Proposed Uses

Current Use	Undeveloped land	
Proposed Use	18 story residential tower with parking structure	

2.3 SITE SETTING AND ADJOINING PROPERTY USE

Land use in the general Site vicinity appears to be a mix of residential developments and commercial properties. Based on our Site vicinity reconnaissance, adjoining Site uses are summarized below in Table 3.

Table 3. Adjoining Property Uses

Northeast	Multi-family residential development (across Terrain Street)
Northwest	Multi-family residential development (across Bassett Street)
Southeast	Asphalt paved parking lot (across Old West Julian Street)
Southwest	Highway 87 and Caltrans right-of-way



SECTION 3: USER PROVIDED INFORMATION

The ASTM standard defines the User as the party seeking to use a Phase I ESA to evaluate the presence of Recognized Environmental Conditions associated with a property. For the purpose of this Phase I ESA, the User is Westbank. The "All Appropriate Inquiries" Final Rule (40 CFR Part 312) requires specific tasks be performed by or on behalf of the party seeking to qualify for Landowner Liability Protection under CERCLA (*i.e.*, the User).

Per the ASTM standard, if the User has information that is material to Recognized Environmental Conditions, such information should be provided to the Environmental Professional. This information includes: 1) specialized knowledge or experience of the User, 2) commonly known or reasonably ascertainable information within the local community, and 3) knowledge that the purchase price of the Site is lower than the fair market value due to contamination. A search of title records for environmental liens and activity and use limitations also is required.

3.1 ENVIRONMENTAL LIENS OR ACTIVITY AND USE LIMITATIONS

An environmental lien is a financial instrument that may be used to recover past environmental cleanup costs. Activity and use limitations (AULs) include other environmental encumbrances, such as institutional and engineering controls. Institutional controls (ICs) are legal or regulatory restrictions on a property's use, while engineering controls (ECs) are physical mechanisms that restrict property access or use.

The regulatory agency database report described in Section 4.1 did not identify the Site as being in 1) US EPA databases that list properties subject to land use restrictions (*i.e.*, engineering and institutional controls) or Federal Superfund Liens or 2) lists maintained by the California Department of Toxic Substances Control (DTSC) of properties that are subject to AULs or environmental liens where the DTSC is a lien holder.

ASTM E 1527-13 categorizes the requirement to conduct a search for Environmental Liens and AULs as a User responsibility. A search of land title records for environmental liens and AULs was not within the scope of the current Phase I ESA.

3.2 SPECIALIZED KNOWLEDGE AND/OR COMMONLY KNOWN OR REASONABLY ASCERTAINABLE INFORMATION

Based on information provided by or discussions with Westbank, we understand that Westbank does not have specialized knowledge or experience, commonly known or reasonably ascertainable information regarding the Site, or other information that is material to Recognized Environmental Conditions except for the information contained in available prior reports described in Section 4.2.

SECTION 4: RECORDS REVIEW

4.1 STANDARD ENVIRONMENTAL RECORD SOURCES

Cornerstone conducted a review of federal, state and local regulatory agency databases provided by Environmental Data Resources (EDR) to evaluate the likelihood of contamination incidents at and near the Site. The database sources and the search distances are in general



accordance with the requirements of ASTM E 1527-13. A list of the database sources reviewed, a description of the sources, and a radius map showing the location of reported facilities relative to the project Site are attached in Appendix A.

The purpose of the records review was to obtain reasonably available information to help identify Recognized Environmental Conditions. Accuracy and completeness of record information varies among information sources, including government sources. Record information is often inaccurate or incomplete. The Environmental Professional is not obligated to identify mistakes or insufficiencies or review every possible record that might exist with the Site. The customary practice is to review information from standard sources that is reasonably available within reasonable time and cost constraints.

4.1.1 On-Site Database Listings

The Site was identified in the following regulatory agency databases:

Lorentz & Sons was identified at 201 West Julian Street on the Superfund Enterprise Management System Archive (SEMS-ARCHIVE¹) database, which tracks sites that have no further interest under the Federal Superfund Program based on available information. Sanborn fire insurance maps (as discussed in Section 6.1) indicate that, in 1915, 201 West Julian Street was occupied by A. Lorentz Cooperage and contained a cooper shop, barrel furnace and barrel storage facilities; wood shavings were noted to have been used as a fuel source.

The address of 235 West Julian Street was identified as being an open case on the Water Board's Cleanup Program Site (CPS) database. The CPS case is further discussed below in Section 4.2.3.

NSP Block H Development, LLC was listed at 201 West Julian Street on the HAZNET and RCRA NonGen/NLR databases. The HAZNET database contains data extracted from the copies of hazardous waste manifests received each year by the DTSC. Listed wastes disposed in 2019 were categorized as "other inorganic solid waste." The RCRA NonGen/NLR database lists facilities that generate, transport, store, treat and/or dispose of hazardous waste as defined by the Resource Conservation and Recovery Act (RCRA). Non-Generators do not presently generate hazardous waste. NLR means that the business is no longer registered. No violations were reported.

Bean Spray Pump Company (circa 1922) was identified on a EDR's database of businesses that were associated with gasoline engines. As discussed below in Section 4.2.1, a variety of pesticide spraying equipment along with water well pumps and single cylinder engines appear to have historically been manufactured on-Site by Bean Spray Pump Company.

4.1.2 Nearby Spill Incidents

Reported nearby spill incidents are summarized in Table 4. Based on the information presented in the agency database report and a cursory review of readily available documents obtained from the state Geotracker database (http://geotracker.waterboards.ca.gov), the potential for these spill incidents to have to significantly impacted soil, soil vapor or groundwater beneath the Site appears low.

¹ Formerly known as the CERCLIS no further remedial action planned (NFRAP) database.



Table 4. Nearby Spill Incidents

Facility Name and Address	Approximate Distance and Direction from Site	Database Listings/Comments
Brandenburg Properties 330 Terrain Street	Adjacent to the northeast (across Terrain Street)	Listed as a closed LUST case.
North San Pedro Square Residences, W. Julian, Terraine, Bassett, and N. San Pedro Streets	Adjacent to the northeast (across Terrain Street)	Listed as an open case on the Water Board's CPS database.
North San Pedro Apartments, 201 Bassett Street	Adjacent to the northwest (across Bassett Street)	Listed as an open case on the Water Board's CPS database.
Brandenburg Properties 185 W. Julian Street	150 feet northeast	Listed as a closed LUST case.
Brandenburg-Butters 153 W. Julian Street	200 feet northeast	Listed as a closed case on the Water Board's CPS database.
Brandenburg Properties 345 N. San Pedro Street	250 feet northeast	Listed as a closed LUST case.
Brandenburg Properties 160 W. Julian Street	275 feet east	Listed as a closed LUST case.
FMC Corporation 333 W. Julian Street	350 feet southwest	Listed as a closed case on the Water Board's CPS database.

4.2 REVIEW OF PRIOR REPORTS

4.2.1 Historical Site Usage

Based on the information obtained during the prior Phase I ESA (Cornerstone, 2015), the Site was developed during the late 1800s with a fruit packing depot and a cooper shop. In approximately 1908, Bean Spray Pump Company constructed a manufacturing facility on-Site. A variety of pesticide spraying equipment along with water well pumps and single cylinder engines appear to have been manufactured on-Site by Bean Spray Pump Company, which changed its name to John Bean Manufacturing Company in 1928 and to Food Machinery Corporation in 1929. In 1943, Food Machinery Corporation acquired the Niagara Sprayer & Chemical Company, an independent manufacturer of insecticides and fungicides including sulphur, copper and lead-arsenate compounds, as well as organochlorine pesticides such as DDT. In 1948, Food Machinery Corporation changed its name to Food Machinery and Chemical Corporation (it was later changed to FMC Corporation).

An auto body shop with paint spraying and tire warehouses replaced the former cooper shop by approximately 1950, and was later replaced by a furniture store and a junk yard.

From at least 1949 to 1955, three structures located on the northern corner of the Site were occupied by FMC's Niagara Chemical Division (these structures are labeled "agricultural insecticides" on the 1950 Sanborn map). By 1969, these structures were used for miscellaneous storage and a drayage warehouse. During the 1970s, the northwestern portion



of the Site was occupied by Fibreboard Corporation and its subsidiary Independent Paper Stock Company.

On-Site equipment manufacturing by Bean Spray Pump Company appears to have been discontinued by 1950 and the main factory buildings were then occupied by a US Government canned goods warehouse (1950), an IBM research and development laboratory (mid-1950s), Metro Metal Products Foundry and Industrial Tube & Steel Company (late 1950s to 1970s), and T&G Lithographic Company and various printing/advertising businesses (1960s to 1980s), among others.

The former on-Site structures on the southern portion of the Site appear to have been demolished between 1982 and 1993. Those on the northern portion of the Site appear to have been demolished during the mid-1990s. The Site has since remained mainly as undeveloped land; during the mid-2000s, the southwestern portion of the Site appears to have been used as a temporary parking lot or storage area.

4.2.2 Chemical Storage and Use

Advertisements within periodicals from 1912 indicate that Bean Spray Pump Company sold "Bean Spray Arsenate of Lead" at the Site; lead-arsenate was a commonly used pesticide at that time. This finding is consistent with the 1915 Sanborn map that shows on-Site buildings labeled as "spray mixing" and "spray storage."

FMC's Niagara Chemical Division also occupied three structures on the northern portion of the Site. These structures are labeled "agricultural insecticides" on the 1950 Sanborn map. Although Niagara Chemical was a manufacturer of insecticides and fungicides, it is not known if manufacturing was conducted on-Site, or if the buildings were used only for sales/storage. Hazardous materials such as fuels, lubricants, solvents, metals and others likely were used during past manufacturing activities by Bean Spray Pump Company, and by tenants such as the foundry, auto body shop and printing/lithographic businesses, among others. Details regarding hazardous materials use by these occupants were not available within the researched data sources.

Railroad track spurs also historically extended onto the Site. The former railroad tracks and wooden ties appear to have been removed. Assorted chemicals historically were commonly used for dust suppression and weed control along rail lines.

4.2.3 Soil, Soil Vapor, and Groundwater Quality

4.2.3.1 Prior Studies (pre-2015)

Several prior studies have been completed at the Site that included the collection of soil, soil vapor and ground water samples. These studies are summarized in greater detail in the prior Phase I ESA (Cornerstone, 2015). In soil, elevated concentrations of various metals and petroleum hydrocarbons (mainly total petroleum hydrocarbons [TPH] as diesel and TPH as motor oil) were sporadically detected across the Site. Some of the detected metal and TPH



concentrations in soil exceed current ESLs². Polychlorinated biphenyls (PCBs) also were detected in shallow soil (2-foot depth) at one location at a concentration exceeding residential ESLs.

Analyses of groundwater samples from borings by Secor in 2005 revealed predominantly TPH as diesel, which was detected at up to 12,000,000 μ g/L³. Secor (2005b) stated that "the observed ground water collected from SB-7, SB-8, SB-10, and SB-11 had a noticeable petroleum odor and slight sheen at the surface of the sample. In addition, groundwater samples collected from SB-8 contained drops of apparent free product collecting at the surface of the sample containers." The ESL for TPH as diesel in ground water is 100 μ g/L. Volatile organic compounds (VOCs) and benzene, toluene, ethylbenzene and xylenes (BTEX compounds) were not detected in the groundwater samples except for benzene (at 1.7 μ g/L) and toluene (at 1.3 μ g/L) in one boring. The Water Board's ESLs for benzene and toluene are 0.42 and 40 μ g/L, respectively. During subsequent groundwater sampling by TRC Lowney in 2006, TPH as diesel and TPH as motor oil were detected at 1,910 and 3,520 μ g/L, respectively.

TRC Lowney (2006) also collected soil vapor samples to evaluate potential vapor intrusion concerns from impacted soil and groundwater. Three soil vapor borings were advanced to an approximate depth of 5 feet, the assumed approximate depth of a previously planned parking garage. Detected benzene concentrations (up to 9.2 μ g/m³) exceeded its current residential ESL of 3.2 μ g/m³.

4.2.3.2 Recent Studies (post-2015)

EnviroAssets, Inc. completed a January 28, 2020 report titled *Site Characterization Report and Path to Closure Recommendation*, which included the collection of additional soil, soil vapor and groundwater samples.

EnviroAssets concluded that "Site soils contain impacts from historical Site usage that are below direct exposure ESLs for residential and commercial exposure scenarios with exception of limited shallow areas impacted with diesel range hydrocarbons and the groundwater smear zone in portions of the Site where degraded hydrocarbons persist. The concentration of Nickel in Site soils exceeds construction worker ESLs. Concentrations of volatile organic compounds in soil vapor that exceed vapor intrusion ESLs are limited in area and will be significantly reduced by Site redevelopment soil removal and redevelopment design elements that incorporate only low-occupancy areas including storage areas, mechanical rooms, and an open parking garage in the subsurface level."

EnviroAssets recommended the following:

 Preparation of a Site Management Plan with elements for soil and groundwater that address construction worker contact with impacted soils and groundwater including degraded hydrocarbons and Nickel in soil, proper handling and disposal of impacted soil

² Environmental Screening Levels (ESLs) established by the San Francisco Bay, Regional Water Quality Control Board (January, 2019) are used to screen sites for potential human health concerns where releases of hazardous chemicals have occurred. ESLs are risk-based concentrations derived from standardized equations combining exposure information assumptions with toxicity data. Under most circumstances, the presence of a chemical at concentrations below the corresponding screening level can be assumed not to pose a significant health risk.

³ Exact locations of borings advanced by Secor are difficult to estimate as their report included an unscaled schematic map with limited Site detail.



and groundwater, and procedures to be undertaken in the event that previously undiscovered contamination is discovered.

- Preparation of a Vapor Intrusion Mitigation System Feasibility Study and Design Plan that addresses vapor intrusion concerns and supports a selected mitigation approach.
- Preparation of a Site Asbestos Dust Mitigation Plan (ADMP) consistent with Air Board Airborne Toxic Control Measure (specifically Section 93105 - Construction, Grading, Quarrying, and Surface Mining Operations).
- The establishment of a Site Deed Restriction that requires a Site Management Plan and the recommendations of a Vapor Intrusion Mitigation System Feasibility Study and Design Plan, limits groundwater use, and prevents future redevelopment as single family residential.

The *Site Characterization Report* by EnviroAssets (2020) was approved by the Water Board in a March 10, 2020 letter. The Water Board provided the following comments:

- The source of tetrachloroethene (PCE) in soil vapor is unknown and its extent has not been assessed off-property to the west. The PCE concentration of 4,123 μg/m³ detected in the center of the property near the western property boundary is 275 times the residential ESL of 15 μg/m³ indicating a potential vapor intrusion concern to the future redevelopment.
- Prior to the start of redevelopment, a vapor intrusion mitigation system (VIMS) design report and an operation, maintenance, and monitoring plan should be submitted for Water Board concurrence. These documents need to include the following elements:
 - Soil vapor monitoring external of the building to assess the ongoing soil vapor threat to future building occupants, which can also provide a possible path to eventual closure.
 - Pre-occupancy indoor air monitoring in the building to assess VIMS effectiveness at start up.

In December 2020, Cornerstone excavated 11 test pits at the Site to facilitate the collection of soil samples to better evaluate fill thickness across the Site and obtain additional data to better estimate potential disposal costs for the excess soil that will require off-haul during the planned Site development. One of the test pits (TP-8) was located in an area that was reportedly excavated by the property owner in 2019 for construction of a temporary soil storage basin⁴.

Analyses of soil samples detected concentrations of PCBs, arsenic and lead above residential environmental screening criteria. Total DDT (*i.e.*, the sum of DDD, DDE and DDT) was detected above its TTLC⁵ in one fill sample. Soluble lead concentrations exceeding its STLC⁶

⁴ Based on information provided by Westbank, the storage basin reportedly was used to temporarily store soil generated from one of the property owner's other construction projects. The soil reportedly had excessive moisture and was placed in the basin to allow for drying. Photographs provided by Westbank indicate the basin may have been excavated to an approximate depth of 3 feet.

⁵ The TTLC is the concentration at which a solid waste is considered a hazardous waste, for waste disposal classification purposes, per Title 22 of the California Code of Regulations.



were detected in several fill samples. Fill thicknesses across the Site generally ranged up to approximately 2 to 3 feet except in a few localized areas where greater fill thicknesses were observed. The detected elevated contaminant concentrations were predominantly limited to the undocumented fill.

A redwood structure was encountered at the bottom of the test pit excavated at location TP-8. What appeared to be a redwood cover for the structure was approximately 6 feet below existing grades. The approximate dimensions of the structure were not determined and its purpose is not known⁷. This structure was identified in the general vicinity of where the greatest PCE concentrations were identified in soil vapor and where the greatest TPH concentrations were identified in groundwater during the recent study by EnviroAssets.

4.3 ADDITIONAL ENVIRONMENTAL RECORD SOURCES

The following additional sources of readily ascertainable public information for the Site also were reviewed during this Phase I ESA.

4.3.1 City and County Agency File Review

Cornerstone requested available files pertaining to the Site at the following public agencies: the San Jose Building Department (BD), San Jose Fire Department (FD), and the Santa Clara County Department of Environmental Health (DEH).

The information reviewed during our prior Phase I ESA (Cornerstone, 2015) is summarized in Table 5. No additional recent documents were identified within Building or Fire Department files and a representative of the DEH indicated that they have no files pertaining to the Site.

Table 5. File Review Information

Agency Name	Date	Conument	Domayira
202 Basse		Occupant	Remarks
			D 11 11 11 11 11 11 11 11 11 11 11 11 11
BD	1949	FMC/Niagara	Building permit for office alterations. The owner is listed as
		Chemical	Food Machinery and Chemical Corporation, Niagara
			Chemical Division.
BD	1970	Independent	Electrical permit noting that the building was used as a paper
		Paper Stock Co.	plant.
BD	1970	Fibreboard	Building and plumbing permits. Waste paper handling was
		Corporation	noted.
FD	1989	Independent	Inspection report requiring sprinkler system upgrades for a
		Paper Stock Co.	newspaper yard and a structure with a corrugated metal roof.
FD	1989	Independent	Incident report pertaining to a scrap newspaper fire.
		Paper Stock Co.	
220 Basse	220 Bassett Street		
BD	1979	Independent	Electrical permit; use noted as "bailer of paper."
		Paper Stock Co.	

⁶ The STLC is the soluble constituent concentration at which a solid waste is considered hazardous per Title 22 California Code of Regulations, and is pertinent when evaluating waste disposal options.

⁷ Based on our review of historical Sanborn Maps (Cornerstone, 2015), in 1915 the area of the encountered redwood structure appeared to be near a building occupied by the Bean Spray Pump Co. that was used as a "pump and engine warehouse". The warehouse building was demolished by 1956 and the area remained as undeveloped land and/or storage yard area.



331 Terraine Street			
BD	1959	Metro Metal	Building permit for interior alterations to a foundry and shop
		Products	offices.
BD	1971	Industrial Tube	Permit for natural gas.
		and Steel	-
333 Terra	ine Stree	t	
BD	2006	NA	Electrical permit for a temporary power pole.
335 Terra	ine Stree	t	
BD	1940	FMC	Building permit for an industrial building.
201 West	Julian St	reet	
BD	1986	NA	Permit to demolish all improvements.
217 West	Julian St	reet	
BD	1930	FMC	Building and electrical permit.
BD	1933	FMC	Permit to alter and build a sales room and private garage.
BD	1937	FMC	Building permit for alterations.
BD	1951	FMC	Building permit to alter interior of a 1 story industrial building.
BD	1954	NA	Permit to alter front of an industrial building for an office and
			display room.
BD	1955	IBM Corporation	Building permits to alter a 1-story industrial building.
			Warehouse and office uses are noted.
BD	1956	IBM Corporation	Building permit to alter a 2-story industrial building to be
			occupied for office and research purposes.
FD	1972	Ad Arts Building	Building inspection report noting tenants/uses as Kenneth
			Printing, Save-A-Buck Furniture and Appliances, Advertising
			Signs, D&R Press and picture frame workshop. Paint, thinner,
			duplicating fluid and solvent were noted to be present.
FD	1975	Sun Advertising	Inspection report. No violations indicative of hazardous
			materials spills were reported.
FD	1973	Max H. Creech/	Inspection reports noting that the business had a flammable
	to	D&R Press	liquids permit and moved to Campbell in 1984. The FD
	1984		inspector noted in 1981 that "housekeeping and trash very
			messy and unsafe" and "oil rags not in metal receptacle."

In addition to the documents listed in Table 5, Building Department files contained an Environmental Impact Report (EIR) and numerous related documents pertaining to the previously planned Brandenburg Mixed Use Project/North San Pedro Housing Sites, which included the Site and other properties in the general vicinity.

SECTION 5: PHYSICAL SETTING

We reviewed readily available geologic and hydrogeologic information to evaluate the likelihood that chemicals of concern released on a nearby property could pose a significant threat to the Site and/or its intended use.



5.1 RECENT USGS TOPOGRAPHIC MAP

A 1980 USGS 7.5 minute topographic map was reviewed to evaluate the physical setting of the Site. The Site's elevation is approximately 80 feet above mean sea level; topography in the vicinity of the Site slopes downward gently to the northwest, towards the San Francisco Bay.

5.2 HYDROGEOLOGY

Based on our experience and prior on-Site studies described in Section 4.2, the shallow groundwater beneath the Site is likely present at depths of approximately 15 to 20 feet. Groundwater likely flows toward the north or northwest.

SECTION 6: HISTORICAL USE INFORMATION

The objective of the review of historical use information is to develop a history of the previous uses of the Site and surrounding area in order to help identify the likelihood of past uses having led to Recognized Environmental Conditions at the property. The ASTM standard requires the identification of all obvious uses of the property from the present back to the property's first developed use, or back to 1940, whichever is earlier, using reasonably ascertainable standard historical sources.

6.1 HISTORICAL SUMMARY OF SITE

The historical sources reviewed are summarized below. The results of our review of these sources are summarized in Table 6.

- Historical Aerial Photographs: We reviewed aerial photographs dated between 1939 and 2012 obtained from EDR of Shelton, Connecticut; copies of aerial photographs reviewed are presented in Appendix B.
- Historical Topographic Maps: We reviewed USGS 15-minute and 7.5-minute historical topographic maps dated 1899, 1953, 1961, 1968, 1973 and 1980; copies of historical topographic maps reviewed are presented in Appendix B.
- Historical Fire Insurance Maps: We reviewed Sanborn fire insurance maps dated 1884, 1891, 1915, 1950 and 1969 obtained from EDR; copies of Sanborn maps are presented in Appendix B.



Table 6. Summary of Historical Source Information for Site

Date	Source	Comments
1884	Sanborn map	No on-Site structures are depicted.
1899 to 1980	Topographic	The Site is shown within the urban developed area of San Jose.
	maps	Specific Site details are not depicted.
1891	Sanborn map	The Site is shown to be occupied by a cooper shop (A. Lorentz
		Cooper), Ropers Fruit Packing Depot and a dwelling.
1915	Sanborn map	The Site is shown to be occupied by A. Lorentz Cooperage and Bean Spray Pump Company. Railroad track spurs are shown to bisect the Site.
		Bean Spray Pump Company facilities are shown to have included a pump & engine warehouse, "spray mixing" and "spray storage" structures, machine shops, an engine repairing area, a tool room, a building labeled "iron cutting & sheet metal works" and an office area.
		At the cooper shop, a barrel furnace and barrel storage areas are depicted; notes indicate that wood shavings were used as a fuel source.
1939, 1948, 1950, 1956, 1968, 1974 and 1982	Aerial photograph	The Site is shown to be occupied by several commercial/industrial buildings. The structures and Site uses appear consistent with those depicted on the 1915 to 1969 Sanborn maps. Railroad track spurs are shown to bisect the Site.
		On the 1974 and 1982 photographs, two additional structures on the northwestern portion of the Site (fronting Bassett Street) and exterior storage of waste paper is apparent (consistent with occupancy by Independent Paper Stock Company, as noted in BD files).
1950	Sanborn map	The Site is shown to be occupied by a U.S. Government canned goods warehouse, and an auto body shop with paint spraying and tire warehouses. Three structures are show on the northern corner of the Site that are labeled "agricultural insecticides." Railroad track spurs are shown to bisect the Site.
1969	Sanborn map	The Site is shown to be occupied by a foundry, a lithographing business, a furniture store and a junk yard. The structures on the northern corner of the Site (formerly labeled "agricultural insecticides") are shown to be used for miscellaneous storage and a drayage warehouse. Railroad track spurs are shown to bisect the Site.
1993 to 2012	Aerial photograph	The former on-Site structures on the southern portion of the Site appear to have been demolished between 1982 and 1993. Those on the northern portion of the Site appear to have been demolished during the mid-1990s. The Site appears to have since remained mainly as undeveloped land; during the mid-2000s, the southwestern portion of the Site appears to have been used as a temporary parking lot or storage area.



6.1.1 City Directory Review

To obtain additional information regarding past tenants, business directories including city, cross reference and telephone directories were reviewed, if available, at approximately five year intervals for the years spanning 1922 through 2013. A summary of the city directory listings for commercial occupants is presented in Table 7; the acquired city directory report is presented in Appendix C.

Table 7. City Directory Listings

Date	Occupants		
206 Bassett Street			
1950 and 1955	Food Machinery & Chemical Corporation, Niagara Chemical Division		
1957	Refrigeration Maintenance, Inc.		
1960	Robert Le Roy Upholstery		
1966	Sur T Drayage, Inc.		
1975	Independent Paper Stock Company		
331 Terraine Str	reet		
1960	Metro Metal Products Foundry		
1963	Metro Metal Products Foundry and Cal Tech Systems, Inc.		
1966	Consolidated Terminals		
1970 and 1975	Industrial Tube & Steel Company		
341 Terraine Str			
1957	North American Van Lines and Mershon Moving Company		
1966 and 1970	Marcus Products Company car polishing products		
201 West Julian			
1930 to 1945	Lorentz & Sons Coopers		
1950	Murrays Auto Painters		
1960 to 1975	Save A Buck Furniture		
217 West Julian			
1930	John Bean Manufacturing Company Spraying Machinery and Food Machinery		
	Corporation Spraying Machinery		
1935	John Bean Manufacturing Company and Farmers Service Company		
1940	John Bean Division of Food Machinery Corporation		
1945	Bean Cutler Division of Food Machinery Corporation		
1950	Reserved Corps and USA Organized		
1955	International Business Machines Corporation (IBM) research and development		
	laboratory		
1963 to 1975	Noted to be occupied by multiple occupants including Dugdale & Erich, Inc., Inland		
	Sales Company, and T&G Lithographic Company Inc. Typographic Service, Ad		
	Mail Letter Shop, San Jose Printing Equipment Company, Sun Advertising,		
	Typographic Arts, Picture Frame Workshop, Kenneth Printing, Campagna Signs,		
4000	and National Divers Manufacturing, among others.		
1980	Advantic and Sun Advertising Company		
1985	Randazzo's Enterprises, Inc.		

6.2 HISTORICAL SUMMARY OF SITE VICINITY

Based on our review of the information described in Section 6.1, the general Site vicinity was developed by the late 1800s with a variety of commercial businesses including various fruit packing facilities, freight and warehouse businesses, a winery, a lumber yard and box manufacturing facilities, among others. A public school also was present to the southeast of the



Site, across West Julian Street. An increase in commercial development is apparent during the early 1900s and mainly commercial use of the general vicinity appears to have continued through subsequent decades. Several commercial properties were vacated during the 1980s to facilitate construction of Highway 87 adjacent to the southwest of the Site.

SECTION 7: SITE RECONNAISSANCE

We performed a Site reconnaissance to evaluate current Site conditions and to attempt to identify Site Recognized Environmental Conditions. The results of the reconnaissance are discussed below. Additional Site observations are summarized in Table 8 in Section 7.2. Photographs of the Site are presented in Section 7.2.1.

7.1 METHODOLOGY AND LIMITING CONDITIONS

To observe current Site conditions (readily observable environmental conditions indicative of a significant release of hazardous materials), Cornerstone staff Stason I. Foster, P.E. visited the Site on January 13, 2021. The Site reconnaissance was conducted by walking representative areas of the Site and the Site periphery. Cornerstone staff only observed those areas that were reasonably accessible, safe, and did not require movement of equipment, materials or other objects. Physical obstructions that limited our ability to view the ground surface at the Site included tall grass and brush in some areas.

7.2 OBSERVATIONS

At the time of our visit, the Site was undeveloped land covered in some areas by tall grass and brush. Concrete pavements were observed to cover a portion of APN 259-24-020. Several vehicles were parked on the southern portion of the Site. No hazardous materials were observed on-Site.

Table 8. Summary of Readily Observable Site Features

General Observation	Comments
Aboveground Storage Tanks	Not Observed
Agricultural Wells	Not Observed
Air Emission Control Systems	Not Observed
Boilers	Not Observed
Burning Areas	Not Observed
Chemical Mixing Areas	Not Observed
Chemical Storage Areas	Not Observed
Clean Rooms	Not Observed
Drainage Ditches	Not Observed
Elevators	Not Observed
Emergency Generators	Not Observed
Equipment Maintenance Areas	Not Observed
Fill Placement	Not Observed
Groundwater Monitoring Wells	Not Observed
High Power Transmission Lines	Not Observed
Hoods and Ducting	Not Observed
Hydraulic Lifts	Not Observed
Incinerator	Not Observed
Petroleum Pipelines	Not Observed



Petroleum Wells	Not Observed
Ponds or Streams	Not Observed
Railroad Lines	Not Observed
Row Crops or Orchards	Not Observed
Stockpiles of Soil or Debris	Not Observed
Sumps or Clarifiers	Not Observed
Transformers	Not Observed
Underground Storage Tanks	Not Observed
Vehicle Maintenance Areas	Not Observed
Vehicle Wash Areas	Not Observed
Wastewater Neutralization Systems	Not Observed

The comment "Not Observed" does not warrant that these features are not present on-Site; it only indicates that these features were not readily observed during the Site visit.

7.2.1 Site Photographs



Photograph 1. View of the Site looking north towards Bassett Street.



Photograph 3. Central portion of the Site looking east towards Terrain Street.



Photograph 2. Northern portion of the Site, looking west towards Highway 87.



Photograph 4. View of the Site looking south.



SECTION 8: ENVIRONMENTAL QUESTIONNAIRE AND INTERVIEWS

8.1 ENVIRONMENTAL QUESTIONNAIRE / OWNER INTERVIEW

To help obtain information on current and historical Site use and use/storage of hazardous materials on-Site, we provided an environmental questionnaire to Westbank and asked that it be forwarded to the Site owner for completion. The completed questionnaire was not returned to us as of the date of this report.

8.2 INTERVIEWS WITH PREVIOUS OWNERS AND OCCUPANTS

Contact information for previous Site owners and occupants was not provided to us. Therefore, interviews with previous Site owners and occupants could not be performed.

SECTION 9: FINDINGS, OPINIONS AND CONCLUSIONS (WITH RECOMMENDATIONS)

Cornerstone performed this Phase I ESA in general accordance with ASTM E1527-13 to support Westbank in evaluation of Recognized Environmental Conditions. Our findings, opinions and conclusions are summarized below.

9.1 HISTORICAL SITE USAGE

Based on the information obtained during this study, the Site was developed during the late 1800s with a fruit packing depot and a cooper shop. In approximately 1908, Bean Spray Pump Company constructed a manufacturing facility on-Site. A variety of pesticide spraying equipment along with water well pumps and single cylinder engines appear to have been manufactured on-Site by Bean Spray Pump Company, which changed its name to John Bean Manufacturing Company in 1928 and to Food Machinery Corporation in 1929. In 1943, Food Machinery Corporation acquired the Niagara Sprayer & Chemical Company, an independent manufacturer of insecticides and fungicides including sulphur, copper and lead-arsenate compounds, as well as organochlorine pesticides such as DDT. In 1948, Food Machinery Corporation changed its name to Food Machinery and Chemical Corporation (it was later changed to FMC Corporation).

An auto body shop with paint spraying and tire warehouses replaced the former cooper shop by approximately 1950, and was later replaced by a furniture store and a junk yard.

From at least 1949 to 1955, three structures located on the northern corner of the Site were occupied by FMC's Niagara Chemical Division (these structures are labeled "agricultural insecticides" on the 1950 Sanborn map). By 1969, these structures were used for miscellaneous storage and a drayage warehouse. During the 1970s, the northwestern portion of the Site was occupied by Fibreboard Corporation and its subsidiary Independent Paper Stock Company.

On-Site equipment manufacturing by Bean Spray Pump Company appears to have been discontinued by 1950 and the main factory buildings were then occupied by a US Government canned goods warehouse (1950), an IBM research and development laboratory (mid-1950s), Metro Metal Products Foundry and Industrial Tube & Steel Company (late 1950s to 1970s), and



T&G Lithographic Company and various printing/advertising businesses (1960s to 1980s), among others.

The former on-Site structures on the southern portion of the Site appear to have been demolished between 1982 and 1993. Those on the northern portion of the Site appear to have been demolished during the mid-1990s. The Site has since remained mainly as undeveloped land; during the mid-2000s, the southwestern portion of the Site appears to have been used as a temporary parking lot or storage area.

9.2 CHEMICAL STORAGE AND USE

No hazardous materials were observed on-Site at the time of our visit.

Bean Spray Pump Company historically sold "Bean Spray Arsenate of Lead" at the Site; leadarsenate was a commonly used pesticide at that time. This finding is consistent with the 1915 Sanborn map that shows on-Site buildings labeled as "spray mixing" and "spray storage."

FMC's Niagara Chemical Division also occupied three structures on the northern portion of the Site. These structures are labeled "agricultural insecticides" on the 1950 Sanborn map. Although Niagara Chemical was a manufacturer of insecticides and fungicides, it is not known if manufacturing was conducted on-Site, or if the buildings were used only for sales/storage. Hazardous materials such as fuels, lubricants, solvents, metals and others likely were used during past manufacturing activities by Bean Spray Pump Company, and by tenants such as the foundry, auto body shop and printing/lithographic businesses, among others. Details regarding hazardous materials use by these occupants were not available within the data sources researched during this study.

Railroad track spurs also historically extended onto the Site. The former railroad tracks and wooden ties appear to have been removed. Assorted chemicals historically were commonly used for dust suppression and weed control along rail lines.

9.3 SOIL, SOIL VAPOR, AND GROUNDWATER QUALITY

Several prior studies have been completed at the Site that included the collection of soil, soil vapor and groundwater samples. In soil, elevated concentrations of various metals, petroleum hydrocarbons (mainly TPH as diesel and TPH as motor oil), asbestos and PCBs were sporadically detected across the Site. Some of the detected concentrations in soil exceed current residential screening levels. In some samples, soluble lead was detected at concentrations exceeding its STLC and total DDT was detected exceeding its TTLC.

Analyses of groundwater samples from borings by Secor in 2005 revealed predominantly TPH as diesel, which was detected at up to 12,000,000 μ g/L. Secor (2005b) stated that "the observed ground water collected from SB-7, SB-8, SB-10, and SB-11 had a noticeable petroleum odor and slight sheen at the surface of the sample. In addition, groundwater samples collected from SB-8 contained drops of apparent free product collecting at the surface of the sample containers." The Water Board's ESL for TPH as diesel in groundwater is 100 μ g/L. VOCs and BTEX compounds were not detected in the groundwater samples except for benzene (at 1.7 μ g/L) and toluene (at 1.3 μ g/L) in one boring. The Water Board's ESLs for benzene and toluene are 1.0 and 40 μ g/L, respectively. During subsequent groundwater sampling by TRC Lowney in 2006, TPH as diesel and TPH as motor oil were detected at 1,910 and 3,520 μ g/L,



respectively. TPH as diesel and TPH as motor oil were detected in groundwater in 2019 by EnviroAssets at up to $120,000 \mu g/L$ and $86,000 \mu g/L$, respectively.

During soil vapor Sampling in 2019 by EnviroAssets, several VOCs were detected at concentrations exceeding residential ESLs, including carbon tetrachloride, chloroform, PCE, trichloroethene (TCE), benzene and ethylbenzene. PCE appears be the predominant chemical of concern in soil vapor. PCE was detected in soil vapor at up to 4,123 μ g/m³; its residential ESL is 15 μ g/m³.

A redwood structure was encountered at the bottom of test pit TP-8 during soil sampling in December 2020 by Cornerstone. What appeared to be a redwood cover for the structure was approximately 6 feet below existing grades. The approximate dimensions of the structure were not determined and its purpose is not known. This structure was identified in the general vicinity of where the greatest PCE concentrations were identified in soil vapor and where the greatest TPH concentrations were identified in groundwater during the recent study by EnviroAssets. We recommend the Site Management Plan described in Section 9.4 be expanded to include protocols to remove the structure including post-removal soil sampling and any necessary permits for its removal that may be required by the DEH and/or Fire Department.

9.4 REGULATORY STATUS

The Site is an open CPS case under Water Board oversight. In a March 10, 2020 letter, the Water Board approved the 2020 *Site Characterization Report* by EnviroAssets, which recommended 1) preparation of a Site Management Plan, 2) preparation of a Vapor Intrusion Mitigation System Feasibility Study and Design Plan, 3) preparation of a Site Asbestos Dust Mitigation Plan (ADMP), and 4) the establishment of a Deed Restriction for the Site that, among other requirements, would prohibit certain future uses of the Site.

Prior to the start of redevelopment, the Water Board required that a vapor intrusion mitigation system design report and an operation, maintenance, and monitoring plan be submitted for Water Board concurrence. To facilitate the planned development, we recommend continued coordination with the Water Board.

9.5 LANDOWNER LIABILITY PROTECTIONS

The Small Business Liability Relief and Brownfields Revitalization Act, ("Brownfields Amendments") enacted in 2002, amended the Comprehensive Environmental Response, Compensation and Liability Act (CERCLA), to provide important liability limitations for landowners that qualify as *bona fide prospective purchasers*, *contiguous property owners*, or *innocent landowners* (often referred to as "landowner liability protections" or "LLPs"). The ASTM E 1527-13 practice is intended to permit a *user* to satisfy one of the requirements to qualify for LLPs. To establish and preserve certain liability protections, other requirements also must be met, including taking "Reasonable Steps" to stop any continuing release, prevent any threatened future release, and prevent or limit any human, environmental or natural resource exposure to any previous release, among others.

Westbank should consider negotiating a Prospective Purchaser Agreement (PPA) with the Water Board prior to acquiring the Site. A PPA is a tool used by regulatory agencies that encourages the redevelopment of contaminated property that remains underutilized due to potential liability issues. A PPA is a contract between the agency and the prospective purchaser of a contaminated property that allows the prospective purchaser to acquire the property, after



meeting certain conditions, and reduces liability. The California Land Reuse and Revitalization Act (CLRRA) is another option that provides liability protections to a prospective purchaser interested in developing a brownfields property.

Due to known Recognized Environmental Conditions at the Site, we recommend consulting with an environmental attorney regarding liabilities associated with acquiring the Site. Appropriate measures also should be employed to establish and preserve available liability protections. Consideration also should be given to acquiring environmental insurance to help protect against the liabilities associated with the known and potentially unknown presence of hazardous materials that may adversely impact the Site.

9.6 POTENTIAL ENVIRONMENTAL CONCERNS WITHIN THE SITE VICINITY

Based on the information obtained during this study, no hazardous material spill incidents have been reported in the Site vicinity that would be likely to significantly impact the Site. However, as is typical to many commercial areas, several facilities in the vicinity were reported as hazardous materials users. If leaks or spills occur at these facilities, contamination could impact the Site, depending upon the location of the property, the magnitude of the release, and the effectiveness of cleanup efforts.

9.7 DATA GAPS

ASTM Standard Designation E 1527-13 requires the Environmental Professional to comment on significant data gaps that affect our ability to identify Recognized Environmental Conditions. A data gap is a lack of or inability to obtain information required by ASTM Standard Designation E 1527-13 despite good faith efforts by the Environmental Professional to gather such information. A data gap by itself is not inherently significant; it only becomes significant if it raises reasonable concerns. The following data gaps were identified:

Contact information for the former occupants and owners of the Site was not provided to us. Thus, former occupants and owners were not interviewed during this study. Additionally, the environmental questionnaire was not completed by the property owner. The general environmental setting of the Site appears to have been established based on the information reviewed from other data sources. However, these individuals may have knowledge of the Site that is not otherwise readily available or apparent. Thus, the absence of these interviews and the questionnaire that was not completed by the property owner may diminish our ability to identify Recognized Environmental Conditions.

9.8 DATA FAILURES

As described by ASTM Standard Designation E 1527-13, a data failure occurs when all of the standard historical sources that are reasonably ascertainable and likely to be useful have been reviewed and yet the historical research objectives have not been met. Data failures are not uncommon when attempting to identify the use of a Site at five year intervals back to the first use or to 1940 (whichever is earlier). ASTM Standard Designation E 1527-13 requires the Environmental Professional to comment on the significance of data failures and whether the data failure affects our ability to identify Recognized Environmental Conditions. A data failure by itself is not inherently significant; it only becomes significant if it raises reasonable concerns. The following data failures were identified:



Due to the long developed history of the Site, detailed information concerning past Site
operations by some occupants was not readily available from the information sources
reviewed during this study. The lack of this data can diminish our ability to identify
Recognized Environmental Conditions.

9.9 RECOGNIZED ENVIRONMENTAL CONDITIONS

Cornerstone has performed this Phase I ESA in general conformance with the scope and limitations of ASTM E 1527-13. This assessment identified the following Recognized Environmental Conditions.

 As an apparent result of prior industrial activities at the Site, impacted soil, soil vapor and groundwater have been identified at the Site. At some locations, the detected contaminant concentrations exceed current residential screening levels and/or hazardous waste thresholds.

SECTION 10: LIMITATIONS

Cornerstone performed this Phase I ESA to support Westbank in evaluation of Recognized Environmental Conditions associated with the Site. Westbank understands that no Phase I ESA can wholly eliminate uncertainty regarding the potential for Recognized Environmental Conditions to be present at the Site. This Phase I ESA is intended to reduce, but not eliminate, uncertainty regarding the potential for Recognized Environmental Conditions. Westbank understands that the extent of information obtained is based on the reasonable limits of time and budgetary constraints.

Findings, opinions, conclusions and recommendations presented in this report are based on readily available information, conditions readily observed at the time of the Site visit, and/or information readily identified by the interviews and/or the records review process. Phase I ESAs are inherently limited because findings are developed based on information obtained from a non-intrusive Site evaluation. Cornerstone does not accept liability for deficiencies, errors, or misstatements that have resulted from inaccuracies in the publicly available information or from interviews of persons knowledgeable of Site use. In addition, publicly available information and field observations often cannot affirm the presence of Recognized Environmental Conditions; there is a possibility that such conditions exist. If a greater degree of confidence is desired, soil, groundwater, soil vapor and/or air samples should be collected by Cornerstone and analyzed by a state-certified laboratory to establish a more reliable assessment of environmental conditions.

Cornerstone acquired an environmental database of selected publicly available information for the general area of the Site. Cornerstone cannot verify the accuracy or completeness of the database report, nor is Cornerstone obligated to identify mistakes or insufficiencies in the information provided (ASTM E 1527-13, Section 8.1.3). Due to inadequate address information, the environmental database may have mapped several facilities inaccurately or could not map the facilities. Releases from these facilities, if nearby, could impact the Site.

Westbank may have provided Cornerstone environmental documents prepared by others. Westbank understands that Cornerstone reviewed and relied on the information presented in these reports and cannot be responsible for their accuracy.

This report, an instrument of professional service, was prepared for the sole use of Westbank and may not be reproduced or distributed without written authorization from Cornerstone. It is



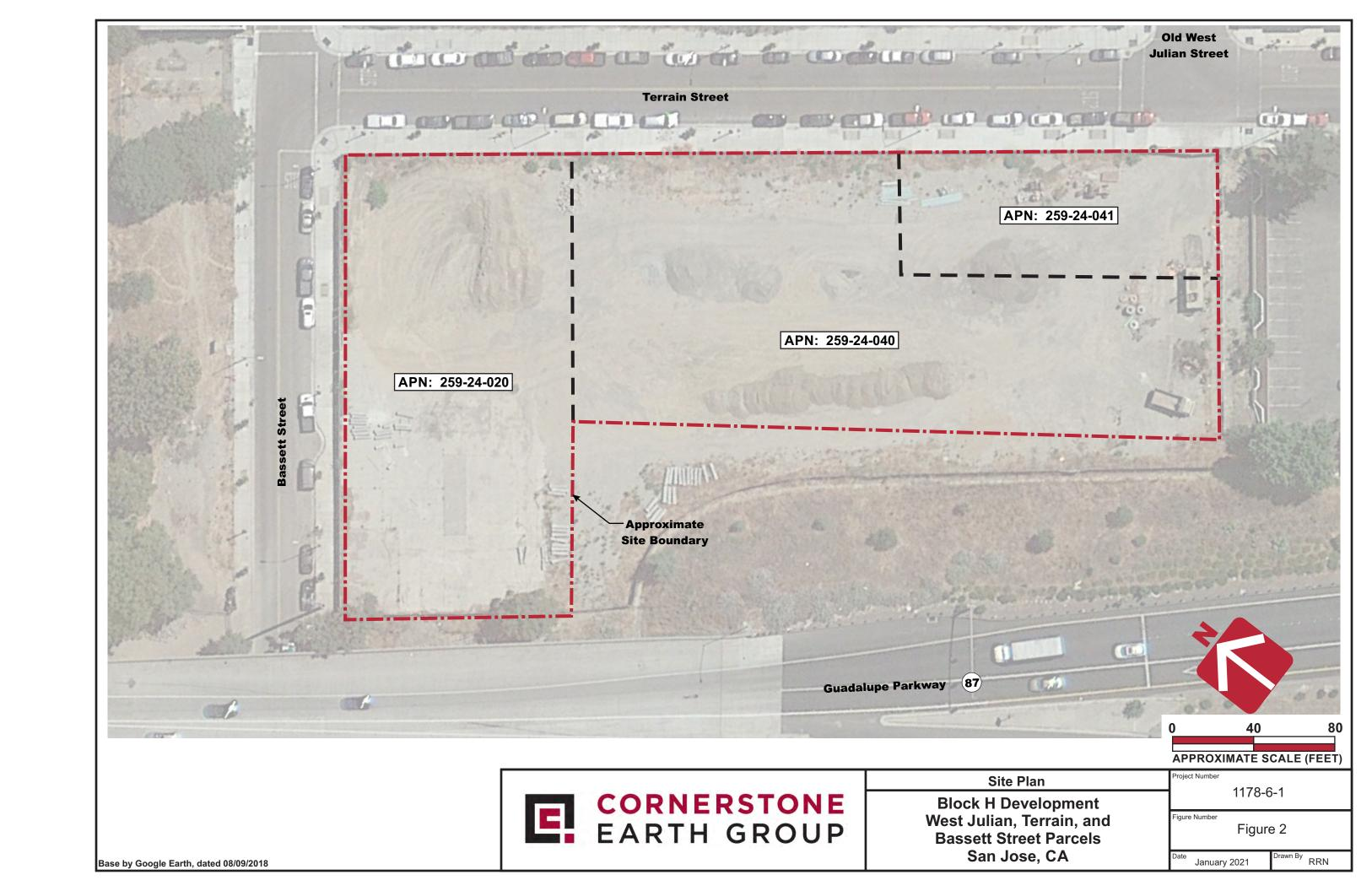
valid for 180 days. An electronic transmission of this report may also have been issued. While Cornerstone has taken precautions to produce a complete and secure electronic transmission, please check the electronic transmission against the hard copy version for conformity.

Cornerstone makes no warranty, expressed or implied, except that our services have been performed in accordance with the environmental principles generally accepted at this time and location.

SECTION 11: REFERENCES

- Azure Environmental. August 4, 2003. Corrective Action Closure Report, 206 Bassett Street, San Jose, California.
- CalEPA. September 2010. Use of California Human Health Screening Levels (CHHSLs) in Evaluation of Contaminated Properties. January 2005, updated September 23, 2010.
- Duverge, Dylan Jacques. December 2011. Establishing Background Arsenic in Soil of the Urbanized San Francisco Bay Region.
- Regional Water Quality Control Board. December 2013. Screening for Environmental Concerns at Sites with Contaminated Soil and Groundwater.
- Secor. September 14, 2005a. Phase I Environmental Site Assessment Report, San Pedro and Julian Streets, San Jose, California.
- Secor. December 6, 2005b. Phase II Environmental Site Assessment Report, San Pedro and Julian Streets, San Jose, California.
- Secor. January 25, 2006. Human Health Risk Assessment, 170 Bassett Street, 355 N. San Pedro Street and 235 W. Julian Street, San Jose, California.
- TRC Lowney. November 21, 2006. Soil, Soil Vapor and Ground Water Quality Evaluation, 235 Julian Street, San Jose, California.
- USEPA. January 2015. Regional Screening Levels for Chemical Contaminants at Superfund Sites.







APPENDIX A - DATABASE SEARCH REPORT

Phase I ESA Update

201, 217 & 235 West Julian Street San Jose, CA 95110

Inquiry Number: 6316349.2s

December 30, 2020

The EDR Radius Map™ Report



6 Armstrong Road, 4th floor Shelton, CT 06484 Toll Free: 800.352.0050 www.edrnet.com

TABLE OF CONTENTS

SECTION	PAGE
Executive Summary	ES1
Overview Map.	2
Detail Map.	3
Map Findings Summary.	_ 4
Map Findings	_ 9
Orphan Summary	. 657
Government Records Searched/Data Currency Tracking	GR-1
GEOCHECK ADDENDUM	

GeoCheck - Not Requested

Thank you for your business.Please contact EDR at 1-800-352-0050 with any questions or comments.

Disclaimer - Copyright and Trademark Notice

This Report contains certain information obtained from a variety of public and other sources reasonably available to Environmental Data Resources, Inc. It cannot be concluded from this Report that coverage information for the target and surrounding properties does not exist from other sources. NO WARRANTY EXPRESSED OR IMPLIED, IS MADE WHATSOEVER IN CONNECTION WITH THIS REPORT. ENVIRONMENTAL DATA RESOURCES, INC. SPECIFICALLY DISCLAIMS THE MAKING OF ANY SUCH WARRANTIES, INCLUDING WITHOUT LIMITATION, MERCHANTABILITY OR FITNESS FOR A PARTICULAR USE OR PURPOSE. ALL RISK IS ASSUMED BY THE USER. IN NO EVENT SHALL ENVIRONMENTAL DATA RESOURCES, INC. BE LIABLE TO ANYONE, WHETHER ARISING OUT OF ERRORS OR OMISSIONS, NEGLIGENCE, ACCIDENT OR ANY OTHER CAUSE, FOR ANY LOSS OF DAMAGE, INCLUDING, WITHOUT LIMITATION, SPECIAL, INCIDENTAL, CONSEQUENTIAL, OR EXEMPLARY DAMAGES. ANY LIABILITY ON THE PART OF ENVIRONMENTAL DATA RESOURCES, INC. IS STRICTLY LIMITED TO A REFUND OF THE AMOUNT PAID FOR THIS REPORT. Purchaser accepts this Report "AS IS". Any analyses, estimates, ratings, environmental risk levels or risk codes provided in this Report are provided for illustrative purposes only, and are not intended to provide, nor should they be interpreted as providing any facts regarding, or prediction or forecast of, any environmental risk for any property. Only a Phase I Environmental Site Assessment performed by an environmental professional can provide information regarding the environmental risk for any property. Additionally, the information provided in this Report is not to be construed as legal advice.

Copyright 2020 by Environmental Data Resources, Inc. All rights reserved. Reproduction in any media or format, in whole or in part, of any report or map of Environmental Data Resources, Inc., or its affiliates, is prohibited without prior written permission.

EDR and its logos (including Sanborn and Sanborn Map) are trademarks of Environmental Data Resources, Inc. or its affiliates. All other trademarks used herein are the property of their respective owners.

EXECUTIVE SUMMARY

A search of available environmental records was conducted by Environmental Data Resources, Inc (EDR). The report was designed to assist parties seeking to meet the search requirements of EPA's Standards and Practices for All Appropriate Inquiries (40 CFR Part 312), the ASTM Standard Practice for Environmental Site Assessments (E 1527-13), the ASTM Standard Practice for Environmental Site Assessments for Forestland or Rural Property (E 2247-16), the ASTM Standard Practice for Limited Environmental Due Diligence: Transaction Screen Process (E 1528-14) or custom requirements developed for the evaluation of environmental risk associated with a parcel of real estate.

TARGET PROPERTY INFORMATION

ADDRESS

201, 217 & 235 WEST JULIAN STREET SAN JOSE, CA 95110

COORDINATES

Latitude (North): 37.3394390 - 37° 20' 21.98" Longitude (West): 121.8979610 - 121° 53' 52.65"

Universal Tranverse Mercator: Zone 10 UTM X (Meters): 597621.5 UTM Y (Meters): 4132894.0

Elevation: 83 ft. above sea level

USGS TOPOGRAPHIC MAP ASSOCIATED WITH TARGET PROPERTY

Target Property Map: 5640416 SAN JOSE WEST, CA

Version Date: 2012

AERIAL PHOTOGRAPHY IN THIS REPORT

Portions of Photo from: 20140606 Source: USDA

Target Property Address: 201, 217 & 235 WEST JULIAN STREET SAN JOSE, CA 95110

MAP ID	SITE NAME	ADDRESS	DATABASE ACRONYMS	RELATIVE ELEVATION	DIST (ft. & mi.) DIRECTION
A1	NSP BLOCK H DEVELOPM	201 WEST JULIAN STRE	RCRA NonGen / NLR		TP
A2	LORENTZ & SONS	201 W JULIAN ST	SEMS-ARCHIVE		TP
A3	NSP BLOCK H DEVELOPM	201 WEST JULIAN STRE	FINDS		TP
A4	NSP BLOCK H DEVELOPM	201 WEST JULIAN STRE	HAZNET, HWTS		TP
A5	NSP BLOCK H DEVELOPM	201 WEST JULIAN STRE	ECHO		TP
A6	BEAN SPRAY PUMP CO	217 W JULIAN ST	EDR Hist Auto		TP
A7	235 WEST JULIAN STRE	235 WEST JULIAN STRE	CPS-SLIC, BROWNFIELDS, CERS		TP
A8	235 WEST JULIAN STRE	235 WEST JULIAN STRE	FINDS		TP
A9	NORTH SAN PEDRO APAR	201 BASSETT ST	CERS	Lower	1 ft.
A10	NORTH SAN PEDRO APAR	201 BASSETT STREET	CPS-SLIC, HAZNET, CIWQS	Lower	1 ft.
A11	BRANDENBURG PROPERTI	330 TERRAINE ST	LUST, CDL, HIST UST, Cortese, CERS	Higher	79, 0.015, East
B12	R P M AUTOMOTIVE REP	221 W JULIAN ST	EDR Hist Auto	Higher	131, 0.025, ESE
B13	C & H AUTOBODY & REP	185 W JULIAN STREET	CUPA Listings, CERS	Higher	132, 0.025, ESE
B14	BRANDENBURG PROPERTI	185 JULIAN W	LUST, Cortese, CERS	Higher	133, 0.025, ESE
C15	VERIZON WIRELESS MAR	255 W JULIAN ST ROOF	HAZMAT	Higher	162, 0.031, SSE
C16	VERIZON WIRELESS: MA	255 W JULIAN ST	CUPA Listings	Higher	162, 0.031, SSE
B17	NORTH SAN PEDRO SQUA	BOUNDED BY W. JULIAN	CPS-SLIC, BROWNFIELDS	Higher	217, 0.041, ENE
B18	A-CALL CARPET CLEANE	153 W JULIAN ST	CUPA Listings	Higher	258, 0.049, East
B19	NORTH OF JULIAN DEMO	153 W JULIAN ST	RCRA-SQG	Higher	258, 0.049, East
B20	BRANDENBERG, STAEDLE	153 W JULIAN ST	SEMS-ARCHIVE, CPS-SLIC, WDS, CERS	Higher	258, 0.049, East
B21	SCR-BRANDENBURG FAMI	153 JULIAN	Cortese, ENF, HIST CORTESE	Higher	258, 0.049, East
B22	BRANDENBURG PROPERTI	160 JULIAN W	LUST, Cortese, CERS	Higher	285, 0.054, ESE
B23	ESTENSEN MOTOR SERVI	160 W JULIAN ST	EDR Hist Auto	Higher	287, 0.054, ESE
B24	BRANDENBURG PROPERTI	160 W JULIAN ST	LUST	Higher	287, 0.054, ESE
B25	BRANDENBURG PROPERTI	160 W JULIAN ST	HIST LUST	Higher	287, 0.054, ESE
B26	FOSTER JOHN	162 W JULIAN ST	EDR Hist Auto	Higher	290, 0.055, East
B27	SAN PEDRO SQUARE RES	171 WEST JULIAN	RCRA NonGen / NLR	Higher	329, 0.062, East
D28	BRANDENBURG PROPERTI	355 N SAN PEDRO	LUST, HIST LUST	Higher	343, 0.065, NE
B29	BOSSHARDT H C	299 N SAN PEDRO ST	EDR Hist Auto	Higher	372, 0.070, East
D30	BRANDENBURG PROPERTI	345 SAN PEDRO N	LUST, Cortese, CERS	Higher	403, 0.076, NE
E31	DE SANTIAGO LAWRENCE	149 W JULIAN ST	EDR Hist Auto	Higher	446, 0.084, East
F32	CITY HEIGHTS @ PELLI	175 W ST JAMES ST	CUPA Listings, CERS	Higher	550, 0.104, SE
F33	CITY HEIGHTS@PELLIER	175 W ST JAMES ST HI	HAZMAT	Higher	550, 0.104, SE
G34	CITY OF SAN JOSE - F	255 N MARKET ST	CUPA Listings, CERS	Higher	553, 0.105, East
H35	COLLEGE PARK	190 RYLAND STREET	LUST, Cortese, CERS	Higher	554, 0.105, NNW
H36	PACIFIC GAS & ELECTR	200 RYLAND STREET	RCRA NonGen / NLR	Higher	578, 0.109, NNW
H37	GUADALUPE RIVER PROJ	200 RYLAND ST	RCRA-SQG	Higher	578, 0.109, NNW
H38	31209025 INSIGHT PRO	200 RYLAND STREET	RCRA-LQG	Higher	578, 0.109, NNW
H39	PACIFIC GAS & ELECTR	200 RYLAND STREET	RCRA NonGen / NLR	Higher	578, 0.109, NNW

Target Property Address: 201, 217 & 235 WEST JULIAN STREET SAN JOSE, CA 95110

MAP ID	SITE NAME	ADDRESS	DATABASE ACRONYMS	RELATIVE ELEVATION	DIST (ft. & mi.) DIRECTION
40	PEERLESS STAGES GARA	296 W ST JAMES ST	EDR Hist Auto	Higher	627, 0.119, SSE
E41	BROUSE G C	299 N MARKET ST	EDR Hist Auto	Higher	631, 0.120, East
E42	BROUSE S ASSOCIATED	295 N MARKET ST	EDR Hist Auto	Higher	631, 0.120, East
H43	SERRA TILE CO INC	183 RYLAND AV B	HAZMAT	Higher	656, 0.124, NNW
144	ROSENTHAL MAX	395 N MARKET ST	EDR Hist Auto	Higher	658, 0.125, NE
E45	HENRY J J	93 W JULIAN ST	EDR Hist Auto	Higher	658, 0.125, ENE
G46	SAN JOSE FIRE MUSEUM	225 N MARKET ST	RCRA NonGen / NLR	Higher	684, 0.130, East
G47	SAN JOSE FIRE MUSEUM	225 N. MARKET ST	RCRA NonGen / NLR	Higher	684, 0.130, East
G48	CSJ FIRE STATION #1	225 N MARKET ST	HAZMAT, HWTS	Higher	684, 0.130, East
H49	YES WELDING	183 RYLAND ST C	CUPA Listings, CERS	Higher	687, 0.130, NNW
H50	SAN JOSE IMPORTS	183 RYLAND ST C	CUPA Listings	Higher	687, 0.130, NNW
H51	AA FORKLIFT SERVICE	183 RYLAND ST D	CUPA Listings	Higher	687, 0.130, NNW
H52	TUC'S AUTO BODY & PA	183 RYLAND ST A	CUPA Listings, EMI	Higher	687, 0.130, NNW
H53	TUC'S AUTO BODY & PA	183 RYLAND ST A	CUPA Listings	Higher	687, 0.130, NNW
H54	TUC'S AUTO BODY & PA	183 RYLAND ST A	CERS HAZ WASTE	Higher	687, 0.130, NNW
H55	BRIAN'S WELDING	197 RYLAND ST	CUPA Listings, HAZMAT	Higher	697, 0.132, NNW
H56	SCVTA RYLAND STREET	UNKNOWN RYLAND ST	LUST, Cortese, CERS	Higher	704, 0.133, North
H57	MISSION CITY FUMIGAT	211 RYLAND ST	CUPA Listings, HAZMAT	Higher	712, 0.135, NW
H58	B & B CONCRETE CONST	211 RYLAND ST	CUPA Listings	Higher	712, 0.135, NW
H59	RYLAND CUSTOM WELDIN	211 RYLAND ST	CUPA Listings	Higher	712, 0.135, NW
G 60	SAN JOSE FIRE STATIO	201 N MARKET ST	Cortese	Higher	715, 0.135, East
G61	FIRE STATION 1	201 N MARKET ST	HIST UST	Higher	715, 0.135, East
G62	SAN JOSE FIRE STATIO	201 MARKET	HIST CORTESE	Higher	715, 0.135, East
G63	SAN JOSE FIRE STATIO	201 N MARKET ST	LUST	Higher	715, 0.135, East
H64	PACIFIC GAS AND ELEC	415 COLEMAN AVE	RCRA NonGen / NLR	Higher	724, 0.137, North
H65	PACIFIC GAS AND ELEC	415 COLEMAN AVE.	RCRA NonGen / NLR	Higher	724, 0.137, North
I66	SJRA - VILLA TORINO	340 N MARKET ST	LUST, HIST LUST	Higher	731, 0.138, ENE
67	PG&E-SAN JOSE B SUBS	301 SANTA TERESA ST	CUPA Listings, HAZMAT, CERS	Lower	757, 0.143, NW
J68	FMC CORP SAN JOSE OR	333 WEST JULIAN STRE	ENVIROSTOR, CPS-SLIC, CERS	Lower	821, 0.155, SSW
J69	METRICOM	333 W JULIAN ST	CPS-SLIC, DEED, HAZNET, HWTS	Lower	821, 0.155, SSW
J70	FMC CORPORATION	333 JULIAN	Cortese, ENF, HIST CORTESE, CIWQS	Lower	821, 0.155, SSW
J71	FMC CORP	333 JULIAN ST	SEMS-ARCHIVE, RCRA-SQG	Lower	821, 0.155, SSW
J72	COUNTY OF SANTA CLAR	333 JULIAN ST	HIST UST, CUPA Listings	Lower	821, 0.155, SSW
J73	FMC CORP SAN JOSE OR	333 JULIAN ST	CPS-SLIC	Lower	853, 0.162, SSW
174	KEYSTONE COFFEE - BA	57 BASSETT ST	LUST, HIST CORTESE, CERS	Higher	870, 0.165, NE
175	KEYSTONE COFFEE - BA	57 BASSETT ST	LUST, HIST LUST, Cortese	Higher	870, 0.165, NE
K76	TERRAINE COURTHOUSE,	115 TERRAINE ST	CUPA Listings	Higher	892, 0.169, SSE
K77	XXX JCC AOC-TERRAINE	115 TERRAINE ST	CUPA Listings	Higher	892, 0.169, SSE
L78	VILLA TORINO APT POO	29 W JULIAN ST	HAZMAT	Higher	923, 0.175, ENE

Target Property Address: 201, 217 & 235 WEST JULIAN STREET SAN JOSE, CA 95110

onek en map 12 te ees fan detain.						
MAP ID	SITE NAME	ADDRESS	DATABASE ACRONYMS	RELATIVE ELEVATION	DIST (ft. & mi.) DIRECTION	
L79	VILLA TORINO	29 W JULIAN ST	CUPA Listings	Higher	923, 0.175, ENE	
M80	BAY AREA FLUID DYNAM	111 N MARKET ST STE	CUPA Listings, HWTS	Higher	1000, 0.189, ESE	
N81	THOMAS FALLON HOUSE	175 W SAINT JOHN ST	LUST, HIST LUST, Cortese, CERS	Higher	1004, 0.190, SE	
L82	VILLA TORINO	CROSS BASSETT @ MARK	CPS-SLIC, CERS	Higher	1019, 0.193, East	
O83	SAN JOSE TRANSIT MAL	DEVINE STREET	CPS-SLIC, CERS	Higher	1020, 0.193, East	
M84	111 WEST ST. JOHN, L	111 W SAINT JOHN ST	RCRA NonGen / NLR	Higher	1084, 0.205, SE	
M85	111 MARKET SQUARE	111 W ST JOHN ST STE	CUPA Listings, HAZMAT	Higher	1084, 0.205, SE	
P86	FORMER SHELL SERVICE	375 N 1ST ST	LUST, HIST LUST, Cortese, CERS	Higher	1089, 0.206, NE	
N87	PACIFIC BELL	196 WEST SAINT JOHN	RCRA-SQG, FINDS, ECHO	Higher	1101, 0.209, SE	
88	RIVER STREET PROJECT	350 W JULIAN ST	LUST, HIST LUST, Cortese, CERS	Lower	1116, 0.211, South	
89	T-MOBILE WEST CORP S	451 COLEMAN AV CELL	HAZMAT	Lower	1118, 0.212, WNW	
P90	VTA BASSETT DEPRESSI	BASSETT ST & N 1ST S	RCRA NonGen / NLR	Higher	1138, 0.216, NE	
P91	SHELL	375 1ST	HIST CORTESE	Higher	1141, 0.216, NE	
Q92	CSJ RYLAND SWIMMING	421 N 1ST ST	HAZMAT	Higher	1189, 0.225, NE	
Q93	CITY OF SJ-ROTARY RY	421 N 1ST ST	CUPA Listings	Higher	1189, 0.225, NE	
94	SMITH & MCKAY PRINTI	96 N ALMADEN BL	CUPA Listings	Higher	1202, 0.228, South	
R95	THE PRESS	76 NOTRE DAME AVENUE	CPS-SLIC, DEED, EMI, CERS	Higher	1205, 0.228, SSE	
R96	ROSICRUCIAN PRESS LT	76 NOTRE DAME AV	CUPA Listings	Higher	1205, 0.228, SSE	
97	JUDICIAL COUNCIL OF	191 N. FIRST ST.	RCRA NonGen / NLR	Higher	1212, 0.230, ESE	
O98	NEW SANTA CLARA FAMI	201 N FIRST ST	CERS TANKS, CERS	Higher	1218, 0.231, East	
O99	NEW SANTA CLARA FAMI	201 N 1ST ST BLDG 43	CUPA Listings	Higher	1218, 0.231, East	
100	SJRDA PROPERTY/REGIS	320 N 1ST ST	LUST, HIST LUST, Cortese, CERS	Higher	1231, 0.233, ENE	
Q101	AUBAIN ENVIRONMENTAL	396 N FIRST ST	RCRA NonGen / NLR, FINDS, ECHO	Higher	1246, 0.236, NE	
P102	DREAM DETAILING	360 N 1ST ST	SWEEPS UST, CA FID UST, HAZMAT	Higher	1252, 0.237, NE	
103	JOHN STECK	145 CLAYTON AVE.	RCRA NonGen / NLR	Lower	1256, 0.238, North	
P104	PALMER COLLEGE OF CH	380 N 1ST ST	CUPA Listings	Higher	1261, 0.239, NE	
Q105	RYLAND MEWS	420 1ST ST N	LUST, HIST LUST, Cortese, HIST CORTESE, CERS	Higher	1283, 0.243, NE	
S106	1-2-3 POOL SERVICE	455 COLEMAN AVE	LUST, HIST LUST, Cortese, HIST CORTESE, CERS	Lower	1303, 0.247, WNW	
S107	1-2-3 POOL REPAIR	455 COLEMAN AVE	HIST UST	Lower	1303, 0.247, WNW	
S108	BENITEZ CONCRETE CON	461 COLEMAN AV	CUPA Listings	Lower	1315, 0.249, WNW	
109	THE KELSEY AYER STAT	447 N FIRST ST	CPS-SLIC	Higher	1348, 0.255, NNE	
110	PLATFORM 16	440 W JULIAN ST	CPS-SLIC, CERS	Higher	1391, 0.263, SW	
111	252 N 1ST STREET DEV	252 N 1ST STREET	LUST, Cortese, CERS	Higher	1430, 0.271, East	
S112	WELLS FARGO ALARM SE	466 VENDOME ST	LUST, HIST LUST, Cortese, HIST CORTESE, CERS	Lower	1476, 0.280, WNW	
T113	MISSION VILLAS	44 EAST JULIAN STREE	ENVIROSTOR	Higher	1483, 0.281, ENE	
T114	SAN JOSE TRANSIT MAL	50 JULIAN	HIST CORTESE	Higher	1509, 0.286, ENE	
115	JF & C INVESTMENTS	342 N 2ND ST	LUST, HIST LUST, Cortese, CERS	Higher	1542, 0.292, ENE	
T116	FAMILY HEALTH FOUND.	55 E. JULIAN STREET	ENVIROSTOR	Higher	1556, 0.295, ENE	
117	MILLIGAN NEWS	150 N AUTUMN ST	LUST, HIST LUST, SWEEPS UST, Cortese, HIST	Lower	1559, 0.295, SSW	

Target Property Address: 201, 217 & 235 WEST JULIAN STREET SAN JOSE, CA 95110

Click on	i Map ID to see full detail.				
MAP ID	SITE NAME	ADDRESS		LATIVE EVATION	DIST (ft. & mi.) DIRECTION
118	LINCOLN PROPERTY	469 HOWARD ST	LUST, HIST LUST, Cortese, HIST CORTESE, CERS	Higher	1572, 0.298, WSW
T119	WAGON WORKS	50 E JULIAN ST	LUST, HIST LUST, Cortese, HIST CORTESE, CERS	Lower	1590, 0.301, ENE
T120	SAN JOSE TRANSIT MAL	50 E JULIAN AVE	LUST, HIST LUST, Cortese	Lower	1590, 0.301, ENE
U121	U.S. POSTAL SERVICE	101 N 1ST ST	LUST, HIST LUST, Cortese, CERS	Higher	1610, 0.305, ESE
T122	JF & C INVESTMENTS	324 2ND	HIST CORTESE	Higher	1615, 0.306, ENE
V123	MR AIR SWEEPERS	483 COLEMAN AVE	RCRA-SQG, LUST, CPS-SLIC, HIST LUST, SWEEPS UST,	Lower	1619, 0.307, WNW
V124	COLLEGE PARK YARD -	483 COLEMAN AVE	CPS-SLIC	Lower	1619, 0.307, WNW
U125	THOMAS FALLON HOUSE	175 JOHN ST	HIST CORTESE	Higher	1631, 0.309, ESE
126	CITY OF SAN JOSE SID	333 W. SANTA CLARA S	LUST, HIST LUST, Cortese, CUPA Listings, HAZMAT,	Higher	1676, 0.317, SSE
U127	US POSTAL SERVICE	101 1ST	HIST CORTESE	Higher	1696, 0.321, ESE
128	BARRY SWENSON BUILDI	390 N 2ND ST	LUST, HIST LUST, Cortese, CERS	Higher	1716, 0.325, NE
W129	SAN JOSE MERCURY NEW	211 W. SANTA CLARA S	LUST, HIST LUST, Cortese, CERS	Higher	1828, 0.346, SSE
W130	SAN JOSE MERCURY NEW	211 SANTA CLARA	HIST CORTESE	Higher	1850, 0.350, SSE
131	DISTRICT PROPERTY	361 W SANTA CLARA ST	LUST, HIST LUST	Lower	1852, 0.351, South
X132	MANNING PROPERTY	35 RIVER ST N	LUST, HIST LUST, Cortese, HIST CORTESE, CERS	Higher	1879, 0.356, South
Y133	MANADA TILE	517 JOHN ST	HIST CORTESE	Higher	1905, 0.361, SSW
Y134	MANADA TILE	517 W SAINT JOHN ST	LUST, HIST LUST, Cortese, CERS	Higher	1913, 0.362, SSW
Z135	GRUTHFIELD PROPERTY	370 N MONTGOMERY	LUST, HIST LUST, CERS HAZ WASTE, Cortese, CUPA	Higher	1946, 0.369, WSW
Z136	AC LABEL CO	350 N MONTGOMERY ST	SEMS-ARCHIVE, LUST, HIST UST, RCRA NonGen / NLR,	Higher	1965, 0.372, WSW
Z137	AC LABEL CO/BERRYMAN	350 NORTH MONTGOMERY	CPS-SLIC	Higher	1965, 0.372, WSW
Z138	A C LABEL/BERRYMAN P	350 MONTGOMERY	CPS-SLIC, DEED, Cortese, ENF, HIST CORTESE, CIWQS,	Higher	1965, 0.372, WSW
Z139	USA TOUCH-UP SERVICE	350 N MONTGOMERY ST	HIST LUST, EMI, CERS	Higher	1965, 0.372, WSW
Y140	CUSTOM PAD & PATTERN	555 ST JOHN ST W	LUST, Cortese, CERS	Higher	1976, 0.374, SSW
Y141	CUSTOM PAD & PARTITI	555 W SAINT JOHN ST	LUST, HIST UST	Higher	1976, 0.374, SSW
Y142	CUSTOMPAD&PATTERN/LA	555 W SAINT JOHN ST	HIST LUST	Higher	1976, 0.374, SSW
X143	UNKNOWN	35 NORTH RIVER STREE	Notify 65	Lower	1989, 0.377, South
144	S & W LAND COMPANY	448 & 54 SANTA CLARA	HIST CORTESE	Higher	2023, 0.383, SE
Y145	SAN JOSE FOUNDRY	525 W SAINT JOHN ST	LUST, HIST LUST, Cortese, HAZNET, CERS, HWTS	Higher	2026, 0.384, SSW
146	BRANDERBURG PROPERTI	129-149 W JULIAN ST	LUST	Lower	2084, 0.395, ENE
AA147	EBJ PARTNERS, LP	341 N MONTGOMERY ST	LUST, HAZNET, HAZMAT, CERS, HWTS	Higher	2085, 0.395, WSW
AA148	MONTGOMERY ST PROPER	341 MONTGOMERY ST	RCRA-SQG, FINDS, ECHO, HAZNET, HIST CORTESE, HWT	'S Higher	2085, 0.395, WSW
AA149	MONTGOMERY STREET PR	341 N MONTGOMERY ST	LUST, HIST LUST, Cortese, EMI	Higher	2085, 0.395, WSW
AA150	FLEET BODYWORX INC	341 N MONTGOMERY ST	CPS-SLIC, HAZNET, CERS, HWTS	Higher	2085, 0.395, WSW
151	FIRST UNITARIAN CHUR	160 N THIRD ST	LUST, HIST LUST, Cortese, CERS	Higher	2115, 0.401, East
AB152	SAN JOSE ARENA RITCH	60 MONTGOTMERY ST N	LUST, Cortese, CERS	Higher	2147, 0.407, SSW
153	SCVWD PROPERTY	361 SANTA CLARA ST W	LUST, Cortese, HIST CORTESE, CERS	Higher	2154, 0.408, South
154	SAN JOSE SIDEWALK CI	333 SANTA CLARA	HIST CORTESE	Lower	2159, 0.409, South
AC155	SAN JOSE FOUNDRY	525 JOHN ST	HIST CORTESE	Higher	2159, 0.409, SSW
AD156	SAN JOSE ARENA JULIA	565 JULIAN	LUST, Cortese, HIST CORTESE, CERS	Higher	2169, 0.411, SW

MAPPED SITES SUMMARY

Target Property Address: 201, 217 & 235 WEST JULIAN STREET SAN JOSE, CA 95110

Click on Map ID to see full detail.

Click of	i map ib to see idii detaii.				
MAP ID	SITE NAME	ADDRESS		ELATIVE LEVATION	DIST (ft. & mi.) DIRECTION
AD157	SAN JOSE ARENA (JULI	565 W JULIAN	LUST, HIST LUST	Higher	2169, 0.411, SW
AE158	DOWNTOWN TRUCK & TRA	405 SANTA CLARA ST W	LUST, HIST LUST, Cortese, HIST CORTESE, CERS	Higher	2228, 0.422, South
AF159	SAN JOSE ARENA	555 SAINT JOHN ST W	LUST, HIST CORTESE, HAZMAT	Higher	2263, 0.429, SW
AF160	SAN JOSE SPORTS AREN	525 WEST SANTA CLARA	RESPONSE, ENVIROSTOR, HIST Cal-Sites, DEED	Higher	2263, 0.429, SW
AG161	DR. EU BUILDING	35 & 43 SANTA CLARA	CPS-SLIC, CERS	Higher	2277, 0.431, ESE
AC162	SAN JOSE ARENA GEISL	80 MONTGOMERY ST N	LUST, Cortese, CERS	Higher	2281, 0.432, SSW
AG163	BASSLER-HAYNES BUILD	35 AND 43 EAST SANTA	CPS-SLIC	Higher	2304, 0.436, ESE
AC164	GARDEN CITY GAS WORK	W. ST JOHN AND MONTG	EDR MGP	Higher	2334, 0.442, SSW
AB165	SCV PARAMEDICS/SAN J	58 N AUTUMN ST	LUST, HIST LUST	Higher	2366, 0.448, SSW
AH166	GREYHOUND LINES, INC	70 ALMADEN AVE	LUST, HIST LUST, SWEEPS UST, Cortese, CERS	Higher	2381, 0.451, SE
AH167	GREYHOUND LINE INC	70 ALMADEN	LUST, HIST UST, HIST CORTESE	Higher	2381, 0.451, SE
AI168	SJ REDEVELOPMENT AGE	151 4TH	HIST CORTESE	Higher	2399, 0.454, East
AJ169	LOOMIS ARMORED INC	128 JOHN ST	HIST CORTESE	Higher	2418, 0.458, East
AE170	DOWNTOWN DATSUN	443 W SANTA CLARA ST	LUST, HIST UST, HWTS	Higher	2421, 0.459, SSW
AE171	BANK OF AMERICA WELL	521 SANTA CLARA ST W	LUST, Cortese, HIST CORTESE, CERS	Higher	2421, 0.459, SSW
AE172	UNKNOWN	443 W SANTA CLARA ST	HIST LUST	Higher	2421, 0.459, SSW
AE173	BANK OF AMERICA/WELL	521 W SANTA CLARA ST	LUST, HIST LUST	Higher	2421, 0.459, SSW
AE174	SAN JOSE ARENA HOLEM	443 SANTA CLARA ST W	LUST, Cortese, HIST CORTESE, CERS	Higher	2427, 0.460, South
AE175	MILITARY FAMILY HOUS	400 SANTA CLARA	HIST CORTESE	Lower	2441, 0.462, South
AJ176	LOOMIS ARMORED, INC.	128 E SAINT JOHN ST	LUST, HIST LUST, HIST UST, Cortese, CERS	Higher	2496, 0.473, East
177	DIRIDON STATION JV	W SANTA CLARA ST AND	CPS-SLIC, CERS	Higher	2505, 0.474, South
AK178	SAN JOSE ARENA	UNKNOWN UKNOWN	CPS-SLIC	Higher	2528, 0.479, SSW
AK179	S & W LAND COMPANY	454 W SANTA CLARA ST	LUST, HIST LUST, Cortese, CERS	Higher	2541, 0.481, South
AH180	AT&T CALIFORNIA - N1	95 S ALMADEN AV	LUST, Cortese, CUPA Listings, HAZMAT, CERS	Higher	2549, 0.483, SSE
181	DIOCESE OF SAN JOSE	80 S MARKET ST	LUST, HIST LUST, Cortese, HIST CORTESE, CERS	Higher	2554, 0.484, SE
182	HARDCASTLE AUTOTHON	590 COLEMAN AVE	RCRA-SQG, LUST, HIST LUST, FINDS, ECHO, Cortese,	Lower	2556, 0.484, WNW
AI183	CORNERSTONE PROPERTY	100 N. FOURTH STREET	LUST, Cortese, CERS	Higher	2568, 0.486, East
AK184	SAN JOSE ARENA BLOCK	522 W SANTA CLARA ST	LUST, DEED, Cortese, CERS	Higher	2572, 0.487, SSW
AK185	SAN JOSE ARENA BLOCK	522 SANTA CLARA	LUST, HIST LUST, HIST CORTESE	Higher	2572, 0.487, SSW
AK186	KOSICH CONSTRUCTION	555-561 W SANTA CLAR	LUST	Higher	2586, 0.490, SSW
AH187	AT&T SAN JOSE 02	95 ALMADEN AVE	RCRA-SQG, LUST, CHMIRS, FINDS, ECHO, ENF, HAZNET	, Higher	2598, 0.492, SSE
AK188	KOSICH CONSTRUCTION	561 SANTA CLARA	HIST CORTESE	Higher	2598, 0.492, SSW
AH189	PACIFIC BELL	95 ALMADEN AVENUE	RCRA-LQG, LUST, HIST LUST, HIST UST, CERS	Higher	2598, 0.492, SSE
190	SAN JOSE STATE UNIVE	125 SOUTH 7TH ST	ENVIROSTOR	Higher	2948, 0.558, SE
AL191	SAN JOSE GAS WORKS	E. SAN FERNANDO AND	EDR MGP	Higher	3437, 0.651, ESE
AL192	SAN ANTONIO PLAZA BL	WEST SAN FERNANDO ST	ENVIROSTOR, VCP	Higher	3456, 0.655, ESE
193	HORACE MANN ELEMENTA	55 NORTH SEVENTH STR	ENVIROSTOR, SCH	Higher	3627, 0.687, East
194	RIVER PARK DEVEL LIN	333 SAN CARLOS ST W	ENVIROSTOR, CPS-SLIC, CHMIRS, CERS	Higher	3909, 0.740, SSE
195	SAFE-WAY CHEMICAL CO	664 STOCKTON AVE	HWP	Lower	3966, 0.751, West

MAPPED SITES SUMMARY

Target Property Address: 201, 217 & 235 WEST JULIAN STREET SAN JOSE, CA 95110

Click on Map ID to see full detail.

MAP	OUTE NAME	4BBBE00	DATABAGE AGRONIVANO	RELATIVE	DIST (ft. & mi.)
ID	SITE NAME	ADDRESS TAVILOR	DATABASE ACRONYMS	ELEVATION	DIRECTION
AM196	CHESTNUT STREET	CHESTNUT AND TAYLOR	ENVIROSTOR, VCP	Lower	4043, 0.766, WNW
197	SAN JOSE DEPARTMENT	650 NORTH 6TH STREET	ENVIROSTOR	Lower	4061, 0.769, NNE
AM198	DU ALL ANODIZING CO	730 CHESTNUT ST	ENVIROSTOR, CERS HAZ WASTE, CUPA Listings, HAZM	//AT,Lower	4117, 0.780, WNW
199	WILLIAMS MANUFACTURI	560-595 EMORY ST	CPS-SLIC, BROWNFIELDS, Notify 65, CERS	Lower	4558, 0.863, WNW
200	LAUREL GROVE FAMILY	298 LAUREL GROVE LAN	ENVIROSTOR, VCP, CUPA Listings, HAZNET, HWTS	Higher	4621, 0.875, SSW
201	STATE RADIATOR SJ RE	331 GIFFORD AVE	ENVIROSTOR, LUST, Cortese, HIST CORTESE, HAZMA	Γ, Higher	4696, 0.889, South
AN202	SANTA CLARA COUNTY J	180 WEST HEDDING STR	HIST Cal-Sites	Lower	4825, 0.914, NNW
AN203	SANTA CLARA COUNTY J	180 WEST HEDDING STR	RESPONSE, ENVIROSTOR	Lower	4825, 0.914, NNW
204	SEVEN ELEVEN #17496E	452 E SANTA CLARA ST	CERS HAZ WASTE, SWEEPS UST, HIST UST, CERS TA	NKS,Higher	4903, 0.929, East
AN205	GEORGE L. RICHEY US	155 WEST HEDDING STR	ENVIROSTOR, HIST Cal-Sites	Lower	5032, 0.953, NNW
AO206	CONTINENTAL CAN CORP	357 E TAYLOR ST	SEMS, CORRACTS, RCRA-SQG, LUST, HIST LUST, HIS	T Lower	5065, 0.959, NNE
AO207	CONTINENTAL CAN CO U	357 E TAYLOR ST	ENVIROSTOR, LUST, CERS HAZ WASTE, CUPA Listings	, Lower	5065, 0.959, NNE
AP208	CIRCUIT LINK	804 A PARK AVENUE	ENVIROSTOR, EMI	Higher	5135, 0.973, SSW
AP209	OUT OF BUSINESS	810 PARK AV SUITE ST	ENVIROSTOR, HAZMAT	Higher	5135, 0.973, SSW
210	UNIVERSITY PLATING C	650 UNIVERSITY AVE	RCRA-LQG, ENVIROSTOR, CERS HAZ WASTE, CUPA	Lower	5179, 0.981, WNW
AP211	IONIZATION RESEARCH	820 PARK AVE	ICE, HWP, CERS	Higher	5193, 0.984, SSW

TARGET PROPERTY SEARCH RESULTS

The target property was identified in the following records. For more information on this property see page 9 of the attached EDR Radius Map report:

Site	Database(s)	EPA ID
NSP BLOCK H DEVELOPM 201 WEST JULIAN STRE SAN JOSE, CA 95110	RCRA NonGen / NLR EPA ID:: CAC003043013	CAC003043013
LORENTZ & SONS 201 W JULIAN ST SAN JOSE, CA 95110	SEMS-ARCHIVE Site ID: 0903348 EPA Id: CAD982400004	CAD982400004
NSP BLOCK H DEVELOPM 201 WEST JULIAN STRE SAN JOSE, CA 95110	FINDS	N/A
NSP BLOCK H DEVELOPM 201 WEST JULIAN STRE SAN JOSE, CA 94404	HAZNET GEPAID: CAC003043013 HWTS	N/A
NSP BLOCK H DEVELOPM 201 WEST JULIAN STRE SAN JOSE, CA 95110	ECHO Registry ID: 110070679844	N/A
BEAN SPRAY PUMP CO 217 W JULIAN ST SAN JOSE, CA	EDR Hist Auto	N/A
235 WEST JULIAN STRE 235 WEST JULIAN STRE SAN JOSE, CA 95110	CPS-SLIC Database: CPS-SLIC, Date of Government Version: 09/08/20 Facility Status: Open - Site Assessment Global Id: SL0608515396	N/A 20
	BROWNFIELDS CERS	
235 WEST JULIAN STRE 235 WEST JULIAN STRE SAN JOSE, CA 95110	FINDS Registry ID:: 110064981961	N/A

DATABASES WITH NO MAPPED SITES

No mapped sites were found in EDR's search of available ("reasonably ascertainable ") government records either on the target property or within the search radius around the target property for the following databases:

STANDARD ENVIRONMENTAL RECORDS

Federal NPL site list	
NPL	National Priority List
Proposed NPL	Proposed National Priority List Sites
NPL LIENS	Federal Superfund Liens
Federal Delisted NPL site li	st
Delisted NPL	National Priority List Deletions
Federal CERCLIS list	
	Federal Facility Site Information listing
SEMS	Superfund Enterprise Management System
Federal RCRA non-CORRA	CTS TSD facilities list
RCRA-TSDF	RCRA - Treatment, Storage and Disposal
5.1	.,
Federal RCRA generators I	
RCRA-VSQG	RCRA - Very Small Quantity Generators (Formerly Conditionally Exempt Small Quantity Generators)
Federal institutional contro	ls / engineering controls registries
LUCIS	Land Use Control Information System
US ENG CONTROLS	Engineering Controls Sites List
US INST CONTROLS	Institutional Controls Sites List
Federal ERNS list	
ERNS	Emergency Response Notification System
	or solid waste disposal site lists
SWF/LF	Solid Waste Information System
State and tribal leaking sto	rage tank lists
INDIAN LUST	Leaking Underground Storage Tanks on Indian Land
Otata and talk of social	ataurus tautallista
State and tribal registered s	-
FEMA UST	Underground Storage Tank Listing

UST..... Active UST Facilities

AST..... Aboveground Petroleum Storage Tank Facilities INDIAN UST...... Underground Storage Tanks on Indian Land

State and tribal voluntary cleanup sites

INDIAN VCP..... Voluntary Cleanup Priority Listing VCP..... Voluntary Cleanup Program Properties

ADDITIONAL ENVIRONMENTAL RECORDS

Local Brownfield lists

US BROWNFIELDS..... A Listing of Brownfields Sites

Local Lists of Landfill / Solid Waste Disposal Sites

WMUDS/SWAT..... Waste Management Unit Database

SWRCY...... Recycler Database

HAULERS...... Registered Waste Tire Haulers Listing

INDIAN ODI...... Report on the Status of Open Dumps on Indian Lands DEBRIS REGION 9..... Torres Martinez Reservation Illegal Dump Site Locations

ODI...... Open Dump Inventory

IHS OPEN DUMPS..... Open Dumps on Indian Land

Local Lists of Hazardous waste / Contaminated Sites

US HIST CDL..... Delisted National Clandestine Laboratory Register

SCH..... School Property Evaluation Program

Toxic Pits..... Toxic Pits Cleanup Act Sites

US CDL...... National Clandestine Laboratory Register

PFAS Contamination Site Location Listing

Local Land Records

LIENS..... Environmental Liens Listing LIENS 2..... CERCLA Lien Information

Records of Emergency Release Reports

HMIRS..... Hazardous Materials Information Reporting System CHMIRS...... California Hazardous Material Incident Report System

LDS..... Land Disposal Sites Listing MCS....... Military Cleanup Sites Listing SPILLS 90....... SPILLS 90 data from FirstSearch

Other Ascertainable Records

FUDS..... Formerly Used Defense Sites DOD...... Department of Defense Sites

SCRD DRYCLEANERS...... State Coalition for Remediation of Drycleaners Listing

US FIN ASSUR..... Financial Assurance Information

EPA WATCH LIST..... EPA WATCH LIST

2020 COR ACTION....... 2020 Corrective Action Program List TSCA....... Toxic Substances Control Act

TRIS...... Toxic Chemical Release Inventory System

RMP...... Risk Management Plans
RAATS...... RCRA Administrative Action Tracking System

PRP....... Potentially Responsible Parties
PADS....... PCB Activity Database System

ICIS...... Integrated Compliance Information System

FTTS......FIFRA/ TSCA Tracking System - FIFRA (Federal Insecticide, Fungicide, & Rodenticide

Act)/TSCA (Toxic Substances Control Act)

COAL ASH EPA..... Coal Combustion Residues Surface Impoundments List

PCB TRANSFORMER...... PCB Transformer Registration Database

RADINFO...... Radiation Information Database

HIST FTTS..... FIFRA/TSCA Tracking System Administrative Case Listing

DOT OPS..... Incident and Accident Data

CONSENT..... Superfund (CERCLA) Consent Decrees

INDIAN RESERV...... Indian Reservations

FUSRAP..... Formerly Utilized Sites Remedial Action Program

UMTRA..... Uranium Mill Tailings Sites

LEAD SMELTERS..... Lead Smelter Sites

US AIRS..... Aerometric Information Retrieval System Facility Subsystem

US MINES..... Mines Master Index File ABANDONED MINES..... Abandoned Mines

DOCKET HWC..... Hazardous Waste Compliance Docket Listing

UXO..... Unexploded Ordnance Sites

FUELS PROGRAM..... EPA Fuels Program Registered Listing

CA BOND EXP. PLAN______Bond Expenditure Plan DRYCLEANERS______Cleaner Facilities

EMI_____ Emissions Inventory Data

ENF..... Enforcement Action Listing

Financial Assurance Information Listing

ICE.....ICE

HWT...... Registered Hazardous Waste Transporter Database

MINES..... Mines Site Location Listing

MWMP..... Medical Waste Management Program Listing

NPDES Permits Listing

PEST LIC..... Pesticide Regulation Licenses Listing

PROC...... Certified Processors Database

UIC_____UIC Listing

PROJECT.....PROJECT (GEOTRACKER)

MINES MRDS..... Mineral Resources Data System

EDR HIGH RISK HISTORICAL RECORDS

EDR Exclusive Records

EDR Hist Cleaner..... EDR Exclusive Historical Cleaners

EDR RECOVERED GOVERNMENT ARCHIVES

Exclusive Recovered Govt. Archives

RGA LF	Recovered Government Archive Solid Waste Facilities List	
RGA LUST	Recovered Government Archive Leaking Underground Storage Ta	ınk

SURROUNDING SITES: SEARCH RESULTS

Surrounding sites were identified in the following databases.

Elevations have been determined from the USGS Digital Elevation Model and should be evaluated on a relative (not an absolute) basis. Relative elevation information between sites of close proximity should be field verified. Sites with an elevation equal to or higher than the target property have been differentiated below from sites with an elevation lower than the target property.

Page numbers and map identification numbers refer to the EDR Radius Map report where detailed data on individual sites can be reviewed.

Sites listed in **bold italics** are in multiple databases.

Unmappable (orphan) sites are not considered in the foregoing analysis.

STANDARD ENVIRONMENTAL RECORDS

Federal CERCLIS NFRAP site list

SEMS-ARCHIVE: SEMS-ARCHIVE (Superfund Enterprise Management System Archive) tracks sites that have no further interest under the Federal Superfund Program based on available information. The list was formerly known as the CERCLIS-NFRAP, renamed to SEMS ARCHIVE by the EPA in 2015. EPA may perform a minimal level of assessment work at a site while it is archived if site conditions change and/or new information becomes available. Archived sites have been removed and archived from the inventory of SEMS sites. Archived status indicates that, to the best of EPA's knowledge, assessment at a site has been completed and that EPA has determined no further steps will be taken to list the site on the National Priorities List (NPL), unless information indicates this decision was not appropriate or other considerations require a recommendation for listing at a later time. The decision does not necessarily mean that there is no hazard associated with a given site; it only means that based upon available information, the location is not judged to be potential NPL site.

A review of the SEMS-ARCHIVE list, as provided by EDR, and dated 10/28/2020 has revealed that there are 3 SEMS-ARCHIVE sites within approximately 0.5 miles of the target property.

Equal/Higher Elevation	Address	Direction / Distance	Map ID	Page
BRANDENBERG, STAEDLE	153 W JULIAN ST	E 0 - 1/8 (0.049 mi.)	B20	31
AC LABEL CO	350 N MONTGOMERY ST	WSW 1/4 - 1/2 (0.372 mi.)	Z136	281

Site ID: 0902512 EPA Id: CAD981693492

Lower Elevation	Address	Direction / Distance	Map ID	Page
FMC CORP	333 JULIAN ST	SSW 1/8 - 1/4 (0.155 mi.)	J71	127

Federal RCRA CORRACTS facilities list

CORRACTS: CORRACTS is a list of handlers with RCRA Corrective Action Activity. This report shows which nationally-defined corrective action core events have occurred for every handler that has had corrective action activity.

A review of the CORRACTS list, as provided by EDR, and dated 12/14/2020 has revealed that there is 1 CORRACTS site within approximately 1 mile of the target property.

Lower Elevation	Address	Direction / Distance	Map ID	Page
CONTINENTAL CAN CORP	357 E TAYLOR ST	NNE 1/2 - 1 (0.959 mi.)	AO206	572
EPA ID:: CAT000624643				

Federal RCRA generators list

RCRA-LQG: RCRAInfo is EPA's comprehensive information system, providing access to data supporting the Resource Conservation and Recovery Act (RCRA) of 1976 and the Hazardous and Solid Waste Amendments (HSWA) of 1984. The database includes selective information on sites which generate, transport, store, treat and/or dispose of hazardous waste as defined by the Resource Conservation and Recovery Act (RCRA). Large quantity generators (LQGs) generate over 1,000 kilograms (kg) of hazardous waste, or over 1 kg of acutely hazardous waste per month.

A review of the RCRA-LQG list, as provided by EDR, and dated 12/14/2020 has revealed that there is 1 RCRA-LQG site within approximately 0.25 miles of the target property.

Equal/Higher Elevation	Address	Direction / Distance	Map ID	Page
31209025 INSIGHT PRO	200 RYLAND STREET	NNW 0 - 1/8 (0.109 mi.)	H38	68

RCRA-SQG: RCRAInfo is EPA's comprehensive information system, providing access to data supporting the Resource Conservation and Recovery Act (RCRA) of 1976 and the Hazardous and Solid Waste Amendments (HSWA) of 1984. The database includes selective information on sites which generate, transport, store, treat and/or dispose of hazardous waste as defined by the Resource Conservation and Recovery Act (RCRA). Small quantity generators (SQGs) generate between 100 kg and 1,000 kg of hazardous waste per month.

A review of the RCRA-SQG list, as provided by EDR, and dated 12/14/2020 has revealed that there are 4 RCRA-SQG sites within approximately 0.25 miles of the target property.

Equal/Higher Elevation	Address	Direction / Distance	Map ID	Page
NORTH OF JULIAN DEMO EPA ID:: CAD981167729	153 W JULIAN ST	E 0 - 1/8 (0.049 mi.)	B19	28
GUADALUPE RIVER PROJ	200 RYLAND ST	NNW 0 - 1/8 (0.109 mi.)	H37	65

EPA ID:: CAR000149583

PACIFIC BELL 196 WEST SAINT JOHN SE 1/8 - 1/4 (0.209 mi.) N87 150

EPA ID:: CAT080024961

Lower Elevation Address Direction / Distance Map ID Page

FMC CORP 333 JULIAN ST SSW 1/8 - 1/4 (0.155 mi.) J71 127 EPA ID:: CAD009146952

State- and tribal - equivalent NPL

RESPONSE: Identifies confirmed release sites where DTSC is involved in remediation, either in a lead or oversight capacity. These confirmed release sites are generally high-priority and high potential risk.

A review of the RESPONSE list, as provided by EDR, has revealed that there are 2 RESPONSE sites within approximately 1 mile of the target property.

Equal/Higher Elevation	Address	Direction / Distance	Map ID	Page
SAN IOSE SPORTS AREN	525 WEST SANTA CLARA	SW 1/4 - 1/2 (0 429 mi)	AF160	300

Database: RESPONSE, Date of Government Version: 07/27/2020

Status: Certified O&M - Land Use Restrictions Only

Facility Id: 43730007

Lower Elevation	Address	Direction / Distance	Map ID	Page
SANTA CLARA COUNTY J	180 WEST HEDDING STR	NNW 1/2 - 1 (0.914 mi.)	AN203	550

Database: RESPONSE, Date of Government Version: 07/27/2020

Status: Certified Facility Id: 43920002

State- and tribal - equivalent CERCLIS

ENVIROSTOR: The Department of Toxic Substances Control's (DTSC's) Site Mitigation and Brownfields Reuse Program's (SMBRP's) EnviroStor database identifes sites that have known contamination or sites for which there may be reasons to investigate further. The database includes the following site types: Federal Superfund sites (National Priorities List (NPL)); State Response, including Military Facilities and State Superfund; Voluntary Cleanup; and School sites. EnviroStor provides similar information to the information that was available in CalSites, and provides additional site information, including, but not limited to, identification of formerly-contaminated properties that have been released for reuse, properties where environmental deed restrictions have been recorded to prevent inappropriate land uses, and risk characterization information that is used to assess potential impacts to public health and the environment at contaminated sites.

A review of the ENVIROSTOR list, as provided by EDR, and dated 07/27/2020 has revealed that there are 19 ENVIROSTOR sites within approximately 1 mile of the target property.

Equal/Higher Elevation	Address	Direction / Distance	Map ID	Page
MISSION VILLAS	44 EAST JULIAN STREE	ENE 1/4 - 1/2 (0.281 mi.)	T113	203

Facility Id: 60001042 Status: Refer: 1248 Local Agency				
FAMILY HEALTH FOUND. Facility Id: 43800004 Status: No Action Required	55 E. JULIAN STREET	ENE 1/4 - 1/2 (0.295 mi.)	T116	207
SAN JOSE SPORTS AREN Facility Id: 43730007 Status: Certified O&M - Land Use Restrict	525 WEST SANTA CLARA	SW 1/4 - 1/2 (0.429 mi.)	AF160	390
SAN JOSE STATE UNIVE Facility Id: 43820001 Status: No Further Action	125 SOUTH 7TH ST	SE 1/2 - 1 (0.558 mi.)	190	495
SAN ANTONIO PLAZA BL Facility Id: 43490065 Status: Certified	WEST SAN FERNANDO ST	ESE 1/2 - 1 (0.655 mi.)	AL192	497
HORACE MANN ELEMENTA Facility Id: 43820007 Status: No Action Required	55 NORTH SEVENTH STR	E 1/2 - 1 (0.687 mi.)	193	500
RIVER PARK DEVEL LIN Facility Id: 43150003 Status: Refer: RWQCB	333 SAN CARLOS ST W	SSE 1/2 - 1 (0.740 mi.)	194	503
LAUREL GROVE FAMILY Facility Id: 60002378 Status: No Further Action	298 LAUREL GROVE LAN	SSW 1/2 - 1 (0.875 mi.)	200	539
STATE RADIATOR SJ RE Facility Id: 43750007 Status: Refer: RWQCB	331 GIFFORD AVE	S 1/2 - 1 (0.889 mi.)	201	544
CIRCUIT LINK Facility Id: 71003660 Status: No Further Action	804 A PARK AVENUE	SSW 1/2 - 1 (0.973 mi.)	AP208	604
OUT OF BUSINESS Facility Id: 71003686 Status: Inactive - Needs Evaluation	810 PARK AV SUITE ST	SSW 1/2 - 1 (0.973 mi.)	AP209	608
Lower Elevation	Address	Direction / Distance	Map ID	Page
FMC CORP SAN JOSE OR Facility Id: 43370005 Status: Refer: RWQCB	333 WEST JULIAN STRE	SSW 1/8 - 1/4 (0.155 mi.)	J68	105
CHESTNUT STREET Facility Id: 60000431 Status: Active	CHESTNUT AND TAYLOR	WNW 1/2 - 1 (0.766 mi.)	AM196	507
SAN JOSE DEPARTMENT Facility Id: 43760002 Status: Refer: Other Agency	650 NORTH 6TH STREET	NNE 1/2 - 1 (0.769 mi.)	197	519
DU ALL ANODIZING CO Facility Id: 60002626 Status: Active	730 CHESTNUT ST	WNW 1/2 - 1 (0.780 mi.)	AM198	521
SANTA CLARA COUNTY J Facility Id: 43920002 Status: Certified	180 WEST HEDDING STR	NNW 1/2 - 1 (0.914 mi.)	AN203	550
GEORGE L. RICHEY US	155 WEST HEDDING STR	NNW 1/2 - 1 (0.953 mi.)	AN205	569

Facility Id: 43970004 Status: No Further Action

CONTINENTAL CAN CO U 357 E TAYLOR ST NNE 1/2 - 1 (0.959 mi.) AO207 582

Facility Id: 80001805

Status: Inactive - Needs Evaluation

UNIVERSITY PLATING C 650 UNIVERSITY AVE WNW 1/2 - 1 (0.981 mi.) 210 609

Facility Id: 71002255

Status: Inactive - Needs Evaluation

State and tribal leaking storage tank lists

LUST: Leaking Underground Storage Tank (LUST) Sites included in GeoTracker. GeoTracker is the Water Boards data management system for sites that impact, or have the potential to impact, water quality in California, with emphasis on groundwater.

A review of the LUST list, as provided by EDR, has revealed that there are 67 LUST sites within approximately 0.5 miles of the target property.

Equal/Higher Elevation	Address	Direction / Distance	Map ID	Page
BRANDENBURG PROPERTI Database: LUST REG 2, Date of Gov Database: LUST, Date of Governmen Status: Completed - Case Closed Facility Id: 43-2418 Facility Status: Case Closed Global Id: T0608571841 date9: 3/27/2002		E 0 - 1/8 (0.015 mi.)	A11	19
BRANDENBURG PROPERTI Database: LUST REG 2, Date of Gov Database: LUST, Date of Governmen Status: Completed - Case Closed Facility Id: 43-2416 Facility Status: Case Closed Global Id: T0608503496 date9: 3/27/2002		ESE 0 - 1/8 (0.025 mi.)	B14	23
BRANDENBURG PROPERTI Database: LUST REG 2, Date of Gov Database: LUST, Date of Governmen Status: Completed - Case Closed Facility Id: 43-2417 Facility Status: Case Closed Global Id: T0608595937 date9: 6/11/2003		ESE 0 - 1/8 (0.054 mi.)	B22	42
BRANDENBURG PROPERTI Database: LUST SANTA CLARA, Dat Date Closed: 03/27/2002 SCVWD ID: 07S1E07H04F	160 W JULIAN ST te of Government Version: 03/03/201	ESE 0 - 1/8 (0.054 mi.) 4	B24	46
BRANDENBURG PROPERTI Database: LUST SANTA CLARA, Dat Date Closed: 03/27/2002	355 N SAN PEDRO te of Government Version: 03/03/201	NE 0 - 1/8 (0.065 mi.) 4	D28	49

SCVWD ID: 07S1E07H02F **BRANDENBURG PROPERTI** 345 SAN PEDRO N NE 0 - 1/8 (0.076 mi.) D30 50 Database: LUST REG 2, Date of Government Version: 09/30/2004 Database: LUST, Date of Government Version: 09/08/2020 Status: Completed - Case Closed Facility Id: 43-2415 Facility Status: Case Closed Global Id: T0608568823 date9: 3/27/2002 190 RYLAND STREET COLLEGE PARK NNW 0 - 1/8 (0.105 mi.) H35 60 Database: LUST SANTA CLARA, Date of Government Version: 03/03/2014 Database: LUST, Date of Government Version: 09/08/2020 Status: Completed - Case Closed Date Closed: 06/28/2005 Global Id: T0608502142 SCVWD ID: 07S1E07H07F SCVTA RYLAND STREET **UNKNOWN RYLAND ST** N 1/8 - 1/4 (0.133 mi.) H56 90 Database: LUST REG 2, Date of Government Version: 09/30/2004 Database: LUST, Date of Government Version: 09/08/2020 Status: Completed - Case Closed Facility Id: 43-1240 Facility Status: Case Closed Global Id: T0608501218 date9: 6/27/1996 SAN JOSE FIRE STATIO 201 N MARKET ST E 1/8 - 1/4 (0.135 mi.) G63 96 Database: LUST, Date of Government Version: 09/08/2020 Status: Completed - Case Closed Global Id: T0608501618 SJRA - VILLA TORINO 340 N MARKET ST 103 ENE 1/8 - 1/4 (0.138 mi.) 166 Database: LUST SANTA CLARA, Date of Government Version: 03/03/2014 SCVWD ID: 07S1E08E01F **KEYSTONE COFFEE - BA** *57 BASSETT ST* NE 1/8 - 1/4 (0.165 mi.) 174 133 Database: LUST SANTA CLARA, Date of Government Version: 03/03/2014 Database: LUST, Date of Government Version: 09/08/2020 Status: Completed - Case Closed Date Closed: 10/02/1996 Global Id: T0608501604 SCVWD ID: 07S1E07H03F **KEYSTONE COFFEE - BA 57 BASSETT ST** NE 1/8 - 1/4 (0.165 mi.) 175 135 Database: LUST REG 2, Date of Government Version: 09/30/2004 Facility Status: Case Closed date9: 10/2/1996 THOMAS FALLON HOUSE 175 W SAINT JOHN ST SE 1/8 - 1/4 (0.190 mi.) N81 139 Database: LUST REG 2, Date of Government Version: 09/30/2004 Database: LUST SANTA CLARA, Date of Government Version: 03/03/2014 Database: LUST, Date of Government Version: 09/08/2020 Status: Completed - Case Closed Facility Status: Case Closed Date Closed: 10/03/1994 Global Id: T0608524383 SCVWD ID: 07S1E08M02F date9: 10/3/1994 FORMER SHELL SERVICE 375 N 1ST ST NE 1/8 - 1/4 (0.206 mi.) P86 147 Database: LUST REG 2, Date of Government Version: 09/30/2004 Database: LUST SANTA CLARA, Date of Government Version: 03/03/2014

Database: LUST, Date of Government Version: 09/08/2020

Status: Completed - Case Closed Facility Status: Case Closed Date Closed: 06/26/1996 Global Id: T0608501957 SCVWD ID: 07S1E08E05F

date9: 6/26/1996

SJRDA PROPERTY/REGIS 320 N 1ST ST ENE 1/8 - 1/4 (0.233 mi.) 100 176

Database: LUST REG 2, Date of Government Version: 09/30/2004 Database: LUST SANTA CLARA, Date of Government Version: 03/03/2014

Database: LUST, Date of Government Version: 09/08/2020

Status: Completed - Case Closed Facility Status: Case Closed Date Closed: 05/14/2004 Global Id: T0608533706 SCVWD ID: 07S1E08E07F

date9: 5/14/2004

RYLAND MEWS 420 1ST ST N NE 1/8 - 1/4 (0.243 mi.) Q105 187

Database: LUST REG 2, Date of Government Version: 09/30/2004 Database: LUST SANTA CLARA, Date of Government Version: 03/03/2014

Database: LUST, Date of Government Version: 09/08/2020

Status: Completed - Case Closed

Facility Id: 43-1440
Facility Status: Case Closed
Date Closed: 12/13/1996
Global Id: T0608501411
SCVWD ID: 07S1E08D02F

date9: 12/13/1996

252 N 1ST STREET DEV 252 N 1ST STREET E 1/4 - 1/2 (0.271 mi.) 111 197

Database: LUST, Date of Government Version: 09/08/2020

Status: Open - Site Assessment Global Id: T10000012672

JF & C INVESTMENTS 342 N 2ND ST ENE 1/4 - 1/2 (0.292 mi.) 115 204

Database: LUST REG 2, Date of Government Version: 09/30/2004 Database: LUST SANTA CLARA, Date of Government Version: 03/03/2014

Database: LUST. Date of Government Version: 09/08/2020

Status: Completed - Case Closed Facility Status: Case Closed Date Closed: 05/07/1992 Global Id: T0608500774 SCVWD ID: 07S1E08D01F

date9: 5/7/1992

LINCOLN PROPERTY 469 HOWARD ST WSW 1/4 - 1/2 (0.298 mi.) 118 213

Database: LUST REG 2, Date of Government Version: 09/30/2004 Database: LUST SANTA CLARA, Date of Government Version: 03/03/2014

Database: LUST, Date of Government Version: 09/08/2020

Status: Completed - Case Closed Facility Status: Case Closed Date Closed: 02/26/1993 Global Id: T0608501646 SCVWD ID: 07S1E07K02F

date9: 2/26/1993

U.S. POSTAL SERVICE 101 N 1ST ST ESE 1/4 - 1/2 (0.305 mi.) U121 223

Database: LUST REG 2, Date of Government Version: 09/30/2004
Database: LUST SANTA CLARA. Date of Government Version: 03/03/2014

Database: LUST, Date of Government Version: 09/08/2020

Status: Completed - Case Closed Facility Status: Case Closed Date Closed: 10/02/1996 Global Id: T0608501544 SCVWD ID: 07S1E08M01F

date9: 10/2/1996

CITY OF SAN JOSE SID 333 W. SANTA CLARA S SSE 1/4 - 1/2 (0.317 mi.) 126 247

Database: LUST REG 2, Date of Government Version: 09/30/2004 Database: LUST SANTA CLARA, Date of Government Version: 03/03/2014

Database: LUST, Date of Government Version: 09/08/2020

Status: Completed - Case Closed

Facility Status: Preliminary site assessment underway

Date Closed: 09/01/2011 Global Id: T0608501998 SCVWD ID: 07S1E07R03F

BARRY SWENSON BUILDI 390 N 2ND ST NE 1/4 - 1/2 (0.325 mi.) 128 253

Database: LUST REG 2, Date of Government Version: 09/30/2004 Database: LUST SANTA CLARA, Date of Government Version: 03/03/2014

Database: LUST, Date of Government Version: 09/08/2020

Status: Completed - Case Closed Facility Status: Case Closed Date Closed: 03/04/1998 Global Id: T0608500539 SCVWD ID: 07S1E08D03F

date9: 3/4/1998

SAN JOSE MERCURY NEW 211 W. SANTA CLARA S SSE 1/4 - 1/2 (0.346 mi.) W129 257

Database: LUST REG 2, Date of Government Version: 09/30/2004 Database: LUST SANTA CLARA, Date of Government Version: 03/03/2014

Database: LUST, Date of Government Version: 09/08/2020

Status: Completed - Case Closed Facility Status: Case Closed Global Id: T0608502045 SCVWD ID: 07S1E08M03F

date9: 8/16/2000

date9: 3/3/1997

MANNING PROPERTY 35 RIVER ST N \$ 1/4 - 1/2 (0.356 mi.) X132 266

Database: LUST REG 2, Date of Government Version: 09/30/2004 Database: LUST, Date of Government Version: 09/08/2020

Status: Completed - Case Closed

Facility Id: 43-0854 Facility Status: Case Closed Global Id: T0608500865

MANADA TILE 517 W SAINT JOHN ST SSW 1/4 - 1/2 (0.362 mi.) Y134

Database: LUST REG 2, Date of Government Version: 09/30/2004 Database: LUST SANTA CLARA, Date of Government Version: 03/03/2014

Database: LUST, Date of Government Version: 09/08/2020

Status: Completed - Case Closed Facility Status: Case Closed Date Closed: 05/30/1996 Global Id: T0608500864 SCVWD ID: 07S1E07Q10F

date9: 5/30/1996

GRUTHFIELD PROPERTY 370 N MONTGOMERY WSW 1/4 - 1/2 (0.369 mi.) Z135 273

Database: LUST REG 2, Date of Government Version: 09/30/2004 Database: LUST SANTA CLARA, Date of Government Version: 03/03/2014

Database: LUST, Date of Government Version: 09/08/2020

270

Status: Completed - Case Closed Facility Status: Case Closed Date Closed: 04/27/2000 Global Id: T0608502082 SCVWD ID: 07S1E07L05F

date9: 4/27/2000

AC LABEL CO 350 N MONTGOMERY ST WSW 1/4 - 1/2 (0.372 mi.) Z136 281

Database: LUST SANTA CLARA, Date of Government Version: 03/03/2014

SCVWD ID: 07S1E07K01F

CUSTOM PAD & PATTERN 555 ST JOHN ST W SSW 1/4 - 1/2 (0.374 mi.) Y140 304

Database: LUST REG 2, Date of Government Version: 09/30/2004 Database: LUST, Date of Government Version: 09/08/2020

Status: Completed - Case Closed

Facility Id: 43-0433 Facility Status: Case Closed Global Id: T0608500483 date9: 4/9/1997

CUSTOM PAD & PARTITI 555 W SAINT JOHN ST SSW 1/4 - 1/2 (0.374 mi.) Y141 307

Database: LUST SANTA CLARA, Date of Government Version: 03/03/2014

Date Closed: 04/09/1997 SCVWD ID: 07S1E07Q08F

SAN JOSE FOUNDRY 525 W SAINT JOHN ST SSW 1/4 - 1/2 (0.384 mi.) Y145 309

Database: LUST REG 2, Date of Government Version: 09/30/2004 Database: LUST SANTA CLARA, Date of Government Version: 03/03/2014

Database: LUST, Date of Government Version: 09/08/2020

Status: Completed - Case Closed

Facility Status: Pollution Characterization

Global Id: T0608501177 SCVWD ID: 07S1E07Q01F

EBJ PARTNERS, LP 341 N MONTGOMERY ST WSW 1/4 - 1/2 (0.395 mi.) AA147 320

Database: LUST SANTA CLARA, Date of Government Version: 03/03/2014

Database: LUST, Date of Government Version: 09/08/2020

Status: Completed - Case Closed

Date Closed: 06/21/2001 Global Id: T0608501412 SCVWD ID: 07S1E07L04F

MONTGOMERY STREET PR 341 N MONTGOMERY ST WSW 1/4 - 1/2 (0.395 mi.) AA149 330

Database: LUST REG 2, Date of Government Version: 09/30/2004

Facility Status: Case Closed

date9: 6/21/2001

FIRST UNITARIAN CHUR 160 N THIRD ST E 1/4 - 1/2 (0.401 mi.) 151 374

Database: LUST REG 2, Date of Government Version: 09/30/2004

Database: LUST SANTA CLARA, Date of Government Version: 03/03/2014

Database: LUST, Date of Government Version: 09/08/2020

Status: Completed - Case Closed Facility Status: Case Closed Date Closed: 10/15/2001 Global Id: T0608554972 SCVWD ID: 07S1E08F03F date9: 10/15/2001

SAN JOSE ARENA RITCH 60 MONTGOTMERY ST N

Database: LUST REG 2, Date of Government Version: 09/30/2004 Database: LUST, Date of Government Version: 09/08/2020 377

SSW 1/4 - 1/2 (0.407 mi.) AB152

Status: Completed - Case Closed

Facility Id: 43-2157

Facility Status: Case Closed Global Id: T0608501981

date9: 4/9/1997

SCVWD PROPERTY 361 SANTA CLARA ST W S 1/4 - 1/2 (0.408 mi.) 153 380

Database: LUST REG 2, Date of Government Version: 09/30/2004 Database: LUST, Date of Government Version: 09/08/2020

Status: Completed - Case Closed

Facility Id: 43-1712

Facility Status: Case Closed Global Id: T0608501653

date9: 3/3/1997

SAN JOSE ARENA JULIA 565 JULIAN SW 1/4 - 1/2 (0.411 mi.) AD156 384

Database: LUST, Date of Government Version: 09/08/2020

Status: Completed - Case Closed

Global Id: T0608501163

SAN JOSE ARENA (JULI 565 W JULIAN SW 1/4 - 1/2 (0.411 mi.) AD157 386

Database: LUST SANTA CLARA, Date of Government Version: 03/03/2014

Date Closed: 04/09/1997 SCVWD ID: 07S1E07K05F

DOWNTOWN TRUCK & TRA 405 SANTA CLARA ST W S 1/4 - 1/2 (0.422 mi.) AE158 386

Database: LUST REG 2, Date of Government Version: 09/30/2004

Database: LUST SANTA CLARA, Date of Government Version: 03/03/2014

Database: LUST, Date of Government Version: 09/08/2020

Status: Completed - Case Closed

Facility Id: 43-0484 Facility Status: Case Closed Date Closed: 04/09/1997 Global Id: T0608500530 SCVWD ID: 07S1E07Q04F

date9: 4/9/1997

SAN JOSE ARENA 555 SAINT JOHN ST W SW 1/4 - 1/2 (0.429 mi.) AF159 390

Database: LUST REG 2, Date of Government Version: 09/30/2004

Facility Id: 43-2271

Facility Status: Preliminary site assessment workplan submitted

SAN JOSE ARENA GEISL 80 MONTGOMERY ST N SSW 1/4 - 1/2 (0.432 mi.) AC162 407

Database: LUST REG 2, Date of Government Version: 09/30/2004 Database: LUST, Date of Government Version: 09/08/2020

Status: Completed - Case Closed

Facility Id: 43-2158

Facility Status: Case Closed Global Id: T0608501982

date9: 4/9/1997

SCV PARAMEDICS/SAN J 58 N AUTUMN ST SSW 1/4 - 1/2 (0.448 mi.) AB165 411

Database: LUST SANTA CLARA, Date of Government Version: 03/03/2014

Date Closed: 04/09/1997 SCVWD ID: 07S1E07Q02F

GREYHOUND LINES, INC 70 ALMADEN AVE SE 1/4 - 1/2 (0.451 mi.) AH166 411

Database: LUST REG 2, Date of Government Version: 09/30/2004

Facility Status: Case Closed

date9: 1/21/1992

GREYHOUND LINE INC 70 ALMADEN SE 1/4 - 1/2 (0.451 mi.) AH167 413

Database: LUST, Date of Government Version: 09/08/2020

Status: Completed - Case Closed Global Id: T0608584244 **DOWNTOWN DATSUN** SSW 1/4 - 1/2 (0.459 mi.) AE170 443 W SANTA CLARA ST 416 Database: LUST SANTA CLARA, Date of Government Version: 03/03/2014 Date Closed: 04/09/1997 SCVWD ID: 07S1E07Q07F BANK OF AMERICA WELL 521 SANTA CLARA ST W SSW 1/4 - 1/2 (0.459 mi.) AE171 417 Database: LUST REG 2, Date of Government Version: 09/30/2004 Database: LUST, Date of Government Version: 09/08/2020 Status: Completed - Case Closed Facility Id: 43-0145 Facility Status: Case Closed Global Id: T0608500211 date9: 4/9/1997 BANK OF AMERICA/WELL 521 W SANTA CLARA ST SSW 1/4 - 1/2 (0.459 mi.) AE173 421 Database: LUST SANTA CLARA, Date of Government Version: 03/03/2014 Date Closed: 04/09/1997 SCVWD ID: 07S1E07Q06F SAN JOSE ARENA HOLEM 443 SANTA CLARA ST W S 1/4 - 1/2 (0.460 mi.) AE174 421 Database: LUST REG 2, Date of Government Version: 09/30/2004 Database: LUST, Date of Government Version: 09/08/2020 Status: Completed - Case Closed Facility Id: 43-0704 Facility Status: Case Closed Global Id: T0608500733 date9: 4/10/1997 LOOMIS ARMORED, INC. 128 E SAINT JOHN ST E 1/4 - 1/2 (0.473 mi.) AJ176 425 Database: LUST REG 2, Date of Government Version: 09/30/2004 Database: LUST SANTA CLARA, Date of Government Version: 03/03/2014 Database: LUST, Date of Government Version: 09/08/2020 Status: Completed - Case Closed Facility Status: Case Closed Date Closed: 11/25/1996 Global Id: T0608500842 SCVWD ID: 07S1E08F02F date9: 11/25/1996 **S & W LAND COMPANY** 454 W SANTA CLARA ST S 1/4 - 1/2 (0.481 mi.) AK179 431 Database: LUST REG 2, Date of Government Version: 09/30/2004 Database: LUST SANTA CLARA, Date of Government Version: 03/03/2014 Database: LUST, Date of Government Version: 09/08/2020 Status: Completed - Case Closed Facility Status: Case Closed Date Closed: 04/09/1999 Global Id: T0608502143 SCVWD ID: 07S1E07Q15F date9: 4/9/1999 AT&T CALIFORNIA - N1 95 S ALMADEN AV SSE 1/4 - 1/2 (0.483 mi.) AH180 434 Database: LUST, Date of Government Version: 09/08/2020

80 S MARKET ST

Status: Open - Verification Monitoring

Database: LUST REG 2, Date of Government Version: 09/30/2004 Database: LUST SANTA CLARA, Date of Government Version: 03/03/2014

Database: LUST, Date of Government Version: 09/08/2020

Global Id: T0608501640

DIOCESE OF SAN JOSE

181

445

SE 1/4 - 1/2 (0.484 mi.)

Status: Completed - Case Closed Facility Status: Case Closed Date Closed: 05/22/2001 Global Id: T0608500516 SCVWD ID: 07S1E08N01F

date9: 5/22/2001

CORNERSTONE PROPERTY 100 N. FOURTH STREET E 1/4 - 1/2 (0.486 mi.) Al183 469

Database: LUST SANTA CLARA, Date of Government Version: 03/03/2014

Database: LUST, Date of Government Version: 09/08/2020

Status: Completed - Case Closed Date Closed: 03/03/2006 Global Id: T0608576806 SCVWD ID: 07S1E08F05F

SAN JOSE ARENA BLOCK 522 W SANTA CLARA ST SSW 1/4 - 1/2 (0.487 mi.) AK184 472

Database: LUST, Date of Government Version: 09/08/2020

Status: Completed - Case Closed

Global Id: T0608500220

SAN JOSE ARENA BLOCK 522 SANTA CLARA SSW 1/4 - 1/2 (0.487 mi.) AK185 478

Database: LUST REG 2, Date of Government Version: 09/30/2004

Database: LUST SANTA CLARA, Date of Government Version: 03/03/2014

Facility Status: Post remedial action monitoring

Date Closed: 02/13/2009 SCVWD ID: 07S1E07Q12F

KOSICH CONSTRUCTION 555-561 W SANTA CLAR SSW 1/4 - 1/2 (0.490 mi.) AK186 479

Database: LUST SANTA CLARA, Date of Government Version: 03/03/2014

Date Closed: 04/09/1997 SCVWD ID: 07S1E07Q03F

AT&T SAN JOSE 02 95 ALMADEN AVE SSE 1/4 - 1/2 (0.492 mi.) AH187 479

Database: LUST SANTA CLARA, Date of Government Version: 03/03/2014

SCVWD ID: 07S1E08N03F

PACIFIC BELL 95 ALMADEN AVENUE SSE 1/4 - 1/2 (0.492 mi.) AH189 491

Database: LUST REG 2, Date of Government Version: 09/30/2004

Facility Status: Pollution Characterization

Lower Elevation Address Direction / Distance Map ID Page

RIVER STREET PROJECT 350 W JULIAN ST S 1/8 - 1/4 (0.211 mi.) 88 153

Database: LUST REG 2, Date of Government Version: 09/30/2004

Database: LUST SANTA CLARA, Date of Government Version: 03/03/2014

Database: LUST, Date of Government Version: 09/08/2020

Status: Completed - Case Closed Facility Status: Case Closed Date Closed: 07/23/2001 Global Id: T0608589591 SCVWD ID: 07S1E07J01F

date9: 7/23/2001

1-2-3 POOL SERVICE 455 COLEMAN AVE WNW 1/8 - 1/4 (0.247 mi.) \$106 190

Database: LUST REG 2, Date of Government Version: 09/30/2004 Database: LUST SANTA CLARA, Date of Government Version: 03/03/2014

Database: LUST, Date of Government Version: 09/08/2020

Status: Completed - Case Closed Facility Status: Case Closed

Date Closed: 03/02/1995 Global Id: T0608501855 SCVWD ID: 07S1E07G02F

date9: 3/2/1995

WELLS FARGO ALARM SE 466 VENDOME ST WNW 1/4 - 1/2 (0.280 mi.) S112 200

Database: LUST REG 2, Date of Government Version: 09/30/2004 Database: LUST SANTA CLARA, Date of Government Version: 03/03/2014

Database: LUST, Date of Government Version: 09/08/2020

Status: Completed - Case Closed Facility Status: Case Closed Date Closed: 02/19/1991 Global Id: T0608501580 SCVWD ID: 07S1E07G01F

date9: 2/19/1991

MILLIGAN NEWS 150 N AUTUMN ST SSW 1/4 - 1/2 (0.295 mi.) 117 209

Database: LUST REG 2, Date of Government Version: 09/30/2004 Database: LUST SANTA CLARA, Date of Government Version: 03/03/2014

Database: LUST, Date of Government Version: 09/08/2020

Status: Completed - Case Closed Facility Status: Case Closed Date Closed: 01/24/1997 Global Id: T0608500904 SCVWD ID: 07S1E07K03F

date9: 1/24/1997

WAGON WORKS 50 E JULIAN ST ENE 1/4 - 1/2 (0.301 mi.) T119 216

Database: LUST REG 2, Date of Government Version: 09/30/2004 Database: LUST SANTA CLARA, Date of Government Version: 03/03/2014

Database: LUST, Date of Government Version: 09/08/2020

Status: Completed - Case Closed Facility Status: Case Closed Date Closed: 01/15/1999 Global Id: T0608500473 Global Id: T0608501571 SCVWD ID: 07S1E08E03F SCVWD ID: 07S1E08E06F

date9: 1/15/1999

SAN JOSE TRANSIT MAL 50 E JULIAN AVE ENE 1/4 - 1/2 (0.301 mi.) 1120 222

Database: LUST REG 2, Date of Government Version: 09/30/2004

Facility Status: Case Closed

date9: 1/15/1999

MR AIR SWEEPERS 483 COLEMAN AVE WNW 1/4 - 1/2 (0.307 mi.) V123 227

Database: LUST REG 2, Date of Government Version: 09/30/2004 Database: LUST SANTA CLARA, Date of Government Version: 03/03/2014

Database: LUST, Date of Government Version: 09/08/2020

Status: Completed - Case Closed Facility Status: Case Closed Date Closed: 10/31/1995 Global Id: T0608501012 SCVWD ID: 07S1E07D04F

date9: 10/31/1995

DISTRICT PROPERTY 361 W SANTA CLARA ST S 1/4 - 1/2 (0.351 mi.) 131 265

Database: LUST SANTA CLARA, Date of Government Version: 03/03/2014

SCVWD ID: 07S1E07R02F

BRANDERBURG PROPERTI 129-149 W JULIAN ST ENE 1/4 - 1/2 (0.395 mi.) 146 320

Database: LUST SANTA CLARA, Date of Government Version: 03/03/2014

Date Closed: 08/28/2003 SCVWD ID: 07S1E07H05F

HARDCASTLE AUTOTHON 590 COLEMAN AVE WNW 1/4 - 1/2 (0.484 mi.) 182 450

Database: LUST REG 2, Date of Government Version: 09/30/2004 Database: LUST SANTA CLARA, Date of Government Version: 03/03/2014

Database: LUST, Date of Government Version: 09/08/2020

Status: Completed - Case Closed Facility Status: Case Closed Date Closed: 12/29/1995 Global Id: T0608500708 SCVWD ID: 07S1E07F01F

date9: 12/29/1995

CPS-SLIC: Cleanup Program Sites (CPS; also known as Site Cleanups [SC] and formerly known as Spills, Leaks, Investigations, and Cleanups [SLIC] sites) included in GeoTracker. GeoTracker is the Water Boards data management system for sites that impact, or have the potential to impact, water quality in California, with emphasis on groundwater.

A review of the CPS-SLIC list, as provided by EDR, has revealed that there are 20 CPS-SLIC sites within approximately 0.5 miles of the target property.

Equal/Higher Elevation	Address	Direction / Distance	Map ID	Page
NORTH SAN PEDRO SQUA Database: CPS-SLIC, Date of Governmer Facility Status: Open - Site Assessment Global Id: T10000011811	BOUNDED BY W. JULIAN nt Version: 09/08/2020	ENE 0 - 1/8 (0.041 mi.)	B17	26
BRANDENBERG, STAEDLE Database: SLIC REG 2, Date of Governmend Database: CPS-SLIC, Date of Governmend Facility Status: Completed - Case Closed Facility Id: SL18218598 Global Id: SL18218598		E 0 - 1/8 (0.049 mi.)	B20	31
VILLA TORINO Database: SLIC REG 2, Date of Governm Database: CPS-SLIC, Date of Governmer Facility Status: Completed - Case Closed Facility Id: SL18264685 Global Id: SL18264685		E 1/8 - 1/4 (0.193 mi.)	L82	142
SAN JOSE TRANSIT MAL Database: CPS-SLIC, Date of Governmer Facility Status: Open - Inactive Global Id: T10000008026	DEVINE STREET nt Version: 09/08/2020	E 1/8 - 1/4 (0.193 mi.)	O83	143
THE PRESS Database: CPS-SLIC, Date of Governmer Facility Status: Completed - Case Closed Global Id: T10000003326	76 NOTRE DAME AVENUE nt Version: 09/08/2020	SSE 1/8 - 1/4 (0.228 mi.)	R95	161
THE KELSEY AYER STAT Database: CPS-SLIC, Date of Governmer Facility Status: Open - Remediation Global Id: T10000015204	447 N FIRST ST nt Version: 09/08/2020	NNE 1/4 - 1/2 (0.255 mi.)	109	195
PLATFORM 16 Database: CPS-SLIC, Date of Government	440 W JULIAN ST nt Version: 09/08/2020	SW 1/4 - 1/2 (0.263 mi.)	110	196

Facility Status: Open - Site Assessment Global Id: T10000012200				
AC LABEL CO/BERRYMAN Database: SLIC REG 2, Date of Governm Facility Id: SL18217597	350 NORTH MONTGOMERY ent Version: 09/30/2004	WSW 1/4 - 1/2 (0.372 mi.)	Z137	293
A C LABEL/BERRYMAN P Database: CPS-SLIC, Date of Governmer Facility Status: Completed - Case Closed Global Id: SL18217597	350 MONTGOMERY nt Version: 09/08/2020	WSW 1/4 - 1/2 (0.372 mi.)	Z138	293
FLEET BODYWORX INC Database: CPS-SLIC, Date of Governmer Facility Status: Open - Inactive Global Id: T10000008060	341 N MONTGOMERY ST nt Version: 09/08/2020	WSW 1/4 - 1/2 (0.395 mi.)	AA150	333
DR. EU BUILDING Database: SLIC REG 2, Date of Governmer Facility Id: SLT2O287178	35 & 43 SANTA CLARA ent Version: 09/30/2004	ESE 1/4 - 1/2 (0.431 mi.)	AG161	407
BASSLER-HAYNES BUILD Database: CPS-SLIC, Date of Governmer Facility Status: Open - Site Assessment Global Id: SLT2O287178	35 AND 43 EAST SANTA at Version: 09/08/2020	ESE 1/4 - 1/2 (0.436 mi.)	AG163	410
DIRIDON STATION JV Database: CPS-SLIC, Date of Governmer Facility Status: Open - Inactive Global Id: T10000009352	W SANTA CLARA ST AND nt Version: 09/08/2020	S 1/4 - 1/2 (0.474 mi.)	177	429
	11011010101010101010101	00141414 4/0 (0 470 1)	A1/470	430
SAN JOSE ARENA Database: SLIC REG 2, Date of Governm Facility Id: 43S0538	UNKNOWN UKNOWN ent Version: 09/30/2004	SSW 1/4 - 1/2 (0.479 mi.)	AK178	430
Database: SLIC REG 2, Date of Government		Direction / Distance	Map ID	Page
Database: SLIC REG 2, Date of Governm Facility Id: 43S0538	Address 201 BASSETT STREET nt Version: 09/08/2020	, ,		
Database: SLIC REG 2, Date of Governm Facility Id: 43S0538 Lower Elevation NORTH SAN PEDRO APAR Database: CPS-SLIC, Date of Government Facility Status: Open - Verification Monitor	Address 201 BASSETT STREET nt Version: 09/08/2020 ring 333 WEST JULIAN STRE	Direction / Distance	Map ID	Page
Database: SLIC REG 2, Date of Governmer Facility Id: 43S0538 Lower Elevation NORTH SAN PEDRO APAR Database: CPS-SLIC, Date of Governmer Facility Status: Open - Verification Monitor Global Id: T10000011850 FMC CORP SAN JOSE OR Database: SLIC REG 2, Date of Government Global Id: T2000011850	Address 201 BASSETT STREET nt Version: 09/08/2020 ring 333 WEST JULIAN STRE ent Version: 09/30/2004 333 W JULIAN ST	Direction / Distance 0 - 1/8 (0.000 mi.)	Map ID A10	Page
Database: SLIC REG 2, Date of Governmer Facility Id: 43S0538 Lower Elevation NORTH SAN PEDRO APAR Database: CPS-SLIC, Date of Governmer Facility Status: Open - Verification Monitor Global Id: T10000011850 FMC CORP SAN JOSE OR Database: SLIC REG 2, Date of Governmer Facility Id: SL20214832 METRICOM Database: CPS-SLIC, Date of Governmer Facility Status: Completed - Case Closed	Address 201 BASSETT STREET nt Version: 09/08/2020 ring 333 WEST JULIAN STRE ent Version: 09/30/2004 333 W JULIAN ST nt Version: 09/08/2020 333 JULIAN ST	Direction / Distance 0 - 1/8 (0.000 mi.) SSW 1/8 - 1/4 (0.155 mi.)	Map ID A10 J68 J69	Page 17
Database: SLIC REG 2, Date of Government Facility Id: 43S0538 Lower Elevation NORTH SAN PEDRO APAR Database: CPS-SLIC, Date of Government Facility Status: Open - Verification Monitor Global Id: T10000011850 FMC CORP SAN JOSE OR Database: SLIC REG 2, Date of Government Facility Id: SL20214832 METRICOM Database: CPS-SLIC, Date of Government Facility Status: Completed - Case Closed Global Id: SL20214832 FMC CORP SAN JOSE OR Database: SLIC REG 2, Date of Government Facility Status: Completed - Case Closed Global Id: SL20214832	Address 201 BASSETT STREET nt Version: 09/08/2020 ring 333 WEST JULIAN STRE ent Version: 09/30/2004 333 W JULIAN ST nt Version: 09/08/2020 333 JULIAN ST ent Version: 09/30/2004 483 COLEMAN AVE nt Version: 09/08/2020	Direction / Distance 0 - 1/8 (0.000 mi.) SSW 1/8 - 1/4 (0.155 mi.) SSW 1/8 - 1/4 (0.155 mi.)	Map ID A10 J68 J69	Page 17 105 108

Facility Id: 43S0936

HIST LUST: A listing of open and closed leaking underground storage tanks. This listing is no longer updated by the county. Leaking underground storage tanks are now handled by the Department of Environmental Health.

A review of the HIST LUST list, as provided by EDR, and dated 03/29/2005 has revealed that there are 42 HIST LUST sites within approximately 0.5 miles of the target property.

Equal/Higher Elevation	Address	Direction / Distance	Map ID	Page
BRANDENBURG PROPERTI SCVWD ID: 07S1E07H04	160 W JULIAN ST	ESE 0 - 1/8 (0.054 mi.)	B25	46
BRANDENBURG PROPERTI SCVWD ID: 07S1E07H02	355 N SAN PEDRO	NE 0 - 1/8 (0.065 mi.)	D28	49
SJRA - VILLA TORINO SCVWD ID: 07S1E08E01	340 N MARKET ST	ENE 1/8 - 1/4 (0.138 mi.)	<i>1</i> 66	103
KEYSTONE COFFEE - BA SCVWD ID: 07S1E07H03	57 BASSETT ST	NE 1/8 - 1/4 (0.165 mi.)	<i>175</i>	135
THOMAS FALLON HOUSE SCVWD ID: 07S1E08M02	175 W SAINT JOHN ST	SE 1/8 - 1/4 (0.190 mi.)	N81	139
FORMER SHELL SERVICE SCVWD ID: 07S1E08E05	375 N 1ST ST	NE 1/8 - 1/4 (0.206 mi.)	P86	147
SJRDA PROPERTY/REGIS SCVWD ID: 07S1E08E07	320 N 1ST ST	ENE 1/8 - 1/4 (0.233 mi.)	100	176
RYLAND MEWS SCVWD ID: 07S1E08D02	420 1ST ST N	NE 1/8 - 1/4 (0.243 mi.)	Q105	187
JF & C INVESTMENTS SCVWD ID: 07S1E08D01	342 N 2ND ST	ENE 1/4 - 1/2 (0.292 mi.)	115	204
LINCOLN PROPERTY SCVWD ID: 07S1E07K02	469 HOWARD ST	WSW 1/4 - 1/2 (0.298 mi.)	118	213
U.S. POSTAL SERVICE SCVWD ID: 07S1E08M01	101 N 1ST ST	ESE 1/4 - 1/2 (0.305 mi.)	U121	223
CITY OF SAN JOSE SID SCVWD ID: 07S1E07R03	333 W. SANTA CLARA S	SSE 1/4 - 1/2 (0.317 mi.)	126	247
BARRY SWENSON BUILDI SCVWD ID: 07S1E08D03	390 N 2ND ST	NE 1/4 - 1/2 (0.325 mi.)	128	253
SAN JOSE MERCURY NEW SCVWD ID: 07S1E08M03	211 W. SANTA CLARA S	SSE 1/4 - 1/2 (0.346 mi.)	W129	257
MANNING PROPERTY SCVWD ID: 07S1E07R01	35 RIVER ST N	S 1/4 - 1/2 (0.356 mi.)	X132	266
MANADA TILE SCVWD ID: 07S1E07Q10	517 W SAINT JOHN ST	SSW 1/4 - 1/2 (0.362 mi.)	Y134	270
GRUTHFIELD PROPERTY SCVWD ID: 07S1E07L05	370 N MONTGOMERY	WSW 1/4 - 1/2 (0.369 mi.)	Z135	273
USA TOUCH-UP SERVICE SCVWD ID: 07S1E07K01	350 N MONTGOMERY ST	WSW 1/4 - 1/2 (0.372 mi.)	Z139	301
CUSTOMPAD&PATTERN/LA	555 W SAINT JOHN ST	SSW 1/4 - 1/2 (0.374 mi.)	Y142	308

SCVWD ID: 07S1E07Q08				
SAN JOSE FOUNDRY SCVWD ID: 07S1E07Q01	525 W SAINT JOHN ST	SSW 1/4 - 1/2 (0.384 mi.)	Y145	309
MONTGOMERY STREET PR SCVWD ID: 07S1E07L04	341 N MONTGOMERY ST	WSW 1/4 - 1/2 (0.395 mi.)	AA149	330
FIRST UNITARIAN CHUR SCVWD ID: 07S1E08F03	160 N THIRD ST	E 1/4 - 1/2 (0.401 mi.)	151	374
SAN JOSE ARENA (JULI SCVWD ID: 07S1E07K05	565 W JULIAN	SW 1/4 - 1/2 (0.411 mi.)	AD157	386
DOWNTOWN TRUCK & TRA SCVWD ID: 07S1E07Q04	405 SANTA CLARA ST W	S 1/4 - 1/2 (0.422 mi.)	AE158	386
SCV PARAMEDICS/SAN J SCVWD ID: 07S1E07Q02	58 N AUTUMN ST	SSW 1/4 - 1/2 (0.448 mi.)	AB165	411
GREYHOUND LINES, INC SCVWD ID: 07S1E08N02	70 ALMADEN AVE	SE 1/4 - 1/2 (0.451 mi.)	AH166	411
UNKNOWN SCVWD ID: 07S1E07Q07	443 W SANTA CLARA ST	SSW 1/4 - 1/2 (0.459 mi.)	AE172	420
BANK OF AMERICA/WELL SCVWD ID: 07S1E07Q06	521 W SANTA CLARA ST	SSW 1/4 - 1/2 (0.459 mi.)	AE173	421
LOOMIS ARMORED, INC. SCVWD ID: 07S1E08F02	128 E SAINT JOHN ST	E 1/4 - 1/2 (0.473 mi.)	AJ176	425
S & W LAND COMPANY SCVWD ID: 07S1E07Q15	454 W SANTA CLARA ST	S 1/4 - 1/2 (0.481 mi.)	AK179	431
DIOCESE OF SAN JOSE SCVWD ID: 07S1E08N01	80 S MARKET ST	SE 1/4 - 1/2 (0.484 mi.)	181	445
SAN JOSE ARENA BLOCK SCVWD ID: 07S1E07Q12	522 SANTA CLARA	SSW 1/4 - 1/2 (0.487 mi.)	AK185	478
PACIFIC BELL SCVWD ID: 07S1E08N03	95 ALMADEN AVENUE	SSE 1/4 - 1/2 (0.492 mi.)	AH189	491
Lower Elevation	Address	Direction / Distance	Map ID	Page
RIVER STREET PROJECT SCVWD ID: 07S1E07J01	350 W JULIAN ST	S 1/8 - 1/4 (0.211 mi.)	88	153
1-2-3 POOL SERVICE SCVWD ID: 07S1E07G02	455 COLEMAN AVE	WNW 1/8 - 1/4 (0.247 mi.)	S106	190
WELLS FARGO ALARM SE SCVWD ID: 07S1E07G01	466 VENDOME ST	WNW 1/4 - 1/2 (0.280 mi.)	S112	200
MILLIGAN NEWS SCVWD ID: 07S1E07K03	150 N AUTUMN ST	SSW 1/4 - 1/2 (0.295 mi.)	117	209
WAGON WORKS SCVWD ID: 07S1E08E06	50 E JULIAN ST	ENE 1/4 - 1/2 (0.301 mi.)	T119	216
SCVWD ID: 07S1E08E03	50 E JULIAN AVE	ENE 1/4 - 1/2 (0.301 mi.)	T120	222
MR AIR SWEEPERS SCVWD ID: 07S1E07D04	483 COLEMAN AVE	WNW 1/4 - 1/2 (0.307 mi.)	V123	227
DISTRICT PROPERTY	361 W SANTA CLARA ST	S 1/4 - 1/2 (0.351 mi.)	131	265

SCVWD ID: 07S1E07R02

HARDCASTLE AUTOTHON 590 COLEMAN AVE WNW 1/4 - 1/2 (0.484 mi.) 182 450

SCVWD ID: 07S1E07F01

State and tribal Brownfields sites

BROWNFIELDS: A listing of sites the SWRCB considers to be Brownfields since these are sites have come to them through the MOA Process.

A review of the BROWNFIELDS list, as provided by EDR, and dated 09/21/2020 has revealed that there is 1 BROWNFIELDS site within approximately 0.5 miles of the target property.

Equal/Higher Elevation	Address	Direction / Distance	Map ID	Page
NORTH SAN PEDRO SQUA	BOUNDED BY W. JULIAN	ENE 0 - 1/8 (0.041 mi.)	B17	26

ADDITIONAL ENVIRONMENTAL RECORDS

Local Lists of Hazardous waste / Contaminated Sites

HIST Cal-Sites: Formerly known as ASPIS, this database contains both known and potential hazardous substance sites. The source is the California Department of Toxic Substance Control. No longer updated by the state agency. It has been replaced by ENVIROSTOR.

A review of the HIST Cal-Sites list, as provided by EDR, and dated 08/08/2005 has revealed that there are 3 HIST Cal-Sites sites within approximately 1 mile of the target property.

Equal/Higher Elevation	Address	Direction / Distance	Map ID	Page
SAN JOSE SPORTS AREN	525 WEST SANTA CLARA	SW 1/4 - 1/2 (0.429 mi.)	AF160	390
Lower Elevation	Address	Direction / Distance	Map ID	Page
SANTA CLARA COUNTY J GEORGE L. RICHEY US	180 WEST HEDDING STR 155 WEST HEDDING STR	NNW 1/2 - 1 (0.914 mi.) NNW 1/2 - 1 (0.953 mi.)	AN202 AN205	548 569

CERS HAZ WASTE: List of sites in the California Environmental Protection Agency (CalEPA) Regulated Site Portal which fall under the Hazardous Chemical Management, Hazardous Waste Onsite Treatment, Household Hazardous Waste Collection, Hazardous Waste Generator, and RCRA LQ HW Generator programs.

A review of the CERS HAZ WASTE list, as provided by EDR, and dated 07/20/2020 has revealed that there is 1 CERS HAZ WASTE site within approximately 0.25 miles of the target property.

Equal/Higher Elevation	Address	Direction / Distance	Map ID	Page
TUC'S AUTO BODY & PA	183 RYLAND ST A	NNW 1/8 - 1/4 (0.130 mi.)	H54	87

Local Lists of Registered Storage Tanks

SWEEPS UST: Statewide Environmental Evaluation and Planning System. This underground storage tank listing was updated and maintained by a company contacted by the SWRCB in the early 1990's. The listing is no longer updated or maintained. The local agency is the contact for more information on a site on the SWEEPS list.

A review of the SWEEPS UST list, as provided by EDR, and dated 06/01/1994 has revealed that there is 1 SWEEPS UST site within approximately 0.25 miles of the target property.

Equal/Higher Elevation	Address	Direction / Distance	Map ID	Page
DREAM DETAILING Status: A Comp Number: 8548	360 N 1ST ST	NE 1/8 - 1/4 (0.237 mi.)	P102	183

HIST UST: Historical UST Registered Database.

A review of the HIST UST list, as provided by EDR, and dated 10/15/1990 has revealed that there are 4 HIST UST sites within approximately 0.25 miles of the target property.

Equal/Higher Elevation	Address	Direction / Distance	Map ID	Page
BRANDENBURG PROPERTI Facility Id: 00000042676	330 TERRAINE ST	E 0 - 1/8 (0.015 mi.)	A11	19
FIRE STATION 1	201 N MARKET ST	E 1/8 - 1/4 (0.135 mi.)	G61	95
Lower Elevation	Address	Direction / Distance	Map ID	Page
COUNTY OF SANTA CLAR Facility Id: 00000001362	333 JULIAN ST	SSW 1/8 - 1/4 (0.155 mi.)	J72	131
1-2-3 POOL REPAIR Facility Id: 00000044001	455 COLEMAN AVE	WNW 1/8 - 1/4 (0.247 mi.)	S107	194

CA FID UST: The Facility Inventory Database contains active and inactive underground storage tank locations. The source is the State Water Resource Control Board.

A review of the CA FID UST list, as provided by EDR, and dated 10/31/1994 has revealed that there is 1 CA FID UST site within approximately 0.25 miles of the target property.

Equal/Higher Elevation	Address	Direction / Distance	Map ID	Page
DREAM DETAILING Facility Id: 36000868	360 N 1ST ST	NE 1/8 - 1/4 (0.237 mi.)	P102	183
Status: A				

CERS TANKS: List of sites in the California Environmental Protection Agency (CalEPA) Regulated Site Portal which fall under the Aboveground Petroleum Storage and Underground Storage Tank regulatory programs.

A review of the CERS TANKS list, as provided by EDR, and dated 07/20/2020 has revealed that there is 1 CERS TANKS site within approximately 0.25 miles of the target property.

Equal/Higher Elevation	Address	Direction / Distance	Map ID	Page
NEW SANTA CLARA FAMI	201 N FIRST ST	E 1/8 - 1/4 (0.231 mi.)	O98	170

Local Land Records

DEED: The use of recorded land use restrictions is one of the methods the DTSC uses to protect the public from unsafe exposures to hazardous substances and wastes .

A review of the DEED list, as provided by EDR, and dated 08/31/2020 has revealed that there are 6 DEED sites within approximately 0.5 miles of the target property.

Equal/Higher Elevation	Address	Direction / Distance	Map ID	Page
THE PRESS Status: COMPLETED - CASE CLOSED Envirostor ID: T10000003326	76 NOTRE DAME AVENUE	SSE 1/8 - 1/4 (0.228 mi.)	R95	161
A C LABEL/BERRYMAN P Status: COMPLETED - CASE CLOSED Envirostor ID: SL18217597	350 MONTGOMERY	WSW 1/4 - 1/2 (0.372 mi.)	Z138	293
SAN JOSE SPORTS AREN Status: CERTIFIED O&M - LAND USE R Envirostor ID: 43730007	525 WEST SANTA CLARA ESTRICTIONS ONLY	SW 1/4 - 1/2 (0.429 mi.)	AF160	390
SAN JOSE ARENA BLOCK Status: COMPLETED - CASE CLOSED Envirostor ID: T0608500220	522 W SANTA CLARA ST	SSW 1/4 - 1/2 (0.487 mi.)	AK184	472
Lower Elevation	Address	Direction / Distance	Map ID	Page
METRICOM Status: COMPLETED - CASE CLOSED Envirostor ID: SL20214832	333 W JULIAN ST	SSW 1/8 - 1/4 (0.155 mi.)	J69	108
MR AIR SWEEPERS Status: OPEN - VERIFICATION MONITO Envirostor ID: SL18381801	483 COLEMAN AVE DRING	WNW 1/4 - 1/2 (0.307 mi.)	V123	227

Other Ascertainable Records

RCRA NonGen / NLR: RCRAInfo is EPA's comprehensive information system, providing access to data supporting the Resource Conservation and Recovery Act (RCRA) of 1976 and the Hazardous and Solid Waste Amendments (HSWA) of 1984. The database includes selective information on sites which generate, transport, store, treat and/or dispose of hazardous waste as defined by the Resource Conservation and Recovery Act (RCRA). Non-Generators do not presently generate hazardous waste.

A review of the RCRA NonGen / NLR list, as provided by EDR, and dated 12/14/2020 has revealed that

there are 12 RCRA NonGen / NLR sites within approximately 0.25 miles of the target property.

Equal/Higher Elevation	Address	Direction / Distance	Map ID	Page
SAN PEDRO SQUARE RES EPA ID:: CAC002984174	171 WEST JULIAN	E 0 - 1/8 (0.062 mi.)	B27	46
PACIFIC GAS & ELECTR	200 RYLAND STREET	NNW 0 - 1/8 (0.109 mi.)	H36	63
PACIFIC GAS & ELECTR	200 RYLAND STREET	NNW 0 - 1/8 (0.109 mi.)	H39	71
SAN JOSE FIRE MUSEUM	225 N MARKET ST	E 1/8 - 1/4 (0.130 mi.)	G46	75
SAN JOSE FIRE MUSEUM	225 N. MARKET ST	E 1/8 - 1/4 (0.130 mi.)	G47	78
PACIFIC GAS AND ELEC EPA ID:: CAC002995873	415 COLEMAN AVE	N 1/8 - 1/4 (0.137 mi.)	H64	98
PACIFIC GAS AND ELEC EPA ID:: CAC003019642	415 COLEMAN AVE.	N 1/8 - 1/4 (0.137 mi.)	H65	100
111 WEST ST. JOHN, L EPA ID:: CAC003057432	111 W SAINT JOHN ST	SE 1/8 - 1/4 (0.205 mi.)	M84	143
VTA BASSETT DEPRESSI EPA ID:: CAC003041582	BASSETT ST & N 1ST S	NE 1/8 - 1/4 (0.216 mi.)	P90	158
JUDICIAL COUNCIL OF EPA ID:: CAC003058819	191 N. FIRST ST.	ESE 1/8 - 1/4 (0.230 mi.)	97	168
AUBAIN ENVIRONMENTAL EPA ID:: CAD983592205	396 N FIRST ST	NE 1/8 - 1/4 (0.236 mi.)	Q101	180
Lower Elevation	Address	Direction / Distance	Map ID	Page
JOHN STECK EPA ID:: CAC002998619	145 CLAYTON AVE.	N 1/8 - 1/4 (0.238 mi.)	103	184

Cortese: The sites for the list are designated by the State Water Resource Control Board (LUST), the Integrated Waste Board (SWF/LS), and the Department of Toxic Substances Control (Cal-Sites).

A review of the Cortese list, as provided by EDR, and dated 06/22/2020 has revealed that there are 51 Cortese sites within approximately 0.5 miles of the target property.

Equal/Higher Elevation	Address	Direction / Distance	Map ID	Page
BRANDENBURG PROPERTI Cleanup Status: COMPLETED - CASE C	330 TERRAINE ST LOSED	E 0 - 1/8 (0.015 mi.)	A11	19
BRANDENBURG PROPERTI Cleanup Status: COMPLETED - CASE C	185 JULIAN W LOSED	ESE 0 - 1/8 (0.025 mi.)	B14	23
SCR-BRANDENBURG FAMI	153 JULIAN	E 0 - 1/8 (0.049 mi.)	B21	34
BRANDENBURG PROPERTI Cleanup Status: COMPLETED - CASE C	160 JULIAN W LOSED	ESE 0 - 1/8 (0.054 mi.)	B22	42
BRANDENBURG PROPERTI Cleanup Status: COMPLETED - CASE C	345 SAN PEDRO N LOSED	NE 0 - 1/8 (0.076 mi.)	D30	50
COLLEGE PARK Cleanup Status: COMPLETED - CASE C	190 RYLAND STREET LOSED	NNW 0 - 1/8 (0.105 mi.)	H35	60
SCVTA RYLAND STREET Cleanup Status: COMPLETED - CASE C	UNKNOWN RYLAND ST LOSED	N 1/8 - 1/4 (0.133 mi.)	H56	90
SAN JOSE FIRE STATIO	201 N MARKET ST	E 1/8 - 1/4 (0.135 mi.)	G60	94

Cleanup Status: COMPLETED - CASE CL	OSED			
KEYSTONE COFFEE - BA Cleanup Status: COMPLETED - CASE CL	57 BASSETT ST	NE 1/8 - 1/4 (0.165 mi.)	175	135
	175 W SAINT JOHN ST	SE 1/8 - 1/4 (0.190 mi.)	N81	139
FORMER SHELL SERVICE Cleanup Status: COMPLETED - CASE CL	375 N 1ST ST .OSED	NE 1/8 - 1/4 (0.206 mi.)	P86	147
SJRDA PROPERTY/REGIS Cleanup Status: COMPLETED - CASE CL	320 N 1ST ST .OSED	ENE 1/8 - 1/4 (0.233 mi.)	100	176
RYLAND MEWS Cleanup Status: COMPLETED - CASE CL	420 1ST ST N .OSED	NE 1/8 - 1/4 (0.243 mi.)	Q105	187
252 N 1ST STREET DEV Cleanup Status: OPEN - SITE ASSESSMI	252 N 1ST STREET Ent	E 1/4 - 1/2 (0.271 mi.)	111	197
JF & C INVESTMENTS Cleanup Status: COMPLETED - CASE CL	342 N 2ND ST .OSED	ENE 1/4 - 1/2 (0.292 mi.)	115	204
LINCOLN PROPERTY Cleanup Status: COMPLETED - CASE CL	469 HOWARD ST OSED	WSW 1/4 - 1/2 (0.298 mi.)	118	213
U.S. POSTAL SERVICE Cleanup Status: COMPLETED - CASE CL	101 N 1ST ST .OSED	ESE 1/4 - 1/2 (0.305 mi.)	U121	223
CITY OF SAN JOSE SID Cleanup Status: COMPLETED - CASE CL	333 W. SANTA CLARA S OSED	SSE 1/4 - 1/2 (0.317 mi.)	126	247
BARRY SWENSON BUILDI Cleanup Status: COMPLETED - CASE CL	390 N 2ND ST .OSED	NE 1/4 - 1/2 (0.325 mi.)	128	253
SAN JOSE MERCURY NEW Cleanup Status: COMPLETED - CASE CL	211 W. SANTA CLARA S OSED	SSE 1/4 - 1/2 (0.346 mi.)	W129	257
MANNING PROPERTY Cleanup Status: COMPLETED - CASE CL	35 RIVER ST N .OSED	S 1/4 - 1/2 (0.356 mi.)	X132	266
MANADA TILE Cleanup Status: COMPLETED - CASE CL	517 W SAINT JOHN ST OSED	SSW 1/4 - 1/2 (0.362 mi.)	Y134	270
Cleanup Status: COMPLETED - CASE CL		WSW 1/4 - 1/2 (0.369 mi.)	Z135	273
A C LABEL/BERRYMAN P CUSTOM PAD & PATTERN Cleanup Status: COMPLETED - CASE CL	350 MONTGOMERY 555 ST JOHN ST W OSED	WSW 1/4 - 1/2 (0.372 mi.) SSW 1/4 - 1/2 (0.374 mi.)		293 304
SAN JOSE FOUNDRY Cleanup Status: COMPLETED - CASE CL	525 W SAINT JOHN ST OSED	SSW 1/4 - 1/2 (0.384 mi.)	Y145	309
MONTGOMERY STREET PR Cleanup Status: COMPLETED - CASE CL	341 N MONTGOMERY ST OSED	WSW 1/4 - 1/2 (0.395 mi.)	AA149	330
FIRST UNITARIAN CHUR Cleanup Status: COMPLETED - CASE CL	160 N THIRD ST OSED	E 1/4 - 1/2 (0.401 mi.)	151	374
SAN JOSE ARENA RITCH Cleanup Status: COMPLETED - CASE CL	60 MONTGOTMERY ST N OSED	SSW 1/4 - 1/2 (0.407 mi.)	AB152	377
SCVWD PROPERTY Cleanup Status: COMPLETED - CASE CL	361 SANTA CLARA ST W OSED	S 1/4 - 1/2 (0.408 mi.)	153	380
SAN JOSE ARENA JULIA Cleanup Status: COMPLETED - CASE CL	565 JULIAN .OSED	SW 1/4 - 1/2 (0.411 mi.)	AD156	384
DOWNTOWN TRUCK & TRA	405 SANTA CLARA ST W	S 1/4 - 1/2 (0.422 mi.)	AE158	386

	Cleanup Status: COMPLETED - CASE CL	OSED			
,	SAN JOSE ARENA GEISL Cleanup Status: COMPLETED - CASE CL	80 MONTGOMERY ST N OSED	SSW 1/4 - 1/2 (0.432 mi.)	AC162	407
•	GREYHOUND LINES, INC Cleanup Status: COMPLETED - CASE CL	<i>70 ALMADEN AVE</i> OSED	SE 1/4 - 1/2 (0.451 mi.)	AH166	411
	BANK OF AMERICA WELL Cleanup Status: COMPLETED - CASE CL	521 SANTA CLARA ST W OSED	SSW 1/4 - 1/2 (0.459 mi.)	AE171	417
•	SAN JOSE ARENA HOLEM Cleanup Status: COMPLETED - CASE CL	443 SANTA CLARA ST W OSED	S 1/4 - 1/2 (0.460 mi.)	AE174	421
,	LOOMIS ARMORED, INC. Cleanup Status: COMPLETED - CASE CL	128 E SAINT JOHN ST OSED	E 1/4 - 1/2 (0.473 mi.)	AJ176	425
,	S & W LAND COMPANY Cleanup Status: COMPLETED - CASE CL	454 W SANTA CLARA ST OSED	S 1/4 - 1/2 (0.481 mi.)	AK179	431
	AT&T CALIFORNIA - N1 Cleanup Status: OPEN - VERIFICATION N	95 S ALMADEN AV MONITORING	SSE 1/4 - 1/2 (0.483 mi.)	AH180	434
	DIOCESE OF SAN JOSE Cleanup Status: COMPLETED - CASE CL	80 S MARKET ST OSED	SE 1/4 - 1/2 (0.484 mi.)	181	445
•	CORNERSTONE PROPERTY Cleanup Status: COMPLETED - CASE CL	100 N. FOURTH STREET OSED	E 1/4 - 1/2 (0.486 mi.)	AI183	469
	SAN JOSE ARENA BLOCK	522 W SANTA CLARA ST	SSW 1/4 - 1/2 (0.487 mi.)	AK184	472
	Cleanup Status: COMPLETED - CASE CL	OSED	, ,		
	Cleanup Status: COMPLETED - CASE CL	Address	Direction / Distance	Map ID	Page
-		Address 333 JULIAN 350 W JULIAN ST	Direction / Distance SSW 1/8 - 1/4 (0.155 mi.) S 1/8 - 1/4 (0.211 mi.)	Map ID J70 88	Page 118 153
-	Lower Elevation FMC CORPORATION RIVER STREET PROJECT	Address 333 JULIAN 350 W JULIAN ST OSED 455 COLEMAN AVE	SSW 1/8 - 1/4 (0.155 mi.)	J70 88	118
-	Lower Elevation FMC CORPORATION RIVER STREET PROJECT Cleanup Status: COMPLETED - CASE CLI 1-2-3 POOL SERVICE	Address 333 JULIAN 350 W JULIAN ST OSED 455 COLEMAN AVE OSED 466 VENDOME ST	SSW 1/8 - 1/4 (0.155 mi.) S 1/8 - 1/4 (0.211 mi.)	J70 88 S106	118 153
	Lower Elevation FMC CORPORATION RIVER STREET PROJECT Cleanup Status: COMPLETED - CASE CLI 1-2-3 POOL SERVICE Cleanup Status: COMPLETED - CASE CLI WELLS FARGO ALARM SE	Address 333 JULIAN 350 W JULIAN ST OSED 455 COLEMAN AVE OSED 466 VENDOME ST OSED 150 N AUTUMN ST	SSW 1/8 - 1/4 (0.155 mi.) S 1/8 - 1/4 (0.211 mi.) WNW 1/8 - 1/4 (0.247 mi.)	J70 88 S106	118 153 190
	Lower Elevation FMC CORPORATION RIVER STREET PROJECT Cleanup Status: COMPLETED - CASE CL. 1-2-3 POOL SERVICE Cleanup Status: COMPLETED - CASE CL. WELLS FARGO ALARM SE Cleanup Status: COMPLETED - CASE CL. MILLIGAN NEWS	Address 333 JULIAN 350 W JULIAN ST OSED 455 COLEMAN AVE OSED 466 VENDOME ST OSED 150 N AUTUMN ST OSED 50 E JULIAN ST	SSW 1/8 - 1/4 (0.155 mi.) S 1/8 - 1/4 (0.211 mi.) WNW 1/8 - 1/4 (0.247 mi.) WNW 1/4 - 1/2 (0.280 mi.)	J70 88 S106 S112	118 153 190 200
	Lower Elevation FMC CORPORATION RIVER STREET PROJECT Cleanup Status: COMPLETED - CASE CLI 1-2-3 POOL SERVICE Cleanup Status: COMPLETED - CASE CLI WELLS FARGO ALARM SE Cleanup Status: COMPLETED - CASE CLI MILLIGAN NEWS Cleanup Status: COMPLETED - CASE CLI WAGON WORKS	Address 333 JULIAN 350 W JULIAN ST OSED 455 COLEMAN AVE OSED 466 VENDOME ST OSED 150 N AUTUMN ST OSED 50 E JULIAN ST OSED	SSW 1/8 - 1/4 (0.155 mi.) S 1/8 - 1/4 (0.211 mi.) WNW 1/8 - 1/4 (0.247 mi.) WNW 1/4 - 1/2 (0.280 mi.) SSW 1/4 - 1/2 (0.295 mi.)	J70 88 S106 S112 117	118 153 190 200 209
	Lower Elevation FMC CORPORATION RIVER STREET PROJECT Cleanup Status: COMPLETED - CASE CLI 1-2-3 POOL SERVICE Cleanup Status: COMPLETED - CASE CLI WELLS FARGO ALARM SE Cleanup Status: COMPLETED - CASE CLI MILLIGAN NEWS Cleanup Status: COMPLETED - CASE CLI WAGON WORKS Cleanup Status: COMPLETED - CASE CLI WAGON WORKS Cleanup Status: COMPLETED - CASE CLI SAN JOSE TRANSIT MAL	Address 333 JULIAN 350 W JULIAN ST OSED 455 COLEMAN AVE OSED 466 VENDOME ST OSED 150 N AUTUMN ST OSED 50 E JULIAN ST OSED 50 E JULIAN AVE OSED 483 COLEMAN AVE	SSW 1/8 - 1/4 (0.155 mi.) S 1/8 - 1/4 (0.211 mi.) WNW 1/8 - 1/4 (0.247 mi.) WNW 1/4 - 1/2 (0.280 mi.) SSW 1/4 - 1/2 (0.295 mi.) ENE 1/4 - 1/2 (0.301 mi.)	J70 88 S106 S112 117 T119	118 153 190 200 209 216

CUPA Listings: A listing of sites included in the county's Certified Unified Program Agency database. California's Secretary for Environmental Protection established the unified hazardous materials and hazardous waste regulatory program as required by chapter 6.11 of the California Health and Safety Code. The Unified Program consolidates the administration, permits, inspections, and enforcement activities.

A review of the CUPA Listings list, as provided by EDR, has revealed that there are 27 CUPA Listings sites within approximately 0.25 miles of the target property.

Equal/Higher Elevation	Address	Direction / Distance	Map ID	Page
C & H AUTOBODY & REP Database: CUPA SANTA CLARA, Date of	185 W JULIAN STREET of Government Version: 08/20/2020	ESE 0 - 1/8 (0.025 mi.)	B13	22
VERIZON WIRELESS: MA Database: CUPA SANTA CLARA, Date of	255 W JULIAN ST of Government Version: 08/20/2020	SSE 0 - 1/8 (0.031 mi.)	C16	26
A-CALL CARPET CLEANE Database: CUPA SANTA CLARA, Date of	153 W JULIAN ST of Government Version: 08/20/2020	E 0 - 1/8 (0.049 mi.)	B18	27
CITY HEIGHTS @ PELLI Database: CUPA SANTA CLARA, Date of	175 W ST JAMES ST of Government Version: 08/20/2020	SE 0 - 1/8 (0.104 mi.) O	F32	53
CITY OF SAN JOSE - F Database: CUPA SANTA CLARA, Date of	255 N MARKET ST of Government Version: 08/20/2020	E 0 - 1/8 (0.105 mi.) O	G34	56
YES WELDING Database: CUPA SANTA CLARA, Date of	183 RYLAND ST C of Government Version: 08/20/2020	NNW 1/8 - 1/4 (0.130 mi.)	H49	82
SAN JOSE IMPORTS Database: CUPA SANTA CLARA, Date of	183 RYLAND ST C of Government Version: 08/20/2020	NNW 1/8 - 1/4 (0.130 mi.)	H50	85
AA FORKLIFT SERVICE Database: CUPA SANTA CLARA, Date of	183 RYLAND ST D of Government Version: 08/20/2020	NNW 1/8 - 1/4 (0.130 mi.)	H51	86
TUC'S AUTO BODY & PA Database: CUPA SANTA CLARA, Date of	183 RYLAND ST A of Government Version: 08/20/2020	NNW 1/8 - 1/4 (0.130 mi.)	H52	86
TUC'S AUTO BODY & PA Database: CUPA SANTA CLARA, Date of	183 RYLAND ST A of Government Version: 08/20/2020	NNW 1/8 - 1/4 (0.130 mi.)	H53	87
BRIAN'S WELDING Database: CUPA SANTA CLARA, Date of	197 RYLAND ST of Government Version: 08/20/2020	NNW 1/8 - 1/4 (0.132 mi.)	H55	89
MISSION CITY FUMIGAT Database: CUPA SANTA CLARA, Date of	211 RYLAND ST of Government Version: 08/20/2020	NW 1/8 - 1/4 (0.135 mi.)	H57	93
B & B CONCRETE CONST Database: CUPA SANTA CLARA, Date of	211 RYLAND ST of Government Version: 08/20/2020	NW 1/8 - 1/4 (0.135 mi.) 0	H58	93
RYLAND CUSTOM WELDIN Database: CUPA SANTA CLARA, Date of	211 RYLAND ST of Government Version: 08/20/2020	NW 1/8 - 1/4 (0.135 mi.) 0	H59	94
TERRAINE COURTHOUSE, Database: CUPA SANTA CLARA, Date of	115 TERRAINE ST of Government Version: 08/20/2020	SSE 1/8 - 1/4 (0.169 mi.)	K76	136
XXX JCC AOC-TERRAINE Database: CUPA SANTA CLARA, Date of	115 TERRAINE ST of Government Version: 08/20/2020	SSE 1/8 - 1/4 (0.169 mi.)	K77	136
VILLA TORINO Database: CUPA SANTA CLARA, Date of	29 W JULIAN ST of Government Version: 08/20/2020	ENE 1/8 - 1/4 (0.175 mi.)	L79	137
BAY AREA FLUID DYNAM Database: CUPA SANTA CLARA, Date of	111 N MARKET ST STE of Government Version: 08/20/2020	ESE 1/8 - 1/4 (0.189 mi.)	M80	137
111 MARKET SQUARE Database: CUPA SANTA CLARA, Date of	111 W ST JOHN ST STE of Government Version: 08/20/2020	SE 1/8 - 1/4 (0.205 mi.)	M85	146
CITY OF SJ-ROTARY RY Database: CUPA SANTA CLARA, Date of	421 N 1ST ST of Government Version: 08/20/2020	NE 1/8 - 1/4 (0.225 mi.) 0	Q93	161
SMITH & MCKAY PRINTI Database: CUPA SANTA CLARA, Date of	96 N ALMADEN BL of Government Version: 08/20/2020	S 1/8 - 1/4 (0.228 mi.)	94	161

Equal/Higher Elevation	Address	Direction / Distance	Map ID	Page
ROSICRUCIAN PRESS LT Database: CUPA SANTA CLARA, Da	76 NOTRE DAME AV te of Government Version: 08/20/20	SSE 1/8 - 1/4 (0.228 mi.)	R96	168
NEW SANTA CLARA FAMI Database: CUPA SANTA CLARA, Da	201 N 1ST ST BLDG 43 te of Government Version: 08/20/20	E 1/8 - 1/4 (0.231 mi.) 020	O99	175
PALMER COLLEGE OF CH Database: CUPA SANTA CLARA, Da	380 N 1ST ST te of Government Version: 08/20/20	NE 1/8 - 1/4 (0.239 mi.) 020	P104	186
Lower Elevation	Address	Direction / Distance	Map ID	Page
Lower Elevation PG&E-SAN JOSE B SUBS Database: CUPA SANTA CLARA, Database	301 SANTA TERESA ST	NW 1/8 - 1/4 (0.143 mi.)	<u>Map I</u> D 67	Page 103
PG&E-SAN JOSE B SUBS	301 SANTA TERESA ST te of Government Version: 08/20/20 333 JULIAN ST	NW 1/8 - 1/4 (0.143 mi.) 020 SSW 1/8 - 1/4 (0.155 mi.)	67	

HAZNET: The data is extracted from the copies of hazardous waste manifests received each year by the DTSC. The annual volume of manifests is typically 700,000-1,000,000 annually, representing approximately 350,000-500,000 shipments. Data from non-California manifests & continuation sheets are not included at the present time. Data are from the manifests submitted without correction, and therefore many contain some invalid values for data elements such as generator ID, TSD ID, waste category, & disposal method. The source is the Department of Toxic Substance Control is the agency. This database begins with calendar year 1993.

A review of the HAZNET list, as provided by EDR, and dated 12/31/2019 has revealed that there is 1 HAZNET site within approximately 0.001 miles of the target property.

Lower Elevation	Address	Direction / Distance	Map ID	Page
NORTH SAN PEDRO APAR	201 BASSETT STREET	0 - 1/8 (0.000 mi.)	A10	17
GEPAID: CAC003003866				

HIST CORTESE: The sites for the list are designated by the State Water Resource Control Board [LUST], the Integrated Waste Board [SWF/LS], and the Department of Toxic Substances Control [CALSITES]. This listing is no longer updated by the state agency.

A review of the HIST CORTESE list, as provided by EDR, and dated 04/01/2001 has revealed that there are 40 HIST CORTESE sites within approximately 0.5 miles of the target property.

Equal/Higher Elevation	Address	Direction / Distance	Map ID	Page
SCR-BRANDENBURG FAMI Reg ld: 2 438194N01	153 JULIAN	E 0 - 1/8 (0.049 mi.)	B21	34
SAN JOSE FIRE STATIO Reg ld: 43-1671	201 MARKET	E 1/8 - 1/4 (0.135 mi.)	G62	95
KEYSTONE COFFEE - BA Reg ld: 43-1653	57 BASSETT ST	NE 1/8 - 1/4 (0.165 mi.)	174	133
SHELL Reg ld: 43-2131	375 1ST	NE 1/8 - 1/4 (0.216 mi.)	P91	160
RYLAND MEWS	420 1ST ST N	NE 1/8 - 1/4 (0.243 mi.)	Q105	187

	Reg Id: 43-1440				
,	SAN JOSE TRANSIT MAL Reg Id: 43-0423	50 JULIAN	ENE 1/4 - 1/2 (0.286 mi.)	T114	204
1	LINCOLN PROPERTY Reg ld: 43-1705	469 HOWARD ST	WSW 1/4 - 1/2 (0.298 mi.)	118	213
	JF & C INVESTMENTS Reg Id: 43-0748	324 2ND	ENE 1/4 - 1/2 (0.306 mi.)	T122	226
-	THOMAS FALLON HOUSE Reg Id: 43-1666	175 JOHN ST	ESE 1/4 - 1/2 (0.309 mi.)	U125	247
l	US POSTAL SERVICE Reg Id: 43-1585	101 1ST	ESE 1/4 - 1/2 (0.321 mi.)	U127	253
,	SAN JOSE MERCURY NEW Reg Id: 43-2227	211 SANTA CLARA	SSE 1/4 - 1/2 (0.350 mi.)	W130	265
ı	MANNING PROPERTY Reg ld: 43-0854	35 RIVER ST N	S 1/4 - 1/2 (0.356 mi.)	X132	266
ı	MANADA TILE Reg Id: 43-0853	517 JOHN ST	SSW 1/4 - 1/2 (0.361 mi.)	Y133	270
(GRUTHFIELD PROPERTY Reg ld: 43-2267	370 N MONTGOMERY	WSW 1/4 - 1/2 (0.369 mi.)	Z135	273
4	A C LABEL/BERRYMAN P Reg Id: 2 438235N01	350 MONTGOMERY	WSW 1/4 - 1/2 (0.372 mi.)	Z138	293
,	S & W LAND COMPANY Reg Id: 43-2331	448 & 54 SANTA CLARA	SE 1/4 - 1/2 (0.383 mi.)	144	309
1	MONTGOMERY ST PROPER	341 MONTGOMERY ST	WSW 1/4 - 1/2 (0.395 mi.)	AA148	325
	Reg Id: 43-1441				
,	Reg ld: 43-1441 SCVWD PROPERTY Reg ld: 43-1712	361 SANTA CLARA ST W	S 1/4 - 1/2 (0.408 mi.)	153	380
	SCVWD PROPERTY	361 SANTA CLARA ST W 525 JOHN ST	S 1/4 - 1/2 (0.408 mi.) SSW 1/4 - 1/2 (0.409 mi.)	153 AC155	380 384
,	SCVWD PROPERTY Reg Id: 43-1712 SAN JOSE FOUNDRY		, ,		
,	SCVWD PROPERTY Reg Id: 43-1712 SAN JOSE FOUNDRY Reg Id: 43-1189 SAN JOSE ARENA JULIA	525 JOHN ST	SSW 1/4 - 1/2 (0.409 mi.)	AC155	384
	Reg Id: 43-1712 SAN JOSE FOUNDRY Reg Id: 43-1189 SAN JOSE ARENA JULIA Reg Id: 43-2213 DOWNTOWN TRUCK & TRA	525 JOHN ST 565 JULIAN	SSW 1/4 - 1/2 (0.409 mi.) SW 1/4 - 1/2 (0.411 mi.)	AC155 AD156	384 384
	Reg Id: 43-1712 SAN JOSE FOUNDRY Reg Id: 43-1189 SAN JOSE ARENA JULIA Reg Id: 43-2213 DOWNTOWN TRUCK & TRA Reg Id: 43-0484 SAN JOSE ARENA	525 JOHN ST 565 JULIAN 405 SANTA CLARA ST W	SSW 1/4 - 1/2 (0.409 mi.) SW 1/4 - 1/2 (0.411 mi.) S 1/4 - 1/2 (0.422 mi.)	AC155 AD156 AE158	384 384 386
	REGIDENTY Reg Id: 43-1712 SAN JOSE FOUNDRY Reg Id: 43-1189 SAN JOSE ARENA JULIA Reg Id: 43-2213 DOWNTOWN TRUCK & TRA Reg Id: 43-0484 SAN JOSE ARENA Reg Id: 43-2271 GREYHOUND LINE INC	525 JOHN ST 565 JULIAN 405 SANTA CLARA ST W 555 SAINT JOHN ST W	SSW 1/4 - 1/2 (0.409 mi.) SW 1/4 - 1/2 (0.411 mi.) S 1/4 - 1/2 (0.422 mi.) SW 1/4 - 1/2 (0.429 mi.)	AC155 AD156 AE158 AF159	384 384 386 390
	Reg Id: 43-1712 SAN JOSE FOUNDRY Reg Id: 43-1189 SAN JOSE ARENA JULIA Reg Id: 43-2213 DOWNTOWN TRUCK & TRA Reg Id: 43-0484 SAN JOSE ARENA Reg Id: 43-2271 GREYHOUND LINE INC Reg Id: 43-0665 SJ REDEVELOPMENT AGE	525 JOHN ST 565 JULIAN 405 SANTA CLARA ST W 555 SAINT JOHN ST W 70 ALMADEN	SSW 1/4 - 1/2 (0.409 mi.) SW 1/4 - 1/2 (0.411 mi.) S 1/4 - 1/2 (0.422 mi.) SW 1/4 - 1/2 (0.429 mi.) SE 1/4 - 1/2 (0.451 mi.)	AC155 AD156 AE158 AF159 AH167	384 384 386 390 413
	Reg Id: 43-1712 SAN JOSE FOUNDRY Reg Id: 43-1189 SAN JOSE ARENA JULIA Reg Id: 43-2213 DOWNTOWN TRUCK & TRA Reg Id: 43-0484 SAN JOSE ARENA Reg Id: 43-2271 GREYHOUND LINE INC Reg Id: 43-0665 SJ REDEVELOPMENT AGE Reg Id: 43-0721 LOOMIS ARMORED INC	525 JOHN ST 565 JULIAN 405 SANTA CLARA ST W 555 SAINT JOHN ST W 70 ALMADEN 151 4TH	SSW 1/4 - 1/2 (0.409 mi.) SW 1/4 - 1/2 (0.411 mi.) S 1/4 - 1/2 (0.422 mi.) SW 1/4 - 1/2 (0.429 mi.) SE 1/4 - 1/2 (0.451 mi.) E 1/4 - 1/2 (0.454 mi.)	AC155 AD156 AE158 AF159 AH167 Al168	384 386 390 413 415
	Reg Id: 43-1712 SAN JOSE FOUNDRY Reg Id: 43-1189 SAN JOSE ARENA JULIA Reg Id: 43-2213 DOWNTOWN TRUCK & TRA Reg Id: 43-0484 SAN JOSE ARENA Reg Id: 43-2271 GREYHOUND LINE INC Reg Id: 43-0665 SJ REDEVELOPMENT AGE Reg Id: 43-0721 LOOMIS ARMORED INC Reg Id: 43-0828 BANK OF AMERICA WELL	525 JOHN ST 565 JULIAN 405 SANTA CLARA ST W 555 SAINT JOHN ST W 70 ALMADEN 151 4TH 128 JOHN ST	SSW 1/4 - 1/2 (0.409 mi.) SW 1/4 - 1/2 (0.411 mi.) S 1/4 - 1/2 (0.422 mi.) SW 1/4 - 1/2 (0.429 mi.) SE 1/4 - 1/2 (0.451 mi.) E 1/4 - 1/2 (0.454 mi.) E 1/4 - 1/2 (0.458 mi.)	AC155 AD156 AE158 AF159 AH167 Al168 AJ169	384 386 390 413 415 416

Reg Id: 43-0470				
SAN JOSE ARENA BLOCK Reg ld: 43-0154	522 SANTA CLARA	SSW 1/4 - 1/2 (0.487 mi.)	AK185	478
AT&T SAN JOSE 02 Reg ld: 43-1698	95 ALMADEN AVE	SSE 1/4 - 1/2 (0.492 mi.)	AH187	479
KOSICH CONSTRUCTION Reg ld: 43-0163	561 SANTA CLARA	SSW 1/4 - 1/2 (0.492 mi.)	AK188	490
Lower Elevation	Address	Direction / Distance	Map ID	Page
FMC CORPORATION Reg ld: 2 438311N01	333 JULIAN	SSW 1/8 - 1/4 (0.155 mi.)	J70	118
1-2-3 POOL SERVICE Reg ld: 43-2013	455 COLEMAN AVE	WNW 1/8 - 1/4 (0.247 mi.)	S106	190
WELLS FARGO ALARM SE Reg ld: 43-1628	466 VENDOME ST	WNW 1/4 - 1/2 (0.280 mi.)	S112	200
MILLIGAN NEWS Reg ld: 43-0896	150 N AUTUMN ST	SSW 1/4 - 1/2 (0.295 mi.)	117	209
WAGON WORKS Reg ld: 43-1617	50 E JULIAN ST	ENE 1/4 - 1/2 (0.301 mi.)	T119	216
MR AIR SWEEPERS Reg ld: 43-1017	483 COLEMAN AVE	WNW 1/4 - 1/2 (0.307 mi.)	V123	227
SAN JOSE SIDEWALK CI Reg ld: 43-2174	333 SANTA CLARA	S 1/4 - 1/2 (0.409 mi.)	154	383
MILITARY FAMILY HOUS Reg ld: 2738	400 SANTA CLARA	S 1/4 - 1/2 (0.462 mi.)	AE175	424
HARDCASTLE AUTOTHON Reg ld: 43-0677	590 COLEMAN AVE	WNW 1/4 - 1/2 (0.484 mi.)	182	450

HWP: Detailed information on permitted hazardous waste facilities and corrective action ("cleanups") tracked in EnviroStor.

A review of the HWP list, as provided by EDR, and dated 08/17/2020 has revealed that there are 3 HWP sites within approximately 1 mile of the target property.

Equal/Higher Elevation	Address	Direction / Distance	Map ID	Page
IONIZATION RESEARCH EPA Id: CAL000082530 Cleanup Status: CLOSED	820 PARK AVE	SSW 1/2 - 1 (0.984 mi.)	AP211	654
Lower Elevation	Address	Direction / Distance	Map ID	Page
SAFE-WAY CHEMICAL CO EPA Id: CAD042345884 Cleanup Status: CLOSED	664 STOCKTON AVE	W 1/2 - 1 (0.751 mi.)	195	506
CONTINENTAL CAN CORP EPA Id: CAT000624643 Cleanup Status: PROTECTIVE FILER	357 E TAYLOR ST	NNE 1/2 - 1 (0.959 mi.)	AO206	572

Notify 65: Listings of all Proposition 65 incidents reported to counties by the State Water Resources Control Board and the Regional Water Quality Control Board. This database is no longer updated by the reporting agency.

A review of the Notify 65 list, as provided by EDR, and dated 12/07/2020 has revealed that there are 3 Notify 65 sites within approximately 1 mile of the target property.

Equal/Higher Elevation	Address	Direction / Distance	Map ID	Page
SEVEN ELEVEN #17496E	452 E SANTA CLARA ST	E 1/2 - 1 (0.929 mi.)	204	553
Lower Elevation	Address	Direction / Distance	Map ID	Page
UNKNOWN	35 NORTH RIVER STREE	S 1/4 - 1/2 (0.377 mi.)	X143	308

HAZMAT: San Jose Hazmat Facilities.

A review of the HAZMAT list, as provided by EDR, has revealed that there are 12 HAZMAT sites within approximately 0.25 miles of the target property.

Equal/Higher Elevation	Address	Direction / Distance	Map ID	Page
VERIZON WIRELESS MAR Database: SAN JOSE HAZMAT, Date File Num: 408494	255 W JULIAN ST ROOF of Government Version: 07/30/2020	SSE 0 - 1/8 (0.031 mi.)	C15	25
CITY HEIGHTS@PELLIER Database: SAN JOSE HAZMAT, Date File Num: 411341	175 W ST JAMES ST HI of Government Version: 07/30/2020	SE 0 - 1/8 (0.104 mi.)	F33	56
SERRA TILE CO INC Database: SAN JOSE HAZMAT, Date File Num: 405418 File Num: 411038 File Num: 406604	183 RYLAND AV B of Government Version: 07/30/2020	NNW 0 - 1/8 (0.124 mi.)	H43	74
CSJ FIRE STATION #1 Database: SAN JOSE HAZMAT, Date File Num: 408640	225 N MARKET ST of Government Version: 07/30/2020	E 1/8 - 1/4 (0.130 mi.)	G48	80
BRIAN'S WELDING Database: SAN JOSE HAZMAT, Date File Num: 405497	197 RYLAND ST of Government Version: 07/30/2020	NNW 1/8 - 1/4 (0.132 mi.)	H55	89
MISSION CITY FUMIGAT Database: SAN JOSE HAZMAT, Date File Num: 409929 File Num: 404610	211 RYLAND ST of Government Version: 07/30/2020	NW 1/8 - 1/4 (0.135 mi.)	H57	93
VILLA TORINO APT POO Database: SAN JOSE HAZMAT, Date File Num: 10337	29 W JULIAN ST of Government Version: 07/30/2020	ENE 1/8 - 1/4 (0.175 mi.)	L78	137
111 MARKET SQUARE Database: SAN JOSE HAZMAT, Date File Num: 403151	111 W ST JOHN ST STE of Government Version: 07/30/2020	SE 1/8 - 1/4 (0.205 mi.)	M85	146
CSJ RYLAND SWIMMING Database: SAN JOSE HAZMAT, Date File Num: 402470	421 N 1ST ST of Government Version: 07/30/2020	NE 1/8 - 1/4 (0.225 mi.)	Q92	160
DREAM DETAILING Database: SAN JOSE HAZMAT, Date	360 N 1ST ST of Government Version: 07/30/2020	NE 1/8 - 1/4 (0.237 mi.)	P102	183

File Num: 408311

Lower Elevation	Address	Direction / Distance	Map ID	Page
PG&E-SAN JOSE B SUBS Database: SAN JOSE HAZMAT, Date File Num: 412033	301 SANTA TERESA ST of Government Version: 07/30/2020	NW 1/8 - 1/4 (0.143 mi.)	67	103
T-MOBILE WEST CORP S Database: SAN JOSE HAZMAT, Date File Num: 604111	451 COLEMAN AV CELL of Government Version: 07/30/2020	WNW 1/8 - 1/4 (0.212 mi.)	89	157

CIWQS: The California Integrated Water Quality System (CIWQS) is a computer system used by the State and Regional Water Quality Control Boards to track information about places of environmental interest, manage permits and other orders, track inspections, and manage violations and enforcement activities.

A review of the CIWQS list, as provided by EDR, and dated 08/31/2020 has revealed that there is 1 CIWQS site within approximately 0.001 miles of the target property.

Lower Elevation	Address	Direction / Distance	Map ID	Page
NORTH SAN PEDRO APAR	201 BASSETT STREET	0 - 1/8 (0.000 mi.)	A10	17

CERS: The CalEPA Regulated Site Portal database combines data about environmentally regulated sites and facilities in California into a single database. It combines data from a variety of state and federal databases, and provides an overview of regulated activities across the spectrum of environmental programs for any given location in California. These activities include hazardous materials and waste, state and federal cleanups, impacted ground and surface waters, and toxic materials

A review of the CERS list, as provided by EDR, and dated 07/20/2020 has revealed that there is 1 CERS site within approximately 0.001 miles of the target property.

Lower Elevation	Address	Direction / Distance	Map ID	Page
NORTH SAN PEDRO APAR	201 BASSETT ST	0 - 1/8 (0.000 mi.)	A9	17

EDR HIGH RISK HISTORICAL RECORDS

EDR Exclusive Records

EDR MGP: The EDR Proprietary Manufactured Gas Plant Database includes records of coal gas plants (manufactured gas plants) compiled by EDR's researchers. Manufactured gas sites were used in the United States from the 1800's to 1950's to produce a gas that could be distributed and used as fuel. These plants used whale oil, rosin, coal, or a mixture of coal, oil, and water that also produced a significant amount of waste. Many of the byproducts of the gas production, such as coal tar (oily waste containing volatile and non-volatile chemicals), sludges, oils and other compounds are potentially hazardous to human health and the environment. The byproduct from this process was frequently disposed of directly at the plant site and can remain or spread slowly, serving as a continuous source of soil and groundwater contamination.

A review of the EDR MGP list, as provided by EDR, has revealed that there are 2 EDR MGP sites within

approximately 1 mile of the target property.

Equal/Higher Elevation	Address	Direction / Distance	Map ID	Page
GARDEN CITY GAS WORK	W. ST JOHN AND MONTG	SSW 1/4 - 1/2 (0.442 mi.)	AC164	411
SAN JOSE GAS WORKS	E. SAN FERNANDO AND	ESE 1/2 - 1 (0.651 mi.)	AL191	497

EDR Hist Auto: EDR has searched selected national collections of business directories and has collected listings of potential gas station/filling station/service station sites that were available to EDR researchers. EDR's review was limited to those categories of sources that might, in EDR's opinion, include gas station/filling station/service station establishments. The categories reviewed included, but were not limited to gas, gas station, gasoline station, filling station, auto, automobile repair, auto service station, service station, etc. This database falls within a category of information EDR classifies as "High Risk Historical Records", or HRHR. EDR's HRHR effort presents unique and sometimes proprietary data about past sites and operations that typically create environmental concerns, but may not show up in current government records searches.

A review of the EDR Hist Auto list, as provided by EDR, has revealed that there are 10 EDR Hist Auto sites within approximately 0.125 miles of the target property.

Equal/Higher Elevation	Address	Direction / Distance	Map ID	Page
R P M AUTOMOTIVE REP	221 W JULIAN ST	ESE 0 - 1/8 (0.025 mi.)	B12	22
ESTENSEN MOTOR SERVI	160 W JULIAN ST	ESE 0 - 1/8 (0.054 mi.)	B23	45
FOSTER JOHN	162 W JULIAN ST	E 0 - 1/8 (0.055 mi.)	B26	46
BOSSHARDT H C	299 N SAN PEDRO ST	E 0 - 1/8 (0.070 mi.)	B29	49
DE SANTIAGO LAWRENCE	149 W JULIAN ST	E 0 - 1/8 (0.084 mi.)	E31	53
PEERLESS STAGES GARA	296 W ST JAMES ST	SSE 0 - 1/8 (0.119 mi.)	40	73
BROUSE G C	299 N MARKET ST	E 0 - 1/8 (0.120 mi.)	E41	74
BROUSE S ASSOCIATED	295 N MARKET ST	E 0 - 1/8 (0.120 mi.)	E42	74
ROSENTHAL MAX	395 N MARKET ST	NE 0 - 1/8 (0.125 mi.)	144	75
HENRY J J	93 W JULIAN ST	ENE 0 - 1/8 (0.125 mi.)	E45	75

EXECUTIVE SUMMARY

Due to poor or inadequate address information, the following sites were not mapped. Count: 6 records.

 Site Name
 Database(s)

 CDL
 CDL

 CDL
 CDL

 CDL
 CDL

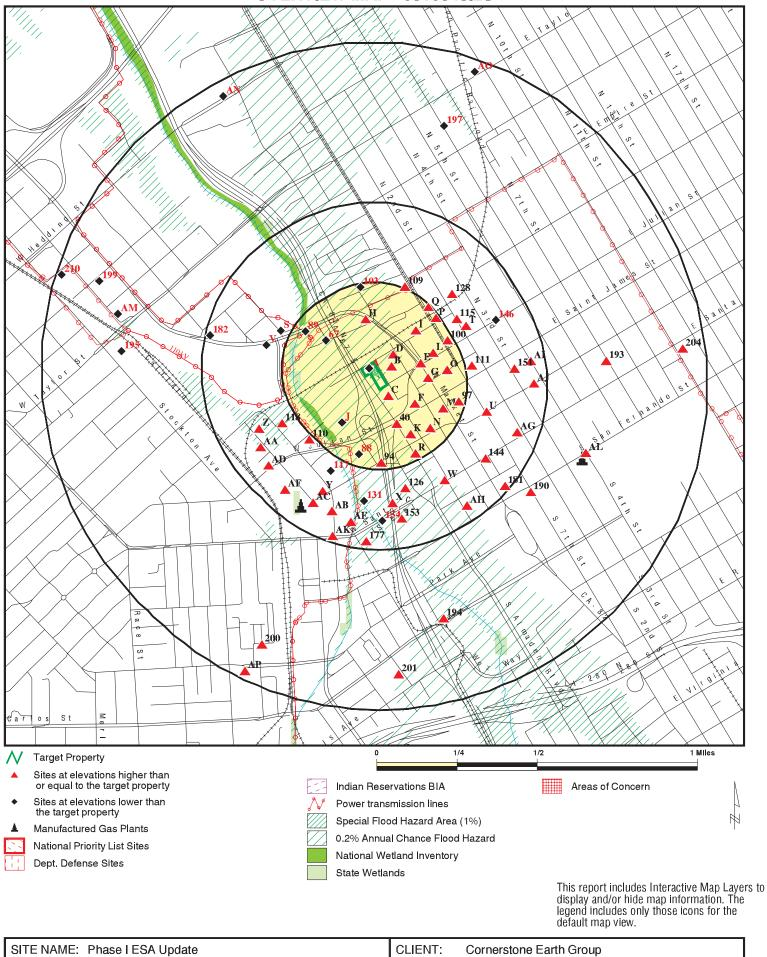
 CDL
 CDL

 CDL
 CDL

 SEMS-ARCHIVE
 SCVTA - RYLAND STREET PROPERTY
 LUST

 GUADALUPE RIVER-3A PHASE I
 FINDS

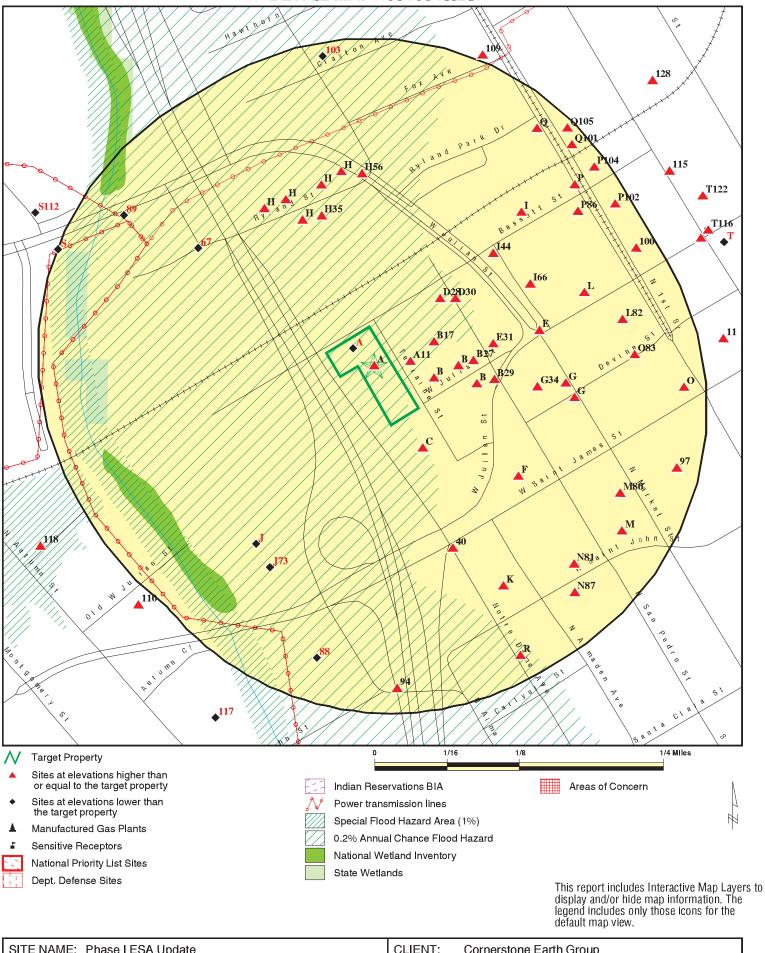
OVERVIEW MAP - 6316349.2S



ADDRESS: 201, 217 & 235 West Julian Street CONTACT: Stason Foster INQUIRY #: 6316349.2s

San Jose CA 95110 LAT/LONG: 37.339439 / 121.897961 INQUIRY #: 6316349.2s DATE: December 30, 2020 9:05 am

DETAIL MAP - 6316349.2S



SITE NAME: Phase I ESA Update
ADDRESS: 201, 217 & 235 West Julian Street San Jose CA 95110

CLIENT: Cornerstone Earth Group CONTACT: Stason Foster INQUIRY #: 6316349.2s

LAT/LONG: 37.339439 / 121.897961

INQUIRY #: 6316349.2s DATE: December 30, 2020 9:06 am

Database	Search Distance (Miles)	Target Property	< 1/8	1/8 - 1/4	1/4 - 1/2	1/2 - 1	> 1	Total Plotted
STANDARD ENVIRONMENT	TAL RECORDS							
Federal NPL site list								
NPL Proposed NPL NPL LIENS	1.000 1.000 1.000		0 0 0	0 0 0	0 0 0	0 0 0	NR NR NR	0 0 0
Federal Delisted NPL sit	e list							
Delisted NPL	1.000		0	0	0	0	NR	0
Federal CERCLIS list								
FEDERAL FACILITY SEMS	0.500 0.500		0 0	0 0	0 0	NR NR	NR NR	0 0
Federal CERCLIS NFRA	P site list							
SEMS-ARCHIVE	0.500	1	1	1	1	NR	NR	4
Federal RCRA CORRAC	TS facilities li	st						
CORRACTS	1.000		0	0	0	1	NR	1
Federal RCRA non-COR	RACTS TSD f	acilities list						
RCRA-TSDF	0.500		0	0	0	NR	NR	0
Federal RCRA generator	rs list							
RCRA-LQG RCRA-SQG RCRA-VSQG	0.250 0.250 0.250		1 2 0	0 2 0	NR NR NR	NR NR NR	NR NR NR	1 4 0
Federal institutional controls / engineering controls registries								
LUCIS US ENG CONTROLS US INST CONTROLS	0.500 0.500 0.500		0 0 0	0 0 0	0 0 0	NR NR NR	NR NR NR	0 0 0
Federal ERNS list								
ERNS	0.001		0	NR	NR	NR	NR	0
State- and tribal - equiva	lent NPL							
RESPONSE	1.000		0	0	1	1	NR	2
State- and tribal - equiva	lent CERCLIS	3						
ENVIROSTOR	1.000		0	1	3	15	NR	19
State and tribal landfill and/or solid waste disposal site lists								
SWF/LF	0.500		0	0	0	NR	NR	0
State and tribal leaking	storage tank l	ists						
LUST	0.500		7	11	49	NR	NR	67

Database	Search Distance (Miles)	Target Property	< 1/8	1/8 - 1/4	1/4 - 1/2	1/2 - 1	> 1	Total Plotted	
INDIAN LUST CPS-SLIC HIST LUST	0.500 0.500 0.500	1	0 3 2	0 6 8	0 11 32	NR NR NR	NR NR NR	0 21 42	
State and tribal registere	d storage tai	nk lists							
FEMA UST UST AST INDIAN UST	0.250 0.250 0.250 0.250		0 0 0 0	0 0 0 0	NR NR NR NR	NR NR NR NR	NR NR NR NR	0 0 0	
State and tribal voluntary	/ cleanup sit	es							
INDIAN VCP VCP	0.500 0.500		0 0	0 0	0 0	NR NR	NR NR	0 0	
State and tribal Brownfie	lds sites								
BROWNFIELDS	0.500	1	1	0	0	NR	NR	2	
ADDITIONAL ENVIRONMENTAL RECORDS									
Local Brownfield lists									
US BROWNFIELDS	0.500		0	0	0	NR	NR	0	
Local Lists of Landfill / Solid Waste Disposal Sites									
WMUDS/SWAT SWRCY HAULERS INDIAN ODI DEBRIS REGION 9 ODI IHS OPEN DUMPS	0.500 0.500 0.001 0.500 0.500 0.500 0.500		0 0 0 0 0 0	0 0 NR 0 0 0	0 0 NR 0 0 0	NR NR NR NR NR NR	NR NR NR NR NR NR	0 0 0 0 0 0	
Local Lists of Hazardous waste / Contaminated Sites									
US HIST CDL HIST Cal-Sites SCH CDL Toxic Pits CERS HAZ WASTE US CDL PFAS	0.001 1.000 0.250 0.001 1.000 0.250 0.001 0.500		0 0 0 0 0 0	NR 0 0 NR 0 1 NR	NR 1 NR NR 0 NR NR	NR 2 NR NR 0 NR NR NR	NR NR NR NR NR NR	0 3 0 0 0 1 0	
Local Lists of Registered Storage Tanks									
SWEEPS UST HIST UST CA FID UST CERS TANKS	0.250 0.250 0.250 0.250		0 1 0 0	1 3 1 1	NR NR NR NR	NR NR NR NR	NR NR NR NR	1 4 1 1	
Local Land Records									
LIENS	0.001		0	NR	NR	NR	NR	0	

Database	Search Distance (Miles)	Target Property	< 1/8	1/8 - 1/4	1/4 - 1/2	1/2 - 1	> 1	Total Plotted
LIENS 2 DEED	0.001 0.500		0	NR 2	NR 4	NR NR	NR NR	0 6
Records of Emergency I	Release Repo	orts						
HMIRS CHMIRS LDS MCS SPILLS 90	0.001 0.001 0.001 0.001 0.001		0 0 0 0	NR NR NR NR NR	NR NR NR NR NR	NR NR NR NR NR	NR NR NR NR NR	0 0 0 0
Other Ascertainable Rec	cords							
RCRA NonGen / NLR FUDS DOD SCRD DRYCLEANERS US FIN ASSUR EPA WATCH LIST 2020 COR ACTION TSCA TRIS SSTS ROD RMP RAATS PRP PADS ICIS FTTS MLTS COAL ASH DOE COAL ASH EPA PCB TRANSFORMER RADINFO HIST FTTS DOT OPS CONSENT INDIAN RESERV FUSRAP UMTRA LEAD SMELTERS US AIRS US MINES ABANDONED MINES FINDS ECHO DOCKET HWC	0.250 1.000 1.000 0.500 0.001	2	3 0 0 0 0 0 0 0 0 0 0 0 0 0 0 0 0 0 0 0	9 0 0 0 RR 0 RRR 0 RR RR RR RR RR O RR RR 0 0 0 0	NOOORRRRRRORRRRRRRRRRRORRROOOORRRRRRRRR	NR	NR NR R R R R R R R R R R R R R R R R R	13 0 0 0 0 0 0 0 0 0 0 0 0 0 0 0 0 0 0 0
DOCKET HWC UXO FUELS PROGRAM CA BOND EXP. PLAN Cortese CUPA Listings	0.001 1.000 0.250 1.000 0.500 0.250		0 0 0 0 6 5	NR 0 0 0 10 22	NR 0 NR 0 35 NR	NR 0 NR 0 NR NR	NR NR NR NR NR NR	0 0 0 0 51 27

Database	Search Distance (Miles)	Target Property	< 1/8	1/8 - 1/4	1/4 - 1/2	1/2 - 1	> 1	Total Plotted
DRYCLEANERS EMI ENF Financial Assurance HAZNET ICE HIST CORTESE HWP HWT MINES MWMP NPDES PEST LIC PROC Notify 65 HAZMAT UIC UIC GEO WASTEWATER PITS WDS WIP MILITARY PRIV SITES PROJECT WDR CIWQS CERS NON-CASE INFO OTHER OIL GAS PROD WATER PONDS SAMPLING POINT WELL STIM PROJ	0.250 0.001 0.001 0.001 0.001 0.001 0.500 1.000 0.250 0.250 0.001 0.001 0.500 1.000 0.250 0.001 0.001 0.250 0.001 0.001 0.001 0.001 0.001 0.001 0.001	1	0 0 0 0 1 0 1 0 0 0 0 0 0 0 0 0 0 0 0 0	0 R R R R R 6 0 0 0 0 R R 0 0 9 R R 0 R 0 R N N N N N N N N N N N N N N	NR N	NR NR NR 3 R RR R R R 2 R R R R R R R R R R R R	R R R R R R R R R R R R R R R R R R R	0 0 0 0 2 0 40 3 0 0 0 0 0 0 0 0 0 0 0 0 0 0 0 0
MINES MRDS HWTS	0.001 TP	1	0 NR	NR NR	NR NR	NR NR	NR NR	0 1
EDR HIGH RISK HISTORICAL RECORDS								
EDR Exclusive Records								
EDR MGP EDR Hist Auto EDR Hist Cleaner	1.000 0.125 0.125	1	0 10 0	0 NR NR	1 NR NR	1 NR NR	NR NR NR	2 11 0
EDR RECOVERED GOVERNMENT ARCHIVES								
Exclusive Recovered Govt. Archives								
RGA LF RGA LUST	0.001 0.001		0	NR NR	NR NR	NR NR	NR NR	0 0
- Totals		11	49	94	172	25	0	351

< 1/8

Search

Distance (Miles)

Target Property

1/8 - 1/4

1/4 - 1/2

1/2 - 1 > 1

Total Plotted

NOTES:

Database

TP = Target Property

NR = Not Requested at this Search Distance

Sites may be listed in more than one database

Direction Distance

EDR ID Number Elevation Site **EPA ID Number** Database(s)

Α1 NSP BLOCK H DEVELOPMENT, LLC RCRA NonGen / NLR 1025862307 CAC003043013

Target 201 WEST JULIAN STREET SAN JOSE, CA 95110 **Property**

Site 1 of 11 in cluster A

Actual: RCRA NonGen / NLR:

83 ft. Date Form Received by Agency: 2019-11-13 00:00:00.0

> Handler Name: NSP BLOCK H DEVELOPMENT, LLC

Handler Address: 201 WEST JULIAN STREET Handler City, State, Zip: SAN JOSE, CA 95110 EPA ID: CAC003043013

BILL LIU Contact Name:

Contact Address: 950 TOWER LANE, SUITE 870 Contact City, State, Zip: FOSTER CITY, CA 94404

Contact Telephone: 510-862-4768 Contact Fax: Not reported

Contact Email: BILLLIU@ZLPROPERTIES.COM

Contact Title: Not reported EPA Region: 09

Land Type: Not reported

Federal Waste Generator Description: Not a generator, verified

Non-Notifier: Not reported Biennial Report Cycle: Not reported Accessibility: Not reported Active Site Indicator: Not reported State District Owner: Not reported State District: Not reported

Mailing Address: 950 TOWER LANE, SUITE 870 Mailing City, State, Zip: FOSTER CITY, CA 94404

Owner Name: NSP BLOCK H DEVELOPMENT, LLC

No

Owner Type: Other Operator Name: **BILL LIU** Operator Type: Other Short-Term Generator Activity: No Importer Activity: No Mixed Waste Generator: No Transporter Activity: No Transfer Facility Activity: No Recycler Activity with Storage: No Small Quantity On-Site Burner Exemption: No Smelting Melting and Refining Furnace Exemption: No **Underground Injection Control:** No Off-Site Waste Receipt: No Universal Waste Indicator: No

Federal Universal Waste: No Active Site Fed-Reg Treatment Storage and Disposal Facility: Not reported Active Site Converter Treatment storage and Disposal Facility: Not reported Active Site State-Reg Treatment Storage and Disposal Facility: Not reported

Active Site State-Reg Handler:

Universal Waste Destination Facility:

Federal Facility Indicator: Not reported

Hazardous Secondary Material Indicator: Ν

Sub-Part K Indicator: Not reported

Commercial TSD Indicator: No

Treatment Storage and Disposal Type: Not reported 2018 GPRA Permit Baseline: Not on the Baseline 2018 GPRA Renewals Baseline: Not on the Baseline Permit Renewals Workload Universe: Not reported

Distance Elevation Site

Site Database(s) EPA ID Number

NSP BLOCK H DEVELOPMENT, LLC (Continued)

1025862307

EDR ID Number

Permit Workload Universe:

Permit Progress Universe:

Post-Closure Workload Universe:

Closure Workload Universe:

Not reported
Not reported
Not reported

202 GPRA Corrective Action Baseline:

Corrective Action Workload Universe:

Subject to Corrective Action Universe:

No
Non-TSDFs Where RCRA CA has Been Imposed Universe:

TSDFs Potentially Subject to CA Under 3004 (u)/(v) Universe:

No
TSDFs Only Subject to CA under Discretionary Auth Universe:

No

Corrective Action Priority Ranking: No NCAPS ranking

Environmental Control Indicator:

Institutional Control Indicator:

Human Exposure Controls Indicator:

N/A

Groundwater Controls Indicator:

N/A

Operating TSDF Universe:

Full Enforcement Universe:

Not reported

Not reported

Significant Non-Complier Universe: No Unaddressed Significant Non-Complier Universe: No Addressed Significant Non-Complier Universe: No Significant Non-Complier With a Compliance Schedule Universe: No

Financial Assurance Required: Not reported

Handler Date of Last Change: 2019-11-22 19:28:45.0

Recognized Trader-Importer:

Recognized Trader-Exporter:

No
Importer of Spent Lead Acid Batteries:

No
Exporter of Spent Lead Acid Batteries:

No
Recycler Activity Without Storage:

No
Manifest Broker:

No
Sub-Part P Indicator:

No

Handler - Owner Operator:

Owner/Operator Indicator: Owner

Owner/Operator Name: NSP BLOCK H DEVELOPMENT, LLC

Legal Status: Other
Date Became Current: Not reported
Date Ended Current: Not reported

Owner/Operator Address: 950 TOWER LANE, SUITE 870 Owner/Operator City, State, Zip: FOSTER CITY, CA 94404

Owner/Operator Telephone: 650-242-1258
Owner/Operator Telephone Ext: Not reported
Owner/Operator Fax: Not reported
Owner/Operator Email: Not reported

Owner/Operator Indicator:
Owner/Operator Name:
BILL LIU
Legal Status:
Other
Date Became Current:
Not reported
Date Ended Current:
Not reported

Owner/Operator Address: 950 TOWER LANE, SUITE 870 Owner/Operator City, State, Zip: FOSTER CITY, CA 94404

Owner/Operator Telephone: 510-862-4768
Owner/Operator Telephone Ext: Not reported
Owner/Operator Fax: Not reported
Owner/Operator Email: Not reported

Direction Distance

EDR ID Number Elevation Site Database(s) **EPA ID Number**

NSP BLOCK H DEVELOPMENT, LLC (Continued)

1025862307

Historic Generators:

2019-11-13 00:00:00.0 Receive Date:

NSP BLOCK H DEVELOPMENT, LLC Handler Name:

Federal Waste Generator Description: Not a generator, verified

State District Owner: Not reported

Large Quantity Handler of Universal Waste: No Recognized Trader Importer: No Recognized Trader Exporter: No Spent Lead Acid Battery Importer: No Spent Lead Acid Battery Exporter: No Current Record: Yes

Non Storage Recycler Activity: Not reported Electronic Manifest Broker: Not reported

List of NAICS Codes and Descriptions:

NAICS Code: 237210

NAICS Description: LAND SUBDIVISION

Facility Has Received Notices of Violations:

No Violations Found Violations:

Evaluation Action Summary:

Evaluations: No Evaluations Found

Not reported

Α2 **LORENTZ & SONS** Target 201 W JULIAN ST **Property** SAN JOSE, CA 95110

1003879372 SEMS-ARCHIVE CAD982400004

Site 2 of 11 in cluster A

Address 2:

Actual: SEMS Archive:

83 ft. 0903348 Site ID: EPA ID: CAD982400004 Name: **LORENTZ & SONS** 201 W JULIAN ST Address:

> City,State,Zip: SAN JOSE, CA 95110

Cong District: 10 FIPS Code: 06085 FF:

NPL: Not on the NPL

Non NPL Status: NFRAP-Site does not qualify for the NPL based on existing information

SEMS Archive Detail:

Region: 09 Site ID: 0903348 EPA ID: CAD982400004 Site Name: **LORENTZ & SONS**

NPL: Ν FF: Ν OU: 00 Action Code: VS

Action Name: ARCH SITE

SEQ:

Start Date: Not reported

Direction Distance

EDR ID Number Elevation Site Database(s) **EPA ID Number**

LORENTZ & SONS (Continued)

1003879372

Finish Date: 1988-09-01 04:00:00 Qual: Not reported Current Action Lead: EPA Perf In-Hse

Region: 09 0903348 Site ID: EPA ID: CAD982400004 Site Name: **LORENTZ & SONS**

NPL: FF: Ν OU: 00 Action Code: PA Action Name: PΑ SEQ:

Start Date: Not reported 1988-09-01 04:00:00 Finish Date:

Qual: Ν **Current Action Lead:** St Perf

Region: 09 Site ID: 0903348 EPA ID: CAD982400004 Site Name: **LORENTZ & SONS**

NPL: FF: Ν OU: 00 Action Code: DS **DISCVRY** Action Name:

SEQ:

1988-03-01 05:00:00 Start Date: Finish Date: 1988-03-01 05:00:00 Qual: Not reported **Current Action Lead:** St Perf

NSP BLOCK H DEVELOPMENT, LLC **201 WEST JULIAN STREET Target**

FINDS 1026108508

N/A

Property SAN JOSE, CA 95110

Site 3 of 11 in cluster A

Actual: FINDS:

А3

83 ft. Registry ID: 110070679844

Click Here:

Environmental Interest/Information System:

RCRAInfo is a national information system that supports the Resource Conservation and Recovery Act (RCRA) program through the tracking of events and activities related to facilities that generate, transport, and treat, store, or dispose of hazardous waste. RCRAInfo allows RCRA program staff to track the notification, permit, compliance, and corrective action activities required under RCRA.

Click this hyperlink while viewing on your computer to access additional FINDS: detail in the EDR Site Report.

Direction Distance

Distance Elevation Site EDR ID Number

EDR ID Number

EPA ID Number

A4 NSP BLOCK H DEVELOPMENT LLC HAZNET S126094454
Target 201 WEST JULIAN STREET HWTS N/A

Property SAN JOSE, CA 94404

Site 4 of 11 in cluster A

Actual: 83 ft.

HAZNET:
Name:
NSP BLOCK H DEVELOPMENT LLC

Address: 201 WEST JULIAN STREET

Address 2: Not reported

City,State,Zip: SAN JOSE, CA 94404

Contact: BILL LIU
Telephone: 5108624768
Mailing Name: Not reported

Mailing Address: 950 TOWER LANE SUITE 870

Year: 2019

 Gepaid:
 CAC003043013

 TSD EPA ID:
 CAD028409019

CA Waste Code: 181 - Other inorganic solid waste

Disposal Method: H141 - Storage, Bulking, And/Or Transfer Off Site--No Treatment/Reovery (H010-H129) Or (H131-H135)

Tons: 0.25000

HWTS:

Name: NSP BLOCK H DEVELOPMENT, LLC

Address: 201 WEST JULIAN STREET

Address 2: Not reported

 City, State, Zip:
 SAN JOSE, CA 95110

 EPA ID:
 CAC003043013

 Inactive Date:
 02/12/2020

 Create Date:
 11/13/2019

 Last Act Date:
 09/10/2020

 Mailing Name:
 Not reported

Mailing Address: 950 TOWER LANE, SUITE 870

Mailing Address 2: Not reported

Mailing City, State, Zip: FOSTER CITY, CA 94404

Owner Name: NSP BLOCK H DEVELOPMENT, LLC

Owner Address: 950 TOWER LANE, SUITE 870

Owner Address 2: Not reported

Owner City, State, Zip: FOSTER CITY, CA 94404

Contact Name: BILL LIU

Contact Address: 950 TOWER LANE, SUITE 870

Contact Address 2: Not reported

City,State,Zip: FOSTER CITY, CA 94404

NAICS:

EPA ID: CAC003043013

Create Date: 2019-11-13 10:43:45.227

NAICS Code: 237210

NAICS Description: Land Subdivision

 Issued EPA ID Date:
 2019-11-13 10:43:45.22700

 Inactive Date:
 2020-02-12 10:43:45.22700

Facility Name: NSP BLOCK H DEVELOPMENT, LLC

Facility Address: 201 WEST JULIAN STREET

Facility Address 2: Not reported Facility City: SAN JOSE Facility County: Not reported

Direction Distance

EDR ID Number Elevation Site Database(s) **EPA ID Number**

NSP BLOCK H DEVELOPMENT LLC (Continued)

S126094454

ECHO

1026036221

N/A

Facility State: CA Facility Zip: 95110

EPA ID: CAC003043013

Create Date: 2019-11-13 10:43:45.227

NAICS Code: 237210

NAICS Description: Land Subdivision

Issued EPA ID Date: 2019-11-13 10:43:45.22700 Inactive Date: 2020-02-12 10:43:45.22700

Facility Name: NSP BLOCK H DEVELOPMENT, LLC

201 WEST JULIAN STREET Facility Address:

Facility Address 2: Not reported Facility City: SAN JOSE Facility County: Not reported

Facility State: CA 95110 Facility Zip:

Α5 NSP BLOCK H DEVELOPMENT, LLC

Target 201 WEST JULIAN STREET

Property SAN JOSE, CA 95110

Site 5 of 11 in cluster A

ECHO: Actual:

83 ft. 1026036221 Envid: Registry ID: 110070679844

> DFR URL: http://echo.epa.gov/detailed-facility-report?fid=110070679844

NSP BLOCK H DEVELOPMENT, LLC Name:

201 WEST JULIAN STREET Address: City,State,Zip: SAN JOSE, CA 95110

BEAN SPRAY PUMP CO EDR Hist Auto 1009002514 Α6 217 W JULIAN ST **Target** N/A

Property SAN JOSE, CA

Site 6 of 11 in cluster A

Actual: **EDR Hist Auto**

83 ft.

Year: Name: Type:

BEAN SPRAY PUMP CO GAS AND GASOLINE ENGINES 1922

S108992047 CPS-SLIC Α7 235 WEST JULIAN STREET Target 235 WEST JULIAN STREET **BROWNFIELDS** N/A

SAN JOSE, CA 95110 Property

Site 7 of 11 in cluster A

Actual: CPS-SLIC:

83 ft. 235 WEST JULIAN STREET Name: Address: 235 WEST JULIAN STREET

City,State,Zip: SAN JOSE, CA 95110

Region: STATE

Facility Status: Open - Site Assessment **CERS**

Direction Distance Elevation

on Site Database(s) EPA ID Number

235 WEST JULIAN STREET (Continued)

S108992047

EDR ID Number

 Status Date:
 06/12/2019

 Global Id:
 SL0608515396

Lead Agency: SAN FRANCISCO BAY RWQCB (REGION 2)

Lead Agency Case Number:

Latitude:

Longitude:

Case Type:

Not reported

37.3389995038696

-121.897766876335

Cleanup Program Site

Case Worker: MBR
Local Agency: Not reported
RB Case Number: 43S1105
File Location: Regional Board
Potential Media Affected: Under Investigation
Potential Contaminants of Concern: * Metals, Diesel

Site History: The approximately 0.65-acre Site is located at 235 West Julian Street

near the intersection of Terraine Street and West Julian Street in San Jos, California in a commercial/light industrial area. The Site was occupied by Ropers Fruit Packing Depot in 1891; Bean Spray and Pump Company (with on-Site spray mixing, spray storage and machine shop activities) in 1915; a U.S. Government Warehouse in 1950; and foundry and lithograph businesses in 1969. A 2005 SECOR environmental investigation (Phase I and II) revealed elevated metal concentrations (arsenic, chromium, copper, lead, nickel and zinc in the upper 2 feet of soil. Diesel ranged petroleum hydrocarbons also were at depths ranging from 15 to 20 feet. Secor also reported elevated diesel ranged petroleum hydrocarbons in ground water (SB-8 @ 12,000 ppm). The results of the human health risk assessment indicated that potential on-Site construction workers and potential future residents will not incur significant carcinogenic or noncarcinogenic health effects via indoor and outdoor inhalation of the Chemicals of Concern in soil, soil vapor and ground water. The Site is zoned for commercial/industrial use but will be rezoned to high density residential use. The proposed Site use is for a 10 to 16 story residential tower. Construction is planned to commence in 2014 but could be as early as 2011. The discharger is proposing capping the Site with the development effectively limiting exposure to future

Click here to access the California GeoTracker records for this facility:

residents.

BROWNFIELDS:

235 WEST JULIAN STREET Name: Address: 235 WEST JULIAN STREET City, State, Zip: SAN JOSE, CA 95110 Global ID: SL0608515396 Latitude: 37.338999504 Longitude: -121.89776688 Project Type: Cleanup Program Site Open - Site Assessment Status:

Status Date: 06/12/2019

Lead Agency: SAN FRANCISCO BAY RWQCB (REGION 2)

Last Correspondence Date: 06/30/2020

Release Type: Surface Discharge, Federally Regulated Underground Storage Tank System

- UST, Unknown

Contaminant(s) of Concern: * Metals, Diesel
Media of Concern: Under Investigation

Past Use(s) that Caused Contamination: MANUFACTURING - OTHER, RAILROAD RIGHT OF WAY

Human Health Exposure Controlled: YES

Direction Distance

EDR ID Number Elevation Site Database(s) **EPA ID Number**

235 WEST JULIAN STREET (Continued)

S108992047

Human Health Exposure Controlled Date: 06/06/2016 **Groundwater Migration Controlled:** YES Groundwater Migration Controlled Date: 06/06/2016

Primary Caseworker Name: MICHAEL ROCHETTE

Primary Caseworker Organization Name: SAN FRANCISCO BAY RWQCB (REGION 2)

Primary Caseworker Phone Number: 510-622-2411

Primary Caseworker Address: 1515 CLAY STREET, SUITE 1400

Primary Caseworker Address: OAKLAND Primary Caseworker Address: CA

Primary Caseworker Email: michael.rochette@waterboards.ca.gov

CERS:

235 WEST JULIAN STREET Name: Address: 235 WEST JULIAN STREET City,State,Zip: SAN JOSE, CA 95110

Site ID: 190352 CERS ID: SL0608515396 CERS Description: Cleanup Program Site

Affiliation:

Affiliation Type Desc: Regional Board Caseworker

Entity Name: MICHAEL ROCHETTE - SAN FRANCISCO BAY RWQCB (REGION 2)

Entity Title: Not reported

Affiliation Address: 1515 CLAY STREET, SUITE 1400

Affiliation City: OAKLAND

Affiliation State: CA

Affiliation Country: Not reported Affiliation Zip: Not reported Affiliation Phone: Not reported

235 WEST JULIAN STREET **FINDS** 1023212553

235 WEST JULIAN STREET **Target** SAN JOSE, CA 95110 **Property**

Site 8 of 11 in cluster A

FINDS: Actual:

A8

83 ft. Registry ID: 110064981961

Click Here:

Environmental Interest/Information System:

STATE MASTER

Click this hyperlink while viewing on your computer to access

additional FINDS: detail in the EDR Site Report.

N/A

Direction Distance

Distance EDR ID Number
Elevation Site EPA ID Number

A9 NORTH SAN PEDRO APARTMENTS CERS \$123101617

N/A

201 BASSETT ST < 1/8 SAN JOSE, CA 95110

1 ft.

Site 9 of 11 in cluster A

Relative: CERS:

Name: NORTH SAN PEDRO APARTMENTS

Actual: 82 ft.

Address: 201 BASSETT ST
City,State,Zip: SAN JOSE, CA 95110

Site ID: 441452
CERS ID: T10000011850
CERS Description: Cleanup Program Site

Affiliation:

Affiliation Type Desc: Local Agency Caseworker

Entity Name: AARON COSTA - SANTA CLARA COUNTY LOP

Entity Title: Not reported

Affiliation Address: 1555 Berger Drive, Suite 300

Affiliation City: SAN JOSE
Affiliation State: CA

Affiliation Country: Not reported
Affiliation Zip: Not reported
Affiliation Phone: 4089181954

A10 NORTH SAN PEDRO APARTMENTS LP

CPS-SLIC S121647155 HAZNET N/A

CIWQS

201 BASSETT STREET < 1/8 SAN JOSE, CA 95112

1 ft.

Site 10 of 11 in cluster A

Relative: CPS-SLIC: Lower Name:

Name: NORTH SAN PEDRO APARTMENTS
Address: 201 BASSETT ST

Actual:Address:201 BASSETT ST82 ft.City,State,Zip:SAN JOSE, CA 95110

Region: STATE

Facility Status: Open - Verification Monitoring

 Status Date:
 01/23/2019

 Global Id:
 T10000011850

Lead Agency: SANTA CLARA COUNTY LOP

Lead Agency Case Number: 2018-21s

 Latitude:
 37.3400353397908

 Longitude:
 -121.898242127647

 Case Type:
 Cleanup Program Site

Case Worker: AC

Local Agency: SANTA CLARA COUNTY LOP

RB Case Number: Not reported

File Location: All Files are on GeoTracker or in the Local Agency Database

Potential Media Affected: Soil

Potential Contaminants of Concern: Arsenic, Lead, Nickel

Site History: The approximately 0.6-acre Site is located at the northwest corner of

Bassett and Terraine Streets in San Jose, California. The Site is bounded by: Bassett Street to the south; the terminus of Terraine Street to the east; the Union Pacific Rail Road (UPRR; formerly Southern Pacific) right-of-way to the north; and Highway 87 to the west. The Assessors Parcel Numbers (APNs) for the Site are: 259-23-027; 259-23-016; and a portion of 259-51-006. The proposed Site development includes construction of an approximately 75,600 square-foot six-story apartment building with hardscapes and

Direction Distance

Elevation Site Database(s) EPA ID Number

NORTH SAN PEDRO APARTMENTS LP (Continued)

S121647155

EDR ID Number

landscaping. The building will be constructed with a first floor parking garage and 135 one-bedroom and studio apartments between the 2nd and 6th floors. The Site Management Plan (SMP) states that soil containing polycyclic aromatic hydrocarbons (PAHs), arsenic and lead is present in the upper 5-feet at the site above applicable human health screening criteria. During site development, soil within the upper 3-feet of current grade (approximately 3,100 cubic yards), will be excavated during grading and construction of engineered foundations at the site and transported off-site for disposal as hazardous waste. The remaining 2-feet of contaminated soil will be managed on-site (encapsulated) for reuse as engineered fill. The 2-feet of contaminated soil will be encapsulated between 5 feet and 10 feet below future (pad) grade. An orange delineation non-woven geotextile (or equivalent) will be installed to demarcate the soil containing chemicals above applicable screening criteria (approximately 5 feet below pad grade) and the soil above it. Site redevelopment is proposed to begin in 2019.

Click here to access the California GeoTracker records for this facility:

HAZNET:

Name: NORTH SAN PEDRO APARTMENTS LP

Address: 201 BASSETT STREET

Address 2: Not reported

City,State,Zip: SAN JOSE, CA 951122724
Contact: GEORGE D. GARCIA INC

Telephone: 4082950735
Mailing Name: Not reported
Mailing Address: 643 KINGS ROW

Year: 2019

 Gepaid:
 CAC003003866

 TSD EPA ID:
 UTR000000687

CA Waste Code: 611 - Contaminated soil from site clean-up

Disposal Method: H132 - Landfill Or Surface Impoundment That Will Be Closed As

Landfill(To Include On-Site Treatment And/Or Stabilization)

Tons: 1142.10000

CIWQS:

Name: JEFFERSON SMURFIT CORP

Address: 201 BASSETT ST
City,State,Zip: SAN JOSE, CA 95110
Agency: Jefferson Smurfit Corp

Agency Address: 8182 Maryland Ave, Clayton, MO 63105 Place/Project Type: Industrial - Scrap and Waste Materials

SIC/NAICS: 5093
Region: 2
Program: INDSTW
Regulatory Measure Status: Terminated

Regulatory Measure Type:

Order Number:

WDID:

VPDES Number:

Adoption Date:

Effective Date:

Storm water industrial
2014-0057-DWQ
2 43I006634
CAS000001
Not reported
94/30/1992

Direction Distance

83 ft.

Distance EDR ID Number
Elevation Site EPA ID Number

NORTH SAN PEDRO APARTMENTS LP (Continued)

S121647155

Termination Date: 01/26/2001
Expiration/Review Date: Not reported
Design Flow: Not reported
Major/Minor: Not reported
Complexity: Not reported
TTWQ: Not reported

Enforcement Actions within 5 years: 0
Violations within 5 years: 0
Latitude: 37.34
Longitude: -121.898

-

A11 BRANDENBURG PROPERTIES LUST U001602467

East 330 TERRAINE ST CDL N/A

< 1/8 SAN JOSE, CA 94113 HIST UST 0.015 mi. Cortese

79 ft. Site 11 of 11 in cluster A CERS

75 II. Old II old II iii old stol A

Relative: LUST REG 2:
Higher Region: 2
Actual: Facility Id: 43-2418

Facility Status: Case Closed
Case Number: Not reported
How Discovered: Tank Closure
Leak Cause: UNK
Leak Source: UNK
Date Leak Confirmed: Not reported

Oversight Program: LUST

Prelim. Site Assesment Wokplan Submitted:
Preliminary Site Assesment Began:
Pollution Characterization Began:
Pollution Remediation Plan Submitted:
Not reported
Not reported
Not reported
Not reported
Not reported
Not reported
Post Remedial Action Monitoring Began:
Not reported

LUST:

Name: BRANDENBURG PROPERTIES

Address: 330 TERRAINE ST City, State, Zip: SAN JOSE, CA 94113

Lead Agency: SAN FRANCISCO BAY RWQCB (REGION 2)

Case Type: LUST Cleanup Site

Geo Track: http://geotracker.waterboards.ca.gov/profile_report.asp?global_id=T0608571841

 Global Id:
 T0608571841

 Latitude:
 37.3393825

 Longitude:
 -121.8974861

Status: Completed - Case Closed

Status Date: 03/27/2002
Case Worker: Not reported
RB Case Number: 43-2418

Local Agency: SANTA CLARA COUNTY LOP

File Location: Not reported
Local Case Number: Not reported
Potential Media Affect: Under Investigation

Potential Contaminants of Concern: Waste Oil / Motor / Hydraulic / Lubricating

Site History: Not reported

LUST:

Global Id: T0608571841

Contact Type: Local Agency Caseworker

Direction Distance Elevation

Elevation Site Database(s) EPA ID Number

BRANDENBURG PROPERTIES (Continued)

U001602467

EDR ID Number

Contact Name: UST CASE WORKER
Organization Name: SANTA CLARA COUNTY LOP

Address: 1555 Berger Drive, Suite 300

City: SAN JOSE
Email: Not reported
Phone Number: 4089183400

LUST:

 Global Id:
 T0608571841

 Action Type:
 Other

 Date:
 08/01/2001

 Action:
 Leak Reported

 Global Id:
 T0608571841

 Action Type:
 ENFORCEMENT

 Date:
 03/27/2002

Action: Closure/No Further Action Letter

 Global Id:
 T0608571841

 Action Type:
 ENFORCEMENT

 Date:
 04/30/2002

Action: Closure/No Further Action Letter

 Global Id:
 T0608571841

 Action Type:
 Other

 Date:
 03/09/2000

 Action:
 Leak Discovery

 Global Id:
 T0608571841

 Action Type:
 Other

 Date:
 03/09/2000

 Action:
 Leak Stopped

LUST:

Global Id: T0608571841

Status: Open - Case Begin Date

Status Date: 03/09/2000

Global Id: T0608571841

Status: Completed - Case Closed

Status Date: 03/27/2002

CDL:

Name: Not reported
Address: 330 TERRAINE ST
City,State,Zip: SAN JOSE, CA 95110

 Facility ID:
 2003-02-013

 Date:
 02/03/2003

 Labtype:
 Mobile Lab

Lab Type: Mobile Lab (M) - location where illegal drug lab equipment and

materials were found in a vehicle or other mode of transport.

HIST UST:

Name: BRANDENBERG-BUTTERS

Direction Distance

Distance Elevation Site EDR ID Number

Database(s) EPA ID Number

BRANDENBURG PROPERTIES (Continued)

U001602467

Address: 330 TERRAINE ST City,State,Zip: SAN JOSE, CA 95110

File Number: 0002CEFB

URL: http://geotracker.waterboards.ca.gov/ustpdfs/pdf/0002CEFB.pdf

Region: STATE
Facility ID: 0000042676
Facility Type: Other

Other Type: STEEL SERVICE CENTER
Contact Name: JAMES L. MURPHY

Telephone: 4082956257

Owner Name: BRANDENBERG_BUTTERS
Owner Address: 333 W. SANTA CLARA ST.STE 1212

Owner City, St, Zip: SAN JOSE, CA 95113

Total Tanks: 0000

Tank Num: 001
Container Num: 1
Year Installed: 1973
Tank Capacity: 00001000
Tank Used for: PRODUCT
Type of Fuel: REGULAR
Container Construction Thickness: Not reported
Leak Detection: Stock Inventor

002 Tank Num: Container Num: 2 Year Installed: 1973 Tank Capacity: 00003000 Tank Used for: **PRODUCT** Type of Fuel: **DIESEL** Container Construction Thickness: Not reported Leak Detection: Stock Inventor

Click here for Geo Tracker PDF:

CORTESE:

Name: BRANDENBURG PROPERTIES

Address: 330 TERRAINE ST
City,State,Zip: SAN JOSE, CA 94113

Region: CORTESE
Envirostor Id: Not reported
Global ID: T0608571841

Site/Facility Type: LUST CLEANUP SITE

Cleanup Status: COMPLETED - CASE CLOSED

Status Date: Not reported Site Code: Not reported Latitude: Not reported Longitude: Not reported Not reported Owner: Not reported Enf Type: Not reported Swat R: Flag: active Order No: Not reported Waste Discharge System No: Not reported Effective Date: Not reported Region 2: Not reported WID Id: Not reported

Direction Distance

Elevation Site Database(s) EPA ID Number

BRANDENBURG PROPERTIES (Continued)

U001602467

EDR ID Number

Solid Waste Id No: Not reported Waste Management Uit Name: Not reported File Name: Active Open

CERS:

Name: BRANDENBURG PROPERTIES

Address: 330 TERRAINE ST City,State,Zip: SAN JOSE, CA 94113

Site ID: 213299 CERS ID: T0608571841

CERS Description: Leaking Underground Storage Tank Cleanup Site

Affiliation:

Affiliation Type Desc: Local Agency Caseworker

Entity Name: UST CASE WORKER - SANTA CLARA COUNTY LOP

Entity Title: Not reported

Affiliation Address: 1555 Berger Drive, Suite 300

Affiliation City: SAN JOSE

Affiliation State: CA

Affiliation Country: Not reported
Affiliation Zip: Not reported
Affiliation Phone: 4089183400

B12 R P M AUTOMOTIVE REPAIR EDR Hist Auto 1009002178

SE 221 W JULIAN ST N/A

ESE 221 W JULIAN S < 1/8 SAN JOSE, CA

0.025 mi.

131 ft. Site 1 of 15 in cluster B

Relative: EDR Hist Auto

Higher

Actual: Year: Name: Type:

84 ft. 1972 R P M AUTOMOTIVE General Automotive Repair Shops

1973 R P M AUTOMOTIVE General Automotive Repair Shops
1974 R P M AUTOMOTIVE General Automotive Repair Shops
1975 R P M AUTOMOTIVE REPAIR AUTOMOBILE REPAIRING
1975 R P M AUTOMOTIVE General Automotive Repair Shops

 B13
 C & H AUTOBODY & REPAIR
 CUPA Listings
 \$121471398

 ESE
 185 W JULIAN STREET
 CERS
 N/A

< 1/8 SAN JOSE, CA 95110

0.025 mi.

132 ft. Site 2 of 15 in cluster B
Relative: CUPA SANTA CLARA:

Higher Name: WESTCOAST AUTO BODY

Actual: Address: 185 W JULIAN ST
84 ft. City,State,Zip: SAN JOSE, CA 95110
Region: SANTA CLARA

Region: SAN⁻ PE#: 2202

Program Description: GENERATES < 100 KG/YR

Latitude: 37.339198
Longitude: -121.897062
Record ID: PR0340032
Facility ID: FA0240028

Direction Distance

EDR ID Number Elevation Site Database(s) **EPA ID Number**

C & H AUTOBODY & REPAIR (Continued)

S121471398

CERS:

C & H AUTOBODY & REPAIR Name: Address: 185 W JULIAN STREET City, State, Zip: SAN JOSE, CA 95110

Site ID: 456251 CERS ID: 110021343697

CERS Description: US EPA Air Emission Inventory System (EIS)

B14 **BRANDENBURG PROPERTIES** LUST S105481886

ESE 185 JULIAN W Cortese N/A **CERS**

SAN JOSE, CA 95113 < 1/8

0.025 mi.

Site 3 of 15 in cluster B 133 ft.

LUST REG 2: Relative:

Higher Region: 2

Facility Id: 43-2416 Actual: Facility Status: Case Closed 84 ft. Case Number: Not reported How Discovered: Tank Closure

Leak Cause: UNK Leak Source: UNK Date Leak Confirmed: Not reported Oversight Program: LUST

Prelim. Site Assesment Wokplan Submitted: Not reported Preliminary Site Assesment Began: Not reported Pollution Characterization Began: Not reported Pollution Remediation Plan Submitted: Not reported Date Remediation Action Underway: Not reported Date Post Remedial Action Monitoring Began: Not reported

LUST:

BRANDENBURG PROPERTIES Name:

Address: 185 JULIAN W City, State, Zip: SAN JOSE, CA 95113

Lead Agency: SAN FRANCISCO BAY RWQCB (REGION 2)

LUST Cleanup Site Case Type:

Geo Track: http://geotracker.waterboards.ca.gov/profile_report.asp?global_id=T0608503496

Global Id: T0608503496 Latitude: 37.339286 Longitude: -121.897017

Completed - Case Closed Status:

Status Date: 03/27/2002 Case Worker: Not reported **RB Case Number:** 43-2416

SANTA CLARA COUNTY LOP Local Agency:

Not reported File Location: Local Case Number: Not reported Potential Media Affect: Under Investigation

Potential Contaminants of Concern: Waste Oil / Motor / Hydraulic / Lubricating, Heating Oil / Fuel Oil

Site History: Not reported

LUST:

Global Id: T0608503496

Contact Type: Local Agency Caseworker UST CASE WORKER Contact Name: Organization Name: SANTA CLARA COUNTY LOP

Direction Distance

Elevation Site Database(s) EPA ID Number

BRANDENBURG PROPERTIES (Continued)

S105481886

EDR ID Number

Address: 1555 Berger Drive, Suite 300

City: SAN JOSE
Email: Not reported
Phone Number: 4089183400

LUST:

Global Id: T0608503496
Action Type: Other
Date: 08/01/2000
Action: Leak Reported

 Global Id:
 T0608503496

 Action Type:
 ENFORCEMENT

 Date:
 11/14/2001

 Action:
 Staff Letter

 Global Id:
 T0608503496

 Action Type:
 ENFORCEMENT

 Date:
 03/27/2002

Action: Closure/No Further Action Letter

 Global Id:
 T0608503496

 Action Type:
 ENFORCEMENT

 Date:
 03/27/2002

Action: Closure/No Further Action Letter

 Global Id:
 T0608503496

 Action Type:
 Other

 Date:
 03/09/2000

 Action:
 Leak Discovery

 Global Id:
 T0608503496

 Action Type:
 Other

 Date:
 03/09/2000

 Action:
 Leak Stopped

LUST:

Global Id: T0608503496

Status: Open - Case Begin Date

Status Date: 03/09/2000

Global Id: T0608503496

Status: Completed - Case Closed

Status Date: 03/27/2002

CORTESE:

Name: BRANDENBURG PROPERTIES

Address: 185 JULIAN W
City, State, Zip: SAN JOSE, CA 95113

Region: CORTESE
Envirostor Id: Not reported
Global ID: T0608503496

Site/Facility Type: LUST CLEANUP SITE

Cleanup Status: COMPLETED - CASE CLOSED

Status Date: Not reported

Direction Distance

EDR ID Number Elevation Site Database(s) **EPA ID Number**

BRANDENBURG PROPERTIES (Continued)

S105481886

Site Code: Not reported Not reported Latitude: Longitude: Not reported Owner: Not reported Enf Type: Not reported Swat R: Not reported Flag: active Order No: Not reported Waste Discharge System No: Not reported Effective Date: Not reported Not reported Region 2: WID Id: Not reported Solid Waste Id No: Not reported Waste Management Uit Name: Not reported File Name: Active Open

CERS:

Name: **BRANDENBURG PROPERTIES**

Address: 185 JULIAN W SAN JOSE, CA 95113 City,State,Zip:

Site ID: 241794 CERS ID: T0608503496

CERS Description: Leaking Underground Storage Tank Cleanup Site

Affiliation:

Affiliation Type Desc: Local Agency Caseworker

UST CASE WORKER - SANTA CLARA COUNTY LOP **Entity Name:**

Entity Title: Not reported

Affiliation Address: 1555 Berger Drive, Suite 300

Affiliation City: SAN JOSE Affiliation State: CA

Not reported Affiliation Country: Affiliation Zip: Not reported 4089183400 Affiliation Phone:

C15 **VERIZON WIRELESS MARKET/SC**

SSE 255 W JULIAN ST ROOF < 1/8 SAN JOSE, CA 95110

0.031 mi.

162 ft. Site 1 of 2 in cluster C SAN JOSE HAZMAT: Relative:

Higher Name: VERIZON WIRELESS MARKET/SC

255 W JULIAN ST ROOF Address: Actual: 84 ft. City,State,Zip: SAN JOSE, CA 95110

SAN JOSE Region: 408494 File Num:

Class: Misc. Complex firms and labs HAZMAT \$105109270

N/A

Direction Distance

Distance EDR ID Number Elevation Site EDR ID Number Database(s) EPA ID Number

C16 VERIZON WIRELESS: MARKET/SANTA CLARA CUPA Listings S112347101
SSE 255 W JULIAN ST N/A

SSE 255 W JULIAN ST < 1/8 SAN JOSE, CA 95110

0.031 mi.

162 ft. Site 2 of 2 in cluster C

Relative: CUPA SANTA CLARA:

Higher Name: VERIZON WIRELESS: MARKET/SANTA CLARA

Actual: Address: 255 W JULIAN ST

84 ft. City,State,Zip: SAN JOSE, CA 95110

Region: SANTA CLARA

Region: SANTA CLARA
PE#: Not reported

Program Description: HMBP FACILITY, 1-3 CHEMICALS

 Latitude:
 37.33776

 Longitude:
 -121.89672

 Record ID:
 PR0400017

 Facility ID:
 FA0269104

B17 NORTH SAN PEDRO SQUARE RESIDENCES CPS-SLIC S122853939

ENE BOUNDED BY W. JULIAN, TERRAINE, BASSETT, AND N. SAN PEDRO ST BROWNFIELDS N/A

< 1/8 SAN JOSE, CA 95110

0.041 mi.

217 ft. Site 4 of 15 in cluster B

Relative: CPS-SLIC:
Higher Name: NORTH SAN PEDRO SQUARE RESIDENCES

Actual: Address: BOUNDED BY W. JULIAN, TERRAINE, BASSETT, AND N. SAN PEDRO STREETS

84 ft. City, State, Zip: SAN JOSE, CA 95110

Region: STATE

Facility Status: Open - Site Assessment

Status Date: 01/31/2019
Global Id: T10000011811

Lead Agency: SAN FRANCISCO BAY RWQCB (REGION 2)

Lead Agency Case Number: Not reported Latitude: 37.33974 Longitude: -121.89702

Case Type: Cleanup Program Site

Case Worker: MBR

Local Agency: Not reported RB Case Number: 43S1223

File Location: All Files are on GeoTracker or in the Local Agency Database
Potential Media Affected: Indoor Air, Other Groundwater (uses other than drinking water), Soil,

Soil Vapor

Potential Contaminants of Concern: Not reported

Site History: August 2018 Block BF

August 2018 Block BF LLC is planning to construct a 5-story podium-style apartment building with one full level of ventilated, subterranean parking. Prior commercial operations at the site date back to 1884 and have included underground storage tanks, oil water separators, associated piping, a railroad spur(s), and manufacturing of specialty bicycle parts. The Regional Water Board has issued several no further action letters for parcels within the site when the site was zoned for commercial use. Block BF LLC has submitted a vapor intrusion mitigation system (VIMS) VIMS Design Report that includes the following elements: Excavation of soil at the entire site to approximately10 feet below ground surface (bgs) to allow for the subterranean parking Excavation of soil at the elevator pit locations to approximately 15 feet bgs Vapor barrier under the entire building footprint Vapor collection system installed beneath the vapor barrier with 50 spacing Ventilation risers to the roof fitted with active fans on the rooftop Implementation of a construction

Direction Distance

Elevation Site Database(s) **EPA ID Number**

NORTH SAN PEDRO SQUARE RESIDENCES (Continued)

S122853939

EDR ID Number

quality assurance plan under the oversight of VIMS design engineer Subslab sampling layer and four subslab sampling points Two rounds of indoor air and subslab sampling at four locations Submittal of a VIMS completion report and O&M plan

Click here to access the California GeoTracker records for this facility:

BROWNFIELDS:

Name: NORTH SAN PEDRO SQUARE RESIDENCES

Address: BOUNDED BY W. JULIAN, TERRAINE, BASSETT, AND N. SAN PEDRO STREETS

City, State, Zip: SAN JOSE, CA 95110

Global ID: T10000011811 37.33974 Latitude: Longitude: -121.89702

Project Type: Cleanup Program Site Status: Open - Site Assessment

01/31/2019 Status Date:

Lead Agency: SAN FRANCISCO BAY RWQCB (REGION 2)

Last Correspondence Date: 06/30/2020

Release Type: Other Type of Release

Contaminant(s) of Concern: Not reported

Media of Concern: Indoor Air, Other Groundwater (uses other than drinking water), Soil,

Soil Vapor

MACHINE SHOP, MAINTENANCE / CLEANING, MANUFACTURING - OTHER, OIL/WATER SEPARATORS, PESTICIDE/INSECTIDE/RODENTICIDE STORAGE

Human Health Exposure Controlled: YES Human Health Exposure Controlled Date: 07/17/2018 **Groundwater Migration Controlled:** YES Groundwater Migration Controlled Date: 07/17/2018

Primary Caseworker Name: MICHAEL ROCHETTE

Primary Caseworker Organization Name: SAN FRANCISCO BAY RWQCB (REGION 2)

Primary Caseworker Phone Number: 510-622-2411

Primary Caseworker Address: 1515 CLAY STREET, SUITE 1400

Primary Caseworker Address: **OAKLAND**

Primary Caseworker Address: CA

Past Use(s) that Caused Contamination:

Primary Caseworker Email: michael.rochette@waterboards.ca.gov

B18 **A-CALL CARPET CLEANERS** S121471840 **CUPA Listings 153 W JULIAN ST** N/A

East < 1/8 **SAN JOSE, CA 95110**

0.049 mi.

258 ft. Site 5 of 15 in cluster B Relative: CUPA SANTA CLARA:

Higher A-CALL CARPET CLEANERS Name:

Address: 153 W JULIAN ST Actual: SAN JOSE, CA 95110 86 ft. City, State, Zip:

SANTA CLARA Region:

PE#: 2202

Program Description: GENERATES < 100 KG/YR

Latitude: 37.339329 Longitude: -121.896781 Record ID: PR0365186 Facility ID: FA0251315

Direction Distance

Elevation Site Database(s) EPA ID Number

B19 NORTH OF JULIAN DEMO PROJECT RCRA-SQG 1000921603
East 153 W JULIAN ST CAD981167729

East 153 W JULIAN ST < 1/8 SAN JOSE, CA 95113

0.049 mi.

258 ft. Site 6 of 15 in cluster B

Relative: RCRA-SQG:

Higher Date Form Received by Agency: 2002-05-02 00:00:00.0

Actual: Handler Name: NORTH OF JULIAN DEMO PROJECT

86 ft. Handler Address: 153 W JULIAN ST

Handler City, State, Zip:

EPA ID:

Contact Name:

Contact Address:

Contact City, State, Zip:

SAN JOSE, CA 95113

CAD981167729

RON ZRAICK

1122 WILLOW ST

SAN JOSE, CA 95125

Contact Telephone: 408-279-5200
Contact Fax: Not reported
Contact Email: Not reported
Contact Title: Not reported
EPA Region: 09
Land Type: Private

Federal Waste Generator Description: Small Quantity Generator

Non-Notifier: Not reported Biennial Report Cycle: Not reported Accessibility: Not reported Active Site Indicator: Handler Activities State District Owner: Not reported State District: Not reported Mailing Address: 1122 WILLOW ST Mailing City, State, Zip: SAN JOSE, CA 95125

Owner Name: BRANDENBURG FAMILY ASSOC

Owner Type: Private

Operator Name: NOT REQUIRED

Operator Type: Private Short-Term Generator Activity: No Importer Activity: No Mixed Waste Generator: No Transporter Activity: No Transfer Facility Activity: No Recycler Activity with Storage: No Small Quantity On-Site Burner Exemption: No Smelting Melting and Refining Furnace Exemption: No **Underground Injection Control:** No Off-Site Waste Receipt: No Universal Waste Indicator: No Universal Waste Destination Facility: No Federal Universal Waste: No

Active Site Fed-Reg Treatment Storage and Disposal Facility:

Active Site Converter Treatment storage and Disposal Facility:

Active Site State-Reg Treatment Storage and Disposal Facility:

Not reported

Not reported

Not reported

Active Site State-Reg Handler:

Federal Facility Indicator:
Hazardous Secondary Material Indicator:
Sub-Part K Indicator:
Not reported
Not reported

Commercial TSD Indicator: No

Treatment Storage and Disposal Type:

2018 GPRA Permit Baseline:

2018 GPRA Renewals Baseline:

Permit Renewals Workload Universe:

Not reported

Not on the Baseline

Not on the Baseline

EDR ID Number

Distance EDR ID Number
Elevation Site EDR ID Number
Database(s) EPA ID Number

NORTH OF JULIAN DEMO PROJECT (Continued)

1000921603

Permit Workload Universe:

Permit Progress Universe:

Post-Closure Workload Universe:

Closure Workload Universe:

Not reported
Not reported
Not reported

202 GPRA Corrective Action Baseline:

Corrective Action Workload Universe:

Subject to Corrective Action Universe:

No
Non-TSDFs Where RCRA CA has Been Imposed Universe:

TSDFs Potentially Subject to CA Under 3004 (u)/(v) Universe:

TSDFs Only Subject to CA under Discretionary Auth Universe:

No

Corrective Action Priority Ranking: No NCAPS ranking

Environmental Control Indicator:

Institutional Control Indicator:

Human Exposure Controls Indicator:

Groundwater Controls Indicator:

N/A

N/A

Not received.

Operating TSDF Universe:

Full Enforcement Universe:

Not reported

Not reported

Significant Non-Complier Universe: No Unaddressed Significant Non-Complier Universe: No Addressed Significant Non-Complier Universe: No Significant Non-Complier With a Compliance Schedule Universe: No

Financial Assurance Required: Not reported

Handler Date of Last Change: 2006-09-05 00:00:00.0

Recognized Trader-Importer:

Recognized Trader-Exporter:

Importer of Spent Lead Acid Batteries:

No
Exporter of Spent Lead Acid Batteries:

No

Recycler Activity Without Storage:

Manifest Broker:

Sub-Part P Indicator:

Not reported

Not reported

Not reported

Hazardous Waste Summary:

Waste Code: D008 Waste Description: LEAD

Handler - Owner Operator:

Owner/Operator Indicator: Owner

Owner/Operator Name: BRANDENBURG FAMILY ASSOC

Legal Status:PrivateDate Became Current:Not reportedDate Ended Current:Not reported

Owner/Operator Address: 1122 WILLOW ST NO 200
Owner/Operator City, State, Zip: SAN JOSE, CA 95125
Owner/Operator Telephone: 408-279-5200

Owner/Operator Telephone: 408-279-5200
Owner/Operator Telephone Ext: Not reported
Owner/Operator Fax: Not reported
Owner/Operator Email: Not reported

Owner/Operator Indicator: Owner

Owner/Operator Name: BRANDENBURG FAMILY ASSOC

 Legal Status:
 Private

 Date Became Current:
 Not reported

 Date Ended Current:
 Not reported

Owner/Operator Address: 1122 WILLOW ST NO 200 Owner/Operator City, State, Zip: SAN JOSE, CA 95125

Distance Elevation Site

Site Database(s) EPA ID Number

NORTH OF JULIAN DEMO PROJECT (Continued)

1000921603

EDR ID Number

Owner/Operator Telephone: 408-279-5200
Owner/Operator Telephone Ext: Not reported
Owner/Operator Fax: Not reported
Owner/Operator Email: Not reported

Owner/Operator Indicator: Operator
Owner/Operator Name: NOT REQUIRED

Legal Status: Private
Date Became Current: Not reported
Date Ended Current: Not reported
Owner/Operator Address: NOT REQUIRED

Owner/Operator City, State, Zip: NOT REQUIRED, ME 99999

Owner/Operator Telephone: 415-555-1212
Owner/Operator Telephone Ext: Not reported
Owner/Operator Fax: Not reported
Owner/Operator Email: Not reported

Owner/Operator Indicator: Operator

Owner/Operator Name: NOT REQUIRED

Legal Status: Private

Date Became Current: Not reported

Date Ended Current: Not reported

Owner/Operator Address: NOT REQUIRED

Owner/Operator City, State, Zip: NOT REQUIRED, ME 99999

Owner/Operator Telephone: 415-555-1212
Owner/Operator Telephone Ext: Not reported
Owner/Operator Fax: Not reported
Owner/Operator Email: Not reported

Historic Generators:

Receive Date: 2002-05-02 00:00:00.0

Handler Name: NORTH OF JULIAN DEMO PROJECT

Federal Waste Generator Description: Small Quantity Generator

State District Owner: Not reported

Large Quantity Handler of Universal Waste: No Recognized Trader Importer: No Recognized Trader Exporter: No Spent Lead Acid Battery Importer: No Spent Lead Acid Battery Exporter: No Current Record: Yes Non Storage Recycler Activity: Not reported Electronic Manifest Broker: Not reported

Receive Date: 2002-05-02 00:00:00.0

Handler Name: NORTH OF JULIAN DEMO PROJECT

Federal Waste Generator Description: Large Quantity Generator

State District Owner: Not reported

Large Quantity Handler of Universal Waste: No Recognized Trader Importer: No Recognized Trader Exporter: No Spent Lead Acid Battery Importer: No Spent Lead Acid Battery Exporter: No Current Record: No

Non Storage Recycler Activity: Not reported Electronic Manifest Broker: Not reported

Direction Distance

EDR ID Number Elevation Site Database(s) **EPA ID Number**

NORTH OF JULIAN DEMO PROJECT (Continued)

1000921603

List of NAICS Codes and Descriptions:

No NAICS Codes Found NAICS Codes:

Facility Has Received Notices of Violations:

Violations: No Violations Found

Evaluation Action Summary:

Evaluations: No Evaluations Found

B20 BRANDENBERG, STAEDLER & MOORE SEMS-ARCHIVE 1000310663 **153 W JULIAN ST** CPS-SLIC CAD981671647 **East**

SAN JOSE, CA 95110 **WDS** < 1/8

0.049 mi. **CERS**

258 ft. Site 7 of 15 in cluster B

SEMS Archive: Relative:

Higher Site ID: 0902488 EPA ID: CAD981671647 Actual:

Name: BRANDENBERG, STAEDLER & MOORE 86 ft.

Address: 153 W JULIAN ST Address 2: Not reported City,State,Zip: SAN JOSE, CA 95110

Cong District: 10 FIPS Code: 06085 FF:

NPL: Not on the NPL

Non NPL Status: NFRAP-Site does not qualify for the NPL based on existing information

SEMS Archive Detail:

Region: 09 Site ID: 0902488 EPA ID: CAD981671647

Site Name: BRANDENBERG, STAEDLER & MOORE

NPL: Ν FF: Ν OU: 00 Action Code: PΑ Action Name: PΑ SEQ:

Start Date: 1987-02-01 05:00:00 Finish Date: 1987-06-01 04:00:00

Qual:

Current Action Lead: **EPA Perf**

Region: 09 Site ID: 0902488 EPA ID: CAD981671647

Site Name: BRANDENBERG, STAEDLER & MOORE

NPL: Ν FF: Ν OU: 00 Action Code: 00

Action Name: SITE REASS

SEQ:

Start Date: 2013-07-01 05:00:00 Finish Date: 2014-04-14 05:00:00

Direction Distance

EDR ID Number Elevation Site Database(s) **EPA ID Number**

BRANDENBERG, STAEDLER & MOORE (Continued)

1000310663

Qual:

EPA Perf Current Action Lead:

Region: 09 0902488 Site ID: EPA ID: CAD981671647

Site Name: BRANDENBERG, STAEDLER & MOORE

NPL: FF: Ν OU: 00 Action Code: SI Action Name: SI SEQ:

Start Date: 1987-06-01 04:00:00 Finish Date: 1987-06-01 04:00:00

Qual: Current Action Lead: **EPA Perf**

Region: 09

Site ID: 0902488 EPA ID: CAD981671647

BRANDENBERG, STAEDLER & MOORE Site Name:

NPL: Ν FF: Ν OU: 00 Action Code: DS Action Name: **DISCVRY**

SEQ:

Start Date: 1987-01-01 05:00:00 1987-01-01 05:00:00 Finish Date: Not reported Qual:

Current Action Lead: Other

SLIC REG 2:

Region: 2

Facility ID: SL18218598

Facility Status: Remedial action (cleanup) Underway

Date Closed: Not reported Local Case #: Not reported How Discovered: RPR Leak Cause: Not reported Leak Source: Not reported Date Confirmed: Not reported

Date Prelim Site Assmnt Workplan Submitted: Not reported Date Preliminary Site Assessment Began: Not reported Date Pollution Characterization Began: Not reported Date Remediation Plan Submitted: Not reported Date Remedial Action Underway: Not reported Date Post Remedial Action Monitoring Began: Not reported

CPS-SLIC:

BRANDENBURG-BUTTERS Name: 153 WEST JULIAN ST Address: City, State, Zip: SAN JOSE, CA 95110

Region: STATE

Direction Distance

Elevation Site Database(s) EPA ID Number

BRANDENBERG, STAEDLER & MOORE (Continued)

1000310663

EDR ID Number

Facility Status: Completed - Case Closed

 Status Date:
 06/30/2003

 Global Id:
 SL18218598

Lead Agency: SAN FRANCISCO BAY RWQCB (REGION 2)

Lead Agency Case Number:Not reportedLatitude:37.339457Longitude:-121.896624

Case Type: Cleanup Program Site

Case Worker: MBR
Local Agency: Not reported
RB Case Number: 43S0172
File Location: Regional Board

Potential Media Affected: Indoor Air, Other Groundwater (uses other than drinking water), Soil,

Soil Vapor

Potential Contaminants of Concern: 1,1,1-Trichloroethane (TCA)

Site History: TCA release from machine shop, since cleaned up, post-cleanup

monitoring in effect

Click here to access the California GeoTracker records for this facility:

WDS:

Name: 153 W JULIAN BRNDNBRG FAM ASC

Address: 153 W JULIAN ST City: SAN JOSE

Facility ID: San Francisco Bay 438194002

Facility Type: Industrial - Facility that treats and/or disposes of liquid or

semisolid wastes from any servicing, producing, manufacturing or processing operation of whatever nature, including mining, gravel washing, geothermal operations, air conditioning, ship building and repairing, oil production, storage and disposal operations, water

pumping.

Facility Status: Active - Any facility with a continuous or seasonal discharge that is

under Waste Discharge Requirements.

NPDES Number: CAG912003 The 1st 2 characters designate the state. The remaining 7

are assigned by the Regional Board

Subregion: 2

Facility Telephone: 4082795200 Facility Contact: BILL BARON

Agency Name: BRANDENBURG FAMILY ASSOCIATES

Agency Address: 1122 Willow Street Suite 200

Agency City,St,Zip: SAN JOSE 95125
Agency Contact: BILL BARON
Agency Telephone: 4082795200
Agency Type: Private
SIC Code: 7399
SIC Code 2: Not reported

Primary Waste Type: Hazardous/Influent or Solid Wastes that contain toxic, corrosive,

ignitable or reactive substances and must be managed according to

applicable DOHS standards.

Primary Waste: CNWTRS Waste Type2: Not reported

Waste2: Contaminated Ground Water

Primary Waste Type: Hazardous/Influent or Solid Wastes that contain toxic, corrosive,

ignitable or reactive substances and must be managed according to

applicable DOHS standards.

Secondary Waste: Not reported Secondary Waste Type: Not reported

Direction Distance

Elevation Site Database(s) EPA ID Number

BRANDENBERG, STAEDLER & MOORE (Continued)

1000310663

EDR ID Number

Design Flow: 0
Baseline Flow: 0

Reclamation: No reclamation requirements associated with this facility.

POTW: The facility is not a POTW.

Treat To Water: Moderate Threat to Water Quality. A violation could have a major

adverse impact on receiving biota, can cause aesthetic impairment to a significant human population, or render unusable a potential domestic or municipal water supply. Awsthetic impairment would include nuisance

from a waste treatment facility.

Complexity: Category B - Any facility having a physical, chemical, or biological

waste treatment system (except for septic systems with subsurface disposal), or any Class II or III disposal site, or facilities without treatment systems that are complex, such as marinas with petroleum

products, solid wastes, and sewage pump out facilities.

CERS:

Name: BRANDENBURG-BUTTERS
Address: 153 WEST JULIAN ST
City, State, Zip: SAN JOSE, CA 95110

 Site ID:
 236213

 CERS ID:
 SL18218598

CERS Description: Cleanup Program Site

Affiliation:

Affiliation Type Desc: Regional Board Caseworker

Entity Name: MICHAEL ROCHETTE - SAN FRANCISCO BAY RWQCB (REGION 2)

Entity Title: Not reported

Affiliation Address: 1515 CLAY STREET, SUITE 1400

Affiliation City: OAKLAND
Affiliation State: CA

Affiliation Country: Not reported
Affiliation Zip: Not reported
Affiliation Phone: Not reported

SCR-BRANDENBURG FAMILY ASSOC Cortese \$105026260

East 153 JULIAN ENF N/A < 1/8 SAN JOSE, CA 95110 HIST CORTESE

0.049 mi.

B21

258 ft. Site 8 of 15 in cluster B

Relative: CORTESE:

Higher Name: SCR-BRANDENBURG FAMILY ASSOC

Actual: Address: 153 JULIAN

86 ft. City,State,Zip: SAN JOSE, CA 95110

Region: CORTESE Envirostor Id: Not reported Not reported Global ID: Site/Facility Type: Not reported Not reported Cleanup Status: Status Date: Not reported Not reported Site Code: Latitude: Not reported Longitude: Not reported Owner: Not reported Enf Type: Not reported Swat R: Not reported Flag: CORTESE

Direction Distance

EDR ID Number Elevation Site Database(s) **EPA ID Number**

SCR-BRANDENBURG FAMILY ASSOC (Continued)

S105026260

Order No: Not reported Not reported Waste Discharge System No: Effective Date: Not reported

Region 2:

WID Id: 2 438194N01 Solid Waste Id No: Not reported Waste Management Uit Name: Not reported

File Name: Cease Desist Orders & Cleanup Abatement Orders

Name: BRANDENBURG FAMILY ASSOC

Address: 153 JULIAN

SAN JOSE, CA 95110 City,State,Zip:

Region: CORTESE Envirostor Id: Not reported Global ID: Not reported Site/Facility Type: Not reported Cleanup Status: Not reported Status Date: Not reported Site Code: Not reported Latitude: Not reported Longitude: Not reported Owner: Not reported Enf Type: Not reported Swat R: Not reported CORTESE Flag: Order No: Not reported Waste Discharge System No: Not reported

Effective Date: Not reported

Region 2:

WID Id: 2 438194N01 Solid Waste Id No: Not reported Waste Management Uit Name: Not reported

File Name: Cease Desist Orders & Cleanup Abatement Orders

BRANDENBURG FAMILY ASSOC Name:

153 JULIAN Address:

City,State,Zip: SAN JOSE, CA 95110

Region: CORTESE Envirostor Id: Not reported Global ID: Not reported Site/Facility Type: Not reported Cleanup Status: Not reported Status Date: Not reported Not reported Site Code: Not reported Latitude: Longitude: Not reported Owner: Not reported Enf Type: Not reported Swat R: Not reported **CORTESE** Flag: Order No: Not reported Not reported

Waste Discharge System No: Not reported Effective Date:

Region 2:

2 438194N01 WID Id: Solid Waste Id No: Not reported Waste Management Uit Name: Not reported

Distance

Elevation Site Database(s) EPA ID Number

SCR-BRANDENBURG FAMILY ASSOC (Continued)

S105026260

EDR ID Number

File Name: Cease Desist Orders & Cleanup Abatement Orders

ENF:

Name: BRANDENBURG FAMILY ASSOC

Address: 153 JULIAN

City, State, Zip: SAN JOSE, CA 95110

Region: 2

Facility Id: 210235

Agency Name: Brandenburg Family Associates

Place Type: Facility
Place Subtype: Not reported
Facility Type: Industrial

Agency Type: Privately-Owned Business

Of Agencies:

Not reported Place Latitude: Place Longitude: Not reported SIC Code 1: Not reported SIC Desc 1: Not reported SIC Code 2: Not reported SIC Desc 2: Not reported SIC Code 3: Not reported SIC Desc 3: Not reported NAICS Code 1: Not reported NAICS Desc 1: Not reported NAICS Code 2: Not reported NAICS Desc 2: Not reported NAICS Code 3: Not reported NAICS Desc 3: Not reported

Of Places:

Source Of Facility: Reg Meas Design Flow: Not reported Threat To Water Quality: Not reported Complexity: Not reported Pretreatment: Not reported Facility Waste Type: Not reported Facility Waste Type 2: Not reported Not reported Facility Waste Type 3: Facility Waste Type 4: Not reported **UNREGS** Program: Program Category1: **UNREGS** Program Category2: **UNREGS** # Of Programs:

WDID: 2 438194N01
Reg Measure Id: 162018
Reg Measure Type: Unregulated

Region: 2

Order #: Not reported Npdes# CA#: Not reported Major-Minor: Not reported Npdes Type: Not reported Reclamation: Not reported Dredge Fill Fee: Not reported 301H: Not reported Application Fee Amt Received: Not reported Status: **Never Active** Status Date: 02/21/2013 Effective Date: Not reported

Direction Distance

EDR ID Number Elevation Site Database(s) **EPA ID Number**

SCR-BRANDENBURG FAMILY ASSOC (Continued)

S105026260

Expiration/Review Date: Not reported Not reported Termination Date: WDR Review - Amend: Not reported WDR Review - Revise/Renew: Not reported WDR Review - Rescind: Not reported WDR Review - No Action Required: Not reported WDR Review - Pending: Not reported WDR Review - Planned: Not reported

Status Enrollee: Ν Individual/General:

Fee Code: Not reported **Passive** Direction/Voice: 234694 Enforcement Id(EID): Region:

Order / Resolution Number: R2-1999-0088

Enforcement Action Type: Clean-up and Abatement Order

10/20/1999 Effective Date: Adoption/Issuance Date: Not reported Achieve Date: Not reported Termination Date: Not reported ACL Issuance Date: Not reported **EPL Issuance Date:** Not reported

Status: Active

Title: Enforcement - 2 438194N01

Description: Not reported Program: **UNREGS** Latest Milestone Completion Date: Not reported

Of Programs1: 0 **Total Assessment Amount:** Initial Assessed Amount: 0 Liability \$ Amount: 0 Project \$ Amount: 0 Liability \$ Paid: 0 Project \$ Completed: 0 Total \$ Paid/Completed Amount: 0

Name: **BRANDENBURG FAMILY ASSOC**

Address: 153 JULIAN

SAN JOSE, CA 95110 City, State, Zip:

Region: 2 Facility Id: 210235

Agency Name: Brandenburg Family Associates

Place Type: Facility Place Subtype: Not reported Facility Type: Industrial

Agency Type: Privately-Owned Business

Of Agencies:

Place Latitude: Not reported Place Longitude: Not reported SIC Code 1: Not reported SIC Desc 1: Not reported SIC Code 2: Not reported SIC Desc 2: Not reported SIC Code 3: Not reported SIC Desc 3: Not reported NAICS Code 1: Not reported NAICS Desc 1: Not reported

Distance Elevation Si

tion Site Database(s) EPA ID Number

SCR-BRANDENBURG FAMILY ASSOC (Continued)

S105026260

EDR ID Number

NAICS Code 2: Not reported
NAICS Desc 2: Not reported
NAICS Code 3: Not reported
NAICS Desc 3: Not reported

Of Places:

Source Of Facility: Reg Meas Design Flow: Not reported Threat To Water Quality: Not reported Not reported Complexity: Pretreatment: Not reported Facility Waste Type: Not reported Facility Waste Type 2: Not reported Facility Waste Type 3: Not reported Facility Waste Type 4: Not reported **UNREGS** Program: Program Category1: **UNREGS**

Of Programs: 1

Program Category2:

WDID: 2 438194N01 Reg Measure Id: 162018 Reg Measure Type: Unregulated

UNREGS

Region: 2

Order #: Not reported Npdes# CA#: Not reported Major-Minor: Not reported Npdes Type: Not reported Reclamation: Not reported Dredge Fill Fee: Not reported 301H: Not reported Application Fee Amt Received: Not reported Never Active Status: Status Date: 02/21/2013 Effective Date: Not reported Expiration/Review Date: Not reported Not reported Termination Date: Not reported WDR Review - Amend: WDR Review - Revise/Renew: Not reported WDR Review - Rescind: Not reported WDR Review - No Action Required: Not reported WDR Review - Pending: Not reported WDR Review - Planned: Not reported

Status Enrollee: N Individual/General: I

Fee Code:

Direction/Voice:

Enforcement Id(EID):

Region:

Order / Resolution Number:

Not reported
Passive
223285
223285
294-027

Enforcement Action Type: Clean-up and Abatement Order

Effective Date: 02/16/1994
Adoption/Issuance Date: Not reported
Achieve Date: Not reported
Termination Date: Not reported
ACL Issuance Date: Not reported
EPL Issuance Date: Not reported
Status: Active

Title: Enforcement - 2 438194N01

Direction Distance Elevation

ion Site Database(s) EPA ID Number

SCR-BRANDENBURG FAMILY ASSOC (Continued)

S105026260

EDR ID Number

Description: SCR-FINAL SCR.
Program: UNREGS
Latest Milestone Completion Date: Not reported
Of Programs1: 1

Of Programs1: 1
Total Assessment Amount: 0
Initial Assessed Amount: 0
Liability \$ Amount: 0
Project \$ Amount: 0
Liability \$ Paid: 0
Project \$ Completed: 0
Total \$ Paid/Completed Amount: 0

Name: BRANDENBURG FAMILY ASSOC

Address: 153 JULIAN

City, State, Zip: SAN JOSE, CA 95110

Region: 2 Facility Id: 210235

Agency Name: Brandenburg Family Associates

Place Type: Facility
Place Subtype: Not reported
Facility Type: Industrial

Agency Type: Privately-Owned Business

Of Agencies:

Place Latitude: Not reported Place Longitude: Not reported SIC Code 1: Not reported SIC Desc 1: Not reported SIC Code 2: Not reported Not reported SIC Desc 2: SIC Code 3: Not reported SIC Desc 3: Not reported NAICS Code 1: Not reported NAICS Desc 1: Not reported NAICS Code 2: Not reported NAICS Desc 2: Not reported NAICS Code 3: Not reported NAICS Desc 3: Not reported

Of Places:

Reg Meas Source Of Facility: Not reported Design Flow: Threat To Water Quality: Not reported Complexity: Not reported Pretreatment: Not reported Not reported Facility Waste Type: Facility Waste Type 2: Not reported Facility Waste Type 3: Not reported Facility Waste Type 4: Not reported **UNREGS** Program: Program Category1: **UNREGS** Program Category2: **UNREGS**

Of Programs:

WDID: 2 438194N01
Reg Measure Id: 162018
Reg Measure Type: Unregulated

Region:

Order #: Not reported Npdes# CA#: Not reported

Direction Distance

Elevation Site Database(s) **EPA ID Number**

SCR-BRANDENBURG FAMILY ASSOC (Continued)

S105026260

EDR ID Number

Major-Minor: Not reported Npdes Type: Not reported Reclamation: Not reported Dredge Fill Fee: Not reported 301H: Not reported Application Fee Amt Received: Not reported Never Active Status: Status Date: 02/21/2013 Effective Date: Not reported Expiration/Review Date: Not reported Termination Date: Not reported Not reported WDR Review - Amend: WDR Review - Revise/Renew: Not reported WDR Review - Rescind: Not reported WDR Review - No Action Required: Not reported WDR Review - Pending: Not reported WDR Review - Planned: Not reported

Status Enrollee: Ν Individual/General:

Not reported Fee Code: Direction/Voice: Passive Enforcement Id(EID): 222983 Region: 2 Order / Resolution Number: 88-062

Clean-up and Abatement Order Enforcement Action Type:

Effective Date: 04/20/1988 Adoption/Issuance Date: Not reported Achieve Date: Not reported Not reported Termination Date: Not reported ACL Issuance Date: EPL Issuance Date: Not reported Status: Historical

Title: Enforcement - 2 438194N01

Description: SCR - ESTABLISHES A COMPLIANCE SCHEDULE FOR SOIL & GW

REMEDIATION

UNREGS Program: Latest Milestone Completion Date: Not reported

Of Programs1: 0 **Total Assessment Amount:** 0 Initial Assessed Amount: Liability \$ Amount: 0 Project \$ Amount: 0 Liability \$ Paid: 0 Project \$ Completed: 0 Total \$ Paid/Completed Amount: 0

Name: SCR-BRANDENBURG FAMILY ASSOC

Address: 153 JULIAN

City,State,Zip: SAN JOSE, CA 95110

Region:

Facility Id: 256023

Agency Name: Brandenburg Family Associates

Place Type: Facility Place Subtype: Not reported Facility Type: Not reported

Agency Type: Privately-Owned Business

Of Agencies:

Direction Distance Elevation

EDR ID Number Site Database(s) **EPA ID Number**

SCR-BRANDENBURG FAMILY ASSOC (Continued)

S105026260

Place Latitude: Not reported Place Longitude: Not reported SIC Code 1: Not reported SIC Desc 1: Not reported SIC Code 2: Not reported SIC Desc 2: Not reported SIC Code 3: Not reported SIC Desc 3: Not reported NAICS Code 1: Not reported NAICS Desc 1: Not reported NAICS Code 2: Not reported NAICS Desc 2: Not reported NAICS Code 3: Not reported NAICS Desc 3: Not reported

Of Places:

Source Of Facility: Reg Meas Not reported Design Flow: Threat To Water Quality: Not reported Complexity: Not reported Pretreatment: Not reported Facility Waste Type: Not reported Facility Waste Type 2: Not reported Facility Waste Type 3: Not reported Facility Waste Type 4: Not reported UNREGS Program: Program Category1: **UNREGS** Program Category2: **UNREGS**

Of Programs:

WDID: 2 438194N01 166487 Reg Measure Id: Unregulated Reg Measure Type:

Region:

Order #: Not reported Npdes# CA#: Not reported Not reported Major-Minor: Not reported Npdes Type: Not reported Reclamation: Dredge Fill Fee: Not reported 301H: Not reported Application Fee Amt Received: Not reported Status: **Never Active** Status Date: 02/21/2013 Effective Date: Not reported Expiration/Review Date: Not reported Termination Date: Not reported WDR Review - Amend: Not reported WDR Review - Revise/Renew: Not reported WDR Review - Rescind: Not reported WDR Review - No Action Required: Not reported WDR Review - Pending: Not reported WDR Review - Planned: Not reported

Status Enrollee: Individual/General:

Fee Code: Not reported Direction/Voice: **Passive** Enforcement Id(EID): 226711 Region: 2

Direction Distance

EDR ID Number Elevation Site Database(s) **EPA ID Number**

SCR-BRANDENBURG FAMILY ASSOC (Continued)

S105026260

Order / Resolution Number: 99-088

Clean-up and Abatement Order Enforcement Action Type:

Effective Date: 10/20/1999 Adoption/Issuance Date: Not reported Achieve Date: Not reported Termination Date: Not reported Not reported ACL Issuance Date: Not reported EPL Issuance Date: Status: Active

Title: Enforcement - 2 438194N01 Amendment of SCR 94-027 Description:

UNREGS Program: Latest Milestone Completion Date: Not reported

Of Programs1: **Total Assessment Amount:** 0 Initial Assessed Amount: 0 Liability \$ Amount: 0 Project \$ Amount: 0 Liability \$ Paid: 0 Project \$ Completed: 0 Total \$ Paid/Completed Amount: 0

HIST CORTESE:

SCR-BRANDENBURG FAMILY AS edr_fname:

edr_fadd1: 153 JULIAN

City,State,Zip: SAN JOSE, CA 95110

CORTESE Region: Facility County Code: 43 Reg By: WBC&D 2 438194N01 Reg Id:

BRANDENBURG PROPERTIES B22

ESE 160 JULIAN W SAN JOSE, CA 95113 < 1/8

285 ft.

0.054 mi.

LUST REG 2: Relative: Higher Region:

Facility Id: 43-2417 Actual: 85 ft.

Site 9 of 15 in cluster B

Facility Status: Case Closed Case Number: Not reported Tank Closure How Discovered: UNK Leak Cause:

2

Leak Source: UNK Date Leak Confirmed: Not reported LUST Oversight Program:

Prelim. Site Assesment Wokplan Submitted: Not reported Preliminary Site Assesment Began: Not reported Pollution Characterization Began: Not reported Pollution Remediation Plan Submitted: Not reported Date Remediation Action Underway: Not reported Date Post Remedial Action Monitoring Began: Not reported

LUST:

BRANDENBURG PROPERTIES Name:

Address: 160 JULIAN W LUST

Cortese

CERS

S105481887

N/A

Direction Distance

EDR ID Number Elevation Site Database(s) **EPA ID Number**

BRANDENBURG PROPERTIES (Continued)

S105481887

City, State, Zip: SAN JOSE, CA 95113

SAN FRANCISCO BAY RWQCB (REGION 2) Lead Agency:

Case Type: LUST Cleanup Site

Geo Track: http://geotracker.waterboards.ca.gov/profile_report.asp?global_id=T0608595937

T0608595937 Global Id: 37.339096 Latitude: Longitude: -121.896311

Completed - Case Closed Status:

Status Date: 06/11/2003 Case Worker: Not reported RB Case Number: 43-2417

SANTA CLARA COUNTY LOP Local Agency:

File Location: Not reported Local Case Number: Not reported Potential Media Affect: **Under Investigation**

Potential Contaminants of Concern: Gasoline, Waste Oil / Motor / Hydraulic / Lubricating

Site History: Not reported

LUST:

T0608595937 Global Id:

Local Agency Caseworker Contact Type: UST CASE WORKER Contact Name: SANTA CLARA COUNTY LOP Organization Name:

Address: 1555 Berger Drive, Suite 300

SAN JOSE City: Email: Not reported Phone Number: 4089183400

LUST:

T0608595937 Global Id: Action Type: **ENFORCEMENT** Date: 06/03/2005 Action: Other Report

Global Id: T0608595937 **ENFORCEMENT** Action Type: Date: 11/14/2001 Action: Staff Letter

T0608595937 Global Id: Action Type: **ENFORCEMENT** Date: 03/27/2002

Action: Closure/No Further Action Letter

Global Id: T0608595937 Action Type: Other Date: 08/01/2001 Action: Leak Reported

Global Id: T0608595937 Action Type: **RESPONSE** Date: 11/07/2001

Action: **Email Correspondence**

Global Id: T0608595937 Action Type: **RESPONSE** Date: 06/03/2005

Direction Distance

EDR ID Number Elevation Site Database(s) **EPA ID Number**

BRANDENBURG PROPERTIES (Continued)

S105481887

Action: Other Report / Document

Global Id: T0608595937 Action Type: **RESPONSE** Date: 01/01/2001 Action: Correspondence

Global Id: T0608595937 Action Type: **RESPONSE** Date: 05/26/2000

Tank Removal Report / UST Sampling Report Action:

Global Id: T0608595937 Action Type: **RESPONSE** Date: 05/10/2000

Action: Soil and Water Investigation Report

Global Id: T0608595937 Action Type: **RESPONSE** 01/02/2002 Date:

Action: Monitoring Report - Other

Global Id: T0608595937 Action Type: **ENFORCEMENT** Date: 06/11/2003

Closure/No Further Action Letter Action:

Global Id: T0608595937 Action Type: Other Date: 03/09/2000 Leak Discovery Action:

Global Id: T0608595937 Action Type: Other 03/09/2000 Date: Leak Stopped Action:

LUST:

T0608595937 Global Id:

Open - Case Begin Date Status:

Status Date: 03/09/2000

Global Id: T0608595937

Completed - Case Closed Status:

Status Date: 06/11/2003

CORTESE:

BRANDENBURG PROPERTIES Name:

160 JULIAN W Address: City,State,Zip: SAN JOSE, CA 95113

CORTESE Region: Envirostor Id: Not reported Global ID: T0608595937 Site/Facility Type:

LUST CLEANUP SITE

Cleanup Status: **COMPLETED - CASE CLOSED**

Direction Distance

EDR ID Number Elevation Site Database(s) **EPA ID Number**

BRANDENBURG PROPERTIES (Continued)

S105481887

Status Date: Not reported Not reported Site Code: Latitude: Not reported Longitude: Not reported Owner: Not reported Enf Type: Not reported Swat R: Not reported Flag: active Order No: Not reported Waste Discharge System No: Not reported Effective Date: Not reported Not reported Region 2: WID Id: Not reported Solid Waste Id No: Not reported Waste Management Uit Name: Not reported File Name: Active Open

CERS:

BRANDENBURG PROPERTIES Name:

Address: 160 JULIAN W SAN JOSE, CA 95113 City,State,Zip:

Site ID: 187453 CERS ID: T0608595937

CERS Description: Leaking Underground Storage Tank Cleanup Site

Affiliation:

Affiliation Type Desc: Local Agency Caseworker

Entity Name: UST CASE WORKER - SANTA CLARA COUNTY LOP

Entity Title: Not reported

Affiliation Address: 1555 Berger Drive, Suite 300

Affiliation City: SAN JOSE Affiliation State: CA

Affiliation Country: Not reported Affiliation Zip: Not reported 4089183400 Affiliation Phone:

B23 ESTENSEN MOTOR SERVICE

1009002800 **EDR Hist Auto** 160 W JULIAN ST N/A

< 1/8 0.054 mi.

ESE

Site 10 of 15 in cluster B 287 ft.

SAN JOSE, CA

Relative: Higher

EDR Hist Auto

Year: Name: Type: Actual:

1950 **ESTENSEN MOTOR SERVICE GASOLINE STATIONS** 85 ft.

> 1989 GARDEN CITY BODY SHOP &G General Automotive Repair Shops 1991 **GARDEN CITY BODY SHOP & GARAGE** General Automotive Repair Shops 1992 **GARDEN CITY BODY SHOP & GARAGE** General Automotive Repair Shops 1993 **GARDEN CITY BODY SHOP & GARAGE** General Automotive Repair Shops

Direction Distance

EDR ID Number Elevation Site **EPA ID Number** Database(s)

B24 BRANDENBURG PROPERTIES LUST S102795416 **ESE**

160 W JULIAN ST N/A

SAN JOSE, CA < 1/8

0.054 mi.

287 ft. Site 11 of 15 in cluster B Relative: LUST SANTA CLARA:

Higher Name: **BRANDENBURG PROPERTIES**

Address: 160 W JULIAN ST Actual: City,State,Zip: SAN JOSE, CA 85 ft.

SANTA CLARA Region: SCVWD ID: 07S1E07H04F Date Closed: 03/27/2002 EDR Link ID: 07S1E07H04F

BRANDENBURG PROPERTIES B25 HIST LUST S105512865 **ESE** 160 W JULIAN ST N/A

SAN JOSE, CA < 1/8

0.054 mi.

Site 12 of 15 in cluster B 287 ft.

HIST LUST SANTA CLARA: Relative:

Higher Name: **Brandenburg Properties** Address: 160 W Julian St Actual: City: San Jose 85 ft.

SANTA CLARA Region:

Region Code: 2

SCVWD ID: 07S1E07H04 Oversite Agency: SFRWQCB

Date Listed: 2001-09-07 00:00:00 Closed Date: 2002-03-27 00:00:00

1009004096 **B26 FOSTER JOHN EDR Hist Auto East**

162 W JULIAN ST N/A

Type:

< 1/8 SAN JOSE, CA

0.055 mi.

290 ft. Site 13 of 15 in cluster B

EDR Hist Auto Relative:

Higher

Year: Name:

Actual: 85 ft. 1935 **FOSTER JOHN AUTOMOBILE REPAIRING**

B27 SAN PEDRO SQUARE RESIDENCES **RCRA NonGen / NLR** 1024764306

East 171 WEST JULIAN < 1/8 SAN JOSE, CA 95110

0.062 mi.

Relative:

329 ft. Site 14 of 15 in cluster B

RCRA NonGen / NLR:

Higher Date Form Received by Agency: 2018-10-09 00:00:00.0

SAN PEDRO SQUARE RESIDENCES Handler Name: Actual:

Handler Address: 171 WEST JULIAN 86 ft.

Handler City, State, Zip: SAN JOSE, CA 95110 EPA ID: CAC002984174 Contact Name: JIM DONAHOE

Contact Address: 411 1ST AVENUE SOUTH, SUITE 650

CAC002984174

MAP FINDINGS Map ID Direction

Distance

EDR ID Number Elevation Site Database(s) **EPA ID Number**

SAN PEDRO SQUARE RESIDENCES (Continued)

1024764306

Contact City, State, Zip: SEATTLE, WA 94070 Contact Telephone: 206-728-6504 Contact Fax: Not reported

Contact Email: JDONAHOE@INTRA-CORP.COM

Contact Title: Not reported EPA Region: 09

Land Type: Not reported

Federal Waste Generator Description: Not a generator, verified

Non-Notifier: Not reported Biennial Report Cycle: Not reported Accessibility: Not reported Active Site Indicator: Handler Activities State District Owner: Not reported State District: Not reported

411 1ST AVENUE SOUTH, SUITE 650 Mailing Address:

Mailing City, State, Zip: SEATTLE, WA 94070

Owner Name: 171 W. JULIAN APARTMENTS INVESTORS

Owner Type: Other

JIM DONAHOE Operator Name:

Operator Type: Other Short-Term Generator Activity: No Importer Activity: No Mixed Waste Generator: No Transporter Activity: No Transfer Facility Activity: No Recycler Activity with Storage: Nο Small Quantity On-Site Burner Exemption: Nο Smelting Melting and Refining Furnace Exemption: No Underground Injection Control: No

Off-Site Waste Receipt: No Universal Waste Indicator: Yes Universal Waste Destination Facility: Yes Federal Universal Waste: No Active Site Fed-Reg Treatment Storage and Disposal Facility: Not reported

Active Site Converter Treatment storage and Disposal Facility: Not reported Active Site State-Reg Treatment Storage and Disposal Facility: Not reported Active Site State-Reg Handler:

Federal Facility Indicator: Not reported Hazardous Secondary Material Indicator: Ν

Sub-Part K Indicator: Not reported

Commercial TSD Indicator: Nο

Treatment Storage and Disposal Type: Not reported 2018 GPRA Permit Baseline: Not on the Baseline 2018 GPRA Renewals Baseline: Not on the Baseline Permit Renewals Workload Universe: Not reported Permit Workload Universe: Not reported Permit Progress Universe: Not reported

Post-Closure Workload Universe: Not reported Closure Workload Universe: Not reported 202 GPRA Corrective Action Baseline: No

Corrective Action Workload Universe: No Subject to Corrective Action Universe: No Non-TSDFs Where RCRA CA has Been Imposed Universe: No TSDFs Potentially Subject to CA Under 3004 (u)/(v) Universe: No TSDFs Only Subject to CA under Discretionary Auth Universe: No

Corrective Action Priority Ranking: No NCAPS ranking

Environmental Control Indicator: No

Direction Distance

EDR ID Number Elevation Site Database(s) **EPA ID Number**

SAN PEDRO SQUARE RESIDENCES (Continued)

1024764306

Institutional Control Indicator: No N/A Human Exposure Controls Indicator: Groundwater Controls Indicator: N/A Operating TSDF Universe:

Not reported Full Enforcement Universe: Not reported

Significant Non-Complier Universe: No Unaddressed Significant Non-Complier Universe: No Addressed Significant Non-Complier Universe: No Significant Non-Complier With a Compliance Schedule Universe: No

Financial Assurance Required: Not reported

2018-11-20 16:29:33.0 Handler Date of Last Change:

Recognized Trader-Importer: No Recognized Trader-Exporter: No Importer of Spent Lead Acid Batteries: No Exporter of Spent Lead Acid Batteries: No Recycler Activity Without Storage: No Manifest Broker: Nο Sub-Part P Indicator: No

Handler - Owner Operator:

Owner/Operator Indicator: Operator Owner/Operator Name: JIM DONAHOE

Legal Status: Other Date Became Current: Not reported Date Ended Current: Not reported

Owner/Operator Address: 411 1ST AVENUE SOUTH, SUITE 650

Owner/Operator City, State, Zip: SEATTLE, WA 94070

Owner/Operator Telephone: 206-728-6504 Owner/Operator Telephone Ext: Not reported Owner/Operator Fax: Not reported Owner/Operator Email: Not reported

Owner/Operator Indicator: Owner

Owner/Operator Name: 171 W. JULIAN APARTMENTS INVESTORS

Legal Status: Other Date Became Current: Not reported Date Ended Current: Not reported

Owner/Operator Address: 411 1ST AVENUE SOUTH, SUITE 650

Owner/Operator City, State, Zip: SEATTLE, WA 94070 Owner/Operator Telephone: 206-728-6504 Owner/Operator Telephone Ext: Not reported Owner/Operator Fax: Not reported Owner/Operator Email: Not reported

Historic Generators:

Receive Date: 2018-10-09 00:00:00.0

Handler Name: SAN PEDRO SQUARE RESIDENCES

Federal Waste Generator Description: Not a generator, verified

State District Owner: Not reported

Large Quantity Handler of Universal Waste: No Recognized Trader Importer: No Recognized Trader Exporter: No Spent Lead Acid Battery Importer: No Spent Lead Acid Battery Exporter: No **Current Record:** Yes

Direction Distance

EDR ID Number Elevation Site Database(s) **EPA ID Number**

SAN PEDRO SQUARE RESIDENCES (Continued)

1024764306

Non Storage Recycler Activity: Not reported Electronic Manifest Broker: Not reported

List of NAICS Codes and Descriptions:

NAICS Code: 56299

NAICS Description: ALL OTHER WASTE MANAGEMENT SERVICES

Facility Has Received Notices of Violations:

Violations: No Violations Found

Evaluation Action Summary:

Evaluations: No Evaluations Found

D28 **BRANDENBURG PROPERTIES** LUST S105512864 ΝE 355 N SAN PEDRO **HIST LUST** N/A

SAN JOSE, CA < 1/8

0.065 mi.

343 ft. Site 1 of 2 in cluster D Relative: LUST SANTA CLARA:

Higher **BRANDENBURG PROPERTIES** Name:

355 N SAN PEDRO Address: Actual: City,State,Zip: SAN JOSE, CA 86 ft. Region: SANTA CLARA SCVWD ID: 07S1E07H02F

Date Closed: 03/27/2002 EDR Link ID: 07S1E07H02F

HIST LUST SANTA CLARA:

Brandenburg Properties Name: 355 N San Pedro Address: City: San Jose Region: SANTA CLARA Region Code:

SCVWD ID: 07S1E07H02 Oversite Agency: SFRWQCB

Date Listed: 2001-09-07 00:00:00 Closed Date: 2002-03-27 00:00:00

B29 BOSSHARDT H C EDR Hist Auto 1009002588

East 299 N SAN PEDRO ST N/A

SAN JOSE, CA < 1/8

0.070 mi.

Site 15 of 15 in cluster B 372 ft.

Relative: **EDR Hist Auto**

Higher

Year: Name: Type: Actual:

GASOLINE AND OIL SERVICE STATIONS 1935 **BOSSHARDT H C** 86 ft.

Direction Distance

Distance Elevation Site EDR ID Number Database(s) EPA ID Number

D30 BRANDENBURG PROPERTIES LUST \$105481885

NE 345 SAN PEDRO N Cortese N/A

< 1/8 SAN JOSE, CA 95113 CERS

0.076 mi.

403 ft. Site 2 of 2 in cluster D

Relative: LUST REG 2:

HigherRegion:2Actual:Facility Id:43-241590 ft.Facility Status:Case ClosedCase Number:Not reported

How Discovered: Tank Closure
Leak Cause: UNK
Leak Source: UNK
Date Leak Confirmed: Not reported
Oversight Program: LUST

Prelim. Site Assesment Wokplan Submitted:
Preliminary Site Assesment Began:
Pollution Characterization Began:
Pollution Remediation Plan Submitted:
Date Remediation Action Underway:
Not reported
Not reported
Not reported
Not reported
Post Remedial Action Monitoring Began:
Not reported

LUST:

Name: BRANDENBURG PROPERTIES

Address: 345 SAN PEDRO N City,State,Zip: SAN JOSE, CA 95113

Lead Agency: SAN FRANCISCO BAY RWQCB (REGION 2)

Case Type: LUST Cleanup Site

Geo Track: http://geotracker.waterboards.ca.gov/profile_report.asp?global_id=T0608568823

Global Id: T0608568823
Latitude: 37.339877
Longitude: -121.896756

Status: Completed - Case Closed

Status Date: 03/27/2002
Case Worker: Not reported
RB Case Number: 43-2415

Local Agency: SANTA CLARA COUNTY LOP

File Location:

Local Case Number:

Potential Media Affect:

Not reported

Not reported

Under Investigation

Potential Contaminants of Concern: Waste Oil / Motor / Hydraulic / Lubricating

Site History: Not reported

LUST:

Global Id: T0608568823

Contact Type: Local Agency Caseworker
Contact Name: UST CASE WORKER

Organization Name: SANTA CLARA COUNTY LOP Address: SANTA CLARA COUNTY LOP 1555 Berger Drive, Suite 300

City: SAN JOSE
Email: Not reported
Phone Number: 4089183400

LUST:

 Global Id:
 T0608568823

 Action Type:
 ENFORCEMENT

 Date:
 03/27/2002

Action: Closure/No Further Action Letter

Direction Distance

Elevation Site Database(s) EPA ID Number

BRANDENBURG PROPERTIES (Continued)

S105481885

EDR ID Number

 Global Id:
 T0608568823

 Action Type:
 ENFORCEMENT

 Date:
 06/03/2005

 Action:
 Other Report

 Global Id:
 T0608568823

 Action Type:
 ENFORCEMENT

 Date:
 03/27/2002

Action: Staff Letter - #43/2415

 Global Id:
 T0608568823

 Action Type:
 Other

 Date:
 08/01/2001

 Action:
 Leak Reported

 Global Id:
 T0608568823

 Action Type:
 ENFORCEMENT

 Date:
 11/14/2001

 Action:
 Staff Letter

Global Id: T0608568823
Action Type: ENFORCEMENT
Date: 03/27/2002

Action: Closure/No Further Action Letter

Global Id: T0608568823
Action Type: RESPONSE
Date: 05/26/2000

Action: Tank Removal Report / UST Sampling Report

Global Id: T0608568823
Action Type: RESPONSE
Date: 08/01/2001

Action: Unauthorized Release Form

 Global Id:
 T0608568823

 Action Type:
 RESPONSE

 Date:
 05/22/2003

Action: Other Report / Document

 Global Id:
 T0608568823

 Action Type:
 RESPONSE

 Date:
 01/01/2001

 Action:
 Correspondence

 Global Id:
 T0608568823

 Action Type:
 RESPONSE

 Date:
 05/10/2000

Action: Soil and Water Investigation Report

Global Id: T0608568823
Action Type: RESPONSE
Date: 11/27/2001

Action: CAP/RAP - Other Report

Global Id: T0608568823 Action Type: RESPONSE

Direction Distance

Elevation Site Database(s) EPA ID Number

BRANDENBURG PROPERTIES (Continued)

S105481885

EDR ID Number

Date: 06/03/2005

Action: Other Report / Document

 Global Id:
 T0608568823

 Action Type:
 ENFORCEMENT

 Date:
 03/27/2002

Action: Closure/No Further Action Letter

 Global Id:
 T0608568823

 Action Type:
 Other

 Date:
 03/09/2000

 Action:
 Leak Discovery

 Global Id:
 T0608568823

 Action Type:
 Other

 Date:
 03/09/2000

 Action:
 Leak Stopped

LUST:

Global Id: T0608568823

Status: Open - Case Begin Date

Status Date: 03/09/2000

Global Id: T0608568823

Status: Completed - Case Closed

Status Date: 03/27/2002

CORTESE:

Name: BRANDENBURG PROPERTIES

Address: 345 SAN PEDRO N City,State,Zip: SAN JOSE, CA 95113

Region: CORTESE
Envirostor Id: Not reported
Global ID: T0608568823

Site/Facility Type: LUST CLEANUP SITE

Cleanup Status: COMPLETED - CASE CLOSED

Status Date: Not reported Site Code: Not reported Latitude: Not reported Longitude: Not reported Owner: Not reported Enf Type: Not reported Swat R: Not reported Flag: active Order No: Not reported

Waste Discharge System No:
Effective Date:
Region 2:
WID Id:
Solid Waste Id No:
Waste Management Uit Name:
Not reported
Not reported
Not reported
Not reported
Not reported
Not reported
Active Open

CERS:

Name: BRANDENBURG PROPERTIES

Direction Distance

EDR ID Number Elevation Site Database(s) **EPA ID Number**

BRANDENBURG PROPERTIES (Continued)

S105481885

Address: 345 SAN PEDRO N SAN JOSE, CA 95113 City,State,Zip:

Site ID: 259115 CERS ID: T0608568823

CERS Description: Leaking Underground Storage Tank Cleanup Site

Affiliation:

Affiliation Type Desc: Local Agency Caseworker

Entity Name: UST CASE WORKER - SANTA CLARA COUNTY LOP

Entity Title: Not reported

Affiliation Address: 1555 Berger Drive, Suite 300

Affiliation City: SAN JOSE

Affiliation State: CA

Affiliation Country: Not reported Affiliation Zip: Not reported Affiliation Phone: 4089183400

DE SANTIAGO LAWRENCE 1009001524 **EDR Hist Auto** East 149 W JULIAN ST N/A

SAN JOSE, CA < 1/8

0.084 mi.

E31

Site 1 of 4 in cluster E 446 ft.

EDR Hist Auto Relative:

Higher

Year: Name: Type: Actual:

GASOLINE AND OIL SERVICE STATIONS 1940 ROWE N E 87 ft.

RODRIGUEZ & SONS GASOLINE STATIONS 1950 1955 DE SANTIAGO LAWRENCE **GASOLINE STATIONS**

CITY HEIGHTS @ PELLIER PARK F32 **CUPA Listings** S112345592 **CERS** N/A

SE 175 W ST JAMES ST < 1/8 **SAN JOSE, CA 95110**

0.104 mi.

Site 1 of 2 in cluster F 550 ft. CUPA SANTA CLARA: Relative:

PE#:

Higher CITY HEIGHTS @ PELLIER PARK Name:

Address: 175 W ST JAMES ST Actual: 87 ft. City,State,Zip: SAN JOSE, CA 95110 Region: SANTA CLARA

> Program Description: HMBP FACILITY, 1-3 CHEMICALS

Not reported

Latitude: 37.338403 Longitude: -121.895723 Record ID: PR0401678 Facility ID: FA0269872

CERS:

Name: CITY HEIGHTS @ PELLIER PARK

Address: 175 W ST JAMES ST City, State, Zip: SAN JOSE, CA 95110

Site ID: 19370 10347661 CERS ID:

CERS Description: Chemical Storage Facilities

Direction Distance

Elevation Site Database(s) EPA ID Number

CITY HEIGHTS @ PELLIER PARK (Continued)

S112345592

EDR ID Number

Violations:

Site ID: 19370

Site Name: CITY HEIGHTS @ PELLIER PARK

Violation Date: 12/6/2016

Citation: HSC 6.95 25508(a)(1) - California Health and Safety Code, Chapter

6.95, Section(s) 25508(a)(1)

Violation Description: Failure to complete and electronically submit a site map with all

required content.

Violation Notes: The site map is missing the following elements: -emergency equipment

locations (fire extinguishers, spill kit, etc) -utility shut off

locations

Violation Division: Santa Clara County Environmental Health

Violation Program: HMRRP
Violation Source: CERS

Evaluation:

Eval General Type: Compliance Evaluation Inspection

Eval Date: 12-06-2016

Violations Found: Yes

Eval Type: Routine done by local agency

Eval Notes: On site to conduct a routine hazardous materials business plan

inspection. CERS ID:10347661 Facility's last HMBP submittal was 8/3/16

via FrontCounter Facility has 1 reportable chemical on site: 400 gallons diesel fuel Facility is correctly permitted at BP01 Documented

annual employee training was reviewed on site.

Eval Division: Santa Clara County Environmental Health

Eval Program: HMRRP Eval Source: CERS

Coordinates:

Site ID: 19370

Facility Name: CITY HEIGHTS @ PELLIER PARK

Env Int Type Code: HMBP
Program ID: 10347661
Coord Name: Not reported

Ref Point Type Desc: Center of a facility or station.

Latitude: 37.338050 Longitude: -121.895690

Affiliation:

Affiliation Type Desc: CUPA District

Entity Name: Santa Clara County Environmental Health

Entity Title: Not reported

Affiliation Address: 1555 Berger Drive, Suite 300
Affiliation City: San Jose

Affiliation State: CA
Affiliation Country: Not reported
Affiliation Zip: 95112-2716
Affiliation Phone: (408) 918-3400

Affiliation Type Desc: Facility Mailing Address
Entity Name: Mailing Address
Entity Title: Not reported

Affiliation Address: 2303 Camino Ramon, Suite 201

Affiliation City: SAN RAMON

Direction Distance

Elevation Site Database(s) EPA ID Number

CITY HEIGHTS @ PELLIER PARK (Continued)

S112345592

EDR ID Number

Affiliation State: CA

Affiliation Country: Not reported
Affiliation Zip: 94583
Affiliation Phone: Not reported

Affiliation Type Desc: Environmental Contact
Entity Name: CHRIS CANDY
Entity Title: Not reported

Affiliation Address: 2303 Camino Ramon, Suite 201

Affiliation City: SAN RAMON

Affiliation State: CA

Affiliation Country: Not reported Affiliation Zip: 94583
Affiliation Phone: Not reported

Affiliation Type Desc: Identification Signer

Entity Name: Chris Candy

Entity Title: Building HOA Manager

Affiliation Address: Not reported
Affiliation City: Not reported
Affiliation State: Not reported
Affiliation Country: Not reported
Affiliation Zip: Not reported
Affiliation Phone: Not reported

Affiliation Type Desc: Legal Owner

Entity Name: CITY HEIGHTS HOMEOWNERS ASSOC

Entity Title: Not reported

Affiliation Address: 2303 Camino Ramon, Suite 201

Affiliation City: SAN RAMON

Affiliation State: CA

Affiliation Country: United States
Affiliation Zip: 94583

Affiliation Phone: (925) 824-2888

Affiliation Type Desc: Property Owner

Entity Name: CITY HEIGHTS HOMEOWNERS ASSOCIATION

Entity Title: Not reported

Affiliation Address: 2303 Camino Ramon, Suite 201

Affiliation City: SAN RAMON

Affiliation State: CA

Affiliation Country: United States
Affiliation Zip: 94583

Affiliation Phone: (925) 824-2888

Affiliation Type Desc: Document Preparer

Entity Name: Chris Candy **Entity Title:** Not reported Affiliation Address: Not reported Affiliation City: Not reported Affiliation State: Not reported Affiliation Country: Not reported Not reported Affiliation Zip: Affiliation Phone: Not reported

Affiliation Type Desc: Operator

Entity Name: C/O THE BRIDGEPORT CO

Direction Distance

EDR ID Number Elevation Site Database(s) **EPA ID Number**

CITY HEIGHTS @ PELLIER PARK (Continued)

S112345592

Entity Title: Not reported Affiliation Address: Not reported Affiliation City: Not reported Affiliation State: Not reported Affiliation Country: Not reported Affiliation Zip: Not reported Affiliation Phone: (925) 824-2888

Affiliation Type Desc: Parent Corporation

Entity Name: CITY HEIGHTS @ PELLIER PARK

Entity Title: Not reported Affiliation Address: Not reported Affiliation City: Not reported Affiliation State: Not reported Affiliation Country: Not reported Affiliation Zip: Not reported Affiliation Phone: Not reported

S122499594 F33 CITY HEIGHTS@PELLIER PARK HAZMAT N/A

SE 175 W ST JAMES ST HIRISE < 1/8 SAN JOSE, CA 95110

0.104 mi.

550 ft. Site 2 of 2 in cluster F SAN JOSE HAZMAT: Relative:

Higher Name: CITY HEIGHTS@PELLIER PARK Address: 175 W ST JAMES ST HIRISE Actual: City,State,Zip: SAN JOSE, CA 95110 87 ft.

Region: SAN JOSE File Num: 411341

Class: Auto Wrecking/Misc Simple Facility

G34 **CITY OF SAN JOSE - FIRE STATION #01 CUPA Listings** S121287899

East 255 N MARKET ST < 1/8 SAN JOSE, CA 95110

0.105 mi.

Site 1 of 8 in cluster G 553 ft. Relative: CUPA SANTA CLARA:

Higher CITY OF SAN JOSE - FIRE STATION #01 Name:

255 N MARKET ST Address: Actual: SAN JOSE, CA 95110 City,State,Zip: 86 ft. Region: SANTA CLARA

> PE#: Not reported Program Description: HMBP FACILITY, 1-3 CHEMICALS

Latitude: 37.338761 -121.894662 Longitude: Record ID: PR0397248 Facility ID: FA0264897

CERS:

Name: CITY OF SAN JOSE - FIRE STATION #01

Address: 255 N MARKET ST SAN JOSE, CA 95110 City,State,Zip:

Site ID: 106366 **CERS**

N/A

Direction Distance

Elevation Site Database(s) EPA ID Number

CITY OF SAN JOSE - FIRE STATION #01 (Continued)

S121287899

EDR ID Number

CERS ID: 10349731

CERS Description: Chemical Storage Facilities

Violations:

Site ID: 106366

Site Name: CITY OF San Jose - FIRE STATION #01

Violation Date: 9/25/2018

Citation: HSC 6.95 25508(a)(1) - California Health and Safety Code, Chapter

6.95, Section(s) 25508(a)(1)

Violation Description: Failure to complete and electronically submit a site map with all

required content.

Violation Notes: Facility site map is missing an emergency staging area and emergency

response equipment. Facility failed to update the site map to reflect the conversion to B20 BioDiesel. Submit an updated map that includes

current stored fuels and all required elements to Front Counter.

Violation Division: Santa Clara County Environmental Health

Violation Program: HMRRP Violation Source: CERS

Site ID: 106366

Site Name: CITY OF San Jose - FIRE STATION #01

Violation Date: 9/25/2018

Citation: HSC 6.95 25508.2 - California Health and Safety Code, Chapter 6.95,

Section(s) 25508.2

Violation Description: Failure to annually review and electronically certify that the

business plan is complete and accurate on or before the annual due

date.

Violation Notes: As per CERS, intervals between 2016 and 2017 HMBP submittals were more

than 12 months apart. 2016 submittal was certified in August, but 2017 was not submitted until December. Ensure that all future HMBP annual reviews are completed and electronically submitted within 12 months of

the previous submission.

Violation Division: Santa Clara County Environmental Health

Violation Program: HMRRP Violation Source: CERS

Site ID: 106366

Site Name: CITY OF San Jose - FIRE STATION #01

Violation Date: 9/25/2018

Citation: HSC 6.95 25508(a)(1) - California Health and Safety Code, Chapter

6.95, Section(s) 25508(a)(1)

Violation Description: Failure to establish and electronically submit an adequate training

program in safety procedures in the event of a release or threatened

release of a hazardous material.

Violation Notes: Facility is conducting safety tailgate meetings and site-specific

emergency response training, but failed to document the training sessions or the employees that attended. Ensure that training is conducted annually and made available for review during an inspection. Provide documentation that all employees have been trained on emergency response in the event of a release and related site-specific

safety protocols to the inspector.

Violation Division: Santa Clara County Environmental Health

Violation Program: HMRRP Violation Source: CERS

Evaluation:

Eval General Type: Compliance Evaluation Inspection

Direction Distance

Elevation Site Database(s) EPA ID Number

CITY OF SAN JOSE - FIRE STATION #01 (Continued)

S121287899

EDR ID Number

Eval Date: 09-25-2018 Violations Found: Yes

Eval Type: Routine done by local agency

Eval Notes: A Hazardous Material Business Plan (HMBP) inspection was conducted

with Mickey Pierce on 9/24/2018 and the report was given on today's date. The facility submitted an HMBP on 12/21/2017 via Front Counter. CERS ID 10349731. The facility owner is also the property owner. The following reportable hazardous materials were observed at the time of the inspection: 1. New fuels: -1000 gallon tank of B20 BioDiesel Note: Please provide clarification on the product(s) stored in the various fuel tanks, including the generator belly tank. The tank labeling, site map and inventory have conflicting information. While these fuels are similar in use, they are different chemicals and have different hazards associated with them. In order to reduce future confusion, it is recommended to update the labels on the fuel tanks to reflect the common or product name as it is listed on the Safety Data Sheet. Noted

that the main tank is not fitted with a visual overfill indicator

[Truncated]

Eval Division: Santa Clara County Environmental Health

Eval Program: HMRRP Eval Source: CERS

Coordinates:

Site ID: 106366

Facility Name: CITY OF San Jose - FIRE STATION #01

Env Int Type Code: HMBP
Program ID: 10349731
Coord Name: Not reported

Ref Point Type Desc: Center of a facility or station.

Latitude: 37.338820 Longitude: -121.894640

Affiliation:

Affiliation Type Desc: Environmental Contact
Entity Name: Randy Sommers
Entity Title: Not reported

Affiliation Address: 1661 Senter Rd, Bldg A, Third Floor

Affiliation City:

Affiliation State:

Affiliation Country:

Not reported

Affiliation Country: Not reported
Affiliation Zip: 95112
Affiliation Phone: Not reported

Affiliation Type Desc: Identification Signer
Entity Name: Randy Sommers
Entity Title: Facility Maintenance Sup

Affiliation Address:
Affiliation City:
Affiliation State:
Affiliation Country:
Affiliation Country:
Affiliation Zip:
Affiliation Phone:
Not reported
Not reported
Not reported
Not reported

Affiliation Type Desc: Operator

Entity Name: City of San Jose Fire Department

Entity Title: Not reported

Direction Distance

Elevation Site Database(s) EPA ID Number

CITY OF SAN JOSE - FIRE STATION #01 (Continued)

S121287899

EDR ID Number

Affiliation Address:

Affiliation City:

Affiliation State:

Affiliation Country:

Affiliation Zip:

Affiliation Zip:

Affiliation Phone:

Not reported

Affiliation Type Desc: **Document Preparer** Entity Name: Randy Sommers **Entity Title:** Not reported Affiliation Address: Not reported Affiliation City: Not reported Affiliation State: Not reported Affiliation Country: Not reported Affiliation Zip: Not reported Affiliation Phone: Not reported

Affiliation Type Desc: Facility Mailing Address

Entity Name: Mailing Address
Entity Title: Not reported

Affiliation Address: 1661 Senter Rd, Bldg A, Third Floor

Affiliation City: San Jose
Affiliation State: CA
Affiliation Country: Not reported
Affiliation Zip: 95112
Affiliation Phone: Not reported

Affiliation Type Desc: Parent Corporation

Entity Name: CITY OF SAN JOSE - FIRE DEPARTMENT

Entity Title: Not reported
Affiliation Address: Not reported
Affiliation City: Not reported
Affiliation State: Not reported
Affiliation Country: Not reported
Affiliation Zip: Not reported
Affiliation Phone: Not reported

Affiliation Type Desc: CUPA District

Entity Name: Santa Clara County Environmental Health

Entity Title: Not reported

Affiliation Address: 1555 Berger Drive, Suite 300

Affiliation City: San Jose
Affiliation State: CA

Affiliation Country: Not reported
Affiliation Zip: 95112-2716
Affiliation Phone: (408) 918-3400

Affiliation Type Desc: Legal Owner

Entity Name: City of San Jose Fire Department

Entity Title: Not reported

Affiliation Address: 1661 Senter Rd, Bldg A, Third Floor

Affiliation City: San Jose Affiliation State: CA

Affiliation Country: United States
Affiliation Zip: 95112

Affiliation Phone: (408) 794-7000

Direction Distance

Elevation Site Database(s) EPA ID Number

CITY OF SAN JOSE - FIRE STATION #01 (Continued)

S121287899

EDR ID Number

Affiliation Type Desc: Property Owner
Entity Name: City of San Jose
Entity Title: Not reported
Affiliation Address: 200 E. Santa Clara St

Affiliation City: San Jose
Affiliation State: CA
Affiliation Country: United States

Affiliation Country: United State: Affiliation Zip: 95112

Affiliation Phone: (408) 535-3500

H35 COLLEGE PARK LUST \$107142608

NNW 190 RYLAND STREET Cortese N/A

< 1/8 SAN JOSE, CA 95110 CERS

0.105 mi.

554 ft. Site 1 of 19 in cluster H

Relative: LUST SANTA CLARA:

HigherName:COLLEGE PARKActual:Address:190 RYLAND ST91 ft.City,State,Zip:SAN JOSE, CA

 City,State,Zip:
 SAN JOSE, CA

 Region:
 SANTA CLARA

 SCVWD ID:
 07S1E07H07F

 Date Closed:
 06/28/2005

 EDR Link ID:
 07S1E07H07F

LUST:

Name: COLLEGE PARK
Address: 190 RYLAND STREET
City,State,Zip: SAN JOSE, CA 95110
Lead Agency: SANTA CLARA COUNTY LOP

Case Type: LUST Cleanup Site

Geo Track: http://geotracker.waterboards.ca.gov/profile_report.asp?global_id=T0608502142

Global Id: T0608502142 Latitude: 37.341264 Longitude: -121.898804

Status: Completed - Case Closed

Status Date: 06/28/2005
Case Worker: UST
RB Case Number: Not reported

Local Agency: SANTA CLARA COUNTY LOP

File Location: Not reported Local Case Number: Not reported

Potential Media Affect: Other Groundwater (uses other than drinking water)

Potential Contaminants of Concern: Diesel
Site History: Not reported

LUST:

Global Id: T0608502142

Contact Type: Regional Board Caseworker
Contact Name: Regional Water Board

Organization Name: SAN FRANCISCO BAY RWQCB (REGION 2)

Address: 1515 CLAY ST SUITE 1400

City: OAKLAND Email: Not reported Phone Number: Not reported

Global Id: T0608502142

Direction Distance Elevation

ation Site Database(s) EPA ID Number

COLLEGE PARK (Continued)

S107142608

EDR ID Number

Contact Type: Local Agency Caseworker
Contact Name: UST CASE WORKER
Organization Name: SANTA CLARA COUNTY LOP

Address: 1555 Berger Drive, Suite 300

City: SAN JOSE
Email: Not reported
Phone Number: 4089183400

LUST:

 Global Id:
 T0608502142

 Action Type:
 Other

 Date:
 11/05/2003

 Action:
 Leak Reported

 Global Id:
 T0608502142

 Action Type:
 RESPONSE

 Date:
 05/30/2002

Action: Unauthorized Release Form

 Global Id:
 T0608502142

 Action Type:
 ENFORCEMENT

 Date:
 06/28/2005

Action: Closure/No Further Action Letter

 Global Id:
 T0608502142

 Action Type:
 RESPONSE

 Date:
 10/28/2003

Action: Unauthorized Release Form

 Global Id:
 T0608502142

 Action Type:
 Other

 Date:
 07/15/2003

 Action:
 Leak Discovery

 Global Id:
 T0608502142

 Action Type:
 REMEDIATION

 Date:
 07/15/2003

 Action:
 Not reported

LUST:

Global Id: T0608502142

Status: Open - Case Begin Date

Status Date: 07/15/2003

Global Id: T0608502142

Status: Open - Site Assessment

Status Date: 06/27/2005

Global Id: T0608502142

Status: Completed - Case Closed

Status Date: 06/28/2005

CORTESE:

Name: COLLEGE PARK
Address: 190 RYLAND STREET

Direction Distance

EDR ID Number Elevation Site Database(s) **EPA ID Number**

COLLEGE PARK (Continued)

S107142608

SAN JOSE, CA 95110 City, State, Zip:

CORTESE Region: Envirostor Id: Not reported Global ID: T0608502142

LUST CLEANUP SITE Site/Facility Type:

Cleanup Status: **COMPLETED - CASE CLOSED**

Status Date: Not reported Site Code: Not reported Latitude: Not reported Longitude: Not reported Not reported Owner: Not reported Enf Type: Not reported Swat R: Flag: active Order No: Not reported Not reported Waste Discharge System No: Effective Date: Not reported Region 2: Not reported WID Id: Not reported Solid Waste Id No: Not reported Waste Management Uit Name: Not reported File Name: Active Open

CERS:

COLLEGE PARK Name: Address: 190 RYLAND STREET City, State, Zip: SAN JOSE, CA 95110

Site ID: 246790 CERS ID: T0608502142

CERS Description: Leaking Underground Storage Tank Cleanup Site

Affiliation:

Affiliation Type Desc: Local Agency Caseworker

UST CASE WORKER - SANTA CLARA COUNTY LOP Entity Name:

Entity Title: Not reported

Affiliation Address: 1555 Berger Drive, Suite 300

Affiliation City: SAN JOSE Affiliation State: CA

Not reported Affiliation Country: Not reported Affiliation Zip: 4089183400 Affiliation Phone:

Affiliation Type Desc: Regional Board Caseworker

Regional Water Board - SAN FRANCISCO BAY RWQCB (REGION 2) **Entity Name:**

Entity Title: Not reported

Affiliation Address: 1515 CLAY ST SUITE 1400

Affiliation City: OAKLAND Affiliation State: CA

Affiliation Country: Not reported Affiliation Zip: Not reported Affiliation Phone: Not reported

Direction Distance

Distance EDR ID Number Elevation Site EDR ID Number Database(s) EPA ID Number

H36 PACIFIC GAS & ELECTRIC COMPANY 31209025 INSIGHT PR RCRA NonGen / NLR 1026169049
NNW 200 RYLAND STREET CAC003069097

< 1/8 SAN JOSE, CA 95110

0.109 mi.

578 ft. Site 2 of 19 in cluster H
Relative: RCRA NonGen / NLR:

Higher Date Form Received by Agency: 2020-06-02 00:00:00.0

Actual: Handler Name: PACIFIC GAS & ELECTRIC COMPANY 31209025 INSIGHT PROPERTY

91 ft. Handler Address: 200 RYLAND STREET
Handler City, State, Zip: SAN JOSE, CA 95110

 EPA ID:
 CAC003069097

 Contact Name:
 JARETH GROVES

 Contact Address:
 245 MARKET STREET

 Contact City, State, Zip:
 SAN FRANCISCO, CA 94105

Contact Telephone:628-200-1719Contact Fax:Not reportedContact Email:JC2Q@PGE.COMContact Title:Not reported

EPA Region: 09

Land Type: Not reported

Federal Waste Generator Description: Not a generator, verified

Non-Notifier:

Biennial Report Cycle:

Accessibility:

Active Site Indicator:

State District Owner:

State District:

Not reported

Not reported

Not reported

Not reported

Not reported

Not reported

Mailing Address: PG&E MANIFEST - PO BOX 7640
Mailing City, State, Zip: SAN FRANCISCO, CA 94120

Owner Name: PACIFIC GAS & ELECTRIC COMPANY

Owner Type: Other

Operator Name: JARETH GROVES

Operator Type: Other Short-Term Generator Activity: No Importer Activity: No Mixed Waste Generator: No Transporter Activity: No Transfer Facility Activity: No Recycler Activity with Storage: No Small Quantity On-Site Burner Exemption: No Smelting Melting and Refining Furnace Exemption: No **Underground Injection Control:** No Off-Site Waste Receipt: No Universal Waste Indicator: No Universal Waste Destination Facility: No Federal Universal Waste: No

Active Site Fed-Reg Treatment Storage and Disposal Facility:
Active Site Converter Treatment storage and Disposal Facility:
Active Site State-Reg Treatment Storage and Disposal Facility:
Not reported
Not reported

Active Site State-Reg Handler:

Federal Facility Indicator: Not reported

Hazardous Secondary Material Indicator: N

Sub-Part K Indicator: Not reported

Commercial TSD Indicator: No

Treatment Storage and Disposal Type:

2018 GPRA Permit Baseline:

2018 GPRA Renewals Baseline:

Not on the Baseline

Permit Renewals Workload Universe:

Not reported

Not reported

Direction Distance Elevation

ion Site Database(s) EPA ID Number

PACIFIC GAS & ELECTRIC COMPANY 31209025 INSIGHT PROPERTY (Continued)

1026169049

EDR ID Number

Permit Workload Universe:

Permit Progress Universe:

Post-Closure Workload Universe:

Closure Workload Universe:

Not reported
Not reported
Not reported

202 GPRA Corrective Action Baseline:

Corrective Action Workload Universe:

No Subject to Corrective Action Universe:

No Non-TSDFs Where RCRA CA has Been Imposed Universe:

TSDFs Potentially Subject to CA Under 3004 (u)/(v) Universe:

No TSDFs Only Subject to CA under Discretionary Auth Universe:

No

Corrective Action Priority Ranking: No NCAPS ranking

Full Enforcement Universe:

Significant Non-Complier Universe:

Not reported
Not reported
No

Unaddressed Significant Non-Complier Universe: No Addressed Significant Non-Complier Universe: No Significant Non-Complier With a Compliance Schedule Universe: No

Financial Assurance Required: Not reported

Handler Date of Last Change: 2020-06-08 20:36:43.0

Recognized Trader-Importer:

Recognized Trader-Exporter:

No
Importer of Spent Lead Acid Batteries:

No
Exporter of Spent Lead Acid Batteries:

No
Recycler Activity Without Storage:

No
Manifest Broker:

No
Sub-Part P Indicator:

No

Handler - Owner Operator:

Owner/Operator Indicator: Operator

Owner/Operator Name: JARETH GROVES

Legal Status: Other

Date Became Current:

Date Ended Current:

Not reported

Not reported

Owner/Operator Address: 245 MARKET STREET
Owner/Operator City, State, Zip: SAN FRANCISCO, CA 94105

Owner/Operator Telephone: 628-200-1719
Owner/Operator Telephone Ext: Not reported
Owner/Operator Fax: Not reported
Owner/Operator Email: Not reported

Owner/Operator Indicator: Owner

Owner/Operator Name: PACIFIC GAS & ELECTRIC COMPANY

Legal Status:OtherDate Became Current:Not reportedDate Ended Current:Not reportedOwner/Operator Address:77 BEALE ST

Owner/Operator City, State, Zip: SAN FRANCISCO, CA 94105

Owner/Operator Telephone: 628-200-1719
Owner/Operator Telephone Ext: Not reported
Owner/Operator Fax: Not reported
Owner/Operator Email: Not reported

Direction Distance

EDR ID Number Elevation Site Database(s) **EPA ID Number**

PACIFIC GAS & ELECTRIC COMPANY 31209025 INSIGHT PROPERTY (Continued)

1026169049

Historic Generators:

2020-06-02 00:00:00.0 Receive Date:

PACIFIC GAS & ELECTRIC COMPANY 31209025 INSIGHT PROPERTY Handler Name:

Federal Waste Generator Description: Not a generator, verified

State District Owner: Not reported

Large Quantity Handler of Universal Waste: No Recognized Trader Importer: No Recognized Trader Exporter: No Spent Lead Acid Battery Importer: No Spent Lead Acid Battery Exporter: No Current Record: Yes

Non Storage Recycler Activity: Not reported Electronic Manifest Broker: Not reported

List of NAICS Codes and Descriptions:

NAICS Code: 221210

NAICS Description: NATURAL GAS DISTRIBUTION

Facility Has Received Notices of Violations:

Violations: No Violations Found

Evaluation Action Summary:

Evaluations: No Evaluations Found

1007091446 H37 **GUADALUPE RIVER PROJ CONST CONTR 3APH2** RCRA-SQG NNW 200 RYLAND ST CAR000149583

< 1/8 SAN JOSE, CA 95110

0.109 mi.

578 ft. Site 3 of 19 in cluster H

Land Type:

Relative: RCRA-SQG:

Higher Date Form Received by Agency: 2003-12-08 00:00:00.0 Handler Name: GUADALUPE RIVER PROJ CONST CONTR 3APH2 Actual: 91 ft. Handler Address: 200 RYLAND ST

Handler City, State, Zip: SAN JOSE, CA 95110 EPA ID: CAR000149583 LARRY HANSEN Contact Name: Contact Address: 200 RYLAND ST Contact City, State, Zip: SAN JOSE, CA 95110 Contact Telephone: 510-760-9634

Contact Fax: Not reported Contact Email: Not reported Contact Title: Not reported EPA Region: 09

Federal Waste Generator Description: **Small Quantity Generator**

Federal

Not reported Non-Notifier: Biennial Report Cycle: Not reported Not reported Accessibility: Active Site Indicator: Handler Activities State District Owner: Not reported State District: Not reported Mailing Address: 200 RYLAND ST SAN JOSE, CA 95110 Mailing City, State, Zip: UNION PACIFIC RAILROAD Owner Name:

Map ID MAP FINDINGS Direction

EDR ID Number Distance Elevation Site **EPA ID Number** Database(s)

GUADALUPE RIVER PROJ CONST CONTR 3APH2 (Continued)

1007091446

Owner Type: Federal

UNION PACIFIC RAILROAD Operator Name:

Operator Type: Federal Short-Term Generator Activity: No Importer Activity: No Mixed Waste Generator: No Transporter Activity: Yes Transfer Facility Activity: Nο Recycler Activity with Storage: No Small Quantity On-Site Burner Exemption: No Nο

Smelting Melting and Refining Furnace Exemption: **Underground Injection Control:** No Off-Site Waste Receipt: No Universal Waste Indicator: No Universal Waste Destination Facility: No Federal Universal Waste: No

Active Site Fed-Reg Treatment Storage and Disposal Facility: Not reported Active Site Converter Treatment storage and Disposal Facility: Not reported Active Site State-Reg Treatment Storage and Disposal Facility: Not reported

Active Site State-Reg Handler:

Federal Facility Indicator: The land is federally-owned, The site is federally-owned, The site is

federally-operated

Hazardous Secondary Material Indicator:

NN Sub-Part K Indicator: Not reported Commercial TSD Indicator: No Treatment Storage and Disposal Type: Not reported 2018 GPRA Permit Baseline: Not on the Baseline 2018 GPRA Renewals Baseline: Not on the Baseline Permit Renewals Workload Universe: Not reported

Permit Workload Universe: Not reported Permit Progress Universe: Not reported Post-Closure Workload Universe: Not reported Closure Workload Universe: Not reported

202 GPRA Corrective Action Baseline: No Corrective Action Workload Universe: No Subject to Corrective Action Universe: No Non-TSDFs Where RCRA CA has Been Imposed Universe: No TSDFs Potentially Subject to CA Under 3004 (u)/(v) Universe: No TSDFs Only Subject to CA under Discretionary Auth Universe: No

No NCAPS ranking Corrective Action Priority Ranking:

Environmental Control Indicator: Nο Institutional Control Indicator: No Human Exposure Controls Indicator: N/A Groundwater Controls Indicator: N/A

Operating TSDF Universe: Not reported Full Enforcement Universe: Not reported

Significant Non-Complier Universe: No Unaddressed Significant Non-Complier Universe: No Addressed Significant Non-Complier Universe: No Significant Non-Complier With a Compliance Schedule Universe: No

Financial Assurance Required: Not reported

Handler Date of Last Change: 2006-09-05 00:00:00.0

Recognized Trader-Importer: No Recognized Trader-Exporter: No Importer of Spent Lead Acid Batteries: No Exporter of Spent Lead Acid Batteries: No

Recycler Activity Without Storage: Not reported

Distance Elevation Site

Site Database(s) EPA ID Number

GUADALUPE RIVER PROJ CONST CONTR 3APH2 (Continued)

1007091446

EDR ID Number

Manifest Broker: Not reported Sub-Part P Indicator: Not reported

Hazardous Waste Summary:

Waste Code: D008
Waste Description: LEAD

Handler - Owner Operator:

Owner/Operator Indicator: Owner

Owner/Operator Name: UNION PACIFIC RAILROAD

Legal Status: Federal

Date Became Current: 2003-08-14 00:00:00.

 Date Ended Current:
 Not reported

 Owner/Operator Address:
 Not reported

 Owner/Operator City, State, Zip:
 Not reported

 Owner/Operator Telephone:
 Not reported

 Owner/Operator Telephone Ext:
 Not reported

 Owner/Operator Fax:
 Not reported

 Owner/Operator Email:
 Not reported

Owner/Operator Indicator: Operator

Owner/Operator Name: UNION PACIFIC RAILROAD

Legal Status: Federal

Date Became Current: 2003-08-14 00:00:00.

Date Ended Current:

Owner/Operator Address:

Owner/Operator City,State,Zip:

Owner/Operator Telephone:

Owner/Operator Telephone Ext:

Owner/Operator Telephone Ext:

Owner/Operator Fax:

Owner/Operator Fax:

Owner/Operator Email:

Not reported

Not reported

Owner/Operator Indicator: Operator

Owner/Operator Name: UNION PACIFIC RAILROAD

Legal Status: Federal

Date Became Current: 2003-08-14 00:00:00.

Date Ended Current:

Owner/Operator Address:

Owner/Operator City, State, Zip:

Owner/Operator Telephone:

Owner/Operator Telephone Ext:

Owner/Operator Fax:

Owner/Operator Fax:

Not reported

Owner/Operator Fax:

Not reported

Owner/Operator Email:

Not reported

Owner/Operator Indicator: Owner

Owner/Operator Name: UNION PACIFIC RAILROAD

Legal Status: Federal

Date Became Current: 2003-08-14 00:00:00.

Date Ended Current:

Owner/Operator Address:

Owner/Operator City, State, Zip:

Owner/Operator Telephone:

Owner/Operator Telephone Ext:

Owner/Operator Telephone Ext:

Owner/Operator Fax:

Owner/Operator Fax:

Not reported

Not reported

Not reported

Direction Distance

EDR ID Number Elevation Site Database(s) **EPA ID Number**

GUADALUPE RIVER PROJ CONST CONTR 3APH2 (Continued)

1007091446

Historic Generators:

2003-12-08 00:00:00.0 Receive Date: GUADALUPE RIVER PROJ CONST CONTR 3APH2 Handler Name: Federal Waste Generator Description: Small Quantity Generator

State District Owner: Not reported

Large Quantity Handler of Universal Waste: No Recognized Trader Importer: No Recognized Trader Exporter: No Spent Lead Acid Battery Importer: No Spent Lead Acid Battery Exporter: No Current Record: Yes Non Storage Recycler Activity:

Not reported Electronic Manifest Broker: Not reported

Receive Date: 2003-12-08 00:00:00.0 GUADALUPE RIVER PROJ CONST CONTR 3APH2 Handler Name: Federal Waste Generator Description: Large Quantity Generator

State District Owner: Not reported

Large Quantity Handler of Universal Waste: No Recognized Trader Importer: No Recognized Trader Exporter: Nο Spent Lead Acid Battery Importer: No Spent Lead Acid Battery Exporter: No Current Record: No

Non Storage Recycler Activity: Not reported Electronic Manifest Broker: Not reported

List of NAICS Codes and Descriptions:

NAICS Code: 482111

NAICS Description: LINE-HAUL RAILROADS

Facility Has Received Notices of Violations:

Violations: No Violations Found

Evaluation Action Summary:

Evaluations: No Evaluations Found

H38 31209025 INSIGHT PROPERTIES RAILYARD RCRA-LQG 1026171444

NNW **200 RYLAND STREET SAN JOSE, CA 95110** < 1/8

0.109 mi.

578 ft. Site 4 of 19 in cluster H

Relative: RCRA-LQG:

Higher Date Form Received by Agency: 2020-06-01 00:00:00.0 Handler Name: 31209025 INSIGHT PROPERTIES RAILYARD

Actual: Handler Address: 200 RYLAND STREET 91 ft.

Handler City, State, Zip: SAN JOSE, CA 95110 EPA ID: CAP000308833 Contact Name: JARETH GROVES Contact Address: RYLAND STREET Contact City, State, Zip: SAN JOSE, CA 95110

Contact Telephone: 628-200-1719 Contact Fax: Not reported Contact Email: Not reported

CAP000308833

Distance EDR ID Number
Elevation Site EDR ID Number
Database(s) EPA ID Number

31209025 INSIGHT PROPERTIES RAILYARD (Continued)

1026171444

Contact Title: Not reported EPA Region: 09
Land Type: Private

Federal Waste Generator Description: Large Quantity Generator

Non-Notifier:

Not reported
Biennial Report Cycle:

Accessibility:

Active Site Indicator:

State District Owner:

State District:

Mot reported

Not reported

Not reported

Not reported

Not reported

Not reported

Not reported

Po BOX 7640

Mailing City, State, Zip: SAN FRANCISCO, CA 94120

Owner Name: PACIFIC GAS AND ELECTRIC COMPANY

Owner Type: Private

Operator Name: PACIFIC GAS AND ELECTRIC COMPANY

Operator Type: Private Short-Term Generator Activity: Yes Importer Activity: No Mixed Waste Generator: No Transporter Activity: No Transfer Facility Activity: No Recycler Activity with Storage: No Small Quantity On-Site Burner Exemption: No Smelting Melting and Refining Furnace Exemption: No **Underground Injection Control:** No Off-Site Waste Receipt: Nο Universal Waste Indicator: Nο Universal Waste Destination Facility: No Federal Universal Waste: No

Active Site Fed-Reg Treatment Storage and Disposal Facility:
Active Site Converter Treatment storage and Disposal Facility:
Active Site State-Reg Treatment Storage and Disposal Facility:
Not reported
Not reported

Active Site State-Reg Handler:

Federal Facility Indicator: Not reported

Hazardous Secondary Material Indicator: N

Sub-Part K Indicator: Not reported Commercial TSD Indicator: No

Treatment Storage and Disposal Type:

2018 GPRA Permit Baseline:

Not on the Baseline

2018 GPRA Renewals Baseline:

Not on the Baseline

Permit Renewals Workload Universe:

Permit Workload Universe:

Permit Progress Universe:

Post-Closure Workload Universe:

Closure Workload Universe:

Not reported

Corrective Action Workload Universe:

No
Subject to Corrective Action Universe:

No
Non-TSDFs Where RCRA CA has Been Imposed Universe:

No
TSDFs Potentially Subject to CA Under 3004 (u)/(v) Universe:

No
TSDFs Only Subject to CA under Discretionary Auth Universe:

No

Corrective Action Priority Ranking: No NCAPS ranking

Environmental Control Indicator:

Institutional Control Indicator:

Human Exposure Controls Indicator:

Groundwater Controls Indicator:

N/A

Operating TSDF Universe: Not reported

Direction Distance

EDR ID Number Elevation Site Database(s) **EPA ID Number**

31209025 INSIGHT PROPERTIES RAILYARD (Continued)

1026171444

Full Enforcement Universe: Not reported

Significant Non-Complier Universe: No Unaddressed Significant Non-Complier Universe: No Addressed Significant Non-Complier Universe: No Significant Non-Complier With a Compliance Schedule Universe: No

Financial Assurance Required: Not reported

Handler Date of Last Change: 2020-06-04 19:02:17.0

Recognized Trader-Importer: No Recognized Trader-Exporter: No Importer of Spent Lead Acid Batteries: No Exporter of Spent Lead Acid Batteries: Nο Recycler Activity Without Storage: No Manifest Broker: No Sub-Part P Indicator: No

Hazardous Waste Summary:

Waste Code: D008 Waste Description: **LEAD**

Handler - Owner Operator:

Owner/Operator Indicator: Owner

Owner/Operator Name: PACIFIC GAS AND ELECTRIC COMPANY

Legal Status: Private

Date Became Current: 1905-01-01 00:00:00. Date Ended Current: Not reported Owner/Operator Address: 77 BEALE STREET

Owner/Operator City, State, Zip: SAN FRANCISCO, CA 94105

628-200-1719 Owner/Operator Telephone: Owner/Operator Telephone Ext: Not reported Owner/Operator Fax: Not reported Owner/Operator Email: JC2Q@PGE.COM

Owner/Operator Indicator: Operator

Owner/Operator Name: PACIFIC GAS AND ELECTRIC COMPANY

Legal Status: Private

Date Became Current: 1905-01-01 00:00:00. Date Ended Current: Not reported 77 BEALE STREET Owner/Operator Address:

Owner/Operator City, State, Zip: SAN FRANCISCO, CA 94105

Owner/Operator Telephone: 628-200-1719 Owner/Operator Telephone Ext: Not reported Owner/Operator Fax: Not reported Owner/Operator Email: JC2Q@PGE.COM

Historic Generators:

2020-06-01 00:00:00.0 Receive Date:

31209025 INSIGHT PROPERTIES RAILYARD Handler Name:

Federal Waste Generator Description: Large Quantity Generator

Not reported State District Owner:

Large Quantity Handler of Universal Waste: No Recognized Trader Importer: No Recognized Trader Exporter: No Spent Lead Acid Battery Importer: No Spent Lead Acid Battery Exporter: No Current Record: Yes

Direction Distance

EDR ID Number Elevation Site Database(s) **EPA ID Number**

31209025 INSIGHT PROPERTIES RAILYARD (Continued)

1026171444

Non Storage Recycler Activity: No Electronic Manifest Broker: No

List of NAICS Codes and Descriptions:

NAICS Code: 221210

NAICS Description: NATURAL GAS DISTRIBUTION

Facility Has Received Notices of Violations:

Violations: No Violations Found

Evaluation Action Summary:

Evaluations: No Evaluations Found

H39 PACIFIC GAS & ELECTRIC COMPANY (INSIGHT PROPERTIES RCRA NonGen / NLR 1026476929 NNW **200 RYLAND STREET** CAC003082750

SAN JOSE, CA 95110 < 1/8

0.109 mi.

578 ft. Site 5 of 19 in cluster H Relative: RCRA NonGen / NLR:

Higher Date Form Received by Agency: 2020-09-08 00:00:00.0

PACIFIC GAS & ELECTRIC COMPANY (INSIGHT PROPERTIES) Handler Name: Actual:

Handler Address: 200 RYLAND STREET 91 ft. Handler City, State, Zip: SAN JOSE, CA 95110

EPA ID: CAC003082750 Contact Name: JARETH GROVES 245 MARKET ST Contact Address:

Contact City, State, Zip: SAN FRANCISCO, CA 94105

Contact Telephone: 628-200-1719 Contact Fax: Not reported Contact Email: JC2Q@PGE.COM Contact Title: Not reported

EPA Region:

Land Type: Not reported

Federal Waste Generator Description: Not a generator, verified

Non-Notifier: Not reported Biennial Report Cycle: Not reported Accessibility: Not reported Active Site Indicator: Not reported State District Owner: Not reported State District: Not reported

PG&E-MANIFESTS PO BOX 7640 Mailing Address: Mailing City, State, Zip: SAN FRANCISCO, CA 94120

Owner Name: PACIFIC GAS & ELECTRIC COMPANY (INS

Owner Type: Other

Operator Name: JARETH GROVES

Operator Type: Other Short-Term Generator Activity: No Importer Activity: No Mixed Waste Generator: No Transporter Activity: No Transfer Facility Activity: No Recycler Activity with Storage: No Small Quantity On-Site Burner Exemption: No Smelting Melting and Refining Furnace Exemption: No

Direction Distance

EDR ID Number Elevation Site **EPA ID Number** Database(s)

PACIFIC GAS & ELECTRIC COMPANY (INSIGHT PROPERTIES) (Continued)

1026476929

Underground Injection Control: No Off-Site Waste Receipt: No Universal Waste Indicator: No Universal Waste Destination Facility: No Federal Universal Waste: No

Active Site Fed-Reg Treatment Storage and Disposal Facility: Not reported Active Site Converter Treatment storage and Disposal Facility: Not reported Active Site State-Reg Treatment Storage and Disposal Facility: Not reported Active Site State-Reg Handler:

Federal Facility Indicator: Not reported

Hazardous Secondary Material Indicator: Ν

Sub-Part K Indicator: Not reported

Commercial TSD Indicator: No Treatment Storage and Disposal Type: Not reported

2018 GPRA Permit Baseline: Not on the Baseline 2018 GPRA Renewals Baseline: Not on the Baseline Permit Renewals Workload Universe: Not reported Permit Workload Universe: Not reported Permit Progress Universe: Not reported Post-Closure Workload Universe: Not reported Closure Workload Universe: Not reported

202 GPRA Corrective Action Baseline: No Corrective Action Workload Universe: No Subject to Corrective Action Universe: No Non-TSDFs Where RCRA CA has Been Imposed Universe: No TSDFs Potentially Subject to CA Under 3004 (u)/(v) Universe: No TSDFs Only Subject to CA under Discretionary Auth Universe: Nο

Corrective Action Priority Ranking: No NCAPS ranking

Environmental Control Indicator: No Institutional Control Indicator: No N/A Human Exposure Controls Indicator: Groundwater Controls Indicator: N/A

Operating TSDF Universe: Not reported Full Enforcement Universe: Not reported

Significant Non-Complier Universe: No Unaddressed Significant Non-Complier Universe: No Addressed Significant Non-Complier Universe: No Significant Non-Complier With a Compliance Schedule Universe: No

Financial Assurance Required: Not reported

2020-09-20 14:39:25.0 Handler Date of Last Change:

Recognized Trader-Importer: No Recognized Trader-Exporter: No Importer of Spent Lead Acid Batteries: No Exporter of Spent Lead Acid Batteries: Nο Recycler Activity Without Storage: No Manifest Broker: No Sub-Part P Indicator: No

Handler - Owner Operator:

Owner/Operator Indicator: Operator

JARETH GROVES Owner/Operator Name:

Legal Status: Other Date Became Current: Not reported Date Ended Current: Not reported Owner/Operator Address: 245 MARKET ST

Owner/Operator City, State, Zip: SAN FRANCISCO, CA 94105

Direction Distance

EDR ID Number Elevation Site Database(s) **EPA ID Number**

PACIFIC GAS & ELECTRIC COMPANY (INSIGHT PROPERTIES) (Continued)

1026476929

Owner/Operator Telephone: 628-200-1719 Owner/Operator Telephone Ext: Not reported Owner/Operator Fax: Not reported Owner/Operator Email: Not reported

Owner/Operator Indicator: Owner

Owner/Operator Name: PACIFIC GAS & ELECTRIC COMPANY (INS

Legal Status: Other Date Became Current: Not reported Date Ended Current: Not reported 77 BEALE STREET Owner/Operator Address:

Owner/Operator City, State, Zip: SAN FRANCISCO, CA 94105

Owner/Operator Telephone: 628-200-1719 Owner/Operator Telephone Ext: Not reported Owner/Operator Fax: Not reported Owner/Operator Email: Not reported

Historic Generators:

Receive Date: 2020-09-08 00:00:00.0

PACIFIC GAS & ELECTRIC COMPANY (INSIGHT PROPERTIES) Handler Name:

Not a generator, verified Federal Waste Generator Description:

State District Owner: Not reported

Large Quantity Handler of Universal Waste: No Recognized Trader Importer: No Recognized Trader Exporter: No Spent Lead Acid Battery Importer: Nο Spent Lead Acid Battery Exporter: No Current Record: Yes

Non Storage Recycler Activity: Not reported Electronic Manifest Broker: Not reported

List of NAICS Codes and Descriptions:

NAICS Code:

NAICS Description: NATURAL GAS DISTRIBUTION

Facility Has Received Notices of Violations:

Violations: No Violations Found

Evaluation Action Summary:

Evaluations: No Evaluations Found

40 PEERLESS STAGES GARAGE INC **EDR Hist Auto** 1009002411

SSE 296 W ST JAMES ST < 1/8 SAN JOSE, CA

0.119 mi. 627 ft.

Relative: **EDR Hist Auto**

Higher

Year: Name: Type: Actual:

AUTOMOBILE REPAIRING 1975 PEERLESS STAGES GARAGE INC 85 ft.

N/A

Direction Distance

EDR ID Number Elevation Site Database(s) **EPA ID Number**

E41 **BROUSE G C EDR Hist Auto** 1009002527

N/A

N/A

East 299 N MARKET ST SAN JOSE, CA < 1/8

0.120 mi.

631 ft. Site 2 of 4 in cluster E Relative: **EDR Hist Auto**

Higher

Year: Name:

Actual: BROUSE G C **GASOLINE STATIONS** 1950 87 ft.

BROUSE S ASSOCIATED SERVICE E42 **EDR Hist Auto** 1009001848

Type:

295 N MARKET ST **East** < 1/8 SAN JOSE, CA

0.120 mi.

631 ft. Site 3 of 4 in cluster E

Relative: Higher

EDR Hist Auto

Year: Name: Type: Actual:

1935 **ROSENTHAL MAX** GASOLINE AND OIL SERVICE STATIONS 87 ft. 1940

ROSENTHAL MAX GASOLINE AND OIL SERVICE STATIONS

BROUSE S ASSOCIATED SERVICE **GASOLINE STATIONS** 1955 1960 **BROUSE S SERVICE STATION GASOLINE STATIONS GASOLINE STATIONS** 1966 **BROUSE S SERVICE STATION** BROUSE GUY C 1969 Gasoline Service Stations 1970 **BROUSE S SERVICE STATION GASOLINE STATIONS**

BROUSE GUY C Gasoline Service Stations 1971

H43 **SERRA TILE CO INC** HAZMAT S103946121 N/A

NNW 183 RYLAND AV B < 1/8 SAN JOSE, CA 95110

0.124 mi.

656 ft. Site 6 of 19 in cluster H Relative: SAN JOSE HAZMAT:

Higher Name: SERRA TILE CO INC Address: 183 RYLAND AV B Actual:

City,State,Zip: SAN JOSE, CA 95110 91 ft. Region: SAN JOSE

File Num:

Class: Auto Wrecking/Misc Simple Facility

TUC'S AUTO BODY SHOP Name: 183 RYLAND ST A Address: City,State,Zip: SAN JOSE, CA 95110

Region: SAN JOSE File Num: 411038

Auto Body and Paint Class:

Name: YES WELDING 183 RYLAND AV C Address: City,State,Zip: SAN JOSE, CA 95110

Region: SAN JOSE File Num: 406604 Class: Auto Repair

Direction Distance

EDR ID Number Elevation Site Database(s) **EPA ID Number**

144 **ROSENTHAL MAX EDR Hist Auto** 1009000510 NE N/A

395 N MARKET ST SAN JOSE, CA

< 1/8 0.125 mi.

Site 1 of 4 in cluster I 658 ft. Relative: **EDR Hist Auto**

Higher

Year: Name: Type: Actual:

1930 **ROSENTHAL MAX** GASOLINE AND OIL SERVICE STATIONS 95 ft.

E45 **HENRY J J EDR Hist Auto** 1009001514 93 W JULIAN ST **ENE**

N/A

< 1/8 SAN JOSE, CA

0.125 mi.

658 ft. Site 4 of 4 in cluster E Relative: **EDR Hist Auto**

Higher

Year: Name: Type: Actual:

1935 SIGNAL GAS & OIL CO GASOLINE AND OIL SERVICE STATIONS 87 ft.

1940 **HENRY J J** GASOLINE AND OIL SERVICE STATIONS

1950 **OLIVER FRANK GASOLINE STATIONS**

G46 SAN JOSE FIRE MUSEUM **RCRA NonGen / NLR** 1026164020 225 N MARKET ST

CAC003064027

1/8-1/4 SAN JOSE, CA 95110

0.130 mi.

East

Site 2 of 8 in cluster G 684 ft. Relative: RCRA NonGen / NLR:

Higher Date Form Received by Agency: 2020-04-22 00:00:00.0

Handler Name: SAN JOSE FIRE MUSEUM Actual:

225 N MARKET ST Handler Address: 86 ft.

Handler City, State, Zip: SAN JOSE, CA 95110-2410

EPA ID: CAC003064027 Contact Name: **BRAD PAWLOWSKI** Contact Address: 225 N. MARKET STREET SAN JOSE, CA 95112-4305 Contact City, State, Zip:

Contact Telephone: 408-590-9080 Contact Fax: Not reported

Contact Email: BRADP@GARDENCITYCONST.COM

Contact Title: Not reported

EPA Region: 09

Land Type: Not reported

Federal Waste Generator Description: Not a generator, verified Non-Notifier: Not reported

Biennial Report Cycle: Not reported Accessibility: Not reported Active Site Indicator: Not reported State District Owner: Not reported State District: Not reported

Mailing Address: 225 N. MARKET STREET Mailing City, State, Zip: SAN JOSE, CA 95112-4305 Owner Name: SAN JOSE FIRE MUSEUM

Owner Type: Other

BRAD PAWLOWSKI Operator Name:

Operator Type: Other Map ID MAP FINDINGS
Direction

Distance
Elevation Site Database(s)

SAN JOSE FIRE MUSEUM (Continued)

1026164020

EDR ID Number

EPA ID Number

Short-Term Generator Activity: No Importer Activity: No Mixed Waste Generator: Nο Transporter Activity: No Transfer Facility Activity: Nο Recycler Activity with Storage: No Small Quantity On-Site Burner Exemption: No Smelting Melting and Refining Furnace Exemption: Nο **Underground Injection Control:** No Off-Site Waste Receipt: No Universal Waste Indicator: No Universal Waste Destination Facility: No Federal Universal Waste: No

Active Site Fed-Reg Treatment Storage and Disposal Facility:
Active Site Converter Treatment storage and Disposal Facility:
Active Site State-Reg Treatment Storage and Disposal Facility:
Not reported
Not reported

Active Site State-Reg Handler:

Federal Facility Indicator: Not reported

Hazardous Secondary Material Indicator: N

Sub-Part K Indicator: Not reported

Commercial TSD Indicator: No

Treatment Storage and Disposal Type:

2018 GPRA Permit Baseline:

2018 GPRA Renewals Baseline:

Permit Renewals Workload Universe:

Permit Workload Universe:

Permit Progress Universe:

Post-Closure Workload Universe:

Not reported

Not reported

Not reported

Not reported

Closure Workload Universe:

Not reported
202 GPRA Corrective Action Baseline:

Corrective Action Workload Universe:

No
Subject to Corrective Action Universe:

No
No

Non-TSDFs Where RCRA CA has Been Imposed Universe:

No TSDFs Potentially Subject to CA Under 3004 (u)/(v) Universe:

TSDFs Only Subject to CA under Discretionary Auth Universe:

No

Corrective Action Priority Ranking: No NCAPS ranking

Environmental Control Indicator:

Institutional Control Indicator:

Human Exposure Controls Indicator:

No
Groundwater Controls Indicator:

N/A

Operating TSDF Universe:

Full Enforcement Universe:

Not reported
Not reported

Significant Non-Complier Universe: No Unaddressed Significant Non-Complier Universe: No Addressed Significant Non-Complier Universe: No Significant Non-Complier With a Compliance Schedule Universe: No

Financial Assurance Required: Not reported

Handler Date of Last Change: 2020-04-24 18:56:40.0

Recognized Trader-Importer:
Recognized Trader-Exporter:
No
Importer of Spent Lead Acid Batteries:
No
Exporter of Spent Lead Acid Batteries:
No
Recycler Activity Without Storage:
No
Manifest Broker:
No
Sub-Part P Indicator:
No

Distance

Elevation Site Database(s) EPA ID Number

SAN JOSE FIRE MUSEUM (Continued)

1026164020

EDR ID Number

Handler - Owner Operator:

Owner/Operator Indicator: Operator

Owner/Operator Name: BRAD PAWLOWSKI

Legal Status: Other
Date Became Current: Not reported
Date Ended Current: Not reported

Owner/Operator Address: 225 N. MARKET STREET Owner/Operator City, State, Zip: SAN JOSE, CA 95112-4305

Owner/Operator Telephone: 408-590-9080
Owner/Operator Telephone Ext: Not reported
Owner/Operator Fax: Not reported
Owner/Operator Email: Not reported

Owner/Operator Indicator: Owner

Owner/Operator Name: SAN JOSE FIRE MUSEUM

Legal Status:OtherDate Became Current:Not reportedDate Ended Current:Not reported

Owner/Operator Address: 225 N. MARKET STREET Owner/Operator City, State, Zip: SAN JOSE, CA 95112-4305

Owner/Operator Telephone: 408-590-9080
Owner/Operator Telephone Ext: Not reported
Owner/Operator Fax: Not reported
Owner/Operator Email: Not reported

Historic Generators:

Receive Date: 2020-04-22 00:00:00.0

Handler Name: SAN JOSE FIRE MUSEUM

Federal Waste Generator Description: Not a generator, verified

State District Owner: Not reported

Large Quantity Handler of Universal Waste: No Recognized Trader Importer: No Recognized Trader Exporter: No Spent Lead Acid Battery Importer: No Spent Lead Acid Battery Exporter: No Current Record: Yes Non Storage Recycler Activity: Not reported Electronic Manifest Broker: Not reported

List of NAICS Codes and Descriptions:

NAICS Code: 238290

NAICS Description: OTHER BUILDING EQUIPMENT CONTRACTORS

Facility Has Received Notices of Violations:

Violations: No Violations Found

Evaluation Action Summary:

Evaluations: No Evaluations Found

Direction Distance

EDR ID Number Elevation Site **EPA ID Number** Database(s)

G47 SAN JOSE FIRE MUSEUM RCRA NonGen / NLR 1026164022

CAC003064029

East 225 N. MARKET ST 1/8-1/4 SAN JOSE, CA 95112

0.130 mi.

684 ft. Site 3 of 8 in cluster G

Relative: RCRA NonGen / NLR:

Higher Date Form Received by Agency: 2020-04-22 00:00:00.0

Handler Name: SAN JOSE FIRE MUSEUM Actual:

Handler Address: 86 ft.

SAN JOSE, CA 95112 Handler City, State, Zip: EPA ID: CAC003064029 **BRAD PAWLOWSKI** Contact Name: Contact Address: 1661 SENTER RD Contact City, State, Zip: SAN JOSE, CA 95112-2522

Contact Telephone: 408-590-9080 Contact Fax: Not reported

Contact Email: BRADP@GARDENCITYCONST.COM

225 N. MARKET ST

Contact Title: Not reported EPA Region: 09

Land Type: Not reported

Federal Waste Generator Description: Not a generator, verified

Non-Notifier: Not reported Biennial Report Cycle: Not reported Accessibility: Not reported Active Site Indicator: Not reported State District Owner: Not reported Not reported State District: Mailing Address: 1661 SENTER RD

Mailing City, State, Zip: SAN JOSE, CA 95112-2522 Owner Name: SAN JOSE FIRE MUSEUM

Owner Type: Other

Operator Name: **BRAD PAWLOWSKI**

Operator Type: Other Short-Term Generator Activity: No Importer Activity: No Mixed Waste Generator: No Transporter Activity: No Transfer Facility Activity: No Recycler Activity with Storage: No Small Quantity On-Site Burner Exemption: No Smelting Melting and Refining Furnace Exemption: No **Underground Injection Control:** No Off-Site Waste Receipt: No Universal Waste Indicator: No Universal Waste Destination Facility: No

Federal Universal Waste: No Active Site Fed-Reg Treatment Storage and Disposal Facility: Not reported Active Site Converter Treatment storage and Disposal Facility: Not reported Active Site State-Reg Treatment Storage and Disposal Facility: Not reported

Active Site State-Reg Handler:

Federal Facility Indicator: Not reported

Hazardous Secondary Material Indicator: Ν

Sub-Part K Indicator: Not reported

Commercial TSD Indicator: No

Treatment Storage and Disposal Type: Not reported 2018 GPRA Permit Baseline: Not on the Baseline 2018 GPRA Renewals Baseline: Not on the Baseline Permit Renewals Workload Universe: Not reported

Distance
Elevation Site Database(s)

SAN JOSE FIRE MUSEUM (Continued)

1026164022

EDR ID Number

EPA ID Number

Permit Workload Universe:

Permit Progress Universe:

Post-Closure Workload Universe:

Closure Workload Universe:

Not reported
Not reported
Not reported

202 GPRA Corrective Action Baseline:

Corrective Action Workload Universe:

No Subject to Corrective Action Universe:

No Non-TSDFs Where RCRA CA has Been Imposed Universe:

TSDFs Potentially Subject to CA Under 3004 (u)/(v) Universe:

No TSDFs Only Subject to CA under Discretionary Auth Universe:

No

Corrective Action Priority Ranking: No NCAPS ranking

Environmental Control Indicator:

Institutional Control Indicator:

Human Exposure Controls Indicator:

N/A

Groundwater Controls Indicator:

N/A

Operating TSDF Universe:

Full Enforcement Universe:

Not reported

Not reported

Significant Non-Complier Universe: No Unaddressed Significant Non-Complier Universe: No Addressed Significant Non-Complier Universe: No Significant Non-Complier With a Compliance Schedule Universe: No

Financial Assurance Required: Not reported

Handler Date of Last Change: 2020-04-24 18:56:40.0

Recognized Trader-Importer:

Recognized Trader-Exporter:

Importer of Spent Lead Acid Batteries:

Exporter of Spent Lead Acid Batteries:

No
Recycler Activity Without Storage:

No
Manifest Broker:

No

Sub-Part P Indicator: No

Handler - Owner Operator:

Owner/Operator Indicator: Owner

Owner/Operator Name: SAN JOSE FIRE MUSEUM

Legal Status: Other

Date Became Current: Not reported

Date Ended Current: Not reported

Owner/Operator Address: 1661 SENTER RD

Owner/Operator City, State, Zip: SAN JOSE, CA 95112-2522

Owner/Operator Telephone: 408-590-9080
Owner/Operator Telephone Ext: Not reported
Owner/Operator Fax: Not reported
Owner/Operator Email: Not reported

Owner/Operator Indicator: Operator

Owner/Operator Name: BRAD PAWLOWSKI

Legal Status:OtherDate Became Current:Not reportedDate Ended Current:Not reportedOwner/Operator Address:1661 SENTER RD

Owner/Operator City, State, Zip: SAN JOSE, CA 95112-2522

Owner/Operator Telephone: 408-590-9080
Owner/Operator Telephone Ext: Not reported
Owner/Operator Fax: Not reported
Owner/Operator Email: Not reported

Direction Distance

EDR ID Number Elevation Site Database(s) **EPA ID Number**

SAN JOSE FIRE MUSEUM (Continued)

1026164022

S105419810

N/A

HWTS

Historic Generators:

2020-04-22 00:00:00.0 Receive Date:

SAN JOSE FIRE MUSEUM Handler Name:

Federal Waste Generator Description: Not a generator, verified

State District Owner: Not reported

Large Quantity Handler of Universal Waste: No Recognized Trader Importer: No Recognized Trader Exporter: No Spent Lead Acid Battery Importer: No Spent Lead Acid Battery Exporter: No Current Record: Yes

Non Storage Recycler Activity: Not reported Electronic Manifest Broker: Not reported

List of NAICS Codes and Descriptions:

NAICS Code: 238290

NAICS Description: OTHER BUILDING EQUIPMENT CONTRACTORS

Facility Has Received Notices of Violations:

No Violations Found Violations:

Evaluation Action Summary:

Evaluations: No Evaluations Found

CSJ FIRE STATION #1 G48 HAZMAT

1/8-1/4 SAN JOSE, CA 95110

225 N MARKET ST

0.130 mi.

East

684 ft. Site 4 of 8 in cluster G SAN JOSE HAZMAT: Relative:

Higher CSJ FIRE STATION #1 Name: Address: 225 N MARKET ST Actual: 86 ft. City,State,Zip: SAN JOSE, CA 95110

> Region: SAN JOSE File Num: 408640 City Facility Class:

HWTS:

SAN JOSE FIRE MUSEUM Name: 225 N MARKET ST Address:

Address 2: Not reported

SAN JOSE, CA 951102410 City,State,Zip:

EPA ID: CAC003064027 Inactive Date: 07/22/2020 04/22/2020 Create Date: Last Act Date: 07/23/2020 Mailing Name: Not reported

Mailing Address: 225 N. MARKET STREET

Mailing Address 2: Not reported

Mailing City, State, Zip: SAN JOSE, CA 951124305 Owner Name: SAN JOSE FIRE MUSEUM Owner Address: 225 N. MARKET STREET

Owner Address 2: Not reported

Direction Distance

EDR ID Number Elevation Site Database(s) **EPA ID Number**

CSJ FIRE STATION #1 (Continued)

S105419810

Owner City, State, Zip: SAN JOSE, CA 951124305 Contact Name: **BRAD PAWLOWSKI** Contact Address: 225 N. MARKET STREET

Contact Address 2: Not reported

City, State, Zip: SAN JOSE, CA 951124305

NAICS:

EPA ID: CAC003064027 Create Date: 2020-04-22 09:05:19.723

NAICS Code: 238290

NAICS Description: Other Building Equipment Contractors

Issued EPA ID Date: 2020-04-22 09:05:19.72300 Inactive Date: 2020-07-22 09:05:19.72300 Facility Name: SAN JOSE FIRE MUSEUM

Facility Address: 225 N MARKET ST Facility Address 2: Not reported Facility City: SAN JOSE Facility County: Not reported Facility State: CA

Facility Zip: 951102410

EPA ID: CAC003064027 Create Date: 2020-04-22 09:05:19.723

238290

NAICS Code:

NAICS Description: Other Building Equipment Contractors

2020-04-22 09:05:19.72300 Issued EPA ID Date: Inactive Date: 2020-07-22 09:05:19.72300 Facility Name: SAN JOSE FIRE MUSEUM

Facility Address: 225 N MARKET ST Facility Address 2: Not reported SAN JOSE Facility City: Facility County: Not reported

Facility State: CA

951102410 Facility Zip:

SAN JOSE FIRE MUSEUM Name:

Address: 225 N. MARKET ST Address 2: Not reported

City,State,Zip: **SAN JOSE, CA 95112** EPA ID: CAC003064029 Inactive Date: 07/22/2020 Create Date: 04/22/2020 Last Act Date: 07/23/2020 Mailing Name: Not reported Mailing Address: 1661 SENTER RD

Mailing Address 2: BLDG. D1

Mailing City, State, Zip: SAN JOSE, CA 951122522 Owner Name: SAN JOSE FIRE MUSEUM

Owner Address: 1661 SENTER RD

Owner Address 2: BLDG. D1

Owner City, State, Zip: SAN JOSE, CA 951122522 Contact Name: **BRAD PAWLOWSKI** Contact Address: 1661 SENTER RD

Contact Address 2: BLDG. D1

City, State, Zip: SAN JOSE, CA 951122522

NAICS:

Direction Distance

EDR ID Number Elevation Site Database(s) **EPA ID Number**

CSJ FIRE STATION #1 (Continued)

S105419810

S103176876

N/A

CERS

EPA ID: CAC003064029

2020-04-22 09:13:33.270 Create Date:

NAICS Code: 238290

NAICS Description: Other Building Equipment Contractors

Issued EPA ID Date: 2020-04-22 09:13:33.28700 2020-07-22 09:13:33.25700 Inactive Date: SAN JOSE FIRE MUSEUM Facility Name: Facility Address: 225 N. MARKET ST

Facility Address 2: Not reported Facility City: SAN JOSE Facility County: Not reported Facility State: CA Facility Zip: 95112

EPA ID: CAC003064029

Create Date: 2020-04-22 09:13:33.270

NAICS Code: 238290

NAICS Description: Other Building Equipment Contractors

Issued EPA ID Date: 2020-04-22 09:13:33.28700 2020-07-22 09:13:33.25700 Inactive Date: Facility Name: SAN JOSE FIRE MUSEUM Facility Address: 225 N. MARKET ST

Facility Address 2: Not reported Facility City: SAN JOSE Facility County: Not reported

Facility State: CA Facility Zip: 95112

CUPA Listings H49 **YES WELDING** NNW 183 RYLAND ST C

1/8-1/4 SAN JOSE, CA 95110 0.130 mi.

687 ft. Site 7 of 19 in cluster H

Relative: CUPA SANTA CLARA:

Higher Name: YES WELDING Address: 183 RYLAND ST C Actual: SAN JOSE, CA 95110 City,State,Zip: 97 ft. Region: SANTA CLARA

PE#: Not reported

Program Description: HMBP FACILITY, 4-6 CHEMICALS

Latitude: 37.341441 Longitude: -121.899066 PR0402714 Record ID: Facility ID: FA0270516

CERS:

YES WELDING Name: Address: 183 RYLAND ST C SAN JOSE, CA 95110 City,State,Zip:

Site ID: 86846 CERS ID: 10347994

CERS Description: Chemical Storage Facilities

Violations:

Site ID: 86846

Site Name: YES WELDING Map ID MAP FINDINGS
Direction

Distance EDR ID Number Elevation Site EDR ID Number Database(s) EPA ID Number

YES WELDING (Continued) S103176876

Violation Date: 4/18/2017

Citation: HSC 6.95 25508.2 - California Health and Safety Code, Chapter 6.95,

Section(s) 25508.2

Violation Description: Failure to annually review and electronically certify that the

business plan is complete and accurate on or before the annual due

date

Violation Notes: Facility's last electronic HMBP submittal on CERS was 3/27/14 and was

accepted.

Violation Division: Santa Clara County Environmental Health

Violation Program: HMRRP Violation Source: CERS

Site ID: 86846

Site Name: YES WELDING Violation Date: 4/18/2017

Citation: HSC 6.95 25505.1 - California Health and Safety Code, Chapter 6.95,

Section(s) 25505.1

Violation Description: Failure to notify property owner in writing that the business is

subject to the business plan program and has complied with its

provisions.

Violation Notes: Facility did not notify the property owner that they are subject to

HMBP requirements.

Violation Division: Santa Clara County Environmental Health

Violation Program: HMRRP
Violation Source: CERS

Site ID: 86846

Site Name: YES WELDING Violation Date: 4/18/2017

Citation: HSC 6.95 25505(a)(4) - California Health and Safety Code, Chapter

6.95, Section(s) 25505(a)(4)

Violation Description: Failure to provide initial and annual training to all employees in

safety procedures in the event of a release or threatened release of a hazardous material or failure to document and maintain training

records for a minimum of three years.

Violation Notes: No annual training in safety procedures has been documented. Ensure

that annual training for employees covers all the content in the

Hazardous Materials Business Plan and is documented.

Violation Division: Santa Clara County Environmental Health

Violation Program: HMRRP
Violation Source: CERS

Evaluation:

Eval General Type: Compliance Evaluation Inspection

Eval Date: 04-18-2014 Violations Found: No

Eval Type: Routine done by local agency

Eval Notes: NOTE 1: Observed 2 unknown cylinders on property; attempt to identify

contents and return to vendor if possible. If vendor will not accept, dispose of as hazardous waste. NOTE 2: Observed 1x55 gal drum with unknown contents. Drum is in structurally poor condition. Owner states drum was left on-site by previous business (auto repair) and suspects contents to be antifreeze or oil. Arrange for disposal as hazardous waste by a licensed hazardous waste vendor within the next 3 months.

FACILITY CURRENTLY HAS APPROXIMATELY 150 GALLONS OF USED OIL ON-SITE IN A TANK. OWNER'S PERSONAL AND BUSINESS VEHICLES HAVE BEEN SERVICED AT THIS LOCATION. IF YOU INTEND TO CONTINUE THIS PRACTICE, SUBMIT AN

Direction Distance

Elevation Site Database(s) EPA ID Number

YES WELDING (Continued)

S103176876

EDR ID Number

APPLICATION FOR A HAZARDOUS WASTE GENERATOR PERMIT.

Eval Division: Santa Clara County Environmental Health

Eval Program: HMRRP Eval Source: CERS

Eval General Type: Compliance Evaluation Inspection

Eval Date: 04-18-2017 Violations Found: Yes

Eval Type: Routine done by local agency

Eval Notes: On site to conduct a routine hazardous materials business plan

inspection. CERS ID:10347994 Observed the following reportable chemicals on site: 1,842 cf Oxygen 2,100 cf Argon/CO2 1,329 cf

Acetylene

Eval Division: Santa Clara County Environmental Health

Eval Program: HMRRP Eval Source: CERS

Affiliation:

Affiliation Type Desc:

Affiliation Type Desc: CUPA District

Entity Name: Santa Clara County Environmental Health

Legal Owner

Entity Title: Not reported

Affiliation Address: 1555 Berger Drive, Suite 300

Affiliation City: San Jose
Affiliation State: CA
Affiliation Country: Not reported
Affiliation Zip: 95112-2716

 Affiliation Zip:
 95112-2716

 Affiliation Phone:
 (408) 918-3400

YES WELDING Entity Name: Entity Title: Not reported Affiliation Address: 183 RYLAND #C SAN JOSE Affiliation City: Affiliation State: CA Affiliation Country: **United States** Affiliation Zip: 95110 Affiliation Phone: (408) 887-3488

Affiliation Type Desc: Operator Entity Name: juan romero Entity Title: Not reported Affiliation Address: Not reported Affiliation City: Not reported Not reported Affiliation State: Affiliation Country: Not reported Affiliation Zip: Not reported Affiliation Phone: (408) 887-3488

Affiliation Type Desc: Parent Corporation YES WELDING Entity Name: **Entity Title:** Not reported Affiliation Address: Not reported Affiliation City: Not reported Not reported Affiliation State: Affiliation Country: Not reported Affiliation Zip: Not reported Affiliation Phone: Not reported

Direction Distance

Elevation Site Database(s) EPA ID Number

YES WELDING (Continued) S103176876

Affiliation Type Desc: Environmental Contact

Entity Name: juan romero
Entity Title: Not reported
Affiliation Address: 183 RYLAND #C

Affiliation City: San Jose
Affiliation State: CA

Affiliation Country:
Affiliation Zip:
Affiliation Zip:
Affiliation Phone:
Not reported

Affiliation Type Desc: Identification Signer Entity Name: Juan Romero Entity Title: Not reported Affiliation Address: Not reported Affiliation City: Not reported Affiliation State: Not reported Affiliation Country: Not reported Affiliation Zip: Not reported Affiliation Phone: Not reported

Affiliation Type Desc:
Entity Name:
Entity Name:
Mailing Address
Entity Title:
Not reported
Affiliation Address:
Affiliation City:
Affiliation State:

Affiliation Country:

Not reported

Not reported

Not reported

Not reported

Affiliation Country: Not reported
Affiliation Zip: 95110
Affiliation Phone: Not reported

 H50
 SAN JOSE IMPORTS
 CUPA Listings
 \$121469511

 NNW
 183 RYLAND ST C
 N/A

1/8-1/4 0.130 mi.

687 ft. Site 8 of 19 in cluster H

SAN JOSE, CA 95110

Relative: CUPA SANTA CLARA:

 Higher
 Name:
 SAN JOSE IMPORTS

 Actual:
 Address:
 183 RYLAND ST C

 97 ft.
 City,State,Zip:
 SAN JOSE, CA 95110

 Region:
 SANTA CLARA

PE#: 2205

Program Description: GENERATES 100 KG YR TO <5 TONS/YR

 Latitude:
 37.34153

 Longitude:
 -121.899215

 Record ID:
 PR0317324

 Facility ID:
 FA0207166

EDR ID Number

Direction Distance

Distance Elevation Site EDR ID Number

EDR ID Number

EPA ID Number

H51 AA FORKLIFT SERVICE CO CUPA Listings S121469512
NNW 183 RYLAND ST D N/A

183 RYLAND ST D SAN JOSE, CA 95110

1/8-1/4 SAN JOSE, 0.130 mi.

687 ft. Site 9 of 19 in cluster H

Relative: CUPA SANTA CLARA:

Higher Name: AA FORKLIFT SERVICE CO

 Actual:
 Address:
 183 RYLAND ST D

 97 ft.
 City,State,Zip:
 SAN JOSE, CA 95110

 Region:
 SANTA CLARA

PE#: 2205

Program Description: GENERATES 100 KG YR TO <5 TONS/YR

 Latitude:
 37.34153

 Longitude:
 -121.899215

 Record ID:
 PR0317313

 Facility ID:
 FA0207167

H52 TUC'S AUTO BODY & PAINT CUPA Listings S121472529
NNW 183 RYLAND ST A EMI N/A

NNW 183 RYLAND ST A 1/8-1/4 SAN JOSE, CA 95110

0.130 mi.

687 ft. Site 10 of 19 in cluster H

Relative: CUPA SANTA CLARA:

Higher Name: TUC'S AUTO BODY & PAINT Actual: Address: 183 RYLAND ST A

Actual: Address: 183 RYLAND ST A
97 ft. City,State,Zip: SAN JOSE, CA 95110
Region: SANTA CLARA

PE#: 2205

Program Description: GENERATES 100 KG YR TO <5 TONS/YR

 Latitude:
 37.34153

 Longitude:
 -121.899215

 Record ID:
 PR0371198

 Facility ID:
 FA0254471

Name: TUC'S AUTO BODY & PAINT

Address: 183 RYLAND ST A
City,State,Zip: SAN JOSE, CA 95110
Region: SANTA CLARA
PE#: Not reported

Program Description: HMBP FACILITY, 1-3 CHEMICALS

 Latitude:
 37.34153

 Longitude:
 -121.899215

 Record ID:
 PR0396849

 Facility ID:
 FA0254471

EMI:

Name: TUC'S AUTO BODY & PAINT Address: 183 RYLAND ST STE A City,State,Zip: SAN JOSE, CA 95110

 Year:
 2018

 County Code:
 43

 Air Basin:
 SF

 Facility ID:
 17784

 Air District Name:
 BA

 SIC Code:
 7532

Air District Name: BAY AREA AQMD Community Health Air Pollution Info System: Not reported

Direction Distance

EDR ID Number Elevation Site Database(s) **EPA ID Number**

TUC'S AUTO BODY & PAINT (Continued) S121472529

Consolidated Emission Reporting Rule: Not reported Total Organic Hydrocarbon Gases Tons/Yr: 0.0096 Reactive Organic Gases Tons/Yr: 0.00948384 Carbon Monoxide Emissions Tons/Yr: Not reported NOX - Oxides of Nitrogen Tons/Yr: Not reported SOX - Oxides of Sulphur Tons/Yr: Not reported Not reported Particulate Matter Tons/Yr: Part. Matter 10 Micrometers and Smllr Tons/Yr:Not reported

H53 **TUC'S AUTO BODY & PAINT CUPA Listings** S111217002 N/A

NNW 183 RYLAND ST A 1/8-1/4 **SAN JOSE, CA 95110**

0.130 mi.

687 ft. Site 11 of 19 in cluster H

Relative: CUPA SANTA CLARA:

Higher TUC'S AUTO BODY & PAINT Name: Address: 183 RYLAND ST A Actual:

SAN JOSE, CA 95110 City,State,Zip: 97 ft. Region: SANTA CLARA

PE#: 2202

Program Description: GENERATES < 100 KG/YR

Latitude: 37.34153 Longitude: -121.899215 Record ID: PR0380025 Facility ID: FA0259371

H54 **TUC'S AUTO BODY & PAINT** CERS HAZ WASTE S121748647

NNW 183 RYLAND ST A 1/8-1/4 SAN JOSE, CA 95110

0.130 mi.

687 ft. Site 12 of 19 in cluster H

Relative: Higher

CERS HAZ WASTE: Name: TUC'S AUTO BODY & PAINT

Address: 183 RYLAND ST A Actual: City,State,Zip: SAN JOSE, CA 95110 97 ft.

> 163723 Site ID: CERS ID: 10347991

CERS Description: Hazardous Waste Generator

Violations:

Site ID: 163723

TUC'S AUTO BODY & PAINT Site Name:

Violation Date: 8/22/2013

22 CCR 12 66262.34(f) - California Code of Regulations, Title 22, Citation:

Chapter 12, Section(s) 66262.34(f)

Violation Description: Failure to properly label hazardous waste accumulation containers with

the following requirements: "Hazardous Waste", name and address of the generator, physical and chemical characteristics of the Hazardous

Waste, and starting accumulation date.

Violation Notes: Observed the following containers lacking a complete hazardous waste

marking: 1x30 gal paint waste and 1x55 gal filter waste.

Violation Division: Santa Clara County Environmental Health

Violation Program: HW Violation Source: **CERS** N/A

Direction Distance

Elevation Site Database(s) EPA ID Number

TUC'S AUTO BODY & PAINT (Continued)

S121748647

EDR ID Number

Site ID: 163723

Site Name: TUC'S AUTO BODY & PAINT

Violation Date: 8/22/2013

Citation: HSC 6.67 Multiple - California Health and Safety Code, Chapter 6.67,

Section(s) Multiple

Violation Description: Haz Waste Generator Program - Operations/Maintenance - General Violation Notes: Observed the following containers beyond their accumulation time

limit: 1x55 gal container of lacquer thinner dated 12-15-11, 1x 30 gal

container of lacquer thinner dated 5-19-09.

Violation Division: Santa Clara County Environmental Health

Violation Program: HW
Violation Source: CERS

Evaluation:

Eval General Type: Compliance Evaluation Inspection

Eval Date: 08-22-2013 Violations Found: Yes

Eval Type: Routine done by local agency

Eval Notes: Performed a routine hazardous waste inspection consisting of a

walk-through inspection and a review of documents. A review of documents revealed the facility generates less than 100kg/yr. Facility currently has 1x55gal of lacquer waste and 1x55gal spray booth filter waste which subjects the business to the Hazardous Materials Business Plan. Facility states they will dispose of drums and will no longer

handle quantities of those wastes above 30 gallons.

Eval Division: Santa Clara County Environmental Health

Eval Program: HW
Eval Source: CERS

Enforcement Action:

Site ID: 163723

Site Name: TUC'S AUTO BODY & PAINT

Site Address: 183 RYLAND ST A Site City: SAN JOSE

 Site City:
 SAN JOSE

 Site Zip:
 95110

 Enf Action Date:
 08-22-2013

Enf Action Type: Notice of Violation (Unified Program)

Enf Action Description: Notice of Violation Issued by the Inspector at the Time of Inspection

Enf Action Notes: Not reported

Enf Action Division: Santa Clara County Environmental Health

Enf Action Program: HW
Enf Action Source: CERS

Affiliation:

Affiliation Type Desc: Parent Corporation

Entity Name: TUC'S AUTO BODY & PAINT

Entity Title: Not reported
Affiliation Address: Not reported
Affiliation City: Not reported
Affiliation State: Not reported
Affiliation Country: Not reported
Affiliation Zip: Not reported
Affiliation Phone: Not reported

Affiliation Type Desc: Facility Mailing Address

Entity Name: Mailing Address

Direction Distance

EDR ID Number Elevation Site Database(s) **EPA ID Number**

TUC'S AUTO BODY & PAINT (Continued)

S121748647

Entity Title: Not reported Affiliation Address: 183 RYLAND ST #A

SAN JOSE Affiliation City: Affiliation State: CA

Affiliation Country: Not reported 95110-2328 Affiliation Zip: Affiliation Phone: Not reported

Affiliation Type Desc: **CUPA** District

Entity Name: Santa Clara County Environmental Health

Entity Title: Not reported

Affiliation Address: 1555 Berger Drive, Suite 300

Affiliation City: San Jose Affiliation State: CA Affiliation Country: Not reported 95112-2716 Affiliation Zip: Affiliation Phone: (408) 918-3400

Affiliation Type Desc: Legal Owner

NGUYEN, DAT DUC QUOC Entity Name:

Entity Title: Not reported Affiliation Address: 183 RYLAND ST A

Affiliation City: SAN JOSE Affiliation State: CA

United States Affiliation Country:

Affiliation Zip: 95110

Affiliation Phone: (408) 298-7745

H55 **BRIAN'S WELDING CUPA Listings** S102416487 **HAZMAT** N/A

NNW 197 RYLAND ST 1/8-1/4 SAN JOSE, CA 95110

0.132 mi.

697 ft. Site 13 of 19 in cluster H Relative: CUPA SANTA CLARA:

Higher Name: **BRIAN'S WELDING** Address: 197 RYLAND ST Actual: SAN JOSE, CA 95110 City,State,Zip: 92 ft. Region: SANTA CLARA

PE#: Not reported

Program Description: HMBP FACILITY, 4-6 CHEMICALS

Latitude: 37.341515 Longitude: -121.899333 PR0401872 Record ID: Facility ID: FA0269996

SAN JOSE HAZMAT:

BRIAN'S WELDING Name: Address: 197 RYLAND ST SAN JOSE, CA 95110 City,State,Zip:

Region: SAN JOSE File Num: 405497

Class: Metal Plating and Fabrication

Direction Distance

EDR ID Number Elevation Site Database(s) **EPA ID Number**

H56 **SCVTA RYLAND STREET PROPERTY** LUST S106163440 North

UNKNOWN RYLAND ST Cortese N/A

1/8-1/4 SAN JOSE, CA 95110 **CERS**

0.133 mi.

704 ft. Site 14 of 19 in cluster H

Relative: LUST REG 2:

Higher Region: 43-1240 Facility Id: Actual: Facility Status: Case Closed 92 ft. Case Number: 07S1E07H01 How Discovered: Tank Closure

Leak Cause: Structure Failure Leak Source: Tank

Date Leak Confirmed: Not reported Oversight Program: LUST

Prelim. Site Assesment Wokplan Submitted: Not reported Preliminary Site Assesment Began: 9/28/1987 Pollution Characterization Began: 5/17/1988 Pollution Remediation Plan Submitted: 8/16/1988 Date Remediation Action Underway: 12/5/1988 Date Post Remedial Action Monitoring Began: Not reported

LUST:

Name: SCVTA RYLAND STREET PROPERTY

Address: UNKNOWN RYLAND ST SAN JOSE, CA 95110 City, State, Zip:

Lead Agency: SAN FRANCISCO BAY RWQCB (REGION 2)

Case Type: **LUST Cleanup Site**

Geo Track: http://geotracker.waterboards.ca.gov/profile report.asp?global id=T0608501218

Global Id: T0608501218 37.34185 Latitude: Longitude: -121.89815

Status: Completed - Case Closed

Status Date: 06/27/1996 Case Worker: UUU RB Case Number: 43-1240

SANTA CLARA COUNTY LOP Local Agency:

File Location: Not reported Local Case Number: Not reported

Potential Media Affect: Soil

Potential Contaminants of Concern: Waste Oil / Motor / Hydraulic / Lubricating

Site History: Not reported

LUST:

Global Id: T0608501218

Contact Type: Regional Board Caseworker Contact Name: Regional Water Board

Organization Name: SAN FRANCISCO BAY RWQCB (REGION 2)

Address: 1515 CLAY ST SUITE 1400

City: OAKLAND Not reported Email: Phone Number: Not reported

T0608501218 Global Id:

Contact Type: Local Agency Caseworker Contact Name: UST CASE WORKER Organization Name: SANTA CLARA COUNTY LOP Address: 1555 Berger Drive, Suite 300

Direction Distance

Elevation Site Database(s) EPA ID Number

SCVTA RYLAND STREET PROPERTY (Continued)

S106163440

EDR ID Number

City: SAN JOSE
Email: Not reported
Phone Number: 4089183400

LUST:

 Global Id:
 T0608501218

 Action Type:
 Other

 Date:
 01/13/1987

 Action:
 Leak Reported

 Global Id:
 T0608501218

 Action Type:
 ENFORCEMENT

 Date:
 06/27/1996

Action: Closure/No Further Action Letter

 Global Id:
 T0608501218

 Action Type:
 RESPONSE

 Date:
 06/27/1996

Action: Other Report / Document

 Global Id:
 T0608501218

 Action Type:
 Other

 Date:
 05/17/1986

 Action:
 Leak Discovery

 Global Id:
 T0608501218

 Action Type:
 Other

 Date:
 05/17/1986

 Action:
 Leak Stopped

LUST:

Global Id: T0608501218

Status: Open - Case Begin Date

Status Date: 05/17/1986

Global Id: T0608501218

Status: Open - Site Assessment

Status Date: 09/28/1987

Global Id: T0608501218

Status: Open - Site Assessment

Status Date: 05/17/1988

Global Id: T0608501218
Status: Open - Remediation

Status Date: 08/16/1988

Global Id: T0608501218
Status: Open - Remediation

Status Date: 12/05/1988

Global Id: T0608501218

Status: Completed - Case Closed

Status Date: 06/27/1996

Direction Distance

Elevation Site Database(s) EPA ID Number

SCVTA RYLAND STREET PROPERTY (Continued)

S106163440

EDR ID Number

CORTESE:

Name: SCVTA RYLAND STREET PROPERTY

Address: UNKNOWN RYLAND ST City,State,Zip: SAN JOSE, CA 95110

Region: CORTESE
Envirostor Id: Not reported
Global ID: T0608501218

Site/Facility Type: LUST CLEANUP SITE

Cleanup Status: COMPLETED - CASE CLOSED

Status Date: Not reported Site Code: Not reported Latitude: Not reported Longitude: Not reported Owner: Not reported Not reported Enf Type: Swat R: Not reported Flag: active Order No: Not reported Waste Discharge System No: Not reported Not reported Effective Date: Region 2: Not reported WID Id: Not reported Solid Waste Id No: Not reported Not reported Waste Management Uit Name:

CERS:

File Name:

Name: SCVTA RYLAND STREET PROPERTY

Address: UNKNOWN RYLAND ST City, State, Zip: SAN JOSE, CA 95110

Site ID: 228731 CERS ID: T0608501218

CERS Description: Leaking Underground Storage Tank Cleanup Site

Active Open

Affiliation:

Affiliation Type Desc: Regional Board Caseworker

Entity Name: Regional Water Board - SAN FRANCISCO BAY RWQCB (REGION 2)

Entity Title: Not reported

Affiliation Address: 1515 CLAY ST SUITE 1400

Affiliation City: OAKLAND Affiliation State: CA

Affiliation Country: Not reported Affiliation Zip: Not reported Affiliation Phone: Not reported

Affiliation Type Desc: Local Agency Caseworker

Entity Name: UST CASE WORKER - SANTA CLARA COUNTY LOP

Entity Title: Not reported

Affiliation Address: 1555 Berger Drive, Suite 300

Affiliation City: SAN JOSE

Affiliation State: CA

Affiliation Country: Not reported
Affiliation Zip: Not reported
Affiliation Phone: 4089183400

Direction Distance

Distance Elevation Site EDR ID Number Database(s) EPA ID Number

H57 MISSION CITY FUMIGATION CUPA Listings S121474571
NW 211 RYLAND ST HAZMAT N/A

MISSION CITY FUMIGATION

NW 211 RYLAND ST 1/8-1/4 SAN JOSE, CA 95110

0.135 mi.

712 ft. Site 15 of 19 in cluster H

Relative: CUPA SANTA CLARA: Higher Name:

 Actual:
 Address:
 211 RYLAND ST

 90 ft.
 City,State,Zip:
 SAN JOSE, CA 95110

 Region:
 SANTA CLARA

Region: SANTA CLARA
PE#: Not reported

Program Description: HMBP FACILITY, 1-3 CHEMICALS

 Latitude:
 37.341366

 Longitude:
 -121.899787

 Record ID:
 PR0401874

 Facility ID:
 FA0269997

SAN JOSE HAZMAT:

Name: OUT OF BUSINESS Address: 211 RYLAND ST City,State,Zip: SAN JOSE, CA 95110

Region: SAN JOSE File Num: 409929

Class: Misc. Complex firms and labs

Name: OUT OF BUSINESS (RYLAND CUSTOM WELDING)

Address: 211 RYLAND ST City,State,Zip: SAN JOSE, CA 95110

Region: SAN JOSE File Num: 404610

Class: Auto Wrecking/Misc Simple Facility

H58 B & B CONCRETE CONSTRUCTION CUPA Listings S121469598
NW 211 RYLAND ST N/A

NW 211 RYLAND ST 1/8-1/4 SAN JOSE, CA 95110

0.135 mi.

712 ft. Site 16 of 19 in cluster H
Relative: CUPA SANTA CLARA:

Higher Name: B & B CONCRETE CONSTRUCTION

 Actual:
 Address:
 211 RYLAND ST

 90 ft.
 City,State,Zip:
 SAN JOSE, CA 95110

 Region:
 SANTA CLARA

PE#: 2205

Program Description: GENERATES 100 KG YR TO <5 TONS/YR

 Latitude:
 37.341431

 Longitude:
 -121.899527

 Record ID:
 PR0313623

 Facility ID:
 FA0207619

Direction Distance

EDR ID Number Elevation Site Database(s) **EPA ID Number**

H59 RYLAND CUSTOM WELDING, INC **CUPA Listings** S121474592 NW

211 RYLAND ST N/A

SAN JOSE, CA 95110 1/8-1/4

0.135 mi.

Site 17 of 19 in cluster H 712 ft. CUPA SANTA CLARA: Relative:

Higher RYLAND CUSTOM WELDING, INC Name:

Address: 211 RYLAND ST Actual: SAN JOSE, CA 95110 City,State,Zip: 90 ft.

Region: SANTA CLARA PE#: Not reported

Program Description: HMBP FACILITY, 1-3 CHEMICALS

Latitude: 37.341341 -121.899773 Longitude: Record ID: PR0402193 Facility ID: FA0270206

G60 **SAN JOSE FIRE STATION #1** Cortese S125984436

East 201 N MARKET ST 1/8-1/4 SAN JOSE, CA 95110

0.135 mi.

715 ft. Site 5 of 8 in cluster G

Relative: CORTESE: Higher Name: SAN JOSE FIRE STATION #1

Address: 201 N MARKET ST Actual: City,State,Zip: SAN JOSE, CA 95110 86 ft.

Region: CORTESE Envirostor Id: Not reported T0608501618 Global ID:

Site/Facility Type: LUST CLEANUP SITE

Cleanup Status: **COMPLETED - CASE CLOSED**

Status Date: Not reported Site Code: Not reported Latitude: Not reported Longitude: Not reported Owner: Not reported Enf Type: Not reported Not reported Swat R: Flag: active Order No: Not reported

Waste Discharge System No: Not reported Effective Date: Not reported Not reported Region 2: WID Id: Not reported Solid Waste Id No: Not reported Waste Management Uit Name: Not reported File Name: Active Open N/A

Direction Distance

EDR ID Number Elevation Site Database(s) **EPA ID Number**

G61 FIRE STATION 1 HIST UST S118410084 **East** 201 N MARKET ST

N/A

1/8-1/4 SAN JOSE, CA 95110

0.135 mi.

715 ft. Site 6 of 8 in cluster G

HIST UST: Relative: Higher

FIRE STATION 1 Name: 201 N MARKET ST Address: Actual: City,State,Zip: SAN JOSE, CA 95110 86 ft.

File Number: 0002D13B

URL: http://geotracker.waterboards.ca.gov/ustpdfs/pdf/0002D13B.pdf

Region: Not reported Facility ID: Not reported Not reported Facility Type: Other Type: Not reported Contact Name: Not reported Not reported Telephone: Owner Name: Not reported Owner Address: Not reported Owner City, St, Zip: Not reported Total Tanks: Not reported

Tank Num: Not reported Container Num: Not reported Year Installed: Not reported Not reported Tank Capacity: Tank Used for: Not reported Type of Fuel: Not reported Container Construction Thickness: Not reported Leak Detection: Not reported

Click here for Geo Tracker PDF:

G62 **SAN JOSE FIRE STATION #1** HIST CORTESE \$102429918 N/A

East **201 MARKET**

1/8-1/4 **SAN JOSE, CA 95110**

0.135 mi.

Site 7 of 8 in cluster G 715 ft. HIST CORTESE: Relative:

Higher edr_fname: SAN JOSE FIRE STATION #1

edr_fadd1: 201 MARKET Actual:

86 ft. City,State,Zip: SAN JOSE, CA 95110

CORTESE Region: Facility County Code: 43 Reg By: LTNKA Reg Id: 43-1671

Direction Distance

Elevation Site Database(s) **EPA ID Number**

G63 **SAN JOSE FIRE STATION #1** LUST S111760455 **East**

201 N MARKET ST

N/A 1/8-1/4 SAN JOSE, CA 95110

0.135 mi. 715 ft.

LUST: Relative:

Site 8 of 8 in cluster G

Higher SAN JOSE FIRE STATION #1 Name:

Address: 201 N MARKET ST Actual: SAN JOSE, CA 95110 City,State,Zip: 86 ft.

Lead Agency: SANTA CLARA COUNTY LOP

Case Type: LUST Cleanup Site

Geo Track: http://geotracker.waterboards.ca.gov/profile_report.asp?global_id=T0608501618

Global Id: T0608501618 37.3387559057364 Latitude: Longitude: -121.894834041595 Completed - Case Closed Status:

Status Date: 04/03/2000 Case Worker: UST

RB Case Number: Not reported

Local Agency: SANTA CLARA COUNTY LOP

All Files are on GeoTracker or in the Local Agency Database File Location:

Local Case Number: Not reported

Potential Media Affect: Other Groundwater (uses other than drinking water)

Potential Contaminants of Concern: Gasoline Site History: Not reported

LUST:

Global Id: T0608501618

Contact Type: Regional Board Caseworker Contact Name: Regional Water Board

SAN FRANCISCO BAY RWQCB (REGION 2) Organization Name:

Address: 1515 CLAY ST SUITE 1400

City: OAKLAND Email: Not reported Phone Number: Not reported

T0608501618 Global Id:

Local Agency Caseworker Contact Type: **UST CASE WORKER** Contact Name: Organization Name: SANTA CLARA COUNTY LOP Address: 1555 Berger Drive, Suite 300

SAN JOSE City: Not reported Email: Phone Number: 4089183400

LUST:

Global Id: T0608501618 Action Type: Other Date: 05/21/1993 Action: Leak Reported

T0608501618 Global Id: Action Type: **ENFORCEMENT** Date: 11/17/1992

Action: Staff Letter - #26875

Global Id: T0608501618 Action Type: **ENFORCEMENT** **EDR ID Number**

Direction Distance

Elevation Site Database(s) EPA ID Number

SAN JOSE FIRE STATION #1 (Continued)

S111760455

EDR ID Number

Date: 12/18/1998

Action: Staff Letter - #26878

Global Id: T0608501618
Action Type: ENFORCEMENT
Date: 04/03/2000

Action: Closure/No Further Action Letter

Global Id: T0608501618
Action Type: ENFORCEMENT
Date: 03/07/1995

Action: Notice of Responsibility - #39870

 Global Id:
 T0608501618

 Action Type:
 RESPONSE

 Date:
 04/03/2000

Action: Other Report / Document

 Global Id:
 T0608501618

 Action Type:
 RESPONSE

 Date:
 01/01/1993

Action: Soil and Water Investigation Workplan

 Global Id:
 T0608501618

 Action Type:
 RESPONSE

 Date:
 02/25/1999

Action: Other Report / Document

 Global Id:
 T0608501618

 Action Type:
 REMEDIATION

 Date:
 05/20/1993

 Action:
 Excavation

LUST:

Global Id: T0608501618

Status: Open - Case Begin Date

Status Date: 06/21/1992

Global Id: T0608501618

Status: Open - Site Assessment

Status Date: 06/21/1992

Global Id: T0608501618

Status: Open - Site Assessment

Status Date: 06/24/1994

Global Id: T0608501618

Status: Completed - Case Closed

Status Date: 04/03/2000

Direction Distance

Elevation Site Database(s) EPA ID Number

415 COLEMAN AVE

H64 PACIFIC GAS AND ELECTRIC COMPANY SAN JOSE B SUBSTA RCRA NonGen / NLR 1024775940
North 415 COLEMAN AVE CAC002995873

1/8-1/4 SAN JOSE, CA 95110

0.137 mi.

724 ft. Site 18 of 19 in cluster H
Relative: RCRA NonGen / NLR:

Higher Date Form Received by Agency: 2019-01-09 00:00:00.0

Actual: Handler Name: PACIFIC GAS AND ELECTRIC COMPANY SAN JOSE B SUBSTATION

98 ft. Handler Address:

SAN JOSE, CA 95110 Handler City, State, Zip: EPA ID: CAC002995873 Contact Name: DAVID HENDRICKS Contact Address: 111 ALMADEN BLVD. SAN JOSE, CA 95113 Contact City, State, Zip: Contact Telephone: 925-765-9116 Contact Fax: Not reported Contact Email: D5HM@PGE.COM Contact Title: Not reported

EPA Region: 09

Land Type: Not reported

Federal Waste Generator Description: Not a generator, verified

Non-Notifier:

Biennial Report Cycle:

Accessibility:

Active Site Indicator:

State District Owner:

State District:

Mot reported

Not reported

Not reported

Not reported

Not reported

Not reported

Not reported

PO BOX 7640

Mailing City, State, Zip: SAN FRANCISCO, CA 94120

Owner Name: PACIFIC GAS AND ELECTRIC COMPANY

Owner Type: Other

Operator Name: DAVID HENDRICKS
Operator Type: Other

Operator Type: Short-Term Generator Activity: No Importer Activity: No Mixed Waste Generator: No Transporter Activity: No Transfer Facility Activity: No Recycler Activity with Storage: No Small Quantity On-Site Burner Exemption: No Smelting Melting and Refining Furnace Exemption: No **Underground Injection Control:** No Off-Site Waste Receipt: No Universal Waste Indicator: Yes Universal Waste Destination Facility: Yes Federal Universal Waste: No

Active Site Fed-Reg Treatment Storage and Disposal Facility:
Active Site Converter Treatment storage and Disposal Facility:
Active Site State-Reg Treatment Storage and Disposal Facility:
Not reported
Not reported

Active Site State-Reg Handler:

Federal Facility Indicator: Not reported

Hazardous Secondary Material Indicator: N

Sub-Part K Indicator: Not reported

Commercial TSD Indicator: No

Treatment Storage and Disposal Type:

2018 GPRA Permit Baseline:

2018 GPRA Renewals Baseline:

Not on the Baseline

Permit Renewals Workload Universe:

Not reported

Not reported

EDR ID Number

Direction Distance

EDR ID Number Elevation Site Database(s) **EPA ID Number**

PACIFIC GAS AND ELECTRIC COMPANY SAN JOSE B SUBSTATION (Continued)

1024775940

Permit Workload Universe: Not reported Permit Progress Universe: Not reported Post-Closure Workload Universe: Not reported Closure Workload Universe: Not reported

202 GPRA Corrective Action Baseline: No Corrective Action Workload Universe: No Subject to Corrective Action Universe: No Non-TSDFs Where RCRA CA has Been Imposed Universe: No TSDFs Potentially Subject to CA Under 3004 (u)/(v) Universe: No TSDFs Only Subject to CA under Discretionary Auth Universe: No

Corrective Action Priority Ranking: No NCAPS ranking

Environmental Control Indicator: No Institutional Control Indicator: No Human Exposure Controls Indicator: N/A Groundwater Controls Indicator: N/A

Operating TSDF Universe: Not reported Not reported Full Enforcement Universe:

Significant Non-Complier Universe: No Unaddressed Significant Non-Complier Universe: No Addressed Significant Non-Complier Universe: No Significant Non-Complier With a Compliance Schedule Universe: No

Financial Assurance Required: Not reported

Handler Date of Last Change: 2019-02-22 19:39:46.0

Recognized Trader-Importer: No Recognized Trader-Exporter: No Importer of Spent Lead Acid Batteries: No Exporter of Spent Lead Acid Batteries: No Recycler Activity Without Storage: No Manifest Broker: No Sub-Part P Indicator: No

Handler - Owner Operator:

Owner/Operator Indicator: Operator

DAVID HENDRICKS Owner/Operator Name:

Legal Status: Other

Date Became Current: Not reported Date Ended Current: Not reported

111 ALMADEN BLVD. Owner/Operator Address: Owner/Operator City, State, Zip: SAN JOSE, CA 95113 Owner/Operator Telephone: 925-765-9116

Owner/Operator Telephone Ext: Not reported Owner/Operator Fax: Not reported Owner/Operator Email: Not reported

Owner/Operator Indicator: Owner

Owner/Operator Name: PACIFIC GAS AND ELECTRIC COMPANY

Legal Status: Other Date Became Current: Not reported Date Ended Current: Not reported Owner/Operator Address: PO BOX 7640

SAN FRANCISCO, CA 94120 Owner/Operator City, State, Zip:

Owner/Operator Telephone: 925-765-9116 Owner/Operator Telephone Ext: Not reported Owner/Operator Fax: Not reported Owner/Operator Email: Not reported

Direction Distance

EDR ID Number Elevation Site **EPA ID Number** Database(s)

PACIFIC GAS AND ELECTRIC COMPANY SAN JOSE B SUBSTATION (Continued)

1024775940

Historic Generators:

2019-01-09 00:00:00.0 Receive Date:

PACIFIC GAS AND ELECTRIC COMPANY SAN JOSE B SUBSTATION Handler Name:

Federal Waste Generator Description: Not a generator, verified

State District Owner: Not reported

Large Quantity Handler of Universal Waste: No Recognized Trader Importer: No Recognized Trader Exporter: No Spent Lead Acid Battery Importer: No Spent Lead Acid Battery Exporter: No Current Record: Yes

Not reported Non Storage Recycler Activity: Electronic Manifest Broker: Not reported

List of NAICS Codes and Descriptions:

NAICS Code: 221121

NAICS Description: ELECTRIC BULK POWER TRANSMISSION AND CONTROL

Facility Has Received Notices of Violations:

Violations: No Violations Found

Evaluation Action Summary:

Evaluations: No Evaluations Found

H65 PACIFIC GAS AND ELECTRIC COMPANY SAN JOSE B SUB RCRA NonGen / NLR 1025840042 North 415 COLEMAN AVE. CAC003019642

1/8-1/4 **SAN JOSE, CA 95110**

0.137 mi.

724 ft. Site 19 of 19 in cluster H Relative: RCRA NonGen / NLR:

Higher Date Form Received by Agency: 2019-06-13 00:00:00.0

Handler Name: PACIFIC GAS AND ELECTRIC COMPANY SAN JOSE B SUB Actual:

98 ft. Handler Address: 415 COLEMAN AVE.

Handler City, State, Zip: SAN JOSE, CA 95110 EPA ID: CAC003019642 DAVID HENDRICKS Contact Name: Contact Address: 111 ALMADEN BLVD. Contact City, State, Zip: SAN JOSE, CA 95113

Contact Telephone: 925-765-9116 Contact Fax: Not reported D5HM@PGE.COM Contact Email: Contact Title: Not reported

EPA Region: 09

Land Type: Not reported

Federal Waste Generator Description: Not a generator, verified

Non-Notifier: Not reported Biennial Report Cycle: Not reported Accessibility: Not reported Active Site Indicator: Handler Activities State District Owner: Not reported State District: Not reported Mailing Address: PO BOX 7640

SAN FRANCISCO, CA 94120 Mailing City, State, Zip:

Owner Name: PACIFIC GAS AND ELECTRIC COMPANY

Distance EDR ID Number
Elevation Site EDR ID Number
Database(s) EPA ID Number

PACIFIC GAS AND ELECTRIC COMPANY SAN JOSE B SUB (Continued)

1025840042

Owner Type: Other

Operator Name: DAVID HENDRICKS

Operator Type: Other Short-Term Generator Activity: No Importer Activity: No Mixed Waste Generator: No Transporter Activity: No Transfer Facility Activity: Nο Recycler Activity with Storage: No Small Quantity On-Site Burner Exemption: No

Small Quantity On-Site Burner Exemption:

Smelting Melting and Refining Furnace Exemption:

Underground Injection Control:

No
Off-Site Waste Receipt:

Universal Waste Indicator:

Universal Waste Destination Facility:

Federal Universal Waste:

No

Active Site Fed-Reg Treatment Storage and Disposal Facility:
Active Site Converter Treatment storage and Disposal Facility:
Active Site State-Reg Treatment Storage and Disposal Facility:
Not reported
Not reported

Active Site State-Reg Handler: ---

Federal Facility Indicator: Not reported

Hazardous Secondary Material Indicator: N

Sub-Part K Indicator: Not reported

Commercial TSD Indicator: No

Treatment Storage and Disposal Type:

2018 GPRA Permit Baseline:

2018 GPRA Renewals Baseline:

Permit Renewals Workload Universe:

Not on the Baseline

Not on the Baseline

Not reported

Permit Workload Universe:

Permit Progress Universe:

Post-Closure Workload Universe:

Closure Workload Universe:

Not reported

Not reported

Not reported

202 GPRA Corrective Action Baseline:

Corrective Action Workload Universe:

Subject to Corrective Action Universe:

No
Non-TSDFs Where RCRA CA has Been Imposed Universe:

TSDFs Potentially Subject to CA Under 3004 (u)/(v) Universe:

No
TSDFs Only Subject to CA under Discretionary Auth Universe:

No

Corrective Action Priority Ranking: No NCAPS ranking

Environmental Control Indicator:

Institutional Control Indicator:

Human Exposure Controls Indicator:

No
Groundwater Controls Indicator:

N/A

Operating TSDF Universe:

Full Enforcement Universe:

Not reported
Not reported

Significant Non-Complier Universe: No Unaddressed Significant Non-Complier Universe: No Addressed Significant Non-Complier Universe: No Significant Non-Complier With a Compliance Schedule Universe: No

Financial Assurance Required: Not reported

Handler Date of Last Change: 2019-06-27 14:19:57.0

Recognized Trader-Importer:

Recognized Trader-Exporter:

No
Importer of Spent Lead Acid Batteries:

No
Exporter of Spent Lead Acid Batteries:

No
Recycler Activity Without Storage:

No
Manifest Broker:

No

Direction Distance

Elevation Site Database(s) **EPA ID Number**

No

PACIFIC GAS AND ELECTRIC COMPANY SAN JOSE B SUB (Continued)

1025840042

EDR ID Number

Sub-Part P Indicator:

Handler - Owner Operator:

Owner/Operator Indicator: Operator

DAVID HENDRICKS Owner/Operator Name:

Legal Status: Other Date Became Current: Not reported **Date Ended Current:** Not reported

Owner/Operator Address: 111 ALMADEN BLVD. SAN JOSE, CA 95113 Owner/Operator City, State, Zip:

Owner/Operator Telephone: 925-765-9116 Owner/Operator Telephone Ext: Not reported Owner/Operator Fax: Not reported Owner/Operator Email: Not reported

Owner/Operator Indicator: Owner

Owner/Operator Name: PACIFIC GAS AND ELECTRIC COMPANY

Legal Status: Other Date Became Current: Not reported Date Ended Current: Not reported PO BOX 7640 Owner/Operator Address:

Owner/Operator City, State, Zip: SAN FRANCISCO, CA 94120

Owner/Operator Telephone: 925-765-9116 Owner/Operator Telephone Ext: Not reported Owner/Operator Fax: Not reported Owner/Operator Email: Not reported

Historic Generators:

2019-06-13 00:00:00.0 Receive Date: Handler Name: PACIFIC GAS AND ELECTRIC COMPANY SAN JOSE B SUB Federal Waste Generator Description: Not a generator, verified

State District Owner: Not reported

Large Quantity Handler of Universal Waste: No Recognized Trader Importer: No Recognized Trader Exporter: No Spent Lead Acid Battery Importer: No Spent Lead Acid Battery Exporter: No Current Record: Yes

Non Storage Recycler Activity: Not reported Electronic Manifest Broker: Not reported

List of NAICS Codes and Descriptions:

NAICS Code: 221121

ELECTRIC BULK POWER TRANSMISSION AND CONTROL NAICS Description:

Facility Has Received Notices of Violations:

Violations: No Violations Found

Evaluation Action Summary:

No Evaluations Found Evaluations:

Direction Distance

Elevation Site Database(s) **EPA ID Number**

166 **SJRA - VILLA TORINO** S103881009 **HIST LUST** N/A

ENE 340 N MARKET ST 1/8-1/4 SAN JOSE, CA

0.138 mi.

Site 2 of 4 in cluster I 731 ft.

Relative: LUST SANTA CLARA: Higher Name:

SJRA - VILLA TORINO Address: 340 N MARKET ST Actual: SAN JOSE, CA City,State,Zip: 91 ft. SANTA CLARA Region: SCVWD ID: 07S1E08E01F Date Closed: Not reported

HIST LUST SANTA CLARA:

EDR Link ID:

SJRA - Villa Torino Name: 340 N Market St Address: City: San Jose Region: SANTA CLARA

07S1E08E01F

Region Code:

SCVWD ID: 07S1E08E01 Oversite Agency: SFRWQCB

Date Listed: 1988-01-08 00:00:00 Closed Date: Not reported

67 **PG&E-SAN JOSE B SUBSTATION CUPA Listings** S121745102 **HAZMAT**

NW **301 SANTA TERESA ST** 1/8-1/4 SAN JOSE, CA 95110

0.143 mi. 757 ft.

Relative: CUPA SANTA CLARA:

Lower Name: PG&E-SAN JOSE B SUBSTATION

301 SANTA TERESA ST Address: Actual: SAN JOSE, CA 95110 City,State,Zip: 80 ft.

SANTA CLARA Region: PE#: Not reported

Program Description: HMBP FACILITY, 1-3 CHEMICALS

Latitude: 37.3415531 Longitude: -121.9012678 Record ID: PR0397244 Facility ID: FA0264833

SAN JOSE HAZMAT:

PG&E SJ B SUBSTATION Name: Address: 301 SANTA TERESA ST BSUB

City,State,Zip: SAN JOSE, CA 95110

SAN JOSE Region: File Num: 412033

Class: Misc. Complex firms and labs

CERS:

PG&E: SAN JOSE "B" SUBSTATION Name:

Address: 301 SANTA TERESA ST City,State,Zip: SAN JOSE, CA 95110

Site ID: 143488 CERS ID: 10148177 N/A

CERS

EDR ID Number

Direction Distance

EDR ID Number Elevation Site Database(s) **EPA ID Number**

PG&E-SAN JOSE B SUBSTATION (Continued)

S121745102

CERS Description: Chemical Storage Facilities

Affiliation:

CUPA District Affiliation Type Desc:

Entity Name: Santa Clara County Environmental Health

Entity Title: Not reported

Affiliation Address: 1555 Berger Drive, Suite 300

Affiliation City: San Jose Affiliation State: CA

Affiliation Country: Not reported Affiliation Zip: 95112-2716 Affiliation Phone: (408) 918-3400

Facility Mailing Address Affiliation Type Desc:

Entity Name: Mailing Address Not reported Entity Title: Affiliation Address: PO Box 7640 San Francisco Affiliation City:

Affiliation State: CA

Affiliation Country: Not reported Affiliation Zip: 94120 Not reported Affiliation Phone:

Affiliation Type Desc: Identification Signer Entity Name: Isabella Johannes Entity Title: ET/Substation Supervisor

Affiliation Address: Not reported Affiliation City: Not reported Affiliation State: Not reported Affiliation Country: Not reported Affiliation Zip: Not reported Affiliation Phone: Not reported

Affiliation Type Desc: Operator

Entity Name: Pacific Gas & Electric Company

Entity Title: Not reported Affiliation Address: Not reported Not reported Affiliation City: Affiliation State: Not reported Affiliation Country: Not reported Affiliation Zip: Not reported Affiliation Phone: (408) 725-2089

Affiliation Type Desc: Parent Corporation

Entity Name: PG&E Entity Title: Not reported Affiliation Address: Not reported Affiliation City: Not reported Affiliation State: Not reported Affiliation Country: Not reported Affiliation Zip: Not reported Affiliation Phone: Not reported

Affiliation Type Desc: **Environmental Contact Entity Name:** David Hendricks Entity Title: Not reported Affiliation Address: 111 Almaden Blvd.

Affiliation City: San Jose

Direction Distance

EDR ID Number Elevation Site Database(s) **EPA ID Number**

PG&E-SAN JOSE B SUBSTATION (Continued)

S121745102

Affiliation State: CA

Not reported Affiliation Country: 95113 Affiliation Zip: Affiliation Phone: Not reported

Document Preparer Affiliation Type Desc: David Hendricks Entity Name: Entity Title: Not reported Affiliation Address: Not reported Affiliation City: Not reported Affiliation State: Not reported Affiliation Country: Not reported Affiliation Zip: Not reported Affiliation Phone: Not reported

Affiliation Type Desc: Legal Owner

Pacific Gas & Electric Company **Entity Name:**

Entity Title: Not reported

Affiliation Address: c/o Environmental Services, 3401 Crow Canyon Road

Affiliation City: San Ramon

Affiliation State: CA

United States Affiliation Country: Affiliation Zip: 94583 Affiliation Phone: (415) 973-7000

Affiliation Type Desc: **Property Owner**

Entity Name: Pacific Gas & Electric Company

Entity Title: Not reported

Affiliation Address: c/o Environmental Services, 3401 Crow Canyon Road

Affiliation City: San Ramon

Affiliation State: CA

Affiliation Country: **United States** Affiliation Zip: 94583

Affiliation Phone: (415) 973-7000

J68 FMC CORP SAN JOSE ORDNANCE PLT

SSW 333 WEST JULIAN STREET 1/8-1/4 SAN JOSE, CA 95110

0.155 mi.

821 ft. Site 1 of 6 in cluster J

ENVIROSTOR: Relative:

Lower FMC CORP SAN JOSE ORDNANCE PLT Name:

333 WEST JULIAN STREET Address: Actual: City,State,Zip: SAN JOSE, CA 95110 76 ft.

> Facility ID: 43370005 Refer: RWQCB Status: 01/14/1991 Status Date: Site Code: 200225 Site Type: Evaluation Site Type Detailed: Evaluation Acres: 9.2

NPL: NO Regulatory Agencies: HWMP, RWQCB 2 - San Francisco Bay RWQCB 2 - San Francisco Bay Lead Agency:

Program Manager: Not reported

Supervisor: Referred - Not Assigned S106235203

N/A

ENVIROSTOR

CPS-SLIC

CERS

Direction Distance

EDR ID Number Elevation Site Database(s) **EPA ID Number**

FMC CORP SAN JOSE ORDNANCE PLT (Continued)

S106235203

Division Branch: Cleanup Berkeley

Assembly: 27 Senate: 15

Special Program: * Site Char & Assess Grant (CERCLA 104)

Restricted Use: NO

NONE SPECIFIED Site Mgmt Req: Funding: Not reported Latitude: 37.33717 Longitude: -121.8998

APN: 259-24-024, 259-24-025, 259-24-035, 259-30-091

Past Use: AEROSPACE MANUFACTURING/MAINTENANCE, LABORATORIES- UNSPECIFIED,

MANUFACTURING - INDUSTRIAL MACHINERY, RESEARCH - AEROSPACE, RESEARCH

- WEAPONS

Potential COC: Asbestos Containing Materials (ACM Lead Tetrachloroethylene (PCE

TPH-diesel TPH-MOTOR OIL 1,1,1-Trichloroethane (TCA Trichloroethylene

(TCE Vinyl chloride Copper and compounds 1,1-Dichloroethane 1,2-Dichloroethane (EDC 1,1-Dichloroethylene 1,2-Dichloroethylene

(cis 1,2-Dichloroethylene (trans 1,1,2-Trichloroethane

Confirmed COC: Asbestos Containing Materials (ACM 1,1,2-Trichloroethane

Tetrachloroethylene (PCE TPH-diesel 1,1,1-Trichloroethane (TCA Trichloroethylene (TCE Vinyl chloride Copper and compounds 1,1-Dichloroethane 1,2-Dichloroethane (EDC 1,1-Dichloroethylene 1,2-Dichloroethylene (cis 1,2-Dichloroethylene (trans Lead TPH-MOTOR

OIL

OTH, SOIL Potential Description:

Alias Name: SOBRATO DEVELOPMENT COMPANY

Alias Type: Alternate Name Alias Name: 259-24-024 Alias Type: APN Alias Name: 259-24-025 Alias Type: APN Alias Name: 259-24-035 Alias Type: APN Alias Name: 259-30-091 APN Alias Type:

Alias Name: CAD009146952

EPA Identification Number Alias Type:

Alias Name: 200225

Project Code (Site Code) Alias Type:

Alias Name: 43370005

Alias Type: **Envirostor ID Number**

Completed Info:

Completed Area Name: PROJECT WIDE Completed Sub Area Name: Not reported Completed Document Type: Correspondence Completed Date: 01/31/2019

Comments: Referred to R2 Water Board

Completed Area Name: PROJECT WIDE Completed Sub Area Name: Not reported Completed Document Type: * Discovery Completed Date: 10/12/1983

Comments: FACILITY IDENTIFIED ID FROM ERRIS

Completed Area Name: PROJECT WIDE Completed Sub Area Name: Not reported Completed Document Type: Site Screening

Direction Distance Elevation

stance EDR ID Number evation Site Database(s) EPA ID Number

FMC CORP SAN JOSE ORDNANCE PLT (Continued)

S106235203

Completed Date: 01/08/2002

Comments: This site is actively monitored by the RWQCB. There are environmental deed restrictions on the property for soil and groundwater concerns.

Completed Area Name: PROJECT WIDE
Completed Sub Area Name: Not reported
Completed Document Type: Site Screening
Completed Date: 12/31/1997

Comments: Under oversight of RWQCB

Completed Area Name: PROJECT WIDE Completed Sub Area Name: Not reported

Completed Document Type: Preliminary Assessment Report

Completed Date: 04/24/2014
Comments: Not reported

Future Area Name: Not reported Future Sub Area Name: Not reported Future Document Type: Not reported Future Due Date: Not reported Schedule Area Name: Not reported Schedule Sub Area Name: Not reported Not reported Schedule Document Type: Schedule Due Date: Not reported Schedule Revised Date: Not reported

SLIC REG 2:

Region: 2

Facility ID: SL20214832

Facility Status: Post remedial action monitoring

Date Closed: Not reported Local Case #: Not reported How Discovered: RPR

Leak Cause: Not reported
Leak Source: Not reported
Date Confirmed: Not reported

Date Prelim Site Assmnt Workplan Submitted: Not reported Date Preliminary Site Assessment Began: Not reported Date Pollution Characterization Began: Not reported Date Remediation Plan Submitted: Not reported Date Remedial Action Underway: Not reported Date Post Remedial Action Monitoring Began: Not reported

CERS:

Name: FORMER FMC FACILITY - 333 WEST JULIAN

Address: 333 WEST JULIAN STREET City, State, Zip: SAN JOSE, CA 95110

 Site ID:
 233907

 CERS ID:
 SL20214832

 CERS ID:
 Classification

CERS Description: Cleanup Program Site

Affiliation:

Affiliation Type Desc: Regional Board Caseworker

Entity Name: RON GOLOUBOW - SAN FRANCISCO BAY RWQCB (REGION 2)

Entity Title: Not reported

Affiliation Address: 1515 Clay Street Suite 1400

Affiliation City: OAKLAND

Direction Distance

Distance EDR ID Number Elevation Site EDR ID Number Database(s) EPA ID Number

FMC CORP SAN JOSE ORDNANCE PLT (Continued)

S106235203

HWTS

Affiliation State: CA

Affiliation Country: Not reported
Affiliation Zip: Not reported
Affiliation Phone: 5106222442

J69 METRICOM CPS-SLIC S113107647

SSW 333 W JULIAN ST DEED N/A 1/8-1/4 SAN JOSE, CA 95110 HAZNET

0.155 mi.

821 ft. Site 2 of 6 in cluster J

 Relative:
 CPS-SLIC:

 Lower
 Name:

 FORMER FMC FACILITY - 333 WEST JULIAN

Actual: Address: 333 WEST JULIAN STREET 76 ft. City, State, Zip: SAN JOSE, CA 95110

Region: STATE

Facility Status: Completed - Case Closed

Status Date: 05/07/2020
Global Id: SL20214832
Lead Agency: Not reported
Lead Agency Case Number: Not reported
Latitude: 37.3365380457

 Latitude:
 37.3365380457309

 Longitude:
 -121.899254322052

 Case Type:
 Cleanup Program Site

Case Worker: Not reported Local Agency: Not reported RB Case Number: Not reported

File Location: All Files are on GeoTracker or in the Local Agency Database
Potential Media Affected: Aquifer used for drinking water supply, Sediments, Soil, Soil Vapor,

Surface water

Potential Contaminants of Concern: 1,1,1-Trichloroethane (TCA), Other Chlorinated Hydrocarbons,

Trichloroethylene (TCE), Vinyl chloride, Other Petroleum

Site History: The area of the Site is approximately 13 acres, centered on Old West

Julian Street, bounded on the west by the Guadalupe River, on the east by the Guadalupe Parkway (Route 87), on the north by the Union Pacific Railroad, and on the south by West Julian Street. The Site is under development by Sobrato Development Companies (SDC), the current owner. Two buildings and a parking structure have been completed. Construction on a third building was iscontinued prior to completion due to economic reasons. FMC and predecessor companies occupied the Site from the early 1900s through 1986. Manufacturing operations, including production of agricultural machinery, food-processing

including production of agricultural machinery, food-processing equipment, and military tracked vehicles, occurred at the Site beginning in the early 1900s. Manufacturing operations at the Site ceased in 1986 and the facility was leased for warehousing and other storage purposes. In June 1998, FMC sold the property to SDC.FMC initiated environmental investigations at the Site in 1986. Soil sampling in former manufacturing and product storage areas revealed

sampling in former manufacturing and product storage areas revealed the presence of petroleum hydrocarbons, volatile organic compounds (VOCs), and metals. Further investigations included the installation of groundwater monitoring wells that detected VOC constituents in two shallow water-bearing zones beneath the Site. Quarterly groundwater monitoring was conducted from the third quarter of 1989 through the first quarter of 2001. Semi-annual groundwater monitoring and reporting began in April 2001. On June 21, 1989, the State of

California Regional Water Quality Control Board, San Francisco Bay Region (RWQCB) adopted Order Number 89-107, Site Cleanup Requirements Map ID MAP FINDINGS
Direction

Distance Elevation Site

Data

Database(s)

EDR ID Number EPA ID Number

METRICOM (Continued)

S113107647

for FMC Corporation-Ground Systems Division, 333 West Julian Street, San Jose, Santa Clara County (RWQCB, 1989). On August 15, 1990, Order Number 90-122 (RWQCB, 1990) was adopted by the RWQCB, amending Order Number 89-107 with respect to the adoption of final Site cleanup levels. On January 21, 1998, Order Number 98-006 was adopted (RWQCB, 1998) for the Site, amending Orders 89-107 and 90-122 with respect to revising soil cleanup standards and adding additional tasks to protect groundwater and address risks associated with exposure to residual soil contamination. On March 21, 2001, Order No. 01-031, Final Site Cleanup Requirements and Rescission of Orders Nos. 89-107, 90-122, and 98-006 for FMC Corporation, for the property located at 333 West Julian Street, San Jose, Santa Clara County (RWQCB, 2001) was adopted by the RWQCB. This annual compliance report is being submitted to the RWQCB as required by Order No. 01-031, Provision D.5. FMC implemented VOC source removal using a Soil Vapor Extraction system in the southwest portion of the Site from 1991 through March 1994. In addition, a groundwater extraction and treatment system for the A-level aguifer operated at the Site from March 1992 through January 1997, when it was discontinued due to changed groundwater flow directions, limited mass removal over time, and completion of effective source removal. Authorization to discontinue operation of the groundwater extraction and treatment systemwas given by the RWQCB in their letter to FMC, dated January 2, 1997 (RWQCB, 1997). The RWQCB documented the achievement of meeting the Site soil cleanup goals forchlorinated solvents in prior Order No. 98-006. FMC performed a natural attenuation evaluation in 2000 (HSI GeoTrans, 2000) to consider methods of remediating the residual VOCs present in Site groundwater. The evaluation concluded that VOC degradation could be accelerated through the introduction of an electron donor that would enhance the biodegradation. Cheese whey was selected as the electron donor material, and, in accordance with Task C.2. of Order Number 01-031 and the Work Plan for In-Situ Bioremediation Using Cheese Whey Injection (Work Plan) dated May 30, 2001 (GeoTrans, 2001), cheese whey injection was conducted at ten Site monitoring wells and piezometers in July2001 to enhance biodegradation of VOCs in groundwater. Additional cheese whey was injected at nine monitoring wells and piezometers in May 2003 to increase the in-situ reactive zone and further promote an environment for biodegradation. Groundwater sampling was conducted to evaluate the effectiveness of enhanced biodegradation on a monthly basis from September through December 2001, and on a semi-annual basis from March 2002 to March 2005. Discharger was urged to evaluate the site for case closure under the low threat closure criteria in February 2015.

Click here to access the California GeoTracker records for this facility:

DEED:

Name: FORMER FMC FACILITY - 333 WEST JULIAN

Address: 333 WEST JULIAN STREET City,State,Zip: SAN JOSE, CA 95110

Envirostor ID: SL20214832
Area: Not reported
Sub Area: Not reported
Site Type: SLIC

Status: COMPLETED - CASE CLOSED

Agency: SWRCB Covenant Uploaded: Y

Direction Distance

EDR ID Number Elevation Site Database(s) **EPA ID Number**

METRICOM (Continued) S113107647

Deed Date(s): 09/08/1998

File Name: Geotracker Land Use/Deed Restrictions

HAZNET:

Name: **METRICOM** 333 W JULIAN ST Address: Address 2: Not reported

SAN JOSE, CA 951100000 City, State, Zip:

Contact: **TONY MATEUS** Telephone: 4083998229 Mailing Name: Not reported 333 W JULIAN ST Mailing Address:

Year: 2001

Gepaid: CAL000212659 TSD EPA ID: CAD044429835

CA Waste Code: 212 - Oxygenated solvents (acetone, butanol, ethyl acetate, etc.)

Disposal Method: D99 - Disposal, Other

Tons: 0.0245

2001 Year:

CAL000212659 Gepaid: TSD EPA ID: CAT000646117

CA Waste Code: 181 - Other inorganic solid waste

D99 - Disposal, Other Disposal Method:

Tons: 0.825

Year: 2001

Gepaid: CAL000212659 TSD EPA ID: CAT000646117

CA Waste Code: 181 - Other inorganic solid waste

Disposal Method: Tons: 0.1

2001 Year:

CAL000212659 Gepaid: CAD044429835 TSD EPA ID:

CA Waste Code: 724 - Liquids with lead >= 500 Mg./L

Disposal Method: D99 - Disposal, Other

Tons: 0.2293

Year: 2001

Gepaid: CAL000212659 TSD EPA ID: CAD009452657

CA Waste Code: 343 - Unspecified organic liquid mixture

Disposal Method: R01 - Recycler

Tons: 4.08

2001 Year:

CAL000212659 Gepaid: TSD EPA ID: CAD044429835

CA Waste Code: 551 - Laboratory waste chemicals

Disposal Method: D99 - Disposal, Other

Tons: 0.12

Year: 2001

CAL000212659 Gepaid:

Direction Distance

EDR ID Number Elevation Site Database(s) **EPA ID Number**

METRICOM (Continued) S113107647

TSD EPA ID: CAT000646117

CA Waste Code: 352 - Other organic solids Disposal Method: D80 - Disposal, Land Fill

Tons: 0.5

2001 Year:

CAL000212659 Gepaid: TSD EPA ID: CAD044429835

CA Waste Code: 352 - Other organic solids Disposal Method: D99 - Disposal, Other

Tons: 0.035

2001 Year:

Gepaid: CAL000212659 TSD EPA ID: CAD044429835

CA Waste Code: 223 - Unspecified oil-containing waste

Disposal Method: D99 - Disposal, Other

Tons: 0.0834

2000 Year:

Gepaid: CAL000212659 TSD EPA ID: CAD009452657

CA Waste Code: 352 - Other organic solids

Disposal Method: R01 - Recycler

Tons: 0.4

> Click this hyperlink while viewing on your computer to access 3 additional CA HAZNET: record(s) in the EDR Site Report.

Additional Info:

Year: 2000

Gen EPA ID: CAL000212659

Shipment Date: 20001215 Creation Date: 3/22/2001 0:00:00 Receipt Date: 20001219 Manifest ID: 92722390 Trans EPA ID: TNR000009183 Trans Name: Not reported Trans 2 EPA ID: ARD069748191 Trans 2 Name: Not reported TSDF EPA ID: CAD044429835 Trans Name: Not reported TSDF Alt EPA ID: CAD044429835 TSDF Alt Name: Not reported

Waste Code Description: 212 - Oxygenated solvents (acetone, butanol, ethyl acetate, etc.

RCRA Code: D001

D99 - Disposal, Other Meth Code:

Quantity Tons: 0.02 Waste Quantity: 40 Quantity Unit:

Additional Code 1: Not reported Additional Code 2: Not reported Not reported Additional Code 3: Additional Code 4: Not reported Additional Code 5: Not reported

Direction Distance Elevation

ation Site Database(s) EPA ID Number

METRICOM (Continued)

S113107647

EDR ID Number

Shipment Date: 20001215 3/6/2001 0:00:00 Creation Date: Receipt Date: 20001215 Manifest ID: 92722391 Trans EPA ID: TNR000009183 Trans Name: Not reported Trans 2 EPA ID: Not reported Trans 2 Name: Not reported TSDF EPA ID: CAD009452657 Trans Name: Not reported TSDF Alt EPA ID: Not reported Not reported TSDF Alt Name:

Waste Code Description: 352 - Other organic solids

RCRA Code: D001

Meth Code: R01 - Recycler

Quantity Tons:0.4Waste Quantity:800Quantity Unit:P

Additional Code 1: Not reported Additional Code 2: Not reported Additional Code 3: Not reported Additional Code 4: Not reported Additional Code 5: Not reported

Shipment Date: 20001215 Creation Date: 3/22/2001 0:00:00 Receipt Date: 20001219 Manifest ID: 92722390 TNR000009183 Trans EPA ID: Trans Name: Not reported Trans 2 EPA ID: ARD069748191 Trans 2 Name: Not reported TSDF EPA ID: CAD044429835 Trans Name: Not reported TSDF Alt EPA ID: CAD044429835 TSDF Alt Name: Not reported Waste Code Description: 291 - Latex waste RCRA Code: Not reported

Meth Code: D99 - Disposal, Other

Quantity Tons:0.075Waste Quantity:150Quantity Unit:P

Additional Code 1: Not reported
Additional Code 2: Not reported
Additional Code 3: Not reported
Additional Code 4: Not reported
Additional Code 5: Not reported

Shipment Date: 20001215 Creation Date: 3/22/2001 0:00:00 20001219 Receipt Date: Manifest ID: 92722390 TNR000009183 Trans EPA ID: Trans Name: Not reported Trans 2 EPA ID: ARD069748191 Trans 2 Name: Not reported TSDF EPA ID: CAD044429835

Direction Distance

Elevation Site Database(s) EPA ID Number

METRICOM (Continued) S113107647

Trans Name: Not reported
TSDF Alt EPA ID: CAD044429835
TSDF Alt Name: Not reported

Waste Code Description: 352 - Other organic solids

RCRA Code: F003

Meth Code: D99 - Disposal, Other

Quantity Tons:0.0265Waste Quantity:53Quantity Unit:P

Additional Code 1: Not reported Additional Code 2: Not reported Additional Code 3: Not reported Additional Code 4: Not reported Additional Code 5: Not reported Not reported

Additional Info:

TSDF Alt Name:

Year: 2001

Gen EPA ID: CAL000212659

Shipment Date: 20011029 Creation Date: 1/16/2002 0:00:00 Receipt Date: 20011029 Manifest ID: 21404901 CAD004778742 Trans EPA ID: Trans Name: Not reported Trans 2 EPA ID: Not reported Not reported Trans 2 Name: TSDF EPA ID: CAD009452657 Trans Name: Not reported TSDF Alt EPA ID: Not reported

Waste Code Description: 343 - Unspecified organic liquid mixture

Not reported

RCRA Code: D001

Meth Code: R01 - Recycler

Quantity Tons: 4.08
Waste Quantity: 1200
Quantity Unit: G

Additional Code 1: Not reported Additional Code 2: Not reported Additional Code 3: Not reported Additional Code 4: Not reported Additional Code 5: Not reported

Shipment Date: 20010921

Creation Date: 12/17/2001 0:00:00 Receipt Date: Not reported Manifest ID: 21404807 TNR000009183 Trans EPA ID: Not reported Trans Name: Trans 2 EPA ID: Not reported Trans 2 Name: Not reported TSDF EPA ID: CAT000646117 Trans Name: Not reported TSDF Alt EPA ID: Not reported TSDF Alt Name: Not reported

Waste Code Description: 181 - Other inorganic solid waste Organics

RCRA Code: D008

EDR ID Number

Direction Distance

Elevation Site Database(s) EPA ID Number

METRICOM (Continued)

TSDF Alt EPA ID:

TSDF Alt EPA ID:

S113107647

EDR ID Number

Meth Code: - Not reported

Quantity Tons:0.1Waste Quantity:200Quantity Unit:P

Additional Code 1: Not reported Additional Code 2: Not reported Additional Code 3: Not reported Additional Code 4: Not reported Additional Code 5: Not reported

Shipment Date: 20010913 Creation Date: 11/1/2001 0:00:00 Receipt Date: 20010921 Manifest ID: 21404806 TNR000009183 Trans EPA ID: Trans Name: Not reported Trans 2 EPA ID: CAD004778742 Trans 2 Name: Not reported TSDF EPA ID: CAT000646117 Trans Name: Not reported

TSDF Alt Name: Not reported
Waste Code Description: 181 - Other inorganic solid waste Organics

Not reported

RCRA Code: D008

Meth Code: D99 - Disposal, Other

Quantity Tons: 0.175
Waste Quantity: 350
Quantity Unit: P

Additional Code 1: Not reported
Additional Code 2: Not reported
Additional Code 3: Not reported
Additional Code 4: Not reported
Additional Code 5: Not reported

Shipment Date: 20010913 Creation Date: 11/1/2001 0:00:00 Receipt Date: 20010921 Manifest ID: 21404806 TNR000009183 Trans EPA ID: Trans Name: Not reported Trans 2 EPA ID: CAD004778742 Trans 2 Name: Not reported TSDF EPA ID: CAT000646117 Trans Name: Not reported

TSDF Alt Name: Not reported
Waste Code Description: 181 - Other inorganic solid waste Organics

Not reported

RCRA Code: D008

Meth Code: D99 - Disposal, Other

Quantity Tons: 0.5
Waste Quantity: 1000
Quantity Unit: P

Additional Code 1: Not reported Additional Code 2: Not reported Additional Code 3: Not reported Additional Code 4: Not reported Additional Code 5: Not reported Not reported

Direction Distance

EDR ID Number Elevation Site Database(s) **EPA ID Number**

METRICOM (Continued) S113107647

Shipment Date: 20010913

12/17/2001 0:00:00 Creation Date:

Receipt Date: 20010925 Manifest ID: 21404805 Trans EPA ID: TNR000009183 Trans Name: Not reported CAD004778742 Trans 2 EPA ID: Trans 2 Name: Not reported TSDF EPA ID: CAD044429835 Trans Name: Not reported TSDF Alt EPA ID: CAD044429835 TSDF Alt Name: Not reported

Waste Code Description: 724 - Liquids with lead > 500 mg/l

RCRA Code:

Meth Code: D99 - Disposal, Other

Quantity Tons: 0.2293 Waste Quantity: 55 Quantity Unit: G

Additional Code 1: Not reported Additional Code 2: Not reported Additional Code 3: Not reported Additional Code 4: Not reported Additional Code 5: Not reported

Shipment Date: 20010913

Creation Date: 12/17/2001 0:00:00

Receipt Date: 20010925 Manifest ID: 21404805 Trans EPA ID: TNR000009183 Trans Name: Not reported CAD004778742 Trans 2 EPA ID: Trans 2 Name: Not reported TSDF EPA ID: CAD044429835 Trans Name: Not reported TSDF Alt EPA ID: CAD044429835 TSDF Alt Name: Not reported

Waste Code Description: 212 - Oxygenated solvents (acetone, butanol, ethyl acetate, etc.

RCRA Code:

D99 - Disposal, Other Meth Code:

Quantity Tons: 0.02 Waste Quantity: 40 Quantity Unit:

Additional Code 1: Not reported Additional Code 2: Not reported Additional Code 3: Not reported Additional Code 4: Not reported Additional Code 5: Not reported

Shipment Date: 20010913 Creation Date: 11/1/2001 0:00:00 Receipt Date: 20010921 Manifest ID: 21404806 TNR000009183 Trans EPA ID: Trans Name: Not reported Trans 2 EPA ID: CAD004778742 Not reported Trans 2 Name: TSDF EPA ID: CAT000646117

Direction Distance Elevation

EDR ID Number Site Database(s) **EPA ID Number**

METRICOM (Continued) S113107647

Trans Name: Not reported TSDF Alt EPA ID: Not reported Not reported TSDF Alt Name:

Waste Code Description: 181 - Other inorganic solid waste Organics

RCRA Code: D008

D99 - Disposal, Other Meth Code:

Quantity Tons: 0.15 Waste Quantity: 300 Quantity Unit:

Additional Code 1: Not reported Additional Code 2: Not reported Additional Code 3: Not reported Additional Code 4: Not reported Additional Code 5: Not reported

Shipment Date: 20010523

Creation Date: 7/30/2001 0:00:00 20010529 Receipt Date: Manifest ID: 20733879 TNR000009183 Trans EPA ID: Trans Name: Not reported Trans 2 EPA ID: CAD004778742 Trans 2 Name: Not reported

TSDF EPA ID: CAD044429835 Trans Name: Not reported TSDF Alt EPA ID: CAD044429835 TSDF Alt Name: Not reported

Waste Code Description: 551 - Laboratory waste chemicals 561 Detergent and soap

RCRA Code: D001

Meth Code: D99 - Disposal, Other

0.015 Quantity Tons: Waste Quantity: 30 Quantity Unit:

Additional Code 1: Not reported Additional Code 2: Not reported Additional Code 3: Not reported Additional Code 4: Not reported Additional Code 5: Not reported

Shipment Date: 20010523

Creation Date: 7/30/2001 0:00:00

Receipt Date: 20010529 Manifest ID: 20733879 Trans EPA ID: TNR000009183 Trans Name: Not reported CAD004778742 Trans 2 EPA ID: Trans 2 Name: Not reported TSDF EPA ID: CAD044429835 Trans Name: Not reported TSDF Alt EPA ID: CAD044429835 TSDF Alt Name: Not reported

Waste Code Description: 551 - Laboratory waste chemicals 561 Detergent and soap

RCRA Code: F001

Meth Code: D99 - Disposal, Other

Quantity Tons: 0.105 210 Waste Quantity: Quantity Unit: Ρ

Direction Distance

EDR ID Number Elevation Site Database(s) **EPA ID Number**

METRICOM (Continued) S113107647

Additional Code 1: Not reported Additional Code 2: Not reported Additional Code 3: Not reported Additional Code 4: Not reported Additional Code 5: Not reported

20010523 Shipment Date: Creation Date: 7/30/2001 0:00:00 Receipt Date: 20010529 Manifest ID: 20733879 TNR000009183 Trans EPA ID: Not reported Trans Name: CAD004778742 Trans 2 EPA ID: Trans 2 Name: Not reported CAD044429835 TSDF EPA ID: Trans Name: Not reported TSDF Alt EPA ID: CAD044429835 TSDF Alt Name: Not reported

Waste Code Description: 212 - Oxygenated solvents (acetone, butanol, ethyl acetate, etc.

RCRA Code:

Meth Code: D99 - Disposal, Other

Quantity Tons: 0.0045 Waste Quantity: Quantity Unit:

Additional Code 1: Not reported Additional Code 2: Not reported Additional Code 3: Not reported Additional Code 4: Not reported Additional Code 5: Not reported

HWTS:

Name: **METRICOM** Address: 333 W JULIAN ST Address 2: Not reported

City,State,Zip: SAN JOSE, CA 951100000 EPA ID: CAL000212659

Inactive Date: 06/30/2001 Create Date: 06/29/2000 04/19/2002 Last Act Date: Mailing Name: Not reported Mailing Address: 333 W JULIAN ST Mailing Address 2: Not reported

Mailing City, State, Zip: SAN JOSE, CA 951100000

Owner Name: **METRICOM**

Owner Address: 980 UNIVERSITY AVE

Owner Address 2: Not reported

LOS GATOS, CA 950320000 Owner City, State, Zip:

TONY MATEUS Contact Name: Contact Address: 980 UNIVERSITY AVE

Contact Address 2: Not reported

City,State,Zip: LOS GATOS, CA 950320000

Direction Distance

Elevation Site Database(s) EPA ID Number

J70 FMC CORPORATION Cortese \$102429620

SSW 333 JULIAN ENF N/A

1/8-1/4 SAN JOSE, CA 95103 HIST CORTESE 0.155 mi. CIWQS

821 ft. Site 3 of 6 in cluster J

Relative: CORTESE:
Lower Name: FMC CORP/333 WEST JULIAN

Actual: Address: 333 JULIAN

76 ft. City,State,Zip: SAN JOSE, CA 95103

Region: **CORTESE** Envirostor Id: Not reported Global ID: Not reported Site/Facility Type: Not reported Cleanup Status: Not reported Status Date: Not reported Site Code: Not reported Latitude: Not reported Longitude: Not reported Owner: Not reported Enf Type: Not reported Swat R: Not reported Flag: CORTESE Order No: Not reported Waste Discharge System No: Not reported Effective Date: Not reported Not reported Region 2:

Effective Date:

Region 2:

WID Id:

Solid Waste Id No:

Waste Management Uit Name:

Not reported

Not reported

Not reported

Not reported

File Name: Cease Desist Orders & Cleanup Abatement Orders

Name: FMC CORPORATION

Address: 333 JULIAN

City, State, Zip: SAN JOSE, CA 95103

Region: CORTESE Envirostor Id: Not reported Not reported Global ID: Site/Facility Type: Not reported Cleanup Status: Not reported Status Date: Not reported Site Code: Not reported Latitude: Not reported Longitude: Not reported Owner: Not reported Enf Type: Not reported Swat R: Not reported CORTESE Flag: Order No: Not reported Waste Discharge System No: Not reported Effective Date: Not reported

Region 2: 2
WID Id: 2 438311N01
Solid Waste Id No: Not reported
Waste Management Uit Name: Not reported

File Name: Cease Desist Orders & Cleanup Abatement Orders

Name: FMC CORPORATION

Address: 333 JULIAN

EDR ID Number

Direction Distance

EDR ID Number Elevation Site Database(s) **EPA ID Number**

FMC CORPORATION (Continued)

S102429620

SAN JOSE, CA 95103 City, State, Zip:

CORTESE Region: Envirostor Id: Not reported Global ID: Not reported Site/Facility Type: Not reported Cleanup Status: Not reported Status Date: Not reported Site Code: Not reported Latitude: Not reported Longitude: Not reported Owner: Not reported Not reported Enf Type: Not reported Swat R: Flag: CORTESE Order No: Not reported Waste Discharge System No: Not reported Not reported

Effective Date:

Region 2:

2 438311N01 WID Id: Solid Waste Id No: Not reported Waste Management Uit Name: Not reported

File Name: Cease Desist Orders & Cleanup Abatement Orders

Name: **FMC CORPORATION**

Address: 333 JULIAN

SAN JOSE, CA 95103 City,State,Zip:

Region: **CORTESE** Envirostor Id: Not reported Global ID: Not reported Site/Facility Type: Not reported Cleanup Status: Not reported Status Date: Not reported Site Code: Not reported Latitude: Not reported Not reported Longitude: Owner: Not reported Enf Type: Not reported Swat R: Not reported Flag: CORTESE Order No: Not reported Waste Discharge System No: Not reported Effective Date: Not reported

Region 2:

WID Id: 2 438311N01 Solid Waste Id No: Not reported Waste Management Uit Name: Not reported

File Name: Cease Desist Orders & Cleanup Abatement Orders

ENF:

FMC CORP/333 WEST JULIAN Name:

Address: 333 JULIAN

City,State,Zip: SAN JOSE, CA 95103

Region: Facility Id: 224708 Agency Name: Not reported Place Type: Facility Place Subtype: Not reported

Distance Elevation Site

Site Database(s)

atabase(s) EPA ID Number

FMC CORPORATION (Continued)

S102429620

EDR ID Number

Facility Type: Industrial Agency Type: Not reported # Of Agencies: Not reported Place Latitude: Not reported Place Longitude: Not reported SIC Code 1: Not reported SIC Desc 1: Not reported SIC Code 2: Not reported SIC Desc 2: Not reported SIC Code 3: Not reported SIC Desc 3: Not reported NAICS Code 1: Not reported NAICS Desc 1: Not reported NAICS Code 2: Not reported NAICS Desc 2: Not reported NAICS Code 3: Not reported NAICS Desc 3: Not reported # Of Places: Source Of Facility: Enf Action Design Flow: Threat To Water Quality:

Not reported Not reported Complexity: Not reported Not reported Pretreatment: Facility Waste Type: Not reported Facility Waste Type 2: Not reported Facility Waste Type 3: Not reported Facility Waste Type 4: Not reported Program: Not reported Program Category1: Not reported **NPDESWW** Program Category2: # Of Programs: Not reported WDID: Not reported Reg Measure Id: Not reported Reg Measure Type: Not reported Region: Not reported Order #: Not reported Npdes# CA#: Not reported Major-Minor: Not reported Npdes Type: Not reported Reclamation: Not reported Dredge Fill Fee: Not reported 301H: Not reported Application Fee Amt Received: Not reported Not reported Status: Status Date: Not reported Effective Date: Not reported Expiration/Review Date: Not reported Termination Date: Not reported WDR Review - Amend: Not reported WDR Review - Revise/Renew: Not reported WDR Review - Rescind: Not reported WDR Review - No Action Required: Not reported WDR Review - Pending: Not reported WDR Review - Planned: Not reported Status Enrollee: Not reported Individual/General: Not reported Fee Code: Not reported

Direction Distance

Elevation Site Database(s) EPA ID Number

FMC CORPORATION (Continued)

S102429620

EDR ID Number

Direction/Voice: Not reported Enforcement Id(EID): 236038
Region: 2

Order / Resolution Number: R2-2001-0031

Enforcement Action Type: Clean-up and Abatement Order

Effective Date: 03/21/2001
Adoption/Issuance Date: Not reported
Achieve Date: Not reported
Termination Date: Not reported
ACL Issuance Date: Not reported
EPL Issuance Date: Not reported
Status: Active

Title: Enforcement - 2 438311002

Description: Final site cleanup requirements (CAO)

Program: NPDESWW Latest Milestone Completion Date: Not reported

Of Programs1: 1
Total Assessment Amount: 0
Initial Assessed Amount: 0
Liability \$ Amount: 0
Project \$ Amount: 0
Liability \$ Paid: 0
Project \$ Completed: 0
Total \$ Paid/Completed Amount: 0

Name: FMC CORPORATION

Address: 333 JULIAN

City, State, Zip: SAN JOSE, CA 95103

Region: 2 Facility Id: 224709

Agency Name: FMC Corporation Philadelphia

Place Type: Facility
Place Subtype: Not reported
Facility Type: Industrial

Agency Type: Privately-Owned Business

Of Agencies:

Place Latitude: Not reported Place Longitude: Not reported Not reported SIC Code 1: SIC Desc 1: Not reported SIC Code 2: Not reported SIC Desc 2: Not reported SIC Code 3: Not reported SIC Desc 3: Not reported NAICS Code 1: Not reported NAICS Desc 1: Not reported NAICS Code 2: Not reported NAICS Desc 2: Not reported NAICS Code 3: Not reported NAICS Desc 3: Not reported # Of Places:

Of Places: 1
Source Of Facility: Reg Meas
Design Flow: Not reported
Threat To Water Quality: Not reported
Complexity: Not reported
Pretreatment: Not reported
Facility Waste Type: Not reported

Distance Site

Elevation Site Database(s) EPA ID Number

FMC CORPORATION (Continued)

S102429620

EDR ID Number

Facility Waste Type 2: Not reported
Facility Waste Type 3: Not reported
Facility Waste Type 4: Not reported
Program: UNREGS
Program Category1: UNREGS
Program Category2: UNREGS
Of Programs: 1

 WDID:
 2 438311N01

 Reg Measure Id:
 162396

 Reg Measure Type:
 Unregulated

 Region:
 2

Order #: Not reported Npdes# CA#: Not reported Major-Minor: Not reported Npdes Type: Not reported Reclamation: Not reported Dredge Fill Fee: Not reported 301H: Not reported Application Fee Amt Received: Not reported Status: **Never Active** Status Date: 02/21/2013 Effective Date: Not reported Expiration/Review Date: Not reported Termination Date: Not reported WDR Review - Amend: Not reported WDR Review - Revise/Renew: Not reported WDR Review - Rescind: Not reported WDR Review - No Action Required: Not reported WDR Review - Pending: Not reported WDR Review - Planned: Not reported Ν

Status Enrollee: Notation Individual/General: I

Fee Code: Not reported
Direction/Voice: Passive
Enforcement Id(EID): 222608
Region: 2
Order / Resolution Number: 89-107

Enforcement Action Type: Clean-up and Abatement Order

Effective Date: 06/21/1989
Adoption/Issuance Date: Not reported
Achieve Date: Not reported
Termination Date: Not reported
ACL Issuance Date: Not reported
EPL Issuance Date: Not reported
Status: Active

Title: Enforcement - 2 438311N01

Description: ENF ORDER
Program: UNREGS
Latest Milestone Completion Date: Not reported

Of Programs1: 1
Total Assessment Amount: 0
Initial Assessed Amount: 0
Liability \$ Amount: 0
Project \$ Amount: 0
Liability \$ Paid: 0
Project \$ Completed: 0
Total \$ Paid/Completed Amount: 0

Direction Distance

EDR ID Number Elevation Site Database(s) **EPA ID Number**

FMC CORPORATION (Continued)

S102429620

Name: **FMC CORPORATION**

333 JULIAN Address:

SAN JOSE, CA 95103 City,State,Zip:

Region: 2 Facility Id: 224709

Agency Name: FMC Corporation Philadelphia

Place Type: Facility Place Subtype: Not reported Facility Type: Industrial

Agency Type: **Privately-Owned Business**

Of Agencies:

Place Latitude: Not reported Place Longitude: Not reported SIC Code 1: Not reported SIC Desc 1: Not reported SIC Code 2: Not reported SIC Desc 2: Not reported SIC Code 3: Not reported SIC Desc 3: Not reported NAICS Code 1: Not reported NAICS Desc 1: Not reported NAICS Code 2: Not reported NAICS Desc 2: Not reported NAICS Code 3: Not reported NAICS Desc 3: Not reported # Of Places:

Source Of Facility: Reg Meas Design Flow: Not reported Threat To Water Quality: Not reported Complexity: Not reported Not reported Pretreatment: Facility Waste Type: Not reported Facility Waste Type 2: Not reported Facility Waste Type 3: Not reported Facility Waste Type 4: Not reported Program: **UNREGS**

Of Programs:

Program Category1:

Program Category2:

WDID: 2 438311N01 Reg Measure Id: 162396 Reg Measure Type: Unregulated

UNREGS

UNREGS

Region:

Order #: Not reported Npdes# CA#: Not reported Major-Minor: Not reported Npdes Type: Not reported Reclamation: Not reported Dredge Fill Fee: Not reported 301H: Not reported Application Fee Amt Received: Not reported Status: **Never Active** Status Date: 02/21/2013 Effective Date: Not reported Expiration/Review Date: Not reported Not reported Termination Date: WDR Review - Amend: Not reported

Direction Distance

Elevation Site Database(s) EPA ID Number

FMC CORPORATION (Continued)

S102429620

EDR ID Number

WDR Review - Revise/Renew: Not reported
WDR Review - Rescind: Not reported
WDR Review - No Action Required: Not reported
WDR Review - Pending: Not reported
WDR Review - Planned: Not reported

Status Enrollee: N Individual/General: I

Fee Code:

Direction/Voice:

Enforcement Id(EID):

Region:

Order / Resolution Number:

Not reported
Passive
222607
222607
290-122

Enforcement Action Type: Clean-up and Abatement Order

Effective Date: 08/15/1990
Adoption/Issuance Date: Not reported
Achieve Date: Not reported
Termination Date: Not reported
ACL Issuance Date: Not reported
EPL Issuance Date: Not reported
Status: Active

Title: Enforcement - 2 438311N01

Description: ENF ORDER
Program: UNREGS
Latest Milestone Completion Date: Not reported

Of Programs1: 1
Total Assessment Amount: 0
Initial Assessed Amount: 0
Liability \$ Amount: 0
Project \$ Amount: 0
Liability \$ Paid: 0
Project \$ Completed: 0
Total \$ Paid/Completed Amount: 0

Name: FMC CORPORATION

Address: 333 JULIAN

City,State,Zip: SAN JOSE, CA 95103

Region: 2 Facility Id: 224709

Agency Name: FMC Corporation Philadelphia

Place Type: Facility
Place Subtype: Not reported
Facility Type: Industrial

Agency Type: Privately-Owned Business

Of Agencies: 1

Place Latitude: Not reported Not reported Place Longitude: SIC Code 1: Not reported SIC Desc 1: Not reported SIC Code 2: Not reported SIC Desc 2: Not reported SIC Code 3: Not reported SIC Desc 3: Not reported NAICS Code 1: Not reported NAICS Desc 1: Not reported NAICS Code 2: Not reported NAICS Desc 2: Not reported NAICS Code 3: Not reported

Direction
Distance

Elevation Site Database(s) EPA ID Number

UNREGS

UNREGS

UNREGS

FMC CORPORATION (Continued)

Program:

Program Category1:

S102429620

EDR ID Number

NAICS Desc 3: Not reported # Of Places: Source Of Facility: Reg Meas Design Flow: Not reported Threat To Water Quality: Not reported Not reported Complexity: Not reported Pretreatment: Facility Waste Type: Not reported Facility Waste Type 2: Not reported Facility Waste Type 3: Not reported Facility Waste Type 4: Not reported

Program Category2: U # Of Programs: 1

WDID: 2 438311N01
Reg Measure Id: 162396
Reg Measure Type: Unregulated

Region: 2

Not reported Order #: Npdes# CA#: Not reported Major-Minor: Not reported Npdes Type: Not reported Reclamation: Not reported Dredge Fill Fee: Not reported 301H: Not reported Application Fee Amt Received: Not reported Status: **Never Active** Status Date: 02/21/2013 Effective Date: Not reported Expiration/Review Date: Not reported Termination Date: Not reported WDR Review - Amend: Not reported WDR Review - Revise/Renew: Not reported WDR Review - Rescind: Not reported Not reported WDR Review - No Action Required: Not reported WDR Review - Pending: WDR Review - Planned: Not reported

Status Enrollee: N Individual/General: I

Fee Code:

Direction/Voice:

Enforcement Id(EID):

Region:

Not reported
Passive
222043
222043
222043

Order / Resolution Number: R2-1998-0006

Enforcement Action Type: Clean-up and Abatement Order

Effective Date: 01/21/1998
Adoption/Issuance Date: Not reported
Achieve Date: Not reported
Termination Date: Not reported
ACL Issuance Date: Not reported
EPL Issuance Date: Not reported
Status: Active

Title: Enforcement - 2 438311N01

Description: SCR-CHANGED SOIL CLEANUP STANDARDS AND REQUIRED ADDITIONAL

TASKS

Program: UNREGS

Direction Distance Elevation

n Site Database(s) EPA ID Number

FMC CORPORATION (Continued)

S102429620

EDR ID Number

Latest Milestone Completion Date: Not reported # Of Programs1: 1
Total Assessment Amount: 0

Total Assessment Amount:

Initial Assessed Amount:

Liability \$ Amount:

Project \$ Amount:

Liability \$ Paid:

Project \$ Completed:

Total \$ Paid/Completed Amount:

0

HIST CORTESE:

edr_fname: SCR-FMC CORPORATION

edr_fadd1: 333 JULIAN

City, State, Zip: SAN JOSE, CA 95110

Region: CORTESE
Facility County Code: 43
Reg By: WBC&D
Reg Id: 2 438311N01

CIWQS:

Name: FMC CORP/333 WEST JULIAN

Address: 333 JULIAN

City,State,Zip: SAN JOSE, CA 95103

Agency: FMC Corporation Philadelphia

Agency Address: Not reported Place/Project Type: Other SIC/NAICS: Not reported

Region: 2

NPDESWW Program: Regulatory Measure Status: Historical Regulatory Measure Type: **WDR** Order Number: 97-00805 WDID: 2 438311002 NPDES Number: Not reported Adoption Date: 01/15/1997 Effective Date: 01/15/1997 **Termination Date:** Not reported Expiration/Review Date: Not reported Design Flow: 0.015 Major/Minor: Not reported

Complexity: B
TTWQ: 2
Enforcement Actions within 5 years: 0
Violations within 5 years: 0

Latitude: Not reported Longitude: Not reported

Direction Distance

Elevation Site Database(s) EPA ID Number

 J71
 FMC CORP
 SEMS-ARCHIVE
 1015730622

 SSW
 333 JULIAN ST
 RCRA-SQG
 CAD009146952

1/8-1/4 SAN JOSE, CA 95110

0.155 mi.

821 ft. Site 4 of 6 in cluster J

Relative: SEMS Archive:

 Lower
 Site ID:
 0901166

 Actual:
 EPA ID:
 CAD009146952

 76 ft.
 Name:
 FMC CORP SAN JOSE ORDNANCE PLT

Address: 333 W JULIAN ST Address 2: Not reported

City, State, Zip: SAN JOSE, CA 95110

Cong District: 10
FIPS Code: 06085
FF: N

NPL: Not on the NPL

Non NPL Status: NFRAP-Site does not qualify for the NPL based on existing information

SEMS Archive Detail:

 Region:
 09

 Site ID:
 0901166

 EPA ID:
 CAD009146952

Site Name: FMC CORP SAN JOSE ORDNANCE PLT

 NPL:
 N

 FF:
 N

 OU:
 00

 Action Code:
 DS

 Action Name:
 DISCVRY

SEQ:

 Start Date:
 1980-08-01 04:00:00

 Finish Date:
 1980-08-01 04:00:00

 Qual:
 Not reported

 Current Action Lead:
 EPA Perf

 Region:
 09

 Site ID:
 0901166

 EPA ID:
 CAD009146952

Site Name: FMC CORP SAN JOSE ORDNANCE PLT

 NPL:
 N

 FF:
 N

 OU:
 00

 Action Code:
 SI

 Action Name:
 SI

 SEQ:
 1

Start Date: 1990-03-30 05:00:00 Finish Date: 1990-03-30 05:00:00

Qual: L

Current Action Lead: EPA Perf

 Region:
 09

 Site ID:
 0901166

 EPA ID:
 CAD009146952

Site Name: FMC CORP SAN JOSE ORDNANCE PLT

 NPL:
 N

 FF:
 N

 OU:
 00

 Action Code:
 OO

Action Name: SITE REASS

SEQ:

EDR ID Number

Direction Distance

EDR ID Number Elevation Site Database(s) **EPA ID Number**

FMC CORP (Continued) 1015730622

Start Date: 2013-07-01 05:00:00 Finish Date: 2014-04-24 05:00:00

Qual: N Current Action Lead: **EPA Perf**

Region: 09 Site ID: 0901166 EPA ID: CAD009146952

Site Name: FMC CORP SAN JOSE ORDNANCE PLT

NPL: FF: Ν OU: 00 Action Code: PΑ Action Name: PΑ SEQ:

Start Date: 1988-05-01 04:00:00 Finish Date: 1988-05-01 04:00:00

Qual:

Current Action Lead: **EPA Perf**

Region: 09 Site ID: 0901166 EPA ID: CAD009146952

Site Name: FMC CORP SAN JOSE ORDNANCE PLT

NPL: FF: Ν OU: 00 Action Code: PΑ Action Name: PΑ SEQ:

Start Date: 1986-03-01 05:00:00 Finish Date: 1986-03-01 05:00:00

Qual: Current Action Lead: St Perf

RCRA-SQG:

Date Form Received by Agency: 1996-09-01 00:00:00.0

FMC CORP Handler Name:

Handler Address: 333 JULIAN ST Handler City, State, Zip: SAN JOSE, CA 95110 EPA ID: CAD009146952 Contact Name: Not reported Contact Address: Not reported Contact City, State, Zip: Not reported Contact Telephone: Not reported Contact Fax: Not reported Contact Email: Not reported Contact Title: Not reported EPA Region: 09

Land Type: Not reported

Small Quantity Generator Federal Waste Generator Description:

Non-Notifier: Not reported Biennial Report Cycle: Not reported Accessibility: Not reported Active Site Indicator: Handler Activities

State District Owner: CA Map ID MAP FINDINGS
Direction

Distance Elevation Site

Site Database(s) EPA ID Number

FMC CORP (Continued) 1015730622

No

State District: 2

Mailing Address: PO BOX 367

Mailing City, State, Zip: SAN JOSE, CA 95103

Owner Name:Not reportedOwner Type:Not reportedOperator Name:NOT REQUIRED

Operator Type: Private Short-Term Generator Activity: No Importer Activity: No Mixed Waste Generator: No Transporter Activity: No Transfer Facility Activity: No Recycler Activity with Storage: No Small Quantity On-Site Burner Exemption: No Smelting Melting and Refining Furnace Exemption: No **Underground Injection Control:** No Off-Site Waste Receipt: Nο Universal Waste Indicator: No Universal Waste Destination Facility: No

Active Site Fed-Reg Treatment Storage and Disposal Facility:
Active Site Converter Treatment storage and Disposal Facility:
Active Site State-Reg Treatment Storage and Disposal Facility:
Not reported
Not reported

Active Site State-Reg Handler:

Federal Universal Waste:

Federal Facility Indicator: Not reported

Hazardous Secondary Material Indicator: NN

Sub-Part K Indicator: Not reported

Commercial TSD Indicator: No

Treatment Storage and Disposal Type:

2018 GPRA Permit Baseline:

2018 GPRA Renewals Baseline:

Not on the Baseline

Permit Renewals Workload Universe:

Permit Workload Universe:

Permit Progress Universe:

Not reported

Post-Closure Workload Universe:

Not reported

Not reported

Not reported

Closure Workload Universe:

202 GPRA Corrective Action Baseline:

No
Corrective Action Workload Universe:

No
Subject to Corrective Action Universe:

No
Non-TSDFs Where RCRA CA has Been Imposed Universe:

No
TSDFs Potentially Subject to CA Under 3004 (u)/(v) Universe:

No

TSDFs Only Subject to CA under Discretionary Auth Universe: No

Corrective Action Priority Ranking: No NCAPS ranking

Environmental Control Indicator: No
Institutional Control Indicator: No
Human Exposure Controls Indicator: N/A
Groundwater Controls Indicator: N/A

Operating TSDF Universe:

Full Enforcement Universe:

Not reported

Not reported

Significant Non-Complier Universe: No Unaddressed Significant Non-Complier Universe: No Addressed Significant Non-Complier Universe: No Significant Non-Complier With a Compliance Schedule Universe: No

Financial Assurance Required: Not reported

Handler Date of Last Change: 2002-06-27 03:23:28.0

Recognized Trader-Importer:

Recognized Trader-Exporter:

No

EDR ID Number

Direction Distance

EDR ID Number Elevation Site Database(s) **EPA ID Number**

FMC CORP (Continued) 1015730622

Importer of Spent Lead Acid Batteries: No Exporter of Spent Lead Acid Batteries: No

Recycler Activity Without Storage: Not reported Manifest Broker: Not reported Sub-Part P Indicator: Not reported

Handler - Owner Operator:

Owner/Operator Indicator: Operator **NOT REQUIRED** Owner/Operator Name: Legal Status: Private Date Became Current: Not reported Date Ended Current: Not reported Owner/Operator Address: NOT REQUIRED

Owner/Operator City, State, Zip: NOT REQUIRED, ME 99999

Owner/Operator Telephone: 415-555-1212 Owner/Operator Telephone Ext: Not reported Owner/Operator Fax: Not reported Owner/Operator Email: Not reported

Owner/Operator Indicator: Owner

Owner/Operator Name: **NOT REQUIRED**

Legal Status: Private Date Became Current: Not reported Date Ended Current: Not reported Owner/Operator Address: **NOT REQUIRED**

NOT REQUIRED. ME 99999 Owner/Operator City, State, Zip:

Owner/Operator Telephone: 415-555-1212 Owner/Operator Telephone Ext: Not reported Owner/Operator Fax: Not reported Owner/Operator Email: Not reported

Historic Generators:

1996-09-01 00:00:00.0 Receive Date:

FMC CORP Handler Name:

Federal Waste Generator Description: Small Quantity Generator

State District Owner: CA Large Quantity Handler of Universal Waste: No Recognized Trader Importer: No Recognized Trader Exporter: No Spent Lead Acid Battery Importer: No Spent Lead Acid Battery Exporter: No Current Record: Yes

Non Storage Recycler Activity: Not reported Electronic Manifest Broker: Not reported

1980-08-15 00:00:00.0 Receive Date:

Handler Name: **FMC CORP**

Federal Waste Generator Description: Large Quantity Generator

State District Owner: CA

Large Quantity Handler of Universal Waste: No Recognized Trader Importer: No Recognized Trader Exporter: No Spent Lead Acid Battery Importer: No Spent Lead Acid Battery Exporter: No **Current Record:** No

Direction Distance

EDR ID Number Elevation Site Database(s) **EPA ID Number**

FMC CORP (Continued) 1015730622

Non Storage Recycler Activity: Not reported Electronic Manifest Broker: Not reported

Receive Date: 1990-04-09 00:00:00.0

FMC CORP (GROUND SYSTEMS DIV) Handler Name:

Federal Waste Generator Description: Large Quantity Generator

Not reported State District Owner:

Large Quantity Handler of Universal Waste: No Recognized Trader Importer: No Recognized Trader Exporter: No Spent Lead Acid Battery Importer: No Spent Lead Acid Battery Exporter: No Current Record: No

Non Storage Recycler Activity: Not reported Electronic Manifest Broker: Not reported

List of NAICS Codes and Descriptions:

NAICS Code: 336992

NAICS Description: MILITARY ARMORED VEHICLE, TANK, AND TANK COMPONENT MANUFACTURING

Facility Has Received Notices of Violations:

Violations: No Violations Found

Evaluation Action Summary:

Evaluations: No Evaluations Found

J72 COUNTY OF SANTA CLARA FAF SOCIAL SERVICES AGENCY J HIST UST U001602489

SSW 333 JULIAN ST

1/8-1/4 SAN JOSE, CA 95131

0.155 mi.

821 ft. Site 5 of 6 in cluster J

Relative: HIST UST:

Lower Name: ORDANCE DIVISION-JULIAN STREET

333 W JULIAN ST Actual: Address: SAN JOSE, CA 95110 City,State,Zip: 76 ft.

File Number: Not reported URL: Not reported Region: STATE Facility ID: 0000001362

Facility Type: Other

Other Type: MANUFACTURING

Contact Name: P.C. WOGLOM, OPERATIONS MANAGE

Telephone: 4082894285

FMC CORPORATION Owner Name: Owner Address: 200 RANDOLPH DRIVE Owner City, St, Zip: CHICAGO, IL 60601

Total Tanks: 0001

Tank Num: 001 Container Num: 001 Year Installed: 1982 Tank Capacity: 00000150 Tank Used for: WASTE Type of Fuel: WASTE OIL **CUPA Listings**

N/A

Direction Distance

EDR ID Number Elevation Site Database(s) **EPA ID Number**

COUNTY OF SANTA CLARA FAF SOCIAL SERVICES AGENCY JULIAN FACI (Continued)

U001602489

Container Construction Thickness: 14 Leak Detection: Visual

CUPA SANTA CLARA:

Name: COUNTY OF SANTA CLARA FAF SOCIAL SERVICES AGENCY JULIAN FACILITY

333 JULIAN ST Address: SAN JOSE, CA 95131 City,State,Zip: SANTA CLARA Region: PE#: Not reported

Program Description: HAZMAT STORAGE & HMBP FACILITY, 1-3 CHEMICALS

Latitude: 37.3439484 Longitude: -121.8866992 Record ID: PR0390262 Facility ID: FA0264598

SCC SSA-JULIAN FACILITY Name: Address: 333 W JULIAN ST

City, State, Zip: SAN JOSE, CA 95110 Region: SANTA CLARA

PE#: 2502

Program Description: HAZMAT STORAGE FACILITY-MINIMAL STORAGE SITE

Latitude: 37.336197 Longitude: -121.899104 Record ID: PR0390499 Facility ID: FA0264733

J73 FMC CORP SAN JOSE ORDNANCE PLANT

CPS-SLIC S103393863 333 JULIAN ST N/A

ssw 1/8-1/4 SAN JOSE, CA 95122

0.162 mi.

853 ft. Site 6 of 6 in cluster J

SLIC REG 2: Relative:

Lower Region: 2 Facility ID: 43-1965 Actual: Facility Status: Remediation Plan 77 ft.

> Date Closed: Not reported 431964 Local Case #: How Discovered: Tank Closure Leak Cause: Structure Failure

Leak Source: Tank Date Confirmed: Not reported

Date Prelim Site Assmnt Workplan Submitted: 1/30/1991 Date Preliminary Site Assessment Began: Not reported Date Pollution Characterization Began: Not reported 1/31/1991 Date Remediation Plan Submitted: Date Remedial Action Underway: Not reported Date Post Remedial Action Monitoring Began: Not reported

Direction Distance

Distance Elevation Site EDR ID Number

EDR ID Number

EPA ID Number

174 KEYSTONE COFFEE - BASSETT ST. LUST \$103880991

NE 57 BASSETT ST HIST CORTESE N/A

1/8-1/4 SAN JOSE, CA 95113 CERS

0.165 mi.

870 ft. Site 3 of 4 in cluster I

Relative: LUST SANTA CLARA:

Higher Name: KEYSTONE COFFEE - BASSETT ST.

Actual: Address: 57 BASSETT ST
89 ft. City,State,Zip: SAN JOSE, CA

 Region:
 SANTA CLARA

 SCVWD ID:
 07\$1E07H03F

 Date Closed:
 10/02/1996

 EDR Link ID:
 07\$1E07H03F

LUST:

Name: KEYSTONE COFFEE - BASSETT ST.

Address: 57 BASSETT ST
City,State,Zip: SAN JOSE, CA 95113

Lead Agency: SANTA CLARA COUNTY LOP

Case Type: LUST Cleanup Site

Geo Track: http://geotracker.waterboards.ca.gov/profile_report.asp?global_id=T0608501604

Global Id: T0608501604
Latitude: 37.341216
Longitude: -121.894727

Status: Completed - Case Closed

Status Date: 10/02/1996
Case Worker: UST
RB Case Number: Not reported

Local Agency: SANTA CLARA COUNTY LOP

File Location: All Files are on GeoTracker or in the Local Agency Database

Local Case Number: Not reported Potential Media Affect: Soil Potential Contaminants of Concern: Gasoline Site History: Not reported

LUST:

Global Id: T0608501604

Contact Type: Regional Board Caseworker
Contact Name: Regional Water Board

Organization Name: SAN FRANCISCO BAY RWQCB (REGION 2)

Address: 1515 CLAY ST SUITE 1400

City: OAKLAND
Email: Not reported
Phone Number: Not reported

Global Id: T0608501604

Contact Type: Local Agency Caseworker
Contact Name: UST CASE WORKER
Organization Name: SANTA CLARA COUNTY LOP
Address: 1555 Berger Drive, Suite 300

City: SAN JOSE
Email: Not reported
Phone Number: 4089183400

LUST:

Global Id: T0608501604 Action Type: Other Date: 07/12/1990

Direction Distance

Elevation Site Database(s) EPA ID Number

KEYSTONE COFFEE - BASSETT ST. (Continued)

S103880991

EDR ID Number

Action: Leak Reported

 Global Id:
 T0608501604

 Action Type:
 ENFORCEMENT

 Date:
 10/02/1996

Action: Closure/No Further Action Letter

Global Id: T0608501604
Action Type: RESPONSE
Date: 10/02/1996

Action: Other Report / Document

 Global Id:
 T0608501604

 Action Type:
 ENFORCEMENT

 Date:
 02/18/1992

Action: Notice of Responsibility - #39943

 Global Id:
 T0608501604

 Action Type:
 REMEDIATION

 Date:
 08/03/1990

 Action:
 Excavation

LUST:

Global Id: T0608501604

Status: Open - Case Begin Date

Status Date: 07/12/1990

Global Id: T0608501604

Status: Open - Verification Monitoring

Status Date: 09/04/1990

Global Id: T0608501604

Status: Open - Site Assessment

Status Date: 09/07/1990

Global Id: T0608501604

Status: Completed - Case Closed

Status Date: 10/02/1996

HIST CORTESE:

edr_fname: KEYSTONE COFFEE BASSETT S

edr_fadd1: 57 BASSETT
City,State,Zip: SAN JOSE, CA
Region: CORTESE
Facility County Code: 43

 Reg By:
 LTNKA

 Reg Id:
 43-1653

CERS:

Name: KEYSTONE COFFEE - BASSETT ST.

Address: 57 BASSETT ST
City,State,Zip: SAN JOSE, CA 95113

 Site ID:
 219454

 CERS ID:
 T0608501604

CERS Description: Leaking Underground Storage Tank Cleanup Site

Direction Distance

EDR ID Number Elevation Site Database(s) **EPA ID Number**

KEYSTONE COFFEE - BASSETT ST. (Continued)

S103880991

Affiliation:

Affiliation Type Desc: Regional Board Caseworker

Entity Name: Regional Water Board - SAN FRANCISCO BAY RWQCB (REGION 2)

Entity Title: Not reported

1515 CLAY ST SUITE 1400 Affiliation Address:

OAKLAND Affiliation City: Affiliation State: CA

Affiliation Country: Not reported Affiliation Zip: Not reported Affiliation Phone: Not reported

Affiliation Type Desc: Local Agency Caseworker

Entity Name: UST CASE WORKER - SANTA CLARA COUNTY LOP

Entity Title: Not reported

1555 Berger Drive, Suite 300 Affiliation Address:

Affiliation City: SAN JOSE

Affiliation State: CA

Affiliation Country: Not reported Affiliation Zip: Not reported 4089183400 Affiliation Phone:

KEYSTONE COFFEE - BASSETT ST.

S103472999 LUST **57 BASSETT ST HIST LUST** N/A 1/8-1/4 SAN JOSE, CA 95113 Cortese

175

NE

0.165 mi.

Site 4 of 4 in cluster I 870 ft.

Relative: Higher

LUST REG 2: Region:

Actual: 89 ft.

Facility Id: Not reported Case Closed Facility Status: Case Number: 07S1E07H03f How Discovered: Not reported Leak Cause: Not reported Leak Source: Not reported Date Leak Confirmed: Not reported

Oversight Program: LUST

Prelim. Site Assesment Wokplan Submitted: Not reported Preliminary Site Assesment Began: 9/7/1990 9/7/1990 Pollution Characterization Began: Pollution Remediation Plan Submitted: Not reported Date Remediation Action Underway: Not reported Date Post Remedial Action Monitoring Began: 9/4/1990

HIST LUST SANTA CLARA:

Keystone Coffee - Bassett St. Name:

Address: 57 Bassett St San Jose City: Region: SANTA CLARA

Region Code: 2

SCVWD ID: 07S1E07H03 Oversite Agency: SCVWD

Date Listed: 1992-02-10 00:00:00 1996-10-02 00:00:00 Closed Date:

Direction Distance

EDR ID Number Elevation Site Database(s) **EPA ID Number**

KEYSTONE COFFEE - BASSETT ST. (Continued)

S103472999

CORTESE:

KEYSTONE COFFEE - BASSETT ST. Name:

Address: 57 BASSETT ST City,State,Zip: SAN JOSE, CA 95113

Region: CORTESE Envirostor Id: Not reported Global ID: T0608501604

Site/Facility Type: LUST CLEANUP SITE

Cleanup Status: **COMPLETED - CASE CLOSED**

Status Date: Not reported Site Code: Not reported Latitude: Not reported Not reported Longitude: Owner: Not reported Not reported Enf Type: Swat R: Not reported Flag: active Order No: Not reported Waste Discharge System No: Not reported

Effective Date: Not reported Region 2: Not reported WID Id: Not reported Solid Waste Id No: Not reported Waste Management Uit Name: Not reported Active Open File Name:

K76 TERRAINE COURTHOUSE, JUDICIAL COUNCIL OF CALIFORNI

CUPA Listings S121473411

SSE 115 TERRAINE ST N/A

1/8-1/4 **SAN JOSE, CA 95110**

0.169 mi.

892 ft. Site 1 of 2 in cluster K Relative: CUPA SANTA CLARA:

Higher TERRAINE COURTHOUSE, JUDICIAL COUNCIL OF CALIFORNIA, #43-C1 Name:

Address: 115 TERRAINE ST Actual: City, State, Zip: SAN JOSE, CA 95110 87 ft. SANTA CLARA

Region: PE#: Not reported

Program Description: HAZMAT STORAGE & HMBP FACILITY, 1-3 CHEMICALS

Latitude: 37.336661 Longitude: -121.895698 Record ID: PR0379139 Facility ID: FA0258850

K77 XXX JCC AOC-TERRAINE COURTHOUSE **CUPA Listings** S121474145 N/A

SSE 115 TERRAINE ST 1/8-1/4 **SAN JOSE, CA 95110**

0.169 mi.

892 ft. Site 2 of 2 in cluster K

Relative: CUPA SANTA CLARA:

Higher XXX JCC AOC-TERRAINE COURTHOUSE Name:

Address: 115 TERRAINE ST Actual: City,State,Zip: SAN JOSE, CA 95110 87 ft. Region: SANTA CLARA

PE#: 2501

Direction Distance

EDR ID Number Elevation Site Database(s) **EPA ID Number**

XXX JCC AOC-TERRAINE COURTHOUSE (Continued)

S121474145

N/A

Program Description: HAZARDOUS MATERIALS BUSINESS PLAN

Latitude: 37.336661 Longitude: -121.895698 Record ID: PR0388154 Facility ID: FA0263517

L78 **VILLA TORINO APT POOL** HAZMAT S112347123

ENE 29 W JULIAN ST N/A

1/8-1/4 SAN JOSE, CA 95110

0.175 mi.

923 ft. Site 1 of 3 in cluster L Relative: SAN JOSE HAZMAT:

Higher VILLA TORINO APT POOL Name:

29 W JULIAN ST Address: Actual: SAN JOSE, CA 95110 City,State,Zip: 86 ft.

Region: SAN JOSE File Num: 10337

Class: Auto Wrecking/Misc Simple Facility

L79 **VILLA TORINO CUPA Listings** S121474704

29 W JULIAN ST

ENE 1/8-1/4 SAN JOSE, CA 95110

0.175 mi.

923 ft. Site 2 of 3 in cluster L

Relative: CUPA SANTA CLARA: Higher Name:

VILLA TORINO Address: 29 W JULIAN ST Actual: City,State,Zip: SAN JOSE, CA 95110 86 ft. Region:

SANTA CLARA PE#: Not reported

HMBP FACILITY, 1-3 CHEMICALS Program Description:

Latitude: 37.340022 Longitude: -121.894994 Record ID: PR0410520 Facility ID: FA0271657

M80 **BAY AREA FLUID DYNAMICS LLC** CUPA Listings S121474674 **HWTS** N/A

111 N MARKET ST STE 300 **ESE** 1/8-1/4 SAN JOSE, CA 9513

0.189 mi.

1000 ft. Site 1 of 3 in cluster M CUPA SANTA CLARA: Relative:

Higher BAY AREA FLUID DYNAMICS LLC Name: Address: 111 N MARKET ST STE 300 Actual:

City,State,Zip: SAN JOSE, CA 9513 88 ft. Region: SANTA CLARA

PE#: 2205

Program Description: GENERATES 100 KG YR TO <5 TONS/YR

Latitude: 18.02569 Longitude: -95.517814 Record ID: PR0410107 Facility ID: FA0271506

Direction Distance

Elevation Site Database(s) EPA ID Number

BAY AREA FLUID DYNAMICS LLC (Continued)

S121474674

EDR ID Number

Name: BAY AREA FLUID DYNAMICS LLC
Address: 111 N MARKET ST STE 300
City,State,Zip: SAN JOSE, CA 9513
Region: SANTA CLARA

PE#: Not reported

Program Description: HMBP FACILITY, 1-3 CHEMICALS

 Latitude:
 18.02569

 Longitude:
 -95.517814

 Record ID:
 PR0410104

 Facility ID:
 FA0271506

HWTS:

Name: BAY AREA FLUID DYNAMICS LLC

Address: 111 N MARKET ST STE 300

Address 2: Not reported

SAN JOSE, CA 95113 City,State,Zip: EPA ID: CAL000376070 Inactive Date: 06/30/2013 Create Date: 07/06/2012 03/26/2014 Last Act Date: Not reported Mailing Name: Mailing Address: 1317 DANIEL CT Mailing Address 2: Not reported

Mailing City,State,Zip: MILPITAS, CA 95035
Owner Name: KIRK WAYNE KARTER
Owner Address: 1317 DANIEL CT
Owner Address 2: Not reported

Owner City, State, Zip: MILPITAS, CA 95035
Contact Name: KIRK HARTER
Contact Address: 1317 DANIEL CT
Contact Address 2: Not reported

City, State, Zip: MILPITAS, CA 95035

NAICS:

EPA ID: CAL000376070

Create Date: 2012-07-06 15:42:20.300

NAICS Code: 811111

NAICS Description: General Automotive Repair Issued EPA ID Date: 2012-07-06 15:42:20.28300 Inactive Date: 2013-06-30 00:00:00

Facility Name: BAY AREA FLUID DYNAMICS LLC Facility Address: BAY AREA FLUID DYNAMICS LLC 111 N MARKET ST STE 300

Facility Address 2: Not reported Facility City: SAN JOSE Facility County: Not reported

Facility State: CA
Facility Zip: 95113

Direction Distance

EDR ID Number Elevation Site Database(s) **EPA ID Number**

N81 THOMAS FALLON HOUSE LUST S102438919 SE

175 W SAINT JOHN ST **HIST LUST** N/A

1/8-1/4 SAN JOSE, CA 95112 Cortese 0.190 mi. **CERS**

1004 ft. Site 1 of 2 in cluster N

Relative: LUST REG 2: Higher Region:

Facility Id: Not reported Actual: Facility Status: Case Closed 88 ft. Case Number: 07S1E08M02f

How Discovered: Not reported Leak Cause: Not reported Not reported Leak Source: Date Leak Confirmed: Not reported Oversight Program: LUST

Prelim. Site Assesment Wokplan Submitted: Not reported Preliminary Site Assesment Began: Not reported Pollution Characterization Began: Not reported Pollution Remediation Plan Submitted: Not reported Date Remediation Action Underway: Not reported Date Post Remedial Action Monitoring Began: Not reported

LUST SANTA CLARA:

Name: THOMAS FALLON HOUSE 175 W SAINT JOHN ST Address:

SAN JOSE, CA City,State,Zip: Region: SANTA CLARA SCVWD ID: 07S1E08M02F Date Closed: 10/03/1994 EDR Link ID: 07S1E08M02F

LUST:

Name: THOMAS FALLON HOUSE Address: 175 W SAINT JOHN ST SAN JOSE, CA 95112 City,State,Zip: SANTA CLARA COUNTY LOP Lead Agency:

Case Type: LUST Cleanup Site

Geo Track: http://geotracker.waterboards.ca.gov/profile_report.asp?global_id=T0608524383

T0608524383 Global Id: Latitude: 37.336978 Longitude: -121.894893

Status: Completed - Case Closed

10/03/1994 Status Date: Case Worker: UST

RB Case Number: Not reported

SANTA CLARA COUNTY LOP Local Agency:

File Location: All Files are on GeoTracker or in the Local Agency Database

Local Case Number: Not reported Potential Media Affect: Soil Potential Contaminants of Concern: Not reported Site History: Not reported

LUST:

Global Id: T0608524383

Contact Type: Regional Board Caseworker Contact Name: Regional Water Board

SAN FRANCISCO BAY RWQCB (REGION 2) Organization Name:

1515 CLAY ST SUITE 1400 Address:

Direction Distance

Elevation Site Database(s) EPA ID Number

THOMAS FALLON HOUSE (Continued)

S102438919

EDR ID Number

City: OAKLAND
Email: Not reported
Phone Number: Not reported

Global Id: T0608524383

Contact Type: Local Agency Caseworker
Contact Name: UST CASE WORKER
Organization Name: SANTA CLARA COUNTY LOP
Address: 1555 Berger Drive, Suite 300

City: SAN JOSE
Email: Not reported
Phone Number: 4089183400

LUST:

 Global Id:
 T0608524383

 Action Type:
 RESPONSE

 Date:
 05/06/1993

Action: Other Report / Document

 Global Id:
 T0608524383

 Action Type:
 Other

 Date:
 01/01/1991

 Action:
 Leak Reported

Global Id: T0608524383
Action Type: ENFORCEMENT
Date: 10/03/1994

Action: Closure/No Further Action Letter

LUST:

Global Id: T0608524383

Status: Open - Case Begin Date

Status Date: 01/01/1991

Global Id: T0608524383

Status: Completed - Case Closed

Status Date: 10/03/1994

HIST LUST SANTA CLARA:

Name: Thomas Fallon House Address: 175 W Saint John St

City: San Jose Region: SANTA CLARA

Region Code: 2

SCVWD ID: 07S1E08M02 Oversite Agency: SCVWD

Date Listed: 1992-05-20 00:00:00 Closed Date: 1994-10-03 00:00:00

CORTESE:

Name: THOMAS FALLON HOUSE Address: 175 W SAINT JOHN ST City,State,Zip: SAN JOSE, CA 95112

Region: CORTESE

Direction Distance

Elevation Site Database(s) EPA ID Number

THOMAS FALLON HOUSE (Continued)

S102438919

EDR ID Number

Envirostor Id: Not reported Global ID: Not reported T0608524383

Site/Facility Type: LUST CLEANUP SITE

Cleanup Status: COMPLETED - CASE CLOSED

Status Date: Not reported Site Code: Not reported Latitude: Not reported Not reported Longitude: Owner: Not reported Enf Type: Not reported Swat R: Not reported Flag: active Order No: Not reported Waste Discharge System No: Not reported Not reported Effective Date: Not reported Region 2: WID Id: Not reported Solid Waste Id No: Not reported Waste Management Uit Name: Not reported Active Open File Name:

CERS:

Name: THOMAS FALLON HOUSE
Address: 175 W SAINT JOHN ST
City,State,Zip: SAN JOSE, CA 95112

Site ID: 189899 CERS ID: T0608524383

CERS Description: Leaking Underground Storage Tank Cleanup Site

Affiliation:

Affiliation Type Desc: Regional Board Caseworker

Entity Name: Regional Water Board - SAN FRANCISCO BAY RWQCB (REGION 2)

Entity Title: Not reported

Affiliation Address: 1515 CLAY ST SUITE 1400

Affiliation City: OAKLAND
Affiliation State: CA

Affiliation Country: Not reported
Affiliation Zip: Not reported
Affiliation Phone: Not reported

Affiliation Type Desc: Local Agency Caseworker

Entity Name: UST CASE WORKER - SANTA CLARA COUNTY LOP

Entity Title: Not reported

Affiliation Address: 1555 Berger Drive, Suite 300

Affiliation City: SAN JOSE

Affiliation State: CA

Affiliation Country: Not reported Affiliation Zip: Not reported Affiliation Phone: 4089183400

Direction Distance

Distance Elevation Site EDR ID Number

EDR ID Number

EPA ID Number

L82 VILLA TORINO CPS-SLIC S106235148
East CROSS BASSETT @ MARKET STREET CERS N/A

1/8-1/4 SAN JOSE, CA

0.193 mi.

1019 ft. Site 3 of 3 in cluster L

Relative: SLIC REG 2: Higher Region:

Higher Region: 2
Actual: Facility ID: SL18264685
83 ft. Facility Status: Not reported

Facility Status: Not reported
Date Closed: Not reported
Local Case #: Not reported
How Discovered: Not reported
Leak Cause: Not reported
Leak Source: Not reported
Date Confirmed: Not reported

Date Prelim Site Assmnt Workplan Submitted: Not reported Date Preliminary Site Assessment Began: Not reported Date Pollution Characterization Began: Not reported Date Remediation Plan Submitted: Not reported Date Remedial Action Underway: Not reported Date Post Remedial Action Monitoring Began: Not reported

CPS-SLIC:

Name: VILLA TORINO

Address: CROSS BASSETT @ MARKET STREET

City,State,Zip: SAN JOSE, CA

Region: STATE

Facility Status: Completed - Case Closed

 Status Date:
 07/31/2007

 Global Id:
 SL18264685

Lead Agency: SAN FRANCISCO BAY RWQCB (REGION 2)

Lead Agency Case Number: Not reported Latitude: 37.340022 Longitude: -121.894053

Case Type: Cleanup Program Site

Case Worker: UUU

Local Agency: Not reported RB Case Number: SL18264685 File Location: Not reported Potential Media Affected: Not reported Potential Contaminants of Concern: Not reported Site History: Not reported

Click here to access the California GeoTracker records for this facility:

CERS:

Name: VILLA TORINO

Address: CROSS BASSETT @ MARKET STREET

 City,State,Zip:
 SAN JOSE, CA

 Site ID:
 236146

 CERS ID:
 SL18264685

CERS Description: Cleanup Program Site

Affiliation:

Affiliation Type Desc: Regional Board Caseworker

Entity Name: Regional Water Board - SAN FRANCISCO BAY RWQCB (REGION 2)

Entity Title: Not reported

Affiliation Address: 1515 CLAY ST SUITE 1400

Direction Distance

EDR ID Number Elevation Site Database(s) **EPA ID Number**

VILLA TORINO (Continued) S106235148

Affiliation City: OAKLAND Affiliation State: CA

Affiliation Country: Not reported Affiliation Zip: Not reported Affiliation Phone: Not reported

O83 SAN JOSE TRANSIT MALL CPS-SLIC S118406203

East DEVINE STREET 1/8-1/4 SAN JOSE, CA 95110

0.193 mi.

1020 ft. Site 1 of 3 in cluster O

Relative: CPS-SLIC: Higher Name:

SAN JOSE TRANSIT MALL **DEVINE STREET** Address: Actual: City,State,Zip: SAN JOSE, CA 95110 85 ft.

Region: STATE Facility Status: Open - Inactive Status Date: 06/15/2016 Global Id: T10000008026

Lead Agency: SAN FRANCISCO BAY RWQCB (REGION 2)

Lead Agency Case Number: Not reported Latitude: 37.33958 Longitude: -121.89386

Case Type: Cleanup Program Site

Case Worker: Not reported Local Agency: Not reported RB Case Number: 43S0321

File Location: All Files are on GeoTracker or in the Local Agency Database

Potential Media Affected:

Potential Contaminants of Concern: Waste Oil / Motor / Hydraulic / Lubricating

Not reported Site History:

Click here to access the California GeoTracker records for this facility:

CERS:

SAN JOSE TRANSIT MALL Name: **DEVINE STREET** Address: City,State,Zip: SAN JOSE, CA 95110

Site ID: 360998 T10000008026 CERS ID: **CERS** Description: Cleanup Program Site

1026050587 M84 111 WEST ST. JOHN, LLC RCRA NonGen / NLR CAC003057432

SE 111 W SAINT JOHN ST 1/8-1/4 **SAN JOSE, CA 95113**

0.205 mi.

88 ft.

1084 ft. Site 2 of 3 in cluster M Relative: RCRA NonGen / NLR:

Higher Date Form Received by Agency: 2020-02-25 00:00:00.0

Handler Name: 111 WEST ST. JOHN, LLC Actual:

111 W SAINT JOHN ST Handler Address: Handler City, State, Zip: SAN JOSE, CA 95113 EPA ID: CAC003057432

CERS

N/A

Distance EDR ID Number
Elevation Site EDR ID Number
Database(s) EPA ID Number

111 WEST ST. JOHN, LLC (Continued)

1026050587

Contact Name: ALEX YSLAVA

Contact Address: 111 W SAINT JOHN ST
Contact City, State, Zip: SAN JOSE, CA 95113
Contact Telephone: 408-483-1616
Contact Fax: Not reported

Contact Email: SWILLIAMS@DYNAMICFUEL.NET

Contact Title: Not reported EPA Region: 09

Land Type: Not reported

Federal Waste Generator Description: Not a generator, verified

Non-Notifier: Not reported
Biennial Report Cycle: Not reported
Accessibility: Not reported
Active Site Indicator: Not reported
State District Owner: Not reported
State District: Not reported

Mailing Address:55 2ND STREET, SUITE 1900Mailing City,State,Zip:SAN FRANCISCO, CA 95105Owner Name:111 WEST ST. JOHN, LLC

Owner Type: Other

Operator Name: ALEX YSLAVA

Operator Type: Other Short-Term Generator Activity: No Importer Activity: No Mixed Waste Generator: No Transporter Activity: Nο Transfer Facility Activity: Nο Recycler Activity with Storage: No Small Quantity On-Site Burner Exemption: No Smelting Melting and Refining Furnace Exemption: No **Underground Injection Control:** Nο Off-Site Waste Receipt: No Universal Waste Indicator: No Universal Waste Destination Facility: No Federal Universal Waste: No

Active Site Fed-Reg Treatment Storage and Disposal Facility:
Active Site Converter Treatment storage and Disposal Facility:
Active Site State-Reg Treatment Storage and Disposal Facility:
Not reported
Not reported

Active Site State-Reg Handler: ---

Federal Facility Indicator: Not reported

Hazardous Secondary Material Indicator: N

Sub-Part K Indicator: Not reported

Commercial TSD Indicator: No

Treatment Storage and Disposal Type:

2018 GPRA Permit Baseline:

2018 GPRA Renewals Baseline:

Not on the Baseline

Permit Renewals Workload Universe:

Not reported

Not reported

Permit Workload Universe:

Permit Progress Universe:

Not reported
Post-Closure Workload Universe:

Not reported
Closure Workload Universe:

Not reported

202 GPRA Corrective Action Baseline:

Corrective Action Workload Universe:

Subject to Corrective Action Universe:

No
Non-TSDFs Where RCRA CA has Been Imposed Universe:

TSDFs Potentially Subject to CA Under 3004 (u)/(v) Universe:

No
TSDFs Only Subject to CA under Discretionary Auth Universe:

No

Direction Distance

EDR ID Number Elevation Site Database(s) **EPA ID Number**

111 WEST ST. JOHN, LLC (Continued)

1026050587

Corrective Action Priority Ranking: No NCAPS ranking

Environmental Control Indicator: No Institutional Control Indicator: No Human Exposure Controls Indicator: N/A Groundwater Controls Indicator: N/A

Operating TSDF Universe: Not reported Full Enforcement Universe: Not reported

Significant Non-Complier Universe: No Unaddressed Significant Non-Complier Universe: No Addressed Significant Non-Complier Universe: No Significant Non-Complier With a Compliance Schedule Universe: No

Financial Assurance Required: Not reported

2020-03-06 18:11:11.0 Handler Date of Last Change:

Recognized Trader-Importer: Recognized Trader-Exporter: No Importer of Spent Lead Acid Batteries: No Exporter of Spent Lead Acid Batteries: No Recycler Activity Without Storage: No Manifest Broker: No Sub-Part P Indicator: No

Handler - Owner Operator:

Owner/Operator Indicator: Owner

111 WEST ST. JOHN, LLC Owner/Operator Name:

Legal Status: Other Date Became Current: Not reported Date Ended Current: Not reported

111 W SAINT JOHN ST Owner/Operator Address: Owner/Operator City, State, Zip: SAN JOSE, CA 95113

Owner/Operator Telephone: 408-483-1616 Owner/Operator Telephone Ext: Not reported Owner/Operator Fax: Not reported Owner/Operator Email: Not reported

Owner/Operator Indicator: Operator Owner/Operator Name: ALEX YSLAVA Legal Status: Other Date Became Current: Not reported Date Ended Current: Not reported

111 W SAINT JOHN ST Owner/Operator Address: Owner/Operator City, State, Zip: SAN JOSE, CA 95113 Owner/Operator Telephone: 408-483-1616

Owner/Operator Telephone Ext: Not reported Owner/Operator Fax: Not reported Owner/Operator Email: Not reported

Historic Generators:

2020-02-25 00:00:00.0 Receive Date:

111 WEST ST. JOHN, LLC Handler Name:

Federal Waste Generator Description: Not a generator, verified

State District Owner: Not reported

Large Quantity Handler of Universal Waste: No Recognized Trader Importer: No Recognized Trader Exporter: No Spent Lead Acid Battery Importer: No

Direction Distance

Distance Elevation Site EDR ID Number

EDR ID Number

EPA ID Number

111 WEST ST. JOHN, LLC (Continued)

1026050587

Spent Lead Acid Battery Exporter: No Current Record: Yes

Non Storage Recycler Activity: Not reported Electronic Manifest Broker: Not reported

List of NAICS Codes and Descriptions:

NAICS Code: 531311

NAICS Description: RESIDENTIAL PROPERTY MANAGERS

Facility Has Received Notices of Violations:

Violations: No Violations Found

Evaluation Action Summary:

Evaluations: No Evaluations Found

 M85
 111 MARKET SQUARE
 CUPA Listings
 \$121090870

 SE
 111 W ST JOHN ST STE 820
 HAZMAT
 N/A

1/8-1/4 SAN JOSE, CA 95113

0.205 mi.

1084 ft. Site 3 of 3 in cluster M

Relative: CUPA SANTA CLARA: Higher Name:

HigherName:111 MARKET SQUAREActual:Address:111 W ST JOHN ST STE 82088 ft.City,State,Zip:SAN JOSE, CA 95113

Region: SANTA CLARA
PE#: Not reported

Program Description: HMBP FACILITY, 1-3 CHEMICALS

 Latitude:
 37.337303

 Longitude:
 -121.893625

 Record ID:
 PR0396925

 Facility ID:
 FA0256682

Name: 111 MARKET SQUARE
Address: 111 W ST JOHN ST STE 820
City,State,Zip: SAN JOSE, CA 95113

Region: SANTA CLARA

PE#: 2201

Program Description: GENERATES WASTE OIL ONLY

 Latitude:
 37.337303

 Longitude:
 -121.893625

 Record ID:
 PR0374833

 Facility ID:
 FA0256682

SAN JOSE HAZMAT:

Name: COMMUNITY TOWERS I

Address: 111 W SAINT JOHN ST HIRISE STE 710

City, State, Zip: SAN JOSE, CA 95113

Region: SAN JOSE File Num: 403151

Class: Auto Wrecking/Misc Simple Facility

Direction Distance

Elevation Site Database(s) EPA ID Number

P86 FORMER SHELL SERVICE STATION LUST \$105512879

NE 375 N 1ST ST HIST LUST N/A

1/8-1/4 SAN JOSE, CA 95110 Cortese 0.206 mi. CERS

1089 ft. Site 1 of 5 in cluster P

Relative: LUST REG 2: Higher Region: 2

Actual: Facility Id: Not reported

88 ft. Facility Status: Case Closed
Case Number: 07S1E08E05f

How Discovered: Not reported
Leak Cause: Not reported
Leak Source: Not reported
Date Leak Confirmed: Not reported
Oversight Program: UST

Prelim. Site Assesment Wokplan Submitted: Preliminary Site Assesment Began: 2/5/1993
Pollution Characterization Began: 5/5/1993
Pollution Remediation Plan Submitted: Not reported Date Remediation Action Underway: 1/1/1994
Date Post Remedial Action Monitoring Began: Not reported

LUST SANTA CLARA:

Name: FORMER SHELL SERVICE STATION

Address: 375 N 1ST ST
City,State,Zip: SAN JOSE, CA
Region: SANTA CLARA
SCVWD ID: 07S1E08E05F
Date Closed: 06/26/1996
EDR Link ID: 07S1E08E05F

LUST:

Name: FORMER SHELL SERVICE STATION

Address: 375 N 1ST ST
City,State,Zip: SAN JOSE, CA 95110
Lead Agency: SANTA CLARA COUNTY LOP

Case Type: LUST Cleanup Site

Geo Track: http://geotracker.waterboards.ca.gov/profile_report.asp?global_id=T0608501957

Global Id: T0608501957
Latitude: 37.34179
Longitude: -121.894951

Status: Completed - Case Closed

Status Date: 06/26/1996 Case Worker: UST

RB Case Number: Not reported

Local Agency: SANTA CLARA COUNTY LOP
File Location: All Files are on GeoTracker or in the Local Agency Database

Local Case Number: Not reported

Potential Media Affect: Other Groundwater (uses other than drinking water)

Potential Contaminants of Concern: Gasoline

Potential Contaminants of Concern: Gasoline Site History: Not reported

LUST:

Global Id: T0608501957

Contact Type: Regional Board Caseworker
Contact Name: Regional Water Board

Organization Name: SAN FRANCISCO BAY RWQCB (REGION 2)

Address: 1515 CLAY ST SUITE 1400

Direction Distance

Elevation Site Database(s) EPA ID Number

FORMER SHELL SERVICE STATION (Continued)

S105512879

EDR ID Number

City: OAKLAND
Email: Not reported
Phone Number: Not reported

Global Id: T0608501957

Contact Type: Local Agency Caseworker
Contact Name: UST CASE WORKER
Organization Name: SANTA CLARA COUNTY LOP
Address: 1555 Berger Drive, Suite 300

City: SAN JOSE
Email: Not reported
Phone Number: 4089183400

LUST:

Global Id: T0608501957
Action Type: ENFORCEMENT
Date: 06/26/1996

Action: Closure/No Further Action Letter

 Global Id:
 T0608501957

 Action Type:
 Other

 Date:
 08/31/1994

 Action:
 Leak Reported

Global Id: T0608501957
Action Type: RESPONSE
Date: 06/26/1996

Action: Other Report / Document

 Global Id:
 T0608501957

 Action Type:
 RESPONSE

 Date:
 01/15/1996

Action: Monitoring Report - Quarterly

 Global Id:
 T0608501957

 Action Type:
 ENFORCEMENT

 Date:
 05/31/1995

 Action:
 Staff Letter - #26882

 Global Id:
 T0608501957

 Action Type:
 RESPONSE

 Date:
 07/15/1995

Action: Monitoring Report - Quarterly

Global Id: T0608501957
Action Type: RESPONSE
Date: 10/15/1995

Action: Monitoring Report - Quarterly

 Global Id:
 T0608501957

 Action Type:
 RESPONSE

 Date:
 04/15/1996

Action: Monitoring Report - Quarterly

 Global Id:
 T0608501957

 Action Type:
 REMEDIATION

 Date:
 01/01/1994

Direction Distance

EDR ID Number Elevation Site Database(s) **EPA ID Number**

FORMER SHELL SERVICE STATION (Continued)

S105512879

Action: Soil Vapor Extraction (SVE)

LUST:

Global Id: T0608501957

Status: Open - Case Begin Date

02/05/1993 Status Date:

Global Id: T0608501957

Status: Open - Site Assessment

Status Date: 02/05/1993

T0608501957 Global Id:

Status: Open - Site Assessment

05/05/1993 Status Date:

T0608501957 Global Id: Status: Open - Remediation

Status Date: 01/01/1994

Global Id: T0608501957

Completed - Case Closed Status:

06/26/1996 Status Date:

HIST LUST SANTA CLARA:

Former Shell Service Station Name:

Address: 375 N 1st St City: San Jose Region: SANTA CLARA

Region Code:

SCVWD ID: 07S1E08E05 Oversite Agency: SCVWD

1994-12-05 00:00:00 Date Listed: Closed Date: 1996-06-26 00:00:00

CORTESE:

FORMER SHELL SERVICE STATION Name:

Address: 375 N 1ST ST SAN JOSE, CA 95110 City, State, Zip:

Region: CORTESE Envirostor Id: Not reported Global ID: T0608501957

LUST CLEANUP SITE Site/Facility Type:

Cleanup Status: **COMPLETED - CASE CLOSED**

Status Date: Not reported Site Code: Not reported Latitude: Not reported Longitude: Not reported Owner: Not reported Enf Type: Not reported Swat R: Not reported Flag: active Order No: Not reported Waste Discharge System No: Not reported Effective Date: Not reported Region 2: Not reported

Direction Distance

EDR ID Number Elevation Site Database(s) **EPA ID Number**

FORMER SHELL SERVICE STATION (Continued)

S105512879

WID Id: Not reported Solid Waste Id No: Not reported Not reported Waste Management Uit Name: File Name: Active Open

CERS:

FORMER SHELL SERVICE STATION Name:

Address: 375 N 1ST ST

City, State, Zip: SAN JOSE, CA 95110

Site ID: 249868 CERS ID: T0608501957

CERS Description: Leaking Underground Storage Tank Cleanup Site

Affiliation:

Affiliation Type Desc: Regional Board Caseworker

Entity Name: Regional Water Board - SAN FRANCISCO BAY RWQCB (REGION 2)

Entity Title: Not reported

Affiliation Address: 1515 CLAY ST SUITE 1400

OAKLAND Affiliation City: Affiliation State: CA

Affiliation Country: Not reported Affiliation Zip: Not reported Affiliation Phone: Not reported

Affiliation Type Desc: Local Agency Caseworker

Entity Name: UST CASE WORKER - SANTA CLARA COUNTY LOP

Entity Title: Not reported

Affiliation Address: 1555 Berger Drive, Suite 300

Affiliation City: SAN JOSE

Affiliation State: CA

Affiliation Country: Not reported Not reported Affiliation Zip: Affiliation Phone: 4089183400

N87 **PACIFIC BELL** RCRA-SQG 1000251596 **196 WEST SAINT JOHN STREET FINDS** CAT080024961 SE

1/8-1/4 0.209 mi.

SAN JOSE, CA 95110 **ECHO**

1101 ft. Site 2 of 2 in cluster N

RCRA-SQG:

Relative:

Higher Date Form Received by Agency: 1996-09-01 00:00:00.0

PACIFIC BELL Handler Name: Actual:

196 WEST SAINT JOHN STREET Handler Address: 88 ft.

> Handler City, State, Zip: SAN JOSE, CA 95110 CAT080024961 EPA ID: Contact Name: Not reported Contact Address: Not reported Contact City, State, Zip: Not reported Contact Telephone: Not reported Contact Fax: Not reported Contact Email: Not reported Contact Title: Not reported

EPA Region:

Land Type: Not reported

Small Quantity Generator Federal Waste Generator Description:

Non-Notifier: Not reported

MAP FINDINGS Map ID Direction

Distance Elevation

EDR ID Number Site Database(s) **EPA ID Number**

PACIFIC BELL (Continued)

1000251596

Biennial Report Cycle: Not reported Accessibility: Not reported Active Site Indicator: Handler Activities

State District Owner: CA State District:

2 NORTH SECOND ST ROOM 1125 Mailing Address:

Mailing City, State, Zip: SAN JOSE, CA 95113

Owner Name: Not reported Owner Type: Not reported Operator Name: NOT REQUIRED

Operator Type: Private Short-Term Generator Activity: No Importer Activity: No Mixed Waste Generator: No Transporter Activity: No Transfer Facility Activity: No Recycler Activity with Storage: Nο Small Quantity On-Site Burner Exemption: No Smelting Melting and Refining Furnace Exemption: No **Underground Injection Control:** No Off-Site Waste Receipt: No Universal Waste Indicator: No Universal Waste Destination Facility: No Federal Universal Waste: No

Active Site Fed-Reg Treatment Storage and Disposal Facility: Not reported Active Site Converter Treatment storage and Disposal Facility: Not reported Active Site State-Reg Treatment Storage and Disposal Facility: Not reported

Active Site State-Reg Handler:

Federal Facility Indicator: Not reported Hazardous Secondary Material Indicator:

NN Sub-Part K Indicator: Not reported

Commercial TSD Indicator: Nο

Treatment Storage and Disposal Type:

Not reported 2018 GPRA Permit Baseline: Not on the Baseline 2018 GPRA Renewals Baseline: Not on the Baseline Permit Renewals Workload Universe: Not reported Permit Workload Universe: Not reported Permit Progress Universe: Not reported Post-Closure Workload Universe: Not reported Closure Workload Universe: Not reported

202 GPRA Corrective Action Baseline: No Corrective Action Workload Universe: No Subject to Corrective Action Universe: No Non-TSDFs Where RCRA CA has Been Imposed Universe: No TSDFs Potentially Subject to CA Under 3004 (u)/(v) Universe: No TSDFs Only Subject to CA under Discretionary Auth Universe: No

Corrective Action Priority Ranking: No NCAPS ranking

Environmental Control Indicator: No Institutional Control Indicator: No N/A Human Exposure Controls Indicator: Groundwater Controls Indicator: N/A

Operating TSDF Universe: Not reported Full Enforcement Universe: Not reported

Significant Non-Complier Universe: No Unaddressed Significant Non-Complier Universe: No Addressed Significant Non-Complier Universe: No Significant Non-Complier With a Compliance Schedule Universe: No

MAP FINDINGS Map ID Direction

Distance

EDR ID Number Elevation Site Database(s) **EPA ID Number**

PACIFIC BELL (Continued) 1000251596

Financial Assurance Required: Not reported

2002-06-27 03:58:26.0 Handler Date of Last Change:

Recognized Trader-Importer: No Recognized Trader-Exporter: No Importer of Spent Lead Acid Batteries: No Exporter of Spent Lead Acid Batteries: No

Recycler Activity Without Storage: Not reported Manifest Broker: Not reported Sub-Part P Indicator: Not reported

Handler - Owner Operator:

Owner/Operator Indicator: Operator NOT REQUIRED Owner/Operator Name:

Legal Status: Private Date Became Current: Not reported Date Ended Current: Not reported Owner/Operator Address: **NOT REQUIRED**

Owner/Operator City, State, Zip: NOT REQUIRED, ME 99999

Owner/Operator Telephone: 415-555-1212 Owner/Operator Telephone Ext: Not reported Owner/Operator Fax: Not reported Owner/Operator Email: Not reported

Owner/Operator Indicator: Owner

Owner/Operator Name: THE PACIFIC TELEPHONE AND TELEGRAPH CO

Legal Status: Private Date Became Current: Not reported Date Ended Current: Not reported Owner/Operator Address: NOT REQUIRED

Owner/Operator City, State, Zip: NOT REQUIRED, ME 99999

Owner/Operator Telephone: 415-555-1212 Owner/Operator Telephone Ext: Not reported Owner/Operator Fax: Not reported Owner/Operator Email: Not reported

Historic Generators:

Receive Date: 1996-09-01 00:00:00.0

Handler Name: PACIFIC BELL

Federal Waste Generator Description: **Small Quantity Generator**

State District Owner: CA Large Quantity Handler of Universal Waste: No Recognized Trader Importer: No Recognized Trader Exporter: No Spent Lead Acid Battery Importer: No Spent Lead Acid Battery Exporter: No Current Record: Yes

Non Storage Recycler Activity: Not reported Electronic Manifest Broker: Not reported

Receive Date: 1981-01-26 00:00:00.0

PACIFIC BELL Handler Name:

Federal Waste Generator Description: Large Quantity Generator

State District Owner: CA Large Quantity Handler of Universal Waste: No Recognized Trader Importer: No

Direction Distance

EDR ID Number Elevation Site Database(s) **EPA ID Number**

PACIFIC BELL (Continued) 1000251596

Recognized Trader Exporter: No Spent Lead Acid Battery Importer: No Spent Lead Acid Battery Exporter: No Current Record: No

Non Storage Recycler Activity: Not reported Electronic Manifest Broker: Not reported

List of NAICS Codes and Descriptions:

NAICS Codes: No NAICS Codes Found

Facility Has Received Notices of Violations:

No Violations Found Violations:

Evaluation Action Summary:

No Evaluations Found **Evaluations:**

FINDS:

Registry ID: 110002952270

Click Here:

Environmental Interest/Information System:

RCRAInfo is a national information system that supports the Resource Conservation and Recovery Act (RCRA) program through the tracking of events and activities related to facilities that generate, transport, and treat, store, or dispose of hazardous waste. RCRAInfo allows RCRA program staff to track the notification, permit, compliance, and corrective action activities required under RCRA.

Click this hyperlink while viewing on your computer to access additional FINDS: detail in the EDR Site Report.

ECHO:

Envid: 1000251596 Registry ID: 110002952270

DFR URL: http://echo.epa.gov/detailed-facility-report?fid=110002952270

PACIFIC BELL Name:

196 WEST SAINT JOHN STREET Address:

City,State,Zip: SAN JOSE, CA 95110

88 **RIVER STREET PROJECT** South 350 W JULIAN ST 1/8-1/4 **SAN JOSE, CA 95112** 0.211 mi. 1116 ft.

LUST S105086170 **HIST LUST** N/A Cortese **CERS**

Relative: LUST REG 2: Lower Region:

Facility Id: Not reported Actual: Facility Status: Case Closed 82 ft.

07S1E07J01f Case Number: How Discovered: Not reported Leak Cause: Not reported Leak Source: Not reported Date Leak Confirmed: Not reported Oversight Program: LUST

Direction Distance

Elevation Site Database(s) EPA ID Number

RIVER STREET PROJECT (Continued)

S105086170

EDR ID Number

Prelim. Site Assesment Wokplan Submitted: Not reported Preliminary Site Assesment Began: 8/30/2000 Pollution Characterization Began: 8/30/2000 Pollution Remediation Plan Submitted: Not reported Date Remediation Action Underway: Not reported Date Post Remedial Action Monitoring Began: Not reported

LUST SANTA CLARA:

Name: RIVER STREET PROJECT

 Address:
 350 W JULIAN ST

 City, State, Zip:
 SAN JOSE, CA

 Region:
 SANTA CLARA

 SCVWD ID:
 07S1E07J01F

 Date Closed:
 07/23/2001

 EDR Link ID:
 07S1E07J01F

LUST:

Name: RIVER STREET PROJECT

Address: 350 W JULIAN ST City,State,Zip: SAN JOSE, CA 95112

Lead Agency: SANTA CLARA COUNTY LOP

Case Type: LUST Cleanup Site

Geo Track: http://geotracker.waterboards.ca.gov/profile_report.asp?global_id=T0608589591

 Global Id:
 T0608589591

 Latitude:
 37.3360948948769

 Longitude:
 -121.898607777771

 Status:
 Completed - Case Closed

Status Date: 07/23/2001
Case Worker: UST
RB Case Number: Not reported

Local Agency: SANTA CLARA COUNTY LOP

File Location: All Files are on GeoTracker or in the Local Agency Database

Local Case Number: Not reported

Potential Media Affect: Other Groundwater (uses other than drinking water)

Potential Contaminants of Concern: Gasoline Site History: Not reported

LUST:

Global Id: T0608589591

Contact Type: Regional Board Caseworker Contact Name: Regional Water Board

Organization Name: SAN FRANCISCO BAY RWQCB (REGION 2)

Address: 1515 CLAY ST SUITE 1400

City: OAKLAND
Email: Not reported
Phone Number: Not reported

Global Id: T0608589591

Contact Type: Local Agency Caseworker
Contact Name: UST CASE WORKER
Organization Name: SANTA CLARA COUNTY LOP
Address: 1555 Berger Drive, Suite 300

City: SAN JOSE
Email: Not reported
Phone Number: 4089183400

Direction Distance

EDR ID Number Elevation Site Database(s) **EPA ID Number**

RIVER STREET PROJECT (Continued)

S105086170

LUST:

T0608589591 Global Id: Action Type: Other Date: 09/22/2000 Action: Leak Reported

T0608589591 Global Id: **ENFORCEMENT** Action Type: Date: 05/09/2001

Action: Staff Letter - #27138

Global Id: T0608589591 Action Type: **RESPONSE** Date: 05/01/2001

Action: Tank Removal Report / UST Sampling Report

Global Id: T0608589591 Action Type: **RESPONSE** Date: 01/01/2000 Action: Correspondence

T0608589591 Global Id: Action Type: **RESPONSE** 06/03/2005 Date:

Other Report / Document Action:

Global Id: T0608589591 Action Type: **RESPONSE** Date: 04/03/2001

Preliminary Site Assessment Report Action:

Global Id: T0608589591 Action Type: **RESPONSE** Date: 05/09/2001

Soil and Water Investigation Report Action:

Global Id: T0608589591 Action Type: **RESPONSE** 06/03/2005 Date:

Other Report / Document Action:

Global Id: T0608589591 Action Type: **RESPONSE** Date: 09/21/2000

Unauthorized Release Form Action:

Global Id: T0608589591 **RESPONSE** Action Type: 06/18/2001 Date: Action: Request for Closure

Global Id: T0608589591 **RESPONSE** Action Type: 03/29/2001 Date: Action: Other Workplan

Global Id: T0608589591

Direction Distance

Elevation Site Database(s) EPA ID Number

RIVER STREET PROJECT (Continued)

S105086170

EDR ID Number

Action Type: ENFORCEMENT Date: 06/03/2005
Action: Other Report

 Global Id:
 T0608589591

 Action Type:
 RESPONSE

 Date:
 05/17/2001

Action: Soil and Water Investigation Report

LUST:

Global Id: T0608589591

Status: Open - Case Begin Date

Status Date: 08/30/2000

Global Id: T0608589591

Status: Open - Site Assessment

Status Date: 08/30/2000

Global Id: T0608589591

Status: Completed - Case Closed

Status Date: 07/23/2001

HIST LUST SANTA CLARA:

Name: River Street Project
Address: 350 W Julian St
City: San Jose
Region: SANTA CLARA

Region Code: 2

SCVWD ID: 07S1E07J01 Oversite Agency: SCVWD

Date Listed: 2000-10-16 00:00:00 Closed Date: 2001-07-23 00:00:00

CORTESE:

Name:RIVER STREET PROJECTAddress:350 W JULIAN STCity, State, Zip:SAN JOSE, CA 95112

Region: CORTESE
Envirostor Id: Not reported
Global ID: T0608589591

Site/Facility Type: LUST CLEANUP SITE

Cleanup Status: COMPLETED - CASE CLOSED

Status Date: Not reported Site Code: Not reported Latitude: Not reported Longitude: Not reported Not reported Owner: Not reported Enf Type: Swat R: Not reported Flag: active Order No: Not reported Waste Discharge System No: Not reported Effective Date: Not reported Region 2: Not reported WID Id: Not reported

Direction Distance

Elevation Site Database(s) EPA ID Number

RIVER STREET PROJECT (Continued)

S105086170

EDR ID Number

Solid Waste Id No: Not reported Waste Management Uit Name: Not reported Active Open

CERS:

Name: RIVER STREET PROJECT
Address: 350 W JULIAN ST
City,State,Zip: SAN JOSE, CA 95112
Site ID: 195977

CERS ID: T0608589591

CERS Description: Leaking Underground Storage Tank Cleanup Site

Affiliation:

Affiliation Type Desc: Local Agency Caseworker

Entity Name: UST CASE WORKER - SANTA CLARA COUNTY LOP

Entity Title: Not reported

Affiliation Address: 1555 Berger Drive, Suite 300

Affiliation City: SAN JOSE

Affiliation State: CA

Affiliation Country: Not reported Affiliation Zip: Not reported Affiliation Phone: 4089183400

Affiliation Type Desc: Regional Board Caseworker

Entity Name: Regional Water Board - SAN FRANCISCO BAY RWQCB (REGION 2)

Entity Title: Not reported

Affiliation Address: 1515 CLAY ST SUITE 1400

Affiliation City: OAKLAND
Affiliation State: CA

Affiliation Country: Not reported
Affiliation Zip: Not reported
Affiliation Phone: Not reported

89 T-MOBILE WEST CORP SF150432Z HAZMAT S121173378

WNW 451 COLEMAN AV CELL 1/8-1/4 SAN JOSE, CA 95110

0.212 mi. 1118 ft.

Relative: SAN JOSE HAZMAT:

Lower Name: T-MOBILE WEST CORP SF150432Z

Actual: Address: 451 COLEMAN AV CELL 73 ft. City,State,Zip: SAN JOSE, CA 95110

Region: SAN JOSE File Num: 604111

Class: Auto Wrecking/Misc Simple Facility

N/A

Direction Distance

EDR ID Number Elevation Site **EPA ID Number** Database(s)

P90 **VTA BASSETT DEPRESSION** RCRA NonGen / NLR 1025860907 CAC003041582

NE **BASSETT ST & N 1ST ST** 1/8-1/4 SAN JOSE, CA 95110

0.216 mi.

1138 ft. Site 2 of 5 in cluster P

Relative: RCRA NonGen / NLR: Higher

Date Form Received by Agency: 2019-11-01 00:00:00.0

Handler Name: VTA BASSETT DEPRESSION Actual: Handler Address: 86 ft.

BASSETT ST & N 1ST ST Handler City, State, Zip: SAN JOSE, CA 95110 EPA ID: CAC003041582 **GURPREET GILL** Contact Name: Contact Address: 3331 N FIRST ST Contact City, State, Zip: SAN JOSE, CA 95134

Contact Telephone: 408-221-4094 Contact Fax: Not reported

Contact Email: GURPREET.GILL@VTA.ORG

Contact Title: Not reported EPA Region: 09

Land Type: Not reported

Federal Waste Generator Description: Not a generator, verified

Non-Notifier: Not reported Biennial Report Cycle: Not reported Accessibility: Not reported Active Site Indicator: Not reported State District Owner: Not reported State District: Not reported Mailing Address: 3331 N FIRST ST Mailing City, State, Zip: SAN JOSE, CA 95134 Owner Name: VTA SANTA CLARA

Owner Type: Other

Operator Name: **GURPREET GILL**

Operator Type: Other Short-Term Generator Activity: No Importer Activity: No Mixed Waste Generator: No Transporter Activity: No Transfer Facility Activity: No Recycler Activity with Storage: No Small Quantity On-Site Burner Exemption: No Smelting Melting and Refining Furnace Exemption: No **Underground Injection Control:** No Off-Site Waste Receipt: No Universal Waste Indicator: No Universal Waste Destination Facility: No Federal Universal Waste: No

Active Site Fed-Reg Treatment Storage and Disposal Facility: Not reported Active Site Converter Treatment storage and Disposal Facility: Not reported Active Site State-Reg Treatment Storage and Disposal Facility: Not reported

Active Site State-Reg Handler:

Federal Facility Indicator: Not reported

Hazardous Secondary Material Indicator: Ν

Sub-Part K Indicator: Not reported

Commercial TSD Indicator: No

Treatment Storage and Disposal Type: Not reported 2018 GPRA Permit Baseline: Not on the Baseline 2018 GPRA Renewals Baseline: Not on the Baseline Permit Renewals Workload Universe: Not reported

Distance Elevation Site EDR ID Number

Database(s) EPA ID Number

VTA BASSETT DEPRESSION (Continued)

1025860907

Permit Workload Universe:

Permit Progress Universe:

Post-Closure Workload Universe:

Closure Workload Universe:

Not reported
Not reported
Not reported

202 GPRA Corrective Action Baseline:

Corrective Action Workload Universe:

No Subject to Corrective Action Universe:

No Non-TSDFs Where RCRA CA has Been Imposed Universe:

TSDFs Potentially Subject to CA Under 3004 (u)/(v) Universe:

No TSDFs Only Subject to CA under Discretionary Auth Universe:

No

Corrective Action Priority Ranking: No NCAPS ranking

Environmental Control Indicator:

Institutional Control Indicator:

Human Exposure Controls Indicator:

N/A

Groundwater Controls Indicator:

N/A

N/A

Operating TSDF Universe:

Full Enforcement Universe:

Not reported

Not reported

Significant Non-Complier Universe: No Unaddressed Significant Non-Complier Universe: No Addressed Significant Non-Complier Universe: No Significant Non-Complier With a Compliance Schedule Universe: No

Financial Assurance Required: Not reported

Handler Date of Last Change: 2019-11-08 14:10:16.0

No

Not reported

Recognized Trader-Importer:

Recognized Trader-Exporter:

Importer of Spent Lead Acid Batteries:

Exporter of Spent Lead Acid Batteries:

No
Recycler Activity Without Storage:

No
Manifest Broker:

No

Handler - Owner Operator:

Owner/Operator Email:

Sub-Part P Indicator:

Owner/Operator Indicator: Operator

Owner/Operator Name: GURPREET GILL

Legal Status: Other

Date Became Current:

Date Ended Current:

Owner/Operator Address:

Owner/Operator City, State, Zip:

Owner/Operator Telephone:

Owner/Operator Telephone Ext:

Owner/Operator Fax:

Not reported

Not reported

Not reported

Owner/Operator Indicator: Owner

Owner/Operator Name: VTA SANTA CLARA

Legal Status:OtherDate Became Current:Not reportedDate Ended Current:Not reportedOwner/Operator Address:3331 N FIRST STOwner/Operator City, State, Zip:SAN JOSE, CA 95134

Owner/Operator Telephone: 408-221-4094
Owner/Operator Telephone Ext: Not reported
Owner/Operator Fax: Not reported
Owner/Operator Email: Not reported

Direction Distance

EDR ID Number Elevation Site Database(s) **EPA ID Number**

VTA BASSETT DEPRESSION (Continued)

1025860907

Historic Generators:

2019-11-01 00:00:00.0 Receive Date:

VTA BASSETT DEPRESSION Handler Name:

Federal Waste Generator Description: Not a generator, verified

State District Owner: Not reported

Large Quantity Handler of Universal Waste: No Recognized Trader Importer: No Recognized Trader Exporter: No Spent Lead Acid Battery Importer: No Spent Lead Acid Battery Exporter: No Current Record: Yes

Non Storage Recycler Activity: Not reported Electronic Manifest Broker: Not reported

List of NAICS Codes and Descriptions:

NAICS Code: 56299

NAICS Description: ALL OTHER WASTE MANAGEMENT SERVICES

Facility Has Received Notices of Violations:

No Violations Found Violations:

Evaluation Action Summary:

Evaluations: No Evaluations Found

P91 HIST CORTESE \$110060334 **SHELL** ΝE 375 1ST N/A

1/8-1/4 SAN JOSE, CA

0.216 mi.

1141 ft. Site 3 of 5 in cluster P

Relative: HIST CORTESE:

Higher SHELL edr_fname: 375 1ST edr fadd1: Actual: 86 ft. City, State, Zip: SAN JOSE, CA

CORTESE Region: Facility County Code: 43 Reg By: LTNKA Reg Id: 43-2131

Q92 **CSJ RYLAND SWIMMING POOL** HAZMAT S115780456 N/A

ΝE **421 N 1ST ST**

1/8-1/4 **SAN JOSE, CA 95126**

0.225 mi.

Site 1 of 4 in cluster Q 1189 ft. Relative: SAN JOSE HAZMAT:

CSJ RYLAND SWIMMING POOL Higher Name:

Address: 421 N 1ST ST Actual: City,State,Zip: SAN JOSE, CA 95126 84 ft.

SAN JOSE Region: File Num: 402470 Class: City Facility

Direction Distance

NE

1202 ft.

EDR ID Number Elevation Site Database(s) **EPA ID Number**

Q93 CITY OF SJ-ROTARY RYLAND POOL **CUPA Listings** S121474547

421 N 1ST ST N/A

1/8-1/4 SAN JOSE, CA 95110

0.225 mi. 1189 ft. Site 2 of 4 in cluster Q

Relative: CUPA SANTA CLARA:

Higher CITY OF SJ-ROTARY RYLAND POOL Name:

Address: 421 N 1ST ST Actual: City,State,Zip: SAN JOSE, CA 95110 84 ft.

Region: SANTA CLARA PE#: Not reported

Program Description: HMBP FACILITY, 1-3 CHEMICALS

Latitude: 37.3420366 Longitude: -121.8950892 Record ID: PR0401455 Facility ID: FA0269758

94 **SMITH & MCKAY PRINTING CO, INC CUPA Listings** S121472907

South 96 N ALMADEN BL

1/8-1/4 SAN JOSE, CA 95110 0.228 mi.

CUPA SANTA CLARA: Relative:

Higher SMITH & MCKAY PRINTING CO, INC Name:

Address: 96 N ALMADEN BL Actual: City, State, Zip: SAN JOSE, CA 95110 83 ft. Region: SANTA CLARA

PE#: 2202

GENERATES < 100 KG/YR Program Description:

Latitude: 37.335612 Longitude: -121.894372 Record ID: PR0374733 Facility ID: FA0256617

R95 THE PRESS CPS-SLIC S103671546

SSE **76 NOTRE DAME AVENUE DEED** N/A 1/8-1/4 **SAN JOSE, CA 95113 EMI** 0.228 mi. **CERS**

1205 ft. Site 1 of 2 in cluster R

CPS-SLIC: Relative: Higher CARLYSLE DEVELOPMENT Name:

76 NOTRE DAME Address: Actual: City, State, Zip: SAN JOSE, CA 95113 87 ft. Region: STATE

> **Facility Status:** Completed - Case Closed Status Date: 08/28/2014

T10000003326 Global Id: Lead Agency: SANTA CLARA COUNTY LOP

Lead Agency Case Number: 07S1E07J02s Latitude: 37.335639 Longitude: -121.895093 Case Type:

Cleanup Program Site

Case Worker:

SANTA CLARA COUNTY LOP Local Agency:

RB Case Number: Not reported N/A

Direction Distance

Elevation Site Database(s) EPA ID Number

THE PRESS (Continued) S103671546

File Location: All Files are on GeoTracker or in the Local Agency Database Potential Media Affected: Other Groundwater (uses other than drinking water), Soil

Potential Contaminants of Concern: Lead, Gasoline

Site History: Subsurface investigations conducted prior to site redevelopment found

elevated concentrations of lead and petroleum hydrocarbons in soil and groundwater at the site. Proposed to excavate and remove impacted

soil. The project encompasses the entire city block.

Click here to access the California GeoTracker records for this facility:

DEED:

Name: CARLYSLE DEVELOPMENT

Address: 76 NOTRE DAME
City,State,Zip: SAN JOSE, CA 95113
Envirostor ID: T10000003326
Area: Not reported
Sub Area: Not reported

Site Type: SLIC

Status: COMPLETED - CASE CLOSED

Agency: SWRCB
Covenant Uploaded: Y
Deed Date(s): 07/18/2014

File Name: Geotracker Land Use/Deed Restrictions

EMI:

Name:ROSICRUCIAN PRESS LTDAddress:76 NOTRE DAME AVENUECity, State, Zip:SAN JOSE, CA 951131703

 Year:
 1990

 County Code:
 43

 Air Basin:
 SF

 Facility ID:
 6079

 Air District Name:
 BA

 SIC Code:
 2759

Air District Name:

Community Health Air Pollution Info System:

Consolidated Emission Reporting Rule:

BAY AREA AQMD

Not reported

Not reported

Total Organic Hydrocarbon Gases Tons/Yr: 7
Reactive Organic Gases Tons/Yr: 7
Carbon Monoxide Emissions Tons/Yr: 0
NOX - Oxides of Nitrogen Tons/Yr: 0
SOX - Oxides of Sulphur Tons/Yr: 0
Particulate Matter Tons/Yr: 0
Part. Matter 10 Micrometers and Smllr Tons/Yr:0

Name: THE PRESS

Address: 76 NOTRE DAME AVENUE City, State, Zip: SAN JOSE, CA 951131703

 Year:
 1996

 County Code:
 43

 Air Basin:
 SF

 Facility ID:
 6079

 Air District Name:
 BA

 SIC Code:
 2759

Air District Name: BAY AREA AQMD Community Health Air Pollution Info System: Not reported

Direction Distance

Elevation Site Database(s) EPA ID Number

THE PRESS (Continued) S103671546

Consolidated Emission Reporting Rule: Not reported

Total Organic Hydrocarbon Gases Tons/Yr: 0
Reactive Organic Gases Tons/Yr: 0
Carbon Monoxide Emissions Tons/Yr: 0
NOX - Oxides of Nitrogen Tons/Yr: 0
SOX - Oxides of Sulphur Tons/Yr: 0
Particulate Matter Tons/Yr: 0
Part. Matter 10 Micrometers and Smllr Tons/Yr:0

Name: THE PRESS

Address: 76 NOTRE DAME AVENUE City, State, Zip: SAN JOSE, CA 951131703

 Year:
 1997

 County Code:
 43

 Air Basin:
 SF

 Facility ID:
 6079

 Air District Name:
 BA

 SIC Code:
 2759

Air District Name: BAY AREA AQMD
Community Health Air Pollution Info System: Not reported
Consolidated Emission Reporting Rule: Not reported

Total Organic Hydrocarbon Gases Tons/Yr: 0
Reactive Organic Gases Tons/Yr: 0
Carbon Monoxide Emissions Tons/Yr: 0
NOX - Oxides of Nitrogen Tons/Yr: 0
SOX - Oxides of Sulphur Tons/Yr: 0
Particulate Matter Tons/Yr: 0
Part. Matter 10 Micrometers and Smllr Tons/Yr:0

Name: THE PRESS

Address: 76 NOTRE DAME AVENUE City, State, Zip: SAN JOSE, CA 951131703

 Year:
 1998

 County Code:
 43

 Air Basin:
 SF

 Facility ID:
 6079

 Air District Name:
 BA

 SIC Code:
 2759

Air District Name: BAY AREA AQMD
Community Health Air Pollution Info System: Not reported
Consolidated Emission Reporting Rule: Not reported

Total Organic Hydrocarbon Gases Tons/Yr: 0
Reactive Organic Gases Tons/Yr: 0
Carbon Monoxide Emissions Tons/Yr: 0
NOX - Oxides of Nitrogen Tons/Yr: 0
SOX - Oxides of Sulphur Tons/Yr: 0
Particulate Matter Tons/Yr: 0
Part. Matter 10 Micrometers and Smllr Tons/Yr:0

Name: THE PRESS

Address: 76 NOTRE DAME AVENUE City,State,Zip: SAN JOSE, CA 951131703

 Year:
 1999

 County Code:
 43

 Air Basin:
 SF

 Facility ID:
 6079

 Air District Name:
 BA

Direction Distance

EDR ID Number Elevation Site Database(s) **EPA ID Number**

THE PRESS (Continued) S103671546

SIC Code: 2759

BAY AREA AQMD Air District Name: Community Health Air Pollution Info System: Not reported Consolidated Emission Reporting Rule: Not reported

Total Organic Hydrocarbon Gases Tons/Yr: Reactive Organic Gases Tons/Yr: 2 Carbon Monoxide Emissions Tons/Yr: 0 NOX - Oxides of Nitrogen Tons/Yr: 0 SOX - Oxides of Sulphur Tons/Yr: 0 Particulate Matter Tons/Yr: 0 Part. Matter 10 Micrometers and Smllr Tons/Yr:0

Name: THE PRESS

Address: 76 NOTRE DAME AVENUE City, State, Zip: SAN JOSE, CA 951131703

Year: 2000 County Code: 43 Air Basin: SF Facility ID: 6079 Air District Name: BA SIC Code: 2759

Air District Name: **BAY AREA AQMD** Community Health Air Pollution Info System: Not reported Consolidated Emission Reporting Rule: Not reported

Total Organic Hydrocarbon Gases Tons/Yr: Reactive Organic Gases Tons/Yr: 2 Carbon Monoxide Emissions Tons/Yr: 0 NOX - Oxides of Nitrogen Tons/Yr: 0 SOX - Oxides of Sulphur Tons/Yr: 0 Particulate Matter Tons/Yr: 0 Part. Matter 10 Micrometers and Smllr Tons/Yr:0

THE PRESS Name:

Address: 76 NOTRE DAME AVENUE SAN JOSE, CA 951131703 City, State, Zip:

Year: 2001 County Code: 43 Air Basin: SF Facility ID: 6079 Air District Name: BA SIC Code: 2759

BAY AREA AQMD Air District Name: Community Health Air Pollution Info System: Not reported Consolidated Emission Reporting Rule: Not reported

Total Organic Hydrocarbon Gases Tons/Yr: Reactive Organic Gases Tons/Yr: 7 Carbon Monoxide Emissions Tons/Yr: 0 NOX - Oxides of Nitrogen Tons/Yr: 0 SOX - Oxides of Sulphur Tons/Yr: 0 Particulate Matter Tons/Yr: 0 Part. Matter 10 Micrometers and Smllr Tons/Yr:0

THE PRESS Name:

Address: 76 NOTRE DAME AVENUE City, State, Zip: SAN JOSE, CA 951131703

2002 Year: County Code: 43

Direction Distance

Elevation Site Database(s) EPA ID Number

THE PRESS (Continued) S103671546

Air Basin: SF
Facility ID: 6079
Air District Name: BA
SIC Code: 2759

Air District Name:

Community Health Air Pollution Info System:

Consolidated Emission Reporting Rule:

BAY AREA AQMD

Not reported

Not reported

Total Organic Hydrocarbon Gases Tons/Yr: 32
Reactive Organic Gases Tons/Yr: 32
Carbon Monoxide Emissions Tons/Yr: 0
NOX - Oxides of Nitrogen Tons/Yr: 0
SOX - Oxides of Sulphur Tons/Yr: 0
Particulate Matter Tons/Yr: 0
Part. Matter 10 Micrometers and Smllr Tons/Yr:0

Name: THE PRESS

Address: 76 NOTRE DAME AVENUE City, State, Zip: SAN JOSE, CA 951131703

 Year:
 2003

 County Code:
 43

 Air Basin:
 SF

 Facility ID:
 6079

 Air District Name:
 BA

 SIC Code:
 2759

Air District Name:

Community Health Air Pollution Info System:

Consolidated Emission Reporting Rule:

Not reported

Not reported

Total Organic Hydrocarbon Gases Tons/Yr: 3
Reactive Organic Gases Tons/Yr: 3
Carbon Monoxide Emissions Tons/Yr: 0
NOX - Oxides of Nitrogen Tons/Yr: 0
SOX - Oxides of Sulphur Tons/Yr: 0
Particulate Matter Tons/Yr: 0
Part. Matter 10 Micrometers and Smllr Tons/Yr:0

Name: THE PRESS

Address: 76 NOTRE DAME AVENUE
City,State,Zip: SAN JOSE, CA 951131703

 Year:
 2004

 County Code:
 43

 Air Basin:
 SF

 Facility ID:
 6079

 Air District Name:
 BA

 SIC Code:
 2759

Air District Name: BAY AREA AQMD
Community Health Air Pollution Info System: Not reported
Consolidated Emission Reporting Rule: Not reported

Total Organic Hydrocarbon Gases Tons/Yr: 5.22
Reactive Organic Gases Tons/Yr: 5.22
Carbon Monoxide Emissions Tons/Yr: 0
NOX - Oxides of Nitrogen Tons/Yr: 0
SOX - Oxides of Sulphur Tons/Yr: 0
Particulate Matter Tons/Yr: 0
Part. Matter 10 Micrometers and Smllr Tons/Yr:0

Name: THE PRESS

Address: 76 NOTRE DAME AVENUE

Direction Distance

Elevation Site Database(s) EPA ID Number

THE PRESS (Continued) S103671546

City, State, Zip: SAN JOSE, CA 951131703

 Year:
 2005

 County Code:
 43

 Air Basin:
 SF

 Facility ID:
 6079

 Air District Name:
 BA

 SIC Code:
 2759

Air District Name: **BAY AREA AQMD** Community Health Air Pollution Info System: Not reported Consolidated Emission Reporting Rule: Not reported Total Organic Hydrocarbon Gases Tons/Yr: 3.424 Reactive Organic Gases Tons/Yr: 3.424 Carbon Monoxide Emissions Tons/Yr: 0 NOX - Oxides of Nitrogen Tons/Yr: 0 SOX - Oxides of Sulphur Tons/Yr: 0 Particulate Matter Tons/Yr: n Part. Matter 10 Micrometers and Smllr Tons/Yr:0

Name: THE PRESS

Address: 76 NOTRE DAME AVENUE City, State, Zip: SAN JOSE, CA 951131703

 Year:
 2006

 County Code:
 43

 Air Basin:
 SF

 Facility ID:
 6079

 Air District Name:
 BA

 SIC Code:
 2759

Air District Name: **BAY AREA AQMD** Community Health Air Pollution Info System: Not reported Consolidated Emission Reporting Rule: Not reported Total Organic Hydrocarbon Gases Tons/Yr: 3.424 Reactive Organic Gases Tons/Yr: 3.424 Carbon Monoxide Emissions Tons/Yr: NOX - Oxides of Nitrogen Tons/Yr: 0 SOX - Oxides of Sulphur Tons/Yr: 0 Particulate Matter Tons/Yr: O Part. Matter 10 Micrometers and Smllr Tons/Yr:0

Name: THE PRESS

Address: 76 NOTRE DAME AVENUE City, State, Zip: SAN JOSE, CA 951131703

 Year:
 2007

 County Code:
 43

 Air Basin:
 SF

 Facility ID:
 6079

 Air District Name:
 BA

 SIC Code:
 2759

Part. Matter 10 Micrometers and Smllr Tons/Yr:0

Air District Name: BAY AREA AQMD Community Health Air Pollution Info System: Not reported Consolidated Emission Reporting Rule: Not reported Total Organic Hydrocarbon Gases Tons/Yr: 3.872 Reactive Organic Gases Tons/Yr: 3.872 Carbon Monoxide Emissions Tons/Yr: 0 NOX - Oxides of Nitrogen Tons/Yr: 0 SOX - Oxides of Sulphur Tons/Yr: 0 Particulate Matter Tons/Yr:

Direction Distance

Elevation Site Database(s) EPA ID Number

THE PRESS (Continued) S103671546

Name: THE PRESS

Address: 76 NOTRE DAME AVENUE City, State, Zip: SAN JOSE, CA 95113

 Year:
 2008

 County Code:
 43

 Air Basin:
 SF

 Facility ID:
 6079

 Air District Name:
 BA

 SIC Code:
 2759

Air District Name: BAY AREA AQMD Not reported Community Health Air Pollution Info System: Consolidated Emission Reporting Rule: Not reported Total Organic Hydrocarbon Gases Tons/Yr: 3.872 Reactive Organic Gases Tons/Yr: 3.872 Carbon Monoxide Emissions Tons/Yr: NOX - Oxides of Nitrogen Tons/Yr: 0 SOX - Oxides of Sulphur Tons/Yr: 0 Particulate Matter Tons/Yr: 0 Part. Matter 10 Micrometers and Smllr Tons/Yr:0

CERS:

Name: CARLYSLE DEVELOPMENT

Address: 76 NOTRE DAME
City,State,Zip: SAN JOSE, CA 95113

 Site ID:
 226638

 CERS ID:
 T10000003326

 CERS Description:
 Cleanup Program Site

Affiliation:

Affiliation Type Desc: Local Agency Caseworker

Entity Name: Gerald O'Regan - SANTA CLARA COUNTY LOP

Entity Title: Not reported

Affiliation Address: 1555 BERGER DRIVE STE 300

Affiliation City: SAN JOSE Affiliation State: CA

Affiliation Country: Not reported Affiliation Zip: Not reported Affiliation Phone: Not reported

Affiliation Type Desc: Regional Board Caseworker

Entity Name: Regional Water Board - SAN FRANCISCO BAY RWQCB (REGION 2)

Entity Title: Not reported

Affiliation Address: 1515 CLAY ST SUITE 1400

Affiliation City: OAKLAND
Affiliation State: CA

Affiliation Country: Not reported
Affiliation Zip: Not reported
Affiliation Phone: Not reported

Name: THE PRESS

Address: 76 NOTRE DAME AVENUE City, State, Zip: SAN JOSE, CA 95113-1703

Site ID: 498758 CERS ID: 110001166871

CERS Description: US EPA Air Emission Inventory System (EIS)

Direction Distance

Elevation Site **EPA ID Number** Database(s)

R96 ROSICRUCIAN PRESS LTD/PRESS, THE CUPA Listings S121470172 N/A

SSE **76 NOTRE DAME AV** 1/8-1/4 SAN JOSE, CA 95113

0.228 mi.

1205 ft. Site 2 of 2 in cluster R Relative: CUPA SANTA CLARA:

Higher ROSICRUCIAN PRESS LTD/PRESS, THE Name:

Address: 76 NOTRE DAME AV Actual: City,State,Zip: SAN JOSE, CA 95113 87 ft. SANTA CLARA Region:

PE#: 2205

Program Description: GENERATES 100 KG YR TO <5 TONS/YR

Latitude: 37.335851 -121.895588 Longitude: Record ID: PR0313654 Facility ID: FA0210825

97 JUDICIAL COUNCIL OF CALIFORNIA RCRA NonGen / NLR 1026051928 CAC003058819

ESE 191 N. FIRST ST. 1/8-1/4 SAN JOSE, CA 95113

0.230 mi. 1212 ft.

RCRA NonGen / NLR: Relative:

Higher Date Form Received by Agency: 2020-03-05 00:00:00.0

Handler Name: JUDICIAL COUNCIL OF CALIFORNIA Actual:

Handler Address: 191 N. FIRST ST. 88 ft.

Handler City, State, Zip: SAN JOSE, CA 95113 EPA ID: CAC003058819

Contact Name: H. IORGA - JUDICIAL COUNCIL OF CA

Contact Address: 2860 GATEWAY OAKS DR Contact City, State, Zip: SACRAMENTO, CA 95833

Contact Telephone: 916-263-1541 Contact Fax: Not reported Contact Email: EHS@JUD.CA.GOV Contact Title: Not reported EPA Region:

Land Type: Not reported

Federal Waste Generator Description: Not a generator, verified Non-Notifier: Not reported Biennial Report Cycle: Not reported Accessibility: Not reported

Active Site Indicator: Not reported State District Owner: Not reported State District: Not reported

2860 GATEWAY OAKS DR Mailing Address: Mailing City, State, Zip: SACRAMENTO, CA 95833

Owner Name: JUDICIAL COUNCIL OF CALIFORNIA

Owner Type: Other

H. IORGA - JUDICIAL COUNCIL OF CA Operator Name:

Operator Type: Other Short-Term Generator Activity: No Importer Activity: No Mixed Waste Generator: No

Transporter Activity: No Transfer Facility Activity: No Recycler Activity with Storage: No Small Quantity On-Site Burner Exemption: No Smelting Melting and Refining Furnace Exemption: No

Distance EDR ID Number Elevation Site EDR ID Number Database(s) EPA ID Number

JUDICIAL COUNCIL OF CALIFORNIA (Continued)

1026051928

Underground Injection Control:

Off-Site Waste Receipt:

Universal Waste Indicator:

Universal Waste Destination Facility:

No
Federal Universal Waste:

No

Active Site Fed-Reg Treatment Storage and Disposal Facility:
Active Site Converter Treatment storage and Disposal Facility:
Active Site State-Reg Treatment Storage and Disposal Facility:
Active Site State-Reg Handler:

Not reported
Not reported

Federal Facility Indicator:

Not reported

Hazardous Secondary Material Indicator: N

Sub-Part K Indicator: Not reported Commercial TSD Indicator: No

Treatment Storage and Disposal Type:

2018 GPRA Permit Baseline:

2018 GPRA Renewals Baseline:

Not on the Baseline

Permit Renewals Workload Universe:

Not reported

Not reported

Not reported

Not reported

Permit Renewals Workload Universe:

Permit Workload Universe:

Permit Progress Universe:

Post-Closure Workload Universe:

Closure Workload Universe:

Not reported

Not reported

Not reported

Not reported

Not reported

Not reported

202 GPRA Corrective Action Baseline:

Corrective Action Workload Universe:

Subject to Corrective Action Universe:

No
Non-TSDFs Where RCRA CA has Been Imposed Universe:

TSDFs Potentially Subject to CA Under 3004 (u)/(v) Universe:

No
TSDFs Only Subject to CA under Discretionary Auth Universe:

No

Corrective Action Priority Ranking: No NCAPS ranking

Environmental Control Indicator:

Institutional Control Indicator:

No
Human Exposure Controls Indicator:

N/A
Groundwater Controls Indicator:

N/A

Operating TSDF Universe:

Full Enforcement Universe:

Not reported

Not reported

Significant Non-Complier Universe: No Unaddressed Significant Non-Complier Universe: No Addressed Significant Non-Complier Universe: No Significant Non-Complier With a Compliance Schedule Universe: No

Financial Assurance Required: Not reported

Handler Date of Last Change: 2020-03-06 18:11:34.0

 Recognized Trader-Importer:
 No

 Recognized Trader-Exporter:
 No

 Importer of Spent Lead Acid Batteries:
 No

 Exporter of Spent Lead Acid Batteries:
 No

 Recycler Activity Without Storage:
 No

 Manifest Broker:
 No

 Sub-Part P Indicator:
 No

Handler - Owner Operator:

Owner/Operator Indicator: Operator

Owner/Operator Name: H. IORGA - JUDICIAL COUNCIL OF CA

Legal Status: Other
Date Became Current: Not reported
Date Ended Current: Not reported

Owner/Operator Address: 2860 GATEWAY OAKS DR
Owner/Operator City, State, Zip: SACRAMENTO, CA 95833

Direction Distance

EDR ID Number Elevation Site Database(s) **EPA ID Number**

JUDICIAL COUNCIL OF CALIFORNIA (Continued)

1026051928

Owner/Operator Telephone: 916-263-1541 Owner/Operator Telephone Ext: Not reported Owner/Operator Fax: Not reported Owner/Operator Email: Not reported

Owner/Operator Indicator: Owner

Owner/Operator Name: JUDICIAL COUNCIL OF CALIFORNIA

Legal Status: Other Date Became Current: Not reported Date Ended Current: Not reported

Owner/Operator Address: 2860 GATEWAY OAKS DR Owner/Operator City, State, Zip: SACRAMENTO, CA 95833

Owner/Operator Telephone: 888-225-3583 Owner/Operator Telephone Ext: Not reported Owner/Operator Fax: Not reported Owner/Operator Email: Not reported

Historic Generators:

Receive Date: 2020-03-05 00:00:00.0

JUDICIAL COUNCIL OF CALIFORNIA Handler Name:

Not a generator, verified Federal Waste Generator Description:

State District Owner: Not reported

Large Quantity Handler of Universal Waste: No Recognized Trader Importer: No Recognized Trader Exporter: No Spent Lead Acid Battery Importer: Nο Spent Lead Acid Battery Exporter: No Current Record: Yes

Not reported Non Storage Recycler Activity: Electronic Manifest Broker: Not reported

List of NAICS Codes and Descriptions:

NAICS Code: 922110 NAICS Description: **COURTS**

Facility Has Received Notices of Violations:

Violations: No Violations Found

Evaluation Action Summary:

No Evaluations Found Evaluations:

O98 NEW SANTA CLARA FAMILY JUSTICE CENTER, JCC 43-B5 CERS TANKS S121781117

East 201 N FIRST ST **CERS** N/A

1/8-1/4 SAN JOSE, CA 95113

0.231 mi.

1218 ft. Site 2 of 3 in cluster O

Relative: **CERS TANKS:**

Higher NEW SANTA CLARA FAMILY JUSTICE CENTER, JCC 43-B5 Name:

201 N FIRST ST Address: Actual: City,State,Zip: SAN JOSE, CA 95113 86 ft.

Site ID: 422262 CERS ID: 10723117

CERS Description: Aboveground Petroleum Storage

Direction Distance Elevation

ance EDR ID Number ation Site Database(s) EPA ID Number

NEW SANTA CLARA FAMILY JUSTICE CENTER, JCC 43-B5 (Continued)

S121781117

CERS:

Name: NEW SANTA CLARA FAMILY JUSTICE CENTER, JCC 43-B5

Address: 201 N FIRST ST
City,State,Zip: SAN JOSE, CA 95113

Site ID: 422262 CERS ID: 10723117

CERS Description: Chemical Storage Facilities

Violations:

Site ID: 422262

Site Name: New Santa Clara Family Justice Center, JCC 43-B5

Violation Date: 3/9/2020

Citation: HSC 6.67 25270.4.5(a) - California Health and Safety Code, Chapter

6.67, Section(s) 25270.4.5(a)

Violation Description: Failure to maintain a complete copy of the SPCC Plan at the facility

if the facility is normally attended at least four hours per day, or at the nearest field office if the facility is not so attended.

Violation Notes: Neither facility representatives (Cliff Beard or Jeff Hancock) were

unaware of or able to provide the SPCC during the inspection.

Violation Division: Santa Clara County Environmental Health

Violation Program: APSA Violation Source: CERS

Site ID: 422262

Site Name: New Santa Clara Family Justice Center, JCC 43-B5

Violation Date: 3/9/2020

Citation: HSC 6.67 25270.2(o)(1)(C)(iv)(III) - California Health and Safety

Code, Chapter 6.67, Section(s) 25270.2(o)(1)(C)(iv)(III)

Violation Description: Failure to have secondary containment and/or leak detection, pursuant

to 24 CCR Part 9, Chapter 57, Section 5703.6.2.2, if piping connected to a tank in an underground area (TIUGA) cannot be directly viewed on all sides. This does not apply to: 1. Piping connected to a tank that contains new oil/used oil for lubricant or coolant in a motor engine or transmission, or oil-filled operational/manufacturing equipment. 2. Piping connected to a tank used solely in connection with a fire pump or emergency system, legally required standby system, or optional standby system. 3. Piping connected to a petroleum hazardous waste tank that complies with hazardous waste tank standards (22 CCR Ch. 15,

Art. 10) and facility has been issued a unified program facility permit pursuant to HSC Section 25404.2 for generation, treatment,

accumulation, or storage of hazardous waste.

Violation Notes: ROB: I am wondering if this is the best violation for the storm

water/sewer drain. But I don't understand why this violation text

states the above items don't apply. Help!

Violation Division: Santa Clara County Environmental Health

Violation Program: APSA Violation Source: CERS

Site ID: 422262

Site Name: New Santa Clara Family Justice Center, JCC 43-B5

Violation Date: 3/9/2020

Citation: HSC 6.67 25270.4.5(a) - California Health and Safety Code, Chapter

6.67, Section(s) 25270.4.5(a)

Violation Description: Failure to conduct spill prevention briefing for oil-handling

personnel at least once a year to assure adequate understanding of the

SPCC Plan.

Violation Notes: The building engineer, Jeff Hancock, stated that he receives regular

Map ID MAP FINDINGS
Direction

Distance

Elevation Site Database(s) EPA ID Number

NEW SANTA CLARA FAMILY JUSTICE CENTER, JCC 43-B5 (Continued)

S121781117

EDR ID Number

hazardous materials awareness training, but was unaware of any annual

training program related to the Spill Prevention Briefings

requirements. PROVIDE THE INSPECTOR DOCUMENTATION INDICATING THAT ALL OIL-HANDLERS HAVE RECEIVED REQUIRED SPILL PREVENTION BRIEFINGS.

Violation Division: Santa Clara County Environmental Health

Violation Program: APSA Violation Source: CERS

Site ID: 422262

Site Name: New Santa Clara Family Justice Center, JCC 43-B5

Violation Date: 3/9/2020

Citation: HSC 6.67 25270.4.5(a) - California Health and Safety Code, Chapter

6.67, Section(s) 25270.4.5(a)

Violation Description: Failure to comply with one or more of the following requirements: 1.

Have record of inspections and tests, including integrity tests, signed by the appropriate supervisor or inspector. 2. Keep written procedures and records of inspections and tests, including integrity

tests, for at least three years. 3. Keep comparison records.

Violation Notes: As per the SPCC, monthly and annual inspections are conducted in

accordance with STI SP001 Tank Inspection Standards with an custom checklist for monthly inspections and the STI standard annual inspection checklist located in Appendix C-1. However, the facility engineer stated that he was unfamiliar with these checklists. He

demonstrated that he conducts an annual and quarterly tank inspection using an on-site generated checklist. He also conducts an abbreviated monthly PMS checklist related to running the generator. This

"generator inspection log sheet" is missing SP001-standard items to check such as security measures and secondary containment inspections. Additionally, the on-site generated annual tank inspection PMS does

not meet industry standards in that it is missing multiple items, including but not limited to, solenoid valve testing, interstitial leak detection equipment and emergency vent cover testing. Ensure that

the monthly and annual inspections are [Truncated]

the monthly and annual inspections are [Truncated

Violation Division: Santa Clara County Environmental Health

Violation Program: APSA Violation Source: CERS

Site ID: 422262

Site Name: New Santa Clara Family Justice Center, JCC 43-B5

Violation Date: 3/9/2020

Citation: HSC 6.67 25270.4.5(a) - California Health and Safety Code, Chapter

6.67, Section(s) 25270.4.5(a)

Violation Description: Failure to provide the following training to all oil-handling

personnel: 1. Operation and maintenance of equipment to prevent discharges. 2. Discharge procedure protocols. 3. Applicable pollution control laws, rules, and regulations. 4. General facility operations.

5. Contents of the SPCC Plan.

Violation Notes: The oil-handler/facility engineer was trained on operations and

maintenance of the fuel tank, but was not familiar with the contents

of the SPCC.

Violation Division: Santa Clara County Environmental Health

Violation Program: APSA Violation Source: CERS

Site ID: 422262

Site Name: New Santa Clara Family Justice Center, JCC 43-B5

Violation Date: 3/9/2020

Map ID MAP FINDINGS Direction

Distance

EDR ID Number Elevation Site **EPA ID Number** Database(s)

NEW SANTA CLARA FAMILY JUSTICE CENTER, JCC 43-B5 (Continued)

S121781117

HSC 6.67 25270.4.5(a) - California Health and Safety Code, Chapter Citation:

6.67, Section(s) 25270.4.5(a)

Failure to include in the SPCC Plan: 1. A contact list and phone Violation Description:

numbers for the facility response coordinator, National Response Center, cleanup contractors with an agreement for response, and all Federal, State, and local agencies who must be contacted in case of a discharge 2. Information and procedures that would enable a person reporting an oil discharge to relate all information as described in 40 CFR 112.7(a)(4), unless facility submitted a Facility Response

Violation Notes: During the initial inspection preparation process, it was discovered

that the primary emergency contact person (Pella McCormick) is no longer in this capacity. Update all contact information to reflect the current emergency coordinators. Note: There are multiple locations throughout the SPCC that Pella McCormick is mentioned as the primary

contact. Ensure that entire document is updated to reflect these

changes.

Violation Division: Santa Clara County Environmental Health

Violation Program: **APSA** Violation Source: **CERS**

Evaluation:

Eval General Type: Compliance Evaluation Inspection

Eval Date: 03-17-2020 Violations Found: Yes

Eval Type: Routine done by local agency

Conducted an Aboveground Petroleum Storage Act (APSA) Inspection walk **Eval Notes:**

through with Rob Ward on 3/09/2020 and issued the report on this date. The facility has 1000 gallons of diesel fuel storage and is a Tier I Qualified Facility. Facility created an SPCC Full plan that was last

certified on 01/18/2018 by a PE. The SPCC Plan was provided by request via email prior to the inspection by Jerry Ripperda. The Annual Tank Statement was last certified by the facility 2/13/2020. CERS ID #10723117. There is 1 TIUGA (tank in an underground area) at this facility. This tank is a Convault TIUGA that uses automated software to monitor the fuel system. The overfill prevention system includes a visual indicator gage at the fill port with audible and visual alarms. There is also an automatic shut off valve located in the fill line that activates at 90% full. There is a 250 gallon diesel day tank and a 69 gallon oil-filled crank case on the penthouse floor, leaving the

[Truncated]

Eval Division: Santa Clara County Environmental Health

Eval Program: **APSA Eval Source: CERS**

Affiliation:

Affiliation Type Desc: Facility Mailing Address

Entity Name: Mailing Address Entity Title: Not reported Affiliation Address: 201 N First St. Affiliation City: San Jose

Affiliation State: CA Affiliation Country: Not reported Affiliation Zip: 95113 Affiliation Phone: Not reported

Direction Distance

EDR ID Number Elevation Site Database(s) **EPA ID Number**

NEW SANTA CLARA FAMILY JUSTICE CENTER, JCC 43-B5 (Continued)

S121781117

Affiliation Type Desc: Parent Corporation

Judicial Council of California (JCC) **Entity Name:**

Entity Title: Not reported Affiliation Address: Not reported Affiliation City: Not reported Affiliation State: Not reported Affiliation Country: Not reported Affiliation Zip: Not reported Affiliation Phone: Not reported

Affiliation Type Desc: **CUPA District**

Entity Name: Santa Clara County Environmental Health

Entity Title: Not reported

Affiliation Address: 1555 Berger Drive, Suite 300

Affiliation City: San Jose Affiliation State: CA Affiliation Country: Not reported Affiliation Zip: 95112-2716 Affiliation Phone: (408) 918-3400

Affiliation Type Desc: **Document Preparer** Entity Name: Jerry Ripperda **Entity Title:** Not reported Affiliation Address: Not reported Affiliation City: Not reported Not reported Affiliation State: Affiliation Country: Not reported Affiliation Zip: Not reported Affiliation Phone: Not reported

Environmental Contact Affiliation Type Desc: Entity Name: Jerry Ripperda

Entity Title: Not reported

Affiliation Address: 2860 Gateway Oaks Drive, Suite 400

Affiliation City: Sacramento

Affiliation State: CA

Affiliation Country: Not reported Affiliation Zip: 95833 Affiliation Phone: Not reported

Affiliation Type Desc: Legal Owner

Entity Name: Judicial Council of California, 43-B5

Entity Title: Not reported

Affiliation Address: 2860 Gateway Oaks Drive, Suite 400

Affiliation City: Sacramento Affiliation State: CA

Affiliation Country: **United States** Affiliation Zip: 95833

Affiliation Phone: (916) 643-4605

Affiliation Type Desc: Operator

Entity Name: Judicial Council of California, JCC 43-B5

Entity Title: Not reported Affiliation Address: Not reported Affiliation City: Not reported Affiliation State: Not reported Affiliation Country: Not reported

Direction Distance

Elevation Site Database(s) **EPA ID Number**

NEW SANTA CLARA FAMILY JUSTICE CENTER, JCC 43-B5 (Continued)

S121781117

EDR ID Number

Affiliation Zip: Not reported Affiliation Phone: (916) 643-4605

Affiliation Type Desc: Property Owner

Entity Name: Judicial Council of California, 43-B5

Entity Title: Not reported

Affiliation Address: 2860 Gateway Oaks Drive, Suite 400

Affiliation City: Sacramento

Affiliation State: CA

Affiliation Country: **United States** Affiliation Zip: 95833

Affiliation Phone: (916) 643-4605

Affiliation Type Desc: Identification Signer Entity Name: Jerry Ripperda

Entity Title: Supervisor, Environmental, Health, & Safety

Affiliation Address: Not reported Affiliation City: Not reported Affiliation State: Not reported Affiliation Country: Not reported Affiliation Zip: Not reported Affiliation Phone: Not reported

099 **NEW SANTA CLARA FAMILY JUSTICE CENTER CUPA Listings** S123302031 N/A

NEW SANTA CLARA FAMILY JUSTICE CENTER

East 201 N 1ST ST BLDG 43-B5 1/8-1/4 SAN JOSE, CA 95113

0.231 mi.

Higher

1218 ft. Site 3 of 3 in cluster O

Relative: CUPA SANTA CLARA:

Name:

Address: 201 N 1ST ST BLDG 43-B5 Actual:

City,State,Zip: SAN JOSE, CA 95113 86 ft. Region: SANTA CLARA

Not reported PE#:

Program Description: HAZMAT STORAGE & HMBP FACILITY, 1-3 CHEMICALS

Latitude: 37.3393853 Longitude: -121.8930493 Record ID: PR0433936 Facility ID: FA0273758

NEW SANTA CLARA FAMILY JUSTICE CENTER Name:

Address: 201 N 1ST ST BLDG 43-B5 SAN JOSE, CA 95113 City,State,Zip: Region: SANTA CLARA

PE#: 2011

Program Description: APSA FACILITY-SPCC TEMPLATE (<10,000 GAL CAP)

Latitude: 37.3393853 Longitude: -121.8930493 Record ID: PR0433937 Facility ID: FA0273758

Direction Distance

Distance Elevation Site EDR ID Number

EDR ID Number

EPA ID Number

100 SJRDA PROPERTY/REGIS HOMES LUST S106118195

ENE 320 N 1ST ST HIST LUST N/A

1/8-1/4 SAN JOSE, CA 95113 Cortese 0.233 mi. CERS 1231 ft.

Relative: LUST REG 2: Higher Region:

HigherRegion:2Actual:Facility Id:Not reported83 ft.Facility Status:Case Closed

Case Number: 07S1E08E07f
How Discovered: Not reported
Leak Cause: Unknown
Leak Source: Not reported
Date Leak Confirmed: Not reported
Oversight Program: LUST

Prelim. Site Assesment Wokplan Submitted:
Preliminary Site Assesment Began:
Pollution Characterization Began:
Pollution Remediation Plan Submitted:
Date Remediation Action Underway:
Not reported
Date Post Remedial Action Monitoring Began: Not reported

LUST SANTA CLARA:

Name: SJRDA PROPERTY/REGIS HOMES

 Address:
 320 N 1ST ST

 City,State,Zip:
 SAN JOSE, CA

 Region:
 SANTA CLARA

 SCVWD ID:
 07S1E08E07F

 Date Closed:
 05/14/2004

 EDR Link ID:
 07S1E08E07F

LUST:

Name: SJRDA PROPERTY/REGIS HOMES

Address: 320 N 1ST ST
City, State, Zip: SAN JOSE, CA 95113
Lead Agency: SANTA CLARA COUNTY LOP

Case Type: LUST Cleanup Site

Geo Track: http://geotracker.waterboards.ca.gov/profile_report.asp?global_id=T0608533706

Global Id: T0608533706
Latitude: 37.340856
Longitude: -121.8939447

Status: Completed - Case Closed

Status Date: 05/14/2004 Case Worker: UST

RB Case Number: Not reported
Local Agency: SANTA CLARA COUNTY LOP

File Location: All Files are on GeoTracker or in the Local Agency Database

Local Case Number: Not reported

Potential Media Affect: Other Groundwater (uses other than drinking water)

Potential Contaminants of Concern: Gasoline Site History: Not reported

LUST:

Global Id: T0608533706

Contact Type: Regional Board Caseworker
Contact Name: Regional Water Board

Organization Name: SAN FRANCISCO BAY RWQCB (REGION 2)

Address: 1515 CLAY ST SUITE 1400

Direction Distance

Elevation Site Database(s) EPA ID Number

SJRDA PROPERTY/REGIS HOMES (Continued)

S106118195

EDR ID Number

City: OAKLAND
Email: Not reported
Phone Number: Not reported

Global Id: T0608533706

Contact Type: Local Agency Caseworker
Contact Name: UST CASE WORKER
Organization Name: SANTA CLARA COUNTY LOP
Address: 1555 Berger Drive, Suite 300

City: SAN JOSE
Email: Not reported
Phone Number: 4089183400

LUST:

 Global Id:
 T0608533706

 Action Type:
 ENFORCEMENT

 Date:
 06/03/2005

 Action:
 Other Report

 Global Id:
 T0608533706

 Action Type:
 Other

 Date:
 12/17/2002

 Action:
 Leak Reported

Global Id: T0608533706
Action Type: ENFORCEMENT
Date: 02/25/2004

Action: Notice of Responsibility - #43294

Global Id: T0608533706
Action Type: RESPONSE
Date: 05/19/2003

Action: Other Report / Document

Global Id: T0608533706
Action Type: RESPONSE
Date: 04/07/2003

Action: Tank Removal Report / UST Sampling Report

Global Id: T0608533706
Action Type: RESPONSE
Date: 06/03/2005

Action: Other Report / Document

Global Id: T0608533706
Action Type: RESPONSE
Date: 10/24/2002

Action: Soil and Water Investigation Report

 Global Id:
 T0608533706

 Action Type:
 RESPONSE

 Date:
 01/08/1998

Action: Preliminary Site Assessment Report

 Global Id:
 T0608533706

 Action Type:
 RESPONSE

 Date:
 01/01/2002

Direction Distance

Elevation Site Database(s) EPA ID Number

SJRDA PROPERTY/REGIS HOMES (Continued)

S106118195

EDR ID Number

Action: Correspondence

 Global Id:
 T0608533706

 Action Type:
 RESPONSE

 Date:
 04/16/2004

 Action:
 Request for Closure

Global Id: T0608533706
Action Type: RESPONSE
Date: 06/03/2005

Action: Other Report / Document

 Global Id:
 T0608533706

 Action Type:
 RESPONSE

 Date:
 07/28/2003

Action: Unauthorized Release Form

 Global Id:
 T0608533706

 Action Type:
 RESPONSE

 Date:
 01/21/2004

 Action:
 Other Workplan

LUST:

Global Id: T0608533706

Status: Open - Case Begin Date

Status Date: 01/08/1998

Global Id: T0608533706

Status: Open - Site Assessment

Status Date: 01/08/1998

Global Id: T0608533706

Status: Open - Site Assessment

Status Date: 01/04/2004

Global Id: T0608533706

Status: Completed - Case Closed

Status Date: 05/14/2004

HIST LUST SANTA CLARA:

Name: SJRDA Property/Regis Homes

Address: 320 N 1st St
City: San Jose
Region: SANTA CLARA
Region Code: 2
SCVWD ID: 07S1E08E07
Oversite Agency: SCVWD

Date Listed: 2004-01-05 00:00:00 Closed Date: 2004-05-14 00:00:00

CORTESE:

Name: SJRDA PROPERTY/REGIS HOMES

 Address:
 320 N 1ST ST

 City,State,Zip:
 SAN JOSE, CA 95113

Region: CORTESE

Direction Distance

Elevation Site Database(s) EPA ID Number

SJRDA PROPERTY/REGIS HOMES (Continued)

S106118195

EDR ID Number

Envirostor Id: Not reported Global ID: T0608533706

Site/Facility Type: LUST CLEANUP SITE

Cleanup Status: COMPLETED - CASE CLOSED

Status Date: Not reported Site Code: Not reported Latitude: Not reported Not reported Longitude: Owner: Not reported Enf Type: Not reported Swat R: Not reported Flag: active Order No: Not reported Waste Discharge System No: Not reported Not reported Effective Date: Not reported Region 2: WID Id: Not reported Solid Waste Id No: Not reported Waste Management Uit Name: Not reported Active Open File Name:

CERS:

Name: SJRDA PROPERTY/REGIS HOMES

Address: 320 N 1ST ST
City,State,Zip: SAN JOSE, CA 95113

Site ID: 257642 CERS ID: T0608533706

CERS Description: Leaking Underground Storage Tank Cleanup Site

Affiliation:

Affiliation Type Desc: Regional Board Caseworker

Entity Name: Regional Water Board - SAN FRANCISCO BAY RWQCB (REGION 2)

Entity Title: Not reported

Affiliation Address: 1515 CLAY ST SUITE 1400

Affiliation City: OAKLAND
Affiliation State: CA
Affiliation Country: Not reported

Affiliation Country: Not reported
Affiliation Zip: Not reported
Affiliation Phone: Not reported

Affiliation Type Desc: Local Agency Caseworker

Entity Name: UST CASE WORKER - SANTA CLARA COUNTY LOP

Entity Title: Not reported

Affiliation Address: 1555 Berger Drive, Suite 300

Affiliation City: SAN JOSE
Affiliation State: CA

Affiliation Country: Not reported Affiliation Zip: Not reported Affiliation Phone: 4089183400

Direction Distance

Distance EDR ID Number Elevation Site EDR ID Number Database(s) EPA ID Number

Q101 AUBAIN ENVIRONMENTAL MGT GROUP RCRA NonGen / NLR 1000595290

NE 396 N FIRST ST FINDS CAD983592205 1/8-1/4 SAN JOSE, CA 95112 ECHO

0.236 mi.

1246 ft. Site 3 of 4 in cluster Q

Relative: RCRA NonGen / NLR:

Higher Date Form Received by Agency: 1991-07-10 00:00:00.0

Actual: AUBAIN ENVIRONMENTAL MGT GROUP

85 ft. Handler Address: Adda Revince Military and Charles ST ST

 Handler City, State, Zip:
 SAN JOSE, CA 95112

 EPA ID:
 CAD983592205

 Contact Name:
 AUBAIN CARLOS

 Contact Address:
 396 N FIRST ST

 Contact City, State, Zip:
 SAN JOSE, CA 95112

 Contact Telephone:
 408-297-4556

Contact Telephone: 408-297-4556
Contact Fax: Not reported
Contact Email: Not reported
Contact Title: Not reported
EPA Region: 09

Land Type: Not reported

Federal Waste Generator Description: Not a generator, verified

Non-Notifier: Not reported
Biennial Report Cycle: Not reported
Accessibility: Not reported
Active Site Indicator: Handler Activities

State District Owner: CA
State District: 2

Mailing Address: N FIRST ST

Mailing City, State, Zip: SAN JOSE, CA 95112
Owner Name: CARLOS CESAR AUBAIN

Owner Type: Private

Operator Name: NOT REQUIRED

Operator Type: Private Short-Term Generator Activity: No Importer Activity: No Mixed Waste Generator: No Transporter Activity: Yes Transfer Facility Activity: No Recycler Activity with Storage: No Small Quantity On-Site Burner Exemption: No Smelting Melting and Refining Furnace Exemption: No **Underground Injection Control:** No Off-Site Waste Receipt: No Universal Waste Indicator: No Universal Waste Destination Facility: No Federal Universal Waste: No

Active Site Fed-Reg Treatment Storage and Disposal Facility:
Active Site Converter Treatment storage and Disposal Facility:
Active Site State-Reg Treatment Storage and Disposal Facility:
Not reported
Not reported

Active Site State-Reg Handler:

Federal Facility Indicator:

Hazardous Secondary Material Indicator:

NN

NN

Sub-Part K Indicator: Not reported

Commercial TSD Indicator: No

Treatment Storage and Disposal Type:

2018 GPRA Permit Baseline:

2018 GPRA Renewals Baseline:

Not on the Baseline

Permit Renewals Workload Universe:

Not reported

Not reported

Distance Elevation Site EDR ID Number

Database(s) EPA ID Number

AUBAIN ENVIRONMENTAL MGT GROUP (Continued)

1000595290

Permit Workload Universe:

Permit Progress Universe:

Post-Closure Workload Universe:

Closure Workload Universe:

Not reported
Not reported
Not reported

202 GPRA Corrective Action Baseline:

Corrective Action Workload Universe:

No Subject to Corrective Action Universe:

No Non-TSDFs Where RCRA CA has Been Imposed Universe:

TSDFs Potentially Subject to CA Under 3004 (u)/(v) Universe:

No TSDFs Only Subject to CA under Discretionary Auth Universe:

No

Corrective Action Priority Ranking: No NCAPS ranking

Environmental Control Indicator:

Institutional Control Indicator:

Human Exposure Controls Indicator:

Groundwater Controls Indicator:

N/A

Operating TSDE Universes

Operating TSDF Universe:

Full Enforcement Universe:

Not reported

Not reported

Significant Non-Complier Universe: No Unaddressed Significant Non-Complier Universe: No Addressed Significant Non-Complier Universe: No Significant Non-Complier With a Compliance Schedule Universe: No

Financial Assurance Required: Not reported

Handler Date of Last Change: 2000-09-15 17:30:33.0

Recognized Trader-Importer:

Recognized Trader-Exporter:

Importer of Spent Lead Acid Batteries:

No
Exporter of Spent Lead Acid Batteries:

No

Recycler Activity Without Storage:

Manifest Broker:

Sub-Part P Indicator:

Not reported

Not reported

Not reported

Handler - Owner Operator:

Owner/Operator Indicator: Owner

Owner/Operator Name: CARLOS CESAR AUBAIN

Legal Status: Private
Date Became Current: Not reported
Date Ended Current: Not reported
Owner/Operator Address: NOT REQUIRED

Owner/Operator City, State, Zip: NOT REQUIRED, ME 99999

Owner/Operator Telephone: 415-555-1212
Owner/Operator Telephone Ext: Not reported
Owner/Operator Fax: Not reported
Owner/Operator Email: Not reported

Owner/Operator Indicator:
Owner/Operator Name:
NOT REQUIRED

Legal Status: Private
Date Became Current: Not reported
Date Ended Current: Not reported
Owner/Operator Address: NOT REQUIRED

Owner/Operator City, State, Zip: NOT REQUIRED, ME 99999

Owner/Operator Telephone: 415-555-1212
Owner/Operator Telephone Ext: Not reported
Owner/Operator Fax: Not reported
Owner/Operator Email: Not reported

Distance

Elevation Site Database(s) EPA ID Number

AUBAIN ENVIRONMENTAL MGT GROUP (Continued)

1000595290

EDR ID Number

Historic Generators:

Receive Date: 1991-07-10 00:00:00.0

Handler Name: AUBAIN ENVIRONMENTAL MGT GROUP

Federal Waste Generator Description: Not a generator, verified

State District Owner:

CA

Large Quantity Handler of Universal Waste:

No

Recognized Trader Importer:

No

Recognized Trader Exporter:

No

Spent Lead Acid Battery Importer:

No

Spent Lead Acid Battery Exporter:

No

Current Record:

Yes

Non Storage Recycler Activity: Not reported Electronic Manifest Broker: Not reported

List of NAICS Codes and Descriptions:

NAICS Codes: No NAICS Codes Found

Facility Has Received Notices of Violations:

Violations: No Violations Found

Evaluation Action Summary:

Evaluations: No Evaluations Found

FINDS:

Registry ID: 110002851076

Click Here:

Environmental Interest/Information System:

RCRAInfo is a national information system that supports the Resource Conservation and Recovery Act (RCRA) program through the tracking of events and activities related to facilities that generate, transport, and treat, store, or dispose of hazardous waste. RCRAInfo allows RCRA program staff to track the notification, permit, compliance, and corrective action activities required under RCRA.

<u>Click this hyperlink</u> while viewing on your computer to access additional FINDS: detail in the EDR Site Report.

ECHO:

Envid: 1000595290 Registry ID: 110002851076

DFR URL: http://echo.epa.gov/detailed-facility-report?fid=110002851076

Name: AUBAIN ENVIRONMENTAL MGT GROUP

 Address:
 396 N FIRST ST

 City, State, Zip:
 SAN JOSE, CA 95112

Direction Distance

Distance Elevation Site EDR ID Number

EDR ID Number

EPA ID Number

 P102
 DREAM DETAILING
 SWEEPS UST
 \$101591025

 NE
 360 N 1ST ST
 CA FID UST
 N/A

1/8-1/4 BARSTOW, CA 92311 HAZMAT 0.237 mi.

1252 ft. Site 4 of 5 in cluster P

Relative: SWEEPS UST:
Higher Name: DREAM DETAILING
Actual: Address: 360 N 1ST ST
86 ft. City: BARSTOW

Status: Active
Comp Number: 8548
Number: 2

Not reported Board Of Equalization: 03-24-92 Referral Date: Action Date: 03-24-92 09-16-88 Created Date: Owner Tank Id: Not reported SWRCB Tank Id: Not reported Not reported Tank Status: Capacity: Not reported Active Date: Not reported Tank Use: Not reported STG: Not reported Content: Not reported Number Of Tanks: Not reported

Name: DREAM DETAILING
Address: 360 N 1ST ST
City: BARSTOW
Status: Not reported
Comp Number: 8548
Number: Not reported

Board Of Equalization: Not reported Referral Date: Not reported Action Date: Not reported Created Date: Not reported Not reported Owner Tank Id: Not reported

SWRCB Tank Id: 36-000-008548-000001

Tank Status: Not reported

Capacity: 1

Active Date: Not reported Tank Use: UNKNOWN STG: PRODUCT Content: UNKNOWN

Number Of Tanks: 1

CA FID UST:

Facility ID: 36000868 Regulated By: **UTNKA** Regulated ID: Not reported Not reported Cortese Code: SIC Code: Not reported Facility Phone: Not reported Not reported Mail To: Mailing Address: 36911 WESTON Mailing Address 2: Not reported Mailing City, St, Zip: **BARSTOW 92311** Contact: Not reported

Direction Distance

Distance Elevation Site EDR ID Number

Database(s) EPA ID Number

DREAM DETAILING (Continued)

S101591025

Contact Phone: Not reported DUNs Number: Not reported NPDES Number: Not reported EPA ID: Not reported Comments: Not reported Status: Active

SAN JOSE HAZMAT:

Name: SPRINT PCS/TROY PITTS

Address: 360 N 1ST ST

City, State, Zip: SAN JOSE, CA 95113

Region: SAN JOSE File Num: 408311

Class: Misc. Complex firms and labs

 103
 JOHN STECK
 RCRA NonGen / NLR
 1024778673

 North
 145 CLAYTON AVE.
 CAC002998619

1/8-1/4 SAN JOSE, CA 95110

0.238 mi. 1256 ft.

Relative: RCRA NonGen / NLR:

Lower Date Form Received by Agency: 2019-01-29 00:00:00.0

Actual: Handler Name: JOHN STECK

78 ft. Handler Address: 145 CLAYTON AVE.

Handler City, State, Zip: SAN JOSE, CA 95110-2275

 EPA ID:
 CAC002998619

 Contact Name:
 JOHN STECK

 Contact Address:
 5848 LEAN WAY

 Contact City, State, Zip:
 SAN JOSE, CA 95123

Contact Telephone: 408-784-8902 Contact Fax: Not reported

Contact Email: JOHNSTECK@SBCGLOBAL.NET

Contact Title: Not reported EPA Region: 09

Land Type: Not reported

Federal Waste Generator Description: Not a generator, verified

Non-Notifier: Not reported Biennial Report Cycle: Not reported Accessibility: Not reported Active Site Indicator: Handler Activities State District Owner: Not reported State District: Not reported 5848 LEAN WAY Mailing Address: Mailing City, State, Zip: SAN JOSE, CA 95123

Mailing City, State, Zip: SAN JOSE, CAN
Owner Name: JOHN STECK

Owner Type: Other
Operator Name: JOHN STECK

Operator Type: Other
Short-Term Generator Activity: No
Importer Activity: No
Mixed Waste Generator: No
Transporter Activity: No
Transfer Facility Activity: No

Recycler Activity with Storage:

Small Quantity On-Site Burner Exemption:

No
Smelting Melting and Refining Furnace Exemption:

No

Distance Elevation Site

on Site Database(s) EPA ID Number

JOHN STECK (Continued) 1024778673

Not reported

Underground Injection Control:

Off-Site Waste Receipt:

Universal Waste Indicator:

Universal Waste Destination Facility:

Federal Universal Waste:

No

Active Site Fed-Reg Treatment Storage and Disposal Facility:
Active Site Converter Treatment storage and Disposal Facility:
Active Site State-Reg Treatment Storage and Disposal Facility:
Active Site State-Reg Handler:

Not reported
Not reported

Federal Facility Indicator:

Not reported

Hazardous Secondary Material Indicator: N

Sub-Part K Indicator: Not reported

Commercial TSD Indicator: No

Treatment Storage and Disposal Type:

2018 GPRA Permit Baseline:

2018 GPRA Renewals Baseline:

Permit Renewals Workload Universe:

Permit Workload Universe:

Permit Progress Universe:

Post-Closure Workload Universe:

Not reported

Not reported

Not reported

Not reported

Not reported

202 GPRA Corrective Action Baseline:

Corrective Action Workload Universe:

Subject to Corrective Action Universe:

No
Non-TSDFs Where RCRA CA has Been Imposed Universe:

TSDFs Potentially Subject to CA Under 3004 (u)/(v) Universe:

TSDFs Only Subject to CA under Discretionary Auth Universe:

No

Corrective Action Priority Ranking: No NCAPS ranking

Environmental Control Indicator:

Institutional Control Indicator:

No
Human Exposure Controls Indicator:

N/A
Groundwater Controls Indicator:

N/A

Operating TSDF Universe:

Full Enforcement Universe:

Not reported
Not reported

Significant Non-Complier Universe: No Unaddressed Significant Non-Complier Universe: No Addressed Significant Non-Complier Universe: No Significant Non-Complier With a Compliance Schedule Universe: No

Financial Assurance Required: Not reported

Handler Date of Last Change: 2019-02-22 19:40:43.0

 Recognized Trader-Importer:
 No

 Recognized Trader-Exporter:
 No

 Importer of Spent Lead Acid Batteries:
 No

 Exporter of Spent Lead Acid Batteries:
 No

 Recycler Activity Without Storage:
 No

 Manifest Broker:
 No

 Sub-Part P Indicator:
 No

Handler - Owner Operator:

Closure Workload Universe:

Owner/Operator Indicator:
Owner/Operator Name:
Legal Status:
Date Became Current:
Date Ended Current:
Owner/Operator Address:
Owner/Operator City, State, Zip:
Operator
Operat

EDR ID Number

Distance

Elevation Site Database(s) EPA ID Number

JOHN STECK (Continued) 1024778673

Owner/Operator Telephone: 408-784-8902
Owner/Operator Telephone Ext: Not reported
Owner/Operator Fax: Not reported
Owner/Operator Email: Not reported

Owner/Operator Indicator: Owner Owner/Operator Name: JOHN STECK Legal Status: Other Date Became Current: Not reported Date Ended Current: Not reported Owner/Operator Address: 5848 LEAN WAY Owner/Operator City, State, Zip: SAN JOSE, CA 95123 Owner/Operator Telephone: 408-784-8902

Owner/Operator Telephone: 408-784-890
Owner/Operator Telephone Ext: Not reported
Owner/Operator Fax: Not reported
Owner/Operator Email: Not reported

Historic Generators:

Receive Date: 2019-01-29 00:00:00.0

Handler Name: JOHN STECK

Federal Waste Generator Description: Not a generator, verified

State District Owner: Not reported

Large Quantity Handler of Universal Waste: No Recognized Trader Importer: No Recognized Trader Exporter: No Spent Lead Acid Battery Importer: No Spent Lead Acid Battery Exporter: No Current Record: Yes

Non Storage Recycler Activity: Not reported Electronic Manifest Broker: Not reported

List of NAICS Codes and Descriptions:

NAICS Code: 56299

NAICS Description: ALL OTHER WASTE MANAGEMENT SERVICES

Facility Has Received Notices of Violations:

Violations: No Violations Found

Evaluation Action Summary:

Evaluations: No Evaluations Found

P104 PALMER COLLEGE OF CHIROPRACTIC CUPA Listings S121469872
NE 380 N 1ST ST N/A

NE 380 N 1ST ST 1/8-1/4 SAN JOSE, CA 95112

0.239 mi.

1261 ft. Site 5 of 5 in cluster P

Relative: CUPA SANTA CLARA:
Higher Name: PALMER COLLEGE OF CHIROPRACTIC

 Actual:
 Address:
 380 N 1ST ST

 85 ft.
 City,State,Zip:
 SAN JOSE, CA

City,State,Zip: SAN JOSE, CA 95112 Region: SANTA CLARA

PE#: 2272

Program Description: SILVER WASTE ONLY 100+ KG/YR & < 100 KG/MO

Latitude: 37.341917

EDR ID Number

MAP FINDINGS Map ID

Direction Distance

EDR ID Number Elevation Site Database(s) **EPA ID Number**

PALMER COLLEGE OF CHIROPRACTIC (Continued)

S121469872

Longitude: -121.894564 PR0317116 Record ID: Facility ID: FA0209186

Q105 **RYLAND MEWS** LUST S101309365 420 1ST ST N ΝE **HIST LUST** N/A

1/8-1/4 **SAN JOSE, CA 95112** Cortese

0.243 mi. **HIST CORTESE**

1283 ft. Site 4 of 4 in cluster Q **CERS**

Relative: LUST REG 2: Higher

Region: Facility Id: 43-1440 Actual: Facility Status: Case Closed 84 ft. 07S1E08D02 Case Number: Tank Closure How Discovered:

Leak Cause: Structure Failure Leak Source: Tank

2

Date Leak Confirmed: Not reported LUST Oversight Program:

Prelim. Site Assesment Wokplan Submitted: Not reported Preliminary Site Assesment Began: Not reported Pollution Characterization Began: Not reported Pollution Remediation Plan Submitted: Not reported Date Remediation Action Underway: Not reported Date Post Remedial Action Monitoring Began: Not reported

LUST SANTA CLARA:

RYLAND MEWS Name: Address: 420 N 1ST ST City,State,Zip: SAN JOSE, CA Region: SANTA CLARA SCVWD ID: 07S1E08D02F 12/13/1996 Date Closed: EDR Link ID: 07S1E08D02F

LUST:

RYLAND MEWS Name: 420 1ST ST N Address: City, State, Zip: SAN JOSE, CA 95112

Lead Agency: SAN FRANCISCO BAY RWQCB (REGION 2)

LUST Cleanup Site Case Type:

Geo Track: http://geotracker.waterboards.ca.gov/profile_report.asp?global_id=T0608501411

Global Id: T0608501411 Latitude: 37.343068 Longitude: -121.894494

Completed - Case Closed Status:

Status Date: 12/13/1996 Case Worker: UUU RB Case Number: 43-1440

SANTA CLARA COUNTY LOP Local Agency:

File Location: Not reported Local Case Number: Not reported

Potential Media Affect: Other Groundwater (uses other than drinking water)

Potential Contaminants of Concern: Gasoline Site History: Not reported

Direction Distance

Elevation Site Database(s) EPA ID Number

RYLAND MEWS (Continued)

S101309365

EDR ID Number

LUST:

Global Id: T0608501411

Contact Type: Regional Board Caseworker
Contact Name: Regional Water Board

Organization Name: SAN FRANCISCO BAY RWQCB (REGION 2)

Address: 1515 CLAY ST SUITE 1400

City: OAKLAND
Email: Not reported
Phone Number: Not reported

Global Id: T0608501411

Contact Type: Local Agency Caseworker
Contact Name: UST CASE WORKER
Organization Name: SANTA CLARA COUNTY LOP
Address: 1555 Berger Drive, Suite 300

City: SAN JOSE
Email: Not reported
Phone Number: 4089183400

LUST:

 Global Id:
 T0608501411

 Action Type:
 Other

 Date:
 04/05/1993

 Action:
 Leak Reported

Global Id: T0608501411
Action Type: ENFORCEMENT
Date: 12/13/1996

Action: Closure/No Further Action Letter

 Global Id:
 T0608501411

 Action Type:
 RESPONSE

 Date:
 12/13/1996

Action: Other Report / Document

 Global Id:
 T0608501411

 Action Type:
 Other

 Date:
 12/01/1992

 Action:
 Leak Discovery

 Global Id:
 T0608501411

 Action Type:
 Other

 Date:
 12/01/1992

 Action:
 Leak Stopped

LUST:

Global Id: T0608501411

Status: Open - Case Begin Date

Status Date: 12/01/1992

Global Id: T0608501411

Status: Completed - Case Closed

Status Date: 12/13/1996

Direction
Distance

Elevation Site Database(s) EPA ID Number

RYLAND MEWS (Continued) S101309365

HIST LUST SANTA CLARA:

Name: Ryland Mews
Address: 420 N 1st St
City: San Jose
Region: SANTA CLARA

Region Code: 2

SCVWD ID: 07S1E08D02 Oversite Agency: SFRWQCB

Date Listed: 1993-05-11 00:00:00 Closed Date: 1996-12-13 00:00:00

CORTESE:

 Name:
 RYLAND MEWS

 Address:
 420 1ST ST N

 City,State,Zip:
 SAN JOSE, CA 95112

Region: CORTESE
Envirostor Id: Not reported
Global ID: T0608501411

Site/Facility Type: LUST CLEANUP SITE

Cleanup Status: COMPLETED - CASE CLOSED

Status Date: Not reported Site Code: Not reported Latitude: Not reported Not reported Longitude: Owner: Not reported Enf Type: Not reported Swat R: Not reported Flag: active Order No: Not reported Waste Discharge System No: Not reported

Effective Date: Not reported Region 2: Not reported WID Id: Not reported Solid Waste Id No: Not reported Waste Management Uit Name: Not reported Active Open

HIST CORTESE:

edr_fname: RYLAND MEWS
edr_fadd1: 420 1ST
City,State,Zip: SAN JOSE, CA
Region: CORTESE
Facility County Code: 43
Reg By: LTNKA

Reg By: LTNKA Reg Id: 43-1440

CERS:

 Name:
 RYLAND MEWS

 Address:
 420 1ST ST N

 City,State,Zip:
 SAN JOSE, CA 95112

 Site ID:
 244615

 CERS ID:
 T0608501411

CERS Description: Leaking Underground Storage Tank Cleanup Site

Affiliation:

Affiliation Type Desc: Regional Board Caseworker

EDR ID Number

MAP FINDINGS Map ID

Direction Distance

EDR ID Number Elevation Site Database(s) **EPA ID Number**

RYLAND MEWS (Continued) S101309365

Entity Name: Regional Water Board - SAN FRANCISCO BAY RWQCB (REGION 2)

Not reported Entity Title:

Affiliation Address: 1515 CLAY ST SUITE 1400

Affiliation City: OAKLAND Affiliation State: CA

Affiliation Country: Not reported Not reported Affiliation Zip: Affiliation Phone: Not reported

Affiliation Type Desc: Local Agency Caseworker

UST CASE WORKER - SANTA CLARA COUNTY LOP **Entity Name:**

Entity Title: Not reported

Affiliation Address: 1555 Berger Drive, Suite 300

Affiliation City: SAN JOSE Affiliation State: CA

Affiliation Country: Not reported Affiliation Zip: Not reported

4089183400

S106 1-2-3 POOL SERVICE LUST S102423372 WNW **455 COLEMAN AVE HIST LUST** N/A

1/8-1/4 SAN JOSE, CA 95110

0.247 mi. **HIST CORTESE** 1303 ft. Site 1 of 4 in cluster S **CERS**

Relative: LUST REG 2: Lower Region:

2 Facility Id: Not reported Actual: Facility Status: Case Closed 74 ft.

Affiliation Phone:

Case Number: 07S1E07G02f How Discovered: Not reported Leak Cause: Not reported Leak Source: Not reported Date Leak Confirmed: Not reported Oversight Program: LUST

Prelim. Site Assesment Wokplan Submitted: Not reported Preliminary Site Assesment Began: Not reported Pollution Characterization Began: Not reported Pollution Remediation Plan Submitted: Not reported Date Remediation Action Underway: Not reported Date Post Remedial Action Monitoring Began: Not reported

LUST SANTA CLARA:

EDR Link ID:

Name: 1-2-3 POOL SERVICE Address: 455 COLEMAN AVE City,State,Zip: SAN JOSE, CA SANTA CLARA Region: SCVWD ID: 07S1E07G02F Date Closed: 03/02/1995

LUST:

Name: 1-2-3 POOL SERVICE Address: 455 COLEMAN AVE City,State,Zip: SAN JOSE, CA 95110

07S1E07G02F

Lead Agency: SANTA CLARA COUNTY LOP Cortese

MAP FINDINGS Map ID

Direction Distance

EDR ID Number Elevation Site Database(s) **EPA ID Number**

1-2-3 POOL SERVICE (Continued)

S102423372

Case Type: LUST Cleanup Site

Geo Track: http://geotracker.waterboards.ca.gov/profile_report.asp?global_id=T0608501855

Global Id: T0608501855 Latitude: 37.340942 Longitude: -121.902423

Completed - Case Closed Status:

Status Date: 03/02/1995 UST Case Worker: RB Case Number: Not reported

Local Agency: SANTA CLARA COUNTY LOP

File Location: All Files are on GeoTracker or in the Local Agency Database

Local Case Number: Not reported

Other Groundwater (uses other than drinking water) Potential Media Affect:

Potential Contaminants of Concern: Not reported Site History: Not reported

LUST:

T0608501855 Global Id:

Contact Type: Regional Board Caseworker Contact Name: Regional Water Board

SAN FRANCISCO BAY RWQCB (REGION 2) Organization Name:

Address: 1515 CLAY ST SUITE 1400

City: **OAKLAND** Email: Not reported Phone Number: Not reported

Global Id: T0608501855

Local Agency Caseworker Contact Type: **UST CASE WORKER** Contact Name: SANTA CLARA COUNTY LOP Organization Name: Address: 1555 Berger Drive, Suite 300

City: SAN JOSE Email: Not reported 4089183400 Phone Number:

LUST:

Global Id: T0608501855 Action Type: **ENFORCEMENT** Date: 03/02/1995

Closure/No Further Action Letter Action:

Global Id: T0608501855 Action Type: **RESPONSE** Date: 01/01/1987

Action: Other Report / Document

Global Id: T0608501855 Action Type: **RESPONSE** Date: 01/01/1987

Action: Other Report / Document

Global Id: T0608501855 **RESPONSE** Action Type: Date: 01/01/1987

Action: Other Report / Document

Global Id: T0608501855

Direction Distance Elevation

ation Site Database(s) EPA ID Number

1-2-3 POOL SERVICE (Continued)

S102423372

EDR ID Number

Action Type: RESPONSE Date: 01/01/1987

Action: Other Report / Document

 Global Id:
 T0608501855

 Action Type:
 RESPONSE

 Date:
 01/01/1987

Action: Other Report / Document

 Global Id:
 T0608501855

 Action Type:
 RESPONSE

 Date:
 01/01/1987

Action: Other Report / Document

 Global Id:
 T0608501855

 Action Type:
 RESPONSE

 Date:
 01/01/1987

Action: Other Report / Document

 Global Id:
 T0608501855

 Action Type:
 RESPONSE

 Date:
 01/01/1987

Action: Other Report / Document

Global Id: T0608501855
Action Type: RESPONSE
Date: 01/01/1987

Action: Other Report / Document

Global Id: T0608501855
Action Type: RESPONSE
Date: 01/01/1987

Action: Other Report / Document

 Global Id:
 T0608501855

 Action Type:
 RESPONSE

 Date:
 01/01/1987

Action: Other Report / Document

 Global Id:
 T0608501855

 Action Type:
 Other

 Date:
 01/01/1993

 Action:
 Leak Reported

LUST:

Global Id: T0608501855

Status: Open - Case Begin Date

Status Date: 01/01/1993

Global Id: T0608501855

Status: Completed - Case Closed

Status Date: 03/02/1995

HIST LUST SANTA CLARA:

Name: 1-2-3 Pool Service

Direction
Distance

Elevation Site Database(s) EPA ID Number

1-2-3 POOL SERVICE (Continued)

S102423372

EDR ID Number

Address: 455 Coleman Ave
City: San Jose
Region: SANTA CLARA

Region Code: 2

SCVWD ID: 07S1E07G02 Oversite Agency: SCVWD

Date Listed: 1994-07-21 00:00:00 Closed Date: 1995-03-02 00:00:00

CORTESE:

Name: 1-2-3 POOL SERVICE Address: 455 COLEMAN AVE City,State,Zip: SAN JOSE, CA 95110

Region: CORTESE
Envirostor Id: Not reported
Global ID: T0608501855

Site/Facility Type: LUST CLEANUP SITE

Cleanup Status: COMPLETED - CASE CLOSED

Status Date: Not reported Site Code: Not reported Latitude: Not reported Not reported Longitude: Owner: Not reported Enf Type: Not reported Swat R: Not reported Flag: active Order No: Not reported Waste Discharge System No: Not reported Effective Date: Not reported Region 2: Not reported WID Id: Not reported Solid Waste Id No: Not reported Waste Management Uit Name: Not reported Active Open File Name:

HIST CORTESE:

 edr_fname:
 123 POOL SERVICE

 edr_fadd1:
 455 COLEMAN

 City,State,Zip:
 SAN JOSE, CA 95110

Region: CORTESE
Facility County Code: 43
Reg By: LTNKA
Reg Id: 43-2013

CERS:

Name: 1-2-3 POOL SERVICE Address: 455 COLEMAN AVE City,State,Zip: SAN JOSE, CA 95110

 Site ID:
 230115

 CERS ID:
 T0608501855

CERS Description: Leaking Underground Storage Tank Cleanup Site

Affiliation:

Affiliation Type Desc: Local Agency Caseworker

Entity Name: UST CASE WORKER - SANTA CLARA COUNTY LOP

Entity Title: Not reported

Direction Distance

Distance Elevation Site EDR ID Number

EDR ID Number

EPA ID Number

1-2-3 POOL SERVICE (Continued)

S102423372

Affiliation Address: 1555 Berger Drive, Suite 300

Affiliation City: SAN JOSE
Affiliation State: CA
Affiliation Country: Not reported
Affiliation Zip: Not reported
Affiliation Phone: 4089183400

Affiliation Type Desc: Regional Board Caseworker

Entity Name: Regional Water Board - SAN FRANCISCO BAY RWQCB (REGION 2)

Entity Title: Not reported

Affiliation Address: 1515 CLAY ST SUITE 1400

Affiliation City: OAKLAND
Affiliation State: CA

Affiliation Country: Not reported
Affiliation Zip: Not reported
Affiliation Phone: Not reported

1/8-1/4 SAN JOSE, CA 95110

0.247 mi.

1303 ft. Site 2 of 4 in cluster S

Relative: HIST UST: Lower Name:

Actual:Address:455 COLEMAN AVE74 ft.City,State,Zip:SAN JOSE, CA 95110

File Number: 0002CD5E

URL: http://geotracker.waterboards.ca.gov/ustpdfs/pdf/0002CD5E.pdf

1-2-3 POOL REPAIR

 Region:
 STATE

 Facility ID:
 00000044001

 Facility Type:
 Other

 Other Type:
 POOL REPAIR

 Contact Name:
 ADOLPH GUTIERREZ

Telephone: 4082873969

Owner Name: ADOLPH GUTIEREEZ & JESUS A. LA

Owner Address: 1772 SHAMROCK AVE.
Owner City,St,Zip: SANTA CLARA, CA 95051

Total Tanks: 0002

Tank Num: 001 Container Num: I

Year Installed:

Tank Capacity:

O0000000

Tank Used for:

Type of Fuel:

Container Construction Thickness:

Leak Detection:

Not reported

REGULAR

Not reported

None

Tank Num: 002 Container Num: II

Year Installed:
Tank Capacity:
O0000000
Tank Used for:
PRODUCT
Type of Fuel:
Container Construction Thickness:
Leak Detection:
Not reported
None

Direction Distance

EDR ID Number Elevation Site Database(s) **EPA ID Number**

1-2-3 POOL REPAIR (Continued)

U001602460

N/A

Click here for Geo Tracker PDF:

BENITEZ CONCRETE CONSTRUCTION INC S108 **CUPA Listings** S121472753 WNW

461 COLEMAN AV N/A

SAN JOSE, CA 95112 1/8-1/4

0.249 mi.

1315 ft. Site 3 of 4 in cluster S Relative: CUPA SANTA CLARA:

BENITEZ CONCRETE CONSTRUCTION INC Lower Name:

461 COLEMAN AV Address: Actual: SAN JOSE, CA 95112 City,State,Zip: 74 ft.

Region: SANTA CLARA

PE#: 2201

Program Description: GENERATES WASTE OIL ONLY

Latitude: 37.340893 Longitude: -121.903279 Record ID: PR0373490 Facility ID: FA0255737

109 THE KELSEY AYER STATION (TKAS) CPS-SLIC S126421114

447 N FIRST ST NNE 1/4-1/2 SAN JOSE, CA 95112

0.255 mi. 1348 ft.

Relative: CPS-SLIC: Higher THE KELSEY AYER STATION (TKAS) Name:

Address: 447 N FIRST ST Actual: City, State, Zip: SAN JOSE, CA 95112 83 ft.

> Region: STATE

Facility Status: Open - Remediation

Status Date: 08/05/2020 Global Id: T10000015204

SANTA CLARA COUNTY LOP Lead Agency:

Lead Agency Case Number: 2020-12s Latitude: 37.34338 Longitude: -121.8963

Case Type: Cleanup Program Site

Case Worker:

SANTA CLARA COUNTY LOP Local Agency:

RB Case Number: Not reported

File Location: All Files are on GeoTracker or in the Local Agency Database Potential Media Affected: Other Groundwater (uses other than drinking water), Soil

Potential Contaminants of Concern: Arsenic, Lead

Site History: The Site is slated for redevelopment that will consist of an

> on-grade, multi-family residential development. During redevelopment activities, Site grading activities are anticipated to result in the removal of approximately 750 cubic yards of soil to create the new grade. Although additional details are anticipated to be provided in a future Site Management Plan (SMP), the anticipated path forward is

to remove the initial 750 cubic yards of soil from the eastern portion of the Site, resulting in previously identified soil that contains elevated lead and arsenic remaining on-Site and buried beneath hardscape and/or the building. Soil to remain onsite will be covered by the proposed building which is anticipated to cover the

Direction Distance

Distance Elevation Site EDR ID Number

EDR ID Number

EPA ID Number

THE KELSEY AYER STATION (TKAS) (Continued)

S126421114

bulk of the site.

Click here to access the California GeoTracker records for this facility:

110 PLATFORM 16 CPS-SLIC S123102639
SW 440 W JULIAN ST CERS N/A

1/4-1/2 SAN JOSE, CA 95110

0.263 mi. 1391 ft.

Relative: CPS-SLIC: Higher Name:

 Higher
 Name:
 PLATFORM 16

 Actual:
 Address:
 440 W JULIAN ST

 83 ft.
 City,State,Zip:
 SAN JOSE, CA 95110

Region: STATE

Facility Status: Open - Site Assessment

 Status Date:
 10/09/2018

 Global Id:
 T10000012200

Lead Agency: SANTA CLARA COUNTY LOP

Lead Agency Case Number: 2018-28s

 Latitude:
 37.3367184186635

 Longitude:
 -121.902309094582

 Case Type:
 Cleanup Program Site

Case Worker: GOR

Local Agency: SANTA CLARA COUNTY LOP

RB Case Number: Not reported

File Location: All Files are on GeoTracker or in the Local Agency Database Potential Media Affected: Other Groundwater (uses other than drinking water), Soil

Potential Contaminants of Concern: Not reported

Site History: Historically the site was used for industrial purposes (fruit

cannery). Because redevelopment construction will include soil excavation to depths of 38 to 48 feet over much of the project, the RP seeks SCCDEH review and approval of a Site Management and

Contingency Plan.

Click here to access the California GeoTracker records for this facility:

CERS:

 Name:
 PLATFORM 16

 Address:
 440 W JULIAN ST

 City,State,Zip:
 SAN JOSE, CA 95110

 Site ID:
 444114

 CERS ID:
 T10000012200

 CERS Description:
 Cleanup Program Site

Affiliation:

Affiliation Type Desc: Local Agency Caseworker

Entity Name: Gerald O'Regan - SANTA CLARA COUNTY LOP

Entity Title: Not reported

Affiliation Address: 1555 BERGER DRIVE STE 300

Affiliation City: SAN JOSE Affiliation State: CA

Affiliation Country: Not reported
Affiliation Zip: Not reported
Affiliation Phone: Not reported

MAP FINDINGS Map ID

Direction Distance

Elevation Site Database(s) **EPA ID Number**

111 **252 N 1ST STREET DEVELOPMENT** LUST S123492049 **East**

252 N 1ST STREET Cortese N/A **CERS**

SAN JOSE, CA 95113 1/4-1/2

0.271 mi. 1430 ft.

Relative: LUST: Higher 252 N 1ST STREET DEVELOPMENT Name:

Address: 252 N 1ST STREET Actual: SAN JOSE, CA 95113 City,State,Zip: 84 ft.

Lead Agency: SANTA CLARA COUNTY LOP

Case Type: LUST Cleanup Site

Geo Track: http://geotracker.waterboards.ca.gov/profile_report.asp?global_id=T10000012672

Global Id: T10000012672 Latitude: 37.33977 Longitude: -121.89246

Open - Site Assessment Status:

Status Date: 01/28/2019 Case Worker: **TLF**

RB Case Number: Not reported

SANTA CLARA COUNTY LOP Local Agency:

File Location: Not reported Local Case Number: 2019-03f

Potential Media Affect: Aquifer used for drinking water supply, Soil, Soil Vapor

Potential Contaminants of Concern: Diesel, Naphthalene Site History: Not reported

LUST:

Global Id: T10000012672

Contact Type: Local Agency Caseworker Contact Name: TRAVIS L. FLORA

SANTA CLARA COUNTY LOP Organization Name:

Address: 1555 Berger Dr. City: SAN JOSE

Email: travis.flora@cep.sccgov.org

Phone Number: 4089183486

LUST:

Global Id: T10000012672 Action Type: **ENFORCEMENT** Date: 02/11/2019 Action: Staff Letter

Global Id: T10000012672 Action Type: Other 11/13/2018 Date: Action: Leak Stopped

Global Id: T10000012672 Action Type: **ENFORCEMENT** Date: 02/20/2020 Action: Staff Letter

Global Id: T10000012672 Action Type: Other 12/05/2018 Date: Action: Leak Reported

Global Id: T10000012672 **EDR ID Number**

Direction Distance

Elevation Site Database(s) EPA ID Number

252 N 1ST STREET DEVELOPMENT (Continued)

S123492049

EDR ID Number

Action Type: ENFORCEMENT
Date: 05/01/2020
Action: Staff Letter

 Global Id:
 T10000012672

 Action Type:
 ENFORCEMENT

 Date:
 09/13/2019

 Action:
 Notice to Comply

 Global Id:
 T10000012672

 Action Type:
 ENFORCEMENT

 Date:
 11/01/2019

 Action:
 Staff Letter

 Global Id:
 T10000012672

 Action Type:
 Other

 Date:
 11/12/2018

 Action:
 Leak Began

Global Id: T10000012672
Action Type: RESPONSE
Date: 12/05/2018

Action: Tank Removal Report / UST Sampling Report

Global Id: T10000012672
Action Type: RESPONSE
Date: 12/05/2018

Action: Unauthorized Release Form

 Global Id:
 T10000012672

 Action Type:
 RESPONSE

 Date:
 08/30/2020

 Action:
 Other Workplan

 Global Id:
 T10000012672

 Action Type:
 RESPONSE

 Date:
 02/04/2019

 Action:
 Correspondence

 Global Id:
 T10000012672

 Action Type:
 Other

 Date:
 11/13/2018

 Action:
 Leak Discovery

 Global Id:
 T10000012672

 Action Type:
 RESPONSE

 Date:
 04/12/2019

Action: Other Workplan - Regulator Responded

Global Id: T10000012672
Action Type: RESPONSE
Date: 01/31/2020

Action: Site Assessment Report - Regulator Responded

 Global Id:
 T10000012672

 Action Type:
 RESPONSE

 Date:
 04/22/2020

Direction Distance

Elevation Site Database(s) EPA ID Number

252 N 1ST STREET DEVELOPMENT (Continued)

S123492049

EDR ID Number

Action: Correspondence - Regulator Responded

 Global Id:
 T10000012672

 Action Type:
 ENFORCEMENT

 Date:
 02/04/2019

Action: Notice of Responsibility

LUST:

Global Id: T10000012672

Status: Open - Case Begin Date

Status Date: 01/28/2019

Global Id: T10000012672

Status: Open - Site Assessment

Status Date: 01/28/2019

CORTESE:

Name: 252 N 1ST STREET DEVELOPMENT

Address: 252 N 1ST STREET City, State, Zip: SAN JOSE, CA 95113

Region: CORTESE
Envirostor Id: Not reported
Global ID: T10000012672

Site/Facility Type: LUST CLEANUP SITE
Cleanup Status: OPEN - SITE ASSESSMENT

Cleanup Status: OPEN - SITE ASSI Status Date: Not reported

Site Code: Not reported Latitude: Not reported Longitude: Not reported Not reported Owner: Enf Type: Not reported Swat R: Not reported Flag: active Order No: Not reported Waste Discharge System No: Not reported Effective Date: Not reported

Region 2: Not reported WID Id: Not reported Solid Waste Id No: Not reported Waste Management Uit Name: Not reported File Name: Active Open

CERS:

Name: 252 N 1ST STREET DEVELOPMENT

Address: 252 N 1ST STREET
City,State,Zip: SAN JOSE, CA 95113

 Site ID:
 514327

 CERS ID:
 T10000012672

CERS Description: Leaking Underground Storage Tank Cleanup Site

Affiliation:

Affiliation Type Desc: Local Agency Caseworker

Entity Name: TRAVIS L. FLORA - SANTA CLARA COUNTY LOP

Entity Title: Not reported
Affiliation Address: 1555 Berger Dr.

Direction Distance

Distance Elevation Site EDR ID Number

EDR ID Number

EPA ID Number

252 N 1ST STREET DEVELOPMENT (Continued)

S123492049

CERS

Affiliation City: SAN JOSE
Affiliation State: CA
Affiliation Country: Not reported
Affiliation Zip: Not reported

4089183486

S112 WELLS FARGO ALARM SERVICES LUST S102441133

WNW 466 VENDOME ST HIST LUST N/A

1/4-1/2 SAN JOSE, CA 95110 Cortese 0.280 mi. HIST CORTESE

1476 ft. Site 4 of 4 in cluster S

Relative: LUST REG 2: Lower Region:

Actual: Facility Id: Not reported 77 ft. Facility Status: Case Closed

Affiliation Phone:

Case Number: 07S1E07G01f
How Discovered: Not reported
Leak Cause: Not reported
Leak Source: Not reported
Date Leak Confirmed: Not reported
Oversight Program: LUST

Prelim. Site Assesment Wokplan Submitted:
Preliminary Site Assesment Began:
Pollution Characterization Began:
Not reported
Pollution Remediation Plan Submitted:
Not reported
Date Remediation Action Underway:
Not reported
Date Post Remedial Action Monitoring Began: Not reported

LUST SANTA CLARA:

Name: WELLS FARGO ALARM SERVICES

 Address:
 466 VENDOME ST

 City,State,Zip:
 SAN JOSE, CA

 Region:
 SANTA CLARA

 SCVWD ID:
 07S1E07G01F

 Date Closed:
 02/19/1991

 EDR Link ID:
 07S1E07G01F

LUST:

Name: WELLS FARGO ALARM SERVICES

Address: 466 VENDOME ST
City,State,Zip: SAN JOSE, CA 95110
Lead Agency: SANTA CLARA COUNTY LOP

Case Type: LUST Cleanup Site

Geo Track: http://geotracker.waterboards.ca.gov/profile_report.asp?global_id=T0608501580

Global Id: T0608501580
Latitude: 37.341498
Longitude: -121.902394

Status: Completed - Case Closed

Status Date: 02/19/1991 Case Worker: UST

RB Case Number: Not reported

Local Agency: SANTA CLARA COUNTY LOP

File Location: All Files are on GeoTracker or in the Local Agency Database

Local Case Number: Not reported

Potential Media Affect: Soil

Direction
Distance

Elevation Site Database(s) EPA ID Number

WELLS FARGO ALARM SERVICES (Continued)

S102441133

EDR ID Number

Potential Contaminants of Concern: Gasoline Site History: Not reported

LUST:

Global Id: T0608501580

Contact Type: Regional Board Caseworker
Contact Name: Regional Water Board

Organization Name: SAN FRANCISCO BAY RWQCB (REGION 2)

Address: 1515 CLAY ST SUITE 1400

City: OAKLAND
Email: Not reported
Phone Number: Not reported

Global Id: T0608501580

Contact Type: Local Agency Caseworker
Contact Name: UST CASE WORKER
Organization Name: SANTA CLARA COUNTY LOP
Address: 1555 Berger Drive, Suite 300

City: SAN JOSE
Email: Not reported
Phone Number: 4089183400

LUST:

 Global Id:
 T0608501580

 Action Type:
 Other

 Date:
 01/31/1990

 Action:
 Leak Reported

 Global Id:
 T0608501580

 Action Type:
 ENFORCEMENT

 Date:
 01/10/1991

Action: Notice of Responsibility - #39941

Global Id: T0608501580
Action Type: ENFORCEMENT
Date: 02/19/1991

Action: Closure/No Further Action Letter

 Global Id:
 T0608501580

 Action Type:
 RESPONSE

 Date:
 01/10/1991

Action: Other Report / Document

 Global Id:
 T0608501580

 Action Type:
 REMEDIATION

 Date:
 01/31/1990

 Action:
 Excavation

LUST:

Global Id: T0608501580

Status: Open - Case Begin Date

Status Date: 01/31/1990

Global Id: T0608501580

Status: Open - Site Assessment

Status Date: 12/11/1990

Direction Distance

Elevation Site Database(s) EPA ID Number

WELLS FARGO ALARM SERVICES (Continued)

S102441133

EDR ID Number

Global Id: T0608501580

Status: Completed - Case Closed

Status Date: 02/19/1991

HIST LUST SANTA CLARA:

Name: Wells Fargo Alarm Services

Address: 466 Vendome St City: San Jose Region: SANTA CLARA Region Code: 2 SCVWD ID: 07S1E07G01 Oversite Agency: SCVWD

Date Listed: 1991-01-01 00:00:00 Closed Date: 1991-02-19 00:00:00

CORTESE:

Name: WELLS FARGO ALARM SERVICES

Address: 466 VENDOME ST City,State,Zip: SAN JOSE, CA 95110

Region: CORTESE
Envirostor Id: Not reported
Global ID: T0608501580

Site/Facility Type: LUST CLEANUP SITE

Cleanup Status: COMPLETED - CASE CLOSED

Status Date: Not reported Site Code: Not reported Latitude: Not reported Longitude: Not reported Owner: Not reported Enf Type: Not reported Swat R: Not reported Flag: active Order No: Not reported Waste Discharge System No: Not reported Effective Date: Not reported Region 2: Not reported WID Id: Not reported Solid Waste Id No: Not reported Waste Management Uit Name: Not reported

HIST CORTESE:

File Name:

edr_fname: WELLS FARGO ALARM SERVICE

Active Open

 edr_fadd1:
 466 VENDOME

 City,State,Zip:
 SAN JOSE, CA 95110

Region: CORTESE
Facility County Code: 43
Reg By: LTNKA
Reg Id: 43-1628

CERS:

Name: WELLS FARGO ALARM SERVICES

Address: 466 VENDOME ST City,State,Zip: SAN JOSE, CA 95110

Direction Distance

Distance Elevation Site EDR ID Number

EDR ID Number

EPA ID Number

WELLS FARGO ALARM SERVICES (Continued)

S102441133

Site ID: 188342 CERS ID: T0608501580

CERS Description: Leaking Underground Storage Tank Cleanup Site

Affiliation:

Affiliation Type Desc: Regional Board Caseworker

Entity Name: Regional Water Board - SAN FRANCISCO BAY RWQCB (REGION 2)

Entity Title: Not reported

Affiliation Address: 1515 CLAY ST SUITE 1400

Affiliation City: OAKLAND
Affiliation State: CA

Affiliation Country: Not reported Affiliation Zip: Not reported Affiliation Phone: Not reported

Affiliation Type Desc: Local Agency Caseworker

Entity Name: UST CASE WORKER - SANTA CLARA COUNTY LOP

Entity Title: Not reported

Affiliation Address: 1555 Berger Drive, Suite 300

Affiliation City: SAN JOSE

Affiliation State: CA

Affiliation Country: Not reported
Affiliation Zip: Not reported
Affiliation Phone: 4089183400

T113 MISSION VILLAS ENVIROSTOR S109422407 ENE 44 EAST JULIAN STREET N/A

ENE 44 EAST JULIAN STREET 1/4-1/2 SAN JOSE, CA 95113

0.281 mi.

1483 ft. Site 1 of 6 in cluster T

Relative: ENVIROSTOR: Higher Name:

HigherName:MISSION VILLASActual:Address:44 EAST JULIAN STREET83 ft.City,State,Zip:SAN JOSE, CA 95113

Facility ID: 60001042

Status: Refer: 1248 Local Agency

Status Date: 01/22/2001
Site Code: Not reported
Site Type: Evaluation
Site Type Detailed: Evaluation
Acres: 1

NPL: NO
Regulatory Agencies: SMBRP
Lead Agency: SMBRP
Program Manager: Not reported

Supervisor: Referred - Not Assigned Division Branch: Cleanup Berkeley

Assembly: 27 Senate: 15

Special Program: Not reported

Restricted Use: NO

Site Mgmt Req: NONE SPECIFIED Funding: Not Applicable Latitude: 37.34099 Longitude: -121.8928

APN: NONE SPECIFIED

MAP FINDINGS Map ID

Direction Distance

EDR ID Number Elevation Site Database(s) **EPA ID Number**

MISSION VILLAS (Continued)

S109422407

Past Use: NONE SPECIFIED NONE SPECIFIED Potential COC: Confirmed COC: NONE SPECIFIED Potential Description: NONE SPECIFIED Alias Name: 60001042

Alias Type: **Envirostor ID Number**

Completed Info:

PROJECT WIDE Completed Area Name: Completed Sub Area Name: Not reported Completed Document Type: Other Report Completed Date: 01/22/2001 Comments: Not reported

Future Area Name: Not reported Not reported Future Sub Area Name: Not reported Future Document Type: Future Due Date: Not reported Schedule Area Name: Not reported Schedule Sub Area Name: Not reported Schedule Document Type: Not reported Schedule Due Date: Not reported Schedule Revised Date: Not reported

T114 SAN JOSE TRANSIT MALL HIST CORTESE S102628259 N/A

ENE 50 JULIAN 1/4-1/2 SAN JOSE, CA

0.286 mi.

Site 2 of 6 in cluster T 1509 ft.

HIST CORTESE:

Relative: Higher

edr fname: SAN JOSE TRANSIT MALL

Actual: 83 ft.

edr_fadd1: 50 JULIAN SAN JOSE, CA City, State, Zip: CORTESE Region:

Facility County Code: 43 Reg By: **LTNKA** Reg Id: 43-0423

115 **JF & C INVESTMENTS ENE** 342 N 2ND ST SAN JOSE, CA 95112

1/4-1/2 0.292 mi. 1542 ft.

Relative: LUST REG 2: Higher Region:

Facility Id: Not reported Actual: Facility Status: Case Closed 84 ft.

07S1E08D01f Case Number: How Discovered: Not reported Not reported Leak Cause: Leak Source: Not reported Date Leak Confirmed: Not reported LUST Oversight Program:

Prelim. Site Assesment Wokplan Submitted: Not reported Preliminary Site Assesment Began: 8/5/1991

2

LUST

HIST LUST

Cortese

CERS

S102414989

N/A

Direction Distance

Elevation Site Database(s) EPA ID Number

JF & C INVESTMENTS (Continued)

S102414989

EDR ID Number

Pollution Characterization Began: 8/5/1991
Pollution Remediation Plan Submitted: Not reported
Date Remediation Action Underway: Not reported
Date Post Remedial Action Monitoring Began: Not reported

LUST SANTA CLARA:

Name: JF & C INVESTMENTS

 Address:
 342 N 2ND ST

 City,State,Zip:
 SAN JOSE, CA

 Region:
 SANTA CLARA

 SCVWD ID:
 07S1E08D01F

 Date Closed:
 05/07/1992

 EDR Link ID:
 07S1E08D01F

LUST:

Name: JF & C INVESTMENTS

 Address:
 342 N 2ND ST

 City, State, Zip:
 SAN JOSE, CA 95112

Lead Agency: SANTA CLARA COUNTY LOP

Case Type: LUST Cleanup Site

Geo Track: http://geotracker.waterboards.ca.gov/profile_report.asp?global_id=T0608500774

 Global Id:
 T0608500774

 Latitude:
 37.342423761254

 Longitude:
 -121.89346075058

 Status:
 Completed - Case Closed

Status Date: 05/07/1992
Case Worker: UST
RB Case Number: Not reported

Local Agency: SANTA CLARA COUNTY LOP

File Location: All Files are on GeoTracker or in the Local Agency Database

Local Case Number: Not reported
Potential Media Affect: Soil
Potential Contaminants of Concern: Gasoline
Site History: Not reported

LUST:

Global Id: T0608500774

Contact Type: Regional Board Caseworker
Contact Name: Regional Water Board

Organization Name: SAN FRANCISCO BAY RWQCB (REGION 2)

Address: 1515 CLAY ST SUITE 1400

City: OAKLAND
Email: Not reported
Phone Number: Not reported

Global Id: T0608500774

Contact Type: Local Agency Caseworker
Contact Name: UST CASE WORKER
Organization Name: SANTA CLARA COUNTY LOP
Address: 1555 Berger Drive, Suite 300

City: SAN JOSE
Email: Not reported
Phone Number: 4089183400

LUST:

Global Id: T0608500774

Direction Distance

Elevation Site Database(s) EPA ID Number

JF & C INVESTMENTS (Continued)

S102414989

EDR ID Number

Action Type: Other
Date: 02/26/1992
Action: Leak Reported

 Global Id:
 T0608500774

 Action Type:
 ENFORCEMENT

 Date:
 05/07/1992

Action: Closure/No Further Action Letter

 Global Id:
 T0608500774

 Action Type:
 ENFORCEMENT

 Date:
 03/05/1992

Action: Notice of Responsibility - #39962

 Global Id:
 T0608500774

 Action Type:
 RESPONSE

 Date:
 08/26/1991

Action: Other Report / Document

LUST:

Global Id: T0608500774

Status: Open - Case Begin Date

Status Date: 08/05/1991

Global Id: T0608500774

Status: Open - Site Assessment

Status Date: 08/05/1991

Global Id: T0608500774

Status: Completed - Case Closed

Status Date: 05/07/1992

HIST LUST SANTA CLARA:

Name: JF & C Investments
Address: 342 N 2nd St
City: San Jose
Region: SANTA CLARA

Region Code: 2

SCVWD ID: 07S1E08D01
Oversite Agency: SCVWD

Date Listed: 1992-02-14 00:00:00 Closed Date: 1992-05-07 00:00:00

CORTESE:

 Name:
 JF & C INVESTMENTS

 Address:
 342 N 2ND ST

 City,State,Zip:
 SAN JOSE, CA 95112

Region: CORTESE
Envirostor Id: Not reported
Global ID: T0608500774

Site/Facility Type: LUST CLEANUP SITE

Cleanup Status: COMPLETED - CASE CLOSED

Status Date: Not reported Site Code: Not reported Latitude: Not reported

Direction Distance

Distance Elevation Site EDR ID Number

Database(s) EPA ID Number

JF & C INVESTMENTS (Continued)

S102414989

Longitude: Not reported Not reported Owner: Not reported Enf Type: Swat R: Not reported Flag: active Order No: Not reported Waste Discharge System No: Not reported Effective Date: Not reported Region 2: Not reported WID Id: Not reported Solid Waste Id No: Not reported Waste Management Uit Name: Not reported File Name: Active Open

CERS:

 Name:
 JF & C INVESTMENTS

 Address:
 342 N 2ND ST

 City,State,Zip:
 SAN JOSE, CA 95112

 Site ID:
 244412

 CERS ID:
 T0608500774

CERS Description: Leaking Underground Storage Tank Cleanup Site

Affiliation:

Affiliation Type Desc: Local Agency Caseworker

Entity Name: UST CASE WORKER - SANTA CLARA COUNTY LOP

Entity Title: Not reported

Affiliation Address: 1555 Berger Drive, Suite 300

Affiliation City: SAN JOSE
Affiliation State: CA

Affiliation Country: Not reported Affiliation Zip: Not reported Affiliation Phone: 4089183400

Affiliation Type Desc: Regional Board Caseworker

Entity Name: Regional Water Board - SAN FRANCISCO BAY RWQCB (REGION 2)

Entity Title: Not reported

Affiliation Address: 1515 CLAY ST SUITE 1400

Affiliation City: OAKLAND
Affiliation State: CA

Affiliation Country: Not reported
Affiliation Zip: Not reported
Affiliation Phone: Not reported

T116 FAMILY HEALTH FOUND. OF ALVISO ST. JAMES ENVIROSTOR S118756959

ENE 55 E. JULIAN STREET 1/4-1/2 SAN JOSE, CA 95112

0.295 mi.

1556 ft. Site 3 of 6 in cluster T

Relative: ENVIROSTOR:

Higher Name: FAMILY HEALTH FOUND. OF ALVISO ST. JAMES

Actual: Address: 55 E. JULIAN STREET 83 ft. City,State,Zip: SAN JOSE, CA 95112

Facility ID: 43800004

Status: No Action Required

Status Date: 06/14/1994 Site Code: Not reported N/A

Direction Distance

Elevation Site Database(s) EPA ID Number

FAMILY HEALTH FOUND. OF ALVISO ST. JAMES (Continued)

Calmortgage

S118756959

EDR ID Number

Site Type Detailed: Calmortgage
Acres: 0
NPL: NO
Regulatory Agencies: SMBRP
Lead Agency: SMBRP
Program Manager: Not reported
Supervisor: William Beckman

Assembly: 27 Senate: 15

Division Branch:

Special Program: Not reported

Restricted Use: NO

Site Mgmt Req: NONE SPECIFIED Funding: CalMortgage Latitude: 37.34111 Longitude: -121.8927 APN: NONE SPECIFIED

Past Use: NONE

Potential COC: NONE SPECIFIED No Contaminants found

Cleanup Sacramento

Confirmed COC: No Contaminants found

Potential Description: NMA

Alias Name: 43800004

Alias Type: Envirostor ID Number

Completed Info:

Site Type:

Completed Area Name: PROJECT WIDE
Completed Sub Area Name: Not reported
Completed Document Type: Phase 1
Completed Date: 06/14/1994

Comments: Pursuant to the MOU, DTSC has reviewed a Phase I Environmental Site

Assessment and other documents for the Family Health Foundation of Alviso, Inc., St. James Health Center (FHFA). The subject property is an existing health clinic which is owned and operated by FHFA. No change in use is being proposed. A Supplemental Phase I Environmental Assessment Report was prepared by DTSC and concluded that no action

was needed for this property there is no contamination on the

property.

Not reported Future Area Name: Not reported Future Sub Area Name: Not reported Future Document Type: Future Due Date: Not reported Schedule Area Name: Not reported Schedule Sub Area Name: Not reported Schedule Document Type: Not reported Schedule Due Date: Not reported Schedule Revised Date: Not reported

Direction Distance

Distance Elevation Site EDR ID Number

EDR ID Number

EPA ID Number

 117
 MILLIGAN NEWS
 LUST \$101309114

 SSW
 150 N AUTUMN ST
 HIST LUST N/A

SSW 150 N AUTUMN ST 1/4-1/2 SAN JOSE, CA 95110 0.295 mi.

SWEEPS UST Cortese HIST CORTESE CERS

1559 ft. Relative:

LUST REG 2:
Actual: Region:

Actual: Region: 2
79 ft. Facility ld: Not reported

Facility Status: Case Closed
Case Number: 07S1E07K03f
How Discovered: Not reported
Leak Cause: Not reported
Leak Source: Not reported
Date Leak Confirmed: Not reported
Oversight Program: LUST

Prelim. Site Assesment Wokplan Submitted:
Preliminary Site Assesment Began:
Pollution Characterization Began:
Pollution Remediation Plan Submitted:
Date Remediation Action Underway:
Not reported
Date Post Remedial Action Monitoring Began: Not reported

LUST SANTA CLARA:

Name: MILLIGAN NEWS
Address: 150 N AUTUMN ST
City,State,Zip: SAN JOSE, CA
Region: SANTA CLARA
SCVWD ID: 07S1E07K03F
Date Closed: 01/24/1997
EDR Link ID: 07S1E07K03F

LUST:

Name: MILLIGAN NEWS
Address: 150 N AUTUMN ST
City,State,Zip: SAN JOSE, CA 95110
Lead Agency: SANTA CLARA COUNTY LOP

Case Type: LUST Cleanup Site

Geo Track: http://geotracker.waterboards.ca.gov/profile_report.asp?global_id=T0608500904

 Global Id:
 T0608500904

 Latitude:
 37.3346272215183

 Longitude:
 -121.900820732117

 Status:
 Completed - Case Closed

Status Date: 01/24/1997
Case Worker: UST
RB Case Number: Not reported

Local Agency: SANTA CLARA COUNTY LOP

File Location: All Files are on GeoTracker or in the Local Agency Database

Local Case Number: Not reported

Potential Media Affect: Other Groundwater (uses other than drinking water)

Potential Contaminants of Concern: Gasoline Site History: Not reported

LUST:

Global Id: T0608500904

Contact Type: Regional Board Caseworker
Contact Name: Regional Water Board

Organization Name: SAN FRANCISCO BAY RWQCB (REGION 2)

Direction Distance

Elevation Site Database(s) EPA ID Number

MILLIGAN NEWS (Continued)

S101309114

EDR ID Number

Address: 1515 CLAY ST SUITE 1400

City: OAKLAND
Email: Not reported
Phone Number: Not reported

Global Id: T0608500904

Contact Type: Local Agency Caseworker
Contact Name: UST CASE WORKER
Organization Name: SANTA CLARA COUNTY LOP
Address: 1555 Berger Drive, Suite 300

City: SAN JOSE
Email: Not reported
Phone Number: 4089183400

LUST:

 Global Id:
 T0608500904

 Action Type:
 Other

 Date:
 10/28/1988

 Action:
 Leak Reported

 Global Id:
 T0608500904

 Action Type:
 ENFORCEMENT

 Date:
 01/24/1997

Action: Closure/No Further Action Letter

 Global Id:
 T0608500904

 Action Type:
 RESPONSE

 Date:
 01/24/1997

Action: Other Report / Document

Global Id: T0608500904
Action Type: ENFORCEMENT
Date: 10/04/1989

Action: Notice of Responsibility - #39945

LUST:

Global Id: T0608500904

Status: Open - Case Begin Date

Status Date: 10/28/1988

Global Id: T0608500904

Status: Open - Site Assessment

Status Date: 05/04/1989

Global Id: T0608500904

Status: Completed - Case Closed

Status Date: 01/24/1997

HIST LUST SANTA CLARA:

Name: Milligan News
Address: 150 N Autumn St
City: San Jose
Region: SANTA CLARA

Region Code: 2

SCVWD ID: 07S1E07K03

Direction Distance

Elevation Site Database(s) EPA ID Number

MILLIGAN NEWS (Continued)

EDR ID Number

S101309114

Oversite Agency: SCVWD

Date Listed: 1989-01-01 00:00:00 Closed Date: 1997-01-24 00:00:00

SWEEPS UST:

Name: MILLIGAN NEWS CO INC Address: 150 N AUTUMN ST City: SAN JOSE

Status: Not reported Comp Number: 401454 Number: Not reported Board Of Equalization: Not reported Referral Date: Not reported Action Date: Not reported Created Date: Not reported Not reported Owner Tank Id:

SWRCB Tank ld: 43-060-401454-000001

Tank Status: Not reported
Capacity: 10000
Active Date: Not reported
Tank Use: M.V. FUEL
STG: PRODUCT
Content: REG UNLEADED

Number Of Tanks: 2

Name: MILLIGAN NEWS CO INC

Address: 150 N AUTUMN ST
City: SAN JOSE
Status: Not reported

Comp Number: 401454
Number: Not reported
Board Of Equalization: Not reported
Referral Date: Not reported
Action Date: Not reported
Created Date: Not reported
Owner Tank Id: Not reported

SWRCB Tank ld: 43-060-401454-000002

Tank Status: Not reported
Capacity: 10000
Active Date: Not reported
Tank Use: M.V. FUEL
STG: PRODUCT
Content: LEADED
Number Of Tanks: Not reported

CORTESE:

Name: MILLIGAN NEWS
Address: 150 N AUTUMN ST
City,State,Zip: SAN JOSE, CA 95110

Region: CORTESE
Envirostor Id: Not reported
Global ID: T0608500904

Site/Facility Type: LUST CLEANUP SITE

Cleanup Status: COMPLETED - CASE CLOSED

Status Date: Not reported Site Code: Not reported

Direction Distance

Elevation Site Database(s) EPA ID Number

MILLIGAN NEWS (Continued)

S101309114

EDR ID Number

Latitude: Not reported Not reported Longitude: Owner: Not reported Enf Type: Not reported Swat R: Not reported Flag: active Order No: Not reported Not reported Waste Discharge System No: Effective Date: Not reported Region 2: Not reported WID Id: Not reported Solid Waste Id No: Not reported Not reported Waste Management Uit Name: File Name: Active Open

HIST CORTESE:

edr_fname: MILLIGAN NEWS COMPANY

edr_fadd1: 150 AUTUMN
City,State,Zip: SAN JOSE, CA
Region: CORTESE

Facility County Code: 43
Reg By: LTNKA
Reg Id: 43-0896

CERS:

Name: MILLIGAN NEWS
Address: 150 N AUTUMN ST
City,State,Zip: SAN JOSE, CA 95110

 Site ID:
 227862

 CERS ID:
 T0608500904

CERS Description: Leaking Underground Storage Tank Cleanup Site

Affiliation:

Affiliation Type Desc: Regional Board Caseworker

Entity Name: Regional Water Board - SAN FRANCISCO BAY RWQCB (REGION 2)

Entity Title: Not reported

Affiliation Address: 1515 CLAY ST SUITE 1400

Affiliation City: OAKLAND
Affiliation State: CA

Affiliation Country: Not reported Affiliation Zip: Not reported Affiliation Phone: Not reported

Affiliation Type Desc: Local Agency Caseworker

Entity Name: UST CASE WORKER - SANTA CLARA COUNTY LOP

Entity Title: Not reported

Affiliation Address: 1555 Berger Drive, Suite 300

Affiliation City: SAN JOSE

Affiliation State: CA
Affiliation Country: Not reported

Affiliation Country: Not reported Affiliation Zip: Not reported Affiliation Phone: 4089183400

Direction Distance

Elevation Site Database(s) EPA ID Number

118 LINCOLN PROPERTY LUST \$103473037

WSW 469 HOWARD ST HIST LUST N/A 1/4-1/2 SAN JOSE, CA 95112 Cortese

1/4-1/2 SAN JOSE, CA 95112 Cortese
0.298 mi. HIST CORTESE
1572 ft. CERS

Relative: LUST REG 2:

Higher Region: 2

Actual: Facility Id: Not reported
83 ft. Facility Status: Case Closed
Case Number: 07S1E07K02f

How Discovered: Not reported
Leak Cause: Not reported
Leak Source: Not reported
Date Leak Confirmed: Not reported
Oversight Program: LUST

Prelim. Site Assesment Wokplan Submitted:
Preliminary Site Assesment Began:
Pollution Characterization Began:
Pollution Remediation Plan Submitted:
Date Remediation Action Underway:
Not reported
Date Post Remedial Action Monitoring Began: 1/22/1987

LUST SANTA CLARA:

Name: LINCOLN PROPERTY
Address: 469 HOWARD ST
City,State,Zip: SAN JOSE, CA
Region: SANTA CLARA
SCVWD ID: 07S1E07K02F
Date Closed: 02/26/1993
EDR Link ID: 07S1E07K02F

LUST:

Name:LINCOLN PROPERTYAddress:469 HOWARD STCity, State, Zip:SAN JOSE, CA 95112Lead Agency:SANTA CLARA COUNTY LOP

Case Type: LUST Cleanup Site

Geo Track: http://geotracker.waterboards.ca.gov/profile_report.asp?global_id=T0608501646

Global Id: T0608501646

Latitude: 37.3378311354029

Longitude: -121.9032399471

Status: Completed - Case Closed

Status Date: 02/26/1993 Case Worker: UST

RB Case Number: Not reported

Local Agency: SANTA CLARA COUNTY LOP

File Location: All Files are on GeoTracker or in the Local Agency Database

Local Case Number: Not reported

Potential Media Affect: Other Groundwater (uses other than drinking water)

Potential Contaminants of Concern: Gasoline Site History: Not reported

LUST:

Global Id: T0608501646

Contact Type: Regional Board Caseworker
Contact Name: Regional Water Board

Organization Name: SAN FRANCISCO BAY RWQCB (REGION 2)

Address: 1515 CLAY ST SUITE 1400

EDR ID Number

Direction Distance

Elevation Site Database(s) EPA ID Number

LINCOLN PROPERTY (Continued)

S103473037

EDR ID Number

City: OAKLAND
Email: Not reported
Phone Number: Not reported

Global Id: T0608501646 Contact Type: Local Agency

Contact Type: Local Agency Caseworker
Contact Name: UST CASE WORKER
Organization Name: SANTA CLARA COUNTY LOP
Address: 1555 Berger Drive, Suite 300

City: SAN JOSE
Email: Not reported
Phone Number: 4089183400

LUST:

 Global Id:
 T0608501646

 Action Type:
 Other

 Date:
 12/02/1986

 Action:
 Leak Reported

 Global Id:
 T0608501646

 Action Type:
 ENFORCEMENT

 Date:
 11/08/1993

Action: Closure/No Further Action Letter - #43-1769

Global Id: T0608501646
Action Type: ENFORCEMENT
Date: 02/26/1987

Action: Notice of Responsibility - #39944

Global Id: T0608501646
Action Type: ENFORCEMENT
Date: 10/26/1993

Action: Closure/No Further Action Letter

Global Id: T0608501646
Action Type: RESPONSE
Date: 10/21/1993

Action: Other Report / Document

LUST:

Global Id: T0608501646

Status: Open - Case Begin Date

Status Date: 12/02/1986

Global Id: T0608501646

Status: Open - Site Assessment

Status Date: 12/02/1986

Global Id: T0608501646

Status: Open - Verification Monitoring

Status Date: 01/22/1987

Global Id: T0608501646

Status: Completed - Case Closed

Status Date: 02/26/1993

Direction
Distance

Elevation Site Database(s) EPA ID Number

LINCOLN PROPERTY (Continued)

S103473037

EDR ID Number

HIST LUST SANTA CLARA:

Name: Lincoln Property
Address: 469 Howard St
City: San Jose
Region: SANTA CLARA

Region Code: 2

SCVWD ID: 07S1E07K02 Oversite Agency: SCVWD

Date Listed: 1987-01-01 00:00:00 Closed Date: 1993-02-26 00:00:00

CORTESE:

Name: LINCOLN PROPERTY
Address: 469 HOWARD ST
City,State,Zip: SAN JOSE, CA 95112

Region: CORTESE
Envirostor Id: Not reported
Global ID: T0608501646

Site/Facility Type: LUST CLEANUP SITE

Cleanup Status: COMPLETED - CASE CLOSED

Status Date: Not reported Site Code: Not reported Latitude: Not reported Not reported Longitude: Owner: Not reported Enf Type: Not reported Swat R: Not reported Flag: active Order No: Not reported Waste Discharge System No: Not reported

Effective Date:

Region 2:

Wot reported
Not reported
Active Open

HIST CORTESE:

edr_fname: LINCOLN PROPERTY edr_fadd1: 469 HOWARD City,State,Zip: SAN JOSE, CA 95112

Region: CORTESE
Facility County Code: 43
Reg By: LTNKA
Reg Id: 43-1705

CERS:

Name: LINCOLN PROPERTY Address: 469 HOWARD ST City,State,Zip: SAN JOSE, CA 95112

Site ID: 196470 CERS ID: T0608501646

CERS Description: Leaking Underground Storage Tank Cleanup Site

Affiliation:

Affiliation Type Desc: Local Agency Caseworker

MAP FINDINGS Map ID

Direction Distance

EDR ID Number Elevation Site Database(s) **EPA ID Number**

LINCOLN PROPERTY (Continued)

S103473037

Entity Name: UST CASE WORKER - SANTA CLARA COUNTY LOP

Entity Title: Not reported

Affiliation Address: 1555 Berger Drive, Suite 300

Affiliation City: SAN JOSE

Affiliation State: CA

Affiliation Country: Not reported Affiliation Zip: Not reported 4089183400 Affiliation Phone:

Affiliation Type Desc: Regional Board Caseworker

Entity Name: Regional Water Board - SAN FRANCISCO BAY RWQCB (REGION 2)

Entity Title: Not reported

Affiliation Address: 1515 CLAY ST SUITE 1400

Affiliation City: OAKLAND Affiliation State:

Affiliation Country: Not reported Affiliation Zip: Not reported Affiliation Phone: Not reported

T119 **WAGON WORKS** LUST S101309185 **ENE 50 E JULIAN ST HIST LUST** N/A Cortese

1/4-1/2 SAN JOSE, CA 95108 0.301 mi.

1590 ft. Site 4 of 6 in cluster T **HIST CORTESE CERS**

Relative: LUST REG 2: Lower Region:

2 Facility Id: Not reported Actual: Facility Status: 82 ft.

Case Closed Case Number: 07S1E08E06f How Discovered: Not reported Leak Cause: Not reported Leak Source: Not reported Date Leak Confirmed: Not reported

Oversight Program: LUST

Prelim. Site Assesment Wokplan Submitted: Not reported Preliminary Site Assesment Began: 5/12/1996 Pollution Characterization Began: Not reported Pollution Remediation Plan Submitted: Not reported Date Remediation Action Underway: Not reported Date Post Remedial Action Monitoring Began: Not reported

LUST SANTA CLARA:

Name: SAN JOSE TRANSIT MALL

Address: 50 E JULIAN AVE City, State, Zip: SAN JOSE, CA SANTA CLARA Region: SCVWD ID: 07S1E08E03F Date Closed: 01/15/1999 07S1E08E03F EDR Link ID:

Name: WAGON WORKS 50 E JULIAN Address: City,State,Zip: SAN JOSE, CA Region: SANTA CLARA SCVWD ID: 07S1E08E06F

Direction Distance

Elevation Site Database(s) EPA ID Number

WAGON WORKS (Continued)

S101309185

EDR ID Number

Date Closed: 01/15/1999 EDR Link ID: 07S1E08E06F

LUST:

Name: SAN JOSE TRANSIT MALL
Address: 50 E JULIAN AVE
City,State,Zip: SAN JOSE, CA 95112
Lead Agency: SANTA CLARA COUNTY LOP

Case Type: LUST Cleanup Site

Geo Track: http://geotracker.waterboards.ca.gov/profile_report.asp?global_id=T0608500473

 Global Id:
 T0608500473

 Latitude:
 37.3412978339638

 Longitude:
 -121.891872882843

 Status:
 Completed - Case Closed

Status Date: 01/15/1999
Case Worker: UST
RB Case Number: Not reported

Local Agency: SANTA CLARA COUNTY LOP

File Location: All Files are on GeoTracker or in the Local Agency Database

Local Case Number: Not reported

Potential Media Affect: Other Groundwater (uses other than drinking water)

Potential Contaminants of Concern: Gasoline Site History: Not reported

LUST:

Global Id: T0608500473

Contact Type: Regional Board Caseworker
Contact Name: Regional Water Board

Organization Name: SAN FRANCISCO BAY RWQCB (REGION 2)

Address: 1515 CLAY ST SUITE 1400

City: OAKLAND
Email: Not reported
Phone Number: Not reported

Global Id: T0608500473

Contact Type: Local Agency Caseworker
Contact Name: UST CASE WORKER
Organization Name: SANTA CLARA COUNTY LOP
Address: 1555 Berger Drive, Suite 300

City: SAN JOSE
Email: Not reported
Phone Number: 4089183400

LUST:

 Global Id:
 T0608500473

 Action Type:
 Other

 Date:
 03/30/1987

 Action:
 Leak Reported

Global Id: T0608500473
Action Type: ENFORCEMENT
Date: 01/15/1999

Action: Closure/No Further Action Letter

Global Id: T0608500473
Action Type: RESPONSE
Date: 01/15/1999

Direction Distance

EDR ID Number Elevation Site Database(s) **EPA ID Number**

WAGON WORKS (Continued)

S101309185

Action: Other Report / Document

T0608500473 Global Id: Action Type: **ENFORCEMENT** Date: 10/21/1996

Warning Letter - #26872 Action:

Global Id: T0608500473 Action Type: **ENFORCEMENT** Date: 06/13/1996 Staff Letter - #26870 Action:

Global Id: T0608500473 Action Type: **ENFORCEMENT** Date: 01/25/1994 Action: Staff Letter - #26867

Global Id: T0608500473 Action Type: **ENFORCEMENT** Date: 06/09/1990

Action: Notice of Responsibility - #39917

Global Id: T0608500473 Action Type: **ENFORCEMENT** Date: 05/13/1998 Staff Letter - #26873 Action:

Global Id: T0608500473 Action Type: REMEDIATION Date: 03/30/1987 Action: Excavation

Global Id: T0608500473 Action Type: **RESPONSE** 06/30/1998 Date:

Action: Monitoring Report - Quarterly

Global Id: T0608500473 **RESPONSE** Action Type: Date: 08/15/1996

Other Report / Document Action:

Global Id: T0608500473 **RESPONSE** Action Type: Date: 04/01/1994

Soil and Water Investigation Workplan Action:

LUST:

T0608500473 Global Id:

Open - Case Begin Date Status:

Status Date: 03/30/1987

Global Id: T0608500473

Open - Site Assessment Status:

08/12/1987 Status Date:

Global Id: T0608500473

Direction Distance

EDR ID Number Elevation Site Database(s) **EPA ID Number**

WAGON WORKS (Continued)

S101309185

Status: Open - Site Assessment

04/15/1992 Status Date:

Global Id: T0608500473

Status: Completed - Case Closed

01/15/1999 Status Date:

Name: WAGON WORKS Address: 50 E JULIAN ST SAN JOSE, CA 95108 City,State,Zip: SANTA CLARA COUNTY LOP Lead Agency:

Case Type: LUST Cleanup Site

Geo Track: http://geotracker.waterboards.ca.gov/profile_report.asp?global_id=T0608501571

T0608501571 Global Id: 37.3413746022698 Latitude: Longitude: -121.891765594482 Completed - Case Closed Status:

Status Date: 01/15/1999 Case Worker: UST

RB Case Number: Not reported

SANTA CLARA COUNTY LOP Local Agency:

File Location: All Files are on GeoTracker or in the Local Agency Database

Local Case Number: Not reported

Potential Media Affect: Soil

Potential Contaminants of Concern: Waste Oil / Motor / Hydraulic / Lubricating

Site History: Not reported

LUST:

Global Id: T0608501571

Contact Type: Regional Board Caseworker Contact Name: Regional Water Board

SAN FRANCISCO BAY RWQCB (REGION 2) Organization Name:

1515 CLAY ST SUITE 1400 Address:

City: **OAKLAND** Email: Not reported Phone Number: Not reported

Global Id: T0608501571

Local Agency Caseworker Contact Type: Contact Name: **UST CASE WORKER** Organization Name: SANTA CLARA COUNTY LOP Address: 1555 Berger Drive, Suite 300

City: SAN JOSE Email: Not reported Phone Number: 4089183400

LUST:

Global Id: T0608501571 Action Type: Other Date: 06/28/1995 Action: Leak Reported

Global Id: T0608501571 Action Type: **ENFORCEMENT** 01/15/1999 Date:

Action: Closure/No Further Action Letter

Direction Distance

Elevation Site Database(s) EPA ID Number

WAGON WORKS (Continued)

S101309185

EDR ID Number

 Global Id:
 T0608501571

 Action Type:
 ENFORCEMENT

 Date:
 08/26/1996

Action: Notice of Responsibility - #39871

 Global Id:
 T0608501571

 Action Type:
 RESPONSE

 Date:
 01/15/1999

Action: Other Report / Document

 Global Id:
 T0608501571

 Action Type:
 ENFORCEMENT

 Date:
 10/21/1996

 Action:
 Staff Letter - #26890

 Global Id:
 T0608501571

 Action Type:
 ENFORCEMENT

 Date:
 06/03/1997

 Action:
 Staff Letter - #26892

Global Id: T0608501571
Action Type: RESPONSE
Date: 11/24/1996

Action: Other Report / Document

 Global Id:
 T0608501571

 Action Type:
 RESPONSE

 Date:
 08/15/1997

Action: Soil and Water Investigation Workplan

LUST:

Global Id: T0608501571

Status: Open - Case Begin Date

Status Date: 06/28/1995

Global Id: T0608501571

Status: Open - Site Assessment

Status Date: 05/12/1996

Global Id: T0608501571

Status: Completed - Case Closed

Status Date: 01/15/1999

HIST LUST SANTA CLARA:

Name: Wagon Works
Address: 50 E Julian St
City: San Jose
Region: SANTA CLARA

Region Code:

SCVWD ID: 07S1E08E06 Oversite Agency: SCVWD

Date Listed: 1996-08-23 00:00:00 Closed Date: 1999-01-15 00:00:00

Direction Distance

EDR ID Number Elevation Site Database(s) **EPA ID Number**

WAGON WORKS (Continued)

S101309185

CORTESE:

WAGON WORKS Name: 50 E JULIAN ST Address: City,State,Zip: SAN JOSE, CA 95108

Region: CORTESE Envirostor Id: Not reported Global ID: T0608501571

Site/Facility Type: LUST CLEANUP SITE

Cleanup Status: **COMPLETED - CASE CLOSED**

Status Date: Not reported Site Code: Not reported Latitude: Not reported Not reported Longitude: Owner: Not reported Not reported Enf Type: Swat R: Not reported Flag: active Order No: Not reported Waste Discharge System No: Not reported Not reported Effective Date: Region 2: Not reported WID Id: Not reported Solid Waste Id No: Not reported Not reported Waste Management Uit Name: File Name: Active Open

HIST CORTESE:

WAGON WORKS edr_fname: edr_fadd1: 50 JULIAN City,State,Zip: SAN JOSE, CA Region: CORTESE Facility County Code: 43

Reg By: **LTNKA** 43-1617 Reg Id:

CERS:

Name: WAGON WORKS Address: 50 E JULIAN ST SAN JOSE, CA 95108 City,State,Zip:

Site ID: 242937 CERS ID: T0608501571

CERS Description: Leaking Underground Storage Tank Cleanup Site

Affiliation:

Affiliation Type Desc: Regional Board Caseworker

Entity Name: Regional Water Board - SAN FRANCISCO BAY RWQCB (REGION 2)

Entity Title: Not reported

Affiliation Address: 1515 CLAY ST SUITE 1400

Affiliation City: OAKLAND Affiliation State: CA

Affiliation Country: Not reported Affiliation Zip: Not reported Affiliation Phone: Not reported

Affiliation Type Desc: Local Agency Caseworker

Entity Name: UST CASE WORKER - SANTA CLARA COUNTY LOP

Direction Distance

Distance Elevation Site EDR ID Number

Database(s) EPA ID Number

WAGON WORKS (Continued)

S101309185

Entity Title: Not reported

Affiliation Address: 1555 Berger Drive, Suite 300

Affiliation City: SAN JOSE
Affiliation State: CA
Affiliation Country: Not reported
Affiliation Zip: Not reported
Affiliation Phone: 4089183400

Name: SAN JOSE TRANSIT MALL Address: 50 E JULIAN AVE City, State, Zip: SAN JOSE, CA 95112

Site ID: 201136 CERS ID: T0608500473

CERS Description: Leaking Underground Storage Tank Cleanup Site

Affiliation:

Affiliation Type Desc: Local Agency Caseworker

Entity Name: UST CASE WORKER - SANTA CLARA COUNTY LOP

Entity Title: Not reported

Affiliation Address: 1555 Berger Drive, Suite 300

Affiliation City: SAN JOSE Affiliation State: CA

Affiliation Country: Not reported Affiliation Zip: Not reported Affiliation Phone: 4089183400

Affiliation Type Desc: Regional Board Caseworker

Entity Name: Regional Water Board - SAN FRANCISCO BAY RWQCB (REGION 2)

Entity Title: Not reported

Affiliation Address: 1515 CLAY ST SUITE 1400

Affiliation City: OAKLAND
Affiliation State: CA

Affiliation Country: Not reported Affiliation Zip: Not reported Affiliation Phone: Not reported

SAN JOSE TRANSIT MALL

50 E JULIAN AVE

LUST S104541896
HIST LUST N/A

1/4-1/2 SAN JOSE, CA 95112

0.301 mi.

T120

ENE

1590 ft. Site 5 of 6 in cluster T

Relative: LUST REG 2: Lower Region:

Actual: Facility Id: Not reported
82 ft. Facility Status: Case Closed

Case Number: 07S1E08E03f
How Discovered: Not reported
Leak Cause: Not reported
Leak Source: Not reported
Date Leak Confirmed: Not reported
Oversight Program: LUST

Prelim. Site Assesment Wokplan Submitted: Not reported Preliminary Site Assesment Began: 8/12/1987 Pollution Characterization Began: 4/15/1992 Pollution Remediation Plan Submitted: Not reported

Cortese

Direction Distance

Elevation Site Database(s) EPA ID Number

SAN JOSE TRANSIT MALL (Continued)

S104541896

EDR ID Number

Date Remediation Action Underway: Not reported Date Post Remedial Action Monitoring Began: Not reported

HIST LUST SANTA CLARA:

Name: San Jose Transit Mall
Address: 50 E Julian Ave
City: San Jose
Region: SANTA CLARA
Region Code: 2
SCVWD ID: 07S1E08E03
Oversite Agency: SCVWD

Date Listed: 1988-01-01 00:00:00 Closed Date: 1999-01-15 00:00:00

CORTESE:

Name:SAN JOSE TRANSIT MALLAddress:50 E JULIAN AVECity,State,Zip:SAN JOSE, CA 95112

Region: CORTESE
Envirostor Id: Not reported
Global ID: T0608500473

Site/Facility Type: LUST CLEANUP SITE

Cleanup Status: COMPLETED - CASE CLOSED

Status Date: Not reported Site Code: Not reported Latitude: Not reported Longitude: Not reported Owner: Not reported Enf Type: Not reported Swat R: Not reported Flag: active Order No: Not reported Waste Discharge System No: Not reported

Effective Date:
Region 2:
WID Id:
Solid Waste Id No:
Waste Management Uit Name:
Not reported
Active Open

2

U.S. POSTAL SERVICE

ESE 101 N 1ST ST 1/4-1/2 SAN JOSE, CA 95113

0.305 mi.

U121

1610 ft. Site 1 of 3 in cluster U

Relative: LUST REG 2: Higher Region:

Actual: Facility Id: Not reported
88 ft. Facility Status: Case Closed
Case Number: 07S1E08M01

Case Number: 07S1E08M01f
How Discovered: Not reported
Leak Cause: Not reported
Leak Source: Not reported
Date Leak Confirmed: Not reported
Oversight Program: LUST

Prelim. Site Assesment Wokplan Submitted: Not reported

TC6316349.2s Page 223

S103881020

N/A

LUST HIST LUST

Cortese

CERS

Direction Distance

EDR ID Number Elevation Site Database(s) **EPA ID Number**

U.S. POSTAL SERVICE (Continued)

S103881020

Preliminary Site Assesment Began: 8/24/1989 Pollution Characterization Began: Not reported Pollution Remediation Plan Submitted: Not reported Date Remediation Action Underway: Not reported Date Post Remedial Action Monitoring Began: Not reported

LUST SANTA CLARA:

U.S. POSTAL SERVICE Name:

Address: 101 N 1ST ST City,State,Zip: SAN JOSE, CA Region: SANTA CLARA SCVWD ID: 07S1E08M01F 10/02/1996 Date Closed: EDR Link ID: 07S1E08M01F

LUST:

U.S. POSTAL SERVICE Name:

Address: 101 N 1ST ST

City,State,Zip: SAN JOSE, CA 95113

Lead Agency: SANTA CLARA COUNTY LOP

Case Type: **LUST Cleanup Site**

Geo Track: http://geotracker.waterboards.ca.gov/profile_report.asp?global_id=T0608501544

T0608501544 Global Id: 37.3378175883419 Latitude: Longitude: -121.892151832581

Status: Completed - Case Closed

Status Date: 10/02/1996 Case Worker: UST RB Case Number: Not reported

Local Agency: SANTA CLARA COUNTY LOP

File Location: All Files are on GeoTracker or in the Local Agency Database

Local Case Number: Not reported Potential Media Affect: Soil Potential Contaminants of Concern: Diesel Site History: Not reported

LUST:

Global Id: T0608501544

Contact Type: Regional Board Caseworker Contact Name: Regional Water Board

Organization Name: SAN FRANCISCO BAY RWQCB (REGION 2)

Address: 1515 CLAY ST SUITE 1400

City: **OAKLAND** Email: Not reported Phone Number: Not reported

Global Id: T0608501544

Contact Type: Local Agency Caseworker **UST CASE WORKER** Contact Name: SANTA CLARA COUNTY LOP Organization Name: Address: 1555 Berger Drive, Suite 300

City: SAN JOSE Not reported Email: Phone Number: 4089183400

LUST:

Direction Distance

Elevation Site Database(s) EPA ID Number

U.S. POSTAL SERVICE (Continued)

S103881020

EDR ID Number

 Global Id:
 T0608501544

 Action Type:
 Other

 Date:
 01/26/1990

 Action:
 Leak Reported

 Global Id:
 T0608501544

 Action Type:
 RESPONSE

 Date:
 10/02/1996

Action: Other Report / Document

 Global Id:
 T0608501544

 Action Type:
 ENFORCEMENT

 Date:
 11/16/1995

Action: Notice of Responsibility - #39885

Global Id: T0608501544
Action Type: ENFORCEMENT
Date: 10/02/1996

Action: Closure/No Further Action Letter

LUST:

Global Id: T0608501544

Status: Open - Case Begin Date

Status Date: 08/24/1989

Global Id: T0608501544

Status: Open - Site Assessment

Status Date: 08/24/1989

Global Id: T0608501544

Status: Completed - Case Closed

Status Date: 10/02/1996

HIST LUST SANTA CLARA:

Name: U.S. Postal Service
Address: 101 N 1st St
City: San Jose
Region: SANTA CLARA

Region Code: 2

SCVWD ID: 07S1E08M01 Oversite Agency: SCVWD

Date Listed: 1991-01-01 00:00:00 Closed Date: 1996-10-02 00:00:00

CORTESE:

Name: U.S. POSTAL SERVICE Address: 101 N 1ST ST

City,State,Zip: SAN JOSE, CA 95113

Region: CORTESE
Envirostor Id: Not reported
Global ID: T0608501544

Site/Facility Type: LUST CLEANUP SITE

Cleanup Status: COMPLETED - CASE CLOSED

Status Date: Not reported Site Code: Not reported

Direction Distance

Distance Elevation Site EDR ID Number

EDR ID Number

EPA ID Number

U.S. POSTAL SERVICE (Continued)

S103881020

Latitude: Not reported Not reported Longitude: Owner: Not reported Enf Type: Not reported Swat R: Not reported Flag: active Order No: Not reported Not reported Waste Discharge System No: Effective Date: Not reported Region 2: Not reported WID Id: Not reported Solid Waste Id No: Not reported Waste Management Uit Name: Not reported File Name: Active Open

CERS:

Name: U.S. POSTAL SERVICE

Address: 101 N 1ST ST City,State,Zip: SAN JOSE, CA 95113

Site ID: 237400 CERS ID: T0608501544

CERS Description: Leaking Underground Storage Tank Cleanup Site

Affiliation:

Affiliation Type Desc: Regional Board Caseworker

Entity Name: Regional Water Board - SAN FRANCISCO BAY RWQCB (REGION 2)

Entity Title: Not reported

Affiliation Address: 1515 CLAY ST SUITE 1400

Affiliation City: OAKLAND
Affiliation State: CA

Affiliation Country: Not reported Affiliation Zip: Not reported Affiliation Phone: Not reported

Affiliation Type Desc: Local Agency Caseworker

Entity Name: UST CASE WORKER - SANTA CLARA COUNTY LOP

Entity Title: Not reported

Affiliation Address: 1555 Berger Drive, Suite 300

Affiliation City: SAN JOSE Affiliation State: CA

Affiliation Country: Not reported Affiliation Zip: Not reported Affiliation Phone: 4089183400

T122 JF & C INVESTMENTS HIST CORTESE \$102431916

ENE 324 2ND

1/4-1/2 SAN JOSE, CA 95112

0.306 mi.

1615 ft. Site 6 of 6 in cluster T

Relative: HIST CORTESE:

Higher edr_fname: JF & C INVESTMENTS

Actual: edr_fadd1: 324 2ND

83 ft. City,State,Zip: SAN JOSE, CA 95112

Region: CORTESE Facility County Code: 43 Reg By: LTNKA N/A

Direction Distance

EDR ID Number Elevation Site Database(s) **EPA ID Number**

JF & C INVESTMENTS (Continued)

S102431916

Reg Id: 43-0748

V123 **MR AIR SWEEPERS** RCRA-SQG 1000455752 WNW **483 COLEMAN AVE** LUST CAD982494650

1/4-1/2 **CPS-SLIC** SAN JOSE, CA 95110

0.307 mi. **HIST LUST** 1619 ft. Site 1 of 2 in cluster V **SWEEPS UST**

DEED Relative: **FINDS** Lower **ECHO** Actual: Cortese 78 ft. **HAZNET**

> **HIST CORTESE CERS HWTS**

RCRA-SQG:

Date Form Received by Agency: 1990-08-02 00:00:00.0

Handler Name: MR AIR SWEEPERS

483 COLEMAN AVE Handler Address: Handler City, State, Zip: SAN JOSE, CA 95110 EPA ID: CAD982494650

Contact Name: **ENVIRONMENTAL MANAGER** 483 COLEMAN AVE Contact Address:

Contact City, State, Zip: SAN JOSE, CA 95110 Contact Telephone: 408-275-1246 Contact Fax: Not reported Contact Email: Not reported Contact Title: Not reported

EPA Region: 09 Land Type: Other

Federal Waste Generator Description: **Small Quantity Generator**

Not reported Non-Notifier: Biennial Report Cycle: Not reported Accessibility: Not reported Handler Activities Active Site Indicator:

State District Owner: CA State District: 2

P O BOX 6312 Mailing Address: Mailing City, State, Zip: SAN JOSE, CA 95150 Owner Name: LARRY DYCK

Owner Type: Private

Operator Name: **NOT REQUIRED**

Operator Type: Private Short-Term Generator Activity: No Importer Activity: No Mixed Waste Generator: No Transporter Activity: No Transfer Facility Activity: No Recycler Activity with Storage: No Small Quantity On-Site Burner Exemption: No Smelting Melting and Refining Furnace Exemption: No **Underground Injection Control:** Nο Off-Site Waste Receipt: No Universal Waste Indicator: No Universal Waste Destination Facility: No

Federal Universal Waste: No Active Site Fed-Reg Treatment Storage and Disposal Facility: Not reported Map ID MAP FINDINGS
Direction

Distance
Elevation Site Database(s)

MR AIR SWEEPERS (Continued)

1000455752

EDR ID Number

EPA ID Number

Active Site Converter Treatment storage and Disposal Facility: Not reported Active Site State-Reg Treatment Storage and Disposal Facility: Not reported

Active Site State-Reg Handler:

Federal Facility Indicator: Not reported

Hazardous Secondary Material Indicator: NN

Sub-Part K Indicator: Not reported

Commercial TSD Indicator: No

Treatment Storage and Disposal Type: Not reported 2018 GPRA Permit Baseline: Not on the Baseline 2018 GPRA Renewals Baseline: Not on the Baseline Permit Renewals Workload Universe: Not reported Permit Workload Universe: Not reported Permit Progress Universe: Not reported Post-Closure Workload Universe: Not reported Closure Workload Universe: Not reported

202 GPRA Corrective Action Baseline:

Corrective Action Workload Universe:

No Subject to Corrective Action Universe:

No Non-TSDFs Where RCRA CA has Been Imposed Universe:

TSDFs Potentially Subject to CA Under 3004 (u)/(v) Universe:

No TSDFs Only Subject to CA under Discretionary Auth Universe:

No

Corrective Action Priority Ranking: No NCAPS ranking

Environmental Control Indicator:

Institutional Control Indicator:

No
Human Exposure Controls Indicator:

N/A
Groundwater Controls Indicator:

N/A

Operating TSDF Universe:

Full Enforcement Universe:

Not reported
Not reported

Significant Non-Complier Universe: No Unaddressed Significant Non-Complier Universe: No Addressed Significant Non-Complier Universe: No Significant Non-Complier With a Compliance Schedule Universe: No

Financial Assurance Required: Not reported

Handler Date of Last Change: 2002-06-27 03:34:31.0

Recognized Trader-Importer:

Recognized Trader-Exporter:

No
Importer of Spent Lead Acid Batteries:

No
Exporter of Spent Lead Acid Batteries:

No

Recycler Activity Without Storage:

Manifest Broker:

Sub-Part P Indicator:

Not reported

Not reported

Not reported

Handler - Owner Operator:

Owner/Operator Indicator: Operator
Owner/Operator Name: NOT REQUIRED

Legal Status:PrivateDate Became Current:Not reportedDate Ended Current:Not reportedOwner/Operator Address:NOT REQUIRED

Owner/Operator City,State,Zip: NOT REQUIRED, ME 99999

Owner/Operator Telephone: 415-555-1212
Owner/Operator Telephone Ext: Not reported
Owner/Operator Fax: Not reported
Owner/Operator Email: Not reported

Owner/Operator Indicator: Owner

Direction Distance Elevation

nce EDR ID Number ation Site Database(s) EPA ID Number

MR AIR SWEEPERS (Continued)

1000455752

Owner/Operator Name:

LARRY DYCK

Legal Status:

Private

Date Became Current:

Date Ended Current:

Owner/Operator Address:

LARRY DYCK

Private

Not reported

Not reported

NOT REQUIRED

Owner/Operator City, State, Zip: NOT REQUIRED, ME 99999

Owner/Operator Telephone: 415-555-1212
Owner/Operator Telephone Ext: Not reported
Owner/Operator Fax: Not reported
Owner/Operator Email: Not reported

Historic Generators:

Receive Date: 1990-08-02 00:00:00.0

Handler Name: MR AIR SWEEPERS

Federal Waste Generator Description: Small Quantity Generator

State District Owner:

CA
Large Quantity Handler of Universal Waste:

No
Recognized Trader Importer:

No
Recognized Trader Exporter:

No
Spent Lead Acid Battery Importer:

No
Spent Lead Acid Battery Exporter:

No
Current Record:

CA
No
No
No
No
No
No
Recognized Trader Exporter:

No
Spent Lead Acid Battery Exporter:

No
Current Record:

Non Storage Recycler Activity: Not reported Electronic Manifest Broker: Not reported

List of NAICS Codes and Descriptions:

NAICS Codes: No NAICS Codes Found

Facility Has Received Notices of Violations:

Violations: No Violations Found

Evaluation Action Summary:

Evaluations: No Evaluations Found

LUST REG 2:

Region: 2

Facility Id: Not reported Facility Status: Case Closed Case Number: 07S1E07D04f How Discovered: Not reported Not reported Leak Cause: Leak Source: Not reported Date Leak Confirmed: Not reported Oversight Program: LUST

Prelim. Site Assesment Wokplan Submitted:
Preliminary Site Assesment Began:
Pollution Characterization Began:
Pollution Remediation Plan Submitted:
Not reported
Not reported
Not reported
Not reported
Not reported

Date Post Remedial Action Monitoring Began: Not reported

LUST SANTA CLARA:

Name: SOUTHERN PACIFIC CO.

Direction Distance

Elevation Site Database(s) EPA ID Number

MR AIR SWEEPERS (Continued)

1000455752

EDR ID Number

Address: 483 COLEMAN AVE
City,State,Zip: SAN JOSE, CA
Region: SANTA CLARA
SCVWD ID: 07S1E07D04F
Date Closed: 10/31/1995
EDR Link ID: 07S1E07D04F

LUST:

Name:SOUTHERN PACIFIC CO.Address:483 COLEMAN AVECity,State,Zip:SAN JOSE, CA 95126

Lead Agency: SANTA CLARA COUNTY LOP

Case Type: LUST Cleanup Site

Geo Track: http://geotracker.waterboards.ca.gov/profile_report.asp?global_id=T0608501012

Global Id: T0608501012
Latitude: 37.340819
Longitude: -121.90312

Status: Completed - Case Closed

Status Date: 10/31/1995
Case Worker: UST
RB Case Number: Not reported

Local Agency: SANTA CLARA COUNTY LOP

File Location: All Files are on GeoTracker or in the Local Agency Database

Local Case Number: Not reported

Potential Media Affect: Soil

Potential Contaminants of Concern: Waste Oil / Motor / Hydraulic / Lubricating

Site History: Not reported

LUST:

Global Id: T0608501012

Contact Type: Regional Board Caseworker Contact Name: Regional Water Board

Organization Name: SAN FRANCISCO BAY RWQCB (REGION 2)

Address: 1515 CLAY ST SUITE 1400

City: OAKLAND
Email: Not reported
Phone Number: Not reported

Global Id: T0608501012

Contact Type: Local Agency Caseworker
Contact Name: UST CASE WORKER
Organization Name: SANTA CLARA COUNTY LOP
Address: 1555 Berger Drive, Suite 300

City: SAN JOSE
Email: Not reported
Phone Number: 4089183400

LUST:

 Global Id:
 T0608501012

 Action Type:
 ENFORCEMENT

 Date:
 10/31/1995

Action: Closure/No Further Action Letter

 Global Id:
 T0608501012

 Action Type:
 RESPONSE

 Date:
 09/25/1990

Action: Other Report / Document

Direction Distance

Elevation Site Database(s) **EPA ID Number**

MR AIR SWEEPERS (Continued)

1000455752

EDR ID Number

Global Id: T0608501012 Action Type: Other 01/01/1990 Date: Leak Reported Action:

LUST:

Global Id: T0608501012

Status: Open - Case Begin Date

Status Date: 01/01/1990

Global Id: T0608501012

Status: Completed - Case Closed

10/31/1995 Status Date:

CPS-SLIC:

COLLEGE PARK YARD - UP Name: Address: 483 COLEMAN AVE SAN JOSE, CA 95110-2007 City,State,Zip:

Region: STATE

Open - Verification Monitoring Facility Status:

Status Date: 01/01/2014 Global Id: SL18381801

SAN FRANCISCO BAY RWQCB (REGION 2) Lead Agency:

Lead Agency Case Number: Not reported Latitude: 37.3384147007674 Longitude: -121.907644271851 Case Type: Cleanup Program Site

Case Worker: **RWP** Local Agency: Not reported RB Case Number: 43S0936 File Location: Regional Board

Potential Media Affected: Other Groundwater (uses other than drinking water), Soil

Potential Contaminants of Concern: Diesel, * Petroleum, Lead

Site includes two properties: - Former Lenzen Yard: 13 acres with PHC Site History:

plume within the property boundary. - College Park Yard - Parcel 2: 8 acres with no groundwater impact. Contaminated soil from use as an old railyard now being redeveloped for a variety of uses including residential and a Caltrain (JPB) maintenance center. Extraction-well maintenance of an open excavation removed thousands of gallons of groundwater heavily contaminated with petroleum hydrocarbons (PHCs). GAC treatment of the PHC-contaminated water removed hundreds of

pounds of PHCs from the subsurface.

Click here to access the California GeoTracker records for this facility:

HIST LUST SANTA CLARA:

Southern Pacific Co. Name: Address: 483 Coleman Ave City: San Jose Region: SANTA CLARA

Region Code: 2

SCVWD ID: 07S1E07D04 Oversite Agency: SCVWD

Date Listed: 1991-01-01 00:00:00 Closed Date: 1995-10-31 00:00:00

Direction Distance Elevation

tion Site Database(s) EPA ID Number

MR AIR SWEEPERS (Continued)

1000455752

EDR ID Number

SWEEPS UST:

Name: MASCO SWEEPERS Address: 483 COLEMAN AVE

City: SAN JOSE Status: Not reported 401794 Comp Number: Number: Not reported Board Of Equalization: Not reported Referral Date: Not reported Action Date: Not reported Created Date: Not reported Not reported Owner Tank Id:

SWRCB Tank Id: 43-060-401794-000001

Tank Status:

Capacity:

Active Date:

Tank Use:

STG:

WASTE

Content:

Not reported

OIL

WASTE

Not reported

Number Of Tanks: 2

Name: MASCO SWEEPERS Address: 483 COLEMAN AVE

SAN JOSE City: Status: Not reported Comp Number: 401794 Number: Not reported Board Of Equalization: Not reported Referral Date: Not reported Not reported Action Date: Created Date: Not reported Owner Tank Id: Not reported

SWRCB Tank ld: 43-060-401794-000002

Tank Status: Not reported

Capacity: 75

Active Date: Not reported Tank Use: OIL STG: WASTE Content: Not reported Number Of Tanks: Not reported

DEED:

Name: COLLEGE PARK YARD - UP

Address: 483 COLEMAN AVE
City,State,Zip: SAN JOSE, CA
Envirostor ID: SL18381801
Area: Not reported
Sub Area: Not reported

Site Type: SLIC

Status: OPEN - VERIFICATION MONITORING

Agency: SWRCB
Covenant Uploaded: Y
Deed Date(s): 07/30/2007

File Name: Geotracker Land Use/Deed Restrictions

Direction Distance

EDR ID Number Elevation Site Database(s) **EPA ID Number**

MR AIR SWEEPERS (Continued)

1000455752

FINDS:

110002830937 Registry ID:

Click Here:

Environmental Interest/Information System:

RCRAInfo is a national information system that supports the Resource Conservation and Recovery Act (RCRA) program through the tracking of events and activities related to facilities that generate, transport, and treat, store, or dispose of hazardous waste. RCRAInfo allows RCRA program staff to track the notification, permit, compliance, and corrective action activities required under RCRA.

Click this hyperlink while viewing on your computer to access additional FINDS: detail in the EDR Site Report.

ECHO:

1000455752 Envid: Registry ID: 110002830937

DFR URL: http://echo.epa.gov/detailed-facility-report?fid=110002830937

MR AIR SWEEPERS Name: 483 COLEMAN AVE Address: City, State, Zip: SAN JOSE, CA 95110

CORTESE:

SOUTHERN PACIFIC CO. Name: Address: 483 COLEMAN AVE City,State,Zip: SAN JOSE, CA 95126

Region: **CORTESE** Envirostor Id: Not reported Global ID: T0608501012

Site/Facility Type: LUST CLEANUP SITE

Cleanup Status: **COMPLETED - CASE CLOSED**

Status Date: Not reported Site Code: Not reported Latitude: Not reported Not reported Longitude: Owner: Not reported Enf Type: Not reported Swat R: Not reported Flag: active Order No: Not reported Waste Discharge System No: Not reported Not reported Effective Date: Region 2: Not reported WID Id: Not reported Solid Waste Id No: Not reported Waste Management Uit Name: Not reported File Name: Active Open

HAZNET:

Name: MR AIR SWEEPERS 483 COLEMAN AVE Address:

Address 2: Not reported

SAN JOSE, CA 951100000 City,State,Zip:

Contact: NOT REQUIRED Telephone: 4155551212

Direction Distance

Elevation Site Database(s) EPA ID Number

MR AIR SWEEPERS (Continued)

1000455752

EDR ID Number

Mailing Name: Not reported Mailing Address: PO BOX 5993

Year: 2001

 Gepaid:
 CAD982494650

 TSD EPA ID:
 CA0000084517

CA Waste Code: 134 - Aqueous solution with total organic residues less than 10

percent

Disposal Method: H01 - Transfer Station

Tons: 0.42

Year: 2000

 Gepaid:
 CAD982494650

 TSD EPA ID:
 CA0000084517

CA Waste Code: 134 - Aqueous solution with total organic residues less than 10

percent

Disposal Method: H01 - Transfer Station

Tons: 0.084

Year: 1996

 Gepaid:
 CAD982494650

 TSD EPA ID:
 CAD009452657

CA Waste Code: 214 - Unspecified solvent mixture

Disposal Method: R01 - Recycler Tons: 0.1296

Year: 1995

 Gepaid:
 CAD982494650

 TSD EPA ID:
 CAD009452657

CA Waste Code: 214 - Unspecified solvent mixture

Disposal Method: R01 - Recycler Tons: 0.1584

Year: 1994

 Gepaid:
 CAD982494650

 TSD EPA ID:
 CAD009452657

CA Waste Code: 214 - Unspecified solvent mixture

Disposal Method: R01 - Recycler

Tons: 0.7668

Year: 1993

 Gepaid:
 CAD982494650

 TSD EPA ID:
 CAD009452657

CA Waste Code: 214 - Unspecified solvent mixture

Disposal Method:

Tons: 0.198

Year: 1993

 Gepaid:
 CAD982494650

 TSD EPA ID:
 CAD009452657

CA Waste Code: 214 - Unspecified solvent mixture

Disposal Method: R01 - Recycler Tons: 0.5292

Year: 1992

 Gepaid:
 CAD982494650

 TSD EPA ID:
 CAD009452657

Direction Distance

EDR ID Number Elevation Site Database(s) **EPA ID Number**

MR AIR SWEEPERS (Continued)

1000455752

CA Waste Code: 214 - Unspecified solvent mixture

Disposal Method: R01 - Recycler

Tons: 0.3169

Year: 1991

CAD982494650 Gepaid: TSD EPA ID: CAD009452657

CA Waste Code: 212 - Oxygenated solvents (acetone, butanol, ethyl acetate, etc.)

Disposal Method: R01 - Recycler

Tons: 0.1042

Year: 1991

Gepaid: CAD982494650 TSD EPA ID: CAD009452657

CA Waste Code: 214 - Unspecified solvent mixture

Disposal Method: R01 - Recycler

Tons: 0.3335

> Click this hyperlink while viewing on your computer to access 2 additional CA HAZNET: record(s) in the EDR Site Report.

Additional Info:

Year: 2001

Gen EPA ID: CAD982494650

Shipment Date: 20011025

Creation Date: 1/16/2002 0:00:00 Receipt Date: 20011030 Manifest ID: 21402356 Trans EPA ID: SCR000075150 Trans Name: Not reported Trans 2 EPA ID: Not reported Trans 2 Name: Not reported TSDF EPA ID: CA0000084517 Trans Name: Not reported TSDF Alt EPA ID: Not reported TSDF Alt Name: Not reported

Waste Code Description: 134 - Aqueous solution with <10% total organic residues

D039 RCRA Code:

Meth Code: H01 - Transfer Station

Quantity Tons: 0.084 Waste Quantity: 20 Quantity Unit: G

Additional Code 1: Not reported Additional Code 2: Not reported Additional Code 3: Not reported Additional Code 4: Not reported Additional Code 5: Not reported

Shipment Date: 20010815 Creation Date: 10/3/2001 0:00:00 Receipt Date: 20010817 Manifest ID: 21111973 Trans EPA ID: SCR000075150 Trans Name: Not reported Trans 2 EPA ID: Not reported

Direction Distance

EDR ID Number Elevation Site Database(s) **EPA ID Number**

MR AIR SWEEPERS (Continued)

1000455752

Trans 2 Name: Not reported CA0000084517 TSDF EPA ID: Not reported Trans Name: TSDF Alt EPA ID: CA0000084517 TSDF Alt Name: Not reported

Waste Code Description: 134 - Aqueous solution with <10% total organic residues

RCRA Code: D039

Meth Code: H01 - Transfer Station

Quantity Tons: 0.084 Waste Quantity: 20 **Quantity Unit:** G

Additional Code 1: Not reported Additional Code 2: Not reported Additional Code 3: Not reported Additional Code 4: Not reported Additional Code 5: Not reported

Shipment Date: 20010612

Creation Date: 8/29/2001 0:00:00

Receipt Date: 20010614 Manifest ID: 20645762 Trans EPA ID: SCR000075150 Trans Name: Not reported Trans 2 EPA ID: Not reported Trans 2 Name: Not reported TSDF EPA ID: CA0000084517 Trans Name: Not reported TSDF Alt EPA ID: CA0000084517 TSDF Alt Name: Not reported

134 - Aqueous solution with <10% total organic residues Waste Code Description:

RCRA Code: D039

Meth Code: H01 - Transfer Station

Quantity Tons: 0.084 Waste Quantity: 20 **Quantity Unit:** G

Additional Code 1: Not reported Additional Code 2: Not reported Additional Code 3: Not reported Additional Code 4: Not reported Additional Code 5: Not reported

Shipment Date: 20010409

Creation Date: 6/20/2001 0:00:00

Receipt Date: 20010411 Manifest ID: 20629421 SCR000075150 Trans EPA ID: Trans Name: Not reported Trans 2 EPA ID: Not reported Trans 2 Name: Not reported TSDF EPA ID: CA0000084517 Trans Name: Not reported TSDF Alt EPA ID: CA0000084517 TSDF Alt Name: Not reported

134 - Aqueous solution with <10% total organic residues Waste Code Description:

RCRA Code: D039

Meth Code: H01 - Transfer Station

Quantity Tons: 0.084

Direction Distance

EDR ID Number Elevation Site Database(s) **EPA ID Number**

MR AIR SWEEPERS (Continued)

1000455752

Waste Quantity: 20 Quantity Unit: G

Additional Code 1: Not reported Additional Code 2: Not reported Additional Code 3: Not reported Additional Code 4: Not reported Additional Code 5: Not reported

Shipment Date: 20010130 Creation Date: 4/9/2001 0:00:00 20010202 Receipt Date: Manifest ID: 20365702 Trans EPA ID: SCR000075150 Trans Name: Not reported SCR000074591 Trans 2 EPA ID: Trans 2 Name: Not reported TSDF EPA ID: CA0000084517 Trans Name: Not reported TSDF Alt EPA ID: Not reported TSDF Alt Name: Not reported

Waste Code Description: 134 - Aqueous solution with <10% total organic residues

RCRA Code: D039

Meth Code: H01 - Transfer Station

Quantity Tons: 0.084 Waste Quantity: 20 Quantity Unit: G

Additional Code 1: Not reported Additional Code 2: Not reported Additional Code 3: Not reported Additional Code 4: Not reported Additional Code 5: Not reported

Additional Info:

1996 Year:

Gen EPA ID: CAD982494650

Shipment Date: 19960229

Creation Date: 10/16/1996 0:00:00

Receipt Date: 19960325 Manifest ID: 95921632 Trans EPA ID: CAD008252405 Trans Name: Not reported Trans 2 EPA ID: Not reported Trans 2 Name: Not reported TSDF EPA ID: CAD009452657 Trans Name: Not reported TSDF Alt EPA ID: Not reported TSDF Alt Name: Not reported

214 - Unspecified solvent mixture Waste Code Description:

RCRA Code: D001 Meth Code: R01 - Recycler **Quantity Tons:** 0.0504 Waste Quantity: 14 Quantity Unit: G

Additional Code 1: Not reported Additional Code 2: Not reported Additional Code 3: Not reported

Direction Distance

EDR ID Number Elevation Site Database(s) **EPA ID Number**

MR AIR SWEEPERS (Continued)

1000455752

Additional Code 4: Not reported Additional Code 5: Not reported

Shipment Date: 19960117

Creation Date: 10/9/1996 0:00:00 Receipt Date: 19960118 Manifest ID: 95478483 CAD008252405 Trans EPA ID: Trans Name: Not reported Trans 2 EPA ID: Not reported Trans 2 Name: Not reported TSDF EPA ID: CAD009452657 Trans Name: Not reported TSDF Alt EPA ID: CAD009452657 TSDF Alt Name: Not reported

214 - Unspecified solvent mixture Waste Code Description:

D001 RCRA Code:

R01 - Recycler Meth Code: Quantity Tons: 0.0792 22 Waste Quantity: Quantity Unit: G

Additional Code 1: Not reported Additional Code 2: Not reported Additional Code 3: Not reported Not reported Additional Code 4: Additional Code 5: Not reported

Additional Info:

Year: 1994

Gen EPA ID: CAD982494650

Shipment Date: 19941122

Creation Date: 3/28/1996 0:00:00

Receipt Date: 19941123 Manifest ID: 93350538 Trans EPA ID: CAD008252405 Trans Name: Not reported Trans 2 EPA ID: Not reported Trans 2 Name: Not reported TSDF EPA ID: CAD009452657 Not reported Trans Name: TSDF Alt EPA ID: CAD009452657 TSDF Alt Name: Not reported

214 - Unspecified solvent mixture Waste Code Description:

RCRA Code: D001 R01 - Recycler Meth Code: Quantity Tons: 0.1008

28 Waste Quantity: Quantity Unit: G

Additional Code 1: Not reported Additional Code 2: Not reported Additional Code 3: Not reported Additional Code 4: Not reported Additional Code 5: Not reported

Shipment Date: 19941010

Creation Date: 3/26/1996 0:00:00

Direction Distance Elevation

evation Site Database(s) EPA ID Number

MR AIR SWEEPERS (Continued)

1000455752

EDR ID Number

Receipt Date: 19941011 93347306 Manifest ID: Trans EPA ID: CAD008252405 Trans Name: Not reported Trans 2 EPA ID: Not reported Not reported Trans 2 Name: TSDF EPA ID: CAD009452657 Trans Name: Not reported TSDF Alt EPA ID: CAD009452657 TSDF Alt Name: Not reported

Waste Code Description: 214 - Unspecified solvent mixture

RCRA Code:

Meth Code:

Quantity Tons:

Waste Quantity:

Quantity Unit:

Not reported

R01 - Recycler

0.1152

32

Quantity Unit:

G

Additional Code 1: Not reported
Additional Code 2: Not reported
Additional Code 3: Not reported
Additional Code 4: Not reported
Additional Code 5: Not reported

Shipment Date: 19940802

Creation Date: 3/26/1996 0:00:00 Receipt Date: 19940805 Manifest ID: 93344840 Trans EPA ID: CAD008252405 Trans Name: Not reported Trans 2 EPA ID: Not reported Trans 2 Name: Not reported TSDF EPA ID: CAD009452657 Trans Name: Not reported TSDF Alt EPA ID: CAD009452657

Waste Code Description: 214 - Unspecified solvent mixture

Not reported

RCRA Code: Not reported
Meth Code: R01 - Recycler
Quantity Tons: 0.1368
Waste Quantity: 38

TSDF Alt Name:

Quantity Unit:

Additional Code 1:

Additional Code 2:

Additional Code 3:

Additional Code 4:

Additional Code 4:

Additional Code 5:

Not reported

Not reported

Not reported

Shipment Date: 19940519

 Creation Date:
 3/25/1996 0:00:00

 Receipt Date:
 19940523

Manifest ID: 93340829 CAD008252405 Trans EPA ID: Trans Name: Not reported Trans 2 EPA ID: Not reported Trans 2 Name: Not reported TSDF EPA ID: CAD009452657 Not reported Trans Name: TSDF Alt EPA ID: CAD009452657

Direction Distance Elevation

Site Database(s) **EPA ID Number**

MR AIR SWEEPERS (Continued)

1000455752

EDR ID Number

TSDF Alt Name: Not reported

214 - Unspecified solvent mixture Waste Code Description:

RCRA Code: D001

Meth Code: R01 - Recycler

Quantity Tons: 0.18 Waste Quantity: 50 Quantity Unit: G

Additional Code 1: Not reported Additional Code 2: Not reported Additional Code 3: Not reported Additional Code 4: Not reported Additional Code 5: Not reported

Shipment Date: 19940311

Creation Date: 3/25/1996 0:00:00

Receipt Date: 19940315 Manifest ID: 93351736 CAD008252405 Trans EPA ID: Trans Name: Not reported Trans 2 EPA ID: Not reported Trans 2 Name: Not reported TSDF EPA ID: CAD009452657 Trans Name: Not reported TSDF Alt EPA ID: CAD009452657 TSDF Alt Name: Not reported

214 - Unspecified solvent mixture Waste Code Description:

G

RCRA Code: Not reported Meth Code: R01 - Recycler 0.1296 Quantity Tons: Waste Quantity: 36

Quantity Unit: Additional Code 1: Not reported Additional Code 2: Not reported Additional Code 3: Not reported Not reported Additional Code 4: Additional Code 5: Not reported

Shipment Date: 19940204

9/15/1995 0:00:00 Creation Date:

Receipt Date: 19940209 Manifest ID: 92606141 Trans EPA ID: CAD008252405 Trans Name: Not reported Trans 2 EPA ID: Not reported Not reported Trans 2 Name: TSDF EPA ID: CAD009452657 Trans Name: Not reported CAD009452657 TSDF Alt EPA ID: TSDF Alt Name: Not reported

214 - Unspecified solvent mixture Waste Code Description:

RCRA Code: Not reported Meth Code: R01 - Recycler 0.1044

Quantity Tons: Waste Quantity: 29 Quantity Unit:

Additional Code 1: Not reported Additional Code 2: Not reported

Direction Distance

EDR ID Number Elevation Site Database(s) **EPA ID Number**

MR AIR SWEEPERS (Continued)

1000455752

Additional Code 3: Not reported Not reported Additional Code 4: Additional Code 5: Not reported

Additional Info:

TSDF Alt Name:

1993 Year:

Gen EPA ID: CAD982494650

Shipment Date: 19931216 Creation Date: 9/13/1995 0:00:00 Receipt Date: Not reported Manifest ID: 92605457 Trans EPA ID: CAD008252405 Trans Name: Not reported Trans 2 EPA ID: Not reported Trans 2 Name: Not reported TSDF EPA ID: CAD009452657 Trans Name: Not reported TSDF Alt EPA ID: Not reported

214 - Unspecified solvent mixture Waste Code Description:

Not reported

RCRA Code: Not reported Meth Code: - Not reported 0.108 Quantity Tons: Waste Quantity: 30 Quantity Unit: G

Additional Code 1: Not reported Additional Code 2: Not reported Additional Code 3: Not reported Additional Code 4: Not reported Additional Code 5: Not reported

Shipment Date: 19931027

Creation Date: 9/12/1995 0:00:00 Receipt Date: Not reported Manifest ID: 92602461 Trans EPA ID: CAD008252405 Trans Name: Not reported Not reported Trans 2 EPA ID: Trans 2 Name: Not reported TSDF EPA ID: CAD009452657 Trans Name: Not reported TSDF Alt EPA ID: Not reported TSDF Alt Name: Not reported

Waste Code Description: 214 - Unspecified solvent mixture

RCRA Code: Not reported Meth Code: - Not reported

0.09 Quantity Tons: Waste Quantity: 25 Quantity Unit: G

Additional Code 1: Not reported Additional Code 2: Not reported Additional Code 3: Not reported Additional Code 4: Not reported Additional Code 5: Not reported

19930922 Shipment Date:

Direction Distance Elevation

vation Site Database(s) EPA ID Number

MR AIR SWEEPERS (Continued)

1000455752

EDR ID Number

Creation Date: 9/12/1995 0:00:00 19930922 Receipt Date: Manifest ID: 92602099 Trans EPA ID: CAD008252405 Trans Name: Not reported Trans 2 EPA ID: Not reported Not reported Trans 2 Name: TSDF EPA ID: CAD009452657 Trans Name: Not reported TSDF Alt EPA ID: CAD009452657 TSDF Alt Name: Not reported

Waste Code Description: 214 - Unspecified solvent mixture

RCRA Code: Not reported
Meth Code: R01 - Recycler

Quantity Tons:0.144Waste Quantity:40Quantity Unit:G

Additional Code 1: Not reported Additional Code 2: Not reported Additional Code 3: Not reported Additional Code 4: Not reported Additional Code 5: Not reported

Shipment Date: 19930712 Creation Date: 9/11/1995 0:00:00 19930714 Receipt Date: Manifest ID: 92600179 Trans EPA ID: CAD008252405 Trans Name: Not reported Trans 2 EPA ID: Not reported Not reported Trans 2 Name: TSDF EPA ID: CAD009452657 Trans Name: Not reported TSDF Alt EPA ID: CAD009452657 TSDF Alt Name: Not reported

Waste Code Description: 214 - Unspecified solvent mixture

RCRA Code: Not reported
Meth Code: R01 - Recycler
Quantity Tons: 0.108

Quantity Tons:0.10Waste Quantity:30Quantity Unit:G

Additional Code 1: Not reported
Additional Code 2: Not reported
Additional Code 3: Not reported
Additional Code 4: Not reported
Additional Code 5: Not reported

Shipment Date: 19930520 Creation Date: 9/7/1995 0:00:00 Receipt Date: 19930521 Manifest ID: 92515880 Trans EPA ID: CAD008252405 Trans Name: Not reported Trans 2 EPA ID: Not reported Trans 2 Name: Not reported TSDF EPA ID: CAD009452657 Trans Name: Not reported

Direction Distance

EDR ID Number Elevation Site Database(s) **EPA ID Number**

MR AIR SWEEPERS (Continued)

1000455752

TSDF Alt EPA ID: Not reported Not reported TSDF Alt Name:

214 - Unspecified solvent mixture Waste Code Description:

RCRA Code: Not reported Meth Code: R01 - Recycler

0.09 **Quantity Tons:** Waste Quantity: 25 Quantity Unit: G

Additional Code 1: Not reported Additional Code 2: Not reported Additional Code 3: Not reported Additional Code 4: Not reported Additional Code 5: Not reported

Shipment Date: 19930326 Creation Date: 9/6/1995 0:00:00 Receipt Date: 19930330 92040085 Manifest ID: Trans EPA ID: CAD008252405 Trans Name: Not reported Trans 2 EPA ID: Not reported Trans 2 Name: Not reported TSDF EPA ID: CAD009452657 Trans Name: Not reported TSDF Alt EPA ID: Not reported TSDF Alt Name: Not reported

214 - Unspecified solvent mixture Waste Code Description:

RCRA Code: Not reported Meth Code: R01 - Recycler Quantity Tons: 0.0792

Waste Quantity: 22 Quantity Unit:

Receipt Date:

Additional Code 1: Not reported Additional Code 2: Not reported Not reported Additional Code 3: Additional Code 4: Not reported Additional Code 5: Not reported

Shipment Date: 19930217 Creation Date: 9/15/1995 0:00:00

Manifest ID: 92033420 Trans EPA ID: CAD008252405 Trans Name: Not reported Trans 2 EPA ID: Not reported Trans 2 Name: Not reported TSDF EPA ID: CAD009452657 Trans Name: Not reported TSDF Alt EPA ID: CAD009452657 Not reported TSDF Alt Name:

214 - Unspecified solvent mixture Waste Code Description:

19930218

RCRA Code: Not reported R01 - Recycler Meth Code:

Quantity Tons: 0.108 Waste Quantity: 30 Quantity Unit: G

Additional Code 1: Not reported

Direction Distance

EDR ID Number Elevation Site Database(s) **EPA ID Number**

MR AIR SWEEPERS (Continued)

1000455752

Additional Code 2: Not reported Not reported Additional Code 3: Additional Code 4: Not reported Additional Code 5: Not reported

Additional Info:

1995 Year:

Gen EPA ID: CAD982494650

Shipment Date: 19950330 Creation Date: 4/2/1996 0:00:00 Receipt Date: 19950404 Manifest ID: 95350982 Trans EPA ID: CAD008252405 Trans Name: Not reported Trans 2 EPA ID: Not reported Trans 2 Name: Not reported TSDF EPA ID: CAD009452657 Trans Name: Not reported TSDF Alt EPA ID: CAD009452657 TSDF Alt Name: Not reported

214 - Unspecified solvent mixture Waste Code Description:

RCRA Code: D001

Meth Code: R01 - Recycler Quantity Tons: 0.0864 Waste Quantity: 24 Quantity Unit: G

Additional Code 1: Not reported Additional Code 2: Not reported Additional Code 3: Not reported Additional Code 4: Not reported Additional Code 5: Not reported

Shipment Date: 19950105

Creation Date: 3/28/1996 0:00:00

19950105 Receipt Date: Manifest ID: 95239898 Trans EPA ID: CAD008252405 Trans Name: Not reported Trans 2 EPA ID: Not reported Not reported Trans 2 Name: TSDF EPA ID: CAD009452657 Trans Name: Not reported TSDF Alt EPA ID: Not reported TSDF Alt Name: Not reported

214 - Unspecified solvent mixture Waste Code Description:

RCRA Code: D001

R01 - Recycler Meth Code:

Quantity Tons: 0.072 Waste Quantity: 20 Quantity Unit: G

Additional Code 1: Not reported Additional Code 2: Not reported Additional Code 3: Not reported Additional Code 4: Not reported Additional Code 5: Not reported

Direction Distance

EDR ID Number Elevation Site Database(s) **EPA ID Number**

MR AIR SWEEPERS (Continued)

1000455752

Additional Info:

2000 Year:

Gen EPA ID: CAD982494650

Shipment Date: 20001120

1/12/2001 0:00:00 Creation Date: 20001122 Receipt Date: Manifest ID: 20296492 Trans EPA ID: SCR000075150 Trans Name: Not reported Trans 2 EPA ID: SCR000074591 Trans 2 Name: Not reported TSDF EPA ID: CA0000084517 Trans Name: Not reported

TSDF Alt EPA ID: Not reported TSDF Alt Name: Not reported

Waste Code Description: 134 - Aqueous solution with <10% total organic residues

RCRA Code:

Meth Code: H01 - Transfer Station

0.084 Quantity Tons: 20 Waste Quantity: Quantity Unit: G

Additional Code 1: Not reported Additional Code 2: Not reported Additional Code 3: Not reported Additional Code 4: Not reported Additional Code 5: Not reported

HIST CORTESE:

edr_fname: SOUTHERN PACIFIC edr_fadd1: **483 COLEMAN** City,State,Zip: SAN JOSE, CA Region: **CORTESE**

Facility County Code: 43 **LTNKA** Reg By: 43-1017 Reg Id:

CERS:

COLLEGE PARK YARD - UP Name: Address: 483 COLEMAN AVE City,State,Zip: SAN JOSE, CA 95110-2007

Site ID: 191486 CERS ID: SL18381801

CERS Description: Cleanup Program Site

Affiliation:

Affiliation Type Desc: Regional Board Caseworker

Entity Name: Roger Papler - SAN FRANCISCO BAY RWQCB (REGION 2)

Entity Title: Not reported

Affiliation Address: 1515 CLAY STREET, SUITE 1500

Affiliation City: OAKLAND Affiliation State: CA

Affiliation Country: Not reported Affiliation Zip: Not reported Affiliation Phone: Not reported

Direction Distance

Elevation Site Database(s) EPA ID Number

MR AIR SWEEPERS (Continued)

1000455752

EDR ID Number

Name: SOUTHERN PACIFIC CO.
Address: 483 COLEMAN AVE
City,State,Zip: SAN JOSE, CA 95126

 Site ID:
 256583

 CERS ID:
 T0608501012

CERS Description: Leaking Underground Storage Tank Cleanup Site

Affiliation:

Affiliation Type Desc: Regional Board Caseworker

Entity Name: Regional Water Board - SAN FRANCISCO BAY RWQCB (REGION 2)

Entity Title: Not reported

Affiliation Address: 1515 CLAY ST SUITE 1400

Affiliation City: OAKLAND
Affiliation State: CA

Affiliation Country: Not reported
Affiliation Zip: Not reported
Affiliation Phone: Not reported

Affiliation Type Desc: Local Agency Caseworker

Entity Name: UST CASE WORKER - SANTA CLARA COUNTY LOP

Entity Title: Not reported

Affiliation Address: 1555 Berger Drive, Suite 300

Affiliation City: SAN JOSE

Affiliation State: CA

Affiliation Country: Not reported
Affiliation Zip: Not reported
Affiliation Phone: 4089183400

HWTS:

Name: MR AIR SWEEPERS Address: 483 COLEMAN AVE

Address 2: Not reported

City, State, Zip: SAN JOSE, CA 951100000

 EPA ID:
 CAD982494650

 Inactive Date:
 06/30/1998

 Create Date:
 08/02/1990

 Last Act Date:
 08/10/2004

 Mailing Name:
 Not reported

 Mailing Address:
 PO BOX 5993

 Mailing Address 2:
 Not reported

Mailing City, State, Zip: SAN JOSE, CA 951505993

Owner Name: LARRY DYCK
Owner Address: 480 COLEMAN
Owner Address 2: Not reported

Owner City, State, Zip: SAN JOSE, CA 951100000

Contact Name: NOT REQUIRED

Contact Address: INACT PER 98VQ FINAL NOTICE

Contact Address 2: - BATCH 4/27

City, State, Zip: NOT REQUIRED, ME 999990000

Direction Distance

EDR ID Number Elevation Site Database(s) **EPA ID Number**

V124 **COLLEGE PARK YARD - UP** CPS-SLIC S106235055 WNW

483 COLEMAN AVE N/A

1/4-1/2 SAN JOSE, CA 95110

0.307 mi.

1619 ft. Site 2 of 2 in cluster V

Relative: SLIC REG 2: Lower

Region: 43S0936 Facility ID: Actual:

Facility Status: Post remedial action monitoring 78 ft.

Date Closed: Not reported Local Case #: Not reported How Discovered: DVA Leak Cause:

Not reported Leak Source: Not reported Date Confirmed: Not reported

Date Prelim Site Assmnt Workplan Submitted: Not reported Date Preliminary Site Assessment Began: Not reported Date Pollution Characterization Began: Not reported Date Remediation Plan Submitted: Not reported Date Remedial Action Underway: Not reported Date Post Remedial Action Monitoring Began: Not reported

HIST CORTESE \$105026257 U125 **THOMAS FALLON HOUSE**

N/A

175 JOHN ST ESE 1/4-1/2 SAN JOSE, CA

0.309 mi.

1631 ft. Site 2 of 3 in cluster U

Relative: HIST CORTESE:

Higher THOMAS FALLON HOUSE edr_fname:

edr_fadd1: 175 JOHN ST Actual: 88 ft. City, State, Zip: SAN JOSE, CA Region: CORTESE

> Facility County Code: 43 **LTNKA** Reg By: Reg Id: 43-1666

CITY OF SAN JOSE SIDEWALK LUST S103881007 126 N/A

SSE 333 W. SANTA CLARA ST. **HIST LUST** 1/4-1/2 SAN JOSE, CA 95113 Cortese

0.317 mi. **CUPA Listings** 1676 ft. **HAZMAT CERS**

Relative:

Higher LUST REG 2: Region: Actual:

86 ft. Facility Id: Not reported

Preliminary site assessment underway Facility Status:

Case Number: 07S1E07R03f How Discovered: Not reported Leak Cause: Not reported Leak Source: Not reported Date Leak Confirmed: Not reported LUST Oversight Program:

Prelim. Site Assesment Wokplan Submitted: Not reported 6/30/1993 Preliminary Site Assesment Began: Pollution Characterization Began: Not reported

Direction Distance

Elevation Site Database(s) EPA ID Number

CITY OF SAN JOSE SIDEWALK (Continued)

S103881007

EDR ID Number

Pollution Remediation Plan Submitted: Not reported
Date Remediation Action Underway: Not reported
Date Post Remedial Action Monitoring Began: Not reported

LUST SANTA CLARA:

Name: CITY OF SAN JOSE SIDEWALK Address: 333 W SANTA CLARA ST

City,State,Zip: SAN JOSE, CA
Region: SANTA CLARA
SCVWD ID: 07S1E07R03F
Date Closed: 09/01/2011
EDR Link ID: 07S1E07R03F

LUST:

Name: CITY OF SAN JOSE SIDEWALK Address: 333 W. SANTA CLARA ST. City,State,Zip: SAN JOSE, CA 95113 Lead Agency: SANTA CLARA COUNTY LOP

Case Type: LUST Cleanup Site

Geo Track: http://geotracker.waterboards.ca.gov/profile_report.asp?global_id=T0608501998

Global Id: T0608501998
Latitude: 37.333116
Longitude: -121.897243

Status: Completed - Case Closed

Status Date: 09/01/2011
Case Worker: Not reported
RB Case Number: 14-396
Local Agency: Not reported

File Location: All Files are on GeoTracker or in the Local Agency Database

Local Case Number: 07S1E07R03f
Potential Media Affect: Under Investigation

Potential Contaminants of Concern: Gasoline

Site History: 1993 - June: Three UST's discovered under the sidewalk during the

planting of palm trees were removed. The highest level of 840 ppm TPHg was recorded in samples. No BTEX was detected. 1997 - San Jose Redevelopment Agency (SJRA) named responsible party by SCVWD. 1998 - SJRA notified to submit tests for fuel oxygenates and additives. 1998 - 2010 Numerous correspondence sent to SJRA and City of San Jose for

the submittal of a Workplan to Perform a Soil and Groundwater Investigation of the release. 2011 March - Site visit conducted with the City of San Jose and their Consultant. May - Workplan for SWI submitted and approved. Due date for report in August 2011. July - SWI submitted. Stop work pending closure review letter issued.

LUST:

Global Id: T0608501998

Contact Type: Regional Board Caseworker
Contact Name: Regional Water Board

Organization Name: SAN FRANCISCO BAY RWQCB (REGION 2)

Address: 1515 CLAY ST SUITE 1400

City: OAKLAND
Email: Not reported
Phone Number: Not reported

LUST:

Global Id: T0608501998

Direction Distance

Elevation Site Database(s) EPA ID Number

CITY OF SAN JOSE SIDEWALK (Continued)

S103881007

EDR ID Number

Action Type: ENFORCEMENT
Date: 05/03/2006
Action: Notice of Violation

 Global Id:
 T0608501998

 Action Type:
 ENFORCEMENT

 Date:
 06/03/2005

 Action:
 Other Report

 Global Id:
 T0608501998

 Action Type:
 Other

 Date:
 07/01/1993

 Action:
 Leak Reported

 Global Id:
 T0608501998

 Action Type:
 RESPONSE

 Date:
 02/25/1999

Action: Soil and Water Investigation Workplan

 Global Id:
 T0608501998

 Action Type:
 RESPONSE

 Date:
 01/30/2005

Action: Soil and Water Investigation Workplan

 Global Id:
 T0608501998

 Action Type:
 RESPONSE

 Date:
 06/25/1997

 Action:
 Unknown

 Global Id:
 T0608501998

 Action Type:
 ENFORCEMENT

 Date:
 07/27/2011

 Action:
 Staff Letter

 Global Id:
 T0608501998

 Action Type:
 ENFORCEMENT

 Date:
 09/01/2011

Action: Closure/No Further Action Letter

 Global Id:
 T0608501998

 Action Type:
 RESPONSE

 Date:
 07/03/2006

Action: Soil and Water Investigation Workplan

 Global Id:
 T0608501998

 Action Type:
 ENFORCEMENT

 Date:
 10/27/2010

 Action:
 Staff Letter

Global Id: T0608501998
Action Type: ENFORCEMENT
Date: 03/25/2011

Action: Site Visit / Inspection / Sampling

 Global Id:
 T0608501998

 Action Type:
 ENFORCEMENT

 Date:
 05/16/2011

Direction Distance

Elevation Site Database(s) EPA ID Number

CITY OF SAN JOSE SIDEWALK (Continued)

S103881007

EDR ID Number

Action: Staff Letter

Global Id: T0608501998
Action Type: RESPONSE
Date: 06/03/2005

Action: Other Report / Document

 Global Id:
 T0608501998

 Action Type:
 RESPONSE

 Date:
 01/01/1989

 Action:
 Correspondence

 Global Id:
 T0608501998

 Action Type:
 RESPONSE

 Date:
 05/01/1986

Action: Other Report / Document

 Global Id:
 T0608501998

 Action Type:
 ENFORCEMENT

 Date:
 06/25/1997

Action: Notice of Responsibility - #7991526

 Global Id:
 T0608501998

 Action Type:
 ENFORCEMENT

 Date:
 07/01/2009

 Action:
 Staff Letter

 Global Id:
 T0608501998

 Action Type:
 RESPONSE

 Date:
 07/01/2009

Action: Soil and Water Investigation Workplan

 Global Id:
 T0608501998

 Action Type:
 RESPONSE

 Date:
 06/03/2005

Action: Other Report / Document

 Global Id:
 T0608501998

 Action Type:
 RESPONSE

 Date:
 07/25/2011

Action: Soil and Water Investigation Report

 Global Id:
 T0608501998

 Action Type:
 RESPONSE

 Date:
 03/17/1989

Action: Unauthorized Release Form

 Global Id:
 T0608501998

 Action Type:
 RESPONSE

 Date:
 05/10/2011

 Action:
 Other Workplan

 Global Id:
 T0608501998

 Action Type:
 RESPONSE

 Date:
 10/27/2010

Action: Soil and Water Investigation Workplan - Regulator Responded

Direction
Distance

Elevation Site Database(s) EPA ID Number

CITY OF SAN JOSE SIDEWALK (Continued)

S103881007

EDR ID Number

 Global Id:
 T0608501998

 Action Type:
 ENFORCEMENT

 Date:
 10/21/2004

 Action:
 Staff Letter - #46242

 Global Id:
 T0608501998

 Action Type:
 Other

 Date:
 06/30/1993

 Action:
 Leak Discovery

Global Id: T0608501998
Action Type: RESPONSE
Date: 08/20/2011

Action: Soil and Water Investigation Report

 Global Id:
 T0608501998

 Action Type:
 ENFORCEMENT

 Date:
 12/18/1998

Action: Staff Letter - #26859

 Global Id:
 T0608501998

 Action Type:
 Other

 Date:
 06/30/1993

 Action:
 Leak Stopped

LUST:

Global Id: T0608501998

Status: Open - Case Begin Date

Status Date: 06/30/1993

Global Id: T0608501998

Status: Open - Site Assessment

Status Date: 06/30/1993

Global Id: T0608501998

Status: Completed - Case Closed

Status Date: 09/01/2011

HIST LUST SANTA CLARA:

Name: City of San Jose Sidewalk Address: 333 W Santa Clara St

City: San Jose
Region: SANTA CLARA
Region Code: 2

SCVWD ID: 07S1E07R03 Oversite Agency: SCCDEH

Date Listed: 1997-05-30 00:00:00
Closed Date: Not reported

CORTESE:

Name: CITY OF SAN JOSE SIDEWALK Address: 333 W. SANTA CLARA ST. City, State, Zip: SAN JOSE, CA 95113

Region: CORTESE Envirostor Id: Not reported

Direction Distance

Distance Elevation Site EDR ID Number

Database(s) EPA ID Number

CITY OF SAN JOSE SIDEWALK (Continued)

S103881007

Global ID: T0608501998

Site/Facility Type: LUST CLEANUP SITE

Cleanup Status: COMPLETED - CASE CLOSED

Status Date: Not reported Site Code: Not reported Not reported Latitude: Longitude: Not reported Owner: Not reported Enf Type: Not reported Swat R: Not reported Flag: active Order No: Not reported Not reported Waste Discharge System No: Effective Date: Not reported Region 2: Not reported WID Id: Not reported Solid Waste Id No: Not reported Waste Management Uit Name: Not reported File Name: Active Open

CUPA SANTA CLARA:

Name: COMERICA BANK BUILDING
Address: 333 W SANTA CLARA ST
City,State,Zip: SAN JOSE, CA 95113
Region: SANTA CLARA

Program Description: HMBP FACILITY, 1-3 CHEMICALS

 Latitude:
 37.333985

 Longitude:
 -121.895933

 Record ID:
 PR0397466

 Facility ID:
 FA0700792

SAN JOSE HAZMAT:

Name: AT&T MOBILITY #13099 Address: 333 W SANTA CLARA ST City,State,Zip: SAN JOSE, CA 95113

Region: SAN JOSE File Num: 600793

Class: Auto Wrecking/Misc Simple Facility

CERS:

Name: CITY OF SAN JOSE SIDEWALK Address: 333 W. SANTA CLARA ST. City, State, Zip: SAN JOSE, CA 95113

 Site ID:
 237846

 CERS ID:
 T0608501998

CERS Description: Leaking Underground Storage Tank Cleanup Site

Affiliation:

Affiliation Type Desc: Regional Board Caseworker

Entity Name: Regional Water Board - SAN FRANCISCO BAY RWQCB (REGION 2)

Entity Title: Not reported

Affiliation Address: 1515 CLAY ST SUITE 1400

Affiliation City: OAKLAND
Affiliation State: CA

Affiliation Country: Not reported

Direction Distance

Distance Elevation Site EDR ID Number

Database(s) EPA ID Number

CITY OF SAN JOSE SIDEWALK (Continued)

S103881007

Affiliation Zip: Not reported
Affiliation Phone: Not reported

U127 US POSTAL SERVICE HIST CORTESE \$104396970

ESE 101 1ST N/A

1/4-1/2 SAN JOSE, CA 95113

0.321 mi.

1696 ft. Site 3 of 3 in cluster U

Relative: HIST CORTESE:

Higher edr_fname: US POSTAL SERVICE

Actual: edr_fadd1: 101 1ST

88 ft. City,State,Zip: SAN JOSE, CA 95113

Region: CORTESE Facility County Code: 43
Reg By: LTNKA
Reg Id: 43-1585

128 BARRY SWENSON BUILDING CONST. LUST S104541895

NE 390 N 2ND ST HIST LUST N/A
1/4-1/2 SAN JOSE, CA 95112 Cortese
0.325 mi. CERS

0.325 mi. 1716 ft.

Relative: LUST REG 2: Higher Region:

Actual: Facility Id: Not reported 84 ft. Facility Status: Case Closed

Case Number: 07S1E08D03f
How Discovered: Not reported
Leak Cause: Not reported
Leak Source: Not reported
Date Leak Confirmed: Not reported
Oversight Program: LUST

Prelim. Site Assesment Wokplan Submitted:
Preliminary Site Assesment Began:
Pollution Characterization Began:
Pollution Remediation Plan Submitted:
Date Remediation Action Underway:
Not reported
Date Post Remedial Action Monitoring Began: Not reported

LUST SANTA CLARA:

Name: BARRY SWENSON BUILDING CONST.

Address: 390 N 2ND ST
City,State,Zip: SAN JOSE, CA
Region: SANTA CLARA
SCVWD ID: 07S1E08D03F
Date Closed: 03/04/1998
EDR Link ID: 07S1E08D03F

LUST:

Name: BARRY SWENSON BUILDING CONST.

Address: 390 N 2ND ST City,State,Zip: SAN JOSE, CA 95112

Direction Distance

Elevation Site Database(s) EPA ID Number

BARRY SWENSON BUILDING CONST. (Continued)

S104541895

EDR ID Number

Lead Agency: SANTA CLARA COUNTY LOP

Case Type: LUST Cleanup Site

Geo Track: http://geotracker.waterboards.ca.gov/profile_report.asp?global_id=T0608500539

Global Id: T0608500539
Latitude: 37.342636
Longitude: -121.892757

Status: Completed - Case Closed

Status Date: 03/04/1998
Case Worker: UST
RB Case Number: Not reported

Local Agency: SANTA CLARA COUNTY LOP

File Location: All Files are on GeoTracker or in the Local Agency Database

Local Case Number: Not reported Potential Media Affect: Soil Potential Contaminants of Concern: Gasoline Site History: Not reported

LUST:

Global Id: T0608500539

Contact Type: Regional Board Caseworker Contact Name: Regional Water Board

Organization Name: SAN FRANCISCO BAY RWQCB (REGION 2)

Address: 1515 CLAY ST SUITE 1400

City: OAKLAND
Email: Not reported
Phone Number: Not reported

Global Id: T0608500539

Contact Type: Local Agency Caseworker
Contact Name: UST CASE WORKER

Organization Name: SANTA CLARA COUNTY LOP Address: 1555 Berger Drive, Suite 300

City: SAN JOSE
Email: Not reported
Phone Number: 4089183400

LUST:

 Global Id:
 T0608500539

 Action Type:
 Other

 Date:
 07/14/1997

 Action:
 Leak Reported

 Global Id:
 T0608500539

 Action Type:
 ENFORCEMENT

 Date:
 03/04/1998

Action: Closure/No Further Action Letter

 Global Id:
 T0608500539

 Action Type:
 RESPONSE

 Date:
 09/16/1997

Action: Other Report / Document

 Global Id:
 T0608500539

 Action Type:
 RESPONSE

 Date:
 01/01/1985

Action: Other Report / Document

Direction Distance

Elevation Site Database(s) EPA ID Number

BARRY SWENSON BUILDING CONST. (Continued)

S104541895

EDR ID Number

 Global Id:
 T0608500539

 Action Type:
 RESPONSE

 Date:
 01/01/1986

Action: Other Report / Document

Global Id: T0608500539
Action Type: RESPONSE
Date: 10/10/1986

Action: Other Report / Document

Global Id: T0608500539
Action Type: RESPONSE
Date: 01/01/1998

Action: Other Report / Document

Global Id: T0608500539
Action Type: RESPONSE
Date: 02/03/1998

Action: Other Report / Document

Global Id: T0608500539
Action Type: RESPONSE
Date: 11/21/1985

Action: Other Report / Document

Global Id: T0608500539
Action Type: RESPONSE
Date: 01/01/1997

Action: Other Report / Document

 Global Id:
 T0608500539

 Action Type:
 ENFORCEMENT

 Date:
 12/03/1997

Action: Staff Letter - #26865

 Global Id:
 T0608500539

 Action Type:
 REMEDIATION

 Date:
 10/10/1985

 Action:
 Excavation

 Global Id:
 T0608500539

 Action Type:
 RESPONSE

 Date:
 02/27/1998

Action: Soil and Water Investigation Report

LUST:

Global Id: T0608500539

Status: Open - Case Begin Date

Status Date: 06/26/1986

Global Id: T0608500539

Status: Open - Site Assessment

Status Date: 06/26/1986

Global Id: T0608500539

Status: Open - Site Assessment

Status Date: 06/30/1986

Direction Distance

Elevation Site Database(s) EPA ID Number

BARRY SWENSON BUILDING CONST. (Continued)

S104541895

EDR ID Number

Global Id: T0608500539

Status: Completed - Case Closed

Status Date: 03/04/1998

HIST LUST SANTA CLARA:

Name: Barry Swenson Building Const.

Address: 390 N 2nd St
City: San Jose
Region: SANTA CLARA
Region Code: 2
SCVWD ID: 07S1E08D03
Oversite Agency: SCVWD

Date Listed: 1997-07-22 00:00:00 Closed Date: 1998-03-04 00:00:00

CORTESE:

Name: BARRY SWENSON BUILDING CONST.

Address: 390 N 2ND ST

City,State,Zip: SAN JOSE, CA 95112

Region: CORTESE
Envirostor Id: Not reported
Global ID: T0608500539

Site/Facility Type: LUST CLEANUP SITE

Cleanup Status: COMPLETED - CASE CLOSED

Status Date: Not reported Site Code: Not reported Latitude: Not reported Longitude: Not reported Owner: Not reported Enf Type: Not reported Swat R: Not reported Flag: active Order No: Not reported Waste Discharge System No: Not reported Effective Date: Not reported Region 2: Not reported WID Id: Not reported Solid Waste Id No: Not reported Waste Management Uit Name: Not reported File Name: Active Open

CERS:

Name: BARRY SWENSON BUILDING CONST.

Address: 390 N 2ND ST City,State,Zip: SAN JOSE, CA 95112

 Site ID:
 230479

 CERS ID:
 T0608500539

CERS Description: Leaking Underground Storage Tank Cleanup Site

Affiliation:

Affiliation Type Desc: Local Agency Caseworker

Entity Name: UST CASE WORKER - SANTA CLARA COUNTY LOP

Entity Title: Not reported

Affiliation Address: 1555 Berger Drive, Suite 300

Affiliation City: SAN JOSE

Direction Distance

EDR ID Number Elevation Site Database(s) **EPA ID Number**

BARRY SWENSON BUILDING CONST. (Continued)

S104541895

Affiliation State: CA

Affiliation Country: Not reported Affiliation Zip: Not reported Affiliation Phone: 4089183400

Regional Board Caseworker Affiliation Type Desc:

Entity Name: Regional Water Board - SAN FRANCISCO BAY RWQCB (REGION 2)

Entity Title: Not reported

Affiliation Address: 1515 CLAY ST SUITE 1400

Affiliation City: OAKLAND Affiliation State: CA

Affiliation Country: Not reported Affiliation Zip: Not reported Affiliation Phone: Not reported

W129 **SAN JOSE MERCURY NEWS** SSE 211 W. SANTA CLARA ST. 1/4-1/2 SAN JOSE, CA 95113 0.346 mi.

LUST S103473094 HIST LUST N/A Cortese **CERS**

1828 ft. Site 1 of 2 in cluster W

LUST REG 2: Relative: Higher

Region: Facility Id: Not reported Actual:

Facility Status: Case Closed 89 ft. Case Number: 07S1E08M03f How Discovered: Not reported Not reported Leak Cause: Leak Source: Not reported Date Leak Confirmed: Not reported

> Oversight Program: LUST

Prelim. Site Assesment Wokplan Submitted: Not reported Preliminary Site Assesment Began: 12/29/1997 Pollution Characterization Began: 7/6/1998 Pollution Remediation Plan Submitted: Not reported Date Remediation Action Underway: Not reported Date Post Remedial Action Monitoring Began: Not reported

LUST SANTA CLARA:

Name: SAN JOSE MERCURY NEWS Address: 211 W SANTA CLARA ST

SAN JOSE, CA City,State,Zip: SANTA CLARA Region: SCVWD ID: 07S1E08M03F Date Closed: Not reported 07S1E08M03F EDR Link ID:

LUST:

Name: SAN JOSE MERCURY NEWS Address: 211 W. SANTA CLARA ST. SAN JOSE, CA 95113 City, State, Zip: Lead Agency: SANTA CLARA COUNTY LOP

Case Type: LUST Cleanup Site

Geo Track: http://geotracker.waterboards.ca.gov/profile_report.asp?global_id=T0608502045

T0608502045 Global Id: Latitude: 37.3352926033228 Map ID MAP FINDINGS
Direction

Distance Elevation

vation Site Database(s) EPA ID Number

SAN JOSE MERCURY NEWS (Continued)

S103473094

EDR ID Number

Longitude: -121.894973516464 Status: Completed - Case Closed

Status Date: 11/04/2019
Case Worker: UST
RB Case Number: 14-444

Local Agency: SANTA CLARA COUNTY LOP

File Location: All Files are on GeoTracker or in the Local Agency Database

Local Case Number: 07S1E08M03f

Potential Media Affect: Aguifer used for drinking water supply, Soil

Potential Contaminants of Concern: Benzene, Toluene, Trichloroethylene (TCE), Xylene, Gasoline, Waste Oil

/ Motor / Hydraulic / Lubricating

Site History: In 1997 a Phase I Environmental Site Assessment (ESA) was performed

and a potential UST was noted near the northern site boundary. In January 1998, a Phase II ESA was performed and discovered the presence of petroleum hydrocarbons and related constituents in soil and groundwater beneath the site. In May 1998 two USTs were removed from the site. On May 10, 1998 a UST (Tank 1) with an estimated volume of 8,000 gallons was removed and was suspected to have contained leaded gasoline. On May 19, 1998 a second UST (Tank 2) with an estimated volume of was removed and was suspected to have also contained leaded gasoline. The UST removal included overexcavation of the impacted soils. However, excavation of visibly impacted soils to the north was stopped due to concerns regarding the integrity of Carlysle Street. The maximum level of TPH-g detected below the tank were was 3,300 ppm. At that time 460 tons of soil was removed to Kirby Canyon landfill in Morgan Hill. In September 1999 additional soil sampling was performed. The maximum level of contamination in soil was 280 ppm TPH-q, 2 ppm benzene, 9 ppm toluene, 8.5 ppm ethylbenzene and 38 ppm xylenes. Groundwater contamination was up to 2,400 ppb TPH-g, 11 ppb benzene, 44 ppb toluene, 28 ppb ethylbenzene and 170 ppb xylenes. MTBE was not detected. On December 9, 1999 additional soil was excavated from the area around the former USTs. Approximately 344 tons of soil was removed and disposed of at the Forward Landfill in Manteca on December 17, 1999. Eight soil samples were collected in and around the excavated area. The maximum detected soil concentrations were 14 ppm lead, 19 ppm TPG-g and 0.22 ppm benzene. On December 29, 1999 approximately 93 tons of soil was excavated from the area near the former USTs (between shoring columns 10 and 14) and eventually disposed of at the Forward Landfill in Manteca. Confirmation soil samples detected TPH-g and benzene up to 250 and 1.6 ppm, respectively in sample location E-1-19'). On December 30, 1999 302 tons of soil was excavated and transported to Forward Landfill. Confirmation soil samples collected from sample location E-13 identified an area of concern. Consequently, on December 31, 1999 further excavation was performed between columns 17 and 19 and confirmation samples E-14 through E-16 were collected for

and 19 and confirmation samples E-14 through E-16 were collected for chemical analyses. It was determined that the area of concern had been removed. Approximately 302 tons of soil was removed to the Forward Landfill. On February 10, 2000 approximately 20 tons of soil was excavated and disposed at Forward Landfill. Confirmation soil samples taken from the excavation indicated that all constituents were below the affected zone criteria. Prior to March 13, 2000 13 soil samples were collected from the base of the northern portion of the site excavation area. A sample collected between columns 13 and 14 at a depth of 23.5 feet contained 0.83 ppm benzene. Approximately 5 cubic yards (7 tons) of soil was excavated at this location and disposed of off-site. Two additional soil samples collected at this

Distance Elevation

Site Database(s) EPA ID Number

SAN JOSE MERCURY NEWS (Continued)

S103473094

EDR ID Number

location on January 10, and February 18, 2000. The soils samples were below the affected zone criteria. Groundwater extraction was used to dewater the site to allow for construction activities beginning on October 11, 1999. Extraction rates varied between 5 and 30 gallons per minute (gpm) from the eleven extraction wells. The permit to discharge water was terminated on March 9, 2000. Approximately 7,176,000 gallons of impacted water was discharged to the sanitary sewer during site development activities.

LUST:

 Global Id:
 T0608502045

 Action Type:
 ENFORCEMENT

 Date:
 11/21/2017

 Action:
 Staff Letter

 Global Id:
 T0608502045

 Action Type:
 ENFORCEMENT

 Date:
 07/19/2012

 Action:
 Staff Letter

 Global Id:
 T0608502045

 Action Type:
 ENFORCEMENT

 Date:
 11/01/2013

 Action:
 Staff Letter

 Global Id:
 T0608502045

 Action Type:
 ENFORCEMENT

 Date:
 12/20/2013

 Action:
 Staff Letter

 Global Id:
 T0608502045

 Action Type:
 ENFORCEMENT

 Date:
 02/20/2019

 Action:
 Staff Letter

 Global Id:
 T0608502045

 Action Type:
 ENFORCEMENT

 Date:
 01/21/2014

 Action:
 Meeting

 Global Id:
 T0608502045

 Action Type:
 ENFORCEMENT

 Date:
 01/28/2015

 Action:
 Staff Letter

 Global Id:
 T0608502045

 Action Type:
 ENFORCEMENT

 Date:
 05/29/2018

 Action:
 Staff Letter

 Global Id:
 T0608502045

 Action Type:
 Other

 Date:
 03/09/2006

 Action:
 Leak Reported

 Global Id:
 T0608502045

 Action Type:
 RESPONSE

 Date:
 01/10/2014

Direction Distance

Elevation Site Database(s) EPA ID Number

SAN JOSE MERCURY NEWS (Continued)

S103473094

EDR ID Number

Action: Soil and Water Investigation Workplan - Addendum

 Global Id:
 T0608502045

 Action Type:
 ENFORCEMENT

 Date:
 01/12/2015

 Action:
 Staff Letter

 Global Id:
 T0608502045

 Action Type:
 ENFORCEMENT

 Date:
 04/07/2014

 Action:
 Staff Letter

 Global Id:
 T0608502045

 Action Type:
 ENFORCEMENT

 Date:
 06/19/2019

 Action:
 Staff Letter

 Global Id:
 T0608502045

 Action Type:
 ENFORCEMENT

 Date:
 04/12/2019

Action: Notification - Public Notice of Case Closure

 Global Id:
 T0608502045

 Action Type:
 RESPONSE

 Date:
 07/17/2006

Action: Preliminary Site Assessment Workplan

 Global Id:
 T0608502045

 Action Type:
 RESPONSE

 Date:
 01/09/2000

Action: Other Report / Document

 Global Id:
 T0608502045

 Action Type:
 RESPONSE

 Date:
 08/09/1999

Action: Soil and Water Investigation Report

 Global Id:
 T0608502045

 Action Type:
 RESPONSE

 Date:
 01/10/2014

Action: Other Report / Document

 Global Id:
 T0608502045

 Action Type:
 RESPONSE

 Date:
 02/19/2014

Action: Other Report / Document

 Global Id:
 T0608502045

 Action Type:
 ENFORCEMENT

 Date:
 01/29/2014

Action: Email Correspondence

 Global Id:
 T0608502045

 Action Type:
 ENFORCEMENT

 Date:
 06/25/2014

 Action:
 Staff Letter

Direction Distance

Elevation Site Database(s) EPA ID Number

SAN JOSE MERCURY NEWS (Continued)

S103473094

EDR ID Number

 Global Id:
 T0608502045

 Action Type:
 ENFORCEMENT

 Date:
 11/04/2019

Action: Closure/No Further Action Letter

 Global Id:
 T0608502045

 Action Type:
 ENFORCEMENT

 Date:
 05/15/2018

Action: Clean Up Fund - Case Closure Review Summary Report (RSR)

 Global Id:
 T0608502045

 Action Type:
 ENFORCEMENT

 Date:
 09/14/2010

Action: Staff Letter - #0102419

Global Id: T0608502045
Action Type: RESPONSE
Date: 03/16/2016

Action: Verbal Communication

Global Id: T0608502045
Action Type: RESPONSE
Date: 01/28/2016

Action: Email Correspondence

 Global Id:
 T0608502045

 Action Type:
 RESPONSE

 Date:
 01/03/2017

Action: Email Correspondence

 Global Id:
 T0608502045

 Action Type:
 RESPONSE

 Date:
 01/01/2006

 Action:
 Correspondence

 Global Id:
 T0608502045

 Action Type:
 RESPONSE

 Date:
 06/27/2018

 Action:
 Correspondence

 Global Id:
 T0608502045

 Action Type:
 RESPONSE

 Date:
 01/22/1998

Action: Other Report / Document

 Global Id:
 T0608502045

 Action Type:
 ENFORCEMENT

 Date:
 03/08/2016

 Action:
 Staff Letter

Global Id: T0608502045
Action Type: RESPONSE
Date: 12/03/2010

Action: Preliminary Site Assessment Workplan

Global Id: T0608502045 Action Type: RESPONSE

Direction Distance

Elevation Site Database(s) EPA ID Number

SAN JOSE MERCURY NEWS (Continued)

S103473094

EDR ID Number

Date: 09/20/2019

Action: Well Destruction Report

Global Id: T0608502045
Action Type: RESPONSE
Date: 01/30/2018

Action: Monitoring Report - Semi-Annually

 Global Id:
 T0608502045

 Action Type:
 RESPONSE

 Date:
 07/09/1998

Action: Tank Removal Report / UST Sampling Report

 Global Id:
 T0608502045

 Action Type:
 RESPONSE

 Date:
 08/03/2006

Action: Other Report / Document

 Global Id:
 T0608502045

 Action Type:
 RESPONSE

 Date:
 11/17/1997

Action: Other Report / Document

Global Id: T0608502045
Action Type: RESPONSE
Date: 05/23/2014

Action: Soil and Water Investigation Workplan - Regulator Responded

 Global Id:
 T0608502045

 Action Type:
 RESPONSE

 Date:
 07/15/2015

Action: Site Assessment Report - Regulator Responded

 Global Id:
 T0608502045

 Action Type:
 ENFORCEMENT

 Date:
 06/21/2006

Action: Notice of Responsibility - #6002126

 Global Id:
 T0608502045

 Action Type:
 ENFORCEMENT

 Date:
 06/05/2006

Action: Notice of Responsibility - #6056

 Global Id:
 T0608502045

 Action Type:
 ENFORCEMENT

 Date:
 11/15/1999

Action: Staff Letter - #26708

 Global Id:
 T0608502045

 Action Type:
 ENFORCEMENT

 Date:
 06/15/1999

 Action:
 Staff Letter - #26706

 Global Id:
 T0608502045

 Action Type:
 RESPONSE

 Date:
 07/30/2018

Action: Monitoring Report - Semi-Annually - Regulator Responded

Direction Distance

Elevation Site Database(s) EPA ID Number

SAN JOSE MERCURY NEWS (Continued)

S103473094

EDR ID Number

 Global Id:
 T0608502045

 Action Type:
 RESPONSE

 Date:
 01/30/2019

Action: Monitoring Report - Semi-Annually - Regulator Responded

 Global Id:
 T0608502045

 Action Type:
 REMEDIATION

 Date:
 05/01/1998

 Action:
 Excavation

 Global Id:
 T0608502045

 Action Type:
 REMEDIATION

 Date:
 10/23/1999

Action: Other (Use Description Field)

Global Id: T0608502045
Action Type: ENFORCEMENT
Date: 06/05/2006

Action: Staff Letter - #605060

Global Id: T0608502045
Action Type: ENFORCEMENT
Date: 08/16/2000

Action: Closure/No Further Action Letter

LUST:

Global Id: T0608502045

Status: Open - Case Begin Date

Status Date: 12/29/1997

Global Id: T0608502045

Status: Open - Site Assessment

Status Date: 12/29/1997

Global Id: T0608502045

Status: Open - Site Assessment

Status Date: 07/06/1998

Global Id: T0608502045

Status: Completed - Case Closed

Status Date: 08/16/2000

Global Id: T0608502045
Status: Open - Reopen Case

Status Date: 06/05/2006

Global Id: T0608502045

Status: Open - Assessment & Interim Remedial Action

Status Date: 09/09/2010

Global Id: T0608502045

Status: Open - Site Assessment

Status Date: 09/28/2016

Global Id: T0608502045

Status: Open - Verification Monitoring

Status Date: 02/01/2018

Direction Distance

Elevation Site Database(s) EPA ID Number

SAN JOSE MERCURY NEWS (Continued)

S103473094

EDR ID Number

Global Id: T0608502045

Status: Open - Eligible for Closure

Status Date: 02/20/2019

Global Id: T0608502045

Status: Completed - Case Closed

Status Date: 11/04/2019

HIST LUST SANTA CLARA:

Name: San Jose Mercury News Address: 211 W Santa Clara St

City: San Jose Region: SANTA CLARA

Region Code:

SCVWD ID: 07S1E08M03 Oversite Agency: SCVWD

Date Listed: 1998-06-11 00:00:00 Closed Date: 2000-08-16 00:00:00

CORTESE:

Name: SAN JOSE MERCURY NEWS
Address: 211 W. SANTA CLARA ST.
City,State,Zip: SAN JOSE, CA 95113

Region: CORTESE
Envirostor Id: Not reported
Global ID: T0608502045

Site/Facility Type: LUST CLEANUP SITE

Cleanup Status: COMPLETED - CASE CLOSED

Status Date: Not reported Site Code: Not reported Latitude: Not reported Longitude: Not reported Not reported Owner: Enf Type: Not reported Swat R: Not reported Flag: active Order No: Not reported Waste Discharge System No: Not reported Not reported Effective Date: Region 2: Not reported WID Id: Not reported Not reported Solid Waste Id No: Not reported Waste Management Uit Name: Active Open File Name:

CERS:

Name: SAN JOSE MERCURY NEWS Address: 211 W. SANTA CLARA ST. City,State,Zip: SAN JOSE, CA 95113

 Site ID:
 196509

 CERS ID:
 T0608502045

CERS Description: Leaking Underground Storage Tank Cleanup Site

Affiliation:

Affiliation Type Desc: Regional Board Caseworker

Direction Distance

EDR ID Number Elevation Site Database(s) **EPA ID Number**

SAN JOSE MERCURY NEWS (Continued)

S103473094

Entity Name: Regional Water Board - SAN FRANCISCO BAY RWQCB (REGION 2)

Not reported Entity Title:

Affiliation Address: 1515 CLAY ST SUITE 1400

Affiliation City: OAKLAND

Affiliation State: CA

Affiliation Country: Not reported Affiliation Zip: Not reported Affiliation Phone: Not reported

Affiliation Type Desc: Local Agency Caseworker

TRAVIS L. FLORA - SANTA CLARA COUNTY LOP **Entity Name:**

Entity Title: Not reported Affiliation Address: 1555 Berger Dr. Affiliation City: SAN JOSE Affiliation State: CA

Affiliation Country: Not reported Affiliation Zip: Not reported Affiliation Phone: 4089183486

W130 SAN JOSE MERCURY NEWS HIST CORTESE \$104397021 N/A

SSE 211 SANTA CLARA SAN JOSE, CA 95113

1/4-1/2

0.350 mi.

1850 ft. Site 2 of 2 in cluster W

Relative: HIST CORTESE:

Higher SAN JOSE MERCURY NEWS edr_fname:

edr_fadd1: 211 SANTA CLARA Actual: City,State,Zip: SAN JOSE, CA 95113 89 ft.

Region: **CORTESE**

Facility County Code: 43 Reg By: **LTNKA** 43-2227 Reg Id:

DISTRICT PROPERTY LUST S103881006 131 **361 W SANTA CLARA ST HIST LUST** South N/A

1/4-1/2 SAN JOSE, CA

0.351 mi. 1852 ft.

Relative: LUST SANTA CLARA:

Lower DISTRICT PROPERTY Name: Address: 361 W SANTA CLARA ST Actual:

City,State,Zip: SAN JOSE, CA 77 ft. SANTA CLARA Region:

SCVWD ID: 07S1E07R02F Date Closed: Not reported EDR Link ID: 07S1E07R02F

HIST LUST SANTA CLARA:

Name: District Property Address: 361 W Santa Clara St

City: San Jose SANTA CLARA Region:

Region Code: 2

Direction Distance

EDR ID Number Elevation Site Database(s) **EPA ID Number**

DISTRICT PROPERTY (Continued) S103881006

SCVWD ID: 07S1E07R02 Oversite Agency: SFRWQCB

1991-02-05 00:00:00 Date Listed:

Closed Date: Not reported

X132 **MANNING PROPERTY** LUST S101304186

35 RIVER ST N **HIST LUST** South N/A

1/4-1/2 SAN JOSE, CA 95110 Cortese **HIST CORTESE** 0.356 mi. **CERS**

1879 ft. Site 1 of 2 in cluster X LUST REG 2: Relative:

Higher Region: Facility Id: 43-0854 Actual: Facility Status: Case Closed 84 ft. Case Number: 43-0854 How Discovered: Tank Closure

> Leak Cause: Structure Failure Leak Source: Tank Not reported Date Leak Confirmed: Oversight Program: LUST

Prelim. Site Assesment Wokplan Submitted: Not reported Preliminary Site Assesment Began: 9/13/1989 4/5/1991 Pollution Characterization Began: Pollution Remediation Plan Submitted: Not reported Date Remediation Action Underway: Not reported Date Post Remedial Action Monitoring Began: Not reported

LUST:

Name: MANNING PROPERTY Address: 35 RIVER ST N City, State, Zip: SAN JOSE, CA 95110

SAN FRANCISCO BAY RWQCB (REGION 2) Lead Agency:

Case Type: LUST Cleanup Site

Geo Track: http://geotracker.waterboards.ca.gov/profile_report.asp?global_id=T0608500865

Global Id: T0608500865 37.333559 Latitude: Longitude: -121.896959

Status: Completed - Case Closed

03/03/1997 Status Date: Case Worker: UUU RB Case Number: 43-0854

SANTA CLARA COUNTY LOP Local Agency:

File Location: Not reported Local Case Number: Not reported

Potential Media Affect: Other Groundwater (uses other than drinking water)

Potential Contaminants of Concern: Diesel Site History: Not reported

LUST:

Global Id: T0608500865

Regional Board Caseworker Contact Type: Contact Name: Regional Water Board

SAN FRANCISCO BAY RWQCB (REGION 2) Organization Name:

Address: 1515 CLAY ST SUITE 1400

City: OAKLAND Email: Not reported Phone Number: Not reported

Direction Distance Elevation

levation Site Database(s) EPA ID Number

MANNING PROPERTY (Continued)

S101304186

EDR ID Number

Global Id: T0608500865

Contact Type: Local Agency Caseworker
Contact Name: UST CASE WORKER
Organization Name: SANTA CLARA COUNTY LOP
Address: 1555 Berger Drive, Suite 300

City: SAN JOSE
Email: Not reported
Phone Number: 4089183400

LUST:

 Global Id:
 T0608500865

 Action Type:
 ENFORCEMENT

 Date:
 06/03/2005

 Action:
 Other Report

 Global Id:
 T0608500865

 Action Type:
 Other

 Date:
 03/28/1989

 Action:
 Leak Reported

 Global Id:
 T0608500865

 Action Type:
 ENFORCEMENT

 Date:
 03/23/1995

Action: Staff Letter - #43-0854

 Global Id:
 T0608500865

 Action Type:
 ENFORCEMENT

 Date:
 03/03/1997

Action: Closure/No Further Action Letter - #43-0854

 Global Id:
 T0608500865

 Action Type:
 RESPONSE

 Date:
 01/01/1989

 Action:
 Correspondence

 Global Id:
 T0608500865

 Action Type:
 RESPONSE

 Date:
 08/31/1994

Action: Well Installation Report

 Global Id:
 T0608500865

 Action Type:
 RESPONSE

 Date:
 09/26/1987

Action: Other Report / Document

 Global Id:
 T0608500865

 Action Type:
 RESPONSE

 Date:
 05/05/1989

Action: Preliminary Site Assessment Report

 Global Id:
 T0608500865

 Action Type:
 RESPONSE

 Date:
 09/25/1989

Action: Soil and Water Investigation Report

Global Id: T0608500865 Action Type: RESPONSE

Direction Distance

Elevation Site Database(s) EPA ID Number

MANNING PROPERTY (Continued)

S101304186

EDR ID Number

Date: 12/10/1990

Action: Monitoring Report - Quarterly

 Global Id:
 T0608500865

 Action Type:
 RESPONSE

 Date:
 02/14/1989

Action: Unauthorized Release Form

 Global Id:
 T0608500865

 Action Type:
 RESPONSE

 Date:
 06/03/2005

Action: Other Report / Document

 Global Id:
 T0608500865

 Action Type:
 RESPONSE

 Date:
 06/03/2005

Action: Other Report / Document

 Global Id:
 T0608500865

 Action Type:
 Other

 Date:
 03/28/1989

 Action:
 Leak Discovery

 Global Id:
 T0608500865

 Action Type:
 Other

 Date:
 03/28/1989

 Action:
 Leak Stopped

LUST:

Global Id: T0608500865

Status: Open - Case Begin Date

Status Date: 03/28/1989

Global Id: T0608500865

Status: Open - Site Assessment

Status Date: 09/13/1989

Global Id: T0608500865

Status: Open - Site Assessment

Status Date: 04/05/1991

Global Id: T0608500865

Status: Completed - Case Closed

Status Date: 03/03/1997

HIST LUST SANTA CLARA:

Name: Manning Property
Address: 35 River St
City: San Jose
Region: SANTA CLARA

Region Code: 2

SCVWD ID: 07S1E07R01 Oversite Agency: SFRWQCB

Date Listed: 1989-03-01 00:00:00

Closed Date: Not reported

Direction Distance

EDR ID Number Elevation Site Database(s) **EPA ID Number**

MANNING PROPERTY (Continued)

S101304186

CORTESE:

MANNING PROPERTY Name: 35 RIVER ST N Address: City,State,Zip: SAN JOSE, CA 95110

Region: CORTESE Envirostor Id: Not reported Global ID: T0608500865

Site/Facility Type: LUST CLEANUP SITE

Cleanup Status: **COMPLETED - CASE CLOSED**

Status Date: Not reported Site Code: Not reported Latitude: Not reported Not reported Longitude: Owner: Not reported Not reported Enf Type: Swat R: Not reported Flag: active Order No: Not reported Waste Discharge System No: Not reported Not reported Effective Date: Region 2: Not reported WID Id: Not reported Solid Waste Id No: Not reported Not reported Waste Management Uit Name: File Name: Active Open

HIST CORTESE:

MANNING PROPERTY edr_fname:

edr_fadd1: 35 RIVER

City,State,Zip: SAN JOSE, CA 95131

Region: CORTESE Facility County Code: 43 Reg By: **LTNKA** 43-0854 Reg Id:

CERS:

Name: MANNING PROPERTY Address: 35 RIVER ST N SAN JOSE, CA 95110 City,State,Zip:

Site ID: 233724 CERS ID: T0608500865

CERS Description: Leaking Underground Storage Tank Cleanup Site

Affiliation:

Local Agency Caseworker Affiliation Type Desc:

Entity Name: UST CASE WORKER - SANTA CLARA COUNTY LOP

Entity Title: Not reported

Affiliation Address: 1555 Berger Drive, Suite 300

Affiliation City: SAN JOSE Affiliation State: CA

Affiliation Country: Not reported Not reported Affiliation Zip: Affiliation Phone: 4089183400

Affiliation Type Desc: Regional Board Caseworker

Entity Name: Regional Water Board - SAN FRANCISCO BAY RWQCB (REGION 2)

Direction Distance

EDR ID Number Elevation Site Database(s) **EPA ID Number**

MANNING PROPERTY (Continued)

S101304186

Entity Title: Not reported

1515 CLAY ST SUITE 1400 Affiliation Address:

Affiliation City: OAKLAND Affiliation State: CA

Affiliation Country: Not reported Affiliation Zip: Not reported Affiliation Phone: Not reported

Y133 **MANADA TILE** HIST CORTESE \$105026258 ssw **517 JOHN ST** N/A

1/4-1/2 SAN JOSE, CA 95110

0.361 mi.

1905 ft. Site 1 of 6 in cluster Y

HIST CORTESE: Relative: Higher edr_fname:

MANADA TILE edr_fadd1: 517 JOHN ST Actual: SAN JOSE, CA 95110 83 ft. City,State,Zip:

Region: CORTESE Facility County Code: 43

Reg By: **LTNKA** 43-0853 Reg Id:

Y134 **MANADA TILE** LUST S101303936 **HIST LUST** SSW **517 W SAINT JOHN ST** N/A SAN JOSE, CA 95110 1/4-1/2 Cortese

0.362 mi.

1913 ft. Site 2 of 6 in cluster Y

LUST REG 2: Relative: Higher Region:

Facility Id: Not reported Actual: Facility Status: Case Closed 83 ft. Case Number: 07S1E07Q10f

How Discovered: Not reported Leak Cause: Not reported Leak Source: Not reported Date Leak Confirmed: Not reported Oversight Program: LUST

2

Prelim. Site Assesment Wokplan Submitted: Not reported Preliminary Site Assesment Began: Not reported Pollution Characterization Began: Not reported Pollution Remediation Plan Submitted: Not reported Date Remediation Action Underway: Not reported Date Post Remedial Action Monitoring Began: Not reported

LUST SANTA CLARA:

Name: MANADA TILE

517 W SAINT JOHN ST Address:

SAN JOSE, CA City,State,Zip: Region: SANTA CLARA SCVWD ID: 07S1E07Q10F Date Closed: 05/30/1996 EDR Link ID: 07S1E07Q10F

CERS

Direction Distance

EDR ID Number Elevation Site Database(s) **EPA ID Number**

MANADA TILE (Continued) S101303936

LUST:

MANADA TILE Name:

517 W SAINT JOHN ST Address: City, State, Zip: SAN JOSE, CA 95110 Lead Agency: SANTA CLARA COUNTY LOP

Case Type: LUST Cleanup Site

Geo Track: http://geotracker.waterboards.ca.gov/profile_report.asp?global_id=T0608500864

Global Id: T0608500864 Latitude: 37.3339703644687 Longitude: -121.900777816772 Status: Completed - Case Closed

Status Date: 05/30/1996 UST Case Worker: RB Case Number: Not reported

SANTA CLARA COUNTY LOP Local Agency:

File Location: All Files are on GeoTracker or in the Local Agency Database

Local Case Number: Not reported Potential Media Affect: Soil Potential Contaminants of Concern: Gasoline Site History: Not reported

LUST:

Global Id: T0608500864

Contact Type: Regional Board Caseworker Contact Name: Regional Water Board

SAN FRANCISCO BAY RWQCB (REGION 2) Organization Name:

Address: 1515 CLAY ST SUITE 1400

City: **OAKLAND** Email: Not reported Phone Number: Not reported

Global Id: T0608500864

Contact Type: Local Agency Caseworker Contact Name: **UST CASE WORKER** SANTA CLARA COUNTY LOP Organization Name: Address: 1555 Berger Drive, Suite 300

City: SAN JOSE Email: Not reported 4089183400 Phone Number:

LUST:

Global Id: T0608500864 Action Type: Other 01/01/1990 Date: Action: Leak Reported

Global Id: T0608500864 **ENFORCEMENT** Action Type: 05/30/1996 Date:

Closure/No Further Action Letter Action:

Global Id: T0608500864 **RESPONSE** Action Type: 05/30/1996 Date:

Action: Other Report / Document

Direction Distance

Elevation Site Database(s) EPA ID Number

MANADA TILE (Continued) S101303936

LUST:

Global Id: T0608500864

Status: Open - Case Begin Date

Status Date: 01/01/1990

Global Id: T0608500864

Status: Completed - Case Closed

Status Date: 05/30/1996

HIST LUST SANTA CLARA:

Name: Manada Tile

Address: 517 W Saint John St

City: San Jose Region: SANTA CLARA

Region Code: 2

SCVWD ID: 07S1E07Q10

Oversite Agency: SCVWD

Date Listed: 1991-01-03 00:00:00 Closed Date: 1996-05-30 00:00:00

CORTESE:

Name: MANADA TILE

Address: 517 W SAINT JOHN ST City, State, Zip: SAN JOSE, CA 95110

Region: CORTESE
Envirostor Id: Not reported
Global ID: T0608500864

Site/Facility Type: LUST CLEANUP SITE

Cleanup Status: COMPLETED - CASE CLOSED

Status Date: Not reported Site Code: Not reported Latitude: Not reported Longitude: Not reported Owner: Not reported Enf Type: Not reported Swat R: Not reported Flag: active Order No: Not reported

Waste Discharge System No:

Effective Date:

Region 2:

WID Id:

Solid Waste Id No:

Waste Management Uit Name:

Not reported
Not reported
Not reported
Not reported
Active Open

CERS:

Name: MANADA TILE
Address: 517 W SAINT JOHN ST
City,State,Zip: SAN JOSE, CA 95110

Site ID: 220843 CERS ID: T0608500864

CERS Description: Leaking Underground Storage Tank Cleanup Site

Direction Distance

EDR ID Number Elevation Site Database(s) **EPA ID Number**

MANADA TILE (Continued) S101303936

Affiliation:

Affiliation Type Desc: Regional Board Caseworker

Entity Name: Regional Water Board - SAN FRANCISCO BAY RWQCB (REGION 2)

Entity Title: Not reported

1515 CLAY ST SUITE 1400 Affiliation Address:

OAKLAND Affiliation City: Affiliation State: CA

Affiliation Country: Not reported Affiliation Zip: Not reported Affiliation Phone: Not reported

Affiliation Type Desc: Local Agency Caseworker

Entity Name: UST CASE WORKER - SANTA CLARA COUNTY LOP

Entity Title: Not reported

1555 Berger Drive, Suite 300 Affiliation Address:

Affiliation City: SAN JOSE

Affiliation State: CA

Affiliation Country: Not reported Affiliation Zip: Not reported 4089183400 Affiliation Phone:

GRUTHFIELD PROPERTY Z135 **WSW 370 N MONTGOMERY**

1/4-1/2 SAN JOSE, CA 95110 0.369 mi.

1946 ft. Site 1 of 5 in cluster Z

Relative: Higher

Actual:

LUST REG 2: 83 ft.

2 Region:

Facility Id: Not reported Facility Status: Case Closed Case Number: 07S1E07L05f How Discovered: Not reported Leak Cause: Not reported Leak Source: Not reported Date Leak Confirmed: Not reported Oversight Program: LUST

Prelim. Site Assesment Wokplan Submitted: Not reported Preliminary Site Assesment Began: 11/25/1986 Pollution Characterization Began: 6/2/1999 Pollution Remediation Plan Submitted: Not reported Date Remediation Action Underway: Not reported Date Post Remedial Action Monitoring Began: 10/4/1999

LUST SANTA CLARA:

GRUTHFIELD PROPERTY Name: Address: 370 N MONTGOMERY

SAN JOSE, CA City,State,Zip: Region: SANTA CLARA SCVWD ID: 07S1E07L05F Date Closed: 04/27/2000 EDR Link ID: 07S1E07L05F

S103473074

N/A

LUST

HIST LUST

Cortese **CUPA Listings**

HAZMAT

CERS

CERS HAZ WASTE

HIST CORTESE

Direction Distance

EDR ID Number Elevation Site Database(s) **EPA ID Number**

GRUTHFIELD PROPERTY (Continued)

S103473074

LUST:

GRUTHFIELD PROPERTY Name: 370 N MONTGOMERY Address: City, State, Zip: SAN JOSE, CA 95110 Lead Agency: SANTA CLARA COUNTY LOP

Case Type: LUST Cleanup Site

Geo Track: http://geotracker.waterboards.ca.gov/profile_report.asp?global_id=T0608502082

Global Id: T0608502082 Latitude: 37.337107 Longitude: -121.904987

Completed - Case Closed Status:

Status Date: 04/27/2000 Case Worker: UST RB Case Number: Not reported

SANTA CLARA COUNTY LOP Local Agency:

File Location: All Files are on GeoTracker or in the Local Agency Database

Local Case Number: Not reported Potential Media Affect: Soil Potential Contaminants of Concern: Gasoline Site History: Not reported

LUST:

Global Id: T0608502082

Contact Type: Regional Board Caseworker Contact Name: Regional Water Board

SAN FRANCISCO BAY RWQCB (REGION 2) Organization Name:

Address: 1515 CLAY ST SUITE 1400

City: **OAKLAND** Email: Not reported Phone Number: Not reported

Global Id: T0608502082

Contact Type: Local Agency Caseworker Contact Name: **UST CASE WORKER** SANTA CLARA COUNTY LOP Organization Name: Address: 1555 Berger Drive, Suite 300

City: SAN JOSE Email: Not reported 4089183400 Phone Number:

LUST:

Global Id: T0608502082 Action Type: Other 05/31/1994 Date: Action: Leak Reported

Global Id: T0608502082 **ENFORCEMENT** Action Type: Date: 04/27/2000

Closure/No Further Action Letter Action:

Global Id: T0608502082 Action Type: **ENFORCEMENT** 01/08/1999 Date: Action: Staff Letter - #27020

Global Id: T0608502082

Direction Distance Elevation

levation Site Database(s) EPA ID Number

GRUTHFIELD PROPERTY (Continued)

S103473074

EDR ID Number

Action Type: ENFORCEMENT
Date: 10/05/1999
Action: Staff Letter - #27030

 Global Id:
 T0608502082

 Action Type:
 ENFORCEMENT

 Date:
 02/24/1999

 Action:
 Staff Letter - #27023

 Global Id:
 T0608502082

 Action Type:
 ENFORCEMENT

 Date:
 06/02/1999

 Action:
 Staff Letter - #27026

 Global Id:
 T0608502082

 Action Type:
 RESPONSE

 Date:
 04/25/2000

Action: Other Report / Document

 Global Id:
 T0608502082

 Action Type:
 REMEDIATION

 Date:
 05/31/1994

 Action:
 Excavation

 Global Id:
 T0608502082

 Action Type:
 RESPONSE

 Date:
 02/22/1999

Action: Soil and Water Investigation Workplan

Global Id: T0608502082
Action Type: RESPONSE
Date: 04/15/2000

Action: Monitoring Report - Quarterly

 Global Id:
 T0608502082

 Action Type:
 RESPONSE

 Date:
 04/05/1999

Action: Soil and Water Investigation Workplan

 Global Id:
 T0608502082

 Action Type:
 RESPONSE

 Date:
 07/20/1999

Action: Soil and Water Investigation Report

LUST:

Global Id: T0608502082

Status: Open - Case Begin Date

Global Id: T0608502082

Status: Open - Site Assessment

Status Date: 11/25/1986

Global Id: T0608502082

Status: Open - Site Assessment

Status Date: 06/02/1999

Direction Distance

Elevation Site Database(s) EPA ID Number

GRUTHFIELD PROPERTY (Continued)

S103473074

EDR ID Number

Global Id: T0608502082

Status: Open - Verification Monitoring

Status Date: 10/04/1999

Global Id: T0608502082

Status: Completed - Case Closed

Status Date: 04/27/2000

HIST LUST SANTA CLARA:

Name: Gruthfield Property Address: 370 N Montgomery

City: San Jose Region: SANTA CLARA

Region Code:

SCVWD ID: 07S1E07L05 Oversite Agency: SCVWD

Date Listed: 1995-01-01 00:00:00 Closed Date: 2000-04-27 00:00:00

CERS HAZ WASTE:

Name: T & S PRODUCE CO INC Address: 370 N MONTGOMERY ST City,State,Zip: SAN JOSE, CA 95110

 Site ID:
 73081

 CERS ID:
 10352293

CERS Description: Hazardous Waste Generator

CORTESE:

Name: GRUTHFIELD PROPERTY
Address: 370 N MONTGOMERY
City,State,Zip: SAN JOSE, CA 95110

Region: CORTESE
Envirostor Id: Not reported
Global ID: T0608502082

Site/Facility Type: LUST CLEANUP SITE

Cleanup Status: COMPLETED - CASE CLOSED

Status Date: Not reported Site Code: Not reported Latitude: Not reported Longitude: Not reported Owner: Not reported Not reported Enf Type: Swat R: Not reported Flag: active Order No: Not reported Waste Discharge System No: Not reported Not reported Effective Date: Region 2: Not reported Not reported WID Id:

WID Id: Not reported Solid Waste Id No: Not reported Waste Management Uit Name: Not reported File Name: Active Open

CUPA SANTA CLARA:

Direction Distance

Elevation Site Database(s) EPA ID Number

GRUTHFIELD PROPERTY (Continued)

S103473074

EDR ID Number

Name: T & S PRODUCE CO INC
Address: 370 N MONTGOMERY ST
City,State,Zip: SAN JOSE, CA 95110
Region: SANTA CLARA

PE#: Not reported

Program Description: HMBP FACILITY, 1-3 CHEMICALS

 Latitude:
 37.336445

 Longitude:
 -121.904276

 Record ID:
 PR0390051

 Facility ID:
 FA0255830

Name: T & S PRODUCE CO INC
Address: 370 N MONTGOMERY ST
City,State,Zip: SAN JOSE, CA 95110
Region: SANTA CLARA

PE#: 2201

Program Description: GENERATES WASTE OIL ONLY

 Latitude:
 37.336445

 Longitude:
 -121.904276

 Record ID:
 PR0373607

 Facility ID:
 FA0255830

HIST CORTESE:

edr_fname: GRUTHFIELD PROPERTY
edr_fadd1: 370 MONTGOMERY
City,State,Zip: SAN JOSE, CA 95110

Region: CORTESE
Facility County Code: 43
Reg By: LTNKA
Reg Id: 43-2267

SAN JOSE HAZMAT:

Name: T&S PRODUCE CO. INC Address: 370 N MONTGOMERY ST City,State,Zip: SAN JOSE, CA 95110

Region: SAN JOSE File Num: 409883

Class: Auto Wrecking/Misc Simple Facility

CERS:

 Name:
 T & S PRODUCE CO INC

 Address:
 370 N MONTGOMERY ST

 City, State, Zip:
 SAN JOSE, CA 95110

 Site ID:
 73081

 CERS ID:
 10352293

CERS Description: Chemical Storage Facilities

Violations:

Site ID: 73081

Site Name: T & S PRODUCE CO INC

Violation Date: 3/10/2017

Citation: HSC 6.5 Multiple - California Health and Safety Code, Chapter 6.5,

Section(s) Multiple

Violation Description: Hazardous Waste Generator Program - Administration/Documentation -

General

Violation Notes: Returned to compliance on 04/17/2017. Facility did not correct or

Direction Distance

Elevation Site Database(s) EPA ID Number

GRUTHFIELD PROPERTY (Continued)

S103473074

EDR ID Number

submit a response to the 11/7/2012 inspection report.

Violation Division: Santa Clara County Environmental Health

Violation Program: HW Violation Source: CERS

Site ID: 73081

Site Name: T & S PRODUCE CO INC

Violation Date: 3/10/2017

Citation: 40 CFR 1 265.31 - U.S. Code of Federal Regulations, Title 40, Chapter

1, Section(s) 265.31

Violation Description: Failure to maintain and operate the facility to minimize the

possibility of a fire, explosion, or any unplanned sudden or

non-sudden release of hazardous waste or hazardous waste constituents to air, soil, or surface water which could threaten human health or

the environment.

Violation Notes: Returned to compliance on 04/17/2017. The secondary containment of the

used oil drum was filled with empty new oil containers. Remove the containers and keep the secondary containment clean and available to

accept any potential spills or leaks.

Violation Division: Santa Clara County Environmental Health

Violation Program: HW
Violation Source: CERS

Site ID: 73081

Site Name: T & S PRODUCE CO INC

Violation Date: 3/10/2017

Citation: HSC 6.5 Multiple - California Health and Safety Code, Chapter 6.5,

Section(s) Multiple

Violation Description: Hazardous Waste Generator Program - Administration/Documentation -

General

Violation Notes: Returned to compliance on 04/17/2017. Facility could not produce used

oil pickup receipts. Locate and submit the last pickup receipt with the response to this report. Ensure 3 years worth of receipts are

available for review.

Violation Division: Santa Clara County Environmental Health

Violation Program: HW
Violation Source: CERS

Site ID: 73081

Site Name: T & S PRODUCE CO INC

Violation Date: 3/10/2017

Citation: 22 CCR 12 66262.12 - California Code of Regulations, Title 22, Chapter

12, Section(s) 66262.12

Violation Description: Failure to obtain an Identification Number prior to treating, storing,

disposing of, transporting or offering for transportation any

hazardous waste.

Violation Notes: Returned to compliance on 04/17/2017. Facility does not have an EPA ID

number. Obtain an EPA ID number and keep it active while generating hazardous waste. Assisted with DTSC form 1358 completion during the

inspection.

Violation Division: Santa Clara County Environmental Health

Violation Program: HW
Violation Source: CERS

Evaluation:

Eval General Type: Compliance Evaluation Inspection

Eval Date: 03-10-2017

Direction Distance

EDR ID Number Elevation Site Database(s) **EPA ID Number**

GRUTHFIELD PROPERTY (Continued)

S103473074

Violations Found: No

Eval Type: Routine done by local agency

Eval Notes: Facility is a produce warehousing and distribution business. Current

FrontCounter submittal on 1/9/2017 has been accepted. Currently only

storing used oil (55 gallons) in HMBP quantities.

Eval Division: Santa Clara County Environmental Health

HMRRP Eval Program: Eval Source: **CERS**

Eval General Type: Compliance Evaluation Inspection

Eval Date: 03-10-2017 Violations Found: Yes

Eval Type: Routine done by local agency

Eval Notes: Facility is a produce warehousing and distribution business. Used oil

generated from vehicle maintenance. Currently generating one 55 gallon

drum of used oil and operating under point of generation rules. Corrected Minors: G020: Marking of Hazardous Waste G023: Open

Container eMail: joey 614@yahoo.com Santa Clara County Environmental Health

Eval Division: HW

Eval Program: Eval Source: **CERS**

Coordinates:

73081 Site ID:

Facility Name: T & S PRODUCE CO INC

Env Int Type Code: HWG Program ID: 10352293 Coord Name: Not reported

Ref Point Type Desc: Center of a facility or station.

Latitude: 37.336920 Longitude: -121.904520

Affiliation:

Affiliation Type Desc: Facility Mailing Address Entity Name: Mailing Address Entity Title: Not reported

370 N MONTGOMERY ST Affiliation Address:

SAN JOSE Affiliation City: Affiliation State: CA

Affiliation Country: Not reported Affiliation Zip: 95110 Affiliation Phone: Not reported

CUPA District Affiliation Type Desc:

Entity Name: Santa Clara County Environmental Health

Entity Title: Not reported

Affiliation Address: 1555 Berger Drive, Suite 300

Affiliation City: San Jose Affiliation State: CA

Affiliation Country: Not reported Affiliation Zip: 95112-2716 Affiliation Phone: (408) 918-3400

Legal Owner Affiliation Type Desc: Entity Name: LIEN. DU Entity Title: Not reported

Direction Distance

EDR ID Number Elevation Site Database(s) **EPA ID Number**

GRUTHFIELD PROPERTY (Continued)

S103473074

Affiliation Address: 370 N MONTGOMERY ST

Affiliation City: SAN JOSE

Affiliation State: CA

Affiliation Country: **United States** Affiliation Zip: 95110

Affiliation Phone: (408) 204-0388

Affiliation Type Desc: **Environmental Contact**

Entity Name: Du Lien **Entity Title:** Not reported

Affiliation Address: 370 North Montgomery Street

Affiliation City: San Jose Affiliation State: CA

Affiliation Country: Not reported Affiliation Zip: 95110 Affiliation Phone: Not reported

Parent Corporation Affiliation Type Desc: T & S PRODUCE CO INC Entity Name:

Entity Title: Not reported Affiliation Address: Not reported Affiliation City: Not reported Affiliation State: Not reported Affiliation Country: Not reported Not reported Affiliation Zip: Affiliation Phone: Not reported

Affiliation Type Desc: Property Owner **Entity Name:** Sen Troung Entity Title: Not reported Affiliation Address: Not reported Affiliation City: Not reported Affiliation State: Not reported Affiliation Country: **United States** Not reported Affiliation Zip: Affiliation Phone: (408) 226-2332

Affiliation Type Desc: **Document Preparer**

Entity Name: Du Lien Entity Title: Not reported Affiliation Address: Not reported Affiliation City: Not reported Affiliation State: Not reported Affiliation Country: Not reported Affiliation Zip: Not reported Affiliation Phone: Not reported

Affiliation Type Desc: Identification Signer

Entity Name: Du Lien Entity Title: Owner Affiliation Address: Not reported Affiliation City: Not reported Affiliation State: Not reported Affiliation Country: Not reported Affiliation Zip: Not reported Affiliation Phone: Not reported

Direction Distance

EDR ID Number Elevation Site Database(s) **EPA ID Number**

GRUTHFIELD PROPERTY (Continued)

S103473074

Affiliation Type Desc: Operator LIEN, DU **Entity Name:** Entity Title: Not reported Affiliation Address: Not reported Affiliation City: Not reported Affiliation State: Not reported Affiliation Country: Not reported Affiliation Zip: Not reported Affiliation Phone: (408) 204-0388

GRUTHFIELD PROPERTY Name: 370 N MONTGOMERY Address: City,State,Zip: SAN JOSE, CA 95110

Site ID: 189198 CERS ID: T0608502082

CERS Description: Leaking Underground Storage Tank Cleanup Site

Affiliation:

Affiliation Type Desc: Regional Board Caseworker

Entity Name: Regional Water Board - SAN FRANCISCO BAY RWQCB (REGION 2)

Entity Title: Not reported

Affiliation Address: 1515 CLAY ST SUITE 1400

Affiliation City: OAKLAND Affiliation State: CA Affiliation Country: Not reported

Affiliation Zip: Not reported Affiliation Phone: Not reported

Affiliation Type Desc: Local Agency Caseworker

UST CASE WORKER - SANTA CLARA COUNTY LOP Entity Name:

Entity Title: Not reported

Affiliation Address: 1555 Berger Drive, Suite 300

Affiliation City: SAN JOSE Affiliation State: CA

Affiliation Country: Not reported Affiliation Zip: Not reported Affiliation Phone: 4089183400

Z136 **AC LABEL CO** SEMS-ARCHIVE 1000275747 350 N MONTGOMERY ST **WSW** LUST CAD981693492

1/4-1/2 SAN JOSE, CA 95110

HIST UST 0.372 mi. **RCRA NonGen / NLR** 1965 ft. Site 2 of 5 in cluster Z

FINDS ECHO Relative: **CUPA Listings** Higher **EMI** Actual: **HAZNET** 83 ft. **HAZMAT**

HWTS

SEMS Archive:

Site ID: 0902512 EPA ID: CAD981693492 Name: AC LABEL CO

350 N MONTGOMERY ST Address:

Address 2: Not reported

Direction Distance

EDR ID Number Elevation Site Database(s) **EPA ID Number**

AC LABEL CO (Continued)

1000275747

SAN JOSE, CA 95110 City, State, Zip:

Cong District: 10 FIPS Code: 06085 FF: Ν

NPL: Not on the NPL

Non NPL Status: NFRAP-Site does not qualify for the NPL based on existing information

SEMS Archive Detail:

09 Region: Site ID: 0902512 EPA ID: CAD981693492 AC LABEL CO Site Name:

NPL: Ν FF: Ν OU: 00 Action Code: VS **ARCH SITE** Action Name:

SEQ: Start Date: Not reported Finish Date: 1991-10-11 04:00:00

Not reported Qual: EPA Perf In-Hse **Current Action Lead:**

Region: 09 Site ID: 0902512 EPA ID: CAD981693492 Site Name: AC LABEL CO

NPL: Ν FF: Ν OU: 00 Action Code: SI Action Name: SI SEQ: 2

Start Date: Not reported Finish Date: 1991-10-11 04:00:00

Qual: Ν

Current Action Lead: EPA Perf

Region: 09 Site ID: 0902512 EPA ID: CAD981693492 Site Name: AC LABEL CO

NPL: FF: Ν OU: 00 Action Code: PΑ Action Name: PΑ SEQ:

1987-02-01 05:00:00 Start Date: Finish Date: 1987-02-01 05:00:00

Qual:

Current Action Lead: EPA Perf

Region: 09 Site ID: 0902512 EPA ID: CAD981693492 Site Name: AC LABEL CO

NPL: Ν

Direction Distance

EDR ID Number Elevation Site Database(s) **EPA ID Number**

AC LABEL CO (Continued)

1000275747

FF: Ν OU: 00 Action Code: SI Action Name: SI SEQ:

Start Date: Not reported Finish Date: 1987-07-01 04:00:00

Qual: Н Current Action Lead: **EPA Perf**

Region: 09 Site ID: 0902512 EPA ID: CAD981693492 Site Name: AC LABEL CO

NPL: FF: Ν OU: 00 Action Code: DS **DISCVRY** Action Name:

SEQ:

Start Date: 1987-01-01 05:00:00 1987-01-01 05:00:00 Finish Date: Qual: Not reported **Current Action Lead:** Other

LUST SANTA CLARA:

Name: A. C. LABEL

350 N MONTGOMERY ST Address:

City,State,Zip: SAN JOSE, CA Region: SANTA CLARA SCVWD ID: 07S1E07K01F Date Closed: Not reported EDR Link ID: 07S1E07K01F

HIST UST:

AC LABEL CO Name:

350 N MONTGOMERY ST Address: City,State,Zip: SAN JOSE, CA 95110

File Number: Not reported URL: Not reported Region: STATE Facility ID: 0000000987

Facility Type: Other

Other Type: LABEL COMPANY Contact Name: Not reported 4089984848 Telephone:

LEWIS & JAMES DIBONA & RICHARD Owner Name:

Owner Address: 350 NO MONTGOMERY ST. Owner City, St, Zip: SAN JOSE, CA 95110

Total Tanks: 0002

Tank Num: 001 Container Num: 350-1 Year Installed: Not reported Tank Capacity: 00006000

Distance

Elevation Site Database(s) EPA ID Number

AC LABEL CO (Continued) 1000275747

Tank Used for:
Type of Fuel:
Container Construction Thickness:
Leak Detection:
Not reported
None

002 Tank Num: 350-2 Container Num: Year Installed: Not reported Tank Capacity: 00006000 Tank Used for: Not reported Type of Fuel: Not reported Container Construction Thickness: Not reported Leak Detection: None

RCRA NonGen / NLR:

Federal Universal Waste:

Date Form Received by Agency: 1981-12-29 00:00:00.0

Handler Name: AC LABEL CO

Handler Address: 350 NO MONTGOMERY
Handler City,State,Zip: SAN JOSE, CA 95110
EPA ID: CAD981693492

Contact Name: ENVIRONMENTAL MANAGER
Contact Address: 350 NO MONTGOMERY
Contact City, State, Zip: SAN JOSE, CA 95110

Contact Telephone: 408-998-4848
Contact Fax: Not reported
Contact Email: Not reported
Contact Title: Not reported
EPA Region: 09
Land Type: Other

Federal Waste Generator Description: Not a generator, verified

Non-Notifier:

Biennial Report Cycle:

Accessibility:

Active Site Indicator:

Not reported

Not reported

Not reported

Not reported

State District Owner: CA State District: 2

Mailing Address:350 NO MONTGOMERY STMailing City,State,Zip:SAN JOSE, CA 95110Owner Name:LEWIS DI BONA

Owner Type: Private

Operator Name: NOT REQUIRED

Operator Type: Private Short-Term Generator Activity: No Importer Activity: No Mixed Waste Generator: No Transporter Activity: No Transfer Facility Activity: No Recycler Activity with Storage: No Small Quantity On-Site Burner Exemption: No Smelting Melting and Refining Furnace Exemption: No **Underground Injection Control:** No Off-Site Waste Receipt: No Universal Waste Indicator: No Universal Waste Destination Facility: No

Active Site Fed-Reg Treatment Storage and Disposal Facility: Not reported Active Site Converter Treatment storage and Disposal Facility: Not reported

No

Map ID MAP FINDINGS
Direction

Distance Elevation Site

ation Site Database(s) EPA ID Number

AC LABEL CO (Continued) 1000275747

Active Site State-Reg Treatment Storage and Disposal Facility: Not reported

Active Site State-Reg Handler: --

Federal Facility Indicator: Not reported

Hazardous Secondary Material Indicator: NN

Sub-Part K Indicator: Not reported

Commercial TSD Indicator: No

Treatment Storage and Disposal Type: Not reported 2018 GPRA Permit Baseline: Not on the Baseline 2018 GPRA Renewals Baseline: Not on the Baseline Permit Renewals Workload Universe: Not reported Permit Workload Universe: Not reported Permit Progress Universe: Not reported Post-Closure Workload Universe: Not reported Closure Workload Universe: Not reported

202 GPRA Corrective Action Baseline:

Corrective Action Workload Universe:

Subject to Corrective Action Universe:

No
Non-TSDFs Where RCRA CA has Been Imposed Universe:

TSDFs Potentially Subject to CA Under 3004 (u)/(v) Universe:

TSDFs Only Subject to CA under Discretionary Auth Universe:

No

Corrective Action Priority Ranking: No NCAPS ranking

Environmental Control Indicator:

Institutional Control Indicator:

No
Human Exposure Controls Indicator:

N/A
Groundwater Controls Indicator:

N/A

Operating TSDF Universe:

Full Enforcement Universe:

Not reported

Not reported

Significant Non-Complier Universe: No Unaddressed Significant Non-Complier Universe: No Addressed Significant Non-Complier Universe: No Significant Non-Complier With a Compliance Schedule Universe: No

Financial Assurance Required: Not reported

Handler Date of Last Change: 2002-06-27 03:31:07.0

Recognized Trader-Importer:

Recognized Trader-Exporter:

No
Importer of Spent Lead Acid Batteries:

No
Exporter of Spent Lead Acid Batteries:

No

Recycler Activity Without Storage:

Manifest Broker:

Sub-Part P Indicator:

Not reported

Not reported

Not reported

Handler - Owner Operator:

Owner/Operator Indicator: Owner

Owner/Operator Name: LEWIS DI BONA

Legal Status: Private
Date Became Current: Not reported
Date Ended Current: Not reported
Owner/Operator Address: NOT REQUIRED

Owner/Operator City, State, Zip: NOT REQUIRED, ME 99999

Owner/Operator Telephone: 415-555-1212
Owner/Operator Telephone Ext: Not reported
Owner/Operator Fax: Not reported
Owner/Operator Email: Not reported

Owner/Operator Indicator: Operator

Owner/Operator Name: NOT REQUIRED

Distance Elevation S

vation Site Database(s) EPA ID Number

AC LABEL CO (Continued) 1000275747

Legal Status: Private
Date Became Current: Not reported
Date Ended Current: Not reported
Owner/Operator Address: NOT REQUIRED

Owner/Operator City, State, Zip: NOT REQUIRED, ME 99999

Owner/Operator Telephone: 415-555-1212
Owner/Operator Telephone Ext: Not reported
Owner/Operator Fax: Not reported
Owner/Operator Email: Not reported

Historic Generators:

Receive Date: 1981-12-29 00:00:00.0

Handler Name: AC LABEL CO

Federal Waste Generator Description: Not a generator, verified

State District Owner:

CA

Large Quantity Handler of Universal Waste:

No

Recognized Trader Importer:

No

Recognized Trader Exporter:

No

Spent Lead Acid Battery Importer:

No

Spent Lead Acid Battery Exporter:

No

Current Record:

Yes

Non Storage Recycler Activity: Not reported Electronic Manifest Broker: Not reported

List of NAICS Codes and Descriptions:

NAICS Code: 333993

NAICS Description: PACKAGING MACHINERY MANUFACTURING

Facility Has Received Notices of Violations:

Violations: No Violations Found

Evaluation Action Summary:

Evaluations: No Evaluations Found

FINDS:

Registry ID: 110001197204

Click Here:

Environmental Interest/Information System:

RCRAInfo is a national information system that supports the Resource Conservation and Recovery Act (RCRA) program through the tracking of events and activities related to facilities that generate, transport, and treat, store, or dispose of hazardous waste. RCRAInfo allows RCRA program staff to track the notification, permit, compliance, and corrective action activities required under RCRA.

<u>Click this hyperlink</u> while viewing on your computer to access additional FINDS: detail in the EDR Site Report.

ECHO:

Envid: 1000275747 Registry ID: 110001197204

DFR URL: http://echo.epa.gov/detailed-facility-report?fid=110001197204

Name: AC LABEL CO

Direction Distance

EDR ID Number Elevation Site Database(s) **EPA ID Number**

AC LABEL CO (Continued) 1000275747

Address: 350 NO MONTGOMERY SAN JOSE, CA 95110 City,State,Zip:

CUPA SANTA CLARA:

ALL FOREIGN AUTO CENTER INC Name:

350 N MONTGOMERY ST Address: SAN JOSE, CA 95110 City, State, Zip: SANTA CLARA Region: PE#: Not reported

Program Description: HMBP FACILITY, 1-3 CHEMICALS

37.336226 Latitude: Longitude: -121.904026 Record ID: PR0396712 Facility ID: FA0251076

ALL FOREIGN AUTO CENTER INC Name:

350 N MONTGOMERY ST Address: City, State, Zip: SAN JOSE, CA 95110 Region: SANTA CLARA

PE#: 2205

Program Description: GENERATES 100 KG YR TO <5 TONS/YR

Latitude: 37.336226 Longitude: -121.904026 Record ID: PR0364341 Facility ID: FA0251076

EMI:

AC LABEL/BERRYMAN PRODUCTS Name:

Address: 350 N MONTGOMERY City,State,Zip: SAN JOSE, CA 95110

Year: 1990 County Code: 43 Air Basin: SF Facility ID: 5418 Air District Name: ВА SIC Code: 4953

BAY AREA AQMD Air District Name: Community Health Air Pollution Info System: Not reported Consolidated Emission Reporting Rule: Not reported

Total Organic Hydrocarbon Gases Tons/Yr: 0 Reactive Organic Gases Tons/Yr: 0 Carbon Monoxide Emissions Tons/Yr: 0 NOX - Oxides of Nitrogen Tons/Yr: 0 SOX - Oxides of Sulphur Tons/Yr: 0 Particulate Matter Tons/Yr: 0 Part. Matter 10 Micrometers and Smllr Tons/Yr:0

HAZNET:

AC LABEL CO Name:

Address: 350 NO MONTGOMERY

Address 2: Not reported

City,State,Zip: SAN JOSE, CA 951100000

Contact: NONDELIVERABLE 6/93 FEE FORM

Telephone:

Mailing Name: Not reported

350 NO MONTGOMERY ST Mailing Address:

Direction Distance

EDR ID Number Elevation Site Database(s) **EPA ID Number**

AC LABEL CO (Continued) 1000275747

Year: 1996

Gepaid: CAD981693492 TSD EPA ID: WAD980978142

CA Waste Code: 212 - Oxygenated solvents (acetone, butanol, ethyl acetate, etc.)

Disposal Method: R01 - Recycler Tons: 2.8875

Year: 1995

Gepaid: CAD981693492 TSD EPA ID: WAD980978142

CA Waste Code: 212 - Oxygenated solvents (acetone, butanol, ethyl acetate, etc.)

Disposal Method: R01 - Recycler

Tons: 1.2045

Year: 1995

Gepaid: CAD981693492 TSD EPA ID: WAD980978142

CA Waste Code: 212 - Oxygenated solvents (acetone, butanol, ethyl acetate, etc.)

Disposal Method:

0.9075 Tons:

Year: 1994

Gepaid: CAD981693492 TSD EPA ID: CAD059494310

CA Waste Code: 343 - Unspecified organic liquid mixture

Disposal Method: D99 - Disposal, Other Tons:

0.187 Year: 1993

CAD981693492 Gepaid: TSD EPA ID: CAD009452657

CA Waste Code: 212 - Oxygenated solvents (acetone, butanol, ethyl acetate, etc.)

Disposal Method: R01 - Recycler Tons: 0.1815

Year: 1992

Gepaid: CAD981693492 TSD EPA ID: CAD009452657

CA Waste Code: 214 - Unspecified solvent mixture

Disposal Method: D99 - Disposal, Other

Tons: 0.688

Year: 1992

Gepaid: CAD981693492 TSD EPA ID: CAD009452657

CA Waste Code: 212 - Oxygenated solvents (acetone, butanol, ethyl acetate, etc.)

Disposal Method: D99 - Disposal, Other

Tons: 0.8131

Year: 1991

Gepaid: CAD981693492 TSD EPA ID: CAD009452657

CA Waste Code: 214 - Unspecified solvent mixture

Disposal Method: D99 - Disposal, Other

Tons: 0.4587

Year: 1991

Direction Distance

Elevation Site Database(s) EPA ID Number

AC LABEL CO (Continued) 1000275747

 Gepaid:
 CAD981693492

 TSD EPA ID:
 CAD009452657

CA Waste Code: 214 - Unspecified solvent mixture

Disposal Method: D99 - Disposal, Other

Tons: 0.6255

Year: 1990

 Gepaid:
 CAD981693492

 TSD EPA ID:
 CAD009452657

CA Waste Code: 214 - Unspecified solvent mixture

Disposal Method: Tons: 0

Click this hyperlink while viewing on your computer to access 18 additional CA HAZNET: record(s) in the EDR Site Report.

Additional Info:

Year: 1994

Gen EPA ID: CAD981693492

Shipment Date: 19940425 Creation Date: 3/25/1996 0:00:00 Receipt Date: 19940426 Manifest ID: 93153226 Trans EPA ID: CAD000603738 Trans Name: Not reported Trans 2 EPA ID: Not reported Trans 2 Name: Not reported TSDF EPA ID: CAD059494310

TSDF EPA ID: CAD059494310

Trans Name: Not reported

TSDF Alt EPA ID: CAD059494310

TSDF Alt Name: Not reported

Waste Code Description: 343 - Unspecified organic liquid mixture

RCRA Code: Not reported
Meth Code: D99 - Disposal, Other

Quantity Tons:0.187Waste Quantity:55Quantity Unit:G

Additional Code 1:

Additional Code 2:

Additional Code 3:

Additional Code 4:

Additional Code 4:

Additional Code 5:

Not reported

Not reported

Additional Info:

Year: 1995

Gen EPA ID: CAD981693492

Shipment Date: 19951205

 Creation Date:
 7/26/1996 0:00:00

 Receipt Date:
 19951218

 Manifest ID:
 92878702

 Trans EPA ID:
 CAD076548635

 Trans Name:
 Not reported

 Trans 2 EPA ID:
 Not reported

EDR ID Number

Direction Distance Elevation

stance EDR ID Number evation Site Database(s) EPA ID Number

AC LABEL CO (Continued)

1000275747

Trans 2 Name:
TSDF EPA ID:
WAD980978142
Trans Name:
Not reported
What reported

Waste Code Description: 212 - Oxygenated solvents (acetone, butanol, ethyl acetate, etc.

RCRA Code: Not reported
Meth Code: R01 - Recycler

Quantity Tons: 0.66
Waste Quantity: 200
Quantity Unit: G

Additional Code 1: Not reported Additional Code 2: Not reported Additional Code 3: Not reported Additional Code 4: Not reported Additional Code 5: Not reported

Shipment Date: 19950714

Creation Date: 11/13/1995 0:00:00

Receipt Date: 19950730 Manifest ID: 95178010 Trans EPA ID: CAD063547996 Trans Name: Not reported Trans 2 EPA ID: Not reported Trans 2 Name: Not reported TSDF EPA ID: WAD980978142 Trans Name: Not reported TSDF Alt EPA ID: Not reported TSDF Alt Name: Not reported

Waste Code Description: 212 - Oxygenated solvents (acetone, butanol, ethyl acetate, etc.

RCRA Code:

Meth Code:

Quantity Tons:

Waste Quantity:

Quantity Unit:

RCRA Code:

Not reported

0.9075

275

G

Additional Code 1: Not reported Additional Code 2: Not reported Additional Code 3: Not reported Additional Code 4: Not reported Additional Code 5: Not reported Not reported

Shipment Date: 19950504

Creation Date: 10/24/1995 0:00:00

Receipt Date: 19950511 Manifest ID: 93473724 Trans EPA ID: WA0000998518 Trans Name: Not reported Trans 2 EPA ID: Not reported Trans 2 Name: Not reported TSDF EPA ID: WAD980978142 Trans Name: Not reported TSDF Alt EPA ID: Not reported TSDF Alt Name: Not reported

Waste Code Description: 212 - Oxygenated solvents (acetone, butanol, ethyl acetate, etc.

RCRA Code: Not reported
Meth Code: R01 - Recycler
Quantity Tons: 0.5445

Direction Distance

EDR ID Number Elevation Site Database(s) **EPA ID Number**

AC LABEL CO (Continued)

Waste Quantity: 165 Quantity Unit: G

Additional Code 1: Not reported Additional Code 2: Not reported Additional Code 3: Not reported Additional Code 4: Not reported Additional Code 5: Not reported

Additional Info:

Year: 1996

Gen EPA ID: CAD981693492

Shipment Date: 19960415

Creation Date: 10/16/1996 0:00:00

Receipt Date: 19960425 Manifest ID: 92878730 Trans EPA ID: CAD076548635 Trans Name: Not reported Trans 2 EPA ID: Not reported Trans 2 Name: Not reported TSDF EPA ID: WAD980978142 Trans Name: Not reported TSDF Alt EPA ID: Not reported TSDF Alt Name: Not reported

212 - Oxygenated solvents (acetone, butanol, ethyl acetate, etc. Waste Code Description:

RCRA Code: Not reported R01 - Recycler Meth Code:

Quantity Tons: 2.2275 Waste Quantity: 675 Quantity Unit: G

Additional Code 1: Not reported Additional Code 2: Not reported Additional Code 3: Not reported Additional Code 4: Not reported Additional Code 5: Not reported

Shipment Date: 19960221

Creation Date: 10/10/1996 0:00:00

19960222 Receipt Date: Manifest ID: 95130886 Trans EPA ID: CAD076548635 Trans Name: Not reported Trans 2 EPA ID: Not reported Trans 2 Name: Not reported TSDF EPA ID: WAD980978142 Trans Name: Not reported TSDF Alt EPA ID: Not reported TSDF Alt Name: Not reported

Waste Code Description: 212 - Oxygenated solvents (acetone, butanol, ethyl acetate, etc.

RCRA Code: Not reported Meth Code: R01 - Recycler

Quantity Tons: 0.66 200 Waste Quantity: Quantity Unit:

Additional Code 1: Not reported Additional Code 2: Not reported Additional Code 3: Not reported 1000275747

Direction Distance

Elevation Site Database(s) EPA ID Number

AC LABEL CO (Continued) 1000275747

Additional Code 4: Not reported Additional Code 5: Not reported

Additional Info:

Year: 1993

Gen EPA ID: CAD981693492

Shipment Date: 19930126

Creation Date: 9/15/1995 0:00:00 Receipt Date: 19930128 Manifest ID: 92699348 Trans EPA ID: CAD010925576 Trans Name: Not reported Trans 2 EPA ID: Not reported Trans 2 Name: Not reported TSDF EPA ID: CAD009452657 Trans Name: Not reported TSDF Alt EPA ID: Not reported

TSDF Alt Name: Not reported
Waste Code Description: 212 - Oxygenated solvents (acetone, butanol, ethyl acetate, etc.

RCRA Code:

Meth Code:

Quantity Tons:

Not reported

R01 - Recycler

0.1815

Waste Quantity: 55
Quantity Unit: G

Additional Code 1: Not reported Additional Code 2: Not reported Additional Code 3: Not reported Additional Code 4: Not reported Additional Code 5: Not reported

SAN JOSE HAZMAT:

Name: ALL FOREIGN AUTO CENTER I Address: 350 N MONTGOMERY ST City,State,Zip: SAN JOSE, CA 95110

Region: SAN JOSE File Num: 401905 Class: Auto Repair

HWTS:

Name: AC LABEL CO

Address: 350 NO MONTGOMERY

Address 2: Not reported

City,State,Zip: SAN JOSE, CA 951100000

 EPA ID:
 CAD981693492

 Inactive Date:
 06/30/1993

 Create Date:
 04/10/1987

 Last Act Date:
 08/10/2004

 Mailing Name:
 Not reported

Mailing Address: 350 NO MONTGOMERY ST

Mailing Address 2: Not reported

Mailing City, State, Zip: SAN JOSE, CA 951100000

Owner Name: --Owner Address: ---

Owner Address 2: Not reported Owner City, State, Zip: --, 99 --

EDR ID Number

Direction Distance

Distance EDR ID Number EDevation Site EDR ID Number Database(s) EPA ID Number

AC LABEL CO (Continued) 1000275747

Contact Name: NONDELIVERABLE 6/93 FEE FORM

Contact Address:

Contact Address 2: Not reported City, State, Zip: --, 99 --

Z137 AC LABEL CO/BERRYMAN PRODUCTS CPS-SLIC S106235104
WSW 350 NORTH MONTGOMERY ST N/A

1/4-1/2 SAN JOSE, CA

0.372 mi.

1965 ft. Site 3 of 5 in cluster Z

Relative: SLIC REG 2: Higher Region:

Actual: Facility ID: SL18217597

83 ft. Facility Status: Post remedial action monitoring

Date Closed: Not reported

Local Case #: Not reported
How Discovered: RPR

Leak Cause: Not reported Leak Source: Not reported Date Confirmed: Not reported

Date Prelim Site Assmnt Workplan Submitted: Not reported Date Preliminary Site Assessment Began: Not reported Date Pollution Characterization Began: Not reported Date Remediation Plan Submitted: Not reported Date Remedial Action Underway: Not reported Date Post Remedial Action Monitoring Began: Not reported

Z138 A C LABEL/BERRYMAN PRD CPS-SLIC S105026266
WSW 350 MONTGOMERY DEED N/A

1/4-1/2 SAN JOSE, CA 95110 0.372 mi.

1965 ft. Site 4 of 5 in cluster Z HIST CORTESE CIWQS

Relative: Higher

Actual: CPS-SLIC: 83 ft. Name: AC LABEL CO/BERRYMAN PRODUCTS

Address: 350 NORTH MONTGOMERY ST

City, State, Zip: SAN JOSE, CA 95110

Region: STATE

Facility Status: Completed - Case Closed

 Status Date:
 07/01/2002

 Global Id:
 SL18217597

Lead Agency: SAN FRANCISCO BAY RWQCB (REGION 2)

Lead Agency Case Number:
Latitude:
Solution 2012
Longitude:
Case Type:
Not reported
37.3364596268248
-121.904273246696
Cleanup Program Site

Case Worker: MBR
Local Agency: Not reported
RB Case Number: 43S0201
File Location: Regional Board

Potential Media Affected: Aquifer used for drinking water supply, Soil, Soil Vapor Potential Contaminants of Concern: Other Acid or Corrosive, 1,1,1-Trichloroethane (TCA), Acetone,

Benzene, Other Chlorinated Hydrocarbons, Other Solvent or

Cortese

ENF

CERS

Direction Distance

EDR ID Number Elevation Site Database(s) **EPA ID Number**

A C LABEL/BERRYMAN PRD (Continued)

S105026266

Non-Petroleum Hydrocarbon, Tetrachloroethylene (PCE), Toluene, Trichloroethylene (TCE), Xylene, Other Petroleum, Waste Oil / Motor /

Hydraulic / Lubricating

Site History: Not reported

Click here to access the California GeoTracker records for this facility:

DEED:

Name: AC LABEL CO/BERRYMAN PRODUCTS

350 NORTH MONTGOMERY ST Address:

SAN JOSE, CA 95110 City,State,Zip:

Envirostor ID: SL18217597 Area: Not reported Sub Area: Not reported

Site Type: SLIC

COMPLETED - CASE CLOSED Status:

SWRCB Agency: Covenant Uploaded: Deed Date(s): 11/18/2013

File Name: Geotracker Land Use/Deed Restrictions

CORTESE:

Name: A C LABEL/BERRYMAN PRD

Address: 350 MONTGOMERY SAN JOSE, CA 95110 City,State,Zip:

Region: **CORTESE** Envirostor Id: Not reported Global ID: Not reported Site/Facility Type: Not reported Cleanup Status: Not reported Status Date: Not reported Site Code: Not reported Latitude: Not reported Not reported Longitude: Owner: Not reported Enf Type: Not reported Swat R: Not reported CORTESE Flag: Order No: Not reported Waste Discharge System No: Not reported Effective Date: Not reported

Region 2:

WID Id: 2 438235N01 Solid Waste Id No: Not reported Waste Management Uit Name: Not reported

File Name: Cease Desist Orders & Cleanup Abatement Orders

ENF:

A C LABEL/BERRYMAN PRD Name:

Address: 350 MONTGOMERY City,State,Zip: SAN JOSE, CA 95110

Region: Facility Id: 203980

Agency Name: **AC Label Company**

Place Type: Facility

Place Subtype: Groundwater Cleanup Site

Direction Distance Elevation

stance EDR ID Number evation Site Database(s) EPA ID Number

A C LABEL/BERRYMAN PRD (Continued)

S105026266

Facility Type: Industrial

Agency Type: Privately-Owned Business

Of Agencies:

 Place Latitude:
 37.336269

 Place Longitude:
 -121.904327

 SIC Code 1:
 2752

SIC Desc 1: Commercial Printing, Lithographic

SIC Code 2: Not reported SIC Desc 2: Not reported SIC Code 3: Not reported SIC Desc 3: Not reported NAICS Code 1: Not reported NAICS Desc 1: Not reported NAICS Code 2: Not reported NAICS Desc 2: Not reported NAICS Code 3: Not reported NAICS Desc 3: Not reported

Of Places: 1

Source Of Facility: Reg Meas Not reported Design Flow: Threat To Water Quality: Not reported Complexity: Not reported Pretreatment: Not reported Facility Waste Type: Not reported Facility Waste Type 2: Not reported Facility Waste Type 3: Not reported Facility Waste Type 4: Not reported Program: **UNREGS** Program Category1: **UNREGS** Program Category2: **UNREGS**

Of Programs: 1

WDID: 2 438235N01
Reg Measure Id: 162328
Reg Measure Type: Unregulated

Region: 2

Order #: Not reported Npdes# CA#: Not reported Major-Minor: Not reported Npdes Type: Not reported Reclamation: Not reported Dredge Fill Fee: Not reported 301H: Not reported Application Fee Amt Received: Not reported **Never Active** Status: Status Date: 02/21/2013 Effective Date: Not reported Expiration/Review Date: Not reported Termination Date: Not reported WDR Review - Amend: Not reported WDR Review - Revise/Renew: Not reported Not reported WDR Review - Rescind: WDR Review - No Action Required: Not reported Not reported WDR Review - Pending: WDR Review - Planned: Not reported

Status Enrollee: N Individual/General: I

Fee Code: Not reported

Direction Distance Elevation

vation Site Database(s) EPA ID Number

A C LABEL/BERRYMAN PRD (Continued)

S105026266

EDR ID Number

Direction/Voice: Passive
Enforcement Id(EID): 222947
Region: 2
Order / Resolution Number: 95-111

Enforcement Action Type: Clean-up and Abatement Order

Effective Date: 05/24/1995
Adoption/Issuance Date: Not reported
Achieve Date: Not reported
Termination Date: Not reported
ACL Issuance Date: Not reported
EPL Issuance Date: Not reported
Status: Active

Title: Enforcement - 2 438235N01

Description: SCRProgram: UNREGS
Latest Milestone Completion Date: Not reported

Of Programs1: 1
Total Assessment Amount: 0
Initial Assessed Amount: 0
Liability \$ Amount: 0
Project \$ Amount: 0
Liability \$ Paid: 0
Project \$ Completed: 0
Total \$ Paid/Completed Amount: 0

Name: A C LABEL/BERRYMAN PRD Address: 350 MONTGOMERY City,State,Zip: SAN JOSE, CA 95110

Region: 2 Facility Id: 203980

Agency Name: AC Label Company

Place Type: Facility

Place Subtype: Groundwater Cleanup Site

Facility Type: Industrial

Agency Type: Privately-Owned Business

Of Agencies: 1

 Place Latitude:
 37.336269

 Place Longitude:
 -121.904327

 SIC Code 1:
 2752

SIC Desc 1: Commercial Printing, Lithographic

SIC Code 2: Not reported SIC Desc 2: Not reported SIC Code 3: Not reported SIC Desc 3: Not reported NAICS Code 1: Not reported NAICS Desc 1: Not reported NAICS Code 2: Not reported NAICS Desc 2: Not reported NAICS Code 3: Not reported NAICS Desc 3: Not reported # Of Places:

Source Of Facility: Reg Meas
Design Flow: Not reported
Threat To Water Quality: Not reported
Complexity: Not reported
Pretreatment: Not reported
Facility Waste Type: Not reported

Direction Distance

Elevation Site Database(s) EPA ID Number

A C LABEL/BERRYMAN PRD (Continued)

S105026266

EDR ID Number

Facility Waste Type 2: Not reported
Facility Waste Type 3: Not reported
Facility Waste Type 4: Not reported
Program: UNREGS
Program Category1: UNREGS
Program Category2: UNREGS
Of Programs: 1

WDID: 2 438235N01
Reg Measure Id: 162328
Reg Measure Type: Unregulated
Region: 2

Order #: Not reported Npdes# CA#: Not reported Major-Minor: Not reported Npdes Type: Not reported Reclamation: Not reported Dredge Fill Fee: Not reported 301H: Not reported Application Fee Amt Received: Not reported Status: **Never Active** Status Date: 02/21/2013 Effective Date: Not reported Expiration/Review Date: Not reported Termination Date: Not reported WDR Review - Amend: Not reported WDR Review - Revise/Renew: Not reported WDR Review - Rescind: Not reported WDR Review - No Action Required: Not reported WDR Review - Pending: Not reported WDR Review - Planned: Not reported

Status Enrollee: N Individual/General: I

Fee Code:
Direction/Voice:
Passive
Enforcement Id(EID):
Region:
Order / Resolution Number:
Not reported
220078
230078
87-118

Enforcement Action Type: Clean-up and Abatement Order

Effective Date: 08/25/1987
Adoption/Issuance Date: Not reported
Achieve Date: Not reported
Termination Date: Not reported
ACL Issuance Date: Not reported
EPL Issuance Date: Not reported
Status: Historical

Title: Enforcement - 2 438235N01

Description: REQUIRES SITE INVESTIGATION & CLEANUP

Program: UNREGS
Latest Milestone Completion Date: Not reported

Of Programs1: 1
Total Assessment Amount: 0
Initial Assessed Amount: 0
Liability \$ Amount: 0
Project \$ Amount: 0
Liability \$ Paid: 0
Project \$ Completed: 0
Total \$ Paid/Completed Amount: 0

Direction Distance

Elevation Site Database(s) EPA ID Number

A C LABEL/BERRYMAN PRD (Continued)

S105026266

EDR ID Number

Name:A C LABEL/BERRYMAN PRDAddress:350 MONTGOMERYCity,State,Zip:SAN JOSE, CA 95110

Region: 2 Facility Id: 203980

Agency Name: AC Label Company

Place Type: Facility

Place Subtype: Groundwater Cleanup Site

Facility Type: Industrial

Agency Type: Privately-Owned Business

Of Agencies: 1

 Place Latitude:
 37.336269

 Place Longitude:
 -121.904327

 SIC Code 1:
 2752

SIC Desc 1: Commercial Printing, Lithographic

SIC Code 2: Not reported SIC Desc 2: Not reported SIC Code 3: Not reported SIC Desc 3: Not reported NAICS Code 1: Not reported NAICS Desc 1: Not reported NAICS Code 2: Not reported NAICS Desc 2: Not reported NAICS Code 3: Not reported NAICS Desc 3: Not reported # Of Places:

Source Of Facility: Reg Meas Design Flow: Not reported Threat To Water Quality: Not reported Complexity: Not reported Not reported Pretreatment: Facility Waste Type: Not reported Facility Waste Type 2: Not reported Facility Waste Type 3: Not reported Facility Waste Type 4: Not reported Program: **UNREGS** Program Category1: **UNREGS**

Of Programs:

Program Category2:

WDID: 2 438235N01 Reg Measure Id: 162328 Reg Measure Type: Unregulated

UNREGS

Region: 2

Order #: Not reported Npdes# CA#: Not reported Major-Minor: Not reported Npdes Type: Not reported Reclamation: Not reported Dredge Fill Fee: Not reported 301H: Not reported Application Fee Amt Received: Not reported Status: **Never Active** 02/21/2013 Status Date: Effective Date: Not reported Expiration/Review Date: Not reported Not reported Termination Date: WDR Review - Amend: Not reported

Direction Distance

Elevation Site Database(s) EPA ID Number

A C LABEL/BERRYMAN PRD (Continued)

S105026266

EDR ID Number

WDR Review - Revise/Renew: Not reported
WDR Review - Rescind: Not reported
WDR Review - No Action Required: Not reported
WDR Review - Pending: Not reported
WDR Review - Planned: Not reported

Status Enrollee: N Individual/General: I

Fee Code: Not reported
Direction/Voice: Passive
Enforcement Id(EID): 219971
Region: 2
Order / Resolution Number: 89-089

Enforcement Action Type: Admin Civil Liability

Effective Date: 09/20/1989
Adoption/Issuance Date: Not reported
Achieve Date: 10/20/1989
Termination Date: Not reported
ACL Issuance Date: Not reported
EPL Issuance Date: Not reported
Status: Historical

Title: Enforcement - 2 438235N01

Description: REFERRED TO ATT GEN - FAILURE TO SUBMIT REPORTS ON INTERIM

REMEDIAL ACTIONS. VIOLATED CAO 87-118

Program: UNREGS Latest Milestone Completion Date: 10/20/1989

Of Programs1:

Total Assessment Amount: 80000
Initial Assessed Amount: 0
Liability \$ Amount: 80000
Project \$ Amount: 0
Liability \$ Paid: 80000
Project \$ Completed: 0
Total \$ Paid/Completed Amount: 80000

HIST CORTESE:

edr_fname: SCR-A C LABEL/BERRYMAN PR

edr_fadd1: 350 MONTGOMERY City,State,Zip: SAN JOSE, CA 95110

Region: CORTESE
Facility County Code: 43
Reg By: WBC&D
Reg Id: 2 438235N01

CIWQS:

Name: A C LABEL/BERRYMAN PRD
Address: 350 MONTGOMERY
City,State,Zip: SAN JOSE, CA 95110
Agency: AC Label Company

Agency Address: 47690 Westinghouse Drive, Fremont, CA 94539

Place/Project Type: Groundwater Cleanup Site

SIC/NAICS: 275 Region: 2

Program: NPDNONMUNIPRCS

Regulatory Measure Status: Historical
Regulatory Measure Type: NPDES Permit
Order Number: 97-00801

Direction
Distance

Elevation Site Database(s) EPA ID Number

A C LABEL/BERRYMAN PRD (Continued)

S105026266

EDR ID Number

WDID: 2 438235002 NPDES Number: CAG912003 Adoption Date: 01/15/1997 Effective Date: 01/15/1997 Termination Date: Not reported Expiration/Review Date: Not reported Design Flow: 0.001 Major/Minor: Major, Minor

Complexity: B
TTWQ: 2
Enforcement Actions within 5 years: 0
Violations within 5 years: 0
Latitude: 37.

Latitude: 37.336269 Longitude: -121.904327

CERS:

Name: A C LABEL/BERRYMAN PRD Address: 350 MONTGOMERY City,State,Zip: SAN JOSE, CA 95110

Site ID: 348528 CERS ID: 203980

CERS Description: NPDES Wastewater and Stormwater

Enforcement Action:

Site ID: 348528

Site Name: A C Label/Berryman PRD Site Address: 350 MONTGOMERY

 Site City:
 SAN JOSE

 Site Zip:
 95110

 Enf Action Date:
 05-24-1995

Enf Action Type: Clean-up and Abatement Order Enf Action Description: Clean-up and Abatement Order

Enf Action Notes: Not reported
Enf Action Division: Water Boards
Enf Action Program: UNSPEC
Enf Action Source: CIWQS

Site ID: 348528

Site Name: A C Label/Berryman PRD Site Address: 350 MONTGOMERY

 Site City:
 SAN JOSE

 Site Zip:
 95110

 Enf Action Date:
 08-25-1987

Enf Action Type: Clean-up and Abatement Order Enf Action Description: Clean-up and Abatement Order

Enf Action Notes: Not reported
Enf Action Division: Water Boards
Enf Action Program: UNSPEC
Enf Action Source: CIWQS

Site ID: 348528

Site Name: A C Label/Berryman PRD Site Address: 350 MONTGOMERY

 Site City:
 SAN JOSE

 Site Zip:
 95110

 Enf Action Date:
 09-20-1989

Enf Action Type: Administrative Enforcement with Penality

Direction Distance

Distance Elevation Site EDR ID Number

Database(s) EPA ID Number

A C LABEL/BERRYMAN PRD (Continued)

S105026266

Enf Action Description: Administrative Enforcement with Civil Liability (Penality)

Enf Action Notes: Not reported
Enf Action Division: Water Boards
Enf Action Program: UNSPEC
Enf Action Source: CIWQS

Name: AC LABEL CO/BERRYMAN PRODUCTS

Address: 350 NORTH MONTGOMERY ST

City,State,Zip: SAN JOSE, CA 95110

 Site ID:
 244817

 CERS ID:
 SL18217597

CERS Description: Cleanup Program Site

Affiliation:

Affiliation Type Desc: Regional Board Caseworker

Entity Name: MICHAEL ROCHETTE - SAN FRANCISCO BAY RWQCB (REGION 2)

Entity Title: Not reported

Affiliation Address: 1515 CLAY STREET, SUITE 1400

Affiliation City: OAKLAND
Affiliation State: CA

Affiliation Country: Not reported
Affiliation Zip: Not reported
Affiliation Phone: Not reported

Z139 USA TOUCH-UP SERVICE WSW 350 N MONTGOMERY ST 1/4-1/2 SAN JOSE, CA 95110

HIST LUST S105512850 EMI N/A CERS

0.372 mi.

1965 ft. Site 5 of 5 in cluster Z

Relative: HIST LUST SANTA CLARA: Higher Name: A. C. Label

Actual: Address: 350 N Montgomery St

83 ft. City: San Jose Region: SANTA CLARA

Region Code: 2

SCVWD ID: 07S1E07K01 Oversite Agency: SFRWQCB

Date Listed: 1988-01-01 00:00:00

Closed Date: Not reported

EMI:

Name: USA TOUCH-UP SERVICE Address: 350 N MONTGOMERY ST

City, State, Zip: SAN JOSE, CA

 Year:
 2006

 County Code:
 43

 Air Basin:
 SF

 Facility ID:
 16053

 Air District Name:
 BA

 SIC Code:
 7532

Air District Name:

Community Health Air Pollution Info System:

Consolidated Emission Reporting Rule:

Total Organic Hydrocarbon Gases Tons/Yr:

Reactive Organic Gases Tons/Yr:

BAY AREA AQMD

Not reported

1.503

1.27895

Direction Distance

EDR ID Number Elevation Site Database(s) **EPA ID Number**

USA TOUCH-UP SERVICE (Continued)

S105512850

Carbon Monoxide Emissions Tons/Yr: 0 NOX - Oxides of Nitrogen Tons/Yr: 0 SOX - Oxides of Sulphur Tons/Yr: 0 Particulate Matter Tons/Yr: Part. Matter 10 Micrometers and Smllr Tons/Yr:0

USA TOUCH-UP SERVICE Name: 350 N MONTGOMERY ST Address:

SAN JOSE, CA City, State, Zip:

Year: 2007 County Code: 43 SF Air Basin: Facility ID: 16053 Air District Name: BA SIC Code: 7532

BAY AREA AQMD Air District Name: Community Health Air Pollution Info System: Not reported Consolidated Emission Reporting Rule: Not reported Total Organic Hydrocarbon Gases Tons/Yr: 1.503 Reactive Organic Gases Tons/Yr: 1.27895 Carbon Monoxide Emissions Tons/Yr: 0 NOX - Oxides of Nitrogen Tons/Yr: 0 SOX - Oxides of Sulphur Tons/Yr: 0 Particulate Matter Tons/Yr:

Name: USA TOUCH-UP SERVICE Address: 350 N MONTGOMERY ST City, State, Zip: SAN JOSE, CA 95110

2008 Year: County Code: 43 Air Basin: SF Facility ID: 16053 Air District Name: BA SIC Code: 7532

Part. Matter 10 Micrometers and Smllr Tons/Yr:0

BAY AREA AQMD Air District Name: Community Health Air Pollution Info System: Not reported Consolidated Emission Reporting Rule: Not reported Total Organic Hydrocarbon Gases Tons/Yr: 1.936 Reactive Organic Gases Tons/Yr: 1.6542562

Carbon Monoxide Emissions Tons/Yr: 0 NOX - Oxides of Nitrogen Tons/Yr: 0 SOX - Oxides of Sulphur Tons/Yr: 0 Particulate Matter Tons/Yr: Part. Matter 10 Micrometers and Smllr Tons/Yr:0

Name: USA TOUCH-UP SERVICE Address: 350 N MONTGOMERY ST City, State, Zip: SAN JOSE, CA 95110

2009 Year: County Code: 43 Air Basin: SF Facility ID: 16053 Air District Name: BA SIC Code: 7532

BAY AREA AQMD Air District Name: Community Health Air Pollution Info System: Not reported

Direction Distance

EDR ID Number Elevation Site Database(s) **EPA ID Number**

USA TOUCH-UP SERVICE (Continued)

S105512850

Consolidated Emission Reporting Rule: Not reported

Total Organic Hydrocarbon Gases Tons/Yr: 1.167 Reactive Organic Gases Tons/Yr: 1.077789799999999

Carbon Monoxide Emissions Tons/Yr: 0 NOX - Oxides of Nitrogen Tons/Yr: 0 SOX - Oxides of Sulphur Tons/Yr: 0 Particulate Matter Tons/Yr: 0 Part. Matter 10 Micrometers and Smllr Tons/Yr:0

Name: USA TOUCH-UP SERVICE Address: 350 N MONTGOMERY ST City,State,Zip: SAN JOSE, CA 95110

Year: 2010 County Code: 43 Air Basin: SF Facility ID: 16053 Air District Name: BA SIC Code: 7532

Air District Name: BAY AREA AQMD Community Health Air Pollution Info System: Not reported Consolidated Emission Reporting Rule: Not reported

Total Organic Hydrocarbon Gases Tons/Yr: 1.167

Reactive Organic Gases Tons/Yr: 1.0777897999999999

Carbon Monoxide Emissions Tons/Yr: NOX - Oxides of Nitrogen Tons/Yr: 0 SOX - Oxides of Sulphur Tons/Yr: 0 Particulate Matter Tons/Yr: 0 Part. Matter 10 Micrometers and Smllr Tons/Yr:0

USA TOUCH-UP SERVICE Name: 350 N MONTGOMERY ST Address: City, State, Zip: SAN JOSE, CA 95110

2011 Year: County Code: 43 SF Air Basin: 16053 Facility ID: Air District Name: BA SIC Code: 7532

BAY AREA AQMD Air District Name: Community Health Air Pollution Info System: Not reported Consolidated Emission Reporting Rule: Not reported Total Organic Hydrocarbon Gases Tons/Yr: 1.167 Reactive Organic Gases Tons/Yr: 1.0777898

Carbon Monoxide Emissions Tons/Yr: 0 NOX - Oxides of Nitrogen Tons/Yr: 0 SOX - Oxides of Sulphur Tons/Yr: 0 Particulate Matter Tons/Yr: 0 Part. Matter 10 Micrometers and Smllr Tons/Yr:0

USA TOUCH-UP SERVICE Name: Address: 350 N MONTGOMERY ST City,State,Zip: SAN JOSE, CA 95110

2012 Year: County Code: 43 Air Basin: SF Facility ID: 16053 Air District Name: ВА

Direction Distance

Elevation Site Database(s) **EPA ID Number**

USA TOUCH-UP SERVICE (Continued)

S105512850

EDR ID Number

SIC Code: 7532

BAY AREA AQMD Air District Name: Community Health Air Pollution Info System: Not reported Consolidated Emission Reporting Rule: Not reported Total Organic Hydrocarbon Gases Tons/Yr: 1.167 Reactive Organic Gases Tons/Yr: 1.0777898

Carbon Monoxide Emissions Tons/Yr: 0 NOX - Oxides of Nitrogen Tons/Yr: 0 SOX - Oxides of Sulphur Tons/Yr: 0 Particulate Matter Tons/Yr: 0 Part. Matter 10 Micrometers and Smllr Tons/Yr:0

USA TOUCH-UP SERVICE Name: Address: 350 N MONTGOMERY ST City, State, Zip: SAN JOSE, CA 95110

Year: 2013 County Code: 43 Air Basin: SF Facility ID: 16053 Air District Name: BA SIC Code: 7532

Air District Name: **BAY AREA AQMD** Community Health Air Pollution Info System: Not reported Consolidated Emission Reporting Rule: Not reported Total Organic Hydrocarbon Gases Tons/Yr: 1.167 Reactive Organic Gases Tons/Yr: 1.0777898

Carbon Monoxide Emissions Tons/Yr: 0 NOX - Oxides of Nitrogen Tons/Yr: 0 SOX - Oxides of Sulphur Tons/Yr: 0 Particulate Matter Tons/Yr: 0 Part. Matter 10 Micrometers and Smllr Tons/Yr:0

CERS:

USA TOUCH-UP SERVICE Name: 350 N MONTGOMERY ST Address: City,State,Zip: SAN JOSE, CA 95110

Site ID: 501800 CERS ID: 110054253776

CERS Description: US EPA Air Emission Inventory System (EIS)

Y140 **CUSTOM PAD & PATTERN LA FIESTA** LUST S105032418 SSW 555 ST JOHN ST W Cortese N/A **CERS**

1/4-1/2 SAN JOSE, CA 95110

0.374 mi.

Site 3 of 6 in cluster Y 1976 ft.

LUST REG 2: Relative: Higher Region: 2 Facility Id: 43-0433 Actual: Facility Status: Case Closed 84 ft. Case Number: 07S1E07Q08

How Discovered: Tank Closure Leak Cause: Structure Failure

Leak Source: Tank Date Leak Confirmed: Not reported Oversight Program: LUST

Prelim. Site Assesment Wokplan Submitted: Not reported

Direction Distance

Elevation Site Database(s) EPA ID Number

CUSTOM PAD & PATTERN LA FIESTA (Continued)

S105032418

EDR ID Number

Preliminary Site Assesment Began:
Pollution Characterization Began:
Not reported
Pollution Remediation Plan Submitted:
Not reported
Date Remediation Action Underway:
Not reported
Date Post Remedial Action Monitoring Began: Not reported

LUST:

Name: CUSTOM PAD & PATTERN LA FIESTA

Address: 555 ST JOHN ST W City,State,Zip: SAN JOSE, CA 95110

Lead Agency: SAN FRANCISCO BAY RWQCB (REGION 2)

Case Type: LUST Cleanup Site

Geo Track: http://geotracker.waterboards.ca.gov/profile_report.asp?global_id=T0608500483

Global Id: T0608500483 Latitude: 37.333653 Longitude: -121.900756

Status: Completed - Case Closed

 Status Date:
 04/09/1997

 Case Worker:
 UUU

 RB Case Number:
 43-0433

Local Agency: SANTA CLARA COUNTY LOP

File Location: Not reported Local Case Number: Not reported

Potential Media Affect: Other Groundwater (uses other than drinking water)

Potential Contaminants of Concern: Gasoline Site History: Not reported

LUST:

Global Id: T0608500483

Contact Type: Regional Board Caseworker Contact Name: Regional Water Board

Organization Name: SAN FRANCISCO BAY RWQCB (REGION 2)

Address: 1515 CLAY ST SUITE 1400

City: OAKLAND
Email: Not reported
Phone Number: Not reported

Global Id: T0608500483

Contact Type: Local Agency Caseworker
Contact Name: UST CASE WORKER
Organization Name: SANTA CLARA COUNTY LOP
Address: 1555 Berger Drive, Suite 300

City: SAN JOSE
Email: Not reported
Phone Number: 4089183400

LUST:

 Global Id:
 T0608500483

 Action Type:
 Other

 Date:
 03/28/1989

 Action:
 Leak Reported

Global Id: T0608500483
Action Type: ENFORCEMENT
Date: 04/09/1997

Action: Closure/No Further Action Letter

Direction Distance

EDR ID Number Elevation Site Database(s) **EPA ID Number**

CUSTOM PAD & PATTERN LA FIESTA (Continued)

S105032418

Global Id: T0608500483 Action Type: **ENFORCEMENT** Date: 05/26/1995

Action: Clean Up Fund - Letter to RP - #43-0433

Global Id: T0608500483 Action Type: Other 03/28/1989 Date: Action: Leak Discovery

T0608500483 Global Id: Action Type: Other 03/28/1989 Date: Action: Leak Stopped

LUST:

Global Id: T0608500483

Status: Open - Case Begin Date

03/28/1989 Status Date:

Global Id: T0608500483

Status: Completed - Case Closed

Status Date: 04/09/1997

CORTESE:

Name: **CUSTOM PAD & PATTERN LA FIESTA**

Address: 555 ST JOHN ST W SAN JOSE, CA 95110 City,State,Zip:

CORTESE Region: Envirostor Id: Not reported Global ID: T0608500483 Site/Facility Type:

LUST CLEANUP SITE

Cleanup Status: **COMPLETED - CASE CLOSED**

Status Date: Not reported Site Code: Not reported Latitude: Not reported Not reported Longitude: Owner: Not reported Enf Type: Not reported Swat R: Not reported Flag: active Order No: Not reported Waste Discharge System No: Not reported Effective Date: Not reported Region 2: Not reported WID Id: Not reported Solid Waste Id No: Not reported Waste Management Uit Name: Not reported File Name: Active Open

CERS:

Name: **CUSTOM PAD & PATTERN LA FIESTA**

555 ST JOHN ST W Address: City, State, Zip: SAN JOSE, CA 95110

Site ID: 204733

Direction Distance

Distance Elevation Site EDR ID Number

EDR ID Number

EPA ID Number

CUSTOM PAD & PATTERN LA FIESTA (Continued)

S105032418

CERS ID: T0608500483

CERS Description: Leaking Underground Storage Tank Cleanup Site

Affiliation:

Affiliation Type Desc: Regional Board Caseworker

Entity Name: Regional Water Board - SAN FRANCISCO BAY RWQCB (REGION 2)

Entity Title: Not reported

Affiliation Address: 1515 CLAY ST SUITE 1400

Affiliation City:

Affiliation State:

Affiliation Country:

Affiliation Zin:

Not reported

Not reported

Affiliation Zip:

Affiliation Phone:

Not reported

Not reported

Affiliation Type Desc: Local Agency Caseworker

Entity Name: UST CASE WORKER - SANTA CLARA COUNTY LOP

Entity Title: Not reported

Affiliation Address: 1555 Berger Drive, Suite 300

Affiliation City: SAN JOSE

Affiliation State: CA

Affiliation Country: Not reported
Affiliation Zip: Not reported
Affiliation Phone: 4089183400

Y141 CUSTOM PAD & PARTITION CO. INC LUST U001602472 SSW 555 W SAINT JOHN ST HIST UST N/A

1/4-1/2 SAN JOSE, CA 95110

0.374 mi.

1976 ft. Site 4 of 6 in cluster Y
Relative: LUST SANTA CLARA:

Higher Name: CUSTOMPAD&PATTERN/LAFIESTAFOOD

Actual: Address: 555 W SAINT JOHN ST

 84 ft.
 City,State,Zip:
 SAN JOSE, CA

 Region:
 SANTA CLARA

 SCVWD ID:
 07S1E07Q08F

Date Closed: 04/09/1997
EDR Link ID: 07S1E07Q08F

HIST UST:

Name: CUSTOM PAD & PARTITION CO. INC

Address: 555 W SAINT JOHN ST City,State,Zip: SAN JOSE, CA 95110

File Number:
URL:
Not reported
Region:
STATE
Facility ID:
00000001008
Facility Type:
Other

Other Type: MFG. CORRUGATED BXS.

Contact Name: JAMES L. JONES Telephone: 4082922114

Owner Name: CUSTOM PAD & PARITION CO. INC.
Owner Address: 555 WEST ST. JOHN STREET

Owner City,St,Zip: SAN JOSE, CA 95110

Total Tanks: 0001

Tank Num: 001

Direction Distance

Distance Elevation Site EDR ID Number

EDR ID Number

EPA ID Number

CUSTOM PAD & PARTITION CO. INC (Continued)

U001602472

S105512872

N/A

HIST LUST

Container Num:

Year Installed:

Tank Capacity:

O0000500

Tank Used for:

Type of Fuel:

Container Construction Thickness:

Leak Detection:

Not reported

Stock Inventor

Y142 CUSTOMPAD&PATTERN/LAFIESTAFOOD

SSW 555 W SAINT JOHN ST

1/4-1/2 SAN JOSE, CA

0.374 mi.

1976 ft. Site 5 of 6 in cluster Y

Relative: HIST LUST SANTA CLARA:

Higher Name: CustomPad&Pattern/LaFiestaFood

Actual: Address: 555 W Saint John St

84 ft. City: San Jose Region: SANTA CLARA

Region Code: 2

SCVWD ID: 07S1E07Q08 Oversite Agency: SFRWQCB

Date Listed: 1995-01-01 00:00:00 Closed Date: 1997-04-09 00:00:00

X143 UNKNOWN Notify 65 S100178940
South 35 NORTH RIVER STREET N/A

South 35 NORTH RIVER STREET 1/4-1/2 SAN JOSE, CA 93212

0.377 mi.

1989 ft. Site 2 of 2 in cluster X

Relative: NOTIFY 65:

Lower Name: UNKNOWN
Actual: Address: 35 NORTH RIVER STREET

Actual: Address: 35 NORTH RIVER STRE 80 ft. City, State, Zip: SAN JOSE, CA 93212

80 ft. City,State,Zip: SAN JOSE, CA 932:
Date Reported: Not reported
Staff Initials: Not reported

Board File Number: Not reported
Facility Type: Not reported
Discharge Date: Not reported
Issue Date: Not reported
Incident Description: Not reported
Global ID: Not reported
Status: Not reported
Not reported
Not reported

Direction Distance

EDR ID Number Elevation Site Database(s) **EPA ID Number**

144 **S & W LAND COMPANY** HIST CORTESE S104234152

N/A

N/A

HAZNET

CERS HWTS

SE **448 & 54 SANTA CLARA** 1/4-1/2 **SAN JOSE, CA 95113**

0.383 mi. 2023 ft.

HIST CORTESE: Relative:

Higher S & W LAND COMPANY edr_fname: edr_fadd1: 448 & 54 SANTA CLARA Actual: City,State,Zip: SAN JOSE, CA 95113 91 ft.

CORTESE Region: Facility County Code: 43 Reg By: **LTNKA** Reg Id: 43-2331

SAN JOSE FOUNDRY Y145 LUST S103880999

SSW **525 W SAINT JOHN ST HIST LUST** 1/4-1/2 **SAN JOSE, CA 95110** Cortese

0.384 mi.

2026 ft. Site 6 of 6 in cluster Y

Relative:

Higher LUST REG 2: Region:

Actual: Facility Id: Not reported 85 ft.

Pollution Characterization Facility Status:

Case Number: 07S1E07Q01f

How Discovered: Not reported Leak Cause: Not reported Leak Source: Not reported Date Leak Confirmed: Not reported Oversight Program: LUST

Prelim. Site Assesment Wokplan Submitted: Not reported Preliminary Site Assesment Began: 3/5/1987 3/5/1987 Pollution Characterization Began: Pollution Remediation Plan Submitted: Not reported Date Remediation Action Underway: Not reported Date Post Remedial Action Monitoring Began: Not reported

LUST SANTA CLARA:

SAN JOSE FOUNDARY Name: 525 W SAINT JOHN ST Address:

City,State,Zip: SAN JOSE, CA SANTA CLARA Region: SCVWD ID: 07S1E07Q01F Date Closed: Not reported EDR Link ID: 07S1E07Q01F

LUST:

SAN JOSE FOUNDRY Name: Address: 525 W. SAINT JOHN ST. City, State, Zip: SAN JOSE, CA 95113 Lead Agency: SANTA CLARA COUNTY LOP

Case Type: **LUST Cleanup Site**

Geo Track: $http://geotracker.waterboards.ca.gov/profile_report.asp?global_id=T0608501177$

Global Id: T0608501177 Latitude: 37.3339447725193 -121.901314258575 Longitude: Status: Completed - Case Closed Map ID MAP FINDINGS
Direction

Distance Elevation

on Site Database(s) EPA ID Number

SAN JOSE FOUNDRY (Continued)

S103880999

EDR ID Number

 Status Date:
 07/21/2015

 Case Worker:
 GOR

 RB Case Number:
 10-079

Local Agency: SANTA CLARA COUNTY LOP

File Location: All Files are on GeoTracker or in the Local Agency Database

Local Case Number: 07S1E07Q01f

Potential Media Affect: Other Groundwater (uses other than drinking water)

Potential Contaminants of Concern: Gasoline

Site History:

The site is located in a commercial and industrial area of San Jose on the northern corner of North Montgomery and West Saint John Streets. The property (APN 259-29-001), presently vacant, was occupied by the San Jose Foundry until 2008. A combined warehouse and office building is located along the eastern, southern, and western property boundaries. The central and northern areas of the site are paved. Prior to this phase of work, a network of three groundwater monitoring wells were installed at the site (Figure 3, Table 1). The San Jose Arena is located south and west of the site, and commercial parcels are located north and east of the site. The confluence of the Guadalupe River and the Los Gatos Creek is approximately 750 feet east of the site. Evidence of gasoline leakage into soils at the site was discovered when an underground gasoline storage tank (UST) was excavated in March 1987. The former UST location is illustrated in Figure 3. Analytical results for soil samples collected during a 1987 phase of investigation indicated that soils in the immediate vicinity of the former UST contained up to 2,200 parts per million (ppm) of total petroleum hydrocarbons as gasoline (TPHg). Four exploratory soil borings, SB-1 through SB-4 were drilled in the vicinity of the former UST in 1987 (Figure 3). The results for the analysis of two soil samples from Boring SB-4 located approximately 24 feet east of the tank excavation area ranged from 50 to 110 ppm of TPHg (Table 2). Two groundwater monitoring Wells, LF-1 and LF-2 were installed at the site in 1991. A third groundwater monitoring well, LF-3, was installed in 1992. A soil sample collected at a depth of 14 feet from the boring for well LF-1 contained 3,500 ppm of TPHg. Concentrations of gasoline compounds in groundwater samples collected from Well LF-1 have remained at levels above regulatory concern since the well was installed in 1991. Groundwater testing data collected from Wells LF-2 and LF-3 have not indicated any significant gasoline-impact above laboratory reporting levels for TPHg, BTEX, and MTBE during the six sampling events for these wells. The historic groundwater flow direction has been toward the northeast. Cores recovered during previous drilling operations revealed that the upper 10 to 13 feet of sediments beneath the site are composed generally of silty and clayey sediments. Thin sandy units interbedded with silts and clays have been logged in sediments beneath 13 feet bgs to the total depths explored (28 feet bgs). Soil samples collected from the boring from well LF-1, drilled near the former UST, indicate that the vertical extent of the petroleum hydrocarbon release attenuates with depth. In various phases WELLTEST has advanced a total of 11 direct-push exploratory borings and collected continuous soil-core and grab-groundwater samples from these borings. Groundwater was firstencountered approximately 16 feet bgs in the borings. Based upon the historical groundwater monitoring data and the results of the grab groundwater samples collected, the plume appears to be migrating toward the northeast. The lateral extent of the plume has been defined to the north, east and west, and has been define to moderate concentrations to the south.

Direction Distance

Elevation Site Database(s) EPA ID Number

SAN JOSE FOUNDRY (Continued)

S103880999

EDR ID Number

LUST:

Global Id: T0608501177

Contact Type: Local Agency Caseworker

Contact Name: Gerald O'Regan

Organization Name: SANTA CLARA COUNTY LOP Address: 1555 BERGER DRIVE STE 300

City: SAN JOSE

Email: gerald.o'regan@deh.sccgov.org

Phone Number: Not reported

Global Id: T0608501177

Contact Type: Regional Board Caseworker Contact Name: Regional Water Board

Organization Name: SAN FRANCISCO BAY RWQCB (REGION 2)

Address: 1515 CLAY ST SUITE 1400

City: OAKLAND
Email: Not reported
Phone Number: Not reported

LUST:

 Global Id:
 T0608501177

 Action Type:
 ENFORCEMENT

 Date:
 06/18/2013

 Action:
 Staff Letter

 Global Id:
 T0608501177

 Action Type:
 RESPONSE

 Date:
 07/31/2013

Action: Monitoring Report - Semi-Annually

 Global Id:
 T0608501177

 Action Type:
 RESPONSE

 Date:
 01/31/2013

Action: CAP/RAP - Other Report

 Global Id:
 T0608501177

 Action Type:
 ENFORCEMENT

 Date:
 04/11/2008

 Action:
 Staff Letter

 Global Id:
 T0608501177

 Action Type:
 ENFORCEMENT

 Date:
 06/12/2012

 Action:
 Staff Letter

 Global Id:
 T0608501177

 Action Type:
 ENFORCEMENT

 Date:
 05/03/2013

 Action:
 Staff Letter

 Global Id:
 T0608501177

 Action Type:
 ENFORCEMENT

 Date:
 04/10/2009

 Action:
 Staff Letter

Global Id: T0608501177

Direction Distance Elevation

evation Site Database(s) EPA ID Number

SAN JOSE FOUNDRY (Continued)

S103880999

EDR ID Number

Action Type: ENFORCEMENT
Date: 08/11/2009
Action: Staff Letter

 Global Id:
 T0608501177

 Action Type:
 ENFORCEMENT

 Date:
 09/18/2015

Action: Closure/No Further Action Letter

 Global Id:
 T0608501177

 Action Type:
 ENFORCEMENT

 Date:
 03/20/2014

 Action:
 Staff Letter

 Global Id:
 T0608501177

 Action Type:
 ENFORCEMENT

 Date:
 03/21/2014

 Action:
 Staff Letter

 Global Id:
 T0608501177

 Action Type:
 ENFORCEMENT

 Date:
 09/26/2014

Action: State Water Board Closure Order

 Global Id:
 T0608501177

 Action Type:
 Other

 Date:
 03/16/1987

 Action:
 Leak Reported

 Global Id:
 T0608501177

 Action Type:
 RESPONSE

 Date:
 01/31/2014

Action: Monitoring Report - Semi-Annually

 Global Id:
 T0608501177

 Action Type:
 RESPONSE

 Date:
 03/04/2013

 Action:
 Request for Closure

 Global Id:
 T0608501177

 Action Type:
 RESPONSE

 Date:
 01/17/2014

Action: Site Assessment Report

Global Id: T0608501177
Action Type: ENFORCEMENT
Date: 10/14/2014

Action: Notification - Public Notice of Case Closure

 Global Id:
 T0608501177

 Action Type:
 RESPONSE

 Date:
 06/02/2008

Action: Soil and Water Investigation Workplan

 Global Id:
 T0608501177

 Action Type:
 RESPONSE

 Date:
 07/31/1999

Direction Distance

Elevation Site Database(s) EPA ID Number

SAN JOSE FOUNDRY (Continued)

S103880999

EDR ID Number

Action: Monitoring Report - Quarterly

 Global Id:
 T0608501177

 Action Type:
 ENFORCEMENT

 Date:
 10/14/2014

Action: Notification - Public Notice of Case Closure

 Global Id:
 T0608501177

 Action Type:
 ENFORCEMENT

 Date:
 03/10/2011

Action: Site Visit / Inspection / Sampling

 Global Id:
 T0608501177

 Action Type:
 ENFORCEMENT

 Date:
 06/23/2011

 Action:
 Staff Letter

 Global Id:
 T0608501177

 Action Type:
 ENFORCEMENT

 Date:
 06/06/2014

 Action:
 Staff Letter

 Global Id:
 T0608501177

 Action Type:
 ENFORCEMENT

 Date:
 09/26/2014

Action: Clean Up Fund - Case Closure Review Summary Report (RSR)

 Global Id:
 T0608501177

 Action Type:
 ENFORCEMENT

 Date:
 01/21/2015

Action: State Water Board Closure Order

 Global Id:
 T0608501177

 Action Type:
 RESPONSE

 Date:
 07/31/2010

Action: Monitoring Report - Semi-Annually

 Global Id:
 T0608501177

 Action Type:
 RESPONSE

 Date:
 07/21/2015

Action: Well Destruction Report

 Global Id:
 T0608501177

 Action Type:
 ENFORCEMENT

 Date:
 01/28/2015

 Action:
 Staff Letter

 Global Id:
 T0608501177

 Action Type:
 ENFORCEMENT

 Date:
 02/20/2014

Action: Email Correspondence

 Global Id:
 T0608501177

 Action Type:
 ENFORCEMENT

 Date:
 04/11/2014

 Action:
 Staff Letter

Direction Distance

Elevation Site Database(s) EPA ID Number

SAN JOSE FOUNDRY (Continued)

S103880999

EDR ID Number

 Global Id:
 T0608501177

 Action Type:
 ENFORCEMENT

 Date:
 09/08/2010

Action: Clean Up Fund - Case Closure Review Summary Report (RSR)

 Global Id:
 T0608501177

 Action Type:
 RESPONSE

 Date:
 01/31/2010

Action: Monitoring Report - Semi-Annually

 Global Id:
 T0608501177

 Action Type:
 RESPONSE

 Date:
 07/15/2009

Action: Site Assessment Report

Global Id: T0608501177
Action Type: RESPONSE
Date: 08/22/2014

Action: Other Report / Document

Global Id: T0608501177
Action Type: ENFORCEMENT
Date: 09/21/2015

Action: Closure/No Further Action Letter

 Global Id:
 T0608501177

 Action Type:
 ENFORCEMENT

 Date:
 07/12/2011

Action: Clean Up Fund - Case Closure Review Summary Report (RSR)

Global Id: T0608501177
Action Type: RESPONSE
Date: 03/20/2014

Action: Other Report / Document

 Global Id:
 T0608501177

 Action Type:
 RESPONSE

 Date:
 03/27/2009

 Action:
 Proposed Plan

 Global Id:
 T0608501177

 Action Type:
 RESPONSE

 Date:
 06/22/2011

Action: Remedial Progress Report

 Global Id:
 T0608501177

 Action Type:
 RESPONSE

 Date:
 03/16/1987

Action: Unauthorized Release Form

 Global Id:
 T0608501177

 Action Type:
 RESPONSE

 Date:
 11/12/2004

Action: Verbal Communication

Global Id: T0608501177
Action Type: RESPONSE

Direction Distance

EDR ID Number Elevation Site Database(s) **EPA ID Number**

SAN JOSE FOUNDRY (Continued)

S103880999

Date: 08/12/2015

Email Correspondence Action:

Global Id: T0608501177 Action Type: **RESPONSE** 07/11/2012 Date:

Other Report / Document Action:

Global Id: T0608501177 Action Type: **RESPONSE** Date: 05/21/2011

Action: Well Installation Report

Global Id: T0608501177 Action Type: **RESPONSE** Date: 01/17/1992

Action: Soil and Water Investigation Workplan

Global Id: T0608501177 RESPONSE Action Type: Date: 03/05/1987

Other Report / Document Action:

Global Id: T0608501177 **RESPONSE** Action Type: Date: 08/08/1994 Action: Proposed Plan

T0608501177 Global Id: Action Type: **RESPONSE** 05/10/2004 Date: Action: Other Workplan

Global Id: T0608501177 RESPONSE Action Type: 01/29/2014 Date:

Action: Monitoring Report - Quarterly

T0608501177 Global Id: RESPONSE Action Type: Date: 03/22/1991 Action: Other Workplan

Global Id: T0608501177 Action Type: **RESPONSE** Date: 12/30/1993 Action: Other Workplan

Global Id: T0608501177 Action Type: **RESPONSE** Date: 09/29/2000

Action: Soil Vapor Intrusion Investigation Workplan

Global Id: T0608501177 Action Type: RESPONSE Date: 07/10/2013 Action: Other Workplan

Direction Distance Elevation

stance EDR ID Number evation Site Database(s) EPA ID Number

SAN JOSE FOUNDRY (Continued)

S103880999

 Global Id:
 T0608501177

 Action Type:
 RESPONSE

 Date:
 05/20/2002

Action: Other Report / Document

 Global Id:
 T0608501177

 Action Type:
 RESPONSE

 Date:
 03/20/2014

 Action:
 Correspondence

 Global Id:
 T0608501177

 Action Type:
 RESPONSE

 Date:
 12/27/2013

Action: Soil and Water Investigation Report

 Global Id:
 T0608501177

 Action Type:
 RESPONSE

 Date:
 06/12/2012

 Action:
 Correspondence

 Global Id:
 T0608501177

 Action Type:
 RESPONSE

 Date:
 06/29/2012

Action: Other Report / Document

Global Id: T0608501177
Action Type: RESPONSE
Date: 05/20/2002

Action: Other Report / Document

 Global Id:
 T0608501177

 Action Type:
 RESPONSE

 Date:
 03/20/2005

 Action:
 Other Workplan

 Global Id:
 T0608501177

 Action Type:
 ENFORCEMENT

 Date:
 12/04/1990

Action: Notice of Violation - #39955

 Global Id:
 T0608501177

 Action Type:
 ENFORCEMENT

 Date:
 05/09/1999

 Action:
 Staff Letter - #26845

 Global Id:
 T0608501177

 Action Type:
 ENFORCEMENT

 Date:
 12/20/2011

 Action:
 Staff Letter

Global Id: T0608501177
Action Type: RESPONSE
Date: 01/31/2011

Action: Monitoring Report - Semi-Annually

Global Id: T0608501177
Action Type: RESPONSE

Direction Distance

EDR ID Number Elevation Site Database(s) **EPA ID Number**

SAN JOSE FOUNDRY (Continued)

S103880999

Date: 07/31/2011

Monitoring Report - Semi-Annually Action:

Global Id: T0608501177 Action Type: **RESPONSE** Date: 01/31/2012

Action: Monitoring Report - Semi-Annually

Global Id: T0608501177 Action Type: **RESPONSE** Date: 01/31/2013

Monitoring Report - Semi-Annually - Regulator Responded Action:

Global Id: T0608501177 Action Type: **RESPONSE** Date: 07/12/2013

Action: Soil and Water Investigation Workplan - Regulator Responded

Global Id: T0608501177 **RESPONSE** Action Type: Date: 07/12/2012

Action: Request for Closure - Regulator Responded

Global Id: T0608501177 **RESPONSE** Action Type: Date: 06/13/2014

Action: Site Assessment Report - Regulator Responded

Global Id: T0608501177 Action Type: **ENFORCEMENT** 01/08/2013 Date: Action: Staff Letter

Global Id: T0608501177 **ENFORCEMENT** Action Type: Date: 05/15/2012

Action: Clean Up Fund - Case Closure Review Summary Report (RSR)

T0608501177 Global Id: Action Type: Other Date: 03/09/1987 Action: Leak Discovery

Global Id: T0608501177 Action Type: **ENFORCEMENT** Date: 09/09/2013 Action: Staff Letter

Global Id: T0608501177 Action Type: **ENFORCEMENT** Date: 05/18/2012 Action: Staff Letter

Global Id: T0608501177 Action Type: **ENFORCEMENT** 05/07/2013 Date: Action: Staff Letter

Direction Distance

Elevation Site Database(s) EPA ID Number

SAN JOSE FOUNDRY (Continued)

S103880999

EDR ID Number

 Global Id:
 T0608501177

 Action Type:
 ENFORCEMENT

 Date:
 10/10/2012

 Action:
 Staff Letter

 Global Id:
 T0608501177

 Action Type:
 Other

 Date:
 03/18/1987

 Action:
 Leak Stopped

LUST:

Global Id: T0608501177

Status: Open - Case Begin Date

Status Date: 03/05/1987

Global Id: T0608501177

Status: Open - Site Assessment

Status Date: 03/05/1987

Global Id: T0608501177

Status: Completed - Case Closed

Status Date: 07/21/2015

HIST LUST SANTA CLARA:

Name: San Jose Foundary Address: 525 W Saint John St

City: San Jose Region: SANTA CLARA

Region Code: 2

SCVWD ID: 07S1E07Q01 Oversite Agency: SCCDEH

Date Listed: 1988-01-01 00:00:00

Closed Date: Not reported

CORTESE:

Name: SAN JOSE FOUNDRY
Address: 525 W. SAINT JOHN ST.
City,State,Zip: SAN JOSE, CA 95113

Region: CORTESE
Envirostor Id: Not reported
Global ID: T0608501177

Site/Facility Type: LUST CLEANUP SITE

Cleanup Status: COMPLETED - CASE CLOSED

Status Date: Not reported Site Code: Not reported Latitude: Not reported Longitude: Not reported Not reported Owner: Enf Type: Not reported Swat R: Not reported Flag: active Order No: Not reported Not reported Waste Discharge System No: Effective Date: Not reported Not reported Region 2:

Direction Distance

Elevation Site Database(s) EPA ID Number

SAN JOSE FOUNDRY (Continued)

S103880999

EDR ID Number

WID Id: Not reported Solid Waste Id No: Not reported Waste Management Uit Name: Not reported File Name: Active Open

HAZNET:

Name: SAN JOSE FOUNDRY Address: SAN JOSE FOUNDRY 525 W SAINT JOHN ST

Address 2: Not reported

City,State,Zip: SAN JOSE, CA 951102346

Contact: MIKE MCGEE
Telephone: 2096783165
Mailing Name: Not reported
Mailing Address: PO BOX 3700

Year: 2016

 Gepaid:
 CAC002860636

 TSD EPA ID:
 CAD008252405

CA Waste Code: 343 - Unspecified organic liquid mixture

Disposal Method: H061 - Fuel Blending Prior To Energy Recovery At Another Site

Tons: 0.153

CERS:

Name: SAN JOSE FOUNDRY
Address: 525 W. SAINT JOHN ST.
City,State,Zip: SAN JOSE, CA 95113

Site ID: 189502 CERS ID: T0608501177

CERS Description: Leaking Underground Storage Tank Cleanup Site

Affiliation:

Affiliation Type Desc: Regional Board Caseworker

Entity Name: Regional Water Board - SAN FRANCISCO BAY RWQCB (REGION 2)

Entity Title: Not reported

Affiliation Address: 1515 CLAY ST SUITE 1400

Affiliation City: OAKLAND Affiliation State: CA

Affiliation Country: Not reported
Affiliation Zip: Not reported
Affiliation Phone: Not reported

Affiliation Type Desc: Local Agency Caseworker

Entity Name: Gerald O'Regan - SANTA CLARA COUNTY LOP

Entity Title: Not reported

Affiliation Address: 1555 BERGER DRIVE STE 300

Affiliation City: SAN JOSE

Affiliation State: CA

Affiliation Country: Not reported
Affiliation Zip: Not reported
Affiliation Phone: Not reported

HWTS:

Name: SAN JOSE FOUNDRY Address: 525 W SAINT JOHN ST

Direction Distance

EDR ID Number Elevation Site Database(s) **EPA ID Number**

SAN JOSE FOUNDRY (Continued)

S103880999

LUST S107995463

N/A

Address 2: Not reported

SAN JOSE, CA 951102346 City,State,Zip:

CAC002860636 EPA ID: Inactive Date: 08/11/2016 Create Date: 05/11/2016 Last Act Date: 08/11/2016 Mailing Name: Not reported Mailing Address: PO BOX 3700 Mailing Address 2: Not reported

Mailing City, State, Zip: TURLOCK, CA 95381 Owner Name: SAN JOSE FOUNDRY Owner Address: PO BOX 3700

Owner Address 2: Not reported Owner City, State, Zip: TURLOCK, CA 95381 Contact Name: MIKE MCGEE Contact Address: PO BOX 3700 Contact Address 2: Not reported

City, State, Zip: TURLOCK, CA 95381

146 **BRANDERBURG PROPERTIES**

ENE 129-149 W JULIAN ST 1/4-1/2 SAN JOSE, CA

0.395 mi. 2084 ft.

LUST SANTA CLARA: Relative:

Lower Name: **BRANDERBURG PROPERTIES**

Address: 129-149 W JULIAN ST Actual: City,State,Zip: SAN JOSE, CA 82 ft.

Region: SANTA CLARA SCVWD ID: 07S1E07H05F Date Closed: 08/28/2003 EDR Link ID: 07S1E07H05F

EBJ PARTNERS, LP AA147 LUST S100943412

WSW 341 N MONTGOMERY ST **HAZNET** N/A

SAN JOSE, CA 95110 **HAZMAT** 1/4-1/2

0.395 mi.

CERS 2085 ft. Site 1 of 4 in cluster AA **HWTS**

Relative: LUST SANTA CLARA:

Higher MONTGOMERY STREET PROPERTY Name:

Address: 341 N MONTGOMERY ST Actual:

City,State,Zip: SAN JOSE, CA 84 ft.

Region: SANTA CLARA SCVWD ID: 07S1E07L04F Date Closed: 06/21/2001 EDR Link ID: 07S1E07L04F

LUST:

MONTGOMERY STREET PROPERTY Name:

Address: 341 N MONTGOMERY ST City, State, Zip: SAN JOSE, CA 95150 Lead Agency: SANTA CLARA COUNTY LOP

Case Type: LUST Cleanup Site

Geo Track: http://geotracker.waterboards.ca.gov/profile_report.asp?global_id=T0608501412

Direction Distance

Elevation Site Database(s) EPA ID Number

EBJ PARTNERS, LP (Continued)

S100943412

EDR ID Number

Global Id: T0608501412 Latitude: 37.3364 Longitude: -121.90364

Status: Completed - Case Closed

Status Date: 06/21/2001
Case Worker: UST
RB Case Number: Not reported

Local Agency: SANTA CLARA COUNTY LOP

File Location: All Files are on GeoTracker or in the Local Agency Database

Local Case Number: Not reported

Potential Media Affect: Other Groundwater (uses other than drinking water)

Potential Contaminants of Concern: Gasoline Site History: Not reported

LUST:

Global Id: T0608501412

Contact Type: Regional Board Caseworker
Contact Name: Regional Water Board

Organization Name: SAN FRANCISCO BAY RWQCB (REGION 2)

Address: 1515 CLAY ST SUITE 1400

City: OAKLAND
Email: Not reported
Phone Number: Not reported

Global Id: T0608501412

Contact Type: Local Agency Caseworker
Contact Name: UST CASE WORKER
Organization Name: SANTA CLARA COUNTY LOP
Address: 1555 Berger Drive, Suite 300

City: SAN JOSE
Email: Not reported
Phone Number: 4089183400

LUST:

 Global Id:
 T0608501412

 Action Type:
 Other

 Date:
 01/21/1994

 Action:
 Leak Reported

 Global Id:
 T0608501412

 Action Type:
 ENFORCEMENT

 Date:
 11/19/1996

Action: Notice of Responsibility - #39949

 Global Id:
 T0608501412

 Action Type:
 ENFORCEMENT

 Date:
 03/01/1999

Action: Staff Letter - #27014

 Global Id:
 T0608501412

 Action Type:
 ENFORCEMENT

 Date:
 12/03/1999

 Action:
 Staff Letter - #27016

 Global Id:
 T0608501412

 Action Type:
 ENFORCEMENT

 Date:
 05/10/2000

Direction Distance

Elevation Site Database(s) EPA ID Number

EBJ PARTNERS, LP (Continued)

S100943412

EDR ID Number

Action: Staff Letter - #27018

 Global Id:
 T0608501412

 Action Type:
 ENFORCEMENT

 Date:
 04/10/1995

 Action:
 Staff Letter - #27012

 Global Id:
 T0608501412

 Action Type:
 RESPONSE

 Date:
 11/20/2000

Action: Tank Removal Report / UST Sampling Report

 Global Id:
 T0608501412

 Action Type:
 RESPONSE

 Date:
 06/20/2000

 Action:
 Other Workplan

 Global Id:
 T0608501412

 Action Type:
 RESPONSE

 Date:
 11/09/2000

Action: Verbal Communication

Global Id: T0608501412
Action Type: RESPONSE
Date: 01/25/1994

Action: Unauthorized Release Form

 Global Id:
 T0608501412

 Action Type:
 RESPONSE

 Date:
 06/21/2001

 Action:
 Correspondence

 Global Id:
 T0608501412

 Action Type:
 RESPONSE

 Date:
 11/29/1993

Action: Tank Removal Report / UST Sampling Report

 Global Id:
 T0608501412

 Action Type:
 RESPONSE

 Date:
 02/26/1980

Action: Other Report / Document

 Global Id:
 T0608501412

 Action Type:
 RESPONSE

 Date:
 04/19/1995

Action: Preliminary Site Assessment Report

 Global Id:
 T0608501412

 Action Type:
 RESPONSE

 Date:
 08/01/2000

Action: Soil and Water Investigation Report

 Global Id:
 T0608501412

 Action Type:
 RESPONSE

 Date:
 01/21/1999

 Action:
 Correspondence

Direction
Distance

Elevation Site Database(s) EPA ID Number

EBJ PARTNERS, LP (Continued)

S100943412

EDR ID Number

 Global Id:
 T0608501412

 Action Type:
 REMEDIATION

 Date:
 11/29/1993

 Action:
 Excavation

 Global Id:
 T0608501412

 Action Type:
 ENFORCEMENT

 Date:
 06/21/2001

Action: Closure/No Further Action Letter

Global Id: T0608501412
Action Type: RESPONSE
Date: 07/30/1999

Action: Soil and Water Investigation Workplan

Global Id: T0608501412
Action Type: RESPONSE
Date: 01/17/2000

Action: Soil and Water Investigation Workplan

 Global Id:
 T0608501412

 Action Type:
 RESPONSE

 Date:
 08/08/2000

Action: Soil and Water Investigation Report

 Global Id:
 T0608501412

 Action Type:
 RESPONSE

 Date:
 04/10/1995

Action: Preliminary Site Assessment Report

LUST:

Global Id: T0608501412

Status: Open - Case Begin Date

Status Date: 11/29/1993

Global Id: T0608501412

Status: Open - Site Assessment

Status Date: 11/29/1993

Global Id: T0608501412

Status: Completed - Case Closed

Status Date: 06/21/2001

HAZNET:

Name: EBJ PARTNERS, LP Address: 341 N MONTGOMERY ST

Address 2: Not reported

City,State,Zip: SAN JOSE, CA 951102326
Contact: TONY GONZALEZ

Telephone: 4083181869
Mailing Name: Not reported

Mailing Address: 1855 HAMILTON AVE STE 200

Year: 2016

Gepaid: CAC002875768

Direction Distance

EDR ID Number Elevation Site Database(s) **EPA ID Number**

EBJ PARTNERS, LP (Continued)

S100943412

TSD EPA ID: CAD981382732

CA Waste Code: 151 - Asbestos containing waste

H132 - Landfill Or Surface Impoundment That Will Be Closed As Disposal Method:

Landfill(To Include On-Site Treatment And/Or Stabilization)

Tons: 1.15

SAN JOSE HAZMAT:

Name: FLEET BODY WORK 341 N MONTGOMERY ST Address: City,State,Zip: SAN JOSE, CA 95110

Region: SAN JOSE 401902 File Num:

Auto Body and Paint Class:

CERS:

MONTGOMERY STREET PROPERTY Name:

Address: 341 N MONTGOMERY ST SAN JOSE, CA 95150 City,State,Zip:

Site ID: 195151 CERS ID: T0608501412

CERS Description: Leaking Underground Storage Tank Cleanup Site

Affiliation:

Affiliation Type Desc: Local Agency Caseworker

UST CASE WORKER - SANTA CLARA COUNTY LOP Entity Name:

Entity Title: Not reported

Affiliation Address: 1555 Berger Drive, Suite 300

SAN JOSE Affiliation City:

Affiliation State: CA

Affiliation Country: Not reported Affiliation Zip: Not reported 4089183400 Affiliation Phone:

Regional Board Caseworker Affiliation Type Desc:

Regional Water Board - SAN FRANCISCO BAY RWQCB (REGION 2) Entity Name:

Entity Title: Not reported

Affiliation Address: 1515 CLAY ST SUITE 1400

Affiliation City: OAKLAND Affiliation State: CA

Affiliation Country: Not reported Affiliation Zip: Not reported Affiliation Phone: Not reported

HWTS:

EBJ PARTNERS, LP Name: Address: 341 N MONTGOMERY ST

Not reported Address 2:

SAN JOSE, CA 951102326 City, State, Zip:

EPA ID: CAC002875768 Inactive Date: 11/29/2016 08/29/2016 Create Date: Last Act Date: 11/29/2016 Mailing Name: Not reported

Mailing Address: 1855 HAMILTON AVE STE 200

Direction Distance

Distance Elevation Site EDR ID Number

Database(s) EPA ID Number

EBJ PARTNERS, LP (Continued) S100943412

Mailing Address 2: Not reported

Mailing City, State, Zip: SAN JOSE, CA 951255672
Owner Name: TONY GONZALEZ
Owner Address: 341 N MONTGOMERY ST

Owner Address 2: Not reported

Owner City,State,Zip: SAN JOSE, CA 951102326
Contact Name: TONY GONZALEZ
Contact Address: 341 N MONTGOMERY ST

Contact Address 2: Not reported

City, State, Zip: SAN JOSE, CA 951102326

AA148 MONTGOMERY ST PROPERTY RCRA-SQG 1000985143
WSW 341 MONTGOMERY ST FINDS CAR000002543

 1/4-1/2
 SAN JOSE, CA 95110
 ECHO

 0.395 mi.
 HAZNET

 2085 ft.
 Site 2 of 4 in cluster AA
 HIST CORTESE

 HWTS

Relative:

Higher RCRA-SQG:

Actual: Date Form Received by Agency: 1996-09-01 00:00:00.0

84 ft. Handler Name: MONTGOMERY ST PROPERTY

Handler Address: 341 MONTGOMERY ST SAN JOSE, CA 95110 Handler City, State, Zip: EPA ID: CAR000002543 Contact Name: Not reported Contact Address: Not reported Contact City, State, Zip: Not reported Contact Telephone: Not reported Contact Fax: Not reported Contact Email: Not reported Contact Title: Not reported EPA Region: 09

Land Type: Private
Federal Waste Generator Description: Small Quantity Generator

Non-Notifier: Not reported Biennial Report Cycle: Not reported Accessibility: Not reported Active Site Indicator: Handler Activities State District Owner: Not reported State District: Not reported Mailing Address: MONTEREY HWY Mailing City, State, Zip: SAN JOSE, CA 95112 Owner Name: **EBJ ENTERPRISES INC**

Owner Type: Private
Operator Name: Not reported
Operator Type: Not reported

Short-Term Generator Activity: No Importer Activity: No Mixed Waste Generator: No Transporter Activity: No Transfer Facility Activity: No Recycler Activity with Storage: No Small Quantity On-Site Burner Exemption: Nο Smelting Melting and Refining Furnace Exemption: No **Underground Injection Control:** No Off-Site Waste Receipt: No Universal Waste Indicator: No Universal Waste Destination Facility: No

Distance
Elevation Site

Database(s)

EDR ID Number EPA ID Number

MONTGOMERY ST PROPERTY (Continued)

1000985143

Federal Universal Waste: No

Active Site Fed-Reg Treatment Storage and Disposal Facility:
Active Site Converter Treatment storage and Disposal Facility:
Not reported
Not reported
Not reported

Active Site State-Reg Handler: --

Federal Facility Indicator:

Hazardous Secondary Material Indicator:

Not reported

NN

Sub-Part K Indicator: Not reported

Commercial TSD Indicator:

Treatment Storage and Disposal Type: Not reported 2018 GPRA Permit Baseline: Not on the Baseline 2018 GPRA Renewals Baseline: Not on the Baseline Permit Renewals Workload Universe: Not reported Permit Workload Universe: Not reported Permit Progress Universe: Not reported Post-Closure Workload Universe: Not reported Closure Workload Universe: Not reported

202 GPRA Corrective Action Baseline:

Corrective Action Workload Universe:

Subject to Corrective Action Universe:

No
Non-TSDFs Where RCRA CA has Been Imposed Universe:

TSDFs Potentially Subject to CA Under 3004 (u)/(v) Universe:

No
TSDFs Only Subject to CA under Discretionary Auth Universe:

No

Corrective Action Priority Ranking: No NCAPS ranking

Environmental Control Indicator:

Institutional Control Indicator:

Human Exposure Controls Indicator:

No
Groundwater Controls Indicator:

N/A

Operating TSDF Universe: Not reported Full Enforcement Universe: Not reported

Significant Non-Complier Universe: No Unaddressed Significant Non-Complier Universe: No Addressed Significant Non-Complier Universe: No Significant Non-Complier With a Compliance Schedule Universe: No

Financial Assurance Required: Not reported

Handler Date of Last Change: 2000-09-15 17:30:52.0

Recognized Trader-Importer:

Recognized Trader-Exporter:

No
Importer of Spent Lead Acid Batteries:

No
Exporter of Spent Lead Acid Batteries:

No

Recycler Activity Without Storage:

Manifest Broker:

Sub-Part P Indicator:

Not reported

Not reported

Not reported

Handler - Owner Operator:

Owner/Operator Indicator: Owner

Owner/Operator Name: EBJ ENTERPRISES INC

Legal Status:PrivateDate Became Current:Not reportedDate Ended Current:Not reported

Owner/Operator Address: 1800 MONTEREY HWY
Owner/Operator City, State, Zip: SAN JOSE, CA 95112

Owner/Operator Telephone: 408-295-8222
Owner/Operator Telephone Ext: Not reported
Owner/Operator Fax: Not reported
Owner/Operator Email: Not reported

Distance Elevation Site

ation Site Database(s) EPA ID Number

MONTGOMERY ST PROPERTY (Continued)

1000985143

EDR ID Number

Historic Generators:

Receive Date: 1996-09-01 00:00:00.0

Handler Name: MONTGOMERY ST PROPERTY

Federal Waste Generator Description: Small Quantity Generator

State District Owner: Not reported

Large Quantity Handler of Universal Waste: No Recognized Trader Importer: No Recognized Trader Exporter: No Spent Lead Acid Battery Importer: No Spent Lead Acid Battery Exporter: No Current Record: Yes

Non Storage Recycler Activity: Not reported Electronic Manifest Broker: Not reported

List of NAICS Codes and Descriptions:

NAICS Codes: No NAICS Codes Found

Facility Has Received Notices of Violations:

Violations: No Violations Found

Evaluation Action Summary:

Evaluations: No Evaluations Found

FINDS:

Registry ID: 110010461927

Click Here:

Environmental Interest/Information System:

RCRAInfo is a national information system that supports the Resource Conservation and Recovery Act (RCRA) program through the tracking of events and activities related to facilities that generate, transport, and treat, store, or dispose of hazardous waste. RCRAInfo allows RCRA program staff to track the notification, permit, compliance, and

corrective action activities required under RCRA.

STATE MASTER

<u>Click this hyperlink</u> while viewing on your computer to access additional FINDS: detail in the EDR Site Report.

ECHO:

Envid: 1000985143 Registry ID: 110010461927

DFR URL: http://echo.epa.gov/detailed-facility-report?fid=110010461927

Name: VINCENT ELECTRIC MOTOR COMPANY
Address: 341 NORTH MONTGOMERY STREET

City,State,Zip: SAN JOSE, CA 95110

HAZNET:

Name: MONTGOMERY ST PROPERTY

Address: 341 MONTGOMERY ST

Address 2: Not reported

City,State,Zip: SAN JOSE, CA 951100000
Contact: HELEN MAWHINNEY

Direction Distance Elevation

Elevation Site Database(s) EPA ID Number

MONTGOMERY ST PROPERTY (Continued)

1000985143

EDR ID Number

Telephone: 4082676427 Mailing Name: Not reported

Mailing Address: 550 HAMILTON AVE STE 329

Year: 1995

 Gepaid:
 CAR000002543

 TSD EPA ID:
 CAT080010101

CA Waste Code: 212 - Oxygenated solvents (acetone, butanol, ethyl acetate, etc.)

Disposal Method: H01 - Transfer Station

Tons: 0.0011

Year: 1995

 Gepaid:
 CAR000002543

 TSD EPA ID:
 CAT080010101

CA Waste Code: 343 - Unspecified organic liquid mixture

Disposal Method: H01 - Transfer Station

Tons: 0.0011

Year: 1995

 Gepaid:
 CAR000002543

 TSD EPA ID:
 CAT080010101

CA Waste Code: 181 - Other inorganic solid waste

Disposal Method: H01 - Transfer Station

Tons: 0.0185

Additional Info:

Year: 1995

Gen EPA ID: CAR000002543

Shipment Date: 19951114

Creation Date: 7/26/1996 0:00:00 Receipt Date: 19951121 Manifest ID: 95004169 Trans EPA ID: CAD000048934 Trans Name: Not reported Not reported Trans 2 EPA ID: Trans 2 Name: Not reported CAT080010101 TSDF EPA ID: Not reported Trans Name: TSDF Alt EPA ID: Not reported

TSDF Alt Name: Not reported
Waste Code Description: 181 - Other inorganic solid waste Organics

RCRA Code: D009

Meth Code: H01 - Transfer Station

Quantity Tons:0.0185Waste Quantity:37Quantity Unit:P

Additional Code 1: Not reported Additional Code 2: Not reported Additional Code 3: Not reported Additional Code 4: Not reported Additional Code 5: Not reported Not reported

Shipment Date: 19951004

Creation Date: 7/26/1996 0:00:00

Receipt Date: 19951010

Direction Distance

EDR ID Number Elevation Site Database(s) **EPA ID Number**

MONTGOMERY ST PROPERTY (Continued)

1000985143

Manifest ID: 95004126 CAD000048934 Trans EPA ID: Trans Name: Not reported Trans 2 EPA ID: Not reported Trans 2 Name: Not reported CAT080010101 TSDF EPA ID: Not reported Trans Name: TSDF Alt EPA ID: Not reported TSDF Alt Name: Not reported

Waste Code Description: 343 - Unspecified organic liquid mixture

RCRA Code: D001

Meth Code: H01 - Transfer Station

Quantity Tons: 0.0011 Waste Quantity: Quantity Unit:

Additional Code 1: Not reported Additional Code 2: Not reported Additional Code 3: Not reported Additional Code 4: Not reported Additional Code 5: Not reported

Shipment Date: 19951004

Creation Date: 7/26/1996 0:00:00 Receipt Date: 19951010 Manifest ID: 95004126 Trans EPA ID: CAD000048934 Trans Name: Not reported Trans 2 EPA ID: Not reported Trans 2 Name: Not reported CAT080010101 TSDF EPA ID: Not reported Trans Name: TSDF Alt EPA ID: Not reported TSDF Alt Name: Not reported

212 - Oxygenated solvents (acetone, butanol, ethyl acetate, etc. Waste Code Description:

RCRA Code: Not reported

Meth Code: H01 - Transfer Station

Quantity Tons: 0.0011 Waste Quantity: **Quantity Unit:** L

Additional Code 1: Not reported Additional Code 2: Not reported Additional Code 3: Not reported Additional Code 4: Not reported Additional Code 5: Not reported

HIST CORTESE:

MONTGOMERY ST PROPERTY edr_fname:

341 MONTGOMERY edr_fadd1: SAN JOSE, CA 95110 City,State,Zip:

Region: **CORTESE** Facility County Code: 43 Reg By: **LTNKA** Reg Id: 43-1441

HWTS:

Name: MONTGOMERY ST PROPERTY

Direction Distance

EDR ID Number Elevation Site Database(s) **EPA ID Number**

MONTGOMERY ST PROPERTY (Continued)

1000985143

LUST

EMI

HIST LUST

Cortese

S103880994

N/A

Address: 341 MONTGOMERY ST

Address 2: Not reported

City,State,Zip: SAN JOSE, CA 951100000

EPA ID: CAR000002543 Inactive Date: 06/30/1996 Create Date: 12/08/1995 Last Act Date: 07/06/2010

Mailing Name: C/O LEVIN ENTERPRISES INC Mailing Address: 550 HAMILTON AVE STE 329

Mailing Address 2: Not reported

Mailing City, State, Zip: PALO ALTO, CA 943012031 Owner Name: **EBJ ENTERPRISES INC** Owner Address: 550 HAMILTON AVE STE 329

Owner Address 2: Not reported

PALO ALTO, CA 943010000 Owner City, State, Zip: Contact Name: **HELEN MAWHINNEY**

1800 MONTEREY HWY_ Contact Address: _V97 CC

Contact Address 2: Not reported

City, State, Zip: SAN JOSE, CA 951120000

AA149 MONTGOMERY STREET PROPERTY

wsw **341 N MONTGOMERY ST**

1/4-1/2 SAN JOSE, CA 95150 0.395 mi.

2085 ft. Site 3 of 4 in cluster AA

Relative: LUST REG 2: Higher Region:

Facility Id: Not reported Actual:

Facility Status: Case Closed 84 ft. Case Number: 07S1E07L04f How Discovered: Not reported Not reported Leak Cause: Not reported Leak Source: Date Leak Confirmed: Not reported

> Oversight Program: LUST

Prelim. Site Assesment Wokplan Submitted: Not reported Preliminary Site Assesment Began: 11/29/1993 Pollution Characterization Began: 11/29/1993 Pollution Remediation Plan Submitted: Not reported Date Remediation Action Underway: Not reported Date Post Remedial Action Monitoring Began: Not reported

HIST LUST SANTA CLARA:

Name: Montgomery Street Property Address: 341 N Montgomery St

City: San Jose SANTA CLARA Region:

Region Code:

SCVWD ID: 07S1E07L04 Oversite Agency: SCVWD

Date Listed: 1994-05-31 00:00:00 Closed Date: 2001-06-21 00:00:00

CORTESE:

MONTGOMERY STREET PROPERTY Name:

Address: 341 N MONTGOMERY ST

Direction Distance

EDR ID Number Elevation Site Database(s) **EPA ID Number**

MONTGOMERY STREET PROPERTY (Continued)

S103880994

SAN JOSE, CA 95150 City, State, Zip:

CORTESE Region: Envirostor Id: Not reported Global ID: T0608501412

LUST CLEANUP SITE Site/Facility Type:

Cleanup Status: **COMPLETED - CASE CLOSED**

Status Date: Not reported Site Code: Not reported Latitude: Not reported Longitude: Not reported Owner: Not reported Enf Type: Not reported Swat R: Not reported Flag: active Order No: Not reported Not reported Waste Discharge System No: Not reported Effective Date: Region 2: Not reported WID Id: Not reported Solid Waste Id No: Not reported Waste Management Uit Name: Not reported File Name: Active Open

EMI:

VINCENT ELECTRIC MOTOR COMPANY Name:

Address: 341 N MONTGOMERY ST SAN JOSE, CA 95150 City, State, Zip:

1995 Year: County Code: 43 SF Air Basin: Facility ID: 6423 Air District Name: BA 7694 SIC Code:

BAY AREA AQMD Air District Name: Community Health Air Pollution Info System: Not reported Consolidated Emission Reporting Rule: Not reported

Total Organic Hydrocarbon Gases Tons/Yr: 2 Reactive Organic Gases Tons/Yr: 1 0 Carbon Monoxide Emissions Tons/Yr: NOX - Oxides of Nitrogen Tons/Yr: 1 SOX - Oxides of Sulphur Tons/Yr: 0 Particulate Matter Tons/Yr: Part. Matter 10 Micrometers and Smllr Tons/Yr:0

VINCENT ELECTRIC MOTOR COMPANY Name:

341 N MONTGOMERY ST Address: City, State, Zip: SAN JOSE, CA 95150

1996 Year: County Code: 43 Air Basin: SF Facility ID: 6423 Air District Name: BA SIC Code: 7694

Air District Name: **BAY AREA AQMD** Community Health Air Pollution Info System: Not reported Consolidated Emission Reporting Rule: Not reported

Total Organic Hydrocarbon Gases Tons/Yr: 2

Direction Distance

EDR ID Number Elevation Site Database(s) **EPA ID Number**

MONTGOMERY STREET PROPERTY (Continued)

S103880994

Reactive Organic Gases Tons/Yr: 0 Carbon Monoxide Emissions Tons/Yr: NOX - Oxides of Nitrogen Tons/Yr: 1 SOX - Oxides of Sulphur Tons/Yr: 0 Particulate Matter Tons/Yr: Part. Matter 10 Micrometers and Smllr Tons/Yr:0

VINCENT ELECTRIC MOTOR COMPANY Name:

Address: 341 N MONTGOMERY ST City,State,Zip: SAN JOSE, CA 95150

Year: 1997 County Code: 43 Air Basin: SF Facility ID: 6423 Air District Name: BA 7694 SIC Code:

Air District Name: **BAY AREA AQMD** Community Health Air Pollution Info System: Not reported Consolidated Emission Reporting Rule: Not reported

Total Organic Hydrocarbon Gases Tons/Yr: Reactive Organic Gases Tons/Yr: 1 Carbon Monoxide Emissions Tons/Yr: 0 NOX - Oxides of Nitrogen Tons/Yr: 1 SOX - Oxides of Sulphur Tons/Yr: 0 Particulate Matter Tons/Yr: Part. Matter 10 Micrometers and Smllr Tons/Yr:0

Name: VINCENT ELECTRIC MOTOR COMPANY

Address: 341 N MONTGOMERY ST City, State, Zip: SAN JOSE, CA 95150

1998 Year: County Code: 43 Air Basin: SF Facility ID: 6423 Air District Name: BA SIC Code: 7694

Air District Name: **BAY AREA AQMD** Community Health Air Pollution Info System: Not reported Consolidated Emission Reporting Rule: Not reported

Total Organic Hydrocarbon Gases Tons/Yr: Reactive Organic Gases Tons/Yr: 1 Carbon Monoxide Emissions Tons/Yr: 0 NOX - Oxides of Nitrogen Tons/Yr: 0 SOX - Oxides of Sulphur Tons/Yr: 0 Particulate Matter Tons/Yr: 0 Part. Matter 10 Micrometers and Smllr Tons/Yr:0

VINCENT ELECTRIC MOTOR COMPANY Name:

Address: 341 N MONTGOMERY ST City,State,Zip: SAN JOSE, CA 95150

Year: 1999 County Code: 43 SF Air Basin: Facility ID: 6423 Air District Name: BA 7694 SIC Code:

Air District Name: BAY AREA AQMD

Direction Distance

EDR ID Number Elevation Site Database(s) **EPA ID Number**

MONTGOMERY STREET PROPERTY (Continued)

S103880994

Community Health Air Pollution Info System: Not reported Not reported Consolidated Emission Reporting Rule:

Total Organic Hydrocarbon Gases Tons/Yr: Reactive Organic Gases Tons/Yr: Carbon Monoxide Emissions Tons/Yr: 0 NOX - Oxides of Nitrogen Tons/Yr: 0 SOX - Oxides of Sulphur Tons/Yr: 0 Particulate Matter Tons/Yr: 0 Part. Matter 10 Micrometers and Smllr Tons/Yr:0

VINCENT ELECTRIC MOTOR COMPANY Name:

Address: 341 N MONTGOMERY ST City, State, Zip: SAN JOSE, CA 95150

2000 Year: County Code: 43 SF Air Basin: Facility ID: 6423 Air District Name: BA SIC Code: 7694

BAY AREA AQMD Air District Name: Community Health Air Pollution Info System: Not reported Consolidated Emission Reporting Rule: Not reported

Total Organic Hydrocarbon Gases Tons/Yr: Reactive Organic Gases Tons/Yr: 1 Carbon Monoxide Emissions Tons/Yr: 0 NOX - Oxides of Nitrogen Tons/Yr: 0 SOX - Oxides of Sulphur Tons/Yr: 0 Particulate Matter Tons/Yr:

Part. Matter 10 Micrometers and Smllr Tons/Yr:0

AA150 FLEET BODYWORX INC CPS-SLIC S113060266 341 N MONTGOMERY ST **WSW HAZNET** N/A

SAN JOSE, CA 95110 1/4-1/2 0.395 mi.

2085 ft. Site 4 of 4 in cluster AA

Relative: CPS-SLIC: Higher Name:

AMERICAN DRUMS INC. Address: 345 N MONTGOMERY Actual: SAN JOSE, CA 95110 City,State,Zip: 84 ft. Region: STATE

Facility Status: Open - Inactive Status Date: 12/01/2015 Global Id: T10000008060

SAN FRANCISCO BAY RWQCB (REGION 2) Lead Agency:

Lead Agency Case Number: Not reported Latitude: 37.3362 Longitude: -121.90462

Cleanup Program Site Case Type:

Case Worker: UUU Local Agency: Not reported RB Case Number: 43S0607

All Files are on GeoTracker or in the Local Agency Database File Location:

Potential Media Affected:

Potential Contaminants of Concern: Polychlorinated biphenyls (PCBs), Arsenic, Chromium, Copper, Lead

Site History: Not reported **CERS**

HWTS

Direction Distance Elevation

evation Site Database(s) EPA ID Number

FLEET BODYWORX INC (Continued)

S113060266

EDR ID Number

Click here to access the California GeoTracker records for this facility:

HAZNET:

Name: FLEET BODYWORX INC Address: 341 N MONTGOMERY ST

Address 2: Not reported

City, State, Zip: SAN JOSE, CA 951102326

Contact: RON ZAMUDIO
Telephone: 4082910676
Mailing Name: Not reported

Mailing Address: 341 N MONTGOMERY ST

Year: 2019

 Gepaid:
 CAL000100853

 TSD EPA ID:
 NED981723513

CA Waste Code: 252 - Other still bottom waste

Disposal Method: H040 - Incineration--Thermal Destruction Other Than Use As A Fuel

Tons: 0.20000

Year: 2018

 Gepaid:
 CAL000100853

 TSD EPA ID:
 NED981723513

CA Waste Code: 252 - Other still bottom waste

Disposal Method: H040 - Incineration--Thermal Destruction Other Than Use As A Fuel

Tons: 0.19000

Year: 2016

 Gepaid:
 CAL000100853

 TSD EPA ID:
 UTD981552177

CA Waste Code: 352 - Other organic solids

Disposal Method: H040 - Incineration--Thermal Destruction Other Than Use As A Fuel

Tons: 0.05

Year: 2016

 Gepaid:
 CAL000100853

 TSD EPA ID:
 NED981723513

CA Waste Code: 252 - Other still bottom waste

Disposal Method: H040 - Incineration--Thermal Destruction Other Than Use As A Fuel

Tons: 0.2

Year: 2016

 Gepaid:
 CAL000100853

 TSD EPA ID:
 CAD059494310

CA Waste Code: 331 - Off-specification, aged or surplus organics
Disposal Method: H141 - Storage, Bulking, And/Or Transfer Off Site--No

Treatment/Reovery (H010-H129) Or (H131-H135)

Tons: 0.15

Year: 2015

 Gepaid:
 CAL000100853

 TSD EPA ID:
 NED981723513

CA Waste Code: 252 - Other still bottom waste

Disposal Method: H040 - Incineration--Thermal Destruction Other Than Use As A Fuel

Tons: 0.15

Year: 2014

Direction Distance

EDR ID Number Elevation Site Database(s) **EPA ID Number**

FLEET BODYWORX INC (Continued)

S113060266

Gepaid: CAL000100853 TSD EPA ID: TXD077603371

CA Waste Code: 252 - Other still bottom waste

Disposal Method: H061 - Fuel Blending Prior To Energy Recovery At Another Site

Tons: 0.11

Year: 2013

CAL000100853 Gepaid: TSD EPA ID: TXD077603371

CA Waste Code: 252 - Other still bottom waste

Disposal Method: H061 - Fuel Blending Prior To Energy Recovery At Another Site

Tons: 0.05

Year: 2012

CAL000100853 Gepaid: TSD EPA ID: TXD077603371

CA Waste Code: 252 - Other still bottom waste

Disposal Method: H061 - Fuel Blending Prior To Energy Recovery At Another Site

Tons: 0.15

Year: 2009

CAL000100853 Gepaid: TSD EPA ID: TXD077603371

CA Waste Code: 252 - Other still bottom waste

Disposal Method: H061 - Fuel Blending Prior To Energy Recovery At Another Site

Tons: 0.15

> Click this hyperlink while viewing on your computer to access 20 additional CA HAZNET: record(s) in the EDR Site Report.

Additional Info:

Year: 2006

CAL000100853 Gen EPA ID:

Shipment Date: 20061228

9/20/2007 18:30:30 Creation Date: Receipt Date: 20070116 Manifest ID: 000199073CEX Trans EPA ID: TXR000050930

SAFETY-KLEEN SYSTEMS INC Trans Name:

Trans 2 EPA ID: OKD981588791

Trans 2 Name: **TRIAD**

TSDF EPA ID: TXD077603371

Trans Name: SAFETY-KLEEN SYSTEMS INC

TSDF Alt EPA ID: Not reported TSDF Alt Name: Not reported

252 - Oher still bottom waste 261 Polychlorinated biphenyls and Waste Code Description:

material containing PCBs

RCRA Code: F005

Meth Code: H061 - Fuel Blending Prior To Energy Recovery At Another Site

Quantity Tons: 0.056 Waste Quantity: 112 Quantity Unit: Р Additional Code 1: F003 Additional Code 2: D005 Additional Code 3: D001

Direction Distance

EDR ID Number Elevation Site Database(s) **EPA ID Number**

FLEET BODYWORX INC (Continued)

S113060266

Additional Code 4: Not reported Additional Code 5: Not reported

Shipment Date: 20061005

Creation Date: 6/29/2007 18:30:27 Receipt Date: 20061023 Manifest ID: 001821931JJK

Trans EPA ID: TXR000050930

Trans Name: SAFETY-KLEEN SYSTEMS INC

Trans 2 EPA ID: OKD981588791

Trans 2 Name: **TRIAD**

TSDF EPA ID: TXD077603371

Trans Name: SAFETY-KLEEN SYSTEMS INC

TSDF Alt EPA ID: Not reported TSDF Alt Name: Not reported

Waste Code Description: 252 - Oher still bottom waste 261 Polychlorinated biphenyls and

material containing PCBs

RCRA Code:

Meth Code: H061 - Fuel Blending Prior To Energy Recovery At Another Site

Quantity Tons: 0.056 Waste Quantity: 112 Quantity Unit: Ρ Additional Code 1: F003 Additional Code 2: D005 Additional Code 3: D001 Additional Code 4: Not reported Additional Code 5: Not reported

Additional Info:

2001 Year:

Gen EPA ID: CAL000100853

Shipment Date: 20011217

Creation Date: 2/13/2002 0:00:00 Receipt Date: 20011221

Manifest ID: 21325760 Trans EPA ID: SCR000075150 Trans Name: Not reported Trans 2 EPA ID: Not reported Trans 2 Name: Not reported TSDF EPA ID: CA0000084517 Trans Name: Not reported CA0000084517 TSDF Alt EPA ID: TSDF Alt Name: Not reported

Waste Code Description: 212 - Oxygenated solvents (acetone, butanol, ethyl acetate, etc.

RCRA Code: F005

Meth Code: H01 - Transfer Station

0.018 Quantity Tons: Waste Quantity: 36 Quantity Unit:

Not reported Additional Code 1: Additional Code 2: Not reported Not reported Additional Code 3: Additional Code 4: Not reported Additional Code 5: Not reported

20011203 Shipment Date:

Direction Distance

Elevation Site Database(s) EPA ID Number

FLEET BODYWORX INC (Continued)

S113060266

EDR ID Number

Creation Date: 2/13/2002 0:00:00 Receipt Date: 20011206 Manifest ID: 21319701 Trans EPA ID: SCR000075150 Trans Name: Not reported Trans 2 EPA ID: Not reported Trans 2 Name: Not reported TSDF EPA ID: CA0000084517 Trans Name: Not reported TSDF Alt EPA ID: CA0000084517 TSDF Alt Name: Not reported

Waste Code Description: 212 - Oxygenated solvents (acetone, butanol, ethyl acetate, etc.

RCRA Code: F005

Meth Code: H01 - Transfer Station

Quantity Tons:0.018Waste Quantity:36Quantity Unit:P

Additional Code 1: Not reported Additional Code 2: Not reported Additional Code 3: Not reported Additional Code 4: Not reported Additional Code 5: Not reported

Shipment Date: 20011119 Creation Date: 1/16/2002 0:00:00 Receipt Date: 20011127 21316827 Manifest ID: Trans EPA ID: SCR000075150 Trans Name: Not reported Not reported Trans 2 EPA ID: Trans 2 Name: Not reported TSDF EPA ID: CA0000084517 Trans Name: Not reported TSDF Alt EPA ID: CA0000084517

Waste Code Description: 212 - Oxygenated solvents (acetone, butanol, ethyl acetate, etc.

Not reported

Not reported

RCRA Code: F005

TSDF Alt Name:

Trans Name:

Meth Code: H01 - Transfer Station

Quantity Tons:0.018Waste Quantity:36Quantity Unit:P

Additional Code 1:

Additional Code 2:

Additional Code 3:

Additional Code 4:

Additional Code 4:

Additional Code 5:

Not reported

Not reported

Not reported

Shipment Date: 20011105 Creation Date: 1/16/2002 0:00:00 Receipt Date: 20011107 Manifest ID: 21373527 Trans EPA ID: SCR000075150 Trans Name: Not reported Trans 2 EPA ID: Not reported Trans 2 Name: Not reported TSDF EPA ID: CA0000084517

Direction Distance

EDR ID Number Elevation Site Database(s) **EPA ID Number**

FLEET BODYWORX INC (Continued)

S113060266

TSDF Alt EPA ID: CA0000084517 TSDF Alt Name: Not reported

Waste Code Description: 212 - Oxygenated solvents (acetone, butanol, ethyl acetate, etc.

RCRA Code: F005

Meth Code: H01 - Transfer Station

0.018 **Quantity Tons:** Waste Quantity: 36 Р Quantity Unit:

Additional Code 1: Not reported Additional Code 2: Not reported Additional Code 3: Not reported Additional Code 4: Not reported Additional Code 5: Not reported

Shipment Date: 20011031

Creation Date: 1/16/2002 0:00:00

Receipt Date: 20011102 Manifest ID: 21411251 Trans EPA ID: CAD008252405 Trans Name: Not reported Trans 2 EPA ID: Not reported Trans 2 Name: Not reported TSDF EPA ID: CAD009452657 Trans Name: Not reported CAD009452657 TSDF Alt EPA ID: TSDF Alt Name: Not reported

Waste Code Description: 214 - Unspecified solvent mixture

RCRA Code: D001

Meth Code: R01 - Recycler

Quantity Tons: 0.144 Waste Quantity: 40 Quantity Unit: G

Additional Code 1: Not reported Additional Code 2: Not reported Additional Code 3: Not reported Additional Code 4: Not reported Additional Code 5: Not reported

Shipment Date: 20011031

Creation Date: 1/16/2002 0:00:00 Receipt Date: 20011102

Manifest ID: 21411251 Trans EPA ID: CAD008252405 Trans Name: Not reported Trans 2 EPA ID: Not reported Trans 2 Name: Not reported TSDF EPA ID: CAD009452657 Trans Name: Not reported TSDF Alt EPA ID: CAD009452657 TSDF Alt Name: Not reported

Waste Code Description: 214 - Unspecified solvent mixture

RCRA Code: D001

Meth Code: - Not reported

Quantity Tons: 0 Waste Quantity: 0 Quantity Unit: G

Additional Code 1: Not reported

Direction Distance

EDR ID Number Elevation Site Database(s) **EPA ID Number**

FLEET BODYWORX INC (Continued)

S113060266

Additional Code 2: Not reported Additional Code 3: Not reported Additional Code 4: Not reported Additional Code 5: Not reported

20011022 Shipment Date: Creation Date: 1/16/2002 0:00:00 Receipt Date: 20011024 Manifest ID: 21402320 Trans EPA ID: SCR000075150 Trans Name: Not reported Trans 2 EPA ID: Not reported Trans 2 Name: Not reported TSDF EPA ID: CA0000084517 Trans Name: Not reported TSDF Alt EPA ID: CA0000084517 TSDF Alt Name: Not reported

Waste Code Description: 212 - Oxygenated solvents (acetone, butanol, ethyl acetate, etc.

RCRA Code:

H01 - Transfer Station Meth Code:

Quantity Tons: 0.018 Waste Quantity: 36 Quantity Unit:

Additional Code 1: Not reported Additional Code 2: Not reported Additional Code 3: Not reported Additional Code 4: Not reported Additional Code 5: Not reported

Shipment Date: 20011017

Creation Date: 12/17/2001 0:00:00

Receipt Date: 20011019 Manifest ID: 21409808 CAD008252405 Trans EPA ID: Trans Name: Not reported Trans 2 EPA ID: Not reported Trans 2 Name: Not reported TSDF EPA ID: CAD009452657 Trans Name: Not reported CAD009452657 TSDF Alt EPA ID: TSDF Alt Name: Not reported

Waste Code Description: 214 - Unspecified solvent mixture

RCRA Code: D001

Meth Code: R01 - Recycler Quantity Tons: 0.1728 Waste Quantity: 48 Quantity Unit: G

Additional Code 1: Not reported Additional Code 2: Not reported Additional Code 3: Not reported Additional Code 4: Not reported Additional Code 5: Not reported

Shipment Date: 20011009

Creation Date: 12/17/2001 0:00:00

Receipt Date: 20011012 Manifest ID: 21393851

Direction Distance

EDR ID Number Elevation Site Database(s) **EPA ID Number**

FLEET BODYWORX INC (Continued)

S113060266

Trans EPA ID: SCR000075150 Trans Name: Not reported Not reported Trans 2 EPA ID: Trans 2 Name: Not reported TSDF EPA ID: CA0000084517 Not reported Trans Name: TSDF Alt EPA ID: Not reported TSDF Alt Name: Not reported

Waste Code Description: 212 - Oxygenated solvents (acetone, butanol, ethyl acetate, etc.

RCRA Code: F005

Meth Code: H01 - Transfer Station

0.018 Quantity Tons: Waste Quantity: 36 Quantity Unit:

Additional Code 1: Not reported Additional Code 2: Not reported Additional Code 3: Not reported Additional Code 4: Not reported Additional Code 5: Not reported

Shipment Date: 20011003

Creation Date: 12/17/2001 0:00:00

Receipt Date: 20011011 Manifest ID: 21408333 Trans EPA ID: CAD008252405 Trans Name: Not reported Trans 2 EPA ID: Not reported Trans 2 Name: Not reported TSDF EPA ID: CAD009452657 Not reported Trans Name: TSDF Alt EPA ID: Not reported TSDF Alt Name: Not reported

Waste Code Description: 214 - Unspecified solvent mixture

RCRA Code: D001 Meth Code: R01 - Recycler

0.1476 Quantity Tons: Waste Quantity: 41 Quantity Unit: G

Additional Code 1: Not reported Additional Code 2: Not reported Additional Code 3: Not reported Additional Code 4: Not reported Additional Code 5: Not reported

Additional Info:

1998 Year:

Gen EPA ID: CAL000100853

Shipment Date: 19981224 Creation Date: 2/8/1999 0:00:00 Receipt Date: 19981231 Manifest ID: 98411116 Trans EPA ID: CAD008252405 Trans Name: Not reported Trans 2 EPA ID: Not reported Trans 2 Name: Not reported CAD009452657 TSDF EPA ID:

Direction Distance Elevation

vation Site Database(s) EPA ID Number

FLEET BODYWORX INC (Continued)

S113060266

EDR ID Number

Trans Name: Not reported
TSDF Alt EPA ID: CAD009452657
TSDF Alt Name: Not reported

Waste Code Description: 214 - Unspecified solvent mixture

RCRA Code: D001

Meth Code: R01 - Recycler

Quantity Tons:0.09Waste Quantity:25Quantity Unit:G

Additional Code 1: Not reported Additional Code 2: Not reported Additional Code 3: Not reported Additional Code 4: Not reported Additional Code 5: Not reported

Shipment Date: 19981211

Creation Date: 3/22/2000 0:00:00

Receipt Date: 19981218 Manifest ID: 98410497 CAD008252405 Trans EPA ID: Trans Name: Not reported Trans 2 EPA ID: Not reported Trans 2 Name: Not reported TSDF EPA ID: CAD009452657 Trans Name: Not reported CAD009452657 TSDF Alt EPA ID: TSDF Alt Name: Not reported

Waste Code Description: 214 - Unspecified solvent mixture

RCRA Code: D001

Meth Code: R01 - Recycler

Quantity Tons:0.09Waste Quantity:25Quantity Unit:G

Additional Code 1: Not reported
Additional Code 2: Not reported
Additional Code 3: Not reported
Additional Code 4: Not reported
Additional Code 5: Not reported

Shipment Date: 19981125

Creation Date: 1/13/1999 0:00:00

Receipt Date: 19981130 Manifest ID: 98410083 CAD008252405 Trans EPA ID: Trans Name: Not reported Trans 2 EPA ID: Not reported Trans 2 Name: Not reported CAD009452657 TSDF EPA ID: Trans Name: Not reported TSDF Alt EPA ID: CAD009452657 TSDF Alt Name: Not reported

Waste Code Description: 214 - Unspecified solvent mixture

RCRA Code: D001
Meth Code: R01 - Recycler

Quantity Tons:0.0756Waste Quantity:21Quantity Unit:G

Direction Distance Elevation

vation Site Database(s) EPA ID Number

FLEET BODYWORX INC (Continued)

S113060266

EDR ID Number

Additional Code 1: Not reported Additional Code 2: Not reported Additional Code 3: Not reported Additional Code 4: Not reported Additional Code 5: Not reported

Shipment Date: 19981112 Creation Date: 1/5/1999 0:00:00 Receipt Date: 19981117 Manifest ID: 98408733 CAD008252405 Trans EPA ID: Trans Name: Not reported Trans 2 EPA ID: Not reported Trans 2 Name: Not reported CAD009452657 TSDF EPA ID: Trans Name: Not reported TSDF Alt EPA ID: CAD009452657 TSDF Alt Name: Not reported

Waste Code Description: 214 - Unspecified solvent mixture

RCRA Code: D001

Meth Code: R01 - Recycler
Quantity Tons: 0.0684
Waste Quantity: 19
Quantity Unit: G

Additional Code 1: Not reported Additional Code 2: Not reported Additional Code 3: Not reported Additional Code 4: Not reported Additional Code 5: Not reported

Shipment Date: 19981030

Creation Date: 12/10/1998 0:00:00

Receipt Date: 19981103 Manifest ID: 98408159 Trans EPA ID: CAD008252405 Trans Name: Not reported Trans 2 EPA ID: Not reported Trans 2 Name: Not reported CAD009452657 TSDF EPA ID: Trans Name: Not reported TSDF Alt EPA ID: Not reported TSDF Alt Name: Not reported

Waste Code Description: 214 - Unspecified solvent mixture

RCRA Code: D001

Meth Code:R01 - RecyclerQuantity Tons:0.0648Waste Quantity:18Quantity Unit:G

Additional Code 1: Not reported Additional Code 2: Not reported Additional Code 3: Not reported Additional Code 4: Not reported Additional Code 5: Not reported

 Shipment Date:
 19981015

 Creation Date:
 12/7/1998 0:00:00

 Receipt Date:
 19981019

Direction Distance

Elevation Site Database(s) EPA ID Number

FLEET BODYWORX INC (Continued)

S113060266

EDR ID Number

Manifest ID: 98407534 CAD008252405 Trans EPA ID: Trans Name: Not reported Trans 2 EPA ID: Not reported Trans 2 Name: Not reported CAD009452657 TSDF EPA ID: Not reported Trans Name: CAD009452657 TSDF Alt EPA ID: TSDF Alt Name: Not reported

Waste Code Description: 214 - Unspecified solvent mixture

RCRA Code: D001 Meth Code: R01 - Recycler

Quantity Tons:0.0648Waste Quantity:18Quantity Unit:G

Additional Code 1: Not reported Additional Code 2: Not reported Additional Code 3: Not reported Additional Code 4: Not reported Additional Code 5: Not reported Not reported

Shipment Date: 19981001

Creation Date: 11/23/1998 0:00:00

Receipt Date: 19981012 Manifest ID: 98407000 Trans EPA ID: CAD008252405 Trans Name: Not reported Trans 2 EPA ID: Not reported Trans 2 Name: Not reported CAD009452657 TSDF EPA ID: Not reported Trans Name: TSDF Alt EPA ID: Not reported TSDF Alt Name: Not reported

Waste Code Description: 214 - Unspecified solvent mixture

RCRA Code: D001

Meth Code: R01 - Recycler Quantity Tons: 0.0468

Waste Quantity: 13
Quantity Unit: G

Additional Code 1: Not reported Additional Code 2: Not reported Additional Code 3: Not reported Additional Code 4: Not reported Additional Code 5: Not reported Not reported

Shipment Date: 19980902

Creation Date: 11/2/1998 0:00:00

Receipt Date: 19980903 Manifest ID: 98405681 Trans EPA ID: CAD008252405 Trans Name: Not reported Trans 2 EPA ID: Not reported Not reported Trans 2 Name: TSDF EPA ID: CAD009452657 Trans Name: Not reported TSDF Alt EPA ID: Not reported TSDF Alt Name: Not reported

Distance

Elevation Site Database(s) EPA ID Number

FLEET BODYWORX INC (Continued)

Quantity Unit:

S113060266

EDR ID Number

Waste Code Description: 214 - Unspecified solvent mixture

G

RCRA Code: D001
Meth Code: R01 - Recycler
Quantity Tons: 0.0468
Waste Quantity: 13

Additional Code 1: Not reported Additional Code 2: Not reported Additional Code 3: Not reported Additional Code 4: Not reported Additional Code 5: Not reported Not reported

Shipment Date: 19980821

Creation Date: 10/20/1998 0:00:00

Receipt Date: 19980826 Manifest ID: 98403949 Trans EPA ID: CAD008252405 Trans Name: Not reported Trans 2 EPA ID: Not reported Trans 2 Name: Not reported TSDF EPA ID: CAD009452657 Trans Name: Not reported TSDF Alt EPA ID: Not reported TSDF Alt Name: Not reported

Waste Code Description: 214 - Unspecified solvent mixture

RCRA Code: D001

Meth Code: R01 - Recycler Quantity Tons: 0.1008

Quantity Tons:0.1Waste Quantity:28Quantity Unit:G

Additional Code 1: Not reported
Additional Code 2: Not reported
Additional Code 3: Not reported
Additional Code 4: Not reported
Additional Code 5: Not reported

Shipment Date: 19980805

Creation Date: 10/1/1998 0:00:00

19980812 Receipt Date: Manifest ID: 98403342 Trans EPA ID: CAD008252405 Trans Name: Not reported Trans 2 EPA ID: Not reported Trans 2 Name: Not reported TSDF EPA ID: CAD009452657 Trans Name: Not reported TSDF Alt EPA ID: Not reported TSDF Alt Name: Not reported

Waste Code Description: 214 - Unspecified solvent mixture

RCRA Code: D001

Meth Code: R01 - Recycler

Quantity Tons: 0.1008

Waste Quantity: 28

Waste Quantity: 28
Quantity Unit: G

Additional Code 1: Not reported Additional Code 2: Not reported Additional Code 3: Not reported

Direction Distance

Elevation Site Database(s) **EPA ID Number**

FLEET BODYWORX INC (Continued)

S113060266

EDR ID Number

Additional Code 4: Not reported Additional Code 5: Not reported

Additional Info:

Year: 2012

Gen EPA ID: CAL000100853

Shipment Date: 20121227

Creation Date: 5/14/2013 22:15:27

Receipt Date: 20130115 Manifest ID: 003618621SKS Trans EPA ID: TXR000081205

Trans Name: SAFETY-KLEEN SYSTEMS INC

Trans 2 EPA ID: OKD981588791

Trans 2 Name: TRIAD TRANSPORT INC

TSDF EPA ID: TXD077603371

Trans Name: SAFETY-KLEEN SYSTEMS INC

TSDF Alt EPA ID: Not reported TSDF Alt Name: Not reported

252 - Oher still bottom waste 261 Polychlorinated biphenyls and Waste Code Description:

material containing PCBs

RCRA Code: F005

Meth Code: H061 - Fuel Blending Prior To Energy Recovery At Another Site

0.05

Quantity Tons: Waste Quantity: 100 Quantity Unit: Ρ Additional Code 1: F003 Additional Code 2: D005 Additional Code 3: D001 Additional Code 4: Not reported Additional Code 5: Not reported

Shipment Date: 20121001

Creation Date: 8/22/2013 22:15:07

Receipt Date: 20121016 Manifest ID: 003315694SKS Trans EPA ID: TXR000081205

Trans Name: SAFETY-KLEEN SYSTEMS INC

Trans 2 EPA ID: OKD981588791

Trans 2 Name: TRIAD TRANSPORT INC

TSDF EPA ID: TXD077603371

Trans Name: SAFETY-KLEEN SYSTEMS INC

TSDF Alt EPA ID: Not reported Not reported TSDF Alt Name:

Waste Code Description: 252 - Oher still bottom waste 261 Polychlorinated biphenyls and

material containing PCBs

RCRA Code: F005

Meth Code: H061 - Fuel Blending Prior To Energy Recovery At Another Site

Quantity Tons: 0.1 Waste Quantity: 200 Quantity Unit: Additional Code 1: F003 Additional Code 2: D005 Additional Code 3: D001 Additional Code 4: Not reported Additional Code 5: Not reported

Direction Distance Elevation

EDR ID Number
on Site Database(s) EPA ID Number

FLEET BODYWORX INC (Continued)

S113060266

Additional Info:

Year: 1999

Gen EPA ID: CAL000100853

Shipment Date: 19991220

Creation Date: 3/22/2000 0:00:00 Receipt Date: 19991221 Manifest ID: 99495785 Trans EPA ID: CAD008252405 Trans Name: Not reported Trans 2 EPA ID: Not reported Trans 2 Name: Not reported TSDF EPA ID: CAD009452657

TSDF EPA ID: CAD009452657
Trans Name: Not reported
TSDF Alt EPA ID: CAD009452657
TSDF Alt Name: Not reported

Waste Code Description: 214 - Unspecified solvent mixture

RCRA Code: D001

Meth Code: R01 - Recycler Quantity Tons: 0.1656
Waste Quantity: 46
Quantity Unit: G

Additional Code 1: Not reported Additional Code 2: Not reported Additional Code 3: Not reported Additional Code 4: Not reported Additional Code 5: Not reported

Shipment Date: 19991220

Creation Date: 3/22/2000 0:00:00

Receipt Date: 19991221 Manifest ID: 99495785 Trans EPA ID: CAD008252405 Trans Name: Not reported Trans 2 EPA ID: Not reported Not reported Trans 2 Name: TSDF EPA ID: CAD009452657 Trans Name: Not reported TSDF Alt EPA ID: CAD009452657 Not reported TSDF Alt Name: - Not reported Waste Code Description: RCRA Code: Not reported Meth Code: R01 - Recycler

Quantity Tons: 0
Waste Quantity: 0

Quantity Unit:

Additional Code 1:

Additional Code 2:

Additional Code 3:

Additional Code 4:

Additional Code 5:

Not reported

Not reported

Not reported

Not reported

Shipment Date: 19991202

Creation Date: 2/15/2000 0:00:00

 Receipt Date:
 19991203

 Manifest ID:
 99494895

 Trans EPA ID:
 CAD008252405

Direction Distance Elevation

evation Site Database(s) EPA ID Number

FLEET BODYWORX INC (Continued)

S113060266

EDR ID Number

Trans Name:
Not reported
Trans 2 EPA ID:
Not reported
Trans 2 Name:
Not reported
TSDF EPA ID:
CAD009452657
Trans Name:
Not reported
TSDF Alt EPA ID:
CAD009452657
TSDF Alt Name:
Not reported

Waste Code Description: 214 - Unspecified solvent mixture

RCRA Code: D001

Meth Code: R01 - Recycler

Quantity Tons:0Waste Quantity:0Quantity Unit:G

Additional Code 1: Not reported Additional Code 2: Not reported Additional Code 3: Not reported Additional Code 4: Not reported Additional Code 5: Not reported

Shipment Date: 19991202

Creation Date: 2/15/2000 0:00:00

Receipt Date: 19991203 Manifest ID: 99494895 Trans EPA ID: CAD008252405 Trans Name: Not reported Trans 2 EPA ID: Not reported Trans 2 Name: Not reported TSDF EPA ID: CAD009452657 Trans Name: Not reported CAD009452657 TSDF Alt EPA ID: Not reported TSDF Alt Name:

Waste Code Description: 214 - Unspecified solvent mixture

RCRA Code: D001

Meth Code: R01 - Recycler

Quantity Tons: 0.1224

Waste Quantity: 34

Quantity Unit: G

Additional Code 1: Not reported
Additional Code 2: Not reported
Additional Code 3: Not reported
Additional Code 4: Not reported
Additional Code 5: Not reported

Shipment Date: 19991110

Creation Date: 2/15/2000 0:00:00

Receipt Date: 19991112 Manifest ID: 99494462 CAD008252405 Trans EPA ID: Trans Name: Not reported Trans 2 EPA ID: Not reported Trans 2 Name: Not reported TSDF EPA ID: CAD009452657 Trans Name: Not reported TSDF Alt EPA ID: Not reported TSDF Alt Name: Not reported

Waste Code Description: 214 - Unspecified solvent mixture

RCRA Code: D001

Direction Distance Elevation

stance EDR ID Number evation Site Database(s) EPA ID Number

FLEET BODYWORX INC (Continued)

S113060266

Meth Code: R01 - Recycler

Quantity Tons: 0
Waste Quantity: 0
Quantity Unit: G

Additional Code 1: Not reported Additional Code 2: Not reported Additional Code 3: Not reported Additional Code 4: Not reported Additional Code 5: Not reported Not reported

Shipment Date: 19991110 Creation Date: 2/15/2000 0:00:00 Receipt Date: 19991112 Manifest ID: 99494462 Trans EPA ID: CAD008252405 Trans Name: Not reported Trans 2 EPA ID: Not reported Trans 2 Name: Not reported TSDF EPA ID: CAD009452657 Trans Name: Not reported TSDF Alt EPA ID: Not reported TSDF Alt Name: Not reported

Waste Code Description: 214 - Unspecified solvent mixture

RCRA Code: D001

Meth Code: R01 - Recycler

Quantity Tons:0.108Waste Quantity:30Quantity Unit:G

Additional Code 1: Not reported Additional Code 2: Not reported Additional Code 3: Not reported Additional Code 4: Not reported Additional Code 5: Not reported Not reported

 Shipment Date:
 19991027

 Creation Date:
 1/11/2000 0:00:00

 Receipt Date:
 19991028

 Manifest ID:
 99494060

 Trans EPA ID:
 CAD008252405

 Trans Name:
 Not reported

 Trans 2 EPA ID:
 Not reported

Trans Name:
Not reported
Trans 2 EPA ID:
Not reported
Trans 2 Name:
Not reported
TSDF EPA ID:
CAD009452657
Trans Name:
Not reported
TSDF Alt EPA ID:
CAD009452657
TSDF Alt Name:
Not reported

Waste Code Description: 214 - Unspecified solvent mixture

Quantity Tons:0.1008Waste Quantity:28Quantity Unit:GAdditional Code 1:Not reported

Additional Code 2: Not reported Additional Code 3: Not reported Additional Code 4: Not reported Additional Code 5: Not reported

Direction Distance

Elevation Site Database(s) EPA ID Number

FLEET BODYWORX INC (Continued)

S113060266

EDR ID Number

Shipment Date: 19991027 Creation Date: 1/11/2000 0:00:00 Receipt Date: 19991028 Manifest ID: 99494060 Trans EPA ID: CAD008252405 Trans Name: Not reported Trans 2 EPA ID: Not reported Trans 2 Name: Not reported TSDF EPA ID: CAD009452657 Trans Name: Not reported CAD009452657 TSDF Alt EPA ID: TSDF Alt Name: Not reported - Not reported Waste Code Description: RCRA Code: Not reported Meth Code: R01 - Recycler

Quantity Tons: 0
Waste Quantity: 0

Quantity Unit:Not reportedAdditional Code 1:Not reportedAdditional Code 2:Not reportedAdditional Code 3:Not reportedAdditional Code 4:Not reportedAdditional Code 5:Not reported

Shipment Date: 19991013 Creation Date: 1/4/2000 0:00:00 Receipt Date: 19991014 Manifest ID: 99491090 Trans EPA ID: CAD008252405 Trans Name: Not reported Trans 2 EPA ID: Not reported Trans 2 Name: Not reported TSDF EPA ID: CAD009452657 Trans Name: Not reported TSDF Alt EPA ID: CAD009452657 TSDF Alt Name: Not reported

Waste Code Description: 214 - Unspecified solvent mixture

RCRA Code: D001

Meth Code: R01 - Recycler

Quantity Tons:0Waste Quantity:0Quantity Unit:G

Additional Code 1: Not reported Additional Code 2: Not reported Additional Code 3: Not reported Additional Code 4: Not reported Additional Code 5: Not reported

Shipment Date: 19991013 Creation Date: 1/4/2000 0:00:00 Receipt Date: 19991014 Manifest ID: 99491090 CAD008252405 Trans EPA ID: Trans Name: Not reported Trans 2 EPA ID: Not reported Not reported Trans 2 Name: TSDF EPA ID: CAD009452657

Direction Distance

Elevation Site Database(s) EPA ID Number

FLEET BODYWORX INC (Continued)

S113060266

EDR ID Number

Trans Name:

TSDF Alt EPA ID:

CAD009452657

TSDF Alt Name:

Not reported

Waste Code Description: 214 - Unspecified solvent mixture

RCRA Code: D001
Meth Code: R01 - Recycler
Quantity Tons: 0.0864

Waste Quantity: 24
Quantity Unit: G

Additional Code 1: Not reported Additional Code 2: Not reported Additional Code 3: Not reported Additional Code 4: Not reported Additional Code 5: Not reported

Additional Info:

Year: 2016

Gen EPA ID: CAL000100853

Shipment Date: 20151111

Creation Date: 5/12/2016 10:00:16

 Receipt Date:
 20151202

 Manifest ID:
 005033297SKS

 Trans EPA ID:
 TXR000081205

Trans Name: SAFETY-KLEEN SYSTEMS INC

Trans 2 EPA ID: AZR000513770

Trans 2 Name: SLT

TSDF EPA ID: NED981723513

Trans Name: CLEAN HARBORS ENVIRONMENTAL SERVICES IN

TSDF Alt EPA ID: Not reported TSDF Alt Name: Not reported

Waste Code Description: 252 - Oher still bottom waste 261 Polychlorinated biphenyls and

material containing PCBs

RCRA Code: F005

Meth Code: H040 - Incineration--Thermal Destruction Other Than Use As A Fuel

Quantity Tons: 0.05 Waste Quantity: 100 **Quantity Unit:** Ρ Additional Code 1: F003 Additional Code 2: D006 Additional Code 3: D005 Additional Code 4: D001 Additional Code 5: Not reported

 Shipment Date:
 20150818

 Creation Date:
 2/9/2016 22:15:11

 Receipt Date:
 20150916

 Manifest ID:
 005031897SKS

 Trans EPA ID:
 TXR000081205

Trans Name: SAFETY-KLEEN SYSTEMS INC

Trans 2 EPA ID: AZR000513770

Trans 2 Name: SLT

TSDF EPA ID: NED981723513

Trans Name: CLEAN HARBORS ENVIRONMENTAL SERVICES IN

TSDF Alt EPA ID: Not reported TSDF Alt Name: Not reported

Waste Code Description: 252 - Oher still bottom waste 261 Polychlorinated biphenyls and

Direction Distance

EDR ID Number Elevation Site Database(s) **EPA ID Number**

FLEET BODYWORX INC (Continued)

S113060266

material containing PCBs

RCRA Code: F005

H040 - Incineration--Thermal Destruction Other Than Use As A Fuel Meth Code:

Quantity Tons: 0.05 Waste Quantity: 100 **Quantity Unit:** Р Additional Code 1: F003 D006 Additional Code 2: Additional Code 3: D005 Additional Code 4: D001 Additional Code 5: Not reported

Shipment Date: 20150526

Creation Date: 1/20/2016 22:15:20

Receipt Date: 20150617 004787577SKS Manifest ID: Trans EPA ID: TXR000081205

Trans Name: SAFETY-KLEEN SYSTEMS INC

Trans 2 EPA ID: MOR000501973 Trans 2 Name: **R&R TRUCKING** TSDF EPA ID: NED981723513

Trans Name: CLEAN HARBORS ENVIRONMENTAL SERVICES IN

TSDF Alt EPA ID: Not reported TSDF Alt Name: Not reported

252 - Oher still bottom waste 261 Polychlorinated biphenyls and Waste Code Description:

material containing PCBs

RCRA Code: F005

Meth Code: H040 - Incineration--Thermal Destruction Other Than Use As A Fuel

Quantity Tons: 0.05 Waste Quantity: 100 Quantity Unit: Additional Code 1: F003 Additional Code 2: D006 Additional Code 3: D005 Additional Code 4: D001 Additional Code 5: Not reported

Additional Info:

2003 Year:

Gen EPA ID: CAL000100853

Shipment Date: 20030710 Creation Date: 7/22/2004 9:56:39 Receipt Date: 20030711 Manifest ID: 22613386 CAD008252405 Trans EPA ID: Trans Name: Not reported Trans 2 EPA ID: Not reported Not reported Trans 2 Name: CAD009452657 TSDF EPA ID: Trans Name: Not reported TSDF Alt EPA ID: CAD009452657 TSDF Alt Name: Not reported

Waste Code Description: 214 - Unspecified solvent mixture

RCRA Code: D001

Meth Code: R01 - Recycler Quantity Tons: 0.0972

Direction Distance

EDR ID Number Elevation Site Database(s) **EPA ID Number**

FLEET BODYWORX INC (Continued)

S113060266

Waste Quantity: 27 Quantity Unit: G

Additional Code 1: Not reported Additional Code 2: Not reported Additional Code 3: Not reported Additional Code 4: Not reported Additional Code 5: Not reported

Additional Info:

Year: 2007

CAL000100853 Gen EPA ID:

Shipment Date: 20071114

Creation Date: 4/22/2008 18:30:43

Receipt Date: 20071203 Manifest ID: 000675147SKS Trans EPA ID: TXR000050930

Trans Name: SAFETY-KLEEN SYSTEMS INC

Trans 2 EPA ID: OKD981588791

Trans 2 Name: **TRAID**

TXD077603371 TSDF EPA ID:

Trans Name: SAFETY-KLEEN SYSTEMS INC

TSDF Alt EPA ID: Not reported TSDF Alt Name: Not reported

252 - Oher still bottom waste 261 Polychlorinated biphenyls and Waste Code Description:

material containing PCBs

RCRA Code:

Meth Code: H061 - Fuel Blending Prior To Energy Recovery At Another Site

Quantity Tons: 0.1 200 Waste Quantity: Quantity Unit: Р Additional Code 1: F003 Additional Code 2: D005 Additional Code 3: D001 Additional Code 4:

Not reported Additional Code 5: Not reported

Shipment Date: 20070821 2/5/2008 18:30:13 Creation Date: Receipt Date: 20070904 Manifest ID: 000581284SKS Trans EPA ID: TXR000050930

Trans Name: SAFETY-KLEEN SYSTEMS INC

Trans 2 EPA ID: OKD981588791 Trans 2 Name: TRIAD TRANSPORT TSDF EPA ID: TXD077603371

Trans Name: SAFETY-KLEEN SYSTEMS INC 000618

TSDF Alt EPA ID: Not reported Not reported TSDF Alt Name:

Waste Code Description: 252 - Oher still bottom waste 261 Polychlorinated biphenyls and

material containing PCBs

RCRA Code:

H061 - Fuel Blending Prior To Energy Recovery At Another Site Meth Code:

Quantity Tons: 0.1 Waste Quantity: 200 Quantity Unit: F003 Additional Code 1:

Direction Distance

Elevation Site Database(s) EPA ID Number

FLEET BODYWORX INC (Continued)

S113060266

EDR ID Number

Additional Code 2: D005
Additional Code 3: D001
Additional Code 4: Not reported
Additional Code 5: Not reported

Shipment Date: 20070522

Creation Date: 12/20/2007 18:30:34

 Receipt Date:
 20070608

 Manifest ID:
 000271981SKS

 Trans EPA ID:
 TXR000050930

Trans Name: SAFETY-KLEEN SYSTEMS INC

Trans 2 EPA ID: OKD981588791

Trans 2 Name: TRAID

TSDF EPA ID: TXD077603371

Trans Name: SAFETY-KLEEN SYSTEMS INC

TSDF Alt EPA ID: Not reported TSDF Alt Name: Not reported

Waste Code Description: 252 - Oher still bottom waste 261 Polychlorinated biphenyls and

material containing PCBs

RCRA Code: F005

Meth Code: H061 - Fuel Blending Prior To Energy Recovery At Another Site

Quantity Tons:

Waste Quantity:

100

Quantity Unit:

Additional Code 1:

Additional Code 2:

Additional Code 3:

Additional Code 4:

Additional Code 5:

Not reported

Shipment Date: 20070320

Creation Date: 12/10/2007 18:30:29

 Receipt Date:
 20070402

 Manifest ID:
 000317734CEX

 Trans EPA ID:
 TXR000050930

Trans Name: SAFETY-KLEEN SYSTEMS INC

Trans 2 EPA ID: OKD981588791

Trans 2 Name: TRIAD TRANSPORT INC

TSDF EPA ID: TXD077603371

Trans Name: SAFETY-KLEEN SYSTEMS INC

TSDF Alt EPA ID: Not reported TSDF Alt Name: Not reported

Waste Code Description: 252 - Oher still bottom waste 261 Polychlorinated biphenyls and

material containing PCBs

RCRA Code: F005

Meth Code: H061 - Fuel Blending Prior To Energy Recovery At Another Site Quantity Tons: 0.056

Waste Quantity:

Quantity Unit:

Additional Code 1:

Additional Code 2:

Additional Code 3:

Additional Code 4:

Additional Code 5:

Not reported

Additional Info:

Year: 2008

Direction Distance

Elevation Site Database(s) EPA ID Number

FLEET BODYWORX INC (Continued)

S113060266

EDR ID Number

Gen EPA ID: CAL000100853

Shipment Date: 20080924

 Creation Date:
 2/20/2009 18:30:08

 Receipt Date:
 20081010

 Manifest ID:
 001282068SKS

 Trans EPA ID:
 TXR000050930

Trans Name: SAFETY-KLEEN SYSTEMS INC

 Trans 2 EPA ID:
 OKD981588791

 Trans 2 Name:
 TRIAD TRANSPORT

 TSDF EPA ID:
 TXD077603371

Trans Name: SAFETY-KLEEN SYSTEMS INC

TSDF Alt EPA ID: Not reported TSDF Alt Name: Not reported

Waste Code Description: 252 - Oher still bottom waste 261 Polychlorinated biphenyls and

material containing PCBs

RCRA Code: F005

Meth Code: H061 - Fuel Blending Prior To Energy Recovery At Another Site

Quantity Tons:0.05Waste Quantity:100Quantity Unit:PAdditional Code 1:F003Additional Code 2:D005Additional Code 3:D001Additional Code 4:Not reported

Additional Code 5: Not reported

Shipment Date: 20080702

Creation Date: 11/12/2008 18:30:19

 Receipt Date:
 20080714

 Manifest ID:
 001209439SKS

 Trans EPA ID:
 TXR000050930

Trans Name: SAFETY-KLEEN SYSTEMS INC

Trans 2 EPA ID: OKD981588791

Trans 2 Name: TRIAD
TSDF EPA ID: TXD077

TSDF EPA ID: TXD077603371
Trans Name: SAFETY-KLEEN SYSTEMS INC

TSDF Alt EPA ID: Not reported TSDF Alt Name: Not reported

Waste Code Description: 252 - Oher still bottom waste 261 Polychlorinated biphenyls and

material containing PCBs

RCRA Code: F005

Meth Code: H061 - Fuel Blending Prior To Energy Recovery At Another Site

Quantity Tons:0.05Waste Quantity:100Quantity Unit:PAdditional Code 1:F003Additional Code 2:D005Additional Code 3:D001Additional Code 4:Not rec

Additional Code 4: Not reported Additional Code 5: Not reported

Shipment Date: 20080215

 Creation Date:
 7/22/2008 18:30:37

 Receipt Date:
 20080229

 Manifest ID:
 001025523SKS

Trans EPA ID: TXR000050930

Direction Distance

Elevation Site Database(s) EPA ID Number

FLEET BODYWORX INC (Continued)

S113060266

EDR ID Number

Trans Name: SAFETY-KLEEN SYSTEMS INC

Trans 2 EPA ID: OKD981588791

Trans 2 Name: TRIAD

TSDF EPA ID: TXD077603371

Trans Name: SAFETY-KLEEN SYSTEMS INC

TSDF Alt EPA ID: Not reported TSDF Alt Name: Not reported

Waste Code Description: 252 - Oher still bottom waste 261 Polychlorinated biphenyls and

material containing PCBs

RCRA Code: F005

Meth Code: H061 - Fuel Blending Prior To Energy Recovery At Another Site

Quantity Tons:0.1Waste Quantity:200Quantity Unit:PAdditional Code 1:F003Additional Code 2:D005Additional Code 3:D001Additional Code 4:Not reportedAdditional Code 5:Not reported

Additional Info:

Year: 1997

Gen EPA ID: CAL000100853

Shipment Date: 19971230

Creation Date: 7/23/1998 0:00:00

19971231 Receipt Date: Manifest ID: 96782339 Trans EPA ID: CAD008252405 Trans Name: Not reported Trans 2 EPA ID: Not reported Trans 2 Name: Not reported CAD009452657 TSDF EPA ID: Trans Name: Not reported TSDF Alt EPA ID: Not reported Not reported TSDF Alt Name:

Waste Code Description: 214 - Unspecified solvent mixture

RCRA Code: D001

Meth Code: R01 - Recycler

Quantity Tons:0.09Waste Quantity:25Quantity Unit:G

Additional Code 1: Not reported Additional Code 2: Not reported Additional Code 3: Not reported Additional Code 4: Not reported Additional Code 5: Not reported Not reported

 Shipment Date:
 19971216

 Creation Date:
 7/23/1998 0:00:00

 Receipt Date:
 19971217

 Manifest ID:
 96780743

 Trans EPA ID:
 CAD008252405

Trans Name:
Not reported
Trans 2 EPA ID:
Not reported
Trans 2 Name:
Not reported
CAD009452657

Direction Distance Elevation

evation Site Database(s) EPA ID Number

FLEET BODYWORX INC (Continued)

S113060266

EDR ID Number

Trans Name: Not reported
TSDF Alt EPA ID: CAD009452657
TSDF Alt Name: Not reported

Waste Code Description: 214 - Unspecified solvent mixture

RCRA Code: D001

Meth Code: R01 - Recycler

Quantity Tons: 0.1332

Waste Quantity: 37
Quantity Unit: G

Additional Code 1: Not reported Additional Code 2: Not reported Additional Code 3: Not reported Additional Code 4: Not reported Additional Code 5: Not reported

Shipment Date: 19971201

Creation Date: 7/23/1998 0:00:00

Receipt Date: 19971219 Manifest ID: 96697876 CAD008252405 Trans EPA ID: Trans Name: Not reported Trans 2 EPA ID: Not reported Trans 2 Name: Not reported TSDF EPA ID: CAD009452657 Trans Name: Not reported CAD009452657 TSDF Alt EPA ID: TSDF Alt Name: Not reported

Waste Code Description: 214 - Unspecified solvent mixture

G

RCRA Code: D001

Meth Code: R01 - Recycler

Quantity Tons: 0.1836

Waste Quantity: 51

Quantity Unit:

Additional Code 1: Not reported
Additional Code 2: Not reported
Additional Code 3: Not reported
Additional Code 4: Not reported
Additional Code 5: Not reported

 Shipment Date:
 19971112

 Creation Date:
 7/23/1998 0:00:00

Receipt Date: 19971113 Manifest ID: 96779675 CAD008252405 Trans EPA ID: Trans Name: Not reported Trans 2 EPA ID: Not reported Trans 2 Name: Not reported CAD009452657 TSDF EPA ID: Trans Name: Not reported TSDF Alt EPA ID: CAD009452657 TSDF Alt Name: Not reported

Waste Code Description: 214 - Unspecified solvent mixture

RCRA Code: D001 Meth Code: R01 - Recycler

Quantity Tons:0.1548Waste Quantity:43Quantity Unit:G

Direction Distance

EDR ID Number Elevation Site Database(s) **EPA ID Number**

FLEET BODYWORX INC (Continued)

S113060266

Additional Code 1: Not reported Additional Code 2: Not reported Additional Code 3: Not reported Additional Code 4: Not reported Additional Code 5: Not reported

Shipment Date: 19971030 Creation Date: 7/23/1998 0:00:00 Receipt Date: 19971031 Manifest ID: 96779563 CAD008252405 Trans EPA ID: Trans Name: Not reported Trans 2 EPA ID: Not reported Trans 2 Name: Not reported CAD009452657 TSDF EPA ID: Trans Name: Not reported TSDF Alt EPA ID: CAD009452657 TSDF Alt Name: Not reported

Waste Code Description: 214 - Unspecified solvent mixture

RCRA Code: D001

Meth Code: R01 - Recycler

Quantity Tons: 0.144 Waste Quantity: 40 Quantity Unit: G

Additional Code 1: Not reported Additional Code 2: Not reported Additional Code 3: Not reported Additional Code 4: Not reported Additional Code 5: Not reported

Shipment Date: 19971023 Creation Date: 7/23/1998 0:00:00 Receipt Date: 19971024 Manifest ID: 96779354 Trans EPA ID: CAD008252405 Trans Name: Not reported Trans 2 EPA ID: Not reported Trans 2 Name: Not reported CAD009452657 TSDF EPA ID: Trans Name: Not reported TSDF Alt EPA ID: CAD009452657 TSDF Alt Name: Not reported

Waste Code Description: 214 - Unspecified solvent mixture

RCRA Code: D001

R01 - Recycler Meth Code: 0.1152 Quantity Tons: Waste Quantity: 32 Quantity Unit: G

Additional Code 1: Not reported Additional Code 2: Not reported Additional Code 3: Not reported Additional Code 4: Not reported Additional Code 5: Not reported

Shipment Date: 19971009

Creation Date: 7/23/1998 0:00:00

Receipt Date: 19971010

Direction Distance

EDR ID Number Elevation Site Database(s) **EPA ID Number**

FLEET BODYWORX INC (Continued)

S113060266

Manifest ID: 96701719 CAD008252405 Trans EPA ID: Trans Name: Not reported Trans 2 EPA ID: Not reported Trans 2 Name: Not reported CAD009452657 TSDF EPA ID: Not reported Trans Name: TSDF Alt EPA ID: CAD009452657 TSDF Alt Name: Not reported

Waste Code Description: 214 - Unspecified solvent mixture

RCRA Code: D001 R01 - Recycler Meth Code: Quantity Tons: 0.1368 Waste Quantity: Quantity Unit:

Additional Code 1: Not reported Additional Code 2: Not reported Additional Code 3: Not reported Additional Code 4: Not reported Additional Code 5: Not reported

Shipment Date: 19970911 Creation Date: 7/23/1998 0:00:00

Receipt Date: 19970916 Manifest ID: 96697648 Trans EPA ID: CAD008252405 Trans Name: Not reported Trans 2 EPA ID: Not reported Trans 2 Name: Not reported CAD009452657 TSDF EPA ID: Not reported Trans Name: TSDF Alt EPA ID: CAD009452657 TSDF Alt Name: Not reported

Waste Code Description: 214 - Unspecified solvent mixture

RCRA Code: D001 R01 - Recycler Meth Code: **Quantity Tons:** 0.1224 Waste Quantity: 34 **Quantity Unit:** G

Additional Code 1: Not reported Additional Code 2: Not reported Additional Code 3: Not reported Additional Code 4: Not reported

Additional Code 5: Not reported

Additional Info:

Year: 2013

Gen EPA ID: CAL000100853

Shipment Date: 20131202 Creation Date: 5/4/2016 22:16:02 Receipt Date: 20140109 Manifest ID: 003946897SKS Trans EPA ID: TXR000081205

Trans Name: SAFETY-KLEEN SYSTEMS INC

Trans 2 EPA ID: AZR000508515

Trans 2 Name: SLT

Direction Distance

EDR ID Number Elevation Site Database(s) **EPA ID Number**

FLEET BODYWORX INC (Continued)

S113060266

TSDF EPA ID: TXD077603371

SAFETY-KLEEN SYSTEMS INC Trans Name:

TSDF Alt EPA ID: Not reported TSDF Alt Name: Not reported

Waste Code Description: 252 - Oher still bottom waste 261 Polychlorinated biphenyls and

material containing PCBs

RCRA Code: F005

Meth Code: H061 - Fuel Blending Prior To Energy Recovery At Another Site

Quantity Tons: 0.05 Waste Quantity: 100 **Quantity Unit:** Additional Code 1: F003 Additional Code 2: D005 Additional Code 3: D001 Additional Code 4: Not reported Additional Code 5: Not reported

Shipment Date: 20130905

Creation Date: 2/18/2014 22:15:06 Receipt Date: 20131009 Manifest ID: 003921169SKS Trans EPA ID: TXR000081205

Trans Name: SAFETY-KLEEN SYSTEMS INC

Trans 2 EPA ID: CAR000187922 Trans 2 Name: **RUST & SONS** TSDF EPA ID: TXD077603371

Trans Name: SAFETY-KLEEN SYSTEMS INC

TSDF Alt EPA ID: Not reported TSDF Alt Name: Not reported

252 - Oher still bottom waste 261 Polychlorinated biphenyls and Waste Code Description:

material containing PCBs

RCRA Code: F005

Meth Code: H061 - Fuel Blending Prior To Energy Recovery At Another Site

Quantity Tons: 0.05 100 Waste Quantity: Quantity Unit: Р Additional Code 1: F003 Additional Code 2: D005 D001 Additional Code 3: Additional Code 4: Not reported Additional Code 5: Not reported

Additional Info:

Year: 2015

Gen EPA ID: CAL000100853

Shipment Date: 20151111

Creation Date: 5/12/2016 10:00:16 Receipt Date: 20151202 Manifest ID: 005033297SKS Trans EPA ID: TXR000081205

Trans Name: SAFETY-KLEEN SYSTEMS INC

Trans 2 EPA ID: AZR000513770

Trans 2 Name: SLT

TSDF EPA ID: NED981723513

Trans Name: CLEAN HARBORS ENVIRONMENTAL SERVICES IN

TSDF Alt EPA ID: Not reported

Direction Distance

EDR ID Number Elevation Site Database(s) **EPA ID Number**

FLEET BODYWORX INC (Continued)

S113060266

TSDF Alt Name: Not reported

252 - Oher still bottom waste 261 Polychlorinated biphenyls and Waste Code Description:

material containing PCBs

RCRA Code: F005

Meth Code: H040 - Incineration--Thermal Destruction Other Than Use As A Fuel

Quantity Tons: 0.05 Waste Quantity: 100 Quantity Unit: Additional Code 1: F003 Additional Code 2: D006 Additional Code 3: D005 Additional Code 4: D001 Additional Code 5: Not reported

Shipment Date: 20150818 Creation Date: 2/9/2016 22:15:11 Receipt Date: 20150916 Manifest ID: 005031897SKS Trans EPA ID: TXR000081205

SAFETY-KLEEN SYSTEMS INC Trans Name:

Trans 2 EPA ID: AZR000513770

Trans 2 Name: SLT

TSDF EPA ID: NED981723513

Trans Name: CLEAN HARBORS ENVIRONMENTAL SERVICES IN

TSDF Alt EPA ID: Not reported TSDF Alt Name: Not reported

252 - Oher still bottom waste 261 Polychlorinated biphenyls and Waste Code Description:

material containing PCBs

RCRA Code: F005

Meth Code: H040 - Incineration--Thermal Destruction Other Than Use As A Fuel

Quantity Tons: 0.05 Waste Quantity: 100 Quantity Unit: Additional Code 1: F003 Additional Code 2: D006 Additional Code 3: D005 Additional Code 4: D001 Additional Code 5: Not reported

Shipment Date: 20150526

Creation Date: 1/20/2016 22:15:20

Receipt Date: 20150617 Manifest ID: 004787577SKS Trans EPA ID: TXR000081205

SAFETY-KLEEN SYSTEMS INC Trans Name:

Trans 2 EPA ID: MOR000501973 Trans 2 Name: **R&R TRUCKING** TSDF EPA ID: NED981723513

Trans Name: CLEAN HARBORS ENVIRONMENTAL SERVICES IN

TSDF Alt EPA ID: Not reported TSDF Alt Name: Not reported

Waste Code Description: 252 - Oher still bottom waste 261 Polychlorinated biphenyls and

material containing PCBs

RCRA Code: F005

Meth Code: H040 - Incineration--Thermal Destruction Other Than Use As A Fuel

Quantity Tons: 0.05 Waste Quantity: 100

Direction Distance

EDR ID Number Elevation Site Database(s) **EPA ID Number**

FLEET BODYWORX INC (Continued)

S113060266

Quantity Unit: F003 Additional Code 1: Additional Code 2: D006 Additional Code 3: D005 Additional Code 4: D001 Additional Code 5: Not reported

Additional Info:

Year: 2009

CAL000100853 Gen EPA ID:

Shipment Date: 20090817

Creation Date: 1/11/2010 18:30:07

Receipt Date: 20090831 Manifest ID: 002017127SKS Trans EPA ID: TXR000050930

Trans Name: SAFETY-KLEEN SYSTEMS INC

Trans 2 EPA ID: OKD981588791 Trans 2 Name: TRIAD TRANSPORT TSDF EPA ID: TXD077603371

SAFETY-KLEEN SYSTEMS INC Trans Name:

TSDF Alt EPA ID: Not reported TSDF Alt Name: Not reported

252 - Oher still bottom waste 261 Polychlorinated biphenyls and Waste Code Description:

material containing PCBs

RCRA Code: F005

Meth Code: H061 - Fuel Blending Prior To Energy Recovery At Another Site

Quantity Tons: 0.05 Waste Quantity: 100 Quantity Unit: Р Additional Code 1: F003 Additional Code 2: D005 Additional Code 3: D001 Additional Code 4:

Not reported Additional Code 5: Not reported

Shipment Date: 20090528

Creation Date: 10/12/2009 18:30:08

Receipt Date: 20090615 Manifest ID: 001727317SKS Trans EPA ID: TXR000050930

Trans Name: SAFETY-KLEEN SYSTEMS INC

Trans 2 EPA ID: OKD981588791 Trans 2 Name: TRIAD TRANSPORT TSDF EPA ID: TXD077603371

Trans Name: SAFETY-KLEEN SYSTEMS INC

TSDF Alt EPA ID: Not reported TSDF Alt Name: Not reported

252 - Oher still bottom waste 261 Polychlorinated biphenyls and Waste Code Description:

material containing PCBs

RCRA Code: F005

Meth Code: H061 - Fuel Blending Prior To Energy Recovery At Another Site

Quantity Tons: 0.05 Waste Quantity: 100 Quantity Unit: Additional Code 1: F003 Additional Code 2: D005

Direction Distance

EDR ID Number Elevation Site Database(s) **EPA ID Number**

FLEET BODYWORX INC (Continued)

S113060266

Additional Code 3: D001 Additional Code 4: Not reported Additional Code 5: Not reported

Shipment Date: 20090403

8/17/2009 18:30:09 Creation Date: Receipt Date: 20090420 Manifest ID: 001585110SKS

Trans EPA ID: TXR000050930

Trans Name: SAFETY-KLEEN SYSTEMS INC

Trans 2 EPA ID: OKD981588791

TRIAD Trans 2 Name:

TSDF EPA ID: TXD077603371

Trans Name: SAFETY-KLEEN SYSTEMS INC

TSDF Alt EPA ID: Not reported TSDF Alt Name: Not reported

Waste Code Description: 252 - Oher still bottom waste 261 Polychlorinated biphenyls and

material containing PCBs

RCRA Code:

H061 - Fuel Blending Prior To Energy Recovery At Another Site Meth Code:

Quantity Tons: 0.05 Waste Quantity: 100 Quantity Unit: Ρ Additional Code 1: F003 Additional Code 2: D005 Additional Code 3: D001

Additional Code 4: Not reported Additional Code 5: Not reported

Additional Info:

2000 Year:

Gen EPA ID: CAL000100853

Shipment Date: 20001221

Creation Date: 3/22/2001 0:00:00 Receipt Date: 20001221 Manifest ID: 20608275 Trans EPA ID: CAD008252405 Trans Name: Not reported Trans 2 EPA ID: Not reported Trans 2 Name: Not reported TSDF EPA ID: CAD009452657

Trans Name: Not reported CAD009452657 TSDF Alt EPA ID: TSDF Alt Name: Not reported

214 - Unspecified solvent mixture Waste Code Description:

RCRA Code: D001 R01 - Recycler Meth Code: Quantity Tons: 0.1188

Waste Quantity: 33 Quantity Unit: G

Additional Code 1: Not reported Additional Code 2: Not reported Additional Code 3: Not reported Additional Code 4: Not reported Additional Code 5: Not reported

Direction Distance

EDR ID Number Elevation Site Database(s) **EPA ID Number**

FLEET BODYWORX INC (Continued)

S113060266

Shipment Date: 20001221 Creation Date:

3/22/2001 0:00:00 Receipt Date: 20001221 Manifest ID: 20608275 Trans EPA ID: CAD008252405 Trans Name: Not reported Trans 2 EPA ID: Not reported Trans 2 Name: Not reported TSDF EPA ID: CAD009452657 Trans Name: Not reported CAD009452657 TSDF Alt EPA ID: TSDF Alt Name: Not reported

214 - Unspecified solvent mixture Waste Code Description:

RCRA Code: D001 Meth Code: - Not reported

Quantity Tons: Waste Quantity: 0 Quantity Unit: G

Additional Code 1: Not reported Additional Code 2: Not reported Additional Code 3: Not reported Additional Code 4: Not reported Additional Code 5: Not reported

Shipment Date: 20001218 Creation Date: 3/6/2001 0:00:00 Receipt Date: 20001227 Manifest ID: 20383114 Trans EPA ID: SCR000075150 Trans Name: Not reported SCR000074591 Trans 2 EPA ID: Trans 2 Name: Not reported TSDF EPA ID: CA0000084517 Trans Name: Not reported CA0000084517 TSDF Alt EPA ID: TSDF Alt Name: Not reported

Waste Code Description: 212 - Oxygenated solvents (acetone, butanol, ethyl acetate, etc.

RCRA Code: F005

H01 - Transfer Station Meth Code:

Quantity Tons: 0.018 Waste Quantity: 36 Quantity Unit:

Additional Code 1: Not reported Additional Code 2: Not reported Additional Code 3: Not reported Additional Code 4: Not reported Additional Code 5: Not reported

Shipment Date: 20001204 Creation Date: 2/1/2001 0:00:00 Receipt Date: 20001211 Manifest ID: 20374716 SCR000075150 Trans EPA ID: Trans Name: Not reported Trans 2 EPA ID: SCR000074591 Not reported Trans 2 Name: TSDF EPA ID: CA0000084517

Direction Distance

Elevation Site Database(s) EPA ID Number

FLEET BODYWORX INC (Continued)

S113060266

EDR ID Number

Trans Name: Not reported
TSDF Alt EPA ID: CA0000084517
TSDF Alt Name: Not reported

Waste Code Description: 212 - Oxygenated solvents (acetone, butanol, ethyl acetate, etc.

RCRA Code: F005

Meth Code: H01 - Transfer Station

Quantity Tons:0.018Waste Quantity:36Quantity Unit:P

Additional Code 1: Not reported Additional Code 2: Not reported Additional Code 3: Not reported Additional Code 4: Not reported Additional Code 5: Not reported Not reported

Shipment Date: 20001201

Creation Date: 1/24/2001 0:00:00

Receipt Date: 20001207 Manifest ID: 20433752 Trans EPA ID: CAD008252405 Trans Name: Not reported Trans 2 EPA ID: Not reported Not reported Trans 2 Name: TSDF EPA ID: CAD009452657 Trans Name: Not reported CAD009452657 TSDF Alt EPA ID: TSDF Alt Name: Not reported

Waste Code Description: 214 - Unspecified solvent mixture

RCRA Code: D001

Meth Code: R01 - Recycler

Quantity Tons:0.126Waste Quantity:35Quantity Unit:G

Additional Code 1:

Additional Code 2:

Additional Code 3:

Additional Code 4:

Additional Code 4:

Additional Code 5:

Not reported

Not reported

Not reported

Shipment Date: 20001121

Creation Date: 1/24/2001 0:00:00

Receipt Date: 20001128 Manifest ID: 20296459 Trans EPA ID: SCR000075150 Trans Name: Not reported SCR000074591 Trans 2 EPA ID: Trans 2 Name: Not reported TSDF EPA ID: CA0000084517 Trans Name: Not reported TSDF Alt EPA ID: CA0000084517 TSDF Alt Name: Not reported

Waste Code Description: 212 - Oxygenated solvents (acetone, butanol, ethyl acetate, etc.

RCRA Code: F005

Meth Code: H01 - Transfer Station

Quantity Tons:0.018Waste Quantity:36Quantity Unit:P

Direction Distance Elevation

EDR ID Number Site Database(s) **EPA ID Number**

FLEET BODYWORX INC (Continued)

S113060266

Additional Code 1: Not reported Not reported Additional Code 2: Additional Code 3: Not reported Additional Code 4: Not reported Additional Code 5: Not reported

20001109 Shipment Date: Creation Date: 1/9/2001 0:00:00 Receipt Date: 20001121 Manifest ID: 20432873 CAD008252405 Trans EPA ID: Trans Name: Not reported Trans 2 EPA ID: Not reported Trans 2 Name: Not reported CAD009452657 TSDF EPA ID: Trans Name: Not reported TSDF Alt EPA ID: Not reported TSDF Alt Name: Not reported

Waste Code Description: 214 - Unspecified solvent mixture

RCRA Code: D001

Meth Code: R01 - Recycler **Quantity Tons:** 0.0648 18 Waste Quantity: Quantity Unit: G

Additional Code 1: Not reported Additional Code 2: Not reported Additional Code 3: Not reported Additional Code 4: Not reported Additional Code 5: Not reported

Shipment Date: 20001106 Creation Date: 1/9/2001 0:00:00 Receipt Date: 20001108 Manifest ID: 20285301 Trans EPA ID: SCR000075150 Trans Name: Not reported SCR000074591 Trans 2 EPA ID: Trans 2 Name: Not reported CA0000084517 TSDF EPA ID: Trans Name: Not reported TSDF Alt EPA ID: CA0000084517 TSDF Alt Name: Not reported

Waste Code Description: 212 - Oxygenated solvents (acetone, butanol, ethyl acetate, etc.

RCRA Code: F005

Meth Code: H01 - Transfer Station

0.018 Quantity Tons: Waste Quantity: 36 Quantity Unit: Ρ

Additional Code 1: Not reported Additional Code 2: Not reported Additional Code 3: Not reported Additional Code 4: Not reported Additional Code 5: Not reported

Shipment Date: 20001026 Creation Date: 1/9/2001 0:00:00 Receipt Date: 20001116

Direction Distance

EDR ID Number Elevation Site Database(s) **EPA ID Number**

FLEET BODYWORX INC (Continued)

S113060266

Manifest ID: 20431046 CAD008252405 Trans EPA ID: Trans Name: Not reported Trans 2 EPA ID: Not reported Trans 2 Name: Not reported CAD009452657 TSDF EPA ID: Not reported Trans Name: CAD009452657 TSDF Alt EPA ID: TSDF Alt Name: Not reported

Waste Code Description: 214 - Unspecified solvent mixture

RCRA Code: D001 R01 - Recycler Meth Code: Quantity Tons: 0.0648 Waste Quantity: Quantity Unit: Additional Code 1:

Not reported Additional Code 2: Not reported Additional Code 3: Not reported Additional Code 4: Not reported Not reported Additional Code 5:

Shipment Date: 20001023 Creation Date: 1/9/2001 0:00:00 Receipt Date: 20001027 Manifest ID: 20035045 Trans EPA ID: SCR000075150 Trans Name: Not reported Trans 2 EPA ID: SCR000074591 Trans 2 Name: Not reported CA0000084517 TSDF EPA ID: Not reported Trans Name: TSDF Alt EPA ID: CA0000084517 TSDF Alt Name: Not reported

Waste Code Description: 212 - Oxygenated solvents (acetone, butanol, ethyl acetate, etc.

RCRA Code: F005

H01 - Transfer Station Meth Code:

Quantity Tons: 0.018 Waste Quantity: 36 **Quantity Unit:** Р

Additional Code 1: Not reported Additional Code 2: Not reported Additional Code 3: Not reported Additional Code 4: Not reported Additional Code 5: Not reported

Additional Info:

Year: 2014

Gen EPA ID: CAL000100853

Shipment Date: 20141211

Creation Date: 8/21/2015 22:15:14 Receipt Date: 20150109 Manifest ID: 004407057SKS Trans EPA ID: TXR000081205

Trans Name: SAFETY-KLEEN SYSTEMS INC

Trans 2 EPA ID: MAD039322250 Trans 2 Name: **CLEAN HARBORS**

Direction Distance

EDR ID Number Elevation Site Database(s) **EPA ID Number**

FLEET BODYWORX INC (Continued)

S113060266

TSDF EPA ID: NED981723513

CLEAN HARBORS ENVIRONMENTAL SERVICES IN Trans Name:

TSDF Alt EPA ID: Not reported TSDF Alt Name: Not reported

Waste Code Description: 252 - Oher still bottom waste 261 Polychlorinated biphenyls and

material containing PCBs

RCRA Code: F005

Meth Code: H040 - Incineration--Thermal Destruction Other Than Use As A Fuel

Quantity Tons: 0.417 Waste Quantity: 100 Quantity Unit: G Additional Code 1: F003 Additional Code 2: D006 Additional Code 3: D005 Additional Code 4: D001 Additional Code 5: Not reported

Shipment Date: 20140918

Creation Date: 3/26/2015 22:15:06 Receipt Date: 20141020 Manifest ID: 004399825SKS Trans EPA ID: TXR000081205

Trans Name: SAFETY-KLEEN SYSTEMS INC

Trans 2 EPA ID: OKD981588791 Trans 2 Name: **TRIAD** TSDF EPA ID: TXD077603371

Trans Name: SAFETY-KLEEN SYSTEMS INC

TSDF Alt EPA ID: Not reported TSDF Alt Name: Not reported

252 - Oher still bottom waste 261 Polychlorinated biphenyls and Waste Code Description:

material containing PCBs

RCRA Code: F005

Meth Code: H061 - Fuel Blending Prior To Energy Recovery At Another Site

Quantity Tons: 0.05 100 Waste Quantity: Quantity Unit: Р Additional Code 1: F003 Additional Code 2: D005 D001 Additional Code 3: Additional Code 4: Not reported Additional Code 5: Not reported

Shipment Date: 20140624

Creation Date: 6/24/2015 22:15:21 Receipt Date: 20140731 Manifest ID: 004257915SKS Trans EPA ID: TXR000081205

Trans Name: SAFETY-KLEEN SYSTEMS INC

Trans 2 EPA ID: AZR000513770

Trans 2 Name: SLT

TSDF EPA ID: TXD077603371

Trans Name: SAFETY-KLEEN SYSTEMS INC

Not reported TSDF Alt EPA ID: TSDF Alt Name: Not reported

Waste Code Description: 252 - Oher still bottom waste 261 Polychlorinated biphenyls and

material containing PCBs

RCRA Code: F005

Direction Distance

EDR ID Number Elevation Site Database(s) **EPA ID Number**

FLEET BODYWORX INC (Continued)

S113060266

Meth Code: H061 - Fuel Blending Prior To Energy Recovery At Another Site

Quantity Tons: 0.05 Waste Quantity: 100 Quantity Unit: F003 Additional Code 1: Additional Code 2: D005 D001 Additional Code 3: Additional Code 4: Not reported Additional Code 5: Not reported

Shipment Date: 20140319

Creation Date: 12/26/2014 22:14:49

Receipt Date: 20140512 Manifest ID: 003981642SKS Trans EPA ID: TXR000081205

Trans Name: SAFETY-KLEEN SYSTEMS INC

AZR000508515 Trans 2 EPA ID:

Trans 2 Name: SLT

TSDF EPA ID: TXD077603371

SAFETY-KLEEN SYSTEMS INC Trans Name:

TSDF Alt EPA ID: Not reported TSDF Alt Name: Not reported

Waste Code Description: 252 - Oher still bottom waste 261 Polychlorinated biphenyls and

material containing PCBs

RCRA Code: F005

Meth Code: H061 - Fuel Blending Prior To Energy Recovery At Another Site

Quantity Tons: 0.06 Waste Quantity: 120 Quantity Unit: Ρ Additional Code 1: F003 Additional Code 2: D005 Additional Code 3: D001 Additional Code 4: Not reported Additional Code 5: Not reported

Additional Info:

Year: 2002

Gen EPA ID: CAL000100853

Shipment Date: 20020422 Creation Date: 1/8/2003 18:31:12 Receipt Date: 20020425 Manifest ID: 21581665 SCR000075150 Trans EPA ID: Trans Name: Not reported Trans 2 EPA ID: Not reported Trans 2 Name: Not reported CA0000084517 TSDF EPA ID: Trans Name: Not reported TSDF Alt EPA ID: Not reported TSDF Alt Name: Not reported

Waste Code Description: 212 - Oxygenated solvents (acetone, butanol, ethyl acetate, etc.

RCRA Code: F005

Meth Code: H01 - Transfer Station

0.018 Quantity Tons: Waste Quantity: 36 Ρ **Quantity Unit:**

Direction Distance Elevation

EDR ID Number Site Database(s) **EPA ID Number**

FLEET BODYWORX INC (Continued)

S113060266

Additional Code 1: Not reported Not reported Additional Code 2: Additional Code 3: Not reported Additional Code 4: Not reported Additional Code 5: Not reported

Shipment Date: 20020408

Creation Date: 7/17/2002 18:34:07

Receipt Date: 20020411 Manifest ID: 21582847 SCR000075150 Trans EPA ID: Trans Name: Not reported Trans 2 EPA ID: Not reported Trans 2 Name: Not reported CA0000084517 TSDF EPA ID: Trans Name: Not reported TSDF Alt EPA ID: Not reported TSDF Alt Name: Not reported

Waste Code Description: 212 - Oxygenated solvents (acetone, butanol, ethyl acetate, etc.

RCRA Code: F005

Meth Code: H01 - Transfer Station

Quantity Tons: 0.018 36 Waste Quantity: Quantity Unit:

Additional Code 1: Not reported Additional Code 2: Not reported Additional Code 3: Not reported Additional Code 4: Not reported Additional Code 5: Not reported

20020325 Shipment Date:

Creation Date: 7/22/2002 18:32:38

Receipt Date: 20020328 Manifest ID: 21579385 Trans EPA ID: SCR000075150 Trans Name: Not reported Trans 2 EPA ID: Not reported Trans 2 Name: Not reported CA0000084517 TSDF EPA ID: Trans Name: Not reported TSDF Alt EPA ID: Not reported TSDF Alt Name: Not reported

Waste Code Description: 212 - Oxygenated solvents (acetone, butanol, ethyl acetate, etc.

RCRA Code: F005

Meth Code: H01 - Transfer Station

0.018 Quantity Tons: Waste Quantity: 36 Quantity Unit: Ρ

Additional Code 1: Not reported Additional Code 2: Not reported Additional Code 3: Not reported Additional Code 4: Not reported Additional Code 5: Not reported

Shipment Date: 20020311

Creation Date: 7/29/2002 18:32:31

Receipt Date: 20020314

Direction Distance

EDR ID Number Elevation Site Database(s) **EPA ID Number**

FLEET BODYWORX INC (Continued)

S113060266

Manifest ID: 21499543 SCR000075150 Trans EPA ID: Not reported Trans Name: Trans 2 EPA ID: Not reported Trans 2 Name: Not reported CA0000084517 TSDF EPA ID: Not reported Trans Name: TSDF Alt EPA ID: Not reported TSDF Alt Name: Not reported

Waste Code Description: 212 - Oxygenated solvents (acetone, butanol, ethyl acetate, etc.

RCRA Code: F005

Meth Code: H01 - Transfer Station

Quantity Tons: 0.018 Waste Quantity: 36 Quantity Unit:

Additional Code 1: Not reported Additional Code 2: Not reported Additional Code 3: Not reported Additional Code 4: Not reported Additional Code 5: Not reported

Shipment Date: 20020311

Creation Date: 7/29/2002 18:32:31

Receipt Date: 20020314 Manifest ID: 21499543 Trans EPA ID: SCR000075150 Trans Name: Not reported Trans 2 EPA ID: Not reported Trans 2 Name: Not reported CA0000084517 TSDF EPA ID: Not reported Trans Name: TSDF Alt EPA ID: Not reported TSDF Alt Name: Not reported

Waste Code Description: 212 - Oxygenated solvents (acetone, butanol, ethyl acetate, etc.

RCRA Code: F005

H01 - Transfer Station Meth Code:

0.018 Quantity Tons: Waste Quantity: 36 **Quantity Unit:** Р

Additional Code 1: Not reported Additional Code 2: Not reported Additional Code 3: Not reported Additional Code 4: Not reported Additional Code 5: Not reported

Shipment Date: 20020225

Creation Date: 7/25/2002 18:31:24

Receipt Date: 20020301 Manifest ID: 21497676 Trans EPA ID: SCR000075150 Trans Name: Not reported Trans 2 EPA ID: Not reported Not reported Trans 2 Name: TSDF EPA ID: CA0000084517 Trans Name: Not reported TSDF Alt EPA ID: Not reported TSDF Alt Name: Not reported

Direction Distance

EDR ID Number Elevation Site Database(s) **EPA ID Number**

FLEET BODYWORX INC (Continued)

S113060266

Waste Code Description: 212 - Oxygenated solvents (acetone, butanol, ethyl acetate, etc.

RCRA Code: F005

H01 - Transfer Station Meth Code:

Quantity Tons: 0.018 Waste Quantity: 36 Р Quantity Unit:

Additional Code 1: Not reported Additional Code 2: Not reported Additional Code 3: Not reported Additional Code 4: Not reported Additional Code 5: Not reported

Shipment Date: 20020211 Creation Date: 7/2/2002 18:32:18 Receipt Date: 20020214 Manifest ID: 21493659 Trans EPA ID: SCR000075150 Trans Name: Not reported Trans 2 EPA ID: Not reported Trans 2 Name: Not reported TSDF EPA ID: CA0000084517 Trans Name: Not reported TSDF Alt EPA ID: Not reported TSDF Alt Name: Not reported

212 - Oxygenated solvents (acetone, butanol, ethyl acetate, etc. Waste Code Description:

20020128

RCRA Code: F005

Meth Code: H01 - Transfer Station

Quantity Tons: 0.018 Waste Quantity: 36 Quantity Unit:

Shipment Date:

Additional Code 1: Not reported Additional Code 2: Not reported Additional Code 3: Not reported Additional Code 4: Not reported Additional Code 5: Not reported

Creation Date: 3/7/2002 0:00:00 Receipt Date: 20020131 Manifest ID: 21484317 Trans EPA ID: SCR000075150 Trans Name: Not reported Trans 2 EPA ID: Not reported Trans 2 Name: Not reported TSDF EPA ID: CA0000084517 Trans Name: Not reported TSDF Alt EPA ID: CA0000084517 TSDF Alt Name: Not reported

Waste Code Description: 212 - Oxygenated solvents (acetone, butanol, ethyl acetate, etc.

RCRA Code: F005

Meth Code: H01 - Transfer Station

Quantity Tons: 0.018 Waste Quantity: 36 Quantity Unit:

Additional Code 1: Not reported Additional Code 2: Not reported Additional Code 3: Not reported

Direction Distance Elevation

levation Site Database(s) EPA ID Number

FLEET BODYWORX INC (Continued)

S113060266

EDR ID Number

Additional Code 4: Not reported Additional Code 5: Not reported

Shipment Date: 20020114 Creation Date: 2/26/2002 0:00:00 Receipt Date: 20020118 Manifest ID: 21484540 Trans EPA ID: SCR000075150 Trans Name: Not reported Trans 2 EPA ID: Not reported Trans 2 Name: Not reported TSDF EPA ID: CA0000084517 Trans Name: Not reported TSDF Alt EPA ID: CA0000084517 TSDF Alt Name: Not reported

Waste Code Description: 212 - Oxygenated solvents (acetone, butanol, ethyl acetate, etc.

RCRA Code: F005

Meth Code: H01 - Transfer Station

Quantity Tons:0.018Waste Quantity:36Quantity Unit:P

Additional Code 1: Not reported Additional Code 2: Not reported Additional Code 3: Not reported Additional Code 4: Not reported Additional Code 5: Not reported

Shipment Date: 20020102 Creation Date: 2/20/2002 0:00:00 Receipt Date: 20020108 Manifest ID: 21481456 Trans EPA ID: SCR000075150 Trans Name: Not reported Trans 2 EPA ID: Not reported Not reported Trans 2 Name: TSDF EPA ID: CA0000084517 Not reported Trans Name: TSDF Alt EPA ID: CA0000084517

Waste Code Description: 212 - Oxygenated solvents (acetone, butanol, ethyl acetate, etc.

Not reported

RCRA Code: F005

Meth Code: H01 - Transfer Station

Quantity Tons:0.018Waste Quantity:36Quantity Unit:P

Additional Code 1: Not reported Additional Code 2: Not reported Additional Code 3: Not reported Additional Code 4: Not reported Additional Code 5: Not reported Not reported

CERS:

TSDF Alt Name:

Name: AMERICAN DRUMS INC.
Address: 345 N MONTGOMERY
City,State,Zip: SAN JOSE, CA 95110

Site ID: 361310 CERS ID: T10000008060

Direction Distance

EDR ID Number Elevation Site Database(s) **EPA ID Number**

FLEET BODYWORX INC (Continued)

S113060266

CERS Description: Cleanup Program Site

Affiliation:

Affiliation Type Desc: Regional Board Caseworker

Entity Name: Regional Water Board - SAN FRANCISCO BAY RWQCB (REGION 2)

Entity Title: Not reported

Affiliation Address: 1515 CLAY ST SUITE 1400

Affiliation City: OAKLAND Affiliation State: CA

Affiliation Country: Not reported Affiliation Zip: Not reported Affiliation Phone: Not reported

HWTS:

FLEET BODYWORX INC Name: Address: 341 N MONTGOMERY ST

Address 2: Not reported

SAN JOSE, CA 951102326 City, State, Zip:

CAL000100853 EPA ID: Inactive Date: Not reported 05/30/1997 Create Date: Last Act Date: 08/06/2020 Mailing Name: Not reported

341 N MONTGOMERY ST Mailing Address:

Mailing Address 2: Not reported

Mailing City, State, Zip: SAN JOSE, CA 951102326 Owner Name: FLEET BODYWORX INC Owner Address: 341 N MONTGOMERY ST

Owner Address 2: Not reported

Owner City, State, Zip: SAN JOSE, CA 951100000

Contact Name: **RON ZAMUDIO**

Contact Address: 341 N MONTGOMERY ST

Contact Address 2: Not reported

SAN JOSE, CA 95110 City, State, Zip:

NAICS:

CAL000100853 EPA ID:

Create Date: 2002-03-14 16:36:28.000

NAICS Code: 811121

NAICS Description: Automotive Body, Paint, and Interior Repair and Maintenance

Issued EPA ID Date: 1997-05-30 00:00:00

Inactive Date: Not reported

Facility Name: FLEET BODYWORX INC 341 N MONTGOMERY ST Facility Address:

Facility Address 2: Not reported Facility City: SAN JOSE Facility County: Not reported

Facility State: CA

951102326 Facility Zip:

Direction Distance

Distance Elevation Site EDR ID Number

EDR ID Number

EPA ID Number

151 FIRST UNITARIAN CHURCH LUST \$102803616

East 160 N THIRD ST HIST LUST N/A

1/4-1/2 SAN JOSE, CA 95112 Cortese 0.401 mi. CERS 2115 ft.

Relative: LUST REG 2:

Higher Region: 2

Actual: Facility Id: Not reported

84 ft. Facility Status: Case Closed
Case Number: 07S1E08F03f
How Discovered: Not reported

How Discovered: Not reported
Leak Cause: Not reported
Leak Source: Not reported
Date Leak Confirmed: Not reported
Oversight Program: LUST

Prelim. Site Assesment Wokplan Submitted:
Preliminary Site Assesment Began:
Pollution Characterization Began:
Pollution Remediation Plan Submitted:
Date Remediation Action Underway:
Not reported

LUST SANTA CLARA:

Name: FIRST UNITARIAN CHURCH

Address: 160 N THIRD ST
City,State,Zip: SAN JOSE, CA
Region: SANTA CLARA
SCVWD ID: 07S1E08F03F
Date Closed: 10/15/2001
EDR Link ID: 07S1E08F03F

LUST:

Name: FIRST UNITARIAN CHURCH

Address: 160 N THIRD ST
City,State,Zip: SAN JOSE, CA 95112
Lead Agency: SANTA CLARA COUNTY LOP

Case Type: LUST Cleanup Site

Geo Track: http://geotracker.waterboards.ca.gov/profile_report.asp?global_id=T0608554972

 Global Id:
 T0608554972

 Latitude:
 37.339723

 Longitude:
 -121.889943

Status: Completed - Case Closed

Status Date: 10/15/2001 Case Worker: UST

RB Case Number: Not reported

Local Agency: SANTA CLARA COUNTY LOP

File Location: All Files are on GeoTracker or in the Local Agency Database

Local Case Number: Not reported Potential Media Affect: Soil Potential Contaminants of Concern: Diesel Site History: Not reported

LUST:

Global Id: T0608554972

Contact Type: Regional Board Caseworker
Contact Name: Regional Water Board

Organization Name: SAN FRANCISCO BAY RWQCB (REGION 2)

Address: 1515 CLAY ST SUITE 1400

Direction Distance Elevation

tion Site Database(s) EPA ID Number

FIRST UNITARIAN CHURCH (Continued)

S102803616

EDR ID Number

City: OAKLAND
Email: Not reported
Phone Number: Not reported

Global Id: T0608554972

Contact Type: Local Agency Caseworker
Contact Name: UST CASE WORKER
Organization Name: SANTA CLARA COUNTY LOP
Address: 1555 Berger Drive, Suite 300

City: SAN JOSE
Email: Not reported
Phone Number: 4089183400

LUST:

 Global Id:
 T0608554972

 Action Type:
 Other

 Date:
 09/05/2000

 Action:
 Leak Reported

Global Id: T0608554972
Action Type: RESPONSE
Date: 09/14/2000

Action: Unauthorized Release Form

 Global Id:
 T0608554972

 Action Type:
 RESPONSE

 Date:
 09/06/2000

 Action:
 Correspondence

 Global Id:
 T0608554972

 Action Type:
 RESPONSE

 Date:
 09/11/2001

Action: Other Report / Document

Global Id: T0608554972
Action Type: RESPONSE
Date: 09/05/2000

Action: Other Report / Document

Global Id: T0608554972
Action Type: RESPONSE
Date: 08/23/2000

Action: Tank Removal Report / UST Sampling Report

 Global Id:
 T0608554972

 Action Type:
 RESPONSE

 Date:
 09/11/2001

Action: Other Report / Document

 Global Id:
 T0608554972

 Action Type:
 RESPONSE

 Date:
 09/04/2001

 Action:
 Correspondence

 Global Id:
 T0608554972

 Action Type:
 RESPONSE

 Date:
 12/13/1994

Direction Distance

Elevation Site Database(s) EPA ID Number

FIRST UNITARIAN CHURCH (Continued)

S102803616

EDR ID Number

Action: Other Report / Document

 Global Id:
 T0608554972

 Action Type:
 ENFORCEMENT

 Date:
 10/15/2001

Action: Closure/No Further Action Letter

LUST:

Global Id: T0608554972

Status: Open - Case Begin Date

Status Date: 09/05/2000

Global Id: T0608554972

Status: Completed - Case Closed

Status Date: 10/15/2001

HIST LUST SANTA CLARA:

Name: First Unitarian Church
Address: 160 N Third St
City: San Jose
Region: SANTA CLARA
Region Code: 2
SCVWD ID: 07S1E08F03

Oversite Agency: SCVWD

Date Listed: 2000-09-05 00:00:00

Closed Date: 2001-10-15 00:00:00

CORTESE:

Name: FIRST UNITARIAN CHURCH

Address: 160 N THIRD ST
City, State, Zip: SAN JOSE, CA 95112

Region: CORTESE
Envirostor Id: Not reported
Global ID: T0608554972

Site/Facility Type: LUST CLEANUP SITE

Cleanup Status: COMPLETED - CASE CLOSED

Status Date: Not reported Site Code: Not reported Latitude: Not reported Longitude: Not reported Owner: Not reported Not reported Enf Type: Swat R: Not reported Flag: active Order No: Not reported Waste Discharge System No: Not reported Not reported Effective Date: Region 2: Not reported WID Id: Not reported Solid Waste Id No: Not reported

Solid Waste Id No: Not reported Waste Management Uit Name: Not reported File Name: Active Open

CERS:

Direction Distance

EDR ID Number Elevation Site Database(s) **EPA ID Number**

FIRST UNITARIAN CHURCH (Continued)

S102803616

Name: FIRST UNITARIAN CHURCH

Address: 160 N THIRD ST City,State,Zip: SAN JOSE, CA 95112

Site ID: 212348 CERS ID: T0608554972

CERS Description: Leaking Underground Storage Tank Cleanup Site

Affiliation:

Affiliation Type Desc: Local Agency Caseworker

Entity Name: UST CASE WORKER - SANTA CLARA COUNTY LOP

Entity Title: Not reported

Affiliation Address: 1555 Berger Drive, Suite 300

Affiliation City: SAN JOSE Affiliation State: CA Affiliation Country: Not reported Affiliation Zip: Not reported Affiliation Phone: 4089183400

Affiliation Type Desc: Regional Board Caseworker

Entity Name: Regional Water Board - SAN FRANCISCO BAY RWQCB (REGION 2)

Entity Title: Not reported

Affiliation Address: 1515 CLAY ST SUITE 1400

Affiliation City: OAKLAND Affiliation State: CA

Affiliation Country: Not reported Affiliation Zip: Not reported Affiliation Phone: Not reported

SAN JOSE ARENA RITCHEY PARCEL

SSW **60 MONTGOTMERY ST N** 1/4-1/2 SAN JOSE, CA 95110

0.407 mi.

AB152

2147 ft. Site 1 of 2 in cluster AB

LUST REG 2: Relative: Higher Region:

Facility Id: 43-2157 Actual: Facility Status: Case Closed 87 ft. Case Number: 07S1E07Q13

How Discovered: Tank Closure Leak Cause: UNK UNK Leak Source:

Date Leak Confirmed: Not reported LUST Oversight Program:

Prelim. Site Assesment Wokplan Submitted: Not reported Preliminary Site Assesment Began: Not reported Pollution Characterization Began: Not reported Pollution Remediation Plan Submitted: Not reported Date Remediation Action Underway: Not reported

Date Post Remedial Action Monitoring Began: Not reported

LUST:

SAN JOSE ARENA RITCHEY PARCEL Name:

Address: 60 MONTGOTMERY ST N City,State,Zip: SAN JOSE, CA 95110

SAN FRANCISCO BAY RWQCB (REGION 2) Lead Agency:

Case Type: LUST Cleanup Site LUST

Cortese

CERS

S105194819

N/A

Direction Distance

Elevation Site Database(s) EPA ID Number

SAN JOSE ARENA RITCHEY PARCEL (Continued)

S105194819

EDR ID Number

Geo Track: http://geotracker.waterboards.ca.gov/profile_report.asp?global_id=T0608501981

Global Id: T0608501981 Latitude: 37.3319732 Longitude: -121.9012464

Status: Completed - Case Closed

 Status Date:
 04/09/1997

 Case Worker:
 UUU

 RB Case Number:
 43-2157

Local Agency: SANTA CLARA COUNTY LOP

File Location: Not reported Local Case Number: Not reported

Potential Media Affect: Other Groundwater (uses other than drinking water)

Potential Contaminants of Concern: Gasoline Site History: Not reported

LUST:

Global Id: T0608501981

Contact Type: Regional Board Caseworker Contact Name: Regional Water Board

Organization Name: SAN FRANCISCO BAY RWQCB (REGION 2)

Address: 1515 CLAY ST SUITE 1400

City: OAKLAND
Email: Not reported
Phone Number: Not reported

Global Id: T0608501981

Contact Type: Local Agency Caseworker
Contact Name: UST CASE WORKER
Organization Name: SANTA CLARA COUNTY LOP

Address: 1555 Berger Drive, Suite 300

City: SAN JOSE
Email: Not reported
Phone Number: 4089183400

LUST:

 Global Id:
 T0608501981

 Action Type:
 ENFORCEMENT

 Date:
 04/09/1997

Action: Closure/No Further Action Letter

 Global Id:
 T0608501981

 Action Type:
 Other

 Date:
 04/21/1997

 Action:
 Leak Reported

 Global Id:
 T0608501981

 Action Type:
 RESPONSE

 Date:
 01/01/1997

Action: Other Report / Document

 Global Id:
 T0608501981

 Action Type:
 Other

 Date:
 04/21/1997

 Action:
 Leak Discovery

Global Id: T0608501981 Action Type: Other

Direction Distance

EDR ID Number Elevation Site Database(s) **EPA ID Number**

SAN JOSE ARENA RITCHEY PARCEL (Continued)

S105194819

Date: 04/21/1997 Action: Leak Stopped

LUST:

Global Id: T0608501981

Completed - Case Closed Status:

04/09/1997 Status Date:

Global Id: T0608501981

Status: Open - Case Begin Date

04/09/1997 Status Date:

CORTESE:

SAN JOSE ARENA RITCHEY PARCEL Name:

Address: 60 MONTGOTMERY ST N SAN JOSE, CA 95110 City,State,Zip:

Region: CORTESE Envirostor Id: Not reported T0608501981 Global ID:

LUST CLEANUP SITE Site/Facility Type:

Cleanup Status: **COMPLETED - CASE CLOSED**

Status Date: Not reported Not reported Site Code: Latitude: Not reported Longitude: Not reported Owner: Not reported Enf Type: Not reported Swat R: Not reported Flag: active Order No: Not reported Waste Discharge System No: Not reported Effective Date: Not reported Region 2: Not reported WID Id: Not reported Solid Waste Id No: Not reported Waste Management Uit Name: Not reported File Name: Active Open

CERS:

Name: SAN JOSE ARENA RITCHEY PARCEL

Address: 60 MONTGOTMERY ST N SAN JOSE, CA 95110 City,State,Zip:

Site ID: 203022 CERS ID: T0608501981

CERS Description: Leaking Underground Storage Tank Cleanup Site

Affiliation:

Affiliation Type Desc: Local Agency Caseworker

Entity Name: UST CASE WORKER - SANTA CLARA COUNTY LOP

Entity Title: Not reported

Affiliation Address: 1555 Berger Drive, Suite 300

Affiliation City: SAN JOSE Affiliation State: CA

Affiliation Country: Not reported Affiliation Zip: Not reported

Direction Distance

EDR ID Number Elevation Site Database(s) **EPA ID Number**

SAN JOSE ARENA RITCHEY PARCEL (Continued)

S105194819

Affiliation Phone: 4089183400

Affiliation Type Desc: Regional Board Caseworker

Entity Name: Regional Water Board - SAN FRANCISCO BAY RWQCB (REGION 2)

Entity Title: Not reported

1515 CLAY ST SUITE 1400 Affiliation Address:

Affiliation City: OAKLAND Affiliation State: CA

Affiliation Country: Not reported Affiliation Zip: Not reported Affiliation Phone: Not reported

2

SCVWD PROPERTY LUST S102436623 Cortese N/A

South 361 SANTA CLARA ST W 1/4-1/2 SAN JOSE, CA 95113

HIST CORTESE CERS

0.408 mi. 2154 ft.

153

Relative: LUST REG 2: Higher Region:

Facility Id: 43-1712 Actual: Case Closed Facility Status: 86 ft. Case Number: 43-1712

How Discovered: Tank Closure Structure Failure Leak Cause: Leak Source: Tank

Date Leak Confirmed: 1/31/1996 LUST Oversight Program:

Prelim. Site Assesment Wokplan Submitted: Not reported Preliminary Site Assesment Began: Not reported Pollution Characterization Began: Not reported Pollution Remediation Plan Submitted: Not reported Date Remediation Action Underway: Not reported Date Post Remedial Action Monitoring Began: Not reported

LUST:

SCVWD PROPERTY Name: Address: 361 SANTA CLARA ST W SAN JOSE, CA 95113 City, State, Zip:

Lead Agency: SAN FRANCISCO BAY RWQCB (REGION 2)

LUST Cleanup Site Case Type:

Geo Track: http://geotracker.waterboards.ca.gov/profile_report.asp?global_id=T0608501653

Global Id: T0608501653 Latitude: 37.332856 Longitude: -121.896431

Status: Completed - Case Closed

Status Date: 03/03/1997 Case Worker: UUU RB Case Number: 43-1712

SANTA CLARA COUNTY LOP Local Agency:

File Location: Not reported Local Case Number: Not reported Under Investigation Potential Media Affect:

Potential Contaminants of Concern: Waste Oil / Motor / Hydraulic / Lubricating

Site History: Not reported

Direction Distance

Elevation Site Database(s) EPA ID Number

SCVWD PROPERTY (Continued)

S102436623

EDR ID Number

LUST:

Global Id: T0608501653

Contact Type: Regional Board Caseworker Contact Name: Regional Water Board

Organization Name: SAN FRANCISCO BAY RWQCB (REGION 2)

Address: 1515 CLAY ST SUITE 1400

City: OAKLAND
Email: Not reported
Phone Number: Not reported

Global Id: T0608501653

Contact Type: Local Agency Caseworker
Contact Name: UST CASE WORKER
Organization Name: SANTA CLARA COUNTY LOP
Address: 1555 Berger Drive, Suite 300

City: SAN JOSE
Email: Not reported
Phone Number: 4089183400

LUST:

 Global Id:
 T0608501653

 Action Type:
 ENFORCEMENT

 Date:
 01/01/1989

 Action:
 Other Report

 Global Id:
 T0608501653

 Action Type:
 Other

 Date:
 05/11/1993

 Action:
 Leak Reported

Global Id: T0608501653
Action Type: RESPONSE
Date: 01/21/1993

Action: Unauthorized Release Form

 Global Id:
 T0608501653

 Action Type:
 RESPONSE

 Date:
 01/01/1989

 Action:
 Correspondence

Global Id: T0608501653
Action Type: RESPONSE
Date: 08/28/1989

Action: Other Report / Document

 Global Id:
 T0608501653

 Action Type:
 RESPONSE

 Date:
 08/07/1989

Action: Other Report / Document

 Global Id:
 T0608501653

 Action Type:
 RESPONSE

 Date:
 06/03/2005

Action: Other Report / Document

Global Id: T0608501653

Direction Distance

Elevation Site Database(s) EPA ID Number

SCVWD PROPERTY (Continued)

S102436623

EDR ID Number

Action Type: RESPONSE Date: 09/25/1989

Action: Soil and Water Investigation Report

Global Id: T0608501653
Action Type: RESPONSE
Date: 10/24/1989

Action: Tank Removal Report / UST Sampling Report

 Global Id:
 T0608501653

 Action Type:
 Other

 Date:
 05/11/1993

 Action:
 Leak Discovery

 Global Id:
 T0608501653

 Action Type:
 Other

 Date:
 05/11/1993

 Action:
 Leak Stopped

LUST:

Global Id: T0608501653

Status: Open - Case Begin Date

Status Date: 05/11/1993

Global Id: T0608501653

Status: Open - Site Assessment

Status Date: 01/31/1996

Global Id: T0608501653

Status: Completed - Case Closed

Status Date: 03/03/1997

CORTESE:

Name: SCVWD PROPERTY
Address: 361 SANTA CLARA ST W
City,State,Zip: SAN JOSE, CA 95113

Region: CORTESE
Envirostor Id: Not reported
Global ID: T0608501653

Site/Facility Type: LUST CLEANUP SITE

Cleanup Status: COMPLETED - CASE CLOSED

Status Date: Not reported Not reported Site Code: Latitude: Not reported Longitude: Not reported Owner: Not reported Enf Type: Not reported Swat R: Not reported Flag: active Order No: Not reported Waste Discharge System No: Not reported

Effective Date:
Region 2:
WID Id:
Not reported

Direction Distance

EDR ID Number Elevation Site Database(s) **EPA ID Number**

SCVWD PROPERTY (Continued) S102436623

Waste Management Uit Name: Not reported File Name: Active Open

HIST CORTESE:

edr_fname: SCVWD PROPERTY edr_fadd1: 361 SANTA CLARA City,State,Zip: SAN JOSE, CA 95110 CORTESE

Region: Facility County Code: 43 Reg By: **LTNKA** Reg Id: 43-1712

CERS:

SCVWD PROPERTY Name: Address: 361 SANTA CLARA ST W City,State,Zip: SAN JOSE, CA 95113

231827 Site ID: CERS ID: T0608501653

CERS Description: Leaking Underground Storage Tank Cleanup Site

Affiliation:

Local Agency Caseworker Affiliation Type Desc:

UST CASE WORKER - SANTA CLARA COUNTY LOP Entity Name:

Entity Title: Not reported

Affiliation Address: 1555 Berger Drive, Suite 300

SAN JOSE Affiliation City:

Affiliation State: CA

Affiliation Country: Not reported Affiliation Zip: Not reported Affiliation Phone: 4089183400

Affiliation Type Desc: Regional Board Caseworker

Entity Name: Regional Water Board - SAN FRANCISCO BAY RWQCB (REGION 2)

Entity Title: Not reported

Affiliation Address: 1515 CLAY ST SUITE 1400

Affiliation City: OAKLAND

Affiliation State: CA

Affiliation Country: Not reported Not reported Affiliation Zip: Affiliation Phone: Not reported

SAN JOSE SIDEWALK CITY OF 154 HIST CORTESE \$103473095 South 333 SANTA CLARA N/A

1/4-1/2 SAN JOSE, CA 95112

0.409 mi. 2159 ft.

HIST CORTESE: Relative:

SAN JOSE SIDEWALK CITY OF Lower edr_fname:

edr_fadd1: 333 SANTA CLARA Actual: City,State,Zip: SAN JOSE, CA 95112 80 ft.

Region: **CORTESE** Facility County Code: 43 Reg By: **LTNKA** Reg Id: 43-2174

Direction Distance

EDR ID Number Elevation Site Database(s) **EPA ID Number**

AC155 **SAN JOSE FOUNDRY** HIST CORTESE S101303937

N/A

S103473041

525 JOHN ST 1/4-1/2 SAN JOSE, CA 95113

0.409 mi.

SSW

Site 1 of 3 in cluster AC 2159 ft.

HIST CORTESE: Relative:

Higher SAN JOSE FOUNDRY edr_fname:

edr_fadd1: 525 JOHN ST Actual:

SAN JOSE, CA 95113 City,State,Zip: 86 ft.

Region: CORTESE Facility County Code: 43 Reg By: **LTNKA** 43-1189 Reg Id:

AD156 SAN JOSE ARENA JULIAN ST LUST

SW **565 JULIAN** Cortese N/A

1/4-1/2 **SAN JOSE, CA 95110 HIST CORTESE**

0.411 mi. **CERS**

Site 1 of 2 in cluster AD 2169 ft.

Relative: LUST:

Higher Name: SAN JOSE ARENA JULIAN PARCEL

Address: 565 JULIAN Actual: SAN JOSE, CA 95110

City, State, Zip: 86 ft.

SAN FRANCISCO BAY RWQCB (REGION 2) Lead Agency:

Case Type: LUST Cleanup Site

Geo Track: http://geotracker.waterboards.ca.gov/profile_report.asp?global_id=T0608501163

Global Id: T0608501163 Latitude: 37.34619 Longitude: -121.881931

Status: Completed - Case Closed

Status Date: 04/10/1997 Case Worker: Not reported RB Case Number: 43-1174 Local Agency: Not reported File Location: Not reported Local Case Number: Not reported Potential Media Affect: Not reported Potential Contaminants of Concern: Diesel

Site History: Not reported

LUST:

Global Id: T0608501163 Action Type: Other Date: 09/14/1989 Action: Leak Reported

Global Id: T0608501163 Action Type: **ENFORCEMENT** 01/17/1997 Date:

Action: Staff Letter - #43-1174

Global Id: T0608501163 Action Type: Other 09/14/1989 Date: Action: Leak Discovery

T0608501163 Global Id: Action Type: Other

Direction Distance

Elevation Site Database(s) EPA ID Number

SAN JOSE ARENA JULIAN ST (Continued)

S103473041

EDR ID Number

Date: 09/14/1989 Action: Leak Stopped

LUST:

Global Id: T0608501163

Status: Open - Case Begin Date

Status Date: 09/14/1989

Global Id: T0608501163

Status: Completed - Case Closed

Status Date: 04/10/1997

CORTESE:

Name: SAN JOSE ARENA JULIAN PARCEL

Address: 565 JULIAN

City, State, Zip: SAN JOSE, CA 95110

Region: CORTESE
Envirostor Id: Not reported
Global ID: T0608501163

Site/Facility Type: LUST CLEANUP SITE

Cleanup Status: COMPLETED - CASE CLOSED

Status Date: Not reported Site Code: Not reported Latitude: Not reported Longitude: Not reported Owner: Not reported Enf Type: Not reported Swat R: Not reported Flag: active Order No: Not reported Waste Discharge System No: Not reported Effective Date: Not reported Not reported Region 2: WID Id: Not reported Solid Waste Id No: Not reported Waste Management Uit Name: Not reported File Name: Active Open

HIST CORTESE:

edr_fname: SAN JOSE ARENA JULIAN ST

edr_fadd1: 565 JULIAN

City,State,Zip: SAN JOSE, CA 95110

Region: CORTESE
Facility County Code: 43
Reg By: LTNKA
Reg Id: 43-2213

CERS:

Name: SAN JOSE ARENA JULIAN PARCEL

Address: 565 JULIAN

City,State,Zip: SAN JOSE, CA 95110

 Site ID:
 211479

 CERS ID:
 T0608501163

CERS Description: Leaking Underground Storage Tank Cleanup Site

Direction Distance

Distance Elevation Site EDR ID Number

Database(s) EPA ID Number

AD157 SAN JOSE ARENA (JULIAN ST.) LUST S105512905 SW 565 W JULIAN HIST LUST N/A

SW 565 W JULIAN 1/4-1/2 SAN JOSE, CA

0.411 mi.

2169 ft. Site 2 of 2 in cluster AD Relative: LUST SANTA CLARA:

Higher Name: SAN JOSE ARENA (JULIAN ST.)

Actual: Address: 565 W JULIAN
86 ft. City,State,Zip: SAN JOSE, CA

 Region:
 SANTA CLARA

 SCVWD ID:
 07\$1E07K05F

 Date Closed:
 04/09/1997

 EDR Link ID:
 07\$1E07K05F

HIST LUST SANTA CLARA:

Name: San Jose Arena (Julian St.)

Address: 565 W Julian
City: San Jose
Region: SANTA CLARA

Region Code: 2

SCVWD ID: 07S1E07K05 Oversite Agency: SFRWQCB

Date Listed: 1997-12-02 00:00:00 Closed Date: 1997-04-09 00:00:00

AE158 DOWNTOWN TRUCK & TRAILER LUST S101309289
South 405 SANTA CLARA ST W HIST LUST N/A

1/4-1/2 SAN JOSE, CA 95113 0.422 mi.

0.422 mi.

2228 ft. Site 1 of 7 in cluster AE

 Relative:
 LUST REG 2:

 Higher
 Region:
 2

 Actual:
 Facility Id:
 43-0484

 85 ft.
 Facility Status:
 Case Closed Case Number:
 07S1E07Q04

How Discovered: Tank Closure
Leak Cause: Structure Failure
Leak Source: Tank

Leak Source: Tank
Date Leak Confirmed: Not reported
Oversight Program: LUST

Prelim. Site Assesment Wokplan Submitted:
Preliminary Site Assesment Began:
Pollution Characterization Began:
Pollution Remediation Plan Submitted:
Date Remediation Action Underway:
Not reported

LUST SANTA CLARA:

Name: DOWNTOWN TRUCK & TRAILER

Address: 405 W SANTA CLARA ST

City,State,Zip: SAN JOSE, CA
Region: SANTA CLARA
SCVWD ID: 07S1E07Q04F
Date Closed: 04/09/1997
EDR Link ID: 07S1E07Q04F

Cortese HIST CORTESE

CERS

Direction Distance

Elevation Site Database(s) EPA ID Number

DOWNTOWN TRUCK & TRAILER (Continued)

S101309289

EDR ID Number

LUST:

Name: DOWNTOWN TRUCK & TRAILER Address: 405 SANTA CLARA ST W

City,State,Zip: SAN JOSE, CA 95113

Lead Agency: SAN FRANCISCO BAY RWQCB (REGION 2)

Case Type: LUST Cleanup Site

Geo Track: http://geotracker.waterboards.ca.gov/profile_report.asp?global_id=T0608500530

Global Id: T0608500530
Latitude: 37.332835
Longitude: -121.896941

Status: Completed - Case Closed

 Status Date:
 04/09/1997

 Case Worker:
 UUU

 RB Case Number:
 43-0484

Local Agency: SANTA CLARA COUNTY LOP

File Location: Not reported Local Case Number: Not reported

Potential Media Affect: Other Groundwater (uses other than drinking water)
Potential Contaminants of Concern: Stoddard solvent / Mineral Spriits / Distillates

Site History: Not reported

LUST:

Global Id: T0608500530

Contact Type: Regional Board Caseworker
Contact Name: Regional Water Board

Organization Name: SAN FRANCISCO BAY RWQCB (REGION 2)

Address: 1515 CLAY ST SUITE 1400

City: OAKLAND
Email: Not reported
Phone Number: Not reported

Global Id: T0608500530

Contact Type: Local Agency Caseworker
Contact Name: UST CASE WORKER
Organization Name: SANTA CLARA COUNTY LOP
Address: 1555 Berger Drive, Suite 300

City: SAN JOSE
Email: Not reported
Phone Number: 4089183400

LUST:

 Global Id:
 T0608500530

 Action Type:
 Other

 Date:
 03/28/1989

 Action:
 Leak Reported

 Global Id:
 T0608500530

 Action Type:
 RESPONSE

 Date:
 01/01/1989

Action: Other Report / Document

Global Id: T0608500530
Action Type: ENFORCEMENT
Date: 04/09/1997

Action: Closure/No Further Action Letter

Global Id: T0608500530

Direction Distance

Elevation Site Database(s) EPA ID Number

DOWNTOWN TRUCK & TRAILER (Continued)

S101309289

EDR ID Number

Action Type: RESPONSE Date: 01/01/1997

Action: Other Report / Document

 Global Id:
 T0608500530

 Action Type:
 RESPONSE

 Date:
 01/01/1996

Action: Other Report / Document

 Global Id:
 T0608500530

 Action Type:
 Other

 Date:
 03/28/1989

 Action:
 Leak Discovery

 Global Id:
 T0608500530

 Action Type:
 Other

 Date:
 03/28/1989

 Action:
 Leak Stopped

LUST:

Global Id: T0608500530

Status: Open - Case Begin Date

Status Date: 03/28/1989

Global Id: T0608500530

Status: Completed - Case Closed

Status Date: 04/09/1997

HIST LUST SANTA CLARA:

Name: Downtown Truck & Trailer Address: 405 W Santa Clara St

City: San Jose Region: SANTA CLARA

Region Code: 2

SCVWD ID: 07S1E07Q04 Oversite Agency: SFRWQCB

Date Listed: 1991-01-01 00:00:00 Closed Date: 1997-04-09 00:00:00

CORTESE:

Name: DOWNTOWN TRUCK & TRAILER
Address: 405 SANTA CLARA ST W
City,State,Zip: SAN JOSE, CA 95113

Region: CORTESE
Envirostor Id: Not reported
Global ID: T0608500530

Site/Facility Type: LUST CLEANUP SITE

Cleanup Status: COMPLETED - CASE CLOSED

Status Date:

Site Code:

Not reported
Latitude:

Not reported
Longitude:

Not reported
Owner:

Not reported
Enf Type:

Not reported
Swat R:

Not reported

Direction Distance

EDR ID Number Elevation Site Database(s) **EPA ID Number**

DOWNTOWN TRUCK & TRAILER (Continued)

S101309289

Flag: active Order No: Not reported Waste Discharge System No: Not reported Effective Date: Not reported Region 2: Not reported WID Id: Not reported Solid Waste Id No: Not reported Waste Management Uit Name: Not reported File Name: Active Open

HIST CORTESE:

DOWNTOWN TRUCK & TRAILER edr_fname:

edr_fadd1: 405 SANTA CLARA SAN JOSE, CA City,State,Zip: Region: CORTESE Facility County Code: 43 LTNKA Reg By: Reg Id: 43-0484

CERS:

DOWNTOWN TRUCK & TRAILER Name:

Address: 405 SANTA CLARA ST W SAN JOSE, CA 95113 City,State,Zip:

Site ID: 254778 CERS ID: T0608500530

CERS Description: Leaking Underground Storage Tank Cleanup Site

Affiliation:

Affiliation Type Desc: Regional Board Caseworker

Regional Water Board - SAN FRANCISCO BAY RWQCB (REGION 2) Entity Name:

Entity Title: Not reported

Affiliation Address: 1515 CLAY ST SUITE 1400

Affiliation City: OAKLAND Affiliation State: CA

Affiliation Country: Not reported Affiliation Zip: Not reported Not reported Affiliation Phone:

Affiliation Type Desc: Local Agency Caseworker

Entity Name: UST CASE WORKER - SANTA CLARA COUNTY LOP

Entity Title: Not reported

Affiliation Address: 1555 Berger Drive, Suite 300

Affiliation City: SAN JOSE

Affiliation State: CA

Affiliation Country: Not reported Affiliation Zip: Not reported 4089183400 Affiliation Phone:

Direction Distance

EDR ID Number Elevation Site Database(s) **EPA ID Number**

AF159 **SAN JOSE ARENA** LUST S101303999

SW 555 SAINT JOHN ST W **HIST CORTESE** N/A

1/4-1/2 SAN JOSE, CA 95110 **HAZMAT**

0.429 mi.

2263 ft. Site 1 of 2 in cluster AF

Relative: LUST REG 2:

Higher Region: 43-2271 Facility Id: Actual:

Facility Status: Preliminary site assessment workplan submitted 87 ft.

Case Number: 07S1E07K04 How Discovered: Tank Closure UNK Leak Cause: UNK Leak Source: Date Leak Confirmed: Not reported Oversight Program: LUST

Prelim. Site Assesment Wokplan Submitted: 10/17/1998 Preliminary Site Assesment Began: Not reported Pollution Characterization Began: Not reported Pollution Remediation Plan Submitted: Not reported Date Remediation Action Underway: Not reported Date Post Remedial Action Monitoring Began: Not reported

HIST CORTESE:

edr_fname: SAN JOSE ARENA 555 SAINT JOHN edr_fadd1: City,State,Zip: SAN JOSE, CA 95110

Region: **CORTESE** Facility County Code: 43 Reg By: **LTNKA** Reg Id: 43-2271

SAN JOSE HAZMAT:

SAP CENTER AT SAN JOSE Name: Address: 525 W SANTA CLARA ST SAN JOSE, CA 95113 City,State,Zip:

SAN JOSE Region: File Num: 405614

Class: Misc. Complex firms and labs

Name: AT&T MOBILITY - SJ SHARKS - DAS (109255)

Address: 525 W SANTA CLARA ST SAN JOSE, CA 95113 City,State,Zip:

Region: SAN JOSE File Num: 600352

Class: Auto Wrecking/Misc Simple Facility

AF160 **SAN JOSE SPORTS ARENA** SW

RESPONSE S105954447 **525 WEST SANTA CLARA STREET ENVIROSTOR** N/A 1/4-1/2 **SAN JOSE, CA 95110 HIST Cal-Sites**

0.429 mi.

2263 ft. Site 2 of 2 in cluster AF

Relative: RESPONSE:

Higher Name: SAN JOSE SPORTS ARENA Address: 525 WEST SANTA CLARA STREET Actual:

SAN JOSE, CA 95110 City,State,Zip: 87 ft.

> Facility ID: 43730007 Site Type: State Response

DEED

Direction Distance

Elevation Site Database(s) EPA ID Number

SAN JOSE SPORTS ARENA (Continued)

S105954447

EDR ID Number

Site Type Detail: State Response or NPL

Acres: 22 National Priorities List: NO

Cleanup Oversight Agencies: SMBRP, RWQCB 2 - San Francisco Bay

Lead Agency Description: DTSC - Site Cleanup Program

Project Manager: Claude Jemison
Supervisor: Cheryl Prowell
Division Branch: Cleanup Berkeley

Site Code: 200154

Site Mgmt. Req.: REM, DAY, HOS, EX, GW, OIL, NOWN, NDAM, NDEV, NSUB, HS, SCH, FOOD,

COV, RES

Assembly: 27 Senate: 15

Special Program Status: Not reported

Status: Certified O&M - Land Use Restrictions Only

Status Date: 06/20/1997 Restricted Use: YES

Funding: Responsible Party

Latitude: 37.33417 Longitude: -121.9031

APN: 259-28-031, 259-28-041, 259-28-043, 259-28-044, 259-28-060,

259-28031, 259-37-004, 259-37-043, 259-37-044, 259-37-058,

259-37-059, 259-37-060, 77-630-032

Past Use: MANUFACTURED GAS PLANT, VEHICLE MAINTENANCE

Potential COC: Benzene Lead Polynuclear aromatic hydrocarbons (PAHs TPH-diesel

TPH-gas TPH-MOTOR OIL Ethylbenzene Toluene Xylenes

Confirmed COC: Toluene Polynuclear aromatic hydrocarbons (PAHs TPH-diesel TPH-gas

Ethylbenzene Benzene Lead TPH-MOTOR OIL Xylenes

Potential Description:

Alias Name:

ARENA GREEN

Alias Type:

Alternate Name

Compaq Stadium

Alias Type:

Alternate Name

Alias Name:

HP Pavillion

Alias Type:

Alternate Name

Alias Name: PACIFIC GAS & ELECTRIC, SAN JOSE STADIUM

Alias Type: Alternate Name
Alias Name: PG&E - SAN JOSE #1
Alias Type: Alternate Name

Alias Name: PG&E SAN JOSE MUNICIPAL STADIUM

Alias Type: Alternate Name Alias Name: 259-28-031 Alias Type: APN Alias Name: 259-28-041 APN Alias Type: Alias Name: 259-28-043 Alias Type: APN Alias Name: 259-28-044 Alias Type: APN Alias Name: 259-28-060 Alias Type: APN Alias Name: 259-28031 Alias Type: APN Alias Name: 259-37-004 Alias Type: APN 259-37-043 Alias Name: Alias Type: APN

Direction Distance

Elevation Site Database(s) EPA ID Number

SAN JOSE SPORTS ARENA (Continued)

S105954447

EDR ID Number

Alias Name: 259-37-044 Alias Type: APN Alias Name: 259-37-058 Alias Type: APN Alias Name: 259-37-059 Alias Type: APN 259-37-060 Alias Name: Alias Type: APN Alias Name: 77-630-032 Alias Type: APN

Alias Name: CAD981415904

Alias Type: EPA Identification Number

Alias Name: 110033609888
Alias Type: EPA (FRS #)
Alias Name: 200154

Alias Type: Project Code (Site Code)

Alias Name: 43730007

Alias Type: Envirostor ID Number

Completed Info:

Completed Area Name: PROJECT WIDE
Completed Sub Area Name: Not reported
Completed Document Type: Correspondence
O7/23/2014

Comments: A letter reminding the City of San Jose to perform annual inspection

of the san jose sport arena.

Completed Area Name: PROJECT WIDE Completed Sub Area Name: Not reported

Completed Document Type: Land Use Restriction - Site Inspection/Visit

Completed Date: 07/15/2015 Comments: Not reported

Completed Area Name: PROJECT WIDE
Completed Sub Area Name: Not reported
Completed Document Type: Correspondence
Completed Date: 04/28/2015

Comments: The City of San Jose notified DTSC in an email of its plans to repair

asphalt at the site, which is currently the location of the San Jose Arena (SAP Center). An attachment was included with the email shown

the locations where the asphalt repairs would be done.

Completed Area Name: PROJECT WIDE
Completed Sub Area Name: Not reported
Completed Document Type: Completed Date: 10/02/2017
Comments: Not reported

Completed Area Name: PROJECT WIDE
Completed Sub Area Name: Not reported
Completed Date: 05/24/2018
Comments: Not reported

Completed Area Name: PROJECT WIDE
Completed Sub Area Name: Not reported
Completed Document Type: Correspondence
Completed Date: 07/06/2018

Map ID MAP FINDINGS
Direction

Direction Distance Elevation

ation Site Database(s) EPA ID Number

SAN JOSE SPORTS ARENA (Continued)

S105954447

EDR ID Number

Comments: This email is an update from the City of San Jose about a Terradex

alert for an excavation to repair a leak near a fire hydrant. Excavation is in the street and the activity does not require a Soil

Management Plan.

Completed Area Name: PROJECT WIDE
Completed Sub Area Name: Not reported
Completed Document Type: Correspondence
Completed Date: 01/30/2020

Comments: Notification of excavation in cap area.

Completed Area Name: PROJECT WIDE
Completed Sub Area Name: Not reported
Completed Document Type: Correspondence
Completed Date: 01/24/2019
Comments: Not reported

Completed Area Name: PROJECT WIDE Completed Sub Area Name: Not reported

Completed Document Type: 5 Year Review Reports

Completed Date: 05/02/2008

Comments: The remedy (cap) continues to be protective of public health, safety

and the aenvironment. the next 5 year review is due March 2013.

Completed Area Name: PROJECT WIDE Completed Sub Area Name: Not reported

Completed Document Type: Preliminary Endangerment Assessment Report

Completed Date: 06/20/1991

Comments: Report of Completion of Interim Remedial Measure/Removal Action

(IRM/RA). Polynuclear aromatic hydrocarbons (PAHs) contaminated soil

(23,000 cubic yards(CY)) resulting from a former PG&E gas

manufacturing site was excavated and encapsulated into the nearby parking lots. Gasoline contaminated soil (17,000 CY) was also excavated and stockpiled nearby for vapor extraction treatment. The

excavated area was backfilled with clean fill.

Completed Area Name: PROJECT WIDE Completed Sub Area Name: Not reported

Completed Document Type: Removal Action Completion Report

Completed Date: 06/28/1991

Comments: Completion of Phase I Construction Documentation Report. Required a

deed restriction to be filed. PNA contaminated soil from a former PG&E site was excavated and encapsulated into a nearby parking lot. Gasoline contaminated soil was also excavated and stockpiled on a nearby lot for vapor extraction treatment. The excavated areas were

backfilled with clean soil. The volume of excavation for PNA

contaminated soil was approximately 23,000 cubic yards. The volume of excavation for gasoline contaminated soil was approximately 17,000 cubic yards. Groundwater treatment was performed under San Francisco RWQCB's requirements. Current files at the RWQCB list the site closed

on 06/20/97.

Completed Area Name: PROJECT WIDE Completed Sub Area Name: Not reported

Completed Document Type: Land Use Restriction - Site Inspection/Visit

Completed Date: 05/01/2006 Comments: Not reported Map ID MAP FINDINGS
Direction

Distance

Elevation Site Database(s) EPA ID Number

SAN JOSE SPORTS ARENA (Continued)

S105954447

EDR ID Number

Completed Area Name: PROJECT WIDE
Completed Sub Area Name: Not reported
Completed Document Type: Land Use Restriction

Completed Date: 05/23/2003

Comments:

A Deed Restriction limiting future use of property including the material encapsulation areas which requires no disturbance of the encapsulated areas and the slurry wall. If the areas are disturbed, DTSC is to be notified, a health and safety plan prepared, the material from the encapsulation area will be handled properly, and

repairs to the area will be done as quickly as possible.

Completed Area Name: PROJECT WIDE Completed Sub Area Name: Not reported

Completed Document Type: Land Use Restriction - Site Inspection/Visit

Completed Date: 04/27/2007

Comments: No problems noted during inspection.

Completed Area Name: PROJECT WIDE Completed Sub Area Name: Not reported

Completed Document Type: Soils Management Plan

Completed Date: 07/21/2006

Comments: Comments on the report were: a soil management plan is required;

asphalt removal, if needed and liquifaction issues for the SE corner will need to be addressed, and any other project ("Ball Park") that might involve a parking structure to be added to the parking lot at

the HP pavilion.

Completed Area Name: PROJECT WIDE
Completed Sub Area Name: Not reported
Completed Document Type: Other Report
Completed Date: 06/27/2003

Comments: Site Screening completed which recommended No Further Action. The

soil remediation was completed in 1992 by a paved parking lot system, slurry wall around the Arena footprint, and soil cap at the Arena Green. The site was approved as closed by RWQCB in 1997. A deed

restriction was recorded by DTSC in May 2003.

Completed Area Name: PROJECT WIDE Completed Sub Area Name: Not reported

Completed Document Type: 5 Year Review Reports

Completed Date: 08/22/2013 Comments: Not reported

Completed Area Name: PROJECT WIDE Completed Sub Area Name: Not reported

Completed Document Type: Land Use Restriction Monitoring Report

Completed Date: 08/19/2014 Comments: Not reported

Completed Area Name: PROJECT WIDE Completed Sub Area Name: Not reported

Completed Document Type: 5 Year Review Reports

Completed Date: 08/17/2018
Comments: Not reported

Completed Area Name: PROJECT WIDE Completed Sub Area Name: Not reported

Distance

Elevation Site Database(s) EPA ID Number

SAN JOSE SPORTS ARENA (Continued)

S105954447

EDR ID Number

Completed Document Type: Technical Report
Completed Date: 12/22/2015
Comments: Not reported

Completed Area Name: PROJECT WIDE Completed Sub Area Name: Not reported

Completed Document Type: Land Use Restriction Monitoring Report

Completed Date: 06/13/2016 Comments: Not reported

Completed Area Name: PROJECT WIDE Completed Sub Area Name: Not reported

Completed Document Type: Land Use Restriction Monitoring Report

Completed Date: 06/15/2017

Comments: Joseph Lovewell performed an annual site inspection on behalf of the

City of San Jose on June 5, 2017 and submitted a report to DTSC documenting that there have been changes in land use since the last inspection and the property is in compliance with the restrictions

and requirements of the Land Use Covenant.

Completed Area Name: PROJECT WIDE Completed Sub Area Name: Not reported

Completed Document Type: Land Use Restriction Monitoring Report

Completed Date: 06/12/2019
Comments: Not reported

Completed Area Name: PROJECT WIDE Completed Sub Area Name: Not reported

Completed Document Type: Land Use Restriction Monitoring Report

Completed Date: 06/17/2020 Comments: Not reported

Completed Area Name: PROJECT WIDE
Completed Sub Area Name: Not reported
Completed Document Type: Other Report
Completed Date: 06/15/2017
Comments: Not reported

Completed Area Name: PROJECT WIDE Completed Sub Area Name: Not reported

Completed Document Type: Soils Management Plan

Completed Date: 02/26/2018
Comments: Not reported

Completed Area Name: PROJECT WIDE
Completed Sub Area Name: Not reported
Completed Document Type: Other Report
Completed Date: 10/20/2019
Comments: Not reported

Completed Area Name: PROJECT WIDE Completed Sub Area Name: Not reported

Completed Document Type: Land Use Restriction - Site Inspection/Visit

Completed Date: 05/30/2012

Comments: DTSC conducted its annual site visit to check the condition of the

cap over contaminated soil and to verify compliance with the restrictions and requirements of the Land Use Covenant. During the

Map ID MAP FINDINGS Direction

Distance Elevation

Site **EPA ID Number** Database(s)

SAN JOSE SPORTS ARENA (Continued)

Completed Sub Area Name:

S105954447

EDR ID Number

inspection, numerous cracks were observed in the Hewlett Packard Pavilion parking lot. The cap consists of two feet of fill and clay and is overlaid with asphalt for use as a parking lot. The observed cracks appeared to only be in the asphalt, and the cap appears to remain protective of human health. There was no evidence of any activities prohibited by the Land Use Covenant.

Completed Area Name: PROJECT WIDE

Not reported Completed Document Type: Land Use Restriction - Site Inspection/Visit

Completed Date: 05/15/2008 Comments: Not reported

Completed Area Name: PROJECT WIDE Completed Sub Area Name: Not reported

Completed Document Type: Land Use Restriction - Site Inspection/Visit

Completed Date: 07/16/2009

Comments: Upon inspection, soil covered, concrete and asphalt surfaces appeared

> to be in good condition. There was no evidence of any activities prohibited by the Deed Restriction. No major cracks were observed on

the concrete surfaces just minor cracks.

PROJECT WIDE Completed Area Name: Completed Sub Area Name: Not reported

Completed Document Type: Land Use Restriction - Site Inspection/Visit

Completed Date: 09/30/2010

Comments: The Site is the location of a sports arena, adjacent park, and

parking lot. Upon inspection, soil covered, concrete and asphalt surfaces appeared to be in good condition. There was no evidence of any activities prohibited by the Deed Restriction. No major cracks were observed on the concrete surfaces, just minor cracks.

Completed Area Name: PROJECT WIDE Completed Sub Area Name: Not reported

Land Use Restriction - Site Inspection/Visit Completed Document Type:

Completed Date: 06/06/2011 Comments: Not reported

Future Area Name: Not reported Future Sub Area Name: Not reported Not reported Future Document Type: Future Due Date: Not reported Schedule Area Name: Not reported Schedule Sub Area Name: Not reported Schedule Document Type: Not reported Schedule Due Date: Not reported Schedule Revised Date: Not reported

ENVIROSTOR:

Name: SAN JOSE SPORTS ARENA 525 WEST SANTA CLARA STREET Address:

City,State,Zip: SAN JOSE, CA 95110

Facility ID: 43730007

Status: Certified O&M - Land Use Restrictions Only

Status Date: 06/20/1997 Site Code: 200154 Site Type: State Response

Direction Distance

Elevation Site Database(s) EPA ID Number

SAN JOSE SPORTS ARENA (Continued)

S105954447

EDR ID Number

Site Type Detailed: State Response or NPL

Acres: 22 NPL: NO

Regulatory Agencies: SMBRP, RWQCB 2 - San Francisco Bay

Lead Agency: SMBRP
Program Manager: Claude Jemison
Supervisor: Cheryl Prowell
Division Branch: Cleanup Berkeley

Assembly: 27 Senate: 15

Special Program: Not reported

Restricted Use: YES

Site Mgmt Req: REM, DAY, HOS, EX, GW, OIL, NOWN, NDAM, NDEV, NSUB, HS, SCH, FOOD,

COV, RES

Funding: Responsible Party

Latitude: 37.33417 Longitude: -121.9031

APN: 259-28-031, 259-28-041, 259-28-043, 259-28-044, 259-28-060,

259-28031, 259-37-004, 259-37-043, 259-37-044, 259-37-058,

259-37-059, 259-37-060, 77-630-032

Past Use: MANUFACTURED GAS PLANT, VEHICLE MAINTENANCE

Potential COC: Benzene Lead Polynuclear aromatic hydrocarbons (PAHs TPH-diesel

TPH-gas TPH-MOTOR OIL Ethylbenzene Toluene Xylenes

Confirmed COC: Toluene Polynuclear aromatic hydrocarbons (PAHs TPH-diesel TPH-gas

Ethylbenzene Benzene Lead TPH-MOTOR OIL Xylenes

Potential Description: OTH, SOIL

Alias Name: ARENA GREEN
Alias Type: Alternate Name
Alias Name: Compaq Stadium
Alias Type: Alternate Name
Alias Name: HP Pavillion
Alias Type: Alternate Name

Alias Name: PACIFIC GAS & ELECTRIC, SAN JOSE STADIUM

Alias Type: Alternate Name
Alias Name: PG&E - SAN JOSE #1
Alias Type: Alternate Name

Alias Name: PG&E SAN JOSE MUNICIPAL STADIUM

259-37-058

Alias Type: Alternate Name Alias Name: 259-28-031 Alias Type: APN Alias Name: 259-28-041 Alias Type: APN Alias Name: 259-28-043 Alias Type: APN Alias Name: 259-28-044 Alias Type: APN Alias Name: 259-28-060 Alias Type: APN Alias Name: 259-28031 Alias Type: APN Alias Name: 259-37-004 Alias Type: APN Alias Name: 259-37-043 Alias Type: APN Alias Name: 259-37-044 Alias Type: APN

Alias Name:

Direction Distance

Elevation Site Database(s) EPA ID Number

SAN JOSE SPORTS ARENA (Continued)

S105954447

EDR ID Number

 Alias Type:
 APN

 Alias Name:
 259-37-059

 Alias Type:
 APN

 Alias Name:
 259-37-060

 Alias Type:
 APN

 Alias Name:
 77-630-032

 Alias Type:
 APN

Alias Name: CAD981415904

Alias Type: EPA Identification Number

Alias Name: 110033609888 Alias Type: EPA (FRS #) Alias Name: 200154

Alias Type: Project Code (Site Code)

Alias Name: 43730007

Alias Type: Envirostor ID Number

Completed Info:

Completed Area Name: PROJECT WIDE
Completed Sub Area Name: Not reported
Completed Document Type: Correspondence
Completed Date: 07/23/2014

Comments: A letter reminding the City of San Jose to perform annual inspection

of the san jose sport arena.

Completed Area Name: PROJECT WIDE Completed Sub Area Name: Not reported

Completed Document Type: Land Use Restriction - Site Inspection/Visit

Completed Date: 07/15/2015 Comments: Not reported

Completed Area Name: PROJECT WIDE
Completed Sub Area Name: Not reported
Completed Document Type: Correspondence
Completed Date: 04/28/2015

Comments: The City of San Jose notified DTSC in an email of its plans to repair

asphalt at the site, which is currently the location of the San Jose Arena (SAP Center). An attachment was included with the email shown

the locations where the asphalt repairs would be done.

Completed Area Name: PROJECT WIDE
Completed Sub Area Name: Not reported
Completed Document Type: Correspondence
Completed Date: 10/02/2017
Comments: Not reported

Completed Area Name: PROJECT WIDE
Completed Sub Area Name: Not reported
Completed Document Type: Correspondence
Completed Date: 05/24/2018
Comments: Not reported

Completed Area Name: PROJECT WIDE
Completed Sub Area Name: Not reported
Completed Document Type: Correspondence
Completed Date: 07/06/2018

Comments: This email is an update from the City of San Jose about a Terradex

alert for an excavation to repair a leak near a fire hydrant. Excavation is in the street and the activity does not require a Soil Map ID MAP FINDINGS Direction

Distance Elevation

Site **EPA ID Number** Database(s)

SAN JOSE SPORTS ARENA (Continued)

S105954447

EDR ID Number

Management Plan.

PROJECT WIDE Completed Area Name: Completed Sub Area Name: Not reported Completed Document Type: Correspondence Completed Date: 01/30/2020

Comments: Notification of excavation in cap area.

PROJECT WIDE Completed Area Name: Completed Sub Area Name: Not reported Completed Document Type: Correspondence Completed Date: 01/24/2019 Comments: Not reported

Completed Area Name: PROJECT WIDE Completed Sub Area Name: Not reported

5 Year Review Reports Completed Document Type:

Completed Date: 05/02/2008

Comments: The remedy (cap) continues to be protective of public health, safety and the aenvironment. the next 5 year review is due March 2013.

Completed Area Name: **PROJECT WIDE** Completed Sub Area Name: Not reported

Completed Document Type: Preliminary Endangerment Assessment Report

Completed Date: 06/20/1991

Comments: Report of Completion of Interim Remedial Measure/Removal Action

(IRM/RA). Polynuclear aromatic hydrocarbons (PAHs) contaminated soil (23,000 cubic yards(CY)) resulting from a former PG&E gas

manufacturing site was excavated and encapsulated into the nearby parking lots. Gasoline contaminated soil (17,000 CY) was also excavated and stockpiled nearby for vapor extraction treatment. The

excavated area was backfilled with clean fill.

Completed Area Name: PROJECT WIDE Completed Sub Area Name: Not reported

Completed Document Type: Removal Action Completion Report

Completed Date: 06/28/1991

Comments: Completion of Phase I Construction Documentation Report. Required a

> deed restriction to be filed. PNA contaminated soil from a former PG&E site was excavated and encapsulated into a nearby parking lot. Gasoline contaminated soil was also excavated and stockpiled on a nearby lot for vapor extraction treatment. The excavated areas were

backfilled with clean soil. The volume of excavation for PNA

contaminated soil was approximately 23,000 cubic yards. The volume of excavation for gasoline contaminated soil was approximately 17,000 cubic yards. Groundwater treatment was performed under San Francisco RWQCB's requirements. Current files at the RWQCB list the site closed

on 06/20/97.

PROJECT WIDE Completed Area Name: Completed Sub Area Name: Not reported

Completed Document Type: Land Use Restriction - Site Inspection/Visit

Completed Date: 05/01/2006 Comments: Not reported

PROJECT WIDE Completed Area Name: Completed Sub Area Name: Not reported

MAP FINDINGS Map ID Direction

Distance

EDR ID Number Elevation Site **EPA ID Number** Database(s)

SAN JOSE SPORTS ARENA (Continued)

S105954447

Completed Document Type: Land Use Restriction

Completed Date: 05/23/2003

Comments: A Deed Restriction limiting future use of property including the

material encapsulation areas which requires no disturbance of the encapsulated areas and the slurry wall. If the areas are disturbed, DTSC is to be notified, a health and safety plan prepared, the material from the encapsulation area will be handled properly, and

repairs to the area will be done as quickly as possible.

Completed Area Name: PROJECT WIDE Completed Sub Area Name: Not reported

Completed Document Type: Land Use Restriction - Site Inspection/Visit

Completed Date: 04/27/2007

Comments: No problems noted during inspection.

Completed Area Name: PROJECT WIDE Not reported Completed Sub Area Name:

Completed Document Type: Soils Management Plan

Completed Date: 07/21/2006

Comments: Comments on the report were: a soil management plan is required;

> asphalt removal, if needed and liquifaction issues for the SE corner will need to be addressed, and any other project ("Ball Park") that might involve a parking structure to be added to the parking lot at

the HP pavilion.

PROJECT WIDE Completed Area Name: Completed Sub Area Name: Not reported Completed Document Type: Other Report Completed Date: 06/27/2003

Site Screening completed which recommended No Further Action. The Comments:

> soil remediation was completed in 1992 by a paved parking lot system, slurry wall around the Arena footprint, and soil cap at the Arena Green. The site was approved as closed by RWQCB in 1997. A deed

restriction was recorded by DTSC in May 2003.

PROJECT WIDE Completed Area Name: Completed Sub Area Name: Not reported

Completed Document Type: 5 Year Review Reports

Completed Date: 08/22/2013 Comments: Not reported

PROJECT WIDE Completed Area Name: Completed Sub Area Name: Not reported

Land Use Restriction Monitoring Report Completed Document Type:

Completed Date: 08/19/2014 Comments: Not reported

PROJECT WIDE Completed Area Name: Completed Sub Area Name: Not reported

5 Year Review Reports Completed Document Type:

Completed Date: 08/17/2018 Comments: Not reported

Completed Area Name: PROJECT WIDE Completed Sub Area Name: Not reported **Technical Report** Completed Document Type: Completed Date: 12/22/2015

Distance

Elevation Site Database(s) EPA ID Number

SAN JOSE SPORTS ARENA (Continued)

S105954447

EDR ID Number

Comments: Not reported

Completed Area Name: PROJECT WIDE Completed Sub Area Name: Not reported

Completed Document Type: Land Use Restriction Monitoring Report

Completed Date: 06/13/2016
Comments: Not reported

Completed Area Name: PROJECT WIDE Completed Sub Area Name: Not reported

Completed Document Type: Land Use Restriction Monitoring Report

Completed Date: 06/15/2017

Comments: Joseph Lovewell performed an annual site inspection on behalf of the

City of San Jose on June 5, 2017 and submitted a report to DTSC documenting that there have been changes in land use since the last inspection and the property is in compliance with the restrictions

and requirements of the Land Use Covenant.

Completed Area Name: PROJECT WIDE Completed Sub Area Name: Not reported

Completed Document Type: Land Use Restriction Monitoring Report

Completed Date: 06/12/2019
Comments: Not reported

Completed Area Name: PROJECT WIDE Completed Sub Area Name: Not reported

Completed Document Type: Land Use Restriction Monitoring Report

Completed Date: 06/17/2020 Comments: Not reported

Completed Area Name: PROJECT WIDE
Completed Sub Area Name: Not reported
Completed Document Type: Other Report
Completed Date: 06/15/2017
Comments: Not reported

Completed Area Name: PROJECT WIDE Completed Sub Area Name: Not reported

Completed Document Type: Soils Management Plan

Completed Date: 02/26/2018
Comments: Not reported

Completed Area Name: PROJECT WIDE
Completed Sub Area Name: Not reported
Completed Document Type: Other Report
Completed Date: 10/20/2019
Comments: Not reported

Completed Area Name: PROJECT WIDE Completed Sub Area Name: Not reported

Completed Document Type: Land Use Restriction - Site Inspection/Visit

Completed Date: 05/30/2012

Comments: DTSC conducted its annual site visit to check the condition of the

cap over contaminated soil and to verify compliance with the restrictions and requirements of the Land Use Covenant. During the inspection, numerous cracks were observed in the Hewlett Packard Pavilion parking lot. The cap consists of two feet of fill and clay

Direction Distance

Elevation Site Database(s) EPA ID Number

SAN JOSE SPORTS ARENA (Continued)

S105954447

EDR ID Number

and is overlaid with asphalt for use as a parking lot. The observed cracks appeared to only be in the asphalt, and the cap appears to remain protective of human health. There was no evidence of any activities prohibited by the Land Use Covenant.

Completed Area Name: PROJECT WIDE Completed Sub Area Name: Not reported

Completed Document Type: Land Use Restriction - Site Inspection/Visit

Completed Date: 05/15/2008
Comments: Not reported

Completed Area Name: PROJECT WIDE Completed Sub Area Name: Not reported

Completed Document Type: Land Use Restriction - Site Inspection/Visit

Completed Date: 07/16/2009

Comments: Upon inspection, soil covered, concrete and asphalt surfaces appeared

to be in good condition. There was no evidence of any activities prohibited by the Deed Restriction. No major cracks were observed on

the concrete surfaces just minor cracks.

Completed Area Name: PROJECT WIDE Completed Sub Area Name: Not reported

Completed Document Type: Land Use Restriction - Site Inspection/Visit

Completed Date: 09/30/2010

Comments: The Site is the location of a sports arena, adjacent park, and

parking lot. Upon inspection, soil covered, concrete and asphalt surfaces appeared to be in good condition. There was no evidence of any activities prohibited by the Deed Restriction. No major cracks were observed on the concrete surfaces, just minor cracks.

Completed Area Name: PROJECT WIDE Completed Sub Area Name: Not reported

Completed Document Type: Land Use Restriction - Site Inspection/Visit

Completed Date: 06/06/2011
Comments: Not reported

Future Area Name: Not reported Future Sub Area Name: Not reported Future Document Type: Not reported Future Due Date: Not reported Schedule Area Name: Not reported Not reported Schedule Sub Area Name: Schedule Document Type: Not reported Schedule Due Date: Not reported Schedule Revised Date: Not reported

Calsite:

Name: SAN JOSE SPORTS ARENA Address: 525 WEST SANTA CLARA STREET

City: SAN JOSE
Region: BERKELEY
Facility ID: 43730007
Facility Type: RP

Type: RESPONSIBLE PARTY

Branch: NC

Branch Name: NORTH COAST File Name: Not reported

Direction Distance

Elevation Site Database(s) EPA ID Number

SAN JOSE SPORTS ARENA (Continued)

S105954447

EDR ID Number

State Senate District: 06201997

Status: CERTIFIED OPERATION AND MAINTENANCE, ALL PLANNED ACTIVITIES

IMPLEMENTED, REMEDIATION CONTINUES CERTIFIED / OPERATION & MAINTENANCE

Status Name: CERTIFIED / OPERATION & MAINTENANCE
Lead Agency: REGIONAL WATER QUALITY CONTROL BOARD

NPL: Not reported

SIC Code: 73

SIC Name: BUSINESS SERVICES

Access: Controlled Cortese: Not reported

Hazardous Ranking Score:

Date Site Hazard Ranked:

Groundwater Contamination:

Staff Member Responsible for Site:

Supervisor Responsible for Site:

Not reported

KHILF

Not reported

Region Water Control Board: SF

Region Water Control Board Name: SAN FRANCISCO BAY

Lat/Long Direction: Not reported Lat/Long (dms): 0 0 0 / 0 0 0 0 Lat/long Method: Not reported Lat/Long Description: Not reported

State Assembly District Code: 23
State Senate District Code: 13
Facility ID: 43730007
Activity: RA

Activity Name: REMOVAL ACTION

AWP Code: SOIL Proposed Budget: 0

AWP Completion Date: Not reported Revised Due Date: Not reported Comments Date: 06201991

Est Person-Yrs to complete: 0

Estimated Size: Not reported Request to Delete Activity: Not reported Activity Status: COM

Definition of Status: CERTIFIED / OPERATION & MAINTENANCE

Liquids Removed (Gals): 30000 Liquids Treated (Gals): 0

Action Included Capping: Not reported Well Decommissioned: Not reported Action Included Fencing: Not reported

Removal Action Certification: N

Activity Comments: PNA AND GASOLINE CONTAMINATED SOIL EXCAVATED.

 For Commercial Reuse:
 0

 For Industrial Reuse:
 0

 For Residential Reuse:
 0

 Unknown Type:
 0

 Facility ID:
 43730007

 Activity:
 PEA

Activity Name: PRELIMINARY ENDANGERMENT ASSESSMENT

AWP Code: Not reported

Proposed Budget: 0

AWP Completion Date: Not reported Revised Due Date: Not reported Comments Date: 06201991

Est Person-Yrs to complete: 0

Estimated Size: Not reported

MAP FINDINGS Map ID

Direction Distance Elevation

Site Database(s) **EPA ID Number**

SAN JOSE SPORTS ARENA (Continued)

S105954447

EDR ID Number

Request to Delete Activity: Not reported

COM Activity Status:

Definition of Status: CERTIFIED / OPERATION & MAINTENANCE

Liquids Removed (Gals): Liquids Treated (Gals): 0

Action Included Capping: Not reported Not reported Well Decommissioned: Action Included Fencing: Not reported Removal Action Certification: Not reported **Activity Comments:** Not reported

For Commercial Reuse: 0 For Industrial Reuse: 0 0 For Residential Reuse: Unknown Type: 0

Facility ID: 43730007 Activity: DEED

DEED RESTRICTIONS Activity Name:

AWP Code: Not reported

Proposed Budget:

AWP Completion Date: Not reported Revised Due Date: Not reported 05232003 Comments Date: Est Person-Yrs to complete:

Estimated Size: Not reported Request to Delete Activity: Not reported

COM Activity Status:

Definition of Status: **CERTIFIED / OPERATION & MAINTENANCE**

Liquids Removed (Gals): Liquids Treated (Gals): 0

Action Included Capping: Not reported Well Decommissioned: Not reported Action Included Fencing: Not reported Removal Action Certification: Not reported **Activity Comments:** Not reported

For Commercial Reuse: For Industrial Reuse: 0 For Residential Reuse: 0 Unknown Type: 0 43730007 Facility ID:

Activity: 5YEAR

FIVE-YEAR REVIEW REQUIRED BY CERCLA Activity Name:

AWP Code: Not reported

Proposed Budget: 0

05312008 AWP Completion Date: Revised Due Date: Not reported Comments Date: Not reported

Est Person-Yrs to complete:

Estimated Size: Not reported Request to Delete Activity: Not reported

Activity Status: COM

CERTIFIED / OPERATION & MAINTENANCE Definition of Status:

Liquids Removed (Gals): Liquids Treated (Gals):

Action Included Capping: Not reported Well Decommissioned: Not reported Action Included Fencing: Not reported Removal Action Certification: Not reported Map ID MAP FINDINGS
Direction

Distance

Elevation Site Database(s) EPA ID Number

SAN JOSE SPORTS ARENA (Continued)

S105954447

EDR ID Number

Activity Comments: Not reported

For Commercial Reuse: 0
For Industrial Reuse: 0
For Residential Reuse: 0
Unknown Type: 0

Alternate Address: W. SANTA CLARA & N. AUTUMN ST

Alternate City, St, Zip: SAN JOSE, CA 95110

Alternate Address: BETWEEN SP RR AND NORTH AUTUMN

Alternate City, St, Zip: SAN JOSE, CA 95110

Alternate Address: NORTH OF WEST SANTA CLARA STREET

Alternate City,St,Zip: SAN JOSE, CA 95110

Alternate Address: WEST, JOHN & MONTGOMERY STREET

Alternate City, St, Zip: Not reported

Alternate Address: 525 WEST SANTA CLARA STREET

Alternate City, St, Zip: SAN JOSE, CA 95110

Background Info: The current address on the building is 525 West Santa Clara

Street. The site is bounded by Autumn Street to the east; West Santa Clara Street to the south; Julian Street, Montgomery Street, and St. John Street to the north; and the Southern Pacific Railroad tracks to the west. In May 1987, a site screening identified contaminants in the soil as polycyclic aromatic hydrocarbons (PAH's) from a former Pacific Gas & Electric (PG&E) site with concentrations ranging from non-detect to above 3,000 ppm in localized areas. EPA completed screening site inspection in 1989. The City of San Jose Redevelopment Agency (SJRA) acquired 22 parcels in a former industrial area in downtown San Jose that had a former Pacific Gas & Electric (PG&E) coal gasification plant, various automobile repair and service businesses, underground storage tanks, oil/water

clarifers, and drums.

Comments Date: 05041987

Comments: Site Screening Done: Contaminants - PNA's (2-180 ppm),

Comments Date: 05041987

Comments: PB (160-1400 ppm), AS (14-29 ppm), HG (less than 0.10-2.5 ppm)

Comments Date: 05041987

Comments: & CN (less than 1.0 ppm).

Comments Date: 05232003

Comments: A Deed Restriction limiting future use of property including the

Comments Date: 05232003

Comments: material encapsulation areas was filed in May 2003 which

Comments Date: 05232003

Comments: requires no disturbance of the encapsulated areas and the slurry

Comments Date: 05232003

Comments: wall. If the areas are disturbed, DTSC is to be notified, a

Comments Date: 05232003

Comments: health and safety plan prepared, the material from the

Comments Date: 05232003

Comments: encapsulation area will be handled properly, and repairs to the

Comments Date: 05232003

Comments: area will be done as quickly as possible.

Comments Date: 06201991

Comments: PEA COMPLETED: DHS approval of site workplan and Health & Safety

Comments Date: 06201991

Comments: plan. RP excavated PNA and gasoline contaminated soil and

Comments Date: 06201991

Comments: backfilled with clean fill. GW treatment will be performed

Comments Date: 06201991

Direction Distance

EDR ID Number Elevation Site **EPA ID Number** Database(s)

SAN JOSE SPORTS ARENA (Continued)

S105954447

later by RP under SF RWQCB's requirement. Groundwater treatment Comments:

Comments Date: 06201991

was performed under San Francisco RWQCB's requirements. Current Comments:

Comments Date: 06201991

Comments: files at the RWQCB list the site closed on 06/20/97.

Comments Date: 09061989

Comments: Site Screening Done: EPA completed Screening Site Inspection

09061989 Comments Date:

Comments: (SSI) and recommends Listing Site Inspection (LSI).

Comments Date: 12201990

RA Soil: PNA contaminated soil from a former PG&E site was Comments:

12201990 Comments Date:

Comments: excavated and encapsulated into a nearby parking lot.

12201990 Comments Date:

Comments: Gasoline contaminated soil was also excavated and stockpiled

Comments Date: 12201990

on a nearby lot for vapor extraction treatment. The Comments:

Comments Date: 12201990

Comments: excavated areas were backfilled with clean soil. The

Comments Date: 12201990

volume of excavation for PNA contaminated soil was Comments:

Comments Date: 12201990

approximately 3,000 cubic yards. The volume of excavation Comments:

Comments Date:

Comments: for gasoline contaminated soil was approximately 17,000

12201990 Comments Date: Comments: cubic yards.

ID Name: **EPA IDENTIFICATION NUMBER**

ID Value: CAD981415904

SAN JOSE SPORTS ARENA Alternate Name:

PG&E SAN JOSE MUNICIPAL STADIUM Alternate Name:

Alternate Name: PACIFIC GAS & ELECTRIC, SAN JOSE STADIUM

Alternate Name: PG&E - SAN JOSE #1 Alternate Name: ARENA GREEN Not reported Alternate Name: Special Programs Code: Not reported Special Programs Name: Not reported

DEED:

SAN JOSE SPORTS ARENA Name: Address: 525 WEST SANTA CLARA STREET

City, State, Zip: SAN JOSE, CA 95110

Envirostor ID: 43730007 Area: PROJECT WIDE Sub Area: Not reported Site Type: STATE RESPONSE

Status: CERTIFIED O&M - LAND USE RESTRICTIONS ONLY

Agency: Not reported Covenant Uploaded: Not reported Deed Date(s): Not reported

File Name: **Envirostor Land Use Restrictions**

Direction Distance

EDR ID Number Elevation Site Database(s) **EPA ID Number**

AG161 **DR. EU BUILDING** CPS-SLIC S103881542 **CERS** N/A

ESE 35 & 43 SANTA CLARA ST E **SAN JOSE, CA 95113** 1/4-1/2

0.431 mi.

2277 ft. Site 1 of 2 in cluster AG

Relative: SLIC REG 2: Higher Region:

Facility ID: SLT2O287178 Actual: Facility Status: Leak being confirmed 88 ft.

Date Closed: Not reported Local Case #: Not reported How Discovered: Not reported Leak Cause: Not reported Leak Source: Not reported Date Confirmed: Not reported

Date Prelim Site Assmnt Workplan Submitted: Not reported Date Preliminary Site Assessment Began: Not reported Date Pollution Characterization Began: Not reported Date Remediation Plan Submitted: Not reported Date Remedial Action Underway: Not reported Date Post Remedial Action Monitoring Began: Not reported

CERS:

Name: DR. EU BUILDING

35 & 43 SANTA CLARA ST E Address:

City,State,Zip: SAN JOSE, CA 95113 Site ID: 242796

CERS ID: SLT2O287178 CERS Description: Cleanup Program Site

Affiliation:

Affiliation Type Desc: Regional Board Caseworker

Entity Name: MADJID DELKASH - SAN FRANCISCO BAY RWQCB (REGION 2)

Entity Title: Not reported

Affiliation Address: 1515 CLAY ST SUITE 1400

OAKLAND Affiliation City: Affiliation State: CA

Affiliation Country: Not reported Affiliation Zip: Not reported Affiliation Phone: Not reported

2

AC162 SAN JOSE ARENA GEISLER PARCEL LUST S103473075 SSW **80 MONTGOMERY ST N** Cortese N/A

1/4-1/2 0.432 mi.

2281 ft. Site 2 of 3 in cluster AC

LUST REG 2: Relative: Higher Region:

Facility Id: 43-2158 Actual: Facility Status: Case Closed 87 ft.

SAN JOSE, CA 95113

Case Number: 07S1E07Q14 How Discovered: Tank Closure UNK Leak Cause: Leak Source: UNK

Date Leak Confirmed: Not reported Oversight Program: LUST

Prelim. Site Assesment Wokplan Submitted: Not reported

TC6316349.2s Page 407

CERS

Direction Distance

Elevation Site Database(s) EPA ID Number

SAN JOSE ARENA GEISLER PARCEL (Continued)

S103473075

EDR ID Number

Preliminary Site Assesment Began:

Pollution Characterization Began:

Pollution Remediation Plan Submitted:

Date Remediation Action Underway:

Not reported

LUST:

Name: SAN JOSE ARENA GEISLER PARCEL

Address: 80 MONTGOMERY ST N City,State,Zip: SAN JOSE, CA 95113

Lead Agency: SAN FRANCISCO BAY RWQCB (REGION 2)

Case Type: LUST Cleanup Site

Geo Track: http://geotracker.waterboards.ca.gov/profile_report.asp?global_id=T0608501982

Global Id: T0608501982 Latitude: 37.3319488 Longitude: -121.9012454

Status: Completed - Case Closed

 Status Date:
 04/09/1997

 Case Worker:
 UUU

 RB Case Number:
 43-2158

Local Agency: SANTA CLARA COUNTY LOP

File Location:

Local Case Number:

Potential Media Affect:

Potential Contaminants of Concern:

Site History:

Not reported

Not reported

LUST:

Global Id: T0608501982

Contact Type: Regional Board Caseworker
Contact Name: Regional Water Board

Organization Name: SAN FRANCISCO BAY RWQCB (REGION 2)

Address: 1515 CLAY ST SUITE 1400

City: OAKLAND
Email: Not reported
Phone Number: Not reported

Global Id: T0608501982

Contact Type: Local Agency Caseworker
Contact Name: UST CASE WORKER
Organization Name: SANTA CLARA COUNTY LOP
Address: 1555 Berger Drive, Suite 300

City: SAN JOSE
Email: Not reported
Phone Number: 4089183400

LUST:

 Global Id:
 T0608501982

 Action Type:
 Other

 Date:
 04/10/1997

 Action:
 Leak Reported

Global Id: T0608501982
Action Type: ENFORCEMENT
Date: 04/09/1997

Action: Closure/No Further Action Letter

Direction Distance

Elevation Site Database(s) EPA ID Number

SAN JOSE ARENA GEISLER PARCEL (Continued)

S103473075

EDR ID Number

 Global Id:
 T0608501982

 Action Type:
 RESPONSE

 Date:
 01/01/1989

Action: Other Report / Document

 Global Id:
 T0608501982

 Action Type:
 RESPONSE

 Date:
 01/01/1989

Action: Other Report / Document

 Global Id:
 T0608501982

 Action Type:
 Other

 Date:
 04/10/1997

 Action:
 Leak Discovery

 Global Id:
 T0608501982

 Action Type:
 Other

 Date:
 04/10/1997

 Action:
 Leak Stopped

LUST:

Global Id: T0608501982

Status: Completed - Case Closed

Status Date: 04/09/1997

Global Id: T0608501982

Status: Open - Case Begin Date

Status Date: 04/09/1997

CORTESE:

Name: SAN JOSE ARENA GEISLER PARCEL

Address: 80 MONTGOMERY ST N City,State,Zip: SAN JOSE, CA 95113

Region: CORTESE
Envirostor Id: Not reported
Global ID: T0608501982

Site/Facility Type: LUST CLEANUP SITE

Cleanup Status: COMPLETED - CASE CLOSED

Status Date: Not reported Site Code: Not reported Latitude: Not reported Not reported Longitude: Owner: Not reported Enf Type: Not reported Swat R: Not reported Flag: active Order No: Not reported Not reported Waste Discharge System No:

Waste Discharge System No:

Effective Date:

Region 2:

WID Id:

Solid Waste Id No:

Waste Management Uit Name:

Not reported
Not reported
Not reported
Not reported
Not reported
Not reported
Active Open

MAP FINDINGS Map ID

Direction Distance

EDR ID Number Elevation Site Database(s) **EPA ID Number**

SAN JOSE ARENA GEISLER PARCEL (Continued)

S103473075

CERS:

SAN JOSE ARENA GEISLER PARCEL Name:

Address: 80 MONTGOMERY ST N City,State,Zip: SAN JOSE, CA 95113

Site ID: 217410 T0608501982 CERS ID:

CERS Description: Leaking Underground Storage Tank Cleanup Site

Affiliation:

Affiliation Type Desc: Local Agency Caseworker

UST CASE WORKER - SANTA CLARA COUNTY LOP **Entity Name:**

Entity Title: Not reported

Affiliation Address: 1555 Berger Drive, Suite 300

Affiliation City: SAN JOSE Affiliation State:

Affiliation Country: Not reported Affiliation Zip: Not reported 4089183400 Affiliation Phone:

Affiliation Type Desc: Regional Board Caseworker

Entity Name: Regional Water Board - SAN FRANCISCO BAY RWQCB (REGION 2)

Entity Title: Not reported

Affiliation Address: 1515 CLAY ST SUITE 1400

Affiliation City: OAKLAND Affiliation State: CA

Affiliation Country: Not reported Affiliation Zip: Not reported Affiliation Phone: Not reported

AG163 **BASSLER-HAYNES BUILDING**

CPS-SLIC S125952647 **ESE** 35 AND 43 EAST SANTA CLARA STREET N/A

1/4-1/2 **SAN JOSE, CA 95113**

0.436 mi.

2304 ft. Site 2 of 2 in cluster AG

Relative: CPS-SLIC: Higher **BASSLER-HAYNES BUILDING** Name:

35 AND 43 EAST SANTA CLARA STREET Address: Actual:

SAN JOSE, CA 95113 City,State,Zip: 88 ft.

Region: STATE

Facility Status: Open - Site Assessment

Status Date: 03/08/2001 Global Id: SLT2O287178

SAN FRANCISCO BAY RWQCB (REGION 2) Lead Agency:

Lead Agency Case Number: Not reported 37.3367598346785 Latitude: Longitude: -121.889898777008 Cleanup Program Site Case Type:

Case Worker: MD Local Agency: Not reported RB Case Number: 43S0564 Regional Board File Location:

Potential Media Affected: Other Groundwater (uses other than drinking water)

Potential Contaminants of Concern: * Chlorinated Solvents - PCE

This site is an historical building in downtown San Jose. It was Site History:

> formerly a hotel that had a dry cleaning facility in the basement. There has been a release of tetrachloroethene (PCE), a solvent used

Direction Distance

Distance Elevation Site EDR ID Number

Database(s) EPA ID Number

BASSLER-HAYNES BUILDING (Continued)

S125952647

N/A

in dry cleaning, to soil and groundwater. Soil and groundwater investigation is underway and a remedial action plan is required.

Click here to access the California GeoTracker records for this facility:

AC164 GARDEN CITY GAS WORKS EDR MGP 1008407764

SSW W. ST JOHN AND MONTGOMERY STREETS

1/4-1/2 SAN JOSE, CA 95110

0.442 mi.

2334 ft. Site 3 of 3 in cluster AC

Relative: Manufactured Gas Plants:

Higher Alternate Name: PACIFIC GAS AND ELECTRIC CO. No additional information available

Actual: 89 ft.

AB165 SCV PARAMEDICS/SAN JOSE AMBULA LUST S103881000

SSW 58 N AUTUMN ST HIST LUST N/A

1/4-1/2 SAN JOSE, CA

0.448 mi.

2366 ft. Site 2 of 2 in cluster AB
Relative: LUST SANTA CLARA:

Higher Name: SCV PARAMEDICS/SAN JOSE AMBULA

Actual: Address: 58 N AUTUMN ST 87 ft. City,State,Zip: SAN JOSE, CA

 Region:
 SANTA CLARA

 SCVWD ID:
 07S1E07Q02F

 Date Closed:
 04/09/1997

 EDR Link ID:
 07S1E07Q02F

HIST LUST SANTA CLARA:

Name: SCV Paramedics/San Jose Ambula

Address: 58 N Autumn St City: San Jose Region: SANTA CLARA

Region Code: 2

SCVWD ID: 07S1E07Q02 Oversite Agency: SFRWQCB

Date Listed: 1989-01-01 00:00:00 Closed Date: 1997-04-09 00:00:00

AH166 GREYHOUND LINES, INC. LUST S105033276

SE 70 ALMADEN AVE HIST LUST N/A

1/4-1/2 SAN JOSE, CA 95113 SWEEPS UST

0.451 mi. Cortese

2381 ft. Site 1 of 5 in cluster AH CERS

Relative: LUST REG 2: Higher Region: 2

Actual: Facility Id: Not reported 91 ft. Facility Status: Case Closed

Case Number: 07S1E08N02f
How Discovered: Not reported

Direction Distance

Elevation Site Database(s) EPA ID Number

GREYHOUND LINES, INC. (Continued)

S105033276

EDR ID Number

Leak Cause: Not reported
Leak Source: Not reported
Date Leak Confirmed: Not reported
Oversight Program: LUST

Prelim. Site Assesment Wokplan Submitted:
Preliminary Site Assesment Began:
Pollution Characterization Began:
Pollution Remediation Plan Submitted:
Date Remediation Action Underway:
Not reported
Not reported
Not reported
Not reported
Date Post Remedial Action Monitoring Began:
Not reported

HIST LUST SANTA CLARA:

Name: Greyhound Lines, Inc.
Address: 70 Almaden Ave
City: San Jose
Region: SANTA CLARA

Region Code: 2

SCVWD ID: 07S1E08N02 Oversite Agency: SCVWD

Date Listed: 1991-05-29 00:00:00 Closed Date: 1992-01-21 00:00:00

SWEEPS UST:

Name: GREYHOUND LINES WEST

70 ALMADEN AVE Address: SAN JOSE City: Status: Not reported Comp Number: 401146 Number: Not reported Board Of Equalization: Not reported Referral Date: Not reported Action Date: Not reported Created Date: Not reported Not reported Owner Tank Id:

SWRCB Tank Id: 43-060-401146-000001

Tank Status: Not reported
Capacity: 15000
Active Date: Not reported
Tank Use: M.V. FUEL
STG: PRODUCT
Content: DIESEL
Number Of Tanks: 1

CORTESE:

Name: GREYHOUND LINES, INC.
Address: 70 ALMADEN AVE
City,State,Zip: SAN JOSE, CA 95113

Region: CORTESE
Envirostor Id: Not reported
Global ID: T0608584244

Site/Facility Type: LUST CLEANUP SITE
Cleanup Status: COMPLETED - CASE CLOSED

Status Date: Not reported
Site Code: Not reported
Latitude: Not reported

Longitude: Not reported

MAP FINDINGS Map ID

Direction Distance

EDR ID Number Elevation Site Database(s) **EPA ID Number**

GREYHOUND LINES, INC. (Continued)

S105033276

Owner: Not reported Not reported Enf Type: Swat R: Not reported Flag: active Order No: Not reported Waste Discharge System No: Not reported Effective Date: Not reported Not reported Region 2: WID Id: Not reported Solid Waste Id No: Not reported Waste Management Uit Name: Not reported File Name: Active Open

CERS:

GREYHOUND LINES, INC. Name: Address: 70 ALMADEN AVE SAN JOSE, CA 95113 City,State,Zip:

Site ID: 216858 CERS ID: T0608584244

CERS Description: Leaking Underground Storage Tank Cleanup Site

Affiliation:

Affiliation Type Desc: Local Agency Caseworker

UST CASE WORKER - SANTA CLARA COUNTY LOP Entity Name:

Entity Title: Not reported

Affiliation Address: 1555 Berger Drive, Suite 300

Affiliation City: SAN JOSE Affiliation State: CA Affiliation Country: Not reported Affiliation Zip: Not reported Affiliation Phone: 4089183400

Affiliation Type Desc: Regional Board Caseworker

Entity Name: Regional Water Board - SAN FRANCISCO BAY RWQCB (REGION 2)

Entity Title: Not reported

Affiliation Address: 1515 CLAY ST SUITE 1400

Affiliation City: OAKLAND Affiliation State: CA

Not reported Affiliation Country: Affiliation Zip: Not reported Affiliation Phone: Not reported

AH167 **GREYHOUND LINE INC** LUST U001602478 SE **70 ALMADEN HIST UST** N/A

1/4-1/2 0.451 mi.

2381 ft. Site 2 of 5 in cluster AH

SAN JOSE, CA 95113

Relative: LUST:

Higher Name: GREYHOUND LINES, INC. Address: 70 ALMADEN AVE Actual: City,State,Zip: SAN JOSE, CA 95113 91 ft. Lead Agency: SANTA CLARA COUNTY LOP

Case Type: **LUST Cleanup Site**

Geo Track: http://geotracker.waterboards.ca.gov/profile_report.asp?global_id=T0608584244

T0608584244 Global Id: Latitude: 37.333724

HIST CORTESE

Direction Distance

Elevation Site Database(s) EPA ID Number

GREYHOUND LINE INC (Continued)

U001602478

EDR ID Number

Longitude: -121.892053

Status: Completed - Case Closed

Status Date: 01/21/1992
Case Worker: UST
RB Case Number: Not reported

Local Agency: SANTA CLARA COUNTY LOP

File Location: Stored on Microfiche

Local Case Number: Not reported Potential Media Affect: Soil Potential Contaminants of Concern: Gasoline Site History: Not reported

LUST:

Global Id: T0608584244

Contact Type: Regional Board Caseworker
Contact Name: Regional Water Board

Organization Name: SAN FRANCISCO BAY RWQCB (REGION 2)

Address: 1515 CLAY ST SUITE 1400

City: OAKLAND
Email: Not reported
Phone Number: Not reported

Global Id: T0608584244

Contact Type: Local Agency Caseworker
Contact Name: UST CASE WORKER
Organization Name: SANTA CLARA COUNTY LOP
Address: 1555 Berger Drive, Suite 300

City: SAN JOSE
Email: Not reported
Phone Number: 4089183400

LUST:

Global Id: T0608584244
Action Type: Other
Date: 01/11/1991
Action: Leak Reported

 Global Id:
 T0608584244

 Action Type:
 ENFORCEMENT

 Date:
 09/23/1991

Action: Notice of Responsibility - #39887

 Global Id:
 T0608584244

 Action Type:
 ENFORCEMENT

 Date:
 01/21/1992

Action: Closure/No Further Action Letter

 Global Id:
 T0608584244

 Action Type:
 RESPONSE

 Date:
 12/12/1990

Action: Other Report / Document

LUST:

Global Id: T0608584244

Status: Open - Case Begin Date

Status Date: 12/13/1990

Direction Distance

Distance Elevation Site EDR ID Number

EDR ID Number

EPA ID Number

GREYHOUND LINE INC (Continued)

U001602478

Global Id: T0608584244

Status: Open - Site Assessment

Status Date: 12/13/1990

Global Id: T0608584244

Status: Completed - Case Closed

Status Date: 01/21/1992

HIST UST:

Name: GREYHOUND LINES, INC.
Address: 70 ALMADEN AVENUE
City,State,Zip: SAN JOSE, CA 95110

File Number: Not reported URL: Not reported Region: STATE Facility ID: 00000010528

Facility Type: Other

Other Type: BUS TRANSPORTATION Contact Name: CARLOS CAMARENA

Telephone: 4082951737

Owner Name: GREYHOUND LINES, INC.
Owner Address: GREYHOUND TOWERS
Owner City,St,Zip: PHOENIX, AZ 85077

Total Tanks: 0001

Tank Num: 001
Container Num: #1
Year Installed: 1968
Tank Capacity: 00015000
Tank Used for: PRODUCT
Type of Fuel: DIESEL
Container Construction Thickness: Not reported

Leak Detection: Stock Inventor, Pressure Test, 10

HIST CORTESE:

edr_fname: GREYHOUND LINE INC

edr_fadd1: 70 ALMADEN
City,State,Zip: SAN JOSE, CA 95113

Region: CORTESE
Facility County Code: 43
Reg By: LTNKA
Reg Id: 43-0665

AI168 SJ REDEVELOPMENT AGENCY HIST CORTESE \$102437626

East 151 4TH

1/4-1/2 SAN JOSE, CA 95112

0.454 mi.

2399 ft. Site 1 of 2 in cluster AI

Relative: HIST CORTESE:

Higher edr_fname: SJ REDEVELOPMENT AGENCY

Actual: edr_fadd1: 151 4TH

84 ft. City,State,Zip: SAN JOSE, CA 95112

Region: CORTESE Facility County Code: 43 Reg By: LTNKA N/A

Direction Distance

Distance EDR ID Number Elevation Site EDR ID Number Database(s) EPA ID Number

SJ REDEVELOPMENT AGENCY (Continued)

Reg Id: 43-0721

AJ169 LOOMIS ARMORED INC HIST CORTESE \$105026256

128 JOHN ST N/A

1/4-1/2 SAN JOSE, CA

0.458 mi.

East

2418 ft. Site 1 of 2 in cluster AJ

Relative: HIST CORTESE:

Higher edr_fname: LOOMIS ARMORED INC

 Actual:
 edr_fadd1:
 128 JOHN ST

 85 ft.
 City,State,Zip:
 SAN JOSE, CA

 Region:
 CORTESE

Facility County Code: 43
Reg By: LTNKA
Reg Id: 43-0828

AE170 DOWNTOWN DATSUN LUST 1000322716

SSW 443 W SANTA CLARA ST HIST UST N/A 1/4-1/2 SAN JOSE, CA 95113 HWTS

0.459 mi.

2421 ft. Site 2 of 7 in cluster AE

Relative: LUST SANTA CLARA:

Higher Name: GUADALUPE RIVER PARK CONFLUENCE WEST

Actual: Address: 443 W SANTA CLARA ST

85 ft. City,State,Zip: SAN JOSE, CA

 Region:
 SANTA CLARA

 SCVWD ID:
 07S1E07Q07F

 Date Closed:
 04/09/1997

 EDR Link ID:
 07S1E07Q07F

HIST UST:

Name: DOWNTOWN DATSUN
Address: 443 W SANTA CLARA ST
City,State,Zip: SAN JOSE, CA 95113

File Number: 0002D2BA

URL: http://geotracker.waterboards.ca.gov/ustpdfs/pdf/0002D2BA.pdf

Region: STATE
Facility ID: 00000038844
Facility Type: Other
Other Type: CAR DEALER

Other Type: CAR DEALER
Contact Name: MICHAEL GIANAKIS
Telephone: 4082877411

Owner Name: DOWNTOWN DATSUN
Owner Address: 443 S. SANTA CLARA ST.
Owner City,St,Zip: SAN JOSE, CA 95113

Total Tanks: 0003

Tank Num: 001 Container Num: 1

Year Installed:
Tank Capacity:
O0002000
Tank Used for:
Type of Fuel:
Container Construction Thickness:
Not reported
UNLEADED
Not reported

S102437626

MAP FINDINGS Map ID

Direction Distance

EDR ID Number Elevation Site Database(s) **EPA ID Number**

DOWNTOWN DATSUN (Continued)

1000322716

Leak Detection: None

002 Tank Num: Container Num: 2

Year Installed: Not reported 00000200 Tank Capacity: Tank Used for: WASTE Type of Fuel: WASTE OIL Container Construction Thickness: Not reported Leak Detection: None

003 Tank Num: Container Num:

Year Installed: Not reported 00000000 Tank Capacity: WASTE Tank Used for: WASTE OIL Type of Fuel: Container Construction Thickness: Not reported Leak Detection: None

Click here for Geo Tracker PDF:

HWTS:

DOWNTOWN DATSUN Name: 443 W SANTA CLARA ST Address:

Address 2: Not reported

SAN JOSE, CA 951130000 City, State, Zip:

EPA ID: CAD981447592 Inactive Date: 01/01/1995 Create Date: 04/10/1987 Last Act Date: 07/24/2001 Mailing Name: Not reported

Mailing Address: 443 W SANTA CLARA ST

Mailing Address 2: Not reported

Mailing City, State, Zip: SAN JOSE, CA 951130000

Owner Name: Owner Address:

Owner Address 2:

Not reported Owner City, State, Zip: --. 99 --

Contact Name: UNDELIVERABLE SURVEY 2-6-95 JV

Contact Address:

Contact Address 2: Not reported City, State, Zip: --, 99 --

BANK OF AMERICA WELLS FARGO

SSW **521 SANTA CLARA ST W** SAN JOSE, CA 95113 1/4-1/2

2421 ft. Site 3 of 7 in cluster AE

LUST REG 2: Relative: Higher Region:

AE171

0.459 mi.

2 43-0145 Facility Id: Actual: Facility Status: Case Closed 85 ft.

Case Number: 07S1E07Q06 How Discovered: Tank Closure Leak Cause: Structure Failure S103723225

N/A

LUST

Cortese

CERS

HIST CORTESE

MAP FINDINGS Map ID

Direction Distance

EDR ID Number Elevation Site Database(s) **EPA ID Number**

BANK OF AMERICA WELLS FARGO (Continued)

S103723225

Leak Source: Tank Date Leak Confirmed: Not reported Oversight Program: LUST

Prelim. Site Assesment Wokplan Submitted: Not reported Preliminary Site Assesment Began: Not reported Pollution Characterization Began: Not reported Pollution Remediation Plan Submitted: Not reported Date Remediation Action Underway: Not reported Date Post Remedial Action Monitoring Began: Not reported

LUST:

BANK OF AMERICA WELLS FARGO Name:

Address: 521 SANTA CLARA ST W SAN JOSE, CA 95113 City, State, Zip:

SAN FRANCISCO BAY RWQCB (REGION 2) Lead Agency:

LUST Cleanup Site Case Type:

Geo Track: http://geotracker.waterboards.ca.gov/profile_report.asp?global_id=T0608500211

Global Id: T0608500211 Latitude: 37.332186 -121.899746 Longitude:

Status: Completed - Case Closed

Status Date: 04/09/1997 Case Worker: UUU 43-0145 RB Case Number:

SANTA CLARA COUNTY LOP Local Agency:

File Location: Not reported Local Case Number: Not reported

Potential Media Affect: Other Groundwater (uses other than drinking water)

Potential Contaminants of Concern: Gasoline Site History: Not reported

LUST:

Global Id: T0608500211

Contact Type: Regional Board Caseworker Contact Name: Regional Water Board

Organization Name: SAN FRANCISCO BAY RWQCB (REGION 2)

Address: 1515 CLAY ST SUITE 1400

City: **OAKLAND** Email: Not reported Phone Number: Not reported

T0608500211 Global Id:

Contact Type: Local Agency Caseworker Contact Name: UST CASE WORKER

Organization Name: SANTA CLARA COUNTY LOP Address: 1555 Berger Drive, Suite 300

City: SAN JOSE Email: Not reported Phone Number: 4089183400

LUST:

Global Id: T0608500211 Action Type: Other 03/28/1989 Date: Action: Leak Reported

Global Id: T0608500211

Direction Distance

Elevation Site Database(s) EPA ID Number

BANK OF AMERICA WELLS FARGO (Continued)

S103723225

EDR ID Number

Action Type: ENFORCEMENT Date: 04/09/1997

Action: Closure/No Further Action Letter

 Global Id:
 T0608500211

 Action Type:
 RESPONSE

 Date:
 04/09/1997

Action: Other Report / Document

 Global Id:
 T0608500211

 Action Type:
 ENFORCEMENT

 Date:
 05/26/1995

Action: Clean Up Fund - Letter to RP - #43-0145

 Global Id:
 T0608500211

 Action Type:
 Other

 Date:
 03/28/1989

 Action:
 Leak Discovery

 Global Id:
 T0608500211

 Action Type:
 Other

 Date:
 03/28/1989

 Action:
 Leak Stopped

LUST:

Global Id: T0608500211

Status: Open - Case Begin Date

Status Date: 03/28/1989

Global Id: T0608500211

Status: Completed - Case Closed

Status Date: 04/09/1997

CORTESE:

Name: BANK OF AMERICA WELLS FARGO

Address: 521 SANTA CLARA ST W City,State,Zip: SAN JOSE, CA 95113

Region: CORTESE
Envirostor Id: Not reported
Global ID: T0608500211

Site/Facility Type: LUST CLEANUP SITE

Cleanup Status: COMPLETED - CASE CLOSED

Status Date: Not reported Site Code: Not reported Latitude: Not reported Longitude: Not reported Owner: Not reported Enf Type: Not reported Swat R: Not reported Flag: active Order No: Not reported Waste Discharge System No: Not reported Effective Date: Not reported

Effective Date:

Region 2:

WID Id:

Not reported

Not reported

Not reported

Direction Distance

Distance Elevation Site EDR ID Number

Database(s) EPA ID Number

BANK OF AMERICA WELLS FARGO (Continued)

S103723225

Solid Waste Id No: Not reported Waste Management Uit Name: Not reported File Name: Active Open

HIST CORTESE:

edr_fname: BANK OF AMERICA WELLS FAR

edr_fadd1: 521 SANTA CLARA
City,State,Zip: SAN JOSE, CA
Region: CORTESE
Facility County Code: 43

Reg By: LTNKA Reg Id: 43-0145

CERS:

Name: BANK OF AMERICA WELLS FARGO

Address: 521 SANTA CLARA ST W City,State,Zip: SAN JOSE, CA 95113

Site ID: 230968 CERS ID: 70608500211

CERS Description: Leaking Underground Storage Tank Cleanup Site

Affiliation:

Affiliation Type Desc: Regional Board Caseworker

Entity Name: Regional Water Board - SAN FRANCISCO BAY RWQCB (REGION 2)

Entity Title: Not reported

Affiliation Address: 1515 CLAY ST SUITE 1400

Affiliation City: OAKLAND
Affiliation State: CA
Affiliation Country: Not reported

Affiliation Country: Not reported
Affiliation Zip: Not reported
Affiliation Phone: Not reported

Affiliation Type Desc: Local Agency Caseworker

Entity Name: UST CASE WORKER - SANTA CLARA COUNTY LOP

Entity Title: Not reported

Affiliation Address: 1555 Berger Drive, Suite 300

Affiliation City: SAN JOSE
Affiliation State: CA
Affiliation Country: Not reported
Affiliation Zip: Not reported
Affiliation Phone: 4089183400

AE172 UNKNOWN HIST LUST S103881002

SSW 443 W SANTA CLARA ST

1/4-1/2 SAN JOSE, CA

0.459 mi.

2421 ft. Site 4 of 7 in cluster AE

Relative: HIST LUST SANTA CLARA: Higher Name: Unknown

Actual: Address: 443 W Santa Clara St

85 ft. City: San Jose Region: SANTA CLARA

Region Code: 2

SCVWD ID: 07S1E07Q07 Oversite Agency: SFRWQCB N/A

Direction Distance

Distance Elevation Site EDR ID Number

Database(s) EPA ID Number

UNKNOWN (Continued) \$103881002

Date Listed: 1994-01-01 00:00:00 Closed Date: 1997-04-09 00:00:00

AE173 BANK OF AMERICA/WELLS FARGO LUST S103473096 SSW 521 W SANTA CLARA ST HIST LUST N/A

SSW 521 W SANTA CLARA ST 1/4-1/2 SAN JOSE, CA

0.459 mi.

2421 ft. Site 5 of 7 in cluster AE

Relative: LUST SANTA CLARA:

Higher Name: BANK OF AMERICA/WELLS FARGO

Actual: Address: 521 W SANTA CLARA ST

85 ft. City,State,Zip: SAN JOSE, CA Region: SANTA CLARA

SCVWD ID: 07S1E07Q06F
Date Closed: 04/09/1997
EDR Link ID: 07S1E07Q06F

HIST LUST SANTA CLARA:

Name: Bank of America/Wells Fargo

Address: 521 W Santa Clara St

City: San Jose

Region: SANTA CLARA

Region Code:

SCVWD ID: 07S1E07Q06 Oversite Agency: SFRWQCB

Date Listed: 1993-01-01 00:00:00 Closed Date: 1997-04-09 00:00:00

AE174 SAN JOSE ARENA HOLEMAN PARCEL LUST S103177353

South 443 SANTA CLARA ST W Cortese N/A
1/4-1/2 SAN JOSE, CA 95113 HIST CORTESE

0.460 mi.

2427 ft. Site 6 of 7 in cluster AE

Relative: LUST REG 2: Higher Region:

Actual: Facility Id: 43-0704
83 ft. Facility Status: Case Closed
Case Number: 07S1E07Q07
How Discovered: Tank Closure

How Discovered: Tank Closure
Leak Cause: Structure Failure
Leak Source: Tank

2

Date Leak Confirmed: 1/31/1996
Oversight Program: LUST

Prelim. Site Assesment Wokplan Submitted:
Preliminary Site Assesment Began:
Pollution Characterization Began:
Pollution Remediation Plan Submitted:
Date Remediation Action Underway:
Not reported

LUST:

Name: SAN JOSE ARENA HOLEMAN PARCEL

Address: 443 SANTA CLARA ST W

CERS

Direction Distance

Elevation Site Database(s) EPA ID Number

SAN JOSE ARENA HOLEMAN PARCEL (Continued)

S103177353

EDR ID Number

City, State, Zip: SAN JOSE, CA 95113

Lead Agency: SAN FRANCISCO BAY RWQCB (REGION 2)

Case Type: LUST Cleanup Site

Geo Track: http://geotracker.waterboards.ca.gov/profile_report.asp?global_id=T0608500733

 Global Id:
 T0608500733

 Latitude:
 37.3321703761059

 Longitude:
 -121.899468898773

 Status:
 Completed - Case Closed

 Status Date:
 04/10/1997

 Case Worker:
 UUU

 RB Case Number:
 43-0704

Local Agency: SANTA CLARA COUNTY LOP

File Location: Not reported Local Case Number: Not reported

Potential Media Affect: Other Groundwater (uses other than drinking water)
Potential Contaminants of Concern: Stoddard solvent / Mineral Spriits / Distillates

Site History: Not reported

LUST:

Global Id: T0608500733

Contact Type: Regional Board Caseworker Contact Name: Regional Water Board

Organization Name: SAN FRANCISCO BAY RWQCB (REGION 2)

Address: 1515 CLAY ST SUITE 1400

City: OAKLAND
Email: Not reported
Phone Number: Not reported

Global Id: T0608500733

Contact Type: Local Agency Caseworker
Contact Name: UST CASE WORKER
Organization Name: SANTA CLARA COUNTY LOP

Address: SANTA CLARA COUNTY LOP

5555 Berger Drive, Suite 300

City: SAN JOSE
Email: Not reported
Phone Number: 4089183400

LUST:

 Global Id:
 T0608500733

 Action Type:
 Other

 Date:
 03/28/1989

 Action:
 Leak Reported

Global Id: T0608500733
Action Type: ENFORCEMENT
Date: 04/09/1997

Action: Closure/No Further Action Letter

 Global Id:
 T0608500733

 Action Type:
 RESPONSE

 Date:
 01/01/1997

Action: Other Report / Document

 Global Id:
 T0608500733

 Action Type:
 RESPONSE

 Date:
 01/01/1997

Action: Other Report / Document

Direction
Distance

Elevation Site Database(s) EPA ID Number

SAN JOSE ARENA HOLEMAN PARCEL (Continued)

S103177353

EDR ID Number

 Global Id:
 T0608500733

 Action Type:
 RESPONSE

 Date:
 01/01/1989

Action: Other Report / Document

 Global Id:
 T0608500733

 Action Type:
 RESPONSE

 Date:
 01/01/1989

Action: Other Report / Document

 Global Id:
 T0608500733

 Action Type:
 Other

 Date:
 03/28/1989

 Action:
 Leak Discovery

 Global Id:
 T0608500733

 Action Type:
 Other

 Date:
 03/28/1989

 Action:
 Leak Stopped

LUST:

Global Id: T0608500733

Status: Open - Case Begin Date

Status Date: 03/28/1989

Global Id: T0608500733

Status: Open - Site Assessment

Status Date: 01/31/1996

Global Id: T0608500733

Status: Completed - Case Closed

Status Date: 04/10/1997

CORTESE:

Name: SAN JOSE ARENA HOLEMAN PARCEL

Address: 443 SANTA CLARA ST W City,State,Zip: SAN JOSE, CA 95113

Region: CORTESE
Envirostor Id: Not reported
Global ID: T0608500733

Site/Facility Type: LUST CLEANUP SITE

Cleanup Status: COMPLETED - CASE CLOSED

Status Date: Not reported Site Code: Not reported Latitude: Not reported Longitude: Not reported Owner: Not reported Enf Type: Not reported Swat R: Not reported Flag: active Order No: Not reported Waste Discharge System No: Not reported

Waste Discharge System No: Not reported Effective Date: Not reported Region 2: Not reported WID Id: Not reported

Direction Distance

Elevation Site Database(s) EPA ID Number

SAN JOSE ARENA HOLEMAN PARCEL (Continued)

S103177353

EDR ID Number

Solid Waste Id No: Not reported Waste Management Uit Name: Not reported File Name: Active Open

HIST CORTESE:

edr_fname: SAN JOSE ARENA HOLEMAN PA

edr_fadd1: 443 SANTA CLARA City,State,Zip: SAN JOSE, CA 95110

Region: CORTESE
Facility County Code: 43
Reg By: LTNKA
Reg Id: 43-0704

CERS:

Name: SAN JOSE ARENA HOLEMAN PARCEL

Address: 443 SANTA CLARA ST W City,State,Zip: SAN JOSE, CA 95113

 Site ID:
 189812

 CERS ID:
 T0608500733

CERS Description: Leaking Underground Storage Tank Cleanup Site

Affiliation:

Affiliation Type Desc: Regional Board Caseworker

Entity Name: Regional Water Board - SAN FRANCISCO BAY RWQCB (REGION 2)

Entity Title: Not reported

Affiliation Address: 1515 CLAY ST SUITE 1400

Affiliation City:

Affiliation State:

Affiliation Country:

Affiliation Zip:

Not reported

Not reported

Affiliation Country: Not reported
Affiliation Zip: Not reported
Affiliation Phone: Not reported

Affiliation Type Desc: Local Agency Caseworker

Entity Name: UST CASE WORKER - SANTA CLARA COUNTY LOP

Entity Title: Not reported

Affiliation Address: 1555 Berger Drive, Suite 300

Affiliation City: SAN JOSE
Affiliation State: CA
Affiliation Country: Not reported
Affiliation Zip: Not reported
Affiliation Phone: 4089183400

AE175 MILITARY FAMILY HOUSING, HIST CORTESE S105026287
South 400 SANTA CLARA N/A

South 400 SANTA CLARA 1/4-1/2 SAN JOSE, CA

0.462 mi.

2441 ft. Site 7 of 7 in cluster AE

Relative: HIST CORTESE:
Lower edr_fname: MILITARY FAMILY HOUSING,

 Actual:
 edr_fadd1:
 400 SANTA CLARA

 79 ft.
 City,State,Zip:
 SAN JOSE, CA

Region: CORTESE
Facility County Code: 43
Reg By: LTNKA
Reg Id: 2738

Direction Distance

Elevation Site Database(s) EPA ID Number

AJ176 LOOMIS ARMORED, INC. LUST U001602602

East 128 E SAINT JOHN ST HIST LUST N/A

1/4-1/2 SAN JOSE, CA 95112 HIST UST

0.473 mi. Cortese 2496 ft. Site 2 of 2 in cluster AJ CERS

Relative: LUST REG 2: Higher Region:

HigherRegion:2Actual:Facility Id:Not reported

Actual: Facility Id: Not reported 86 ft. Facility Status: Case Closed Case Number: 07S1E08F02f

How Discovered:
Leak Cause:
Not reported
Not reported
Not reported
Not reported
Not reported
Not reported
Leak Confirmed:
Oversight Program:
LUST

Prelim. Site Assesment Wokplan Submitted:
Preliminary Site Assesment Began:
Pollution Characterization Began:
Pollution Remediation Plan Submitted:
Date Remediation Action Underway:
Not reported
Date Post Remedial Action Monitoring Began: Not reported

LUST SANTA CLARA:

Name: LOOMIS ARMORED, INC. Address: 128 E SAINT JOHN ST

City,State,Zip: SAN JOSE, CA
Region: SANTA CLARA
SCVWD ID: 07S1E08F02F
Date Closed: 11/25/1996
EDR Link ID: 07S1E08F02F

LUST:

Name: LOOMIS ARMORED, INC.
Address: 128 E SAINT JOHN ST
City,State,Zip: SAN JOSE, CA 95112
Lead Agency: SANTA CLARA COUNTY LOP

Case Type: LUST Cleanup Site

Geo Track: http://geotracker.waterboards.ca.gov/profile_report.asp?global_id=T0608500842

Global Id: T0608500842 Latitude: 37.338983 Longitude: -121.887902

Status: Completed - Case Closed

Status Date: 11/25/1996 Case Worker: UST

RB Case Number: Not reported

Local Agency: SANTA CLARA COUNTY LOP

File Location: All Files are on GeoTracker or in the Local Agency Database

Local Case Number: Not reported

Potential Media Affect: Other Groundwater (uses other than drinking water)

Potential Contaminants of Concern: Gasoline Site History: Not reported

LUST:

Global Id: T0608500842

Contact Type: Regional Board Caseworker
Contact Name: Regional Water Board

Organization Name: SAN FRANCISCO BAY RWQCB (REGION 2)

Address: 1515 CLAY ST SUITE 1400

EDR ID Number

Direction Distance

Elevation Site Database(s) EPA ID Number

LOOMIS ARMORED, INC. (Continued)

U001602602

EDR ID Number

City: OAKLAND
Email: Not reported
Phone Number: Not reported

Global Id: T0608500842

Contact Type: Local Agency Caseworker
Contact Name: UST CASE WORKER
Organization Name: SANTA CLARA COUNTY LOP
Address: 1555 Berger Drive, Suite 300

City: SAN JOSE
Email: Not reported
Phone Number: 4089183400

LUST:

 Global Id:
 T0608500842

 Action Type:
 Other

 Date:
 05/14/1990

 Action:
 Leak Reported

 Global Id:
 T0608500842

 Action Type:
 ENFORCEMENT

 Date:
 11/25/1996

Action: Closure/No Further Action Letter

 Global Id:
 T0608500842

 Action Type:
 RESPONSE

 Date:
 11/25/1996

Action: Other Report / Document

Global Id: T0608500842
Action Type: ENFORCEMENT
Date: 05/31/1990

Action: Notice of Responsibility - #39873

 Global Id:
 T0608500842

 Action Type:
 REMEDIATION

 Date:
 09/10/1990

 Action:
 Excavation

LUST:

Global Id: T0608500842

Status: Open - Case Begin Date

Status Date: 01/10/1990

Global Id: T0608500842

Status: Open - Site Assessment

Status Date: 01/10/1990

Global Id: T0608500842

Status: Open - Site Assessment

Status Date: 03/27/1990

Global Id: T0608500842

Status: Completed - Case Closed

Status Date: 11/25/1996

Direction Distance

Elevation Site Database(s) EPA ID Number

LOOMIS ARMORED, INC. (Continued)

U001602602

EDR ID Number

HIST LUST SANTA CLARA:

Name: Loomis Armored, Inc. Address: 128 E Saint John St

City: San Jose Region: SANTA CLARA

Region Code: 2

SCVWD ID: 07S1E08F02 Oversite Agency: SCVWD

Date Listed: 1990-05-25 00:00:00 Closed Date: 1996-11-25 00:00:00

HIST UST:

Name: LOOMIS ARMORED CAR SERVICE Address: 128 EAST SAINT JOHN STREET

City, State, Zip: SAN JOSE, CA 95112

File Number: 0002D24F

URL: http://geotracker.waterboards.ca.gov/ustpdfs/pdf/0002D24F.pdf

Region: STATE
Facility ID: 00000045223
Facility Type: Other

Other Type: ARMORED CAR

Contact Name: CHARLES L. PIERCE, MANAGER

Telephone: 4082958181
Owner Name: SAME
Owner Address: Not reported

Owner City,St,Zip: SANTA CLARA, CA 95112

Total Tanks: 0003

Tank Num: 001 Container Num: 3

Year Installed:

Tank Capacity:

Tank Used for:

Type of Fuel:

Container Construction Thickness:

Leak Detection:

Not reported

UNLEADED

Not reported

Stock Inventor

Tank Num: 001 Container Num: 3

Year Installed:

Tank Capacity:

Tank Used for:

Type of Fuel:

Container Construction Thickness:
Leak Detection:

Not reported
UNLEADED
Not reported
Stock Inventor

Tank Num: 002 Container Num: 2

Year Installed:

Tank Capacity:

O0003900

Tank Used for:

Type of Fuel:

Container Construction Thickness:

Leak Detection:

Not reported

Not reported

Stock Inventor

Tank Num: 002

Direction Distance

Elevation Site Database(s) EPA ID Number

LOOMIS ARMORED, INC. (Continued)

U001602602

EDR ID Number

Container Num: 2

Year Installed:

Tank Capacity:

Tank Used for:

Type of Fuel:

Container Construction Thickness:

Leak Detection:

Not reported

UNLEADED

Not reported

Stock Inventor

Tank Num: 003 Container Num: 1

Year Installed:

Tank Capacity:

Tank Used for:

Type of Fuel:

Container Construction Thickness:

Leak Detection:

Not reported

UNLEADED

Not reported

Stock Inventor

Tank Num: 003 Container Num: 1

Year Installed:

Tank Capacity:

Tank Used for:

Type of Fuel:

Container Construction Thickness:

Leak Detection:

Not reported

UNLEADED

Not reported

Stock Inventor

Click here for Geo Tracker PDF:

CORTESE:

Name: LOOMIS ARMORED, INC.
Address: 128 E SAINT JOHN ST
City,State,Zip: SAN JOSE, CA 95112

Region: CORTESE
Envirostor Id: Not reported
Global ID: T0608500842
Site/Facility Type: LUST CLEANUP SITE

Cleanup Status: COMPLETED - CASE CLOSED

Status Date: Complete CASE CEC Not reported

Site Code: Not reported Latitude: Not reported Longitude: Not reported Owner: Not reported Enf Type: Not reported Swat R: Not reported Flag: active Order No: Not reported Waste Discharge System No: Not reported Effective Date: Not reported Region 2: Not reported WID Id: Not reported Solid Waste Id No: Not reported Waste Management Uit Name: Not reported

CERS:

File Name:

Name: LOOMIS ARMORED, INC.

Active Open

MAP FINDINGS Map ID

Direction Distance

EDR ID Number Elevation Site Database(s) **EPA ID Number**

LOOMIS ARMORED, INC. (Continued)

U001602602

Address: 128 E SAINT JOHN ST SAN JOSE, CA 95112 City,State,Zip:

Site ID: 232216 CERS ID: T0608500842

CERS Description: Leaking Underground Storage Tank Cleanup Site

Affiliation:

Affiliation Type Desc: Local Agency Caseworker

Entity Name: UST CASE WORKER - SANTA CLARA COUNTY LOP

Entity Title: Not reported

Affiliation Address: 1555 Berger Drive, Suite 300

SAN JOSE Affiliation City: CA

Affiliation State:

Affiliation Country: Not reported Affiliation Zip: Not reported Affiliation Phone: 4089183400

Affiliation Type Desc: Regional Board Caseworker

Entity Name: Regional Water Board - SAN FRANCISCO BAY RWQCB (REGION 2)

Entity Title: Not reported

Affiliation Address: 1515 CLAY ST SUITE 1400

Affiliation City: OAKLAND Affiliation State: CA

Affiliation Country: Not reported Not reported Affiliation Zip: Affiliation Phone: Not reported

177 **DIRIDON STATION JV** South W SANTA CLARA ST AND DELMAS AVE

1/4-1/2 SAN JOSE, CA 95113

0.474 mi. 2505 ft.

CPS-SLIC: Relative: Higher **DIRIDON STATION GOOGLE** Name: Address: W SANTA CLARA ST AND DELMAS AVE

Actual: SAN JOSE, CA 95113 City, State, Zip: 86 ft.

Region: STATE **Facility Status:** Open - Inactive Status Date: 10/21/2019 Global Id: T10000009352

> SANTA CLARA COUNTY LOP Lead Agency:

Lead Agency Case Number: 2016-33s Latitude: 37.33183 Longitude: -121.89845

Case Type: Cleanup Program Site

Case Worker: AC

Local Agency: SANTA CLARA COUNTY LOP

RB Case Number: Not reported

File Location: All Files are on GeoTracker or in the Local Agency Database Other Groundwater (uses other than drinking water), Soil, Soil Vapor Potential Media Affected: Potential Contaminants of Concern: Dichloroethene (DCE), Lead, Nickel, Benzene, Naphthalene, Total

Petroleum Hydrocarbons (TPH)

Development project has been put on hold pending revised land use Site History:

plans. Contamination in soil and groundwater has been reported on the Site which requires remediation/mitigation. The DEH has rescinded approval of the August 10, 2016 Site Management Plan and requires

CPS-SLIC

CERS

S118822761

N/A

MAP FINDINGS Map ID

Direction Distance

EDR ID Number Elevation Site Database(s) **EPA ID Number**

DIRIDON STATION JV (Continued)

S118822761

submittal of a new Site Management Plan to address contamination on the Site.

Click here to access the California GeoTracker records for this facility:

CERS:

DIRIDON STATION JV Name:

Address: W SANTA CLARA ST AND DELMAS AVE

City, State, Zip: SAN JOSE, CA 95113

Site ID: 408151

CERS ID: T10000009352 **CERS** Description: Cleanup Program Site

Affiliation:

Affiliation Type Desc: Local Agency Caseworker

AARON COSTA - SANTA CLARA COUNTY LOP Entity Name:

Entity Title: Not reported

Affiliation Address: 1555 Berger Drive, Suite 300

SAN JOSE Affiliation City:

Affiliation State: CA

Not reported Affiliation Country: Affiliation Zip: Not reported Affiliation Phone: 4089181954

AK178 SAN JOSE ARENA CPS-SLIC S106162013 N/A

UNKNOWN UKNOWN SSW 1/4-1/2 SAN JOSE, CA 95113

0.479 mi.

2528 ft. Site 1 of 6 in cluster AK

Relative: SLIC REG 2:

Higher Region: Facility ID: 43S0538 Actual: Facility Status: Case Closed 88 ft.

Date Closed: 3/21/1997 Local Case #: Not reported How Discovered: Tank Closure UNK Leak Cause: UNK Leak Source:

Date Confirmed: Not reported

Date Prelim Site Assmnt Workplan Submitted: Not reported Date Preliminary Site Assessment Began: Not reported Date Pollution Characterization Began: Not reported Date Remediation Plan Submitted: Not reported Date Remedial Action Underway: Not reported Date Post Remedial Action Monitoring Began: Not reported

Direction Distance

Elevation Site Database(s) EPA ID Number

AK179 S & W LAND COMPANY LUST S105512901
South 454 W SANTA CLARA ST HIST LUST N/A

1/4-1/2 SAN JOSE, CA 95128

0.481 mi.

2541 ft. Site 2 of 6 in cluster AK

Relative: LUST REG 2:

Higher Region:
Actual: Facility Id:

Actual: Facility Id: Not reported

85 ft. Facility Status: Case Closed
Case Number: 07S1E07Q15f
How Discovered: Not reported

How Discovered: Not reported
Leak Cause: Not reported
Leak Source: Not reported
Date Leak Confirmed: Not reported
Oversight Program: LUST

Prelim. Site Assesment Wokplan Submitted:
Preliminary Site Assesment Began:
Pollution Characterization Began:
Not reported
Pollution Remediation Plan Submitted:
Not reported
Date Remediation Action Underway:
Not reported
Date Post Remedial Action Monitoring Began: Not reported

LUST SANTA CLARA:

Name: S & W LAND COMPANY Address: 454 W SANTA CLARA ST

 City,State,Zip:
 SAN JOSE, CA

 Region:
 SANTA CLARA

 SCVWD ID:
 07S1E07Q15F

 Date Closed:
 04/09/1999

 EDR Link ID:
 07S1E07Q15F

LUST:

Name: S & W LAND COMPANY
Address: 454 W SANTA CLARA ST
City,State,Zip: SAN JOSE, CA 95128
Lead Agency: SANTA CLARA COUNTY LOP

Case Type: LUST Cleanup Site

Geo Track: http://geotracker.waterboards.ca.gov/profile_report.asp?global_id=T0608502143

Global Id: T0608502143
Latitude: 37.3317347807548
Longitude: -121.899832359

Status: Completed - Case Closed

Status Date: 04/09/1999 Case Worker: UST

RB Case Number: Not reported

Local Agency: SANTA CLARA COUNTY LOP

File Location: All Files are on GeoTracker or in the Local Agency Database

Local Case Number: Not reported

Potential Media Affect: Soil

Potential Contaminants of Concern: Heating Oil / Fuel Oil

Site History: Not reported

LUST:

Global Id: T0608502143

Contact Type: Regional Board Caseworker
Contact Name: Regional Water Board

Organization Name: SAN FRANCISCO BAY RWQCB (REGION 2)

Address: 1515 CLAY ST SUITE 1400

EDR ID Number

Cortese

CERS

Direction
Distance

Elevation Site Database(s) EPA ID Number

S & W LAND COMPANY (Continued)

S105512901

EDR ID Number

City: OAKLAND
Email: Not reported
Phone Number: Not reported

Global Id: T0608502143

Contact Type: Local Agency Caseworker
Contact Name: UST CASE WORKER
Organization Name: SANTA CLARA COUNTY LOP
Address: 1555 Berger Drive, Suite 300

City: SAN JOSE
Email: Not reported
Phone Number: 4089183400

LUST:

 Global Id:
 T0608502143

 Action Type:
 Other

 Date:
 01/01/1991

 Action:
 Leak Reported

 Global Id:
 T0608502143

 Action Type:
 RESPONSE

 Date:
 04/09/1999

Action: Other Report / Document

 Global Id:
 T0608502143

 Action Type:
 ENFORCEMENT

 Date:
 04/09/1999

Action: Closure/No Further Action Letter

LUST:

Global Id: T0608502143

Status: Open - Case Begin Date

Status Date: 01/01/1991

Global Id: T0608502143

Status: Open - Site Assessment

Status Date: 04/01/1999

Global Id: T0608502143

Status: Completed - Case Closed

Status Date: 04/09/1999

HIST LUST SANTA CLARA:

Name: S & W Land Company Address: 454 W Santa Clara St

City: San Jose Region: SANTA CLARA

Region Code: 2

SCVWD ID: 07S1E07Q15 Oversite Agency: SCVWD

Date Listed: 1992-01-01 00:00:00 Closed Date: 1999-04-09 00:00:00

CORTESE:

Direction Distance

Elevation Site Database(s) EPA ID Number

S & W LAND COMPANY (Continued)

S105512901

EDR ID Number

Name: S & W LAND COMPANY
Address: 454 W SANTA CLARA ST
City,State,Zip: SAN JOSE, CA 95128

Region: CORTESE
Envirostor Id: Not reported
Global ID: T0608502143

Site/Facility Type: LUST CLEANUP SITE

Cleanup Status: COMPLETED - CASE CLOSED

Status Date: Not reported Site Code: Not reported Latitude: Not reported Not reported Longitude: Not reported Owner: Enf Type: Not reported Swat R: Not reported Flag: active Order No: Not reported Waste Discharge System No: Not reported Effective Date: Not reported Not reported Region 2: WID Id: Not reported Solid Waste Id No: Not reported Not reported Waste Management Uit Name: File Name: Active Open

CERS:

Name: S & W LAND COMPANY
Address: 454 W SANTA CLARA ST
City,State,Zip: SAN JOSE, CA 95128

Site ID: 255990 CERS ID: T0608502143

CERS Description: Leaking Underground Storage Tank Cleanup Site

Affiliation:

Affiliation Type Desc: Regional Board Caseworker

Entity Name: Regional Water Board - SAN FRANCISCO BAY RWQCB (REGION 2)

Entity Title: Not reported

Affiliation Address: 1515 CLAY ST SUITE 1400

Affiliation City: OAKLAND
Affiliation State: CA

Affiliation Country: Not reported Affiliation Zip: Not reported Affiliation Phone: Not reported

Affiliation Type Desc: Local Agency Caseworker

Entity Name: UST CASE WORKER - SANTA CLARA COUNTY LOP

Entity Title: Not reported

Affiliation Address: 1555 Berger Drive, Suite 300

Affiliation City: SAN JOSE

Affiliation State: CA

Affiliation Country: Not reported Affiliation Zip: Not reported Affiliation Phone: 4089183400

Direction Distance

90 ft.

Elevation Site Database(s) EPA ID Number

AH180 AT&T CALIFORNIA - N1011 LUST S111217095

SSE 95 S ALMADEN AV Cortese N/A

1/4-1/2 SAN JOSE, CA 95113 CUPA Listings
0.483 mi.
2549 ft. Site 3 of 5 in cluster AH CERS

Relative: LUST:

HigherName:PACIFIC BELL - 95 S ALMADENActual:Address:95 S. ALMADEN AVE.

City,State,Zip: SAN JOSE, CA 95113
Lead Agency: SANTA CLARA COUNTY LOP

Case Type: LUST Cleanup Site

Geo Track: http://geotracker.waterboards.ca.gov/profile_report.asp?global_id=T0608501640

Global Id: T0608501640
Latitude: 37.3331599485057
Longitude: -121.893653869629

Status: Open - Verification Monitoring

Status Date: 10/05/2018
Case Worker: TLF
RB Case Number: 14-281

Local Agency: SANTA CLARA COUNTY LOP

File Location: All Files are on GeoTracker or in the Local Agency Database

Local Case Number: 07S1E08N03f

Potential Media Affect: Other Groundwater (uses other than drinking water)

Potential Contaminants of Concern: Diesel

Site History: The site is currently an AT&T property occupying an entire city

block. The surrounding area is primarily commercial properties. Currently a nine story office building which originally dates back to approximately 1950 when AT&T purchased land from the Greyhound bus lines company. In 1992, five 10,000 gallon underground storage tanks (USTs) containing diesel fuel and all associated piping were removed from the southwest corner of the site. Soil samples collected during the UST removal contained elevated concentrations of petroleum hydrocarbons. Three new 20,000 gallon USTs were subsequently installed approximately 90 feet to the north of the original UST pit. In 1995 six monitoring wells were installed on-site to monitor groundwater contamination. In 1996 free product was observed in monitoring wells MW-1 and MW-6 and both passive and active free product removal activities were initiated. Groundwater monitoring and

free product recovery continued through 2001 when a corrective action plan (CAP) was approved. The CAP approved injection of oxygen-releasing compound (ORC) into the subsurface to promote biodegredation. In 2002 passive free product recovery skimmers were

installed in wells MW-1 and MW-6 and currently remain in these wells. In 2008 another CAP was submitted recommending the removal of

remaining contamination through excavation. In 2012 the

pre-excavation design investigation was performed during which two direct push soil borings and nineteen CPT UVOST borings were drilled

to determine the extent of soil contamination in order to help finalize and excavation design. Groundwater monitoring is currently being performed on a semi-annual basis in the first and third

quarters.

LUST:

Global Id: T0608501640

Contact Type: Regional Board Caseworker
Contact Name: Regional Water Board

Organization Name: SAN FRANCISCO BAY RWQCB (REGION 2)

Address: 1515 CLAY ST SUITE 1400

City: OAKLAND

EDR ID Number

Direction Distance Elevation

evation Site Database(s) EPA ID Number

AT&T CALIFORNIA - N1011 (Continued)

S111217095

EDR ID Number

Email: Not reported Phone Number: Not reported

Global Id: T0608501640

Contact Type: Local Agency Caseworker
Contact Name: TRAVIS L. FLORA

Organization Name: SANTA CLARA COUNTY LOP

Address: 1555 Berger Dr. City: SAN JOSE

Email: travis.flora@cep.sccgov.org

Phone Number: 4089183486

LUST:

 Global Id:
 T0608501640

 Action Type:
 ENFORCEMENT

 Date:
 08/22/2008

 Action:
 Staff Letter

 Global Id:
 T0608501640

 Action Type:
 ENFORCEMENT

 Date:
 07/30/2012

 Action:
 Staff Letter

 Global Id:
 T0608501640

 Action Type:
 ENFORCEMENT

 Date:
 05/23/2012

 Action:
 Staff Letter

 Global Id:
 T0608501640

 Action Type:
 ENFORCEMENT

 Date:
 01/03/2013

 Action:
 Staff Letter

 Global Id:
 T0608501640

 Action Type:
 RESPONSE

 Date:
 11/30/2012

 Action:
 Correspondence

 Global Id:
 T0608501640

 Action Type:
 ENFORCEMENT

 Date:
 10/18/2012

 Action:
 Staff Letter

 Global Id:
 T0608501640

 Action Type:
 ENFORCEMENT

 Date:
 03/11/2013

 Action:
 Staff Letter

 Global Id:
 T0608501640

 Action Type:
 ENFORCEMENT

 Date:
 05/10/2018

 Action:
 Staff Letter

 Global Id:
 T0608501640

 Action Type:
 ENFORCEMENT

 Date:
 09/06/2017

 Action:
 Staff Letter

Direction Distance

Elevation Site Database(s) EPA ID Number

AT&T CALIFORNIA - N1011 (Continued)

S111217095

EDR ID Number

 Global Id:
 T0608501640

 Action Type:
 ENFORCEMENT

 Date:
 07/05/2017

 Action:
 Staff Letter

 Global Id:
 T0608501640

 Action Type:
 ENFORCEMENT

 Date:
 03/15/2018

 Action:
 Staff Letter

 Global Id:
 T0608501640

 Action Type:
 ENFORCEMENT

 Date:
 06/01/2018

 Action:
 Staff Letter

Global Id: T0608501640
Action Type: RESPONSE
Date: 02/05/2001

Action: Interim Remedial Action Plan

 Global Id:
 T0608501640

 Action Type:
 RESPONSE

 Date:
 07/19/2013

Action: Site Assessment Report

 Global Id:
 T0608501640

 Action Type:
 ENFORCEMENT

 Date:
 08/06/2009

 Action:
 Staff Letter

 Global Id:
 T0608501640

 Action Type:
 ENFORCEMENT

 Date:
 10/16/2014

 Action:
 Staff Letter

 Global Id:
 T0608501640

 Action Type:
 ENFORCEMENT

 Date:
 06/25/2014

 Action:
 Staff Letter

Global Id: T0608501640
Action Type: ENFORCEMENT
Date: 11/14/2017

Action: Email Correspondence

 Global Id:
 T0608501640

 Action Type:
 ENFORCEMENT

 Date:
 11/07/2018

 Action:
 Staff Letter

 Global Id:
 T0608501640

 Action Type:
 Other

 Date:
 03/13/1992

 Action:
 Leak Reported

Global Id: T0608501640
Action Type: RESPONSE

Direction Distance

EDR ID Number Elevation Site Database(s) **EPA ID Number**

AT&T CALIFORNIA - N1011 (Continued)

S111217095

Date: 08/05/2001

Soil and Water Investigation Report Action:

Global Id: T0608501640 Action Type: **ENFORCEMENT** Date: 04/23/2014 Action: Staff Letter

Global Id: T0608501640 Action Type: **RESPONSE** Date: 11/25/2008

CAP/RAP - Feasibility Study Report Action:

Global Id: T0608501640 Action Type: **RESPONSE** Date: 10/31/2009

Action: Monitoring Report - Semi-Annually

Global Id: T0608501640 **RESPONSE** Action Type: Date: 12/15/1999

Action: Monitoring Report - Quarterly

Global Id: T0608501640 **RESPONSE** Action Type: Date: 02/15/2000

Action: Soil and Water Investigation Report

T0608501640 Global Id: Action Type: **RESPONSE** 04/30/2015 Date:

Action: Remedial Progress Report

Global Id: T0608501640 **RESPONSE** Action Type: Date: 07/30/2015

Action: Remedial Progress Report

T0608501640 Global Id: RESPONSE Action Type: Date: 10/30/2015

Action: Remedial Progress Report

Global Id: T0608501640 Action Type: **ENFORCEMENT** Date: 05/15/2015 Action: Staff Letter

Global Id: T0608501640 Action Type: **RESPONSE** Date: 04/30/2010

Action: Monitoring Report - Semi-Annually

Global Id: T0608501640 Action Type: RESPONSE Date: 08/06/1999

Action: Soil and Water Investigation Workplan

Direction Distance

Elevation Site Database(s) EPA ID Number

AT&T CALIFORNIA - N1011 (Continued)

S111217095

EDR ID Number

Global Id: T0608501640
Action Type: RESPONSE
Date: 10/31/2010

Action: Monitoring Report - Semi-Annually

 Global Id:
 T0608501640

 Action Type:
 RESPONSE

 Date:
 01/30/2016

Action: Remedial Progress Report

 Global Id:
 T0608501640

 Action Type:
 RESPONSE

 Date:
 01/30/2015

Action: Well Installation Report

Global Id: T0608501640
Action Type: RESPONSE
Date: 08/28/2015

Action: Interim Remedial Action Report

 Global Id:
 T0608501640

 Action Type:
 ENFORCEMENT

 Date:
 09/18/2014

 Action:
 Staff Letter

 Global Id:
 T0608501640

 Action Type:
 ENFORCEMENT

 Date:
 06/03/2015

 Action:
 Staff Letter

 Global Id:
 T0608501640

 Action Type:
 ENFORCEMENT

 Date:
 01/11/2011

 Action:
 Staff Letter

 Global Id:
 T0608501640

 Action Type:
 ENFORCEMENT

 Date:
 05/16/2011

 Action:
 Staff Letter

 Global Id:
 T0608501640

 Action Type:
 RESPONSE

 Date:
 04/17/1991

Action: Monitoring Report - Quarterly

 Global Id:
 T0608501640

 Action Type:
 RESPONSE

 Date:
 04/23/2009

Action: Monitoring Report - Quarterly

 Global Id:
 T0608501640

 Action Type:
 RESPONSE

 Date:
 10/18/1999

 Action:
 Other Workplan

Global Id: T0608501640
Action Type: RESPONSE

Direction Distance

EDR ID Number Elevation Site Database(s) **EPA ID Number**

AT&T CALIFORNIA - N1011 (Continued)

S111217095

Date: 01/30/2019

Monitoring Report - Other Action:

Global Id: T0608501640 Action Type: **RESPONSE** Date: 11/30/2012

Action: Other Report / Document

Global Id: T0608501640 Action Type: **RESPONSE** Date: 12/20/1995

Soil and Water Investigation Report Action:

Global Id: T0608501640 Action Type: **RESPONSE** Date: 07/02/1998

Action: Other Report / Document

Global Id: T0608501640 **ENFORCEMENT** Action Type: Date: 01/25/1993

Action: Notice of Responsibility - #39888

Global Id: T0608501640 Action Type: **ENFORCEMENT** Date: 06/22/1999 Action: Staff Letter - #26731

Global Id: T0608501640

Action Type: **ENFORCEMENT** 10/01/1999 Date: Staff Letter - #26735 Action:

Global Id: T0608501640 Action Type: **ENFORCEMENT** Date: 12/09/1999 Action: Staff Letter - #26737

T0608501640 Global Id: Action Type: **ENFORCEMENT** Date: 01/11/2001

Action: Staff Letter - #26739

Global Id: T0608501640 Action Type: **ENFORCEMENT** Date: 05/22/2001

Action: Staff Letter - #26744

Global Id: T0608501640 Action Type: **RESPONSE** Date: 06/03/2005

Action: Other Report / Document

Global Id: T0608501640 Action Type: RESPONSE Date: 09/07/2018

Action: Site Assessment Report

Direction Distance

EDR ID Number Elevation Site Database(s) **EPA ID Number**

AT&T CALIFORNIA - N1011 (Continued)

S111217095

Global Id: T0608501640 **RESPONSE** Action Type: 01/01/1993 Date: Action: Correspondence

Global Id: T0608501640 **RESPONSE** Action Type: Date: 06/03/2005

Action: Other Report / Document

T0608501640 Global Id: **RESPONSE** Action Type: 05/06/2020 Date: Action: Correspondence

Global Id: T0608501640 **RESPONSE** Action Type: Date: 12/19/2008

Action: CAP/RAP - Other Report

Global Id: T0608501640 **RESPONSE** Action Type: Date: 04/30/2019

Action: Monitoring Report - Semi-Annually

Global Id: T0608501640 Action Type: **RESPONSE** Date: 10/30/2019

Action: Monitoring Report - Semi-Annually

Global Id: T0608501640 Action Type: **RESPONSE** Date: 04/30/2020

Action: Monitoring Report - Semi-Annually

Global Id: T0608501640 Action Type: **RESPONSE** Date: 03/13/1992

Unauthorized Release Form Action:

T0608501640 Global Id: Action Type: **RESPONSE** Date: 12/17/2010

Other Report / Document Action:

Global Id: T0608501640 Action Type: **RESPONSE** Date: 12/30/1992

Action: Tank Removal Report / UST Sampling Report

T0608501640 Global Id: Action Type: **RESPONSE** 10/30/2020 Date:

Action: Monitoring Report - Semi-Annually

Global Id: T0608501640 Action Type: **RESPONSE**

Direction Distance

EDR ID Number Elevation Site Database(s) **EPA ID Number**

AT&T CALIFORNIA - N1011 (Continued)

S111217095

Date: 04/30/2021

Action: Monitoring Report - Semi-Annually

Global Id: T0608501640 Action Type: **RESPONSE** Date: 03/01/2011

Action: Soil and Water Investigation Workplan - Regulator Responded

Global Id: T0608501640 Action Type: **RESPONSE** Date: 12/21/2012

Soil and Water Investigation Workplan - Regulator Responded Action:

Global Id: T0608501640 Action Type: **RESPONSE** Date: 02/15/2013

Action: Soil and Water Investigation Workplan - Addendum - Regulator Responded

Global Id: T0608501640 **RESPONSE** Action Type: 02/15/2013 Date:

Action: Other Report / Document - Regulator Responded

Global Id: T0608501640 Action Type: **RESPONSE** Date: 09/12/2014

Action: Pilot Study / Treatability Workplan - Regulator Responded

Global Id: T0608501640 **RESPONSE** Action Type: Date: 06/20/2014

Action: Other Report / Document - Regulator Responded

Global Id: T0608501640 **ENFORCEMENT** Action Type: Date: 12/19/2011 Action: Staff Letter

T0608501640 Global Id: Action Type: Other Date: 03/04/1992 Action: Leak Discovery

Global Id: T0608501640 **RESPONSE** Action Type: Date: 08/20/2011

Action: Soil and Water Investigation Report

Global Id: T0608501640 **RESPONSE** Action Type: Date: 02/09/2018

Action: Site Assessment Report - Regulator Responded

Global Id: T0608501640 Action Type: RESPONSE 08/15/2017 Date:

Action: Soil and Water Investigation Workplan - Regulator Responded

Direction Distance

Elevation Site Database(s) EPA ID Number

AT&T CALIFORNIA - N1011 (Continued)

S111217095

EDR ID Number

 Global Id:
 T0608501640

 Action Type:
 RESPONSE

 Date:
 04/30/2018

Action: Monitoring Report - Semi-Annually - Regulator Responded

 Global Id:
 T0608501640

 Action Type:
 RESPONSE

 Date:
 10/30/2018

Action: Monitoring Report - Semi-Annually - Regulator Responded

Global Id: T0608501640
Action Type: RESPONSE
Date: 05/18/2018

Action: Other Workplan - Regulator Responded

 Global Id:
 T0608501640

 Action Type:
 REMEDIATION

 Date:
 10/01/1992

 Action:
 Excavation

Global Id: T0608501640
Action Type: REMEDIATION
Date: 07/01/2001

Action: In Situ Biological Treatment

 Global Id:
 T0608501640

 Action Type:
 ENFORCEMENT

 Date:
 12/12/2012

 Action:
 Staff Letter

 Global Id:
 T0608501640

 Action Type:
 ENFORCEMENT

 Date:
 06/03/2005

 Action:
 Other Report

 Global Id:
 T0608501640

 Action Type:
 Other

 Date:
 10/01/1992

 Action:
 Leak Stopped

 Global Id:
 T0608501640

 Action Type:
 RESPONSE

 Date:
 06/29/2012

Action: CAP/RAP - Other Report

LUST:

Global Id: T0608501640

Status: Open - Case Begin Date

Status Date: 03/13/1992

Global Id: T0608501640

Status: Open - Site Assessment

Status Date: 03/13/1992

Global Id: T0608501640

Status: Open - Site Assessment

Status Date: 06/01/1995

Direction Distance

Elevation Site Database(s) EPA ID Number

AT&T CALIFORNIA - N1011 (Continued)

S111217095

EDR ID Number

Global Id: T0608501640
Status: Open - Remediation

Status Date: 06/24/2014

Global Id: T0608501640

Status: Open - Assessment & Interim Remedial Action

Status Date: 02/09/2018

Global Id: T0608501640

Status: Open - Assessment & Interim Remedial Action

Status Date: 02/14/2018

Global Id: T0608501640

Status: Open - Verification Monitoring

Status Date: 10/05/2018

CORTESE:

Name: PACIFIC BELL - 95 S ALMADEN

Address: 95 S. ALMADEN AVE. City, State, Zip: SAN JOSE, CA 95113

Region: CORTESE
Envirostor Id: Not reported
Global ID: T0608501640

Site/Facility Type: LUST CLEANUP SITE

Cleanup Status: OPEN - VERIFICATION MONITORING

Status Date: Not reported Site Code: Not reported Latitude: Not reported Not reported Longitude: Owner: Not reported Not reported Enf Type: Swat R: Not reported Flag: active Order No:

Order No:

Waste Discharge System No:

Effective Date:

Region 2:

WID Id:

Solid Waste Id No:

Waste Management Uit Name:

Not reported

Not reported

Not reported

Not reported

Not reported

Not reported

Active Open

CUPA SANTA CLARA:

Name: AT&T CALIFORNIA - N1011
Address: 95 S ALMADEN AV
City,State,Zip: SAN JOSE, CA 95113
Region: SANTA CLARA

PE#: 2399

Program Description: UNDERGROUND STORAGE TANK PROGRAM RECORD

 Latitude:
 37.332847

 Longitude:
 -121.892777

 Record ID:
 PR0398131

 Facility ID:
 FA0258003

Name: AT&T CALIFORNIA - N1011

Direction Distance

Elevation Site Database(s) EPA ID Number

AT&T CALIFORNIA - N1011 (Continued)

S111217095

EDR ID Number

Address: 95 S ALMADEN AV
City,State,Zip: SAN JOSE, CA 95113
Region: SANTA CLARA

PE#: 2205

Program Description: GENERATES 100 KG YR TO <5 TONS/YR

 Latitude:
 37.332847

 Longitude:
 -121.892777

 Record ID:
 PR0377622

 Facility ID:
 FA0258003

Name: AT&T CALIFORNIA - N1011
Address: 95 S ALMADEN AV
City,State,Zip: SAN JOSE, CA 95113
Region: SANTA CLARA

PE#: 2011

Program Description: APSA FACILITY-SPCC TEMPLATE (<10,000 GAL CAP)

 Latitude:
 37.332847

 Longitude:
 -121.892777

 Record ID:
 PR0437249

 Facility ID:
 FA0258003

Name: AT&T CALIFORNIA - N1011
Address: 95 S ALMADEN AV
City,State,Zip: SAN JOSE, CA 95113
Region: SANTA CLARA
PE#: Not reported

Program Description: HMBP FACILITY, 4-6 CHEMICALS

 Latitude:
 37.332847

 Longitude:
 -121.892777

 Record ID:
 PR0396992

 Facility ID:
 FA0258003

SAN JOSE HAZMAT:

Name: OUT OF BUSINESS (A T & T CORP - CAK166)

Address: 95 S ALMADEN AV City,State,Zip: SAN JOSE, CA 95113

Region: SAN JOSE File Num: 409639

Class: Misc. Complex firms and labs

Name: T-MOBILE ID#SF04517A Address: 95 S ALMADEN AV City,State,Zip: SAN JOSE, CA 95113

Region: SAN JOSE File Num: 600180

Class: Auto Wrecking/Misc Simple Facility

CERS:

Name: PACIFIC BELL - 95 S ALMADEN Address: 95 S. ALMADEN AVE.

City, State, Zip: SAN JOSE, CA 95113

 Site ID:
 197456

 CERS ID:
 T0608501640

CERS Description: Leaking Underground Storage Tank Cleanup Site

Affiliation:

Affiliation Type Desc: Local Agency Caseworker

Direction Distance

EDR ID Number Elevation Site Database(s) **EPA ID Number**

AT&T CALIFORNIA - N1011 (Continued)

S111217095

Entity Name: TRAVIS L. FLORA - SANTA CLARA COUNTY LOP

Entity Title: Not reported Affiliation Address: 1555 Berger Dr. Affiliation City: SAN JOSE Affiliation State: CA

Affiliation Country: Not reported Affiliation Zip: Not reported 4089183486 Affiliation Phone:

Affiliation Type Desc: Regional Board Caseworker

Entity Name: Regional Water Board - SAN FRANCISCO BAY RWQCB (REGION 2)

Entity Title: Not reported

Affiliation Address: 1515 CLAY ST SUITE 1400

Affiliation City: OAKLAND Affiliation State:

Affiliation Country: Not reported Affiliation Zip: Not reported Affiliation Phone: Not reported

2

181 **DIOCESE OF SAN JOSE** LUST S101309208 SE **80 S MARKET ST HIST LUST** N/A SAN JOSE, CA 95113

1/4-1/2 0.484 mi. 2554 ft.

Cortese **HIST CORTESE CERS**

Relative: LUST REG 2: Higher Region:

Facility Id: Not reported Actual: Facility Status: Case Closed 93 ft. Case Number: 07S1E08N01f How Discovered: Not reported Leak Cause: Not reported

Leak Source: Not reported Date Leak Confirmed: Not reported Oversight Program: LUST

Prelim. Site Assesment Wokplan Submitted: Not reported Preliminary Site Assesment Began: 2/28/1989 Pollution Characterization Began: 3/30/1989 Pollution Remediation Plan Submitted: Not reported Date Remediation Action Underway: Not reported Date Post Remedial Action Monitoring Began: Not reported

LUST SANTA CLARA:

Name: DIOCESE OF SAN JOSE Address: 80 S MARKET ST City,State,Zip: SAN JOSE, CA SANTA CLARA Region: SCVWD ID: 07S1E08N01F Date Closed: 05/22/2001 07S1E08N01F EDR Link ID:

LUST:

Name: DIOCESE OF SAN JOSE Address: 80 S MARKET ST City,State,Zip: SAN JOSE, CA 95113

Lead Agency: SANTA CLARA COUNTY LOP

Direction Distance

EDR ID Number Elevation Site Database(s) **EPA ID Number**

DIOCESE OF SAN JOSE (Continued)

S101309208

Case Type: LUST Cleanup Site

Geo Track: http://geotracker.waterboards.ca.gov/profile_report.asp?global_id=T0608500516

Global Id: T0608500516 Latitude: 37.334196 Longitude: -121.889972

Completed - Case Closed Status:

Status Date: 05/22/2001 Case Worker: UST RB Case Number: Not reported

Local Agency: SANTA CLARA COUNTY LOP

File Location: All Files are on GeoTracker or in the Local Agency Database

Local Case Number: Not reported

Other Groundwater (uses other than drinking water) Potential Media Affect:

Potential Contaminants of Concern: Heating Oil / Fuel Oil

Site History: Not reported

LUST:

Global Id: T0608500516

Contact Type: Regional Board Caseworker Contact Name: Regional Water Board

SAN FRANCISCO BAY RWQCB (REGION 2) Organization Name:

Address: 1515 CLAY ST SUITE 1400

City: **OAKLAND** Email: Not reported Phone Number: Not reported

Global Id: T0608500516

Local Agency Caseworker Contact Type: **UST CASE WORKER** Contact Name: SANTA CLARA COUNTY LOP Organization Name: 1555 Berger Drive, Suite 300 Address:

City: SAN JOSE Email: Not reported 4089183400 Phone Number:

LUST:

Global Id: T0608500516 Action Type: **ENFORCEMENT** Date: 06/03/2005 Action: Other Report

Global Id: T0608500516 Action Type: Other 06/11/1998 Date: Action: Leak Reported

Global Id: T0608500516 Action Type: **ENFORCEMENT** Date: 01/23/1996

Action: Notice of Responsibility - #39886

Global Id: T0608500516 **ENFORCEMENT** Action Type: Date: 06/11/1998 Action: Staff Letter - #26710

Global Id: T0608500516

Direction Distance Elevation

stance EDR ID Number evation Site Database(s) EPA ID Number

DIOCESE OF SAN JOSE (Continued)

S101309208

Action Type: ENFORCEMENT
Date: 10/23/1990
Action: Staff Letter - #26715

 Global Id:
 T0608500516

 Action Type:
 ENFORCEMENT

 Date:
 05/06/1996

 Action:
 Staff Letter - #26719

 Global Id:
 T0608500516

 Action Type:
 ENFORCEMENT

 Date:
 09/06/2000

 Action:
 Staff Letter - #26723

 Global Id:
 T0608500516

 Action Type:
 ENFORCEMENT

 Date:
 06/17/2000

 Action:
 Staff Letter - #26721

Global Id: T0608500516
Action Type: ENFORCEMENT
Date: 10/01/1990

Action: Warning Letter - #26714

 Global Id:
 T0608500516

 Action Type:
 ENFORCEMENT

 Date:
 03/23/1991

 Action:
 Staff Letter - #26717

 Global Id:
 T0608500516

 Action Type:
 ENFORCEMENT

 Date:
 08/18/1989

Action: Staff Letter - #26712

 Global Id:
 T0608500516

 Action Type:
 RESPONSE

 Date:
 01/03/2001

Action: Soil and Water Investigation Report

 Global Id:
 T0608500516

 Action Type:
 RESPONSE

 Date:
 07/03/1989

Action: Unauthorized Release Form

 Global Id:
 T0608500516

 Action Type:
 RESPONSE

 Date:
 01/01/1989

 Action:
 Correspondence

 Global Id:
 T0608500516

 Action Type:
 RESPONSE

 Date:
 06/03/2005

Action: Other Report / Document

 Global Id:
 T0608500516

 Action Type:
 RESPONSE

 Date:
 09/12/2000

Direction Distance

Elevation Site Database(s) EPA ID Number

DIOCESE OF SAN JOSE (Continued)

S101309208

EDR ID Number

Action: Other Workplan

 Global Id:
 T0608500516

 Action Type:
 RESPONSE

 Date:
 04/07/1990

Action: Other Report / Document

Global Id: T0608500516
Action Type: RESPONSE
Date: 06/03/2005

Action: Other Report / Document

 Global Id:
 T0608500516

 Action Type:
 RESPONSE

 Date:
 04/13/1989

Action: Tank Removal Report / UST Sampling Report

 Global Id:
 T0608500516

 Action Type:
 RESPONSE

 Date:
 10/02/1989

Action: Soil and Water Investigation Workplan

 Global Id:
 T0608500516

 Action Type:
 REMEDIATION

 Date:
 04/04/1989

 Action:
 Excavation

 Global Id:
 T0608500516

 Action Type:
 RESPONSE

 Date:
 06/11/1998

Action: Other Report / Document

 Global Id:
 T0608500516

 Action Type:
 RESPONSE

 Date:
 01/21/1991

Action: Soil and Water Investigation Report

 Global Id:
 T0608500516

 Action Type:
 RESPONSE

 Date:
 06/20/1996

Action: Soil and Water Investigation Workplan

 Global Id:
 T0608500516

 Action Type:
 RESPONSE

 Date:
 12/05/2000

Action: Preliminary Site Assessment Report

 Global Id:
 T0608500516

 Action Type:
 RESPONSE

 Date:
 08/01/2000

Action: Soil and Water Investigation Workplan

Global Id: T0608500516
Action Type: RESPONSE
Date: 06/21/1991

Action: Soil and Water Investigation Report

Direction Distance Elevation

nce EDR ID Number tition Site Database(s) EPA ID Number

DIOCESE OF SAN JOSE (Continued)

S101309208

LUST:

Global Id: T0608500516

Status: Open - Case Begin Date

Status Date: 02/28/1989

Global Id: T0608500516

Status: Open - Site Assessment

Status Date: 02/28/1989

Global Id: T0608500516

Status: Open - Site Assessment

Status Date: 03/30/1989

Global Id: T0608500516

Status: Completed - Case Closed

Status Date: 05/22/2001

HIST LUST SANTA CLARA:

Name: Diocese Of San Jose
Address: 80 S Market St
City: San Jose
Region: SANTA CLARA
Region Code: 2

SCVWD ID: 07S1E08N01 Oversite Agency: SCVWD

Date Listed: 1999-01-01 00:00:00 Closed Date: 2001-05-22 00:00:00

CORTESE:

File Name:

Name:DIOCESE OF SAN JOSEAddress:80 S MARKET STCity,State,Zip:SAN JOSE, CA 95113

Region: CORTESE
Envirostor Id: Not reported
Global ID: T0608500516

Site/Facility Type: LUST CLEANUP SITE

Cleanup Status: COMPLETED - CASE CLOSED

Active Open

Status Date: Not reported Site Code: Not reported Latitude: Not reported Longitude: Not reported Not reported Owner: Enf Type: Not reported Swat R: Not reported Flag: active Not reported Order No: Waste Discharge System No: Not reported Not reported Effective Date: Region 2: Not reported WID Id: Not reported Solid Waste Id No: Not reported Waste Management Uit Name: Not reported

Direction Distance

EDR ID Number Elevation Site Database(s) **EPA ID Number**

DIOCESE OF SAN JOSE (Continued)

S101309208

HIST CORTESE:

DIOCESE OF SAN JOSE edr_fname:

edr_fadd1: 80 MARKET City,State,Zip: SAN JOSE, CA Region: **CORTESE** Facility County Code: 43

LTNKA Reg By: 43-0470 Reg Id:

CERS:

DIOCESE OF SAN JOSE Name: Address: 80 S MARKET ST City,State,Zip: SAN JOSE, CA 95113

Site ID: 213682 CERS ID: T0608500516

CERS Description: Leaking Underground Storage Tank Cleanup Site

Affiliation:

Affiliation Type Desc: Local Agency Caseworker

Entity Name: UST CASE WORKER - SANTA CLARA COUNTY LOP

Entity Title: Not reported

Affiliation Address: 1555 Berger Drive, Suite 300

Affiliation City: SAN JOSE Affiliation State: CA

Affiliation Country: Not reported Affiliation Zip: Not reported Affiliation Phone: 4089183400

Affiliation Type Desc: Regional Board Caseworker

Entity Name: Regional Water Board - SAN FRANCISCO BAY RWQCB (REGION 2)

Entity Title: Not reported

Affiliation Address: 1515 CLAY ST SUITE 1400

Affiliation City: OAKLAND Affiliation State: CA

Affiliation Country: Not reported Affiliation Zip: Not reported Affiliation Phone: Not reported

HARDCASTLE AUTOTHON RCRA-SQG 1000185161 LUST CAD029290467

WNW **590 COLEMAN AVE** 1/4-1/2 SAN JOSE, CA 95110 0.484 mi.

182

HIST LUST FINDS 2556 ft. **ECHO** Cortese Relative: **EMI** Lower **HAZNET** Actual: **HIST CORTESE** 77 ft. **HAZMAT**

CERS HWTS

RCRA-SQG:

Date Form Received by Agency: 1986-07-08 00:00:00.0

Handler Name: HARDCASTLE AUTOTHON

Handler Address: 590 COLEMAN AVE Handler City, State, Zip: SAN JOSE, CA 95110

Distance Elevation Site EDR ID Number

Database(s) EPA ID Number

HARDCASTLE AUTOTHON (Continued)

1000185161

EPA ID: CAD029290467

Contact Name: ENVIRONMENTAL MANAGER

Contact Address:590 COLEMAN AVEContact City, State, Zip:SAN JOSE, CA 95110Contact Telephone:408-292-1488

Contact Feephone. 406-292-146
Contact Fax: Not reported
Contact Email: Not reported
Contact Title: Not reported
EPA Region: 09

Land Type: Other
Federal Waste Generator Description: Small Quantity Generator

Non-Notifier: Not reported
Biennial Report Cycle: Not reported
Accessibility: Not reported
Active Site Indicator: Handler Activities

State District: CA
State District: 2

Mailing Address:590 COLEMAN AVEMailing City,State,Zip:SAN JOSE, CA 95110Owner Name:JAMES ALVES

Owner Type: Private

Operator Name: NOT REQUIRED

Operator Type: Private Short-Term Generator Activity: No Importer Activity: No Mixed Waste Generator: Nο Transporter Activity: Nο Transfer Facility Activity: No Recycler Activity with Storage: No Small Quantity On-Site Burner Exemption: No Smelting Melting and Refining Furnace Exemption: Nο **Underground Injection Control:** No Off-Site Waste Receipt: No Universal Waste Indicator: No Universal Waste Destination Facility: No

Federal Universal Waste:

Active Site Fed-Reg Treatment Storage and Disposal Facility:

Active Site Converter Treatment storage and Disposal Facility:

Active Site State-Reg Treatment Storage and Disposal Facility:

Not reported

Not reported

Not reported

Active Site State-Reg Handler: -

Federal Facility Indicator: Not reported

Hazardous Secondary Material Indicator: NN

Sub-Part K Indicator: Not reported

Commercial TSD Indicator: No

Treatment Storage and Disposal Type:

2018 GPRA Permit Baseline:

Not on the Baseline

2018 GPRA Renewals Baseline:

Not on the Baseline

Permit Renewals Workload Universe:

Permit Workload Universe:

Permit Progress Universe:

Post-Closure Workload Universe:

Not reported

202 GPRA Corrective Action Baseline:

Corrective Action Workload Universe:

No Subject to Corrective Action Universe:

No Non-TSDFs Where RCRA CA has Been Imposed Universe:

No TSDFs Potentially Subject to CA Under 3004 (u)/(v) Universe:

No

Direction Distance

EDR ID Number Elevation Site Database(s) **EPA ID Number**

HARDCASTLE AUTOTHON (Continued)

1000185161

TSDFs Only Subject to CA under Discretionary Auth Universe: No

No NCAPS ranking Corrective Action Priority Ranking:

Environmental Control Indicator: No Institutional Control Indicator: No Human Exposure Controls Indicator: N/A Groundwater Controls Indicator: N/A

Operating TSDF Universe: Not reported Full Enforcement Universe: Not reported

Significant Non-Complier Universe: No Unaddressed Significant Non-Complier Universe: No Addressed Significant Non-Complier Universe: No Significant Non-Complier With a Compliance Schedule Universe: No

Financial Assurance Required: Not reported

Handler Date of Last Change: 2002-06-27 03:23:01.0

Recognized Trader-Importer: No Recognized Trader-Exporter: No Importer of Spent Lead Acid Batteries: No Exporter of Spent Lead Acid Batteries: No

Recycler Activity Without Storage: Not reported Manifest Broker: Not reported Sub-Part P Indicator: Not reported

Handler - Owner Operator:

Owner/Operator Indicator: Owner Owner/Operator Name: JAMES ALVES Legal Status: Private Date Became Current: Not reported Date Ended Current: Not reported **NOT REQUIRED** Owner/Operator Address:

Owner/Operator City, State, Zip: NOT REQUIRED, ME 99999

Owner/Operator Telephone: 415-555-1212 Owner/Operator Telephone Ext: Not reported Owner/Operator Fax: Not reported Owner/Operator Email: Not reported

Owner/Operator Indicator: Operator Owner/Operator Name: **NOT REQUIRED**

Legal Status: Private Date Became Current: Not reported Date Ended Current: Not reported Owner/Operator Address: **NOT REQUIRED**

Owner/Operator City, State, Zip: NOT REQUIRED, ME 99999

Owner/Operator Telephone: 415-555-1212 Owner/Operator Telephone Ext: Not reported Owner/Operator Fax: Not reported Owner/Operator Email: Not reported

Historic Generators:

Receive Date: 1986-07-08 00:00:00.0

Handler Name: HARDCASTLE AUTOTHON

Federal Waste Generator Description: **Small Quantity Generator**

State District Owner: CA Large Quantity Handler of Universal Waste: No Recognized Trader Importer: No Recognized Trader Exporter: No

Direction Distance

Elevation Site Database(s) **EPA ID Number**

HARDCASTLE AUTOTHON (Continued)

1000185161

EDR ID Number

Spent Lead Acid Battery Importer: No Spent Lead Acid Battery Exporter: No Current Record: Yes

Non Storage Recycler Activity: Not reported Electronic Manifest Broker: Not reported

List of NAICS Codes and Descriptions:

NAICS Code:

NAICS Description: AUTOMOTIVE BODY, PAINT, AND INTERIOR REPAIR AND MAINTENANCE

Facility Has Received Notices of Violations:

Violations: No Violations Found

Evaluation Action Summary:

No Evaluations Found **Evaluations:**

LUST REG 2:

2 Region:

Facility Id: Not reported Facility Status: Case Closed 07S1E07F01f Case Number: How Discovered: Not reported Leak Cause: Not reported Leak Source: Not reported Date Leak Confirmed: Not reported Oversight Program: LUST

Prelim. Site Assesment Wokplan Submitted: Not reported Preliminary Site Assesment Began: Not reported Pollution Characterization Began: Not reported Pollution Remediation Plan Submitted: Not reported Date Remediation Action Underway: Not reported Date Post Remedial Action Monitoring Began: Not reported

LUST SANTA CLARA:

Name: HARDCASTLE AUTOTHON Address: 590 COLEMAN AVE SAN JOSE, CA City,State,Zip: SANTA CLARA Region: SCVWD ID: 07S1E07F01F Date Closed: 12/29/1995 EDR Link ID: 07S1E07F01F

LUST:

Name: HARDCASTLE AUTOTHON Address: 590 COLEMAN AVE City,State,Zip: SAN JOSE, CA 95110 SANTA CLARA COUNTY LOP Lead Agency:

Case Type: LUST Cleanup Site

Geo Track: http://geotracker.waterboards.ca.gov/profile_report.asp?global_id=T0608500708

Global Id: T0608500708 Latitude: 37.341018 -121.90614 Lonaitude:

Status: Completed - Case Closed

Direction Distance

Elevation Site Database(s) EPA ID Number

HARDCASTLE AUTOTHON (Continued)

1000185161

EDR ID Number

Status Date: 12/29/1995
Case Worker: UST
RB Case Number: Not reported

Local Agency: SANTA CLARA COUNTY LOP

File Location: All Files are on GeoTracker or in the Local Agency Database

Local Case Number: Not reported Potential Media Affect: Soil Potential Contaminants of Concern: Gasoline Site History: Not reported

LUST:

Global Id: T0608500708

Contact Type: Regional Board Caseworker
Contact Name: Regional Water Board

Organization Name: SAN FRANCISCO BAY RWQCB (REGION 2)

Address: 1515 CLAY ST SUITE 1400

City: OAKLAND
Email: Not reported
Phone Number: Not reported

Global Id: T0608500708

Contact Type: Local Agency Caseworker
Contact Name: UST CASE WORKER
Organization Name: SANTA CLARA COUNTY LOP
Address: 1555 Berger Drive, Suite 300

City: SAN JOSE
Email: Not reported
Phone Number: 4089183400

LUST:

Global Id: T0608500708
Action Type: ENFORCEMENT
Date: 12/29/1995

Action: Closure/No Further Action Letter

 Global Id:
 T0608500708

 Action Type:
 Other

 Date:
 11/29/1995

 Action:
 Leak Reported

 Global Id:
 T0608500708

 Action Type:
 RESPONSE

 Date:
 12/29/1995

Action: Other Report / Document

LUST:

Global Id: T0608500708

Status: Open - Case Begin Date

Status Date: 11/29/1995

Global Id: T0608500708

Status: Completed - Case Closed

Status Date: 12/29/1995

HIST LUST SANTA CLARA:

Direction Distance

Elevation Site Database(s) **EPA ID Number**

HARDCASTLE AUTOTHON (Continued)

1000185161

EDR ID Number

Name: Hardcastle Autothon 590 Coleman Ave Address: City: San Jose SANTA CLARA Region:

Region Code:

07S1E07F01 SCVWD ID: Oversite Agency: SCVWD

Date Listed: 1995-12-29 00:00:00 Closed Date: 1995-12-29 00:00:00

FINDS:

Registry ID: 110001152314

Click Here:

Environmental Interest/Information System:

RCRAInfo is a national information system that supports the Resource Conservation and Recovery Act (RCRA) program through the tracking of events and activities related to facilities that generate, transport, and treat, store, or dispose of hazardous waste. RCRAInfo allows RCRA program staff to track the notification, permit, compliance, and

corrective action activities required under RCRA.

STATE MASTER

Click this hyperlink while viewing on your computer to access additional FINDS: detail in the EDR Site Report.

ECHO:

Envid: 1000185161 Registry ID: 110001152314

DFR URL: http://echo.epa.gov/detailed-facility-report?fid=110001152314

Name: HARDCASTLE AUTOTHON Address: 590 COLEMAN AVENUE City, State, Zip: SAN JOSE, CA 95110

CORTESE:

Name: HARDCASTLE AUTOTHON Address: 590 COLEMAN AVE SAN JOSE, CA 95110 City, State, Zip:

Region: CORTESE Envirostor Id: Not reported Global ID: T0608500708

Site/Facility Type: LUST CLEANUP SITE

Cleanup Status: **COMPLETED - CASE CLOSED**

Status Date: Not reported Site Code: Not reported Latitude: Not reported Longitude: Not reported Owner: Not reported Enf Type: Not reported Swat R: Not reported Flag: active Order No: Not reported Waste Discharge System No: Not reported

Effective Date: Not reported Region 2: Not reported WID Id: Not reported

Direction Distance

Elevation Site Database(s) EPA ID Number

HARDCASTLE AUTOTHON (Continued)

1000185161

EDR ID Number

Solid Waste Id No: Not reported Waste Management Uit Name: Not reported File Name: Active Open

EMI:

Name: HARDCASTLE AUTOTHON Address: 590 COLEMAN AVENUE City, State, Zip: SAN JOSE, CA 95110

 Year:
 1990

 County Code:
 43

 Air Basin:
 SF

 Facility ID:
 5959

 Air District Name:
 BA

 SIC Code:
 7532

Air District Name:

Community Health Air Pollution Info System:

Consolidated Emission Reporting Rule:

BAY AREA AQMD

Not reported

Not reported

Total Organic Hydrocarbon Gases Tons/Yr: 2
Reactive Organic Gases Tons/Yr: 2
Carbon Monoxide Emissions Tons/Yr: 0
NOX - Oxides of Nitrogen Tons/Yr: 0
SOX - Oxides of Sulphur Tons/Yr: 0
Particulate Matter Tons/Yr: 0
Part. Matter 10 Micrometers and Smllr Tons/Yr:0

Name: HARDCASTLE AUTOTHON Address: 590 COLEMAN AVENUE City, State, Zip: SAN JOSE, CA 95110

 Year:
 1995

 County Code:
 43

 Air Basin:
 SF

 Facility ID:
 5959

 Air District Name:
 BA

 SIC Code:
 7532

Air District Name: BAY AREA AQMD
Community Health Air Pollution Info System: Not reported
Consolidated Emission Reporting Rule: Not reported

Total Organic Hydrocarbon Gases Tons/Yr: 1
Reactive Organic Gases Tons/Yr: 0
Carbon Monoxide Emissions Tons/Yr: 0
NOX - Oxides of Nitrogen Tons/Yr: 0
SOX - Oxides of Sulphur Tons/Yr: 0
Particulate Matter Tons/Yr: 0
Part. Matter 10 Micrometers and Smllr Tons/Yr:0

Name:HARDCASTLE AUTOTHONAddress:590 COLEMAN AVENUECity,State,Zip:SAN JOSE, CA 95110

 Year:
 1996

 County Code:
 43

 Air Basin:
 SF

 Facility ID:
 5959

 Air District Name:
 BA

 SIC Code:
 7532

Air District Name:

Community Health Air Pollution Info System:

Consolidated Emission Reporting Rule:

BAY AREA AQMD

Not reported

Not reported

Direction Distance

EDR ID Number Elevation Site Database(s) **EPA ID Number**

HARDCASTLE AUTOTHON (Continued)

1000185161

Total Organic Hydrocarbon Gases Tons/Yr: 1 Reactive Organic Gases Tons/Yr: 1 Carbon Monoxide Emissions Tons/Yr: 0 NOX - Oxides of Nitrogen Tons/Yr: 0 SOX - Oxides of Sulphur Tons/Yr: 0 Particulate Matter Tons/Yr: Part. Matter 10 Micrometers and Smllr Tons/Yr:0

HARDCASTLE AUTOTHON Name: Address: 590 COLEMAN AVENUE City,State,Zip: SAN JOSE, CA 95110

1997 Year: County Code: 43 Air Basin: SF Facility ID: 5959 Air District Name: BA SIC Code: 7532

BAY AREA AQMD Air District Name: Community Health Air Pollution Info System: Not reported Consolidated Emission Reporting Rule: Not reported

Total Organic Hydrocarbon Gases Tons/Yr: Reactive Organic Gases Tons/Yr: 0 Carbon Monoxide Emissions Tons/Yr: 0 NOX - Oxides of Nitrogen Tons/Yr: 0 SOX - Oxides of Sulphur Tons/Yr: 0 Particulate Matter Tons/Yr: Λ Part. Matter 10 Micrometers and Smllr Tons/Yr:0

HARDCASTLE AUTOTHON Name: Address: 590 COLEMAN AVENUE City,State,Zip: SAN JOSE, CA 95110

Year: 1998 County Code: 43 Air Basin: SF Facility ID: 5959 Air District Name: BA SIC Code: 7532

Air District Name: **BAY AREA AQMD** Community Health Air Pollution Info System: Not reported Not reported Consolidated Emission Reporting Rule:

Total Organic Hydrocarbon Gases Tons/Yr: Reactive Organic Gases Tons/Yr: Carbon Monoxide Emissions Tons/Yr: 0 NOX - Oxides of Nitrogen Tons/Yr: 0 SOX - Oxides of Sulphur Tons/Yr: 0 Particulate Matter Tons/Yr: 0 Part. Matter 10 Micrometers and Smllr Tons/Yr:0

HARDCASTLE AUTOTHON Name: Address: 590 COLEMAN AVENUE City,State,Zip: SAN JOSE, CA 95110

Year: 1999 County Code: 43 Air Basin: SF Facility ID: 5959 Air District Name: BA SIC Code: 7532

Direction Distance

EDR ID Number Elevation Site Database(s) **EPA ID Number**

HARDCASTLE AUTOTHON (Continued)

1000185161

Air District Name: **BAY AREA AQMD** Community Health Air Pollution Info System: Not reported Consolidated Emission Reporting Rule: Not reported

Total Organic Hydrocarbon Gases Tons/Yr: Reactive Organic Gases Tons/Yr: Carbon Monoxide Emissions Tons/Yr: 0 NOX - Oxides of Nitrogen Tons/Yr: 0 SOX - Oxides of Sulphur Tons/Yr: 0 Particulate Matter Tons/Yr: 0 Part. Matter 10 Micrometers and Smllr Tons/Yr:0

HARDCASTLE AUTOTHON Name: Address: 590 COLEMAN AVENUE City, State, Zip: SAN JOSE, CA 95110

Year: 2000 County Code: 43 SF Air Basin: Facility ID: 5959 Air District Name: ВА SIC Code: 7532

Air District Name: BAY AREA AQMD Community Health Air Pollution Info System: Not reported Consolidated Emission Reporting Rule: Not reported

Total Organic Hydrocarbon Gases Tons/Yr: Reactive Organic Gases Tons/Yr: Carbon Monoxide Emissions Tons/Yr: 0 NOX - Oxides of Nitrogen Tons/Yr: 0 SOX - Oxides of Sulphur Tons/Yr: 0 Particulate Matter Tons/Yr: 0 Part. Matter 10 Micrometers and Smllr Tons/Yr:0

Name: HARDCASTLE AUTOTHON Address: 590 COLEMAN AVENUE City, State, Zip: SAN JOSE, CA 95110

2001 Year: County Code: 43 Air Basin: SF Facility ID: 5959 Air District Name: BA SIC Code: 7532

Air District Name: BAY AREA AQMD Community Health Air Pollution Info System: Not reported Consolidated Emission Reporting Rule: Not reported

Total Organic Hydrocarbon Gases Tons/Yr: Reactive Organic Gases Tons/Yr: 1 Carbon Monoxide Emissions Tons/Yr: 0 NOX - Oxides of Nitrogen Tons/Yr: 0 SOX - Oxides of Sulphur Tons/Yr: 0 Particulate Matter Tons/Yr: 0 Part. Matter 10 Micrometers and Smllr Tons/Yr:0

HARDCASTLE AUTOTHON Name: 590 COLEMAN AVENUE Address: City,State,Zip: SAN JOSE, CA 95110

Year: 2003 County Code: 43 Air Basin: SF

Direction Distance

Elevation Site Database(s) EPA ID Number

HARDCASTLE AUTOTHON (Continued)

1000185161

EDR ID Number

Facility ID: 5959
Air District Name: BA
SIC Code: 7532

Air District Name:

Community Health Air Pollution Info System:

Consolidated Emission Reporting Rule:

BAY AREA AQMD

Not reported

Not reported

Total Organic Hydrocarbon Gases Tons/Yr: 0
Reactive Organic Gases Tons/Yr: 0
Carbon Monoxide Emissions Tons/Yr: 0
NOX - Oxides of Nitrogen Tons/Yr: 0
SOX - Oxides of Sulphur Tons/Yr: 0
Particulate Matter Tons/Yr: 0
Part. Matter 10 Micrometers and Smllr Tons/Yr:0

Name: HARDCASTLE AUTOTHON Address: 590 COLEMAN AVENUE City, State, Zip: SAN JOSE, CA 95110

 Year:
 2004

 County Code:
 43

 Air Basin:
 SF

 Facility ID:
 5959

 Air District Name:
 BA

 SIC Code:
 7532

Air District Name:

Community Health Air Pollution Info System:

Consolidated Emission Reporting Rule:

Total Organic Hydrocarbon Gases Tons/Yr:

Reactive Organic Gases Tons/Yr:

BAY AREA AQMD

Not reported

Not reported

0.16

0.1489904

Carbon Monoxide Emissions Tons/Yr: 0
NOX - Oxides of Nitrogen Tons/Yr: 0
SOX - Oxides of Sulphur Tons/Yr: 0
Particulate Matter Tons/Yr: 0
Part. Matter 10 Micrometers and Smllr Tons/Yr:0

Name: HARDCASTLE AUTOTHON
Address: 590 COLEMAN AVENUE
City,State,Zip: SAN JOSE, CA 95110

 Year:
 2005

 County Code:
 43

 Air Basin:
 SF

 Facility ID:
 5959

 Air District Name:
 BA

 SIC Code:
 7532

Air District Name:

Community Health Air Pollution Info System:
Consolidated Emission Reporting Rule:
Total Organic Hydrocarbon Gases Tons/Yr:

BAY AREA AQMD
Not reported
Not reported
1.16

Reactive Organic Gases Tons/Yr: .1489904
Carbon Monoxide Emissions Tons/Yr: 0
NOX - Oxides of Nitrogen Tons/Yr: 0

SOX - Oxides of Sulphur Tons/Yr: 0
Particulate Matter Tons/Yr: 0
Part. Matter 10 Micrometers and Smllr Tons/Yr:0

Name: HARDCASTLE AUTOTHON Address: 590 COLEMAN AVENUE City, State, Zip: SAN JOSE, CA 95110

Direction Distance Elevation

evation Site Database(s) EPA ID Number

HARDCASTLE AUTOTHON (Continued)

1000185161

EDR ID Number

 Year:
 2006

 County Code:
 43

 Air Basin:
 SF

 Facility ID:
 5959

 Air District Name:
 BA

 SIC Code:
 7532

Air District Name:

Community Health Air Pollution Info System:

Consolidated Emission Reporting Rule:

Total Organic Hydrocarbon Gases Tons/Yr:

Reactive Organic Gases Tons/Yr:

Carbon Monoxide Emissions Tons/Yr:

NOX - Oxides of Nitrogen Tons/Yr:

BAY AREA AQMD

Not reported

171

1608946

0

0

NOX - Oxides of Nitrogen Tons/Yr: 0
SOX - Oxides of Sulphur Tons/Yr: 0
Particulate Matter Tons/Yr: 0
Part. Matter 10 Micrometers and Smllr Tons/Yr:0

Name:HARDCASTLE AUTOTHONAddress:590 COLEMAN AVENUECity,State,Zip:SAN JOSE, CA 95110

 Year:
 2007

 County Code:
 43

 Air Basin:
 SF

 Facility ID:
 5959

 Air District Name:
 BA

 SIC Code:
 7532

Air District Name:

Community Health Air Pollution Info System:

Consolidated Emission Reporting Rule:

Total Organic Hydrocarbon Gases Tons/Yr:

Reactive Organic Gases Tons/Yr:

Carbon Monoxide Emissions Tons/Yr:

BAY AREA AQMD

Not reported

171

1608946

0

NOX - Oxides of Nitrogen Tons/Yr: 0
SOX - Oxides of Sulphur Tons/Yr: 0
Particulate Matter Tons/Yr: 0
Part. Matter 10 Micrometers and Smllr Tons/Yr:0

Name:HARDCASTLE AUTOTHONAddress:590 COLEMAN AVENUECity,State,Zip:SAN JOSE, CA 95110

 Year:
 2008

 County Code:
 43

 Air Basin:
 SF

 Facility ID:
 5959

 Air District Name:
 BA

 SIC Code:
 7532

Air District Name:

Community Health Air Pollution Info System:
Consolidated Emission Reporting Rule:
Total Organic Hydrocarbon Gases Tons/Yr:

BAY AREA AQMD
Not reported
Not reported
171

Reactive Organic Gases Tons/Yr: .1608946
Carbon Monoxide Emissions Tons/Yr: 0

NOX - Oxides of Nitrogen Tons/Yr: 0
SOX - Oxides of Sulphur Tons/Yr: 0
Particulate Matter Tons/Yr: 0
Part. Matter 10 Micrometers and Smllr Tons/Yr:0

Direction Distance Elevation

stance EDR ID Number evation Site Database(s) EPA ID Number

HARDCASTLE AUTOTHON (Continued)

1000185161

Name: HARDCASTLE AUTOTHON
Address: 590 COLEMAN AVENUE
City,State,Zip: SAN JOSE, CA 95110

 Year:
 2009

 County Code:
 43

 Air Basin:
 SF

 Facility ID:
 5959

 Air District Name:
 BA

 SIC Code:
 7532

Air District Name: BAY AREA AQMD
Community Health Air Pollution Info System: Not reported
Consolidated Emission Reporting Rule: Not reported

Total Organic Hydrocarbon Gases Tons/Yr: 0.1710000000000001

Reactive Organic Gases Tons/Yr: 0.1608946

Carbon Monoxide Emissions Tons/Yr: 0
NOX - Oxides of Nitrogen Tons/Yr: 0
SOX - Oxides of Sulphur Tons/Yr: 0
Particulate Matter Tons/Yr: 0
Part. Matter 10 Micrometers and Smllr Tons/Yr:0

Name: HARDCASTLE AUTOTHON
Address: 590 COLEMAN AVENUE
City, State, Zip: SAN JOSE, CA 95110

 Year:
 2010

 County Code:
 43

 Air Basin:
 SF

 Facility ID:
 5959

 Air District Name:
 BA

 SIC Code:
 7532

Air District Name: BAY AREA AQMD
Community Health Air Pollution Info System: Not reported
Consolidated Emission Reporting Rule: Not reported

Total Organic Hydrocarbon Gases Tons/Yr: 0.1170000000000001

Reactive Organic Gases Tons/Yr: 0.1106818

Carbon Monoxide Emissions Tons/Yr: 0
NOX - Oxides of Nitrogen Tons/Yr: 0
SOX - Oxides of Sulphur Tons/Yr: 0
Particulate Matter Tons/Yr: 0
Part. Matter 10 Micrometers and Smllr Tons/Yr:0

Name: HARDCASTLE AUTOTHON
Address: 590 COLEMAN AVENUE
City,State,Zip: SAN JOSE, CA 95110

 Year:
 2011

 County Code:
 43

 Air Basin:
 SF

 Facility ID:
 5959

 Air District Name:
 BA

 SIC Code:
 7532

Air District Name:

Community Health Air Pollution Info System:
Consolidated Emission Reporting Rule:
Total Organic Hydrocarbon Gases Tons/Yr:

Reactive Organic Gases Tons/Yr:

BAY AREA AQMD
Not reported
Not reported
0.117
0.1106818

Carbon Monoxide Emissions Tons/Yr: 0
NOX - Oxides of Nitrogen Tons/Yr: 0
SOX - Oxides of Sulphur Tons/Yr: 0

Direction Distance

EDR ID Number Elevation Site Database(s) **EPA ID Number**

HARDCASTLE AUTOTHON (Continued)

1000185161

Particulate Matter Tons/Yr: Part. Matter 10 Micrometers and Smllr Tons/Yr:0

HARDCASTLE AUTOTHON Name: Address: 590 COLEMAN AVENUE SAN JOSE, CA 95110 City, State, Zip:

Year: 2012 County Code: 43 Air Basin: SF Facility ID: 5959 Air District Name: BA SIC Code: 7532

BAY AREA AQMD Air District Name: Community Health Air Pollution Info System: Not reported Consolidated Emission Reporting Rule: Not reported Total Organic Hydrocarbon Gases Tons/Yr: 0.117 Reactive Organic Gases Tons/Yr: 0.1106818

Carbon Monoxide Emissions Tons/Yr: 0 NOX - Oxides of Nitrogen Tons/Yr: 0 0 SOX - Oxides of Sulphur Tons/Yr: Particulate Matter Tons/Yr: O Part. Matter 10 Micrometers and Smllr Tons/Yr:0

Name: HARDCASTLE AUTOTHON Address: 590 COLEMAN AVENUE City,State,Zip: SAN JOSE, CA 95110

Year: 2013 County Code: 43 SF Air Basin: Facility ID: 5959 Air District Name: BA SIC Code: 7532

Air District Name: **BAY AREA AQMD** Community Health Air Pollution Info System: Not reported Consolidated Emission Reporting Rule: Not reported Total Organic Hydrocarbon Gases Tons/Yr: 0.117 Reactive Organic Gases Tons/Yr: 0.1106818

Carbon Monoxide Emissions Tons/Yr: 0 NOX - Oxides of Nitrogen Tons/Yr: 0 0 SOX - Oxides of Sulphur Tons/Yr: Particulate Matter Tons/Yr: 0 Part. Matter 10 Micrometers and Smllr Tons/Yr:0

HARDCASTLE AUTOTHON Name: 590 COLEMAN AVENUE Address: SAN JOSE, CA 95110 City,State,Zip:

Year: 2014 County Code: 43 Air Basin: SF Facility ID: 5959 Air District Name: BA SIC Code: 7532

BAY AREA AQMD Air District Name: Community Health Air Pollution Info System: Not reported Consolidated Emission Reporting Rule: Not reported Total Organic Hydrocarbon Gases Tons/Yr: 0.102589739

Reactive Organic Gases Tons/Yr:

Direction Distance

Elevation Site Database(s) EPA ID Number

HARDCASTLE AUTOTHON (Continued)

1000185161

EDR ID Number

Carbon Monoxide Emissions Tons/Yr: 0
NOX - Oxides of Nitrogen Tons/Yr: 0
SOX - Oxides of Sulphur Tons/Yr: 0
Particulate Matter Tons/Yr: 0
Part. Matter 10 Micrometers and Smllr Tons/Yr:0

Name:HARDCASTLE AUTOTHONAddress:590 COLEMAN AVENUECity,State,Zip:SAN JOSE, CA 95110

 Year:
 2015

 County Code:
 43

 Air Basin:
 SF

 Facility ID:
 5959

 Air District Name:
 BA

 SIC Code:
 7532

Air District Name:

Community Health Air Pollution Info System:

Consolidated Emission Reporting Rule:

Total Organic Hydrocarbon Gases Tons/Yr:

Not reported

Not reported

0.10258974

0.09896342

Carbon Monoxide Emissions Tons/Yr: 0
NOX - Oxides of Nitrogen Tons/Yr: 0
SOX - Oxides of Sulphur Tons/Yr: 0
Particulate Matter Tons/Yr: 0
Part. Matter 10 Micrometers and Smllr Tons/Yr:0

Name: HARDCASTLE AUTOTHON Address: 590 COLEMAN AVE City, State, Zip: SAN JOSE, CA 95110

 Year:
 2018

 County Code:
 43

 Air Basin:
 SF

 Facility ID:
 5959

 Air District Name:
 BA

 SIC Code:
 7532

BAY AREA AQMD Air District Name: Community Health Air Pollution Info System: Not reported Consolidated Emission Reporting Rule: Not reported Total Organic Hydrocarbon Gases Tons/Yr: 0.037200001 0.036749880988 Reactive Organic Gases Tons/Yr: Carbon Monoxide Emissions Tons/Yr: Not reported NOX - Oxides of Nitrogen Tons/Yr: Not reported SOX - Oxides of Sulphur Tons/Yr: Not reported Particulate Matter Tons/Yr: Not reported Part. Matter 10 Micrometers and Smllr Tons/Yr:Not reported

HAZNET:

Name: HARDCASTLE AUTO BODY INC.

Address: 590 COLEMAN AVE

Address 2: Not reported

City,State,Zip: SAN JOSE, CA 951100000

Contact: JAY BURNETTE
Telephone: 4082921490
Mailing Name: Not reported
Mailing Address: 590 COLEMAN AVE

Year: 2015

Direction Distance

Elevation Site Database(s) EPA ID Number

HARDCASTLE AUTOTHON (Continued)

1000185161

EDR ID Number

 Gepaid:
 CAD029290467

 TSD EPA ID:
 CAD008252405

CA Waste Code: 133 - Aqueous solution with total organic residues 10 percent or more Disposal Method: H061 - Fuel Blending Prior To Energy Recovery At Another Site

Tons: 0.1251

Year: 2015

 Gepaid:
 CAD029290467

 TSD EPA ID:
 CAD008252405

CA Waste Code: 214 - Unspecified solvent mixture Disposal Method: H020 - Solvents Recovery

Tons: 0.018

Year: 2012

 Gepaid:
 CAD029290467

 TSD EPA ID:
 CAD008252405

CA Waste Code: 214 - Unspecified solvent mixture Disposal Method: H020 - Solvents Recovery

Tons: 0.1008

Year: 2008

 Gepaid:
 CAD029290467

 TSD EPA ID:
 CAD008252405

CA Waste Code: 214 - Unspecified solvent mixture

Disposal Method: H061 - Fuel Blending Prior To Energy Recovery At Another Site

Tons: 0.126

Year: 2008

 Gepaid:
 CAD029290467

 TSD EPA ID:
 CAD008252405

CA Waste Code: 214 - Unspecified solvent mixture

Disposal Method: Tons: 0.252

 Year:
 2008

 Gepaid:
 CAD029290467

TSD EPA ID: CAD008252405
CA Waste Code: 214 - Unspecified sol

CA Waste Code: 214 - Unspecified solvent mixture
Disposal Method: H020 - Solvents Recovery

Tons: 0.252

Additional Info:

Year: 2008

Gen EPA ID: CAD029290467

 Shipment Date:
 20080919

 Creation Date:
 3/9/2009 18:30:21

 Receipt Date:
 20080925

 Manifest ID:
 003934636JJK

 Trans EPA ID:
 CAD008252405

Trans Name: PACIFIC COAST LACQUER

Trans 2 EPA ID: CAD008252405

Trans 2 Name: PACIFIC COAST LACQUER

TSDF EPA ID: CAD008252405

Trans Name: PACIFIC RESOURCE RECOVERY

TSDF Alt EPA ID: Not reported

Direction Distance

Elevation Site Database(s) EPA ID Number

HARDCASTLE AUTOTHON (Continued)

1000185161

EDR ID Number

TSDF Alt Name: Not reported

Waste Code Description: 214 - Unspecified solvent mixture

RCRA Code: F005

Meth Code: H061 - Fuel Blending Prior To Energy Recovery At Another Site

Quantity Tons: 0.126 Waste Quantity: 35 Quantity Unit: G Additional Code 1: F003 Additional Code 2: D001 Additional Code 3: Not reported Additional Code 4: Not reported Additional Code 5: Not reported

 Shipment Date:
 20080508

 Creation Date:
 8/28/2012 22:15:17

 Receipt Date:
 Not reported

 Manifest ID:
 004036364JJK

 Trans EPA ID:
 CAD008252405

Trans Name: PACIFIC COAST LACQUER

Trans 2 EPA ID: Not reported
Trans 2 Name: Not reported
TSDF EPA ID: CAD008252405

Trans Name: PACIFIC RESOURCE RECOVERY

TSDF Alt EPA ID: Not reported TSDF Alt Name: Not reported

Waste Code Description: 214 - Unspecified solvent mixture

RCRA Code: F005

Meth Code: - Not reported

Quantity Tons: 0.252

Waste Quantity: 70

Quantity Unit: G

Additional Code 1: F003

Additional Code 2: D001

Additional Code 1: F003
Additional Code 2: D001
Additional Code 3: Not reported
Additional Code 4: Not reported
Additional Code 5: Not reported

Shipment Date: 20080508

Creation Date: 10/13/2008 18:30:40

 Receipt Date:
 20080515

 Manifest ID:
 004036864JJK

 Trans EPA ID:
 CAD008252405

Trans Name: PACIFIC COAST LACQUER

Trans 2 EPA ID: CAD008252405

Trans 2 Name: PACIFIC COAST LACQUER

TSDF EPA ID: CAD008252405

Trans Name: PACIFIC RESOURCE RECOVERY

TSDF Alt EPA ID: Not reported TSDF Alt Name: Not reported

Waste Code Description: 214 - Unspecified solvent mixture

RCRA Code: F005

Meth Code: H020 - Solvents Recovery

Quantity Tons:0.252Waste Quantity:70Quantity Unit:GAdditional Code 1:F003Additional Code 2:D001

Direction Distance

Elevation Site Database(s) EPA ID Number

HARDCASTLE AUTOTHON (Continued)

1000185161

EDR ID Number

Additional Code 3: Not reported Additional Code 4: Not reported Additional Code 5: Not reported

Additional Info:

Year: 2012

Gen EPA ID: CAD029290467

Shipment Date: 20120113

Creation Date: 6/12/2012 20:30:09

 Receipt Date:
 20120117

 Manifest ID:
 008715186JJK

 Trans EPA ID:
 CAR000194837

Trans Name: PACIFIC COAST LACQUER

Trans 2 EPA ID: CAD008252405

Trans 2 Name: PACIFIC RESOURCE RECOVERY

TSDF EPA ID: CAD008252405

Trans Name: PACIFIC RESOURCE RECOVERY

TSDF Alt EPA ID: Not reported TSDF Alt Name: Not reported

Waste Code Description: 214 - Unspecified solvent mixture

RCRA Code: F005

Meth Code: H020 - Solvents Recovery

Quantity Tons: 0.1008 Waste Quantity: 28 Quantity Unit: G Additional Code 1: F003 Additional Code 2: D001 Additional Code 3: Not reported Additional Code 4: Not reported Additional Code 5: Not reported

Additional Info:

Year: 2015

Gen EPA ID: CAD029290467

 Shipment Date:
 20150119

 Creation Date:
 7/16/2015 22:15:08

 Receipt Date:
 20150122

 Manifest ID:
 013241993JJK

 Trans EPA ID:
 CAD008252405

Trans Name: PACIFIC RESOURCE RECOVERY SERVICES

Trans 2 EPA ID: Not reported
Trans 2 Name: Not reported
TSDF EPA ID: CAD008252405

Trans Name: PACIFIC RESOURCE RECOVERY SERVICES

TSDF Alt EPA ID: Not reported TSDF Alt Name: Not reported

Waste Code Description: 133 - Aqueous solution with 10% or more total organic residues

RCRA Code: Not reported

Meth Code: H061 - Fuel Blending Prior To Energy Recovery At Another Site

Quantity Tons:0.1251Waste Quantity:30Quantity Unit:G

Additional Code 1: Not reported Additional Code 2: Not reported

Direction Distance

Elevation Site Database(s) EPA ID Number

HARDCASTLE AUTOTHON (Continued)

1000185161

EDR ID Number

Additional Code 3: Not reported
Additional Code 4: Not reported
Additional Code 5: Not reported

Shipment Date: 20150119

 Creation Date:
 7/16/2015 22:15:08

 Receipt Date:
 20150122

 Manifest ID:
 013241993JJK

 Trans EPA ID:
 CAD008252405

Trans Name: PACIFIC RESOURCE RECOVERY SERVICES

Trans 2 EPA ID: Not reported
Trans 2 Name: Not reported
TSDF EPA ID: CAD008252405

Trans Name: PACIFIC RESOURCE RECOVERY SERVICES

TSDF Alt EPA ID: Not reported TSDF Alt Name: Not reported

Waste Code Description: 214 - Unspecified solvent mixture

RCRA Code: F005

Meth Code: H020 - Solvents Recovery

Quantity Tons:0.018Waste Quantity:5Quantity Unit:GAdditional Code 1:F003Additional Code 2:D001Additional Code 3:Not re

Additional Code 3: Not reported Additional Code 4: Not reported Additional Code 5: Not reported

HIST CORTESE:

edr_fname: HARDCASTLE AUTOTHON

edr_fadd1: 590 COLEMAN
City,State,Zip: SAN JOSE, CA
Region: CORTESE
Facility County Code: 43

Reg By: LTNKA
Reg Id: 43-0677

SAN JOSE HAZMAT:

Name: ROSE GARDEN AUTO CARE

Address: 590 COLEMAN AV B City,State,Zip: SAN JOSE, CA 95110

Region: SAN JOSE File Num: 410229 Class: Auto Repair

Name: HARDCASTLE AUTO BODY INC

Address: 590 COLEMAN AV City,State,Zip: SAN JOSE, CA 95110

Region: SAN JOSE File Num: 401114

Class: Auto Body and Paint

CERS:

Name: HARDCASTLE AUTOTHON Address: 590 COLEMAN AVENUE City,State,Zip: SAN JOSE, CA 95110-2008

Direction Distance

Elevation Site Database(s) EPA ID Number

HARDCASTLE AUTOTHON (Continued)

1000185161

EDR ID Number

Site ID: 471685 CERS ID: 110001152314

CERS Description: US EPA Air Emission Inventory System (EIS)

Affiliation:

Affiliation Type Desc: Regional Board Caseworker

Entity Name: ZSC SAN FRANCISCO BAY RWQCB REGN 2ND

Entity Title: Not reported

Affiliation Address: 1515 CLAY STREETNA SUITE 1400

Affiliation City:

Affiliation State:

Affiliation Country:

Affiliation Zip:

Affiliation Phone:

OAKLAND

Not reported

Not reported

Not reported

Not reported

Affiliation Type Desc: Environmental Contact

Entity Name: ENVIR MGMT Entity Title: Not reported

Affiliation Address: 590 COLEMAN AVE

Affiliation City: SANJOSE Affiliation State: CA

Affiliation Country: Not reported
Affiliation Zip: Not reported
Affiliation Phone: Not reported

Affiliation Type Desc: Local Agency Caseworker

Entity Name: UST CASE WRKR SANTA CLARA CNTY LOP

Entity Title: Not reported

Affiliation Address: 1555 BERGER DRIVENA SUITE 300

Affiliation City: SANJOSE
Affiliation State: Not reported
Affiliation Country: Not reported
Affiliation Zip: Not reported
Affiliation Phone: Not reported

Name: HARDCASTLE AUTOTHON
Address: 590 COLEMAN AVE
City,State,Zip: SAN JOSE, CA 95110

Site ID: 252764 CERS ID: 70608500708

CERS Description: Leaking Underground Storage Tank Cleanup Site

Affiliation:

Affiliation Type Desc: Local Agency Caseworker

Entity Name: UST CASE WORKER - SANTA CLARA COUNTY LOP

Entity Title: Not reported

Affiliation Address: 1555 Berger Drive, Suite 300

Affiliation City: SAN JOSE Affiliation State: CA

Affiliation Country: Not reported
Affiliation Zip: Not reported
Affiliation Phone: 4089183400

Affiliation Type Desc: Regional Board Caseworker

Entity Name: Regional Water Board - SAN FRANCISCO BAY RWQCB (REGION 2)

Entity Title: Not reported

Affiliation Address: 1515 CLAY ST SUITE 1400

Direction Distance

Elevation Site Database(s) **EPA ID Number**

HARDCASTLE AUTOTHON (Continued)

1000185161

EDR ID Number

Affiliation City: OAKLAND Affiliation State: CA

Affiliation Country: Not reported Affiliation Zip: Not reported Affiliation Phone: Not reported

HWTS:

Name: HARDCASTLE AUTO BODY INC.

Address: 590 COLEMAN AVE

Address 2: Not reported

City,State,Zip: SAN JOSE, CA 951100000

CAD029290467 EPA ID: Inactive Date: 06/30/2015 04/10/1987 Create Date: Last Act Date: 09/13/2016 Mailing Name: Not reported Mailing Address: 590 COLEMAN AVE Mailing Address 2: Not reported

Mailing City, State, Zip: SAN JOSE, CA 951100000 Owner Name: HARDCASTLE AUTO BODY INC.

Owner Address: 590 COLEMAN AVE

Owner Address 2: Not reported

SAN JOSE, CA 951100000 Owner City, State, Zip:

Contact Name: JAY BURNETTE Contact Address: 590 COLEMAN AVE Contact Address 2: Not reported

City,State,Zip: SAN JOSE, CA 95110

NAICS:

EPA ID: CAD029290467

Create Date: 2002-03-14 16:36:26.000

NAICS Code: 811121

NAICS Description: Automotive Body, Paint, and Interior Repair and Maintenance

Issued EPA ID Date: 1987-04-10 00:00:00 2015-06-30 00:00:00 Inactive Date:

Facility Name: HARDCASTLE AUTO BODY INC.

Facility Address: 590 COLEMAN AVE

Facility Address 2: Not reported SAN JOSE Facility City: Facility County: Not reported

Facility State: CA

Facility Zip: 951100000

AI183 LUST S107995703 **CORNERSTONE PROPERTY**

100 N. FOURTH STREET 1/4-1/2 SAN JOSE, CA 95112

0.486 mi.

East

2568 ft. Site 2 of 2 in cluster Al Relative: LUST SANTA CLARA:

Higher CORNERSTONE PROPERTY Name:

Address: 100 N. FOURTH ST Actual: City,State,Zip: SAN JOSE, CA 84 ft.

Region: SANTA CLARA SCVWD ID: 07S1E08F05F Date Closed: 03/03/2006

N/A

Cortese

CERS

Direction Distance

Distance Elevation Site EDR ID Number

Database(s) EPA ID Number

CORNERSTONE PROPERTY (Continued)

S107995703

EDR Link ID: 07S1E08F05F

LUST:

Name:CORNERSTONE PROPERTYAddress:100 N. FOURTH STREETCity,State,Zip:SAN JOSE, CA 95112Lead Agency:SANTA CLARA COUNTY LOP

Case Type: LUST Cleanup Site

Geo Track: http://geotracker.waterboards.ca.gov/profile_report.asp?global_id=T0608576806

Global Id: T0608576806 Latitude: 37.339443 Longitude: -121.888436

Status: Completed - Case Closed

Status Date: 03/03/2006
Case Worker: Not reported
RB Case Number: 14-753
Local Agency: Not reported

File Location: All Files are on GeoTracker or in the Local Agency Database

Local Case Number: 07S1E08F05f

Potential Media Affect: Other Groundwater (uses other than drinking water)

Potential Contaminants of Concern: Gasoline Site History: Not reported

LUST:

Global Id: T0608576806

Contact Type: Regional Board Caseworker
Contact Name: Regional Water Board

Organization Name: SAN FRANCISCO BAY RWQCB (REGION 2)

Address: 1515 CLAY ST SUITE 1400

City: OAKLAND
Email: Not reported
Phone Number: Not reported

LUST:

Global Id: T0608576806
Action Type: ENFORCEMENT
Date: 03/03/2006

Action: Closure/No Further Action Letter

 Global Id:
 T0608576806

 Action Type:
 Other

 Date:
 12/19/2005

 Action:
 Leak Reported

Global Id: T0608576806
Action Type: RESPONSE
Date: 02/13/2006

Action: Preliminary Site Assessment Workplan

 Global Id:
 T0608576806

 Action Type:
 RESPONSE

 Date:
 03/03/2006

Action: Other Report / Document

 Global Id:
 T0608576806

 Action Type:
 RESPONSE

 Date:
 12/14/2005

Direction Distance

Elevation Site Database(s) EPA ID Number

CORNERSTONE PROPERTY (Continued)

S107995703

EDR ID Number

Action: Other Report / Document

 Global Id:
 T0608576806

 Action Type:
 ENFORCEMENT

 Date:
 12/29/2005

Action: Notice of Responsibility

 Global Id:
 T0608576806

 Action Type:
 ENFORCEMENT

 Date:
 12/29/2005

 Action:
 Staff Letter - #b

 Global Id:
 T0608576806

 Action Type:
 ENFORCEMENT

 Date:
 01/18/2006

 Action:
 Staff Letter

Global Id: T0608576806
Action Type: Other
Date: 08/28/2000
Action: Leak Discovery

 Global Id:
 T0608576806

 Action Type:
 REMEDIATION

 Date:
 02/01/2006

Action: Pump & Treat (P&T) Groundwater

LUST:

Global Id: T0608576806

Status: Open - Case Begin Date

Status Date: 08/28/2000

Global Id: T0608576806

Status: Open - Site Assessment

Status Date: 12/27/2005

Global Id: T0608576806

Status: Open - Site Assessment

Status Date: 01/17/2006

Global Id: T0608576806

Status: Completed - Case Closed

Status Date: 03/03/2006

CORTESE:

Name: CORNERSTONE PROPERTY
Address: 100 N. FOURTH STREET
City,State,Zip: SAN JOSE, CA 95112

Region: CORTESE
Envirostor Id: Not reported
Global ID: T0608576806

Site/Facility Type: LUST CLEANUP SITE

Cleanup Status: COMPLETED - CASE CLOSED

Status Date: Not reported Site Code: Not reported

Direction Distance

EDR ID Number Elevation Site Database(s) **EPA ID Number**

CORNERSTONE PROPERTY (Continued)

S107995703

Latitude: Not reported Not reported Longitude: Owner: Not reported Not reported Enf Type: Swat R: Not reported Flag: active Order No: Not reported Waste Discharge System No: Not reported Effective Date: Not reported Region 2: Not reported WID Id: Not reported Solid Waste Id No: Not reported Waste Management Uit Name: Not reported File Name: Active Open

CERS:

CORNERSTONE PROPERTY Name: Address: 100 N. FOURTH STREET City,State,Zip: SAN JOSE, CA 95112

Site ID: 245179 CERS ID: T0608576806

CERS Description: Leaking Underground Storage Tank Cleanup Site

Affiliation:

Affiliation Type Desc: Regional Board Caseworker

Entity Name: Regional Water Board - SAN FRANCISCO BAY RWQCB (REGION 2)

Entity Title: Not reported

Affiliation Address: 1515 CLAY ST SUITE 1400

Affiliation City: OAKLAND Affiliation State: CA

Affiliation Country: Not reported Affiliation Zip: Not reported Affiliation Phone: Not reported

SAN JOSE ARENA BLOCK 5A LUST S121753229

SSW **DEED 522 W SANTA CLARA ST.** N/A SAN JOSE, CA 95113 1/4-1/2 Cortese 0.487 mi. **CERS**

Site 3 of 6 in cluster AK 2572 ft.

AK184

Relative: LUST: Higher Name: SAN JOSE ARENA BLOCK 5A Address: 522 W SANTA CLARA ST. Actual: SAN JOSE, CA 95113 City, State, Zip: 88 ft. Lead Agency: SANTA CLARA COUNTY LOP

> Case Type: LUST Cleanup Site

http://geotracker.waterboards.ca.gov/profile_report.asp?global_id=T0608500220 Geo Track:

Global Id: T0608500220 Latitude: 37.3316369311374 Longitude: -121.900710419643 Completed - Case Closed Status:

02/13/2009 Status Date: Case Worker: AC

RB Case Number: Not reported

SANTA CLARA COUNTY LOP Local Agency:

All Files are on GeoTracker or in the Local Agency Database File Location:

Local Case Number: 07S1E07Q12f

Direction Distance

Elevation Site Database(s) EPA ID Number

SAN JOSE ARENA BLOCK 5A (Continued)

S121753229

EDR ID Number

Potential Media Affect: Other Groundwater (uses other than drinking water)

Potential Contaminants of Concern: Gasoline Site History: Not reported

LUST:

Global Id: T0608500220

Contact Type: Local Agency Caseworker

Contact Name: AARON COSTA

Organization Name: SANTA CLARA COUNTY LOP Address: 1555 Berger Drive, Suite 300

City: SAN JOSE

Email: aaron.costa@cep.sccgov.org

Phone Number: 4089181954

Global Id: T0608500220

Contact Type: Regional Board Caseworker
Contact Name: Regional Water Board

Organization Name: SAN FRANCISCO BAY RWQCB (REGION 2)

Address: 1515 CLAY ST SUITE 1400

City: OAKLAND
Email: Not reported
Phone Number: Not reported

LUST:

 Global Id:
 T0608500220

 Action Type:
 ENFORCEMENT

 Date:
 08/01/2008

Action: Deed Restriction / Land Use Restriction / Covenant

Global Id: T0608500220
Action Type: ENFORCEMENT
Date: 02/13/2009

Action: Closure/No Further Action Letter

 Global Id:
 T0608500220

 Action Type:
 ENFORCEMENT

 Date:
 10/02/2018

 Action:
 Staff Letter

 Global Id:
 T0608500220

 Action Type:
 ENFORCEMENT

 Date:
 04/09/2018

 Action:
 Staff Letter

 Global Id:
 T0608500220

 Action Type:
 ENFORCEMENT

 Date:
 02/13/2009

Action: Closure/No Further Action Letter

 Global Id:
 T0608500220

 Action Type:
 Other

 Date:
 01/01/1992

 Action:
 Leak Reported

 Global Id:
 T0608500220

 Action Type:
 ENFORCEMENT

 Date:
 07/24/2008

Direction Distance

EDR ID Number Elevation Site Database(s) **EPA ID Number**

SAN JOSE ARENA BLOCK 5A (Continued)

S121753229

Action: Notice to Comply

Global Id: T0608500220 Action Type: **ENFORCEMENT** Date: 05/04/2020 Action: Staff Letter

Global Id: T0608500220 Action Type: **RESPONSE** Date: 08/17/2001

Action: Other Report / Document

Global Id: T0608500220 Action Type: **RESPONSE** Date: 06/03/2005

Other Report / Document Action:

T0608500220 Global Id: Action Type: **RESPONSE** Date: 01/01/1990 Action: Correspondence

Global Id: T0608500220 Action Type: **RESPONSE** Date: 06/03/2005

Action: Other Report / Document

Global Id: T0608500220 Action Type: **RESPONSE** Date: 01/09/1991

Other Report / Document Action:

Global Id: T0608500220 **RESPONSE** Action Type: 09/01/1993 Date:

Action: Soil and Water Investigation Report

Global Id: T0608500220 **RESPONSE** Action Type: Date: 09/13/1990

Tank Removal Report / UST Sampling Report Action:

Global Id: T0608500220 Action Type: **RESPONSE** Date: 10/10/1990

Unauthorized Release Form Action:

Global Id: T0608500220 Action Type: **RESPONSE** 11/24/1999 Date:

Action: Other Report / Document

Global Id: T0608500220 Action Type: **RESPONSE** Date: 10/26/1988

Action: Preliminary Site Assessment Report

Direction Distance

EDR ID Number Elevation Site Database(s) **EPA ID Number**

SAN JOSE ARENA BLOCK 5A (Continued)

S121753229

Global Id: T0608500220 **ENFORCEMENT** Action Type: Date: 11/17/1998 Action: Staff Letter - #26854

Global Id: T0608500220 Action Type: **ENFORCEMENT** Date: 12/18/1998 Action: Staff Letter - #26857

Global Id: T0608500220 **RESPONSE** Action Type: Date: 08/31/1999

Action: Risk Assessment Report

Global Id: T0608500220 **RESPONSE** Action Type: Date: 02/09/2009

Action: Well Destruction Report

Global Id: T0608500220 RESPONSE Action Type: 07/01/1996 Date:

Action: Monitoring Report - Quarterly

Global Id: T0608500220 Action Type: **RESPONSE** Date: 04/24/1995

NPDES / WDR Reports Action:

Global Id: T0608500220 Action Type: **RESPONSE** Date: 05/07/1993

Action: Other Report / Document

Global Id: T0608500220 Action Type: **RESPONSE** Date: 02/24/1997 Action: Other Workplan

Global Id: T0608500220 Action Type: **RESPONSE** Date: 05/01/2020

Action: Other Report / Document

Global Id: T0608500220 Action Type: **RESPONSE** Date: 09/25/2018

Action: Soil and Water Investigation Workplan - Regulator Responded

T0608500220 Global Id: Action Type: **RESPONSE** Date: 04/05/2018

Action: Preliminary Site Assessment Workplan - Regulator Responded

Global Id: T0608500220 Action Type: REMEDIATION

Direction Distance

Elevation Site Database(s) EPA ID Number

SAN JOSE ARENA BLOCK 5A (Continued)

S121753229

EDR ID Number

Date: 12/01/1995

Action: In Situ Physical/Chemical Treatment (other than SVE)

 Global Id:
 T0608500220

 Action Type:
 REMEDIATION

 Date:
 12/01/1995

Action: Soil Vapor Extraction (SVE)

 Global Id:
 T0608500220

 Action Type:
 ENFORCEMENT

 Date:
 10/31/1995

Action: Notice of Responsibility - #39956

 Global Id:
 T0608500220

 Action Type:
 ENFORCEMENT

 Date:
 06/03/2005

 Action:
 Other Report

LUST:

Global Id: T0608500220

Status: Open - Case Begin Date

Status Date: 09/01/1988

Global Id: T0608500220

Status: Open - Site Assessment

Status Date: 09/01/1988

Global Id: T0608500220

Status: Open - Site Assessment

Status Date: 10/01/1988

Global Id: T0608500220 Status: Open - Remediation

Status Date: 12/01/1995

Global Id: T0608500220

Status: Open - Verification Monitoring

Status Date: 11/27/1996

 Global Id:
 T0608500220

 Status:
 Open - Inactive

 Status Date:
 11/13/2008

Global Id: T0608500220

Status: Completed - Case Closed

Status Date: 02/13/2009

DEED:

Name: SAN JOSE ARENA BLOCK 5A Address: 522 W SANTA CLARA ST. City,State,Zip: SAN JOSE, CA 95113

Envirostor ID: T0608500220
Area: Not reported
Sub Area: Not reported
Site Type: LUFT

Direction Distance

EDR ID Number Elevation Site Database(s) **EPA ID Number**

SAN JOSE ARENA BLOCK 5A (Continued)

S121753229

Status: COMPLETED - CASE CLOSED

Agency: **SWRCB** Covenant Uploaded: Deed Date(s): 08/01/2008

File Name: Geotracker Land Use/Deed Restrictions

CORTESE:

SAN JOSE ARENA BLOCK 5A Name: Address: 522 W SANTA CLARA ST. SAN JOSE, CA 95113 City,State,Zip:

Region: CORTESE Envirostor Id: Not reported Global ID: T0608500220

LUST CLEANUP SITE Site/Facility Type:

Cleanup Status: **COMPLETED - CASE CLOSED**

Status Date: Not reported Site Code: Not reported Latitude: Not reported Longitude: Not reported Not reported Owner: Not reported Enf Type: Swat R: Not reported Flag: active Order No: Not reported Not reported Waste Discharge System No: Effective Date: Not reported Not reported Region 2: WID Id: Not reported Solid Waste Id No: Not reported Waste Management Uit Name: Not reported File Name: Active Open

CERS:

SAN JOSE ARENA BLOCK 5A Name: Address: 522 W SANTA CLARA ST. City,State,Zip: SAN JOSE, CA 95113

Site ID: 226383 CERS ID: T0608500220

CERS Description: Leaking Underground Storage Tank Cleanup Site

Affiliation:

Affiliation Type Desc: Regional Board Caseworker

Entity Name: Regional Water Board - SAN FRANCISCO BAY RWQCB (REGION 2)

Entity Title: Not reported

1515 CLAY ST SUITE 1400 Affiliation Address:

Affiliation City: OAKLAND Affiliation State: CA Affiliation Country: Not reported

Affiliation Zip: Not reported Affiliation Phone: Not reported

Affiliation Type Desc: Local Agency Caseworker

Entity Name: AARON COSTA - SANTA CLARA COUNTY LOP

Entity Title: Not reported

Affiliation Address: 1555 Berger Drive, Suite 300

Affiliation City: SAN JOSE Affiliation State: CA

Direction Distance

EDR ID Number Elevation Site Database(s) **EPA ID Number**

SAN JOSE ARENA BLOCK 5A (Continued)

S121753229

Affiliation Country: Not reported Not reported Affiliation Zip: Affiliation Phone: 4089181954

AK185 **SAN JOSE ARENA BLOCK 5A** LUST S103473097

SSW **522 SANTA CLARA HIST LUST** N/A

1/4-1/2 SAN JOSE, CA 95110 **HIST CORTESE**

0.487 mi.

2572 ft. Site 4 of 6 in cluster AK

LUST REG 2: Relative: Higher Region:

Facility Id: Not reported Actual:

Facility Status: Post remedial action monitoring 88 ft.

Case Number: 07S1E07Q12f How Discovered: Not reported Leak Cause: Not reported Leak Source: Not reported Not reported Date Leak Confirmed: Oversight Program: LUST

Prelim. Site Assesment Wokplan Submitted: Not reported Preliminary Site Assesment Began: 9/1/1988 Pollution Characterization Began: 10/1/1988 Pollution Remediation Plan Submitted: Not reported Date Remediation Action Underway: 12/1/1995 Date Post Remedial Action Monitoring Began: 11/27/1996

LUST SANTA CLARA:

Name: SAN JOSE ARENA BLOCK 5A Address: 522 W SANTA CLARA ST

City,State,Zip: SAN JOSE, CA SANTA CLARA Region: SCVWD ID: 07S1E07Q12F Date Closed: 02/13/2009 EDR Link ID: 07S1E07Q12F

HIST LUST SANTA CLARA:

San Jose Arena Block 5A Name: Address: 522 W Santa Clara St

City: San Jose Region: SANTA CLARA

Region Code: 2

SCVWD ID: 07S1E07Q12 Oversite Agency: SCVWD

1993-05-20 00:00:00 Date Listed: Closed Date: Not reported

HIST CORTESE:

SAN JOSE ARENA BLOCK 5A edr_fname:

edr_fadd1: 522 SANTA CLARA City,State,Zip: SAN JOSE, CA 95110

CORTESE Region: Facility County Code: 43 Reg By: **LTNKA** 43-0154 Reg Id:

Direction Distance

EDR ID Number Elevation Site Database(s) **EPA ID Number**

AK186 KOSICH CONSTRUCTION COMPANY LUST S107996179 SSW N/A

555-561 W SANTA CLARA ST 1/4-1/2 SAN JOSE, CA

0.490 mi.

2586 ft. Site 5 of 6 in cluster AK Relative: LUST SANTA CLARA:

Higher KOSICH CONSTRUCTION COMPANY Name:

Address: 555-561 W SANTA CLARA ST Actual:

City,State,Zip: SAN JOSE, CA 90 ft. SANTA CLARA Region:

SCVWD ID: 07S1E07Q03F Date Closed: 04/09/1997 EDR Link ID: 07S1E07Q03F

AH187 AT&T SAN JOSE 02 RCRA-SQG 1000393765 SSE 95 ALMADEN AVE LUST CAD982512329

SAN JOSE, CA 95113 1/4-1/2

0.492 mi.

Site 4 of 5 in cluster AH 2598 ft.

ECHO ENF Relative: **HAZNET** Higher HIST CORTESE Actual: **HWTS** 91 ft.

RCRA-SQG:

Date Form Received by Agency: 1988-05-23 00:00:00.0

AT&T SAN JOSE 02 Handler Name:

Handler Address: 95 ALMADEN AVE Handler City, State, Zip: SAN JOSE, CA 95113 EPA ID: CAD982512329

Contact Name: **ENVIRONMENTAL MANAGER**

Contact Address: 95 ALMADEN AVE Contact City, State, Zip: SAN JOSE, CA 95113 Contact Telephone: 408-295-1810 Contact Fax: Not reported Contact Email: Not reported Contact Title: Not reported EPA Region: 09 Other Land Type:

Federal Waste Generator Description: **Small Quantity Generator**

Non-Notifier: Not reported Biennial Report Cycle: Not reported Accessibility: Not reported Active Site Indicator: Handler Activities

State District Owner: CA State District:

Mailing Address: PO BOX 121 D549 Mailing City, State, Zip: PLEASANTON, CA 94566

Owner Name: AT&T Owner Type: Private

Operator Name: NOT REQUIRED

Operator Type: Private Short-Term Generator Activity: No Importer Activity: No Mixed Waste Generator: No Transporter Activity: No Transfer Facility Activity: No Recycler Activity with Storage: No Small Quantity On-Site Burner Exemption: No

CHMIRS

FINDS

Map ID MAP FINDINGS
Direction

Distance Elevation Site

Site Database(s) EPA ID Number

AT&T SAN JOSE 02 (Continued)

1000393765

EDR ID Number

Smelting Melting and Refining Furnace Exemption:NoUnderground Injection Control:NoOff-Site Waste Receipt:NoUniversal Waste Indicator:NoUniversal Waste Destination Facility:NoFederal Universal Waste:No

Active Site Fed-Reg Treatment Storage and Disposal Facility:
Active Site Converter Treatment storage and Disposal Facility:
Active Site State-Reg Treatment Storage and Disposal Facility:

Not reported
Not reported

Active Site State-Reg Handler: -

Federal Facility Indicator: Not reported

Hazardous Secondary Material Indicator: NN

Sub-Part K Indicator: Not reported

Commercial TSD Indicator: No
Treatment Storage and Disposal Type: Not reported

2018 GPRA Permit Baseline:

2018 GPRA Renewals Baseline:

Permit Renewals Workload Universe:

Permit Workload Universe:

Permit Progress Universe:

Post-Closure Workload Universe:

Closure Workload Universe:

Not reported

Not reported

Not reported

Not reported

Not reported

Not reported

202 GPRA Corrective Action Baseline:

Corrective Action Workload Universe:

Subject to Corrective Action Universe:

No
Non-TSDFs Where RCRA CA has Been Imposed Universe:

TSDFs Potentially Subject to CA Under 3004 (u)/(v) Universe:

No
TSDFs Only Subject to CA under Discretionary Auth Universe:

No

Corrective Action Priority Ranking:

No NCAPS ranking

Environmental Control Indicator:

Institutional Control Indicator:

Human Exposure Controls Indicator:

Groundwater Controls Indicator:

Operating TSDF Universe:

No No

Operating TSDF Universe:

Full Enforcement Universe:

Significant Non-Complier Universe:

No

No

Unaddressed Significant Non-Complier Universe:

No
Addressed Significant Non-Complier Universe:

No
Significant Non-Complier Universe:

No
Significant Non-Complier With a Compliance Schedule Universe:

No

Financial Assurance Required: Not reported

Handler Date of Last Change: 2002-06-27 03:34:50.0

Recognized Trader-Importer:

Recognized Trader-Exporter:

No
Importer of Spent Lead Acid Batteries:

No
Exporter of Spent Lead Acid Batteries:

No

Recycler Activity Without Storage:Not reportedManifest Broker:Not reportedSub-Part P Indicator:Not reported

Handler - Owner Operator:

Owner/Operator Indicator:
Owner/Operator Name:
AT&T
Legal Status:
Private
Date Became Current:
Not reported
Date Ended Current:
Owner/Operator Address:
NOT REQUIRED

Direction Distance Elevation

ation Site Database(s) EPA ID Number

AT&T SAN JOSE 02 (Continued)

1000393765

EDR ID Number

Owner/Operator City, State, Zip: NOT REQUIRED, ME 99999

Owner/Operator Telephone: 415-555-1212
Owner/Operator Telephone Ext: Not reported
Owner/Operator Fax: Not reported
Owner/Operator Email: Not reported

Owner/Operator Indicator: Operator

Owner/Operator Name: NOT REQUIRED

Legal Status: Private
Date Became Current: Not reported
Date Ended Current: Not reported
Owner/Operator Address: NOT REQUIRED

Owner/Operator City, State, Zip: NOT REQUIRED, ME 99999

Owner/Operator Telephone: 415-555-1212
Owner/Operator Telephone Ext: Not reported
Owner/Operator Fax: Not reported
Owner/Operator Email: Not reported

Historic Generators:

Receive Date: 1988-05-23 00:00:00.0

Handler Name: AT&T SAN JOSE 02

Federal Waste Generator Description: Small Quantity Generator

State District Owner:

Large Quantity Handler of Universal Waste:

Recognized Trader Importer:

No
Recognized Trader Exporter:

No
Spent Lead Acid Battery Importer:

No
Spent Lead Acid Battery Exporter:

No
Current Record:

CA
No

Non Storage Recycler Activity: Not reported Electronic Manifest Broker: Not reported

List of NAICS Codes and Descriptions:

NAICS Codes: No NAICS Codes Found

Facility Has Received Notices of Violations:

Violations: No Violations Found

Evaluation Action Summary:

Evaluations: No Evaluations Found

LUST SANTA CLARA:

Name: PACIFIC BELL
Address: 95 ALMADEN AVE
City,State,Zip: SAN JOSE, CA
Region: SANTA CLARA
SCVWD ID: 07S1E08N03F
Date Closed: Not reported
EDR Link ID: 07S1E08N03F

CHMIRS:

Name: Not reported Address: 95 ALMADEN BLVD

Distance

Elevation Site Database(s) EPA ID Number

AT&T SAN JOSE 02 (Continued)

1000393765

EDR ID Number

City, State, Zip: SAN JOSE, CA OES Incident Number: 10-5943 OES notification: 10/02/2010 OES Date: Not reported **OES Time:** Not reported **Date Completed:** Not reported Property Use: Not reported Agency Id Number: Not reported Agency Incident Number: Not reported Time Notified: Not reported Time Completed: Not reported Surrounding Area: Not reported **Estimated Temperature:** Not reported **Property Management:** Not reported More Than Two Substances Involved?: Not reported Resp Agncy Personel # Of Decontaminated: Not reported Not reported Responding Agency Personel # Of Injuries: Responding Agency Personel # Of Fatalities: Not reported Others Number Of Decontaminated: Not reported Others Number Of Injuries: Not reported Others Number Of Fatalities: Not reported Vehicle Make/year: Not reported Not reported Vehicle License Number: Vehicle State: Not reported Vehicle Id Number: Not reported CA DOT PUC/ICC Number: Not reported Company Name: Not reported Reporting Officer Name/ID: Not reported Report Date: Not reported Facility Telephone: Not reported Waterway Involved: Yes

Waterway: Guadalupe River Spill Site: Merchant/Business Cleanup By: Contractor Containment: Not reported What Happened: Not reported Type: Not reported Measure: Gal(s) Other: Not reported Date/Time: 1640 2010 Year:

Agency: San Jose City Fire Department HazMat Unit

Incident Date: 10/2/2010

Admin Agency: Santa Clara County Health Department

Amount: Not reported

Contained: Yes

Site Type: Guadalupe River
E Date: Not reported
Substance: Diesel
Quantity Released: 1000
Unknown: Not reported
Substance #2: Not reported
Substance #3: Not reported

Evacuations: Not reported Number of Injuries: Not reported Number of Fatalities: Not reported #1 Pipeline: Not reported

MAP FINDINGS Map ID Direction

Distance

EDR ID Number Elevation Site Database(s) **EPA ID Number**

AT&T SAN JOSE 02 (Continued)

1000393765

#2 Pipeline: Not reported #3 Pipeline: Not reported #1 Vessel >= 300 Tons: Not reported #2 Vessel >= 300 Tons: Not reported #3 Vessel >= 300 Tons: Not reported Not reported Evacs: Not reported Injuries: Fatals: Not reported Comments: Not reported

Description: While refueling a roof top mounted generator the

refuling pump failed to automaticaly shut off causing the spill. The product spilled onto the roof top went into the roof top drains down the drains into a storm drain and into the Guadalupe

River.

Name: Not reported 95 SOUTH ALMADEN AVE Address:

City,State,Zip: SAN JOSE, CA 95113

OES Incident Number: 1-2888 OES notification: 05/10/2011 OES Date: Not reported **OES Time:** Not reported **Date Completed:** Not reported Property Use: Not reported Not reported Agency Id Number: Agency Incident Number: Not reported Time Notified: Not reported Time Completed: Not reported Surrounding Area: Not reported Estimated Temperature: Not reported **Property Management:** Not reported More Than Two Substances Involved?: Not reported Resp Agncy Personel # Of Decontaminated: Not reported Not reported Responding Agency Personel # Of Injuries: Responding Agency Personel # Of Fatalities: Not reported Others Number Of Decontaminated: Not reported Others Number Of Injuries: Not reported Others Number Of Fatalities: Not reported Vehicle Make/year: Not reported Not reported Vehicle License Number: Not reported Vehicle State: Vehicle Id Number: Not reported

CA DOT PUC/ICC Number: Not reported Company Name: Not reported Reporting Officer Name/ID: Not reported Report Date: Not reported Facility Telephone: Not reported Waterway Involved: No

Waterway: Not reported Spill Site: Utilities/Substation

Cleanup By: Contractor Containment: Not reported What Happened: Not reported Not reported Type: Measure: Gal(s) Other: Not reported

Direction Distance Elevation

n Site Database(s) EPA ID Number

AT&T SAN JOSE 02 (Continued)

1000393765

EDR ID Number

 Date/Time:
 1630

 Year:
 2011

 Agency:
 AT&T

 Incident Date:
 5/10/2011

Admin Agency: Santa Clara County Health Department

Amount: Not reported Contained: Yes

Site Type: Not reported E Date: Not reported Substance: Diesel Quantity Released: 1.5

Not reported Unknown: Substance #2: Not reported Substance #3: Not reported Evacuations: Not reported Number of Injuries: Not reported Not reported Number of Fatalities: #1 Pipeline: Not reported #2 Pipeline: Not reported #3 Pipeline: Not reported #1 Vessel >= 300 Tons: Not reported Not reported #2 Vessel >= 300 Tons: #3 Vessel >= 300 Tons: Not reported Evacs: Not reported Not reported Injuries: Fatals: Not reported Comments: Not reported

Description:

Caller states substance released from a fitting in the transition box due to fuel expansion.

Caller states the release was contained to the box. Caller states a contractor will conduct

clean-up and a repair vendor is enroute.

FINDS:

Registry ID: 110009556088

Click Here:

Environmental Interest/Information System:

California Hazardous Waste Tracking System - Datamart (HWTS-DATAMART) provides California with information on hazardous waste shipments for

generators, transporters, and treatment, storage, and disposal

facilities.

RCRAInfo is a national information system that supports the Resource Conservation and Recovery Act (RCRA) program through the tracking of events and activities related to facilities that generate, transport,

and treat, store, or dispose of hazardous waste. RCRAInfo allows RCRA

program staff to track the notification, permit, compliance, and

corrective action activities required under RCRA.

Registry ID: 110002837930

Click Here:

Environmental Interest/Information System:

RCRAInfo is a national information system that supports the Resource Conservation and Recovery Act (RCRA) program through the tracking of events and activities related to facilities that generate, transport, and treat, store, or dispose of hazardous waste. RCRAInfo allows RCRA

MAP FINDINGS Map ID Direction

Distance

EDR ID Number Elevation Site Database(s) **EPA ID Number**

AT&T SAN JOSE 02 (Continued)

1000393765

program staff to track the notification, permit, compliance, and corrective action activities required under RCRA.

Click this hyperlink while viewing on your computer to access additional FINDS: detail in the EDR Site Report.

ECHO:

1000393765 Envid: Registry ID: 110002837930

DFR URL: http://echo.epa.gov/detailed-facility-report?fid=110002837930

AMER TELE & TELE CO SAN JOSE Name:

95 ALMADEN AVE Address: City, State, Zip: SAN JOSE, CA 95113

Envid: 1000393765 Registry ID: 110009556088

DFR URL: http://echo.epa.gov/detailed-facility-report?fid=110009556088

Name: PACIFIC BELL Address: 95 ALMADEN AVENUE City, State, Zip: SAN JOSE, CA 95113

ENF:

AT&T FACILITY Name: Address: 95 ALMADEN AVENUE

City,State,Zip: SAN JOSE, CA

Region: 2 Facility Id: 759162 Agency Name: Not reported Place Type: Facility Place Subtype: Not reported Not reported Facility Type: Agency Type: Not reported # Of Agencies: Not reported

Place Latitude: Not reported Place Longitude: Not reported SIC Code 1: Not reported SIC Desc 1: Not reported SIC Code 2: Not reported SIC Desc 2: Not reported SIC Code 3: Not reported SIC Desc 3: Not reported NAICS Code 1: Not reported NAICS Desc 1: Not reported

NAICS Code 2: Not reported NAICS Desc 2: Not reported NAICS Code 3: Not reported NAICS Desc 3: Not reported

Of Places: Source Of Facility: Enf Action Design Flow: Not reported

Threat To Water Quality: Not reported Complexity: Not reported Pretreatment: Not reported Facility Waste Type: Not reported Facility Waste Type 2: Not reported Facility Waste Type 3: Not reported Facility Waste Type 4: Not reported

Distance

Elevation Site Database(s) EPA ID Number

AT&T SAN JOSE 02 (Continued)

1000393765

EDR ID Number

Program: Not reported Not reported Program Category1: Program Category2: **UNREGS** # Of Programs: Not reported WDID: Not reported Not reported Reg Measure Id: Reg Measure Type: Not reported Region: Not reported Order #: Not reported Npdes# CA#: Not reported Major-Minor: Not reported Npdes Type: Not reported Reclamation: Not reported Dredge Fill Fee: Not reported 301H: Not reported Application Fee Amt Received: Not reported Not reported Status: Status Date: Not reported Effective Date: Not reported Expiration/Review Date: Not reported Not reported Termination Date: WDR Review - Amend: Not reported Not reported WDR Review - Revise/Renew: WDR Review - Rescind: Not reported WDR Review - No Action Required: Not reported WDR Review - Pending: Not reported WDR Review - Planned: Not reported Status Enrollee: Not reported Not reported Individual/General: Not reported Fee Code: Not reported Direction/Voice: Enforcement Id(EID): 377976 Region:

Order / Resolution Number: R2-2011-0002 Enforcement Action Type: Admin Civil Liability Not reported Effective Date: Adoption/Issuance Date: 05/10/2011 Achieve Date: Not reported **Termination Date:** Not reported ACL Issuance Date: Not reported EPL Issuance Date: Not reported Historical Status:

Title: ACL Order R2-2011-0002 penalty for Pacific Bell a.k.a. AT&T diesel

spill

Description: SETTLEMENT AGREEMENT AND STIPULATION FOR ENTRY OF

ADMINISTRATIVE CIVIL LIABILITY ORDER; ORDER NO. R2-2011-0002, for spill of diesel in downtown San Jose to

the Guadalupe River.

Program: UNREGS
Latest Milestone Completion Date: 5/20/2011
Of Programs1: 1

Total Assessment Amount: 10000
Initial Assessed Amount: 0
Liability \$ Amount: 10000
Project \$ Amount: 0
Liability \$ Paid: 10000
Project \$ Completed: 0

MAP FINDINGS Map ID Direction

Distance

Elevation Site Database(s) **EPA ID Number**

AT&T SAN JOSE 02 (Continued)

1000393765

EDR ID Number

Name:

Address:

HAZNET:

Total \$ Paid/Completed Amount:

AT&T SAN JOSE 02 95 ALMADEN AVE Not reported

Address 2: SAN JOSE, CA 951130000 City,State,Zip: UNDELIVERABLE PER SURVEY Contact:

10000

Telephone:

Mailing Name: Not reported 95 ALMADEN AVE Mailing Address:

2004 Year:

Gepaid: CAD982512329 TSD EPA ID: CAD028409019

CA Waste Code: 181 - Other inorganic solid waste

H01 - Transfer Station Disposal Method:

Tons: 0.1

Year: 2000

CAD982512329 Gepaid: TSD EPA ID: CAD028409019

CA Waste Code: 181 - Other inorganic solid waste

H01 - Transfer Station Disposal Method:

1.6856 Tons:

Year: 2000

Gepaid: CAD982512329 TSD EPA ID: CAD981382732

CA Waste Code: 151 - Asbestos containing waste Disposal Method: D80 - Disposal, Land Fill

Tons: 6.7424

Year: 1999

Gepaid: CAD982512329 TSD EPA ID: CAD981382732

CA Waste Code: 151 - Asbestos containing waste Disposal Method: D80 - Disposal, Land Fill

Tons: 5.0568

Additional Info:

TSDF Alt EPA ID:

Year: 2000

Gen EPA ID: CAD982512329

Shipment Date: 20000612

Creation Date: 8/14/2000 0:00:00 Receipt Date: 20000621 Manifest ID: 99784126 Trans EPA ID: CAR000017657 Trans Name: Not reported CAD983668583 Trans 2 EPA ID: Trans 2 Name: Not reported TSDF EPA ID: CAD028409019 Not reported Trans Name:

Not reported

Direction Distance

EDR ID Number Elevation Site Database(s) **EPA ID Number**

AT&T SAN JOSE 02 (Continued)

1000393765

TSDF Alt Name: Not reported

181 - Other inorganic solid waste Organics Waste Code Description:

RCRA Code: D008

Meth Code: H01 - Transfer Station

Quantity Tons: 1.6856 Waste Quantity: 2 Quantity Unit:

Additional Code 1: Not reported Additional Code 2: Not reported Additional Code 3: Not reported Additional Code 4: Not reported Additional Code 5: Not reported

Shipment Date: 20000601 8/1/2000 0:00:00 Creation Date: Receipt Date: 20000607 Manifest ID: 99162026 CAR000017657 Trans EPA ID: Trans Name: Not reported Trans 2 EPA ID: Not reported Trans 2 Name: Not reported TSDF EPA ID: CAD981382732 Trans Name: Not reported TSDF Alt EPA ID: Not reported TSDF Alt Name: Not reported

151 - Asbestos-containing waste Waste Code Description:

RCRA Code: Not reported

Meth Code: D80 - Disposal, Land Fill

Quantity Tons: 0.8428 Waste Quantity: Quantity Unit:

Additional Code 1: Not reported Additional Code 2: Not reported Additional Code 3: Not reported Not reported Additional Code 4: Additional Code 5: Not reported

Shipment Date: 20000214 4/28/2000 0:00:00 Creation Date: Receipt Date: 20000214 Manifest ID: 98401588 Trans EPA ID: CAR000017657 Trans Name: Not reported Trans 2 EPA ID: Not reported

Not reported Trans 2 Name: TSDF EPA ID: CAD981382732 Trans Name: Not reported TSDF Alt EPA ID: Not reported TSDF Alt Name: Not reported

151 - Asbestos-containing waste Waste Code Description:

RCRA Code: Not reported

Meth Code: D80 - Disposal, Land Fill

5.8996 Quantity Tons: Waste Quantity: Quantity Unit:

Additional Code 1: Not reported Additional Code 2: Not reported

Direction Distance Elevation

vation Site Database(s) EPA ID Number

AT&T SAN JOSE 02 (Continued)

1000393765

EDR ID Number

Additional Code 3: Not reported Additional Code 4: Not reported Additional Code 5: Not reported

Additional Info:

Year: 2004

Gen EPA ID: CAD982512329

Shipment Date: 20040706

Creation Date: 11/5/2004 18:30:59

 Receipt Date:
 20040709

 Manifest ID:
 22765279

 Trans EPA ID:
 MDR000013854

Trans Name: MARCOR REMEDIATION INC

Trans 2 EPA ID: CAD983668583

Trans 2 Name: CONSOLIDATED WASTE IND

TSDF EPA ID: CAD028409019
Trans Name: CROSBY & OVERTON
TSDF Alt EPA ID: CAD028409019
TSDF Alt Name: Not reported

Waste Code Description: 181 - Other inorganic solid waste Organics

RCRA Code: D008

Meth Code: H01 - Transfer Station

Quantity Tons: 0.1
Waste Quantity: 200
Quantity Unit: P

Additional Code 1: Not reported Additional Code 2: Not reported Additional Code 3: Not reported Additional Code 4: Not reported Additional Code 5: Not reported

Additional Info:

Year: 1999

Gen EPA ID: CAD982512329

Shipment Date: 19991216 2/15/2000 0:00:00 Creation Date: Receipt Date: 19991222 Manifest ID: 98401554 Trans EPA ID: CAR000017657 Trans Name: Not reported Trans 2 EPA ID: Not reported Not reported Trans 2 Name: TSDF EPA ID: CAD981382732 Trans Name: Not reported TSDF Alt EPA ID: Not reported

TSDF Alt Name: Not reported Waste Code Description: 151 - Asbestos-containing waste

RCRA Code: Not reported

Meth Code: D80 - Disposal, Land Fill

Quantity Tons:5.0568Waste Quantity:6Quantity Unit:Y

Additional Code 1: Not reported Additional Code 2: Not reported

Direction Distance

Elevation Site Database(s) EPA ID Number

AT&T SAN JOSE 02 (Continued) 1000393765

Additional Code 3: Not reported Additional Code 4: Not reported Additional Code 5: Not reported

HIST CORTESE:

edr_fname: PACIFIC BELL
edr_fadd1: 95 ALMADEN

City,State,Zip: SAN JOSE, CA 95113

Region: CORTESE Facility County Code: 43

Reg By: LTNKA Reg Id: 43-1698

HWTS:

Name: AT&T SAN JOSE 02 Address: 95 ALMADEN AVE Address 2: Not reported

City, State, Zip: SAN JOSE, CA 951130000

 EPA ID:
 CAD982512329

 Inactive Date:
 06/30/2000

 Create Date:
 06/15/1989

 Last Act Date:
 04/11/2006

 Mailing Name:
 Not reported

 Mailing Address:
 95 ALMADEN AVE

 Mailing Address 2:
 Not reported

Mailing City, State, Zip: SAN JOSE, CA 951130000

Owner Name: --Owner Address: ---

Owner Address 2: Not reported Owner City, State, Zip: --, 99 --

Contact Name: UNDELIVERABLE PER SURVEY
Contact Address: INACT PER NONDEL 00VQ - CR

Contact Address 2: Not reported City, State, Zip: --, 99 --

AK188 KOSICH CONSTRUCTION COMPA HIST CORTESE \$105026288

SSW 561 SANTA CLARA 1/4-1/2 SAN JOSE, CA

0.492 mi.

2598 ft. Site 6 of 6 in cluster AK

Relative: HIST CORTESE:

Higher edr_fname: KOSICH CONSTRUCTION COMPA

 Actual:
 edr_fadd1:
 561 SANTA CLARA

 90 ft.
 City,State,Zip:
 SAN JOSE, CA

 Region:
 CORTESE

Facility County Code: 43
Reg By: LTNKA
Reg Id: 43-0163

N/A

EDR ID Number

Direction Distance

Elevation Site Database(s) EPA ID Number

AH189 PACIFIC BELL RCRA-LQG 1000251421
SSE 95 ALMADEN AVENUE LUST CAT080023021

1/4-1/2 SAN JOSE, CA 95113 0.492 mi.

0.492 mi. HIST UST 2598 ft. Site 5 of 5 in cluster AH CERS

Relative: RCRA-LQG:

Higher Date Form Received by Agency: 1981-01-19 00:00:00.0

Actual: Handler Name: PACIFIC BELL
91 ft. Handler Address: 95 ALMADEN AVENUE

Handler City,State,Zip: SAN JOSE, CA 95113
EPA ID: CAT080023021

Contact Name: **ENVIRONMENTAL MANAGER** Contact Address: 95 ALMADEN AVENUE SAN JOSE, CA 95113 Contact City, State, Zip: Contact Telephone: 408-491-6029 Contact Fax: Not reported Contact Email: Not reported Contact Title: Not reported EPA Region: 09

Land Type: Other

Federal Waste Generator Description: Large Quantity Generator

Non-Notifier: Not reported
Biennial Report Cycle: Not reported
Accessibility: Not reported
Active Site Indicator: Handler Activities

Active Site Indicator: Har State District Owner: CA State District: 2

Mailing Address: 2 NORTH SECOND ST ROOM 1125

Mailing City, State, Zip: SAN JOSE, CA 95113

Owner Name: THE PACIFIC TELEPHONE AND TELEGRAPH CO

Owner Type: Private
Operator Name: Not reported
Operator Type: Not reported

Short-Term Generator Activity: No Importer Activity: No Mixed Waste Generator: No Transporter Activity: Yes Transfer Facility Activity: No Recycler Activity with Storage: No Small Quantity On-Site Burner Exemption: No Smelting Melting and Refining Furnace Exemption: No **Underground Injection Control:** No Off-Site Waste Receipt: No Universal Waste Indicator: No Universal Waste Destination Facility: No Federal Universal Waste: No

Active Site Fed-Reg Treatment Storage and Disposal Facility:
Active Site Converter Treatment storage and Disposal Facility:
Active Site State-Reg Treatment Storage and Disposal Facility:
Active Site State-Reg Handler:

Not reported
Not reported

Federal Facility Indicator:

Hazardous Secondary Material Indicator:

Not reported
N

Sub-Part K Indicator: Not reported Commercial TSD Indicator: No

Treatment Storage and Disposal Type:

2018 GPRA Permit Baseline:

2018 GPRA Renewals Baseline:

Not on the Baseline

Permit Renewals Workload Universe:

Not reported

EDR ID Number

HIST LUST

Distance Elevation

Site Database(s) EPA ID Number

PACIFIC BELL (Continued) 1000251421

Permit Workload Universe:

Permit Progress Universe:

Post-Closure Workload Universe:

Closure Workload Universe:

Not reported
Not reported
Not reported

202 GPRA Corrective Action Baseline:

Corrective Action Workload Universe:

No Subject to Corrective Action Universe:

No Non-TSDFs Where RCRA CA has Been Imposed Universe:

TSDFs Potentially Subject to CA Under 3004 (u)/(v) Universe:

No TSDFs Only Subject to CA under Discretionary Auth Universe:

No

Corrective Action Priority Ranking: No NCAPS ranking

Environmental Control Indicator:

Institutional Control Indicator:

Human Exposure Controls Indicator:

N/A

Groundwater Controls Indicator:

N/A

Operating TSDF Universe:

Full Enforcement Universe:

Not reported

Not reported

Significant Non-Complier Universe: No Unaddressed Significant Non-Complier Universe: No Addressed Significant Non-Complier Universe: No Significant Non-Complier With a Compliance Schedule Universe: No

Financial Assurance Required: Not reported

Handler Date of Last Change: 2002-06-27 03:57:28.0

Recognized Trader-Importer:
Recognized Trader-Exporter:
No
Importer of Spent Lead Acid Batteries:
No
Exporter of Spent Lead Acid Batteries:
No
Recycler Activity Without Storage:
No
Manifest Broker:
No
Sub-Part P Indicator:
No

Handler - Owner Operator:

Owner/Operator Indicator: Owner

Owner/Operator Name: THE PACIFIC TELEPHONE AND TELEGRAPH CO

Legal Status: Private
Date Became Current: Not reported
Date Ended Current: Not reported
Owner/Operator Address: NOT REQUIRED

Owner/Operator City, State, Zip: NOT REQUIRED, ME 99999

Owner/Operator Telephone: 415-555-1212
Owner/Operator Telephone Ext: Not reported
Owner/Operator Fax: Not reported
Owner/Operator Email: Not reported

Historic Generators:

Receive Date: 1981-01-19 00:00:00.0

Handler Name: PACIFIC BELL

Federal Waste Generator Description: Large Quantity Generator

State District Owner:

Large Quantity Handler of Universal Waste:

Recognized Trader Importer:

No
Recognized Trader Exporter:

No
Spent Lead Acid Battery Importer:

No
Spent Lead Acid Battery Exporter:

No
Current Record:

CA
No
No
No
No
No
No
No
Ves

EDR ID Number

Direction Distance

EDR ID Number Elevation Site Database(s) **EPA ID Number**

PACIFIC BELL (Continued) 1000251421

Non Storage Recycler Activity: Not reported Electronic Manifest Broker: Not reported

List of NAICS Codes and Descriptions:

NAICS Codes: No NAICS Codes Found

Facility Has Received Notices of Violations:

Violations: No Violations Found

Evaluation Action Summary:

No Evaluations Found Evaluations:

LUST REG 2:

Region: 2

Facility Id: Not reported

Facility Status: Pollution Characterization

07S1E08N03f Case Number: How Discovered: Not reported Leak Cause: Not reported Leak Source: Not reported Date Leak Confirmed: Not reported

LUST Oversight Program:

Prelim. Site Assesment Wokplan Submitted: Not reported Preliminary Site Assesment Began: 3/13/1992 Pollution Characterization Began: 6/1/1995 Pollution Remediation Plan Submitted: Not reported Date Remediation Action Underway: Not reported Date Post Remedial Action Monitoring Began: Not reported

HIST LUST SANTA CLARA:

Pacific Bell Name: 95 Almaden Ave Address: City: San Jose Region: SANTA CLARA

Region Code:

SCVWD ID: 07S1E08N03 Oversite Agency: SCCDEH

Date Listed: 1993-01-15 00:00:00

Closed Date: Not reported

HIST UST:

PACIFIC BELL (N1-011) Name: Address: 95 ALMADEN AVE City,State,Zip: SAN JOSE, CA 95113

File Number: 000206B2

URL: http://geotracker.waterboards.ca.gov/ustpdfs/pdf/000206B2.pdf

STATE Region: Facility ID: 00000036901 Facility Type: Other SIC 4800 Other Type: E.J. KOEHLER Contact Name: Telephone: 4155426758 Owner Name: PACIFIC BELL

Direction Distance

Elevation Site Database(s) EPA ID Number

PACIFIC BELL (Continued) 1000251421

Owner Address: 370 THIRD STREET

Owner City, St, Zip: SAN FRANCISCO, CA 94107

Total Tanks: 0005

Tank Num:

Container Num:

Year Installed:

Tank Capacity:

Tank Used for:

Type of Fuel:

Container Construction Thickness:

001

D-66-10K-0

1966

00010000

PRODUCT

PRODUCT

DIESEL

Not reported

Leak Detection: Groundwater Monitoring Well

Tank Num: 002
Container Num: D-66-10K-0
Year Installed: 1966
Tank Capacity: 00010000
Tank Used for: PRODUCT
Type of Fuel: DIESEL
Container Construction Thickness: Not reported

Leak Detection: Groundwater Monitoring Well

Tank Num: 003

Container Num: D-66-10K-0

Year Installed: 1966

Tank Capacity: 00010000

Tank Used for: PRODUCT

Type of Fuel: DIESEL

Container Construction Thickness: Not reported

Leak Detection: Groundwater Monitoring Well

Tank Num: 004
Container Num: D-66-10K-0
Year Installed: 1966
Tank Capacity: 00010000
Tank Used for: PRODUCT
Type of Fuel: DIESEL
Container Construction Thickness: Not reported

Leak Detection: Groundwater Monitoring Well

Tank Num: 005
Container Num: D-66-10K-0
Year Installed: 1966
Tank Capacity: 00010000
Tank Used for: PRODUCT
Type of Fuel: DIESEL
Container Construction Thickness: Not reported

Leak Detection: Groundwater Monitoring Well

Tank Num: 006
Container Num: 1
Year Installed: 1966
Tank Capacity: 00010000
Tank Used for: PRODUCT
Type of Fuel: DIESEL
Container Construction Thickness: Name

Leak Detection: None

EDR ID Number

Direction Distance

Elevation Site Database(s) EPA ID Number

PACIFIC BELL (Continued) 1000251421

Tank Num: 007 Container Num: 2 Year Installed: 1966 Tank Capacity: 00010000 Tank Used for: **PRODUCT** Type of Fuel: **DIESEL** Container Construction Thickness: Not reported Leak Detection: None

Tank Num: 800 Container Num: 3 Year Installed: 1966 Tank Capacity: 00010000 Tank Used for: **PRODUCT** Type of Fuel: **DIESEL** Container Construction Thickness: Not reported Leak Detection: None

Tank Num: 009 Container Num: 4 1966 Year Installed: Tank Capacity: 00010000 Tank Used for: **PRODUCT** Type of Fuel: DIESEL Container Construction Thickness: Not reported Leak Detection: None

Tank Num: 010 Container Num: 5 Year Installed: 1966 Tank Capacity: 00010000 Tank Used for: **PRODUCT** Type of Fuel: DIESEL Container Construction Thickness: Not reported Leak Detection: None

Click here for Geo Tracker PDF:

CERS:

Name: PACIFIC BELL
Address: 95 ALMADEN AVENUE
City,State,Zip: SAN JOSE, CA 95113-2197

Site ID: 485256 CERS ID: 110009556088

CERS Description: US EPA Air Emission Inventory System (EIS)

190 SAN JOSE STATE UNIVERSITY CHEMICAL DEPT

SE 125 SOUTH 7TH ST 1/2-1 SAN JOSE, CA 95112

0.558 mi. 2948 ft.

Relative: ENVIROSTOR:

Higher Name: SAN JOSE STATE UNIVERSITY CHEMICAL DEPT

Actual: Address: 125 SOUTH 7TH ST 92 ft. City,State,Zip: SAN JOSE, CA 95112

Facility ID: 43820001

1000121113

N/A

ENVIROSTOR

EDR ID Number

Direction Distance

Elevation Site Database(s) EPA ID Number

SAN JOSE STATE UNIVERSITY CHEMICAL DEPT (Continued)

1000121113

EDR ID Number

Status: No Further Action
Status Date: 10/08/2001
Site Code: Not reported
Site Type: Evaluation
Site Type Detailed: Evaluation
Acres: 0.02
NPL: NO

Regulatory Agencies: SANTA CLARA COUNTY Lead Agency: SANTA CLARA COUNTY

Program Manager: Not reported
Supervisor: Karen Toth
Division Branch: Cleanup Berkeley

Assembly: 27 Senate: 15

Special Program: * Site Char & Assess Grant (CERCLA 104)

Restricted Use: NO

Site Mgmt Req: NONE SPECIFIED
Funding: Not reported
Latitude: 37.33193
Longitude: -121.8827
APN: NONE SPECIFIED
Past Use: SCHOOL - COLLEGE

Potential COC: NONE SPECIFIED No Contaminants found

Confirmed COC: No Contaminants found

Potential Description: NMA

Alias Name: CAD050520840

Alias Type: EPA Identification Number

Alias Name: 43820001

Alias Type: Envirostor ID Number

Completed Info:

Completed Area Name: PROJECT WIDE
Completed Sub Area Name: Not reported
Completed Document Type: * Discovery
Completed Date: * 10/12/1983

Comments: DISC - FACILITY IDENTIFIED ID FROM ERRIS

Completed Area Name: PROJECT WIDE
Completed Sub Area Name: Not reported
Completed Document Type: Site Screening
Completed Date: 04/21/1987

Comments: There are no documents that match this date or activity in the

current files.

Completed Area Name: PROJECT WIDE
Completed Sub Area Name: Not reported
Completed Document Type: Site Screening
Completed Date: 10/08/2001

Comments: This site is regulated as a hazardous materials storage area by the

Santa Clara County Health Services as the local Certified Unified

Program Agency. There are no records of releases.

Completed Area Name: PROJECT WIDE Completed Sub Area Name: Not reported

Completed Document Type: Preliminary Assessment Report

Completed Date: 08/31/1985

Comments: All documented PCB contamination has been cleaned up, the storage

unit is presently permitted, and the University is following a

Direction Distance

Elevation Site Database(s) EPA ID Number

SAN JOSE STATE UNIVERSITY CHEMICAL DEPT (Continued)

1000121113

EDR ID Number

standard operating procedure for disposal of chemical wastes.

Future Area Name: Not reported Future Sub Area Name: Not reported Future Document Type: Not reported Not reported Future Due Date: Not reported Schedule Area Name: Schedule Sub Area Name: Not reported Schedule Document Type: Not reported Schedule Due Date: Not reported Schedule Revised Date: Not reported

AL191 SAN JOSE GAS WORKS EDR MGP 1008407765

ESE E. SAN FERNANDO AND S. 4TH N/A

1/2-1 SAN JOSE, CA 95112

0.651 mi.

3437 ft. Site 1 of 2 in cluster ALRelative: Manufactured Gas Plants:

Higher Alternate Name:SAN JOSE LIGHT AND POWER CO. No additional information available

Actual: 87 ft.

AL192 SAN ANTONIO PLAZA BLOCK 4 NORTH ENVIROSTOR S106568336 ESE WEST SAN FERNANDO ST & 4TH STREET VCP N/A

ESE WEST SAN FERNANDO ST & 4TH STREET 1/2-1 SAN JOSE, CA 95113

0.655 mi.

3456 ft. Site 2 of 2 in cluster AL

Relative: ENVIROSTOR:

 Higher
 Name:
 SAN ANTONIO PLAZA BLOCK 4 NORTH

 Actual:
 Address:
 WEST SAN FERNANDO ST & 4TH STREET

87 ft. City,State,Zip: SAN JOSE, CA 95113

Facility ID: 43490065
Status: Certified
Status Date: 06/26/1995
Site Code: 200528

Site Type: Voluntary Cleanup
Site Type Detailed: Voluntary Cleanup

Acres: 1.7
NPL: NO
Regulatory Agencies: SMBRP
Lead Agency: SMBRP
Program Manager: Not reported
Supervisor: Barbara Cook
Division Branch: Cleanup Berkeley

Assembly: 27 Senate: 15

Special Program: Voluntary Cleanup Program

Restricted Use: NO

Site Mgmt Req: NONE SPECIFIED Funding: Responsible Party Latitude: 37.33555
Longitude: -121.8861

APN: NONE SPECIFIED

Past Use: MANUFACTURED GAS PLANT

Direction Distance

Elevation Site Database(s) EPA ID Number

SAN ANTONIO PLAZA BLOCK 4 NORTH (Continued)

S106568336

EDR ID Number

Potential COC: Polynuclear aromatic hydrocarbons (PAHs Confirmed COC: Polynuclear aromatic hydrocarbons (PAHs

Potential Description: SOIL

Alias Name: BLOCK FOUR: ANTONIO PLAZA

Alias Type: Alternate Name
Alias Name: 110033609021
Alias Type: EPA (FRS #)
Alias Name: 200528

Alias Type: Project Code (Site Code)

Alias Name: 43490065

Alias Type: Envirostor ID Number

Completed Info:

Completed Area Name: PROJECT WIDE Completed Sub Area Name: Not reported

Completed Document Type: Removal Action Completion Report

Completed Date: 06/26/1995 Comments: Not reported

Completed Area Name: PROJECT WIDE Completed Sub Area Name: Not reported

Completed Document Type: Remedial Investigation / Feasibility Study

Completed Date: 06/30/1994 Comments: Completed RIFS.

Completed Area Name: PROJECT WIDE
Completed Sub Area Name: Not reported
Completed Document Type: Site Screening
Completed Date: 10/20/1992

Comments: Completed Site Screening.

Completed Area Name: PROJECT WIDE Completed Sub Area Name: Not reported

Completed Document Type: *Voluntary Cleanup Agreement Completion

Completed Date: 06/30/1995 Comments: Completed PEA.

Completed Area Name: PROJECT WIDE
Completed Sub Area Name: Not reported
Completed Document Type: Certification
06/26/1995
Comments: Not reported

Completed Area Name: PROJECT WIDE Completed Sub Area Name: Not reported

Completed Document Type: Standard Voluntary Agreement

Completed Date: 10/25/1994 Comments: Signed a VCA

Future Area Name: Not reported Future Sub Area Name: Not reported Not reported Future Document Type: Future Due Date: Not reported Not reported Schedule Area Name: Not reported Schedule Sub Area Name: Schedule Document Type: Not reported Schedule Due Date: Not reported Schedule Revised Date: Not reported

Direction Distance

Elevation Site Database(s) EPA ID Number

SAN ANTONIO PLAZA BLOCK 4 NORTH (Continued)

S106568336

EDR ID Number

VCP:

Name: SAN ANTONIO PLAZA BLOCK 4 NORTH Address: WEST SAN FERNANDO ST & 4TH STREET

City, State, Zip: SAN JOSE, CA 95113

Facility ID: 43490065
Site Type: Voluntary Cleanup
Site Type Detail: Voluntary Cleanup
Site Mgmt. Req.: NONE SPECIFIED

Acres: 1.7
National Priorities List: NO
Cleanup Oversight Agencies: SMBRP
Lead Agency: SMBRP

Lead Agency Description: DTSC - Site Cleanup Program

Project Manager: Not reported
Supervisor: Barbara Cook
Division Branch: Cleanup Berkeley

 Site Code:
 200528

 Assembly:
 27

 Senate:
 15

Special Programs Code: Voluntary Cleanup Program

Status: Certified
Status Date: 06/26/1995
Restricted Use: NO

Funding: Responsible Party
Lat/Long: 37.33555 / -121.8861
APN: NONE SPECIFIED

Past Use: MANUFACTURED GAS PLANT

Potential COC: 30019 Confirmed COC: 30019 Potential Description: SOIL

Alias Name: BLOCK FOUR: ANTONIO PLAZA

Alias Type: Alternate Name
Alias Name: 110033609021
Alias Type: EPA (FRS #)
Alias Name: 200528

Alias Type: Project Code (Site Code)

Alias Name: 43490065
Alias Type: Envirostor ID Number

Completed Info:

Completed Area Name: PROJECT WIDE Completed Sub Area Name: Not reported

Completed Document Type: Removal Action Completion Report

Completed Date: 06/26/1995 Comments: Not reported

Completed Area Name: PROJECT WIDE Completed Sub Area Name: Not reported

Completed Document Type: Remedial Investigation / Feasibility Study

Completed Date: 06/30/1994 Comments: Completed RIFS.

Completed Area Name: PROJECT WIDE
Completed Sub Area Name: Not reported
Completed Document Type: Site Screening
Completed Date: 10/20/1992

Comments: Completed Site Screening.

Direction Distance

Elevation Site Database(s) EPA ID Number

SAN ANTONIO PLAZA BLOCK 4 NORTH (Continued)

S106568336

EDR ID Number

Completed Area Name: PROJECT WIDE Completed Sub Area Name: Not reported

Completed Document Type: *Voluntary Cleanup Agreement Completion

Completed Date: 06/30/1995 Comments: Completed PEA.

Completed Area Name: PROJECT WIDE
Completed Sub Area Name: Not reported
Completed Document Type: Certification
06/26/1995
Comments: Not reported

Completed Area Name: PROJECT WIDE Completed Sub Area Name: Not reported

Completed Document Type: Standard Voluntary Agreement

Completed Date: 10/25/1994 Comments: Signed a VCA

Future Area Name: Not reported Future Sub Area Name: Not reported Future Document Type: Not reported Future Due Date: Not reported Not reported Schedule Area Name: Schedule Sub Area Name: Not reported Schedule Document Type: Not reported Schedule Due Date: Not reported Schedule Revised Date: Not reported

HORACE MANN ELEMENTARY SCHOOL SITE

55 NORTH SEVENTH STREET

1/2-1 SAN JOSE, CA 95112

0.687 mi. 3627 ft.

193

East

Relative: ENVIROSTOR:

Higher Name: HORACE MANN ELEMENTARY SCHOOL SITE

Actual: Address: 55 NORTH SEVENTH STREET

84 ft. City,State,Zip: SAN JOSE, CA 95112

Facility ID: 43820007 Status: No Action Required

Status Date: 02/28/2002 Site Code: 204093

Site Type: School Investigation

Site Type Detailed: School
Acres: 2.8
NPL: NO
Regulatory Agencies: SMBRP
Lead Agency: SMBRP
Program Manager: Not reported
Supervisor: Mark Malinowski

Division Branch: Northern California Schools & Santa Susana

Assembly: 27 Senate: 15

Special Program: Not reported

Restricted Use: NO

Site Mgmt Req: NONE SPECIFIED Funding: School District Latitude: 37.3393

ENVIROSTOR

SCH

S118756962

N/A

Direction Distance

Elevation Site Database(s) EPA ID Number

HORACE MANN ELEMENTARY SCHOOL SITE (Continued)

S118756962

EDR ID Number

Longitude: -121.8851

APN: NONE SPECIFIED

Past Use: * EDUCATIONAL SERVICES

Potential COC: NONE SPECIFIED No Contaminants found

Confirmed COC: NONE SPECIFIED

Potential Description: NMA

Alias Name: HORACE MANN ELEMENTARY SCHOOL SITE

Alias Type: Alternate Name
Alias Name: SAN JOSE USD
Alias Type: Alternate Name

Alias Name: SAN JOSE USD-HORACE MANN ELEM

Alias Type: Alternate Name

Alias Name: 204093

Alias Type: Project Code (Site Code)

Alias Name: 43820007

Alias Type: Envirostor ID Number

Completed Info:

Completed Area Name: PROJECT WIDE
Completed Sub Area Name: Not reported
Completed Document Type: Phase 1
Completed Date: 02/28/2002

Comments: Phase 1 - Pursuant to an agreement between the Department of Toxic

Substances Control (DTSC) and the California Department of Education, DTSC's Site Mitigation Program completed a review of a Phase 1

Environmental Assessment and has made a "No Action" determination for

this Site.

Completed Area Name: PROJECT WIDE Completed Sub Area Name: Not reported

Completed Document Type: Cost Recovery Closeout Memo

Completed Date: 10/28/2002 Comments: Not reported

Completed Area Name: PROJECT WIDE Completed Sub Area Name: Not reported

Completed Document Type: Site Inspections/Visit (Non LUR)

Completed Date: 02/15/2002 Comments: Not reported

Future Area Name: Not reported Future Sub Area Name: Not reported Future Document Type: Not reported Future Due Date: Not reported Schedule Area Name: Not reported Schedule Sub Area Name: Not reported Schedule Document Type: Not reported Schedule Due Date: Not reported Not reported Schedule Revised Date:

SCH:

Name: HORACE MANN ELEMENTARY SCHOOL SITE

Address: 55 NORTH SEVENTH STREET

City, State, Zip: SAN JOSE, CA 95112

Facility ID: 43820007

Site Type: School Investigation

Direction Distance

Elevation Site Database(s) EPA ID Number

HORACE MANN ELEMENTARY SCHOOL SITE (Continued)

S118756962

EDR ID Number

Site Type Detail: School

Site Mgmt. Req.: NONE SPECIFIED

Acres: 2.8
National Priorities List: NO
Cleanup Oversight Agencies: SMBRP
Lead Agency: SMBRP

Lead Agency Description: DTSC - Site Cleanup Program

Project Manager: Not reported Supervisor: Mark Malinowski

Division Branch: Northern California Schools & Santa Susana

 Site Code:
 204093

 Assembly:
 27

 Senate:
 15

Special Program Status: Not reported Status: No Action Required

Status Date: 02/28/2002

Restricted Use: NO

Funding: School District Latitude: 37.3393 Longitude: -121.8851

APN: NONE SPECIFIED

Past Use: * EDUCATIONAL SERVICES

Potential COC: NONE SPECIFIED, No Contaminants found

Confirmed COC: NONE SPECIFIED

Potential Description: NMA

Alias Name: HORACE MANN ELEMENTARY SCHOOL SITE

Alias Type: Alternate Name
Alias Name: SAN JOSE USD
Alias Type: Alternate Name

Alias Name: SAN JOSE USD-HORACE MANN ELEM

Alias Type: Alternate Name

Alias Name: 204093

Alias Type: Project Code (Site Code)

Alias Name: 43820007

Alias Type: Envirostor ID Number

Completed Info:

Completed Area Name: PROJECT WIDE
Completed Sub Area Name: Not reported
Completed Document Type: Phase 1
Completed Date: 02/28/2002

Comments: Phase 1 - Pursuant to an agreement between the Department of Toxic

Substances Control (DTSC) and the California Department of Education, DTSC's Site Mitigation Program completed a review of a Phase 1 Environmental Assessment and has made a "No Action" determination for

this Site.

Completed Area Name: PROJECT WIDE Completed Sub Area Name: Not reported

Completed Document Type: Cost Recovery Closeout Memo

Completed Date: 10/28/2002 Comments: Not reported

Completed Area Name: PROJECT WIDE Completed Sub Area Name: Not reported

Completed Document Type: Site Inspections/Visit (Non LUR)

Completed Date: 02/15/2002 Comments: Not reported

Direction Distance

EDR ID Number Elevation Site Database(s) **EPA ID Number**

HORACE MANN ELEMENTARY SCHOOL SITE (Continued)

S118756962

Future Area Name: Not reported Not reported Future Sub Area Name: Future Document Type: Not reported Future Due Date: Not reported Schedule Area Name: Not reported Not reported Schedule Sub Area Name: Not reported Schedule Document Type: Schedule Due Date: Not reported Schedule Revised Date: Not reported

RIVER PARK DEVEL LINCOLN PROPERTIES ENVIROSTOR S101542345 194

SSE 333 SAN CARLOS ST W **CPS-SLIC** N/A 1/2-1 SAN JOSE, CA 95126 **CHMIRS** 0.740 mi. **CERS**

3909 ft.

Relative: **ENVIROSTOR:**

Higher Name: RIVER PARK DEVELOPMENT, LINCOLN PROPERTY 333 WEST SAN CARLOS STREET

Address: Actual:

SAN JOSE, CA 95110 City,State,Zip: 90 ft.

Facility ID: 43150003 Status: Refer: RWQCB Status Date: 07/15/1998 Site Code: Not reported Site Type: Evaluation Site Type Detailed: Evaluation Acres: 0.5 NPL: NO

Regulatory Agencies: RWQCB 2 - San Francisco Bay Lead Agency: RWQCB 2 - San Francisco Bay

Program Manager: Not reported

Supervisor: Referred - Not Assigned Division Branch: Cleanup Berkeley

Assembly: 27 Senate: 15

Special Program: Not reported

Restricted Use: NO

NONE SPECIFIED Site Mgmt Req: Responsible Party Funding: Latitude: 37.32870

Longitude: -121.8941 APN: 259-43-072

Past Use: ENGINE TESTING/REPAIR, LAUNDRY SERVICES, RESIDENTIAL AREA

Potential COC: Tetrachloroethylene (PCE Confirmed COC: Tetrachloroethylene (PCE

Potential Description: OTH, SOIL

RED STAR LAUNDRY Alias Name: Alias Type: Alternate Name Alias Name: 259-43-072 Alias Type: APN

Alias Name: CAD981676430

Alias Type: **EPA Identification Number**

Alias Name: 43150003

Alias Type: **Envirostor ID Number**

Completed Info:

Completed Area Name: PROJECT WIDE Completed Sub Area Name: Not reported

Direction Distance

Elevation Site Database(s) **EPA ID Number**

RIVER PARK DEVEL LINCOLN PROPERTIES (Continued)

S101542345

EDR ID Number

Completed Document Type: * Discovery Completed Date: 08/09/1989

Comments: Facility Identified: EPA Federal Investigation Team (FIT) Screening

Site Inspection (SSI). EPA completed SSI and recommend Listing Site

Inspection (LSI).

Future Area Name: Not reported Not reported Future Sub Area Name: Not reported Future Document Type: Future Due Date: Not reported Schedule Area Name: Not reported Not reported Schedule Sub Area Name: Schedule Document Type: Not reported Schedule Due Date: Not reported Schedule Revised Date: Not reported

SLIC REG 2:

Region:

Facility ID: 43S0161

Facility Status: Preliminary site assessment workplan submitted

Date Closed: Not reported Local Case #: Not reported How Discovered: Tank Closure Leak Cause: UNK Leak Source: UNK

Date Confirmed: Not reported

Date Prelim Site Assmnt Workplan Submitted: 5/22/1995 Date Preliminary Site Assessment Began: Not reported Date Pollution Characterization Began: Not reported Date Remediation Plan Submitted: Not reported Date Remedial Action Underway: Not reported Date Post Remedial Action Monitoring Began: Not reported

CPS-SLIC:

RIVER PARK DEVEL LINCOLN PROPERTIES Name:

333 SAN CARLOS ST W Address: City, State, Zip: SAN JOSE, CA 95126

Region: STATE

Completed - Case Closed Facility Status:

05/23/2017 Status Date: Global Id: T0608591617

Lead Agency: SAN FRANCISCO BAY RWQCB (REGION 2)

Lead Agency Case Number: Not reported 37.328803 Latitude: Longitude: -121.893063 Case Type: Cleanup Program Site

Case Worker: UUU

Local Agency: Not reported RB Case Number: 43S0161 File Location: Not reported

Potential Media Affected: Other Groundwater (uses other than drinking water)

Potential Contaminants of Concern: * Solvents Site History: Not reported

Click here to access the California GeoTracker records for this facility:

Distance

Elevation Site Database(s) EPA ID Number

RIVER PARK DEVEL LINCOLN PROPERTIES (Continued)

S101542345

EDR ID Number

CHMIRS:

Name: Not reported 333 WEST SAN CARLOS Address: City, State, Zip: SAN JOSE, CA OES Incident Number: 4-3798 07/05/2014 OES notification: OES Date: Not reported **OES Time:** Not reported **Date Completed:** Not reported Property Use: Not reported Agency Id Number: Not reported Agency Incident Number: Not reported Time Notified: Not reported Time Completed: Not reported Surrounding Area: Not reported **Estimated Temperature:** Not reported **Property Management:** Not reported More Than Two Substances Involved?: Not reported Resp Agncy Personel # Of Decontaminated: Not reported Responding Agency Personel # Of Injuries: Not reported Responding Agency Personel # Of Fatalities: Not reported Others Number Of Decontaminated: Not reported Others Number Of Injuries: Not reported Others Number Of Fatalities: Not reported Vehicle Make/year: Not reported Vehicle License Number: Not reported Vehicle State: Not reported Vehicle Id Number: Not reported CA DOT PUC/ICC Number: Not reported Not reported Company Name: Reporting Officer Name/ID: Not reported Report Date: Not reported Facility Telephone: Not reported

Waterway Involved: Yes

Waterway: Guadalupe River Spill Site: Merchant/Business

Cleanup By:

Containment: Not reported What Happened: Not reported Not reported Type: Measure: Not reported Other: Not reported Type: **SEWAGE** Measure: Gal(s) Other: Not reported 1444 Date/Time: Year: 2014

Agency: City of San Jose
Incident Date: 7/5/2014
Admin Agency: Not reported
Amount: Not reported
Contained: Yes

Site Type: Guadalupe River
E Date: Not reported
Substance: Sewage
Quantity Released: 600
Unknown: Not reported

MAP FINDINGS Map ID

Direction Distance

EDR ID Number Elevation Site Database(s) **EPA ID Number**

RIVER PARK DEVEL LINCOLN PROPERTIES (Continued)

S101542345

Substance #2: Not reported Not reported Substance #3: Not reported Evacuations: Number of Injuries: Not reported Number of Fatalities: Not reported

#1 Pipeline: No #2 Pipeline: No #3 Pipeline: No #1 Vessel >= 300 Tons: No #2 Vessel >= 300 Tons: No #3 Vessel >= 300 Tons: No Evacs: No Injuries: Blockage Fatals: No Comments: Not reported

RP states blockage in the city main caused a Description: release out a manhole. Cleanup is in progress. RP

states that approximately 5 gallons entered the

Guadalupe River.

CERS:

RIVER PARK DEVEL LINCOLN PROPERTIES Name:

Address: 333 SAN CARLOS ST W SAN JOSE, CA 95126 City,State,Zip:

Site ID: 422609 CERS ID: T0608591617 **CERS** Description: Cleanup Program Site

Affiliation:

Affiliation Type Desc: Regional Board Caseworker

Entity Name: Regional Water Board - SAN FRANCISCO BAY RWQCB (REGION 2)

Entity Title: Not reported

Affiliation Address: 1515 CLAY ST SUITE 1400

Affiliation City: OAKLAND Affiliation State: CA

Affiliation Country: Not reported Affiliation Zip: Not reported Affiliation Phone: Not reported

195 SAFE-WAY CHEMICAL CO INC **HWP** S107144590 **664 STOCKTON AVE** West N/A

1/2-1 0.751 mi.

SAN JOSE, CA 95126 3966 ft.

Relative: HWP:

Lower Name: SAFE-WAY CHEMICAL CO INC

664 STOCKTON AVE Address: Actual: City,State,Zip: SAN JOSE, CA 951262433 80 ft.

EPA Id: CAD042345884 Cleanup Status: **CLOSED** Latitude: 37.34044 Longitude: -121.9124

Facility Type: Historical - Non-Operating

Facility Size: Not reported Not reported Team: Supervisor: Not reported

Direction Distance

Elevation Site Database(s) EPA ID Number

SAFE-WAY CHEMICAL CO INC (Continued)

S107144590

EDR ID Number

Site Code: 200555
Assembly District: 28
Senate District: 15

Public Information Officer: Not reported Public Information Officer: Not reported

Activities:

EPA ld: CAD042345884

Facility Type: Historical - Non-Operating

Unit Names: Unit 1

Event Description: New Operating Permit - FINAL PERMIT (EFFECTIVE)

Actual Date: 12/19/1997

EPA Id: CAD042345884

Facility Type: Historical - Non-Operating

Unit Names: Unit 1

Event Description: New Operating Permit - APPLICATION PART B RECEIVED

Actual Date: 07/26/1996

Closure:

EPA ld: CAD042345884

Facility Type: Historical - Non-Operating

Unit Names: Unit 1

Event Description: Closure Final - CLOSURE PLAN APPROVED

Actual Date: 10/10/2002

EPA ld: CAD042345884

Facility Type: Historical - Non-Operating

Unit Names: Unit 1

Event Description: Closure Final - ISSUE CLOSURE VERIFICATION

Actual Date: 10/15/2004

EPA ld: CAD042345884

Facility Type: Historical - Non-Operating

Unit Names: Unit 1

Event Description: Closure Final - RECEIVE CLOSURE CERTIFICATION

Actual Date: 12/29/2003

Alias:

EPA Id: CAD042345884

Facility Type: Historical - Non-Operating Alias Type: Project Code (Site Code)

Alias: 200555

AM196 CHESTNUT STREET ENVIROSTOR S108195956

WNW CHESTNUT AND TAYLOR STREETS

1/2-1 SAN JOSE, CA 95110

0.766 mi.

4043 ft. Site 1 of 2 in cluster AM

Relative: ENVIROSTOR:

Lower Name: CHESTNUT STREET

Actual: Address: CHESTNUT AND TAYLOR STREETS

81 ft. City, State, Zip: SAN JOSE, CA 95110

Facility ID: 60000431
Status: Active

N/A

VCP

Direction Distance

Elevation Site Database(s) EPA ID Number

CHESTNUT STREET (Continued)

S108195956

EDR ID Number

Status Date: 09/01/2006 Site Code: 201721

Site Type: Voluntary Cleanup
Site Type Detailed: Voluntary Cleanup

Acres: 1.15
NPL: NO
Regulatory Agencies: SMBRP
Lead Agency: SMBRP
Program Manager: Nicole Yuen
Supervisor: Cheryl Prowell
Division Branch: Cleanup Berkeley

Assembly: 27 Senate: 15

Special Program: Voluntary Cleanup Program

Restricted Use: NO

Site Mgmt Req: NONE SPECIFIED Funding: Responsible Party

Latitude: 37.34193 Longitude: -121.9130 APN: 259-09-049

Past Use: DISTRIBUTOR - CHEMICAL, RAILROAD RIGHT OF WAY, VEHICLE MAINTENANCE,

TRANSPORTATION - WAREHOUSING

Potential COC: Under Investigation Freon 113 Tetrachloroethylene (PCE

1,1,1-Trichloroethane (TCA Trichloroethylene (TCE Vinyl chloride

1,1-Dichloroethane 1,2-Dichloroethane (EDC Toluene

1,2,4-Trimethylbenzene

Confirmed COC: Freon 113 Tetrachloroethylene (PCE 1,1,1-Trichloroethane (TCA

Trichloroethylene (TCE Vinyl chloride 1,1-Dichloroethane 1,2-Dichloroethane (EDC Toluene 1,2,4-Trimethylbenzene Under

Investigation

Potential Description: OTH, SOIL, SV

Alias Name: Chestnut Street Formerly Leased

Alias Type: Alternate Name
Alias Name: Chestnut Street Leased
Alias Type: Alternate Name

Alias Type: Alternate Nar Alias Name: 259-09-049 Alias Type: APN

Alias Name: 110033620357 Alias Type: EPA (FRS #) Alias Name: 201721

Alias Type: Project Code (Site Code)

Alias Name: 60000431

Alias Type: Envirostor ID Number

Completed Info:

Completed Area Name: PROJECT WIDE
Completed Sub Area Name: Not reported
Completed Document Type: Community Profile
08/18/2008

Comments: Received the signed copy of the Community profile.

Completed Area Name: PROJECT WIDE Completed Sub Area Name: Not reported

Completed Document Type: Remedial Investigation Workplan

Completed Date: 05/02/2008

Comments: Workplan approved to do additional off site soil gas and ground water

sampling.

Direction Distance

Elevation Site Database(s) EPA ID Number

CHESTNUT STREET (Continued)

S108195956

EDR ID Number

Completed Area Name: PROJECT WIDE
Completed Sub Area Name: Not reported
Completed Document Type: Fieldwork
Completed Date: 07/06/2012

Comments: The Phase IV field investigation was completed.

Completed Area Name: PROJECT WIDE Completed Sub Area Name: Not reported

Completed Document Type: Remedial Investigation Workplan

Completed Date: 11/21/2011 Comments: Not reported

Completed Area Name: PROJECT WIDE Completed Sub Area Name: Not reported

Completed Document Type: Remedial Investigation Report

Completed Date: 07/24/2015 Comments: Not reported

Completed Area Name: PROJECT WIDE
Completed Sub Area Name: Not reported
Completed Document Type: Fieldwork
Completed Date: 12/20/2013

Comments: The sampling that was included in the Soil Vapor Probe Installation

and Sampling Work Plan Revision II, approved by DTSC on October 30,

2013, was completed.

Completed Area Name: PROJECT WIDE Completed Sub Area Name: Not reported

Completed Document Type: Site Characterization Report

Completed Date: 09/15/2016
Comments: Not reported

Completed Area Name: PROJECT WIDE
Completed Sub Area Name: Not reported
Completed Document Type: Work Notice
Completed Date: 11/29/2011

Comments: Work notice announcing Remedial Investigation field work sent to

surrounding areas and posted on the week of November 22, 2011.

Completed Area Name: PROJECT WIDE Completed Sub Area Name: Not reported

Completed Document Type: Remedial Investigation Workplan

Completed Date: 05/17/2012 Comments: Not reported

Completed Area Name: PROJECT WIDE
Completed Sub Area Name: Not reported
Completed Document Type: Technical Workplan
Completed Date: 10/30/2013
Comments: Not reported

Completed Area Name: PROJECT WIDE
Completed Sub Area Name: Not reported
Completed Document Type: Work Notice
Completed Date: 12/09/2013

Comments: The work notice was distributed to inform the community about soil

and soil vapor sampling activities to be conducted at and in the

Direction Distance Elevation

ation Site Database(s) EPA ID Number

CHESTNUT STREET (Continued)

S108195956

EDR ID Number

immediate vicinity of the Site.

Completed Area Name: PROJECT WIDE
Completed Sub Area Name: Not reported
Completed Document Type: Technical Report
Completed Date: 07/19/2016
Comments: Not reported

Completed Area Name: PROJECT WIDE
Completed Sub Area Name: Not reported
Completed Document Type: Technical Workplan
Completed Date: 04/22/2015

Comments: The Upgradient Groundwater Investigation Workplan outlines a scope of

work primarily for the purpose of determining the presence or absence of volatile organic compounds upgradient of the Site. The scope of work consists of three mobilizations along three subsurface boring transects (upgradient, along Asbury Street and Coleman Avenue). The August 29, 2014 Workplan was modified by a March 17, 2015 Response to Comments document submitted by ARCADIS to address DTSC's comments on

the Workplan.

Completed Area Name: PROJECT WIDE
Completed Sub Area Name: Not reported
Completed Document Type: Fieldwork
Completed Date: 06/19/2015

Comments: The field investigation activities included in the Upgradient

Groundwater Investigation Workplan were started on June 19, 2015.

Completed Area Name: PROJECT WIDE
Completed Sub Area Name: Not reported
Completed Document Type: Work Notice
Completed Date: 06/12/2015

Comments: A work notice was distributed to inform the community about drilling

and groundwater sampling to be conducted at 22 locations along Asbury Street and Coleman Avenue, and which was to scheduled to begin on

June 19, 2015.

Completed Area Name: PROJECT WIDE
Completed Sub Area Name: Not reported
Completed Document Type: Technical Workplan
Completed Date: 07/07/2016

Comments: The Additional Soil Vapor Investigation Work Plan outlines additional

investigation activities to delineate the occurrence and

concentrations of volatile organic compounds in shallow soil vapor near occupied properties across Chestnut Street, immediately east of

the site. The additional investigation activities include the

installation of four additional nested soil vapor probes, with two to three probes in each boring. An additional round of soil vapor sampling is to be performed in 32 existing soil vapor probes (16 locations at 2 depths) and in the new soil vapor probes that are to

be installed.

Completed Area Name: PROJECT WIDE
Completed Sub Area Name: Not reported
Completed Document Type: Fieldwork
Completed Date: 03/14/2017

Comments: Soil gas sampling that was included in scope of the Additional Soil

Distance Elevation

vation Site Database(s) EPA ID Number

CHESTNUT STREET (Continued)

S108195956

EDR ID Number

Vapor Investigation Work Plan approved by DTSC on July 7, 2016 was

completed.

Completed Area Name: PROJECT WIDE
Completed Sub Area Name: Not reported
Completed Document Type: Work Notice
Completed Date: 01/17/2017

Comments: Work notice providing for the soil gas and groundwater sampling that

is to take place for 4-5 weeks starting at the end of January 2017.

Completed Area Name: PROJECT WIDE
Completed Sub Area Name: Not reported
Completed Document Type: Technical Report
Completed Date: 02/02/2016
Comments: Not reported

Completed Area Name: PROJECT WIDE Completed Sub Area Name: Not reported

Completed Document Type: Annual Oversight Cost Estimate

Completed Date: 10/01/2010
Comments: Not reported

Completed Area Name: PROJECT WIDE Completed Sub Area Name: Not reported

Completed Document Type: Annual Oversight Cost Estimate

Completed Date: 12/14/2011 Comments: Not reported

Completed Area Name: PROJECT WIDE Completed Sub Area Name: Not reported

Completed Document Type: Annual Oversight Cost Estimate

Completed Date: 10/18/2013

Comments: Cost estimate letter sent to RP.

Completed Area Name: PROJECT WIDE Completed Sub Area Name: Not reported

Completed Document Type: Annual Oversight Cost Estimate

Completed Date: 10/15/2014

Comments: DTSC letter with oversight cost estimate for fiscal year 2014/2015.

Completed Area Name: PROJECT WIDE Completed Sub Area Name: Not reported

Completed Document Type: Annual Oversight Cost Estimate

Completed Date: 10/21/2015 Comments: Not reported

Completed Area Name: PROJECT WIDE Completed Sub Area Name: Not reported

Completed Document Type: Annual Oversight Cost Estimate

Completed Date: 09/26/2016

Comments: DTSC letter with oversight cost estimate for fiscal year 2016/2017

Completed Area Name: PROJECT WIDE Completed Sub Area Name: Not reported

Completed Document Type: Annual Oversight Cost Estimate

Completed Date: 10/18/2017

Comments: DTSC annual oversight cost estimate letter for fiscal year 2017/2018.

Distance

Elevation Site Database(s) EPA ID Number

CHESTNUT STREET (Continued)

S108195956

EDR ID Number

Completed Area Name: PROJECT WIDE
Completed Sub Area Name: Not reported
Completed Document Type: Pre-HARP Form
Completed Date: 03/29/2017

Comments: Pre-HARP form completed and signed prior to site visit on 3/28/2017.

Completed Area Name: PROJECT WIDE
Completed Sub Area Name: Not reported
Completed Document Type: Correspondence
Completed Date: 05/31/2018

Comments: DTSC sent letters to 597 Chestnut Street, 730 Chestnut Street, and

738 Chestnut Street explaining that DTSC is overseeing a remedial investigation at 725 Chestnut Street (the Site) and Arcadis and UPRR wish to have access to these private properties to conduct further

remedial investigation activities.

Completed Area Name: PROJECT WIDE Completed Sub Area Name: Not reported

Completed Document Type: Request for Tribal Outreach

Completed Date: 06/14/2019
Comments: Not reported

Completed Area Name: PROJECT WIDE Completed Sub Area Name: Not reported

Completed Document Type: Annual Oversight Cost Estimate

Completed Date: 10/01/2019

Comments: Cost estimate letter forecasting DTSC's oversight costs for the

2019/2020 fiscal year.

Completed Area Name: PROJECT WIDE Completed Sub Area Name: Not reported

Completed Document Type: Site Characterization Workplan

Completed Date: 12/02/2016 Comments: Not reported

Completed Area Name: PROJECT WIDE
Completed Sub Area Name: Not reported
Completed Document Type: Fieldwork
Completed Date: 05/01/2017

Comments: The fieldwork involved installing three shallow groundwater wells and

two deeper wells onsite. CPT logs and grab groundwater samples were

collected as well.

Completed Area Name: PROJECT WIDE Completed Sub Area Name: Not reported

Completed Document Type: Site Characterization Report

Completed Date: 09/27/2018
Comments: Not reported

Completed Area Name: PROJECT WIDE Completed Sub Area Name: Not reported

Completed Document Type: Site Characterization Report

Completed Date: 08/14/2019
Comments: Not reported

Completed Area Name: PROJECT WIDE Completed Sub Area Name: Not reported

Direction Distance

Elevation Site Database(s) EPA ID Number

CHESTNUT STREET (Continued)

S108195956

EDR ID Number

Completed Document Type: Site Characterization Workplan

Completed Date: 09/25/2018
Comments: Not reported

Completed Area Name: PROJECT WIDE
Completed Sub Area Name: Not reported
Completed Document Type: Fieldwork
Completed Date: 12/22/2017

Comments: Cone penetrometer testing was performed at the site. The work was

associated with the Downgradient Groundwater Investigation Work Plan.

The vertical aquifer profiling included in the Work Plan is to take

place in 2018.

Completed Area Name: PROJECT WIDE Completed Sub Area Name: Not reported

Completed Document Type: Standard Voluntary Agreement

Completed Date: 02/20/2007

Comments: VCA for site characterization and removal action under DTSC's

oversight.

Completed Area Name: PROJECT WIDE Completed Sub Area Name: Not reported

Completed Document Type: Annual Oversight Cost Estimate

Completed Date: 10/28/2009

Comments: Annual cost estimate letter for July 2009 to June 30, 2010

Future Area Name: PROJECT WIDE Future Sub Area Name: Not reported

Future Document Type: Remedial Action Completion Report

Future Due Date: 2023

Future Sub Area Name: PROJECT WIDE
Future Sub Area Name: Not reported
Future Description Action In Proceedings Action In Inc. (In Inc.) In Proceedings Action In Inc. (In Inc.) In Inc.

Future Document Type: Remedial Action Plan

Future Due Date: 2021

Future Area Name: PROJECT WIDE
Future Sub Area Name: Not reported
Future Document Type: Certification
Future Due Date: 2024

Schedule Area Name: PROJECT WIDE Schedule Sub Area Name: Not reported

Schedule Document Type: Feasibility Study Report

Schedule Due Date: 01/30/2021
Schedule Revised Date: Not reported
Schedule Area Name: PROJECT WIDE
Schedule Sub Area Name: Not reported

Schedule Document Type: Site Characterization Report

Schedule Due Date: 12/31/2019 Schedule Revised Date: 08/15/2020

VCP:

Name: CHESTNUT STREET

Address: CHESTNUT AND TAYLOR STREETS

City, State, Zip: SAN JOSE, CA 95110

Facility ID: 60000431

Site Type: Voluntary Cleanup
Site Type Detail: Voluntary Cleanup
Site Mgmt. Req.: NONE SPECIFIED

Direction Distance

Elevation Site Database(s) EPA ID Number

CHESTNUT STREET (Continued)

S108195956

EDR ID Number

Acres: 1.15
National Priorities List: NO
Cleanup Oversight Agencies: SMBRP
Lead Agency: SMBRP

Lead Agency Description: DTSC - Site Cleanup Program

Project Manager: Nicole Yuen
Supervisor: Cheryl Prowell
Division Branch: Cleanup Berkeley

 Site Code:
 201721

 Assembly:
 27

 Senate:
 15

Special Programs Code: Voluntary Cleanup Program

Status: Active
Status Date: 09/01/2006
Restricted Use: NO

Funding: Responsible Party Lat/Long: 37.34193 / -121.9130

APN: 259-09-049

Past Use: DISTRIBUTOR - CHEMICAL, RAILROAD RIGHT OF WAY, VEHICLE MAINTENANCE,

TRANSPORTATION - WAREHOUSING

Potential COC: 31001, 30012, 30022, 30026, 30027, 30028, 30192, 30193, 30550, 30577 Confirmed COC: 30012,30022,30026,30027,30028,30192,30193,30550,30577,31001

Potential Description: OTH, SOIL, SV

Alias Name: Chestnut Street Formerly Leased

Alias Type: Alternate Name

Alias Name: Chestnut Street Leased

Alias Type: Alternate Name
Alias Name: 259-09-049
Alias Type: APN

Alias Name: 110033620357 Alias Type: EPA (FRS #) Alias Name: 201721

Alias Type: Project Code (Site Code)

Alias Name: 60000431

Alias Type: Envirostor ID Number

Completed Info:

Completed Area Name: PROJECT WIDE
Completed Sub Area Name: Not reported
Completed Document Type: Community Profile
08/18/2008

Comments: Received the signed copy of the Community profile.

Completed Area Name: PROJECT WIDE Completed Sub Area Name: Not reported

Completed Document Type: Remedial Investigation Workplan

Completed Date: 05/02/2008

Comments: Workplan approved to do additional off site soil gas and ground water

sampling.

Completed Area Name: PROJECT WIDE
Completed Sub Area Name: Not reported
Completed Document Type: Fieldwork
Completed Date: 07/06/2012

Comments: The Phase IV field investigation was completed.

Completed Area Name: PROJECT WIDE Completed Sub Area Name: Not reported

Direction Distance

Elevation Site Database(s) EPA ID Number

CHESTNUT STREET (Continued)

S108195956

EDR ID Number

Completed Document Type: Remedial Investigation Workplan

Completed Date: 11/21/2011
Comments: Not reported

Completed Area Name: PROJECT WIDE Completed Sub Area Name: Not reported

Completed Document Type: Remedial Investigation Report

Completed Date: 07/24/2015 Comments: Not reported

Completed Area Name: PROJECT WIDE
Completed Sub Area Name: Not reported
Completed Document Type: Fieldwork
Completed Date: 12/20/2013

Comments: The sampling that was included in the Soil Vapor Probe Installation

and Sampling Work Plan Revision II, approved by DTSC on October 30,

2013, was completed.

Completed Area Name: PROJECT WIDE Completed Sub Area Name: Not reported

Completed Document Type: Site Characterization Report

Completed Date: 09/15/2016 Comments: Not reported

Completed Area Name: PROJECT WIDE
Completed Sub Area Name: Not reported
Completed Document Type: Work Notice
Completed Date: 11/29/2011

Comments: Work notice announcing Remedial Investigation field work sent to

surrounding areas and posted on the week of November 22, 2011.

Completed Area Name: PROJECT WIDE Completed Sub Area Name: Not reported

Completed Document Type: Remedial Investigation Workplan

Completed Date: 05/17/2012 Comments: Not reported

Completed Area Name: PROJECT WIDE
Completed Sub Area Name: Not reported
Completed Document Type: Technical Workplan

Completed Date: 10/30/2013 Comments: Not reported

Completed Area Name: PROJECT WIDE
Completed Sub Area Name: Not reported
Completed Document Type: Work Notice
Completed Date: 12/09/2013

Comments: The work notice was distributed to inform the community about soil

and soil vapor sampling activities to be conducted at and in the

immediate vicinity of the Site.

Completed Area Name: PROJECT WIDE
Completed Sub Area Name: Not reported
Completed Document Type: Technical Report
Completed Date: 07/19/2016
Comments: Not reported

Direction Distance Elevation

vation Site Database(s) EPA ID Number

CHESTNUT STREET (Continued)

S108195956

EDR ID Number

Completed Area Name: PROJECT WIDE
Completed Sub Area Name: Not reported
Completed Document Type: Technical Workplan
Completed Date: 04/22/2015

Comments: The Upo

The Upgradient Groundwater Investigation Workplan outlines a scope of work primarily for the purpose of determining the presence or absence of volatile organic compounds upgradient of the Site. The scope of work consists of three mobilizations along three subsurface boring transects (upgradient, along Asbury Street and Coleman Avenue). The August 29, 2014 Workplan was modified by a March 17, 2015 Response to Comments document submitted by ARCADIS to address DTSC's comments on

the Workplan.

Completed Area Name: PROJECT WIDE
Completed Sub Area Name: Not reported
Completed Document Type: Fieldwork
Completed Date: 06/19/2015

Comments: The field investigation activities included in the Upgradient

Groundwater Investigation Workplan were started on June 19, 2015.

Completed Area Name: PROJECT WIDE
Completed Sub Area Name: Not reported
Completed Document Type: Work Notice
Completed Date: 06/12/2015

Comments: A work notice was distributed to inform the community about drilling

and groundwater sampling to be conducted at 22 locations along Asbury Street and Coleman Avenue, and which was to scheduled to begin on

June 19, 2015.

Completed Area Name: PROJECT WIDE
Completed Sub Area Name: Not reported
Completed Document Type: Technical Workplan
Completed Date: 07/07/2016

Comments: The Additional Soil Vapor Investigation Work Plan outlines additional

investigation activities to delineate the occurrence and

concentrations of volatile organic compounds in shallow soil vapor near occupied properties across Chestnut Street, immediately east of

the site. The additional investigation activities include the installation of four additional nested soil vapor probes, with two to three probes in each boring. An additional round of soil vapor sampling is to be performed in 32 existing soil vapor probes (16

locations at 2 depths) and in the new soil vapor probes that are to

be installed.

Completed Area Name: PROJECT WIDE
Completed Sub Area Name: Not reported
Completed Document Type: Fieldwork
Completed Date: 03/14/2017

Comments: Soil gas sampling that was included in scope of the Additional Soil

Vapor Investigation Work Plan approved by DTSC on July 7, 2016 was

completed.

Completed Area Name: PROJECT WIDE
Completed Sub Area Name: Not reported
Completed Document Type: Work Notice
Completed Date: 01/17/2017

Comments: Work notice providing for the soil gas and groundwater sampling that

Direction Distance Elevation

evation Site Database(s) EPA ID Number

CHESTNUT STREET (Continued)

S108195956

EDR ID Number

is to take place for 4-5 weeks starting at the end of January 2017.

Completed Area Name: PROJECT WIDE
Completed Sub Area Name: Not reported
Completed Document Type: Technical Report
Completed Date: 02/02/2016
Comments: Not reported

Completed Area Name: PROJECT WIDE Completed Sub Area Name: Not reported

Completed Document Type: Annual Oversight Cost Estimate

Completed Date: 10/01/2010 Comments: Not reported

Completed Area Name: PROJECT WIDE Completed Sub Area Name: Not reported

Completed Document Type: Annual Oversight Cost Estimate

Completed Date: 12/14/2011 Comments: Not reported

Completed Area Name: PROJECT WIDE Completed Sub Area Name: Not reported

Completed Document Type: Annual Oversight Cost Estimate

Completed Date: 10/18/2013

Comments: Cost estimate letter sent to RP.

Completed Area Name: PROJECT WIDE Completed Sub Area Name: Not reported

Completed Document Type: Annual Oversight Cost Estimate

Completed Date: 10/15/2014

Comments: DTSC letter with oversight cost estimate for fiscal year 2014/2015.

Completed Area Name: PROJECT WIDE Completed Sub Area Name: Not reported

Completed Document Type: Annual Oversight Cost Estimate

Completed Date: 10/21/2015 Comments: Not reported

Completed Area Name: PROJECT WIDE Completed Sub Area Name: Not reported

Completed Document Type: Annual Oversight Cost Estimate

Completed Date: 09/26/2016

Comments: DTSC letter with oversight cost estimate for fiscal year 2016/2017

Completed Area Name: PROJECT WIDE Completed Sub Area Name: Not reported

Completed Document Type: Annual Oversight Cost Estimate

Completed Date: 10/18/2017

Comments: DTSC annual oversight cost estimate letter for fiscal year 2017/2018.

Completed Area Name: PROJECT WIDE
Completed Sub Area Name: Not reported
Completed Document Type: Pre-HARP Form
Completed Date: 03/29/2017

Comments: Pre-HARP form completed and signed prior to site visit on 3/28/2017.

Completed Area Name: PROJECT WIDE

Direction Distance

Elevation Site Database(s) EPA ID Number

CHESTNUT STREET (Continued)

S108195956

EDR ID Number

Completed Sub Area Name: Not reported
Completed Document Type: Correspondence
Completed Date: 05/31/2018

Comments: DTSC sent letters to 597 Chestnut Street, 730 Chestnut Street, and

738 Chestnut Street explaining that DTSC is overseeing a remedial investigation at 725 Chestnut Street (the Site) and Arcadis and UPRR wish to have access to these private properties to conduct further

remedial investigation activities.

Completed Area Name: PROJECT WIDE Completed Sub Area Name: Not reported

Completed Document Type: Request for Tribal Outreach

Completed Date: 06/14/2019
Comments: Not reported

Completed Area Name: PROJECT WIDE Completed Sub Area Name: Not reported

Completed Document Type: Annual Oversight Cost Estimate

Completed Date: 10/01/2019

Comments: Cost estimate letter forecasting DTSC's oversight costs for the

2019/2020 fiscal year.

Completed Area Name: PROJECT WIDE Completed Sub Area Name: Not reported

Completed Document Type: Site Characterization Workplan

Completed Date: 12/02/2016
Comments: Not reported

Completed Area Name: PROJECT WIDE
Completed Sub Area Name: Not reported
Completed Document Type: Fieldwork
Completed Date: 05/01/2017

Comments: The fieldwork involved installing three shallow groundwater wells and

two deeper wells onsite. CPT logs and grab groundwater samples were

collected as well.

Completed Area Name: PROJECT WIDE Completed Sub Area Name: Not reported

Completed Document Type: Site Characterization Report

Completed Date: 09/27/2018
Comments: Not reported

Completed Area Name: PROJECT WIDE Completed Sub Area Name: Not reported

Completed Document Type: Site Characterization Report

Completed Date: 08/14/2019 Comments: Not reported

Completed Area Name: PROJECT WIDE Completed Sub Area Name: Not reported

Completed Document Type: Site Characterization Workplan

Completed Date: 09/25/2018
Comments: Not reported

Completed Area Name: PROJECT WIDE
Completed Sub Area Name: Not reported
Completed Document Type: Fieldwork

Direction Distance

Elevation Site **EPA ID Number** Database(s)

CHESTNUT STREET (Continued)

S108195956

EDR ID Number

Completed Date: 12/22/2017

Comments: Cone penetrometer testing was performed at the site. The work was

associated with the Downgradient Groundwater Investigation Work Plan.

The vertical aquifer profiling included in the Work Plan is to take

place in 2018.

Completed Area Name: PROJECT WIDE Not reported Completed Sub Area Name:

Completed Document Type: Standard Voluntary Agreement

Completed Date: 02/20/2007

VCA for site characterization and removal action under DTSC's Comments:

oversight.

Completed Area Name: PROJECT WIDE Completed Sub Area Name: Not reported

Completed Document Type: Annual Oversight Cost Estimate

Completed Date: 10/28/2009

Comments: Annual cost estimate letter for July 2009 to June 30, 2010

PROJECT WIDE Future Area Name: Future Sub Area Name: Not reported

Future Document Type: Remedial Action Completion Report

Future Due Date: 2023

Future Area Name: PROJECT WIDE Future Sub Area Name: Not reported Remedial Action Plan Future Document Type:

Future Due Date: 2021

Future Area Name: PROJECT WIDE Future Sub Area Name: Not reported Future Document Type: Certification Future Due Date: 2024

Schedule Area Name: PROJECT WIDE Not reported Schedule Sub Area Name:

Schedule Document Type: Feasibility Study Report

Schedule Due Date: 01/30/2021 Not reported Schedule Revised Date: PROJECT WIDE Schedule Area Name: Schedule Sub Area Name: Not reported

Schedule Document Type: Site Characterization Report

Schedule Due Date: 12/31/2019 Schedule Revised Date: 08/15/2020

SAN JOSE DEPARTMENT OF PUBLIC WORKS 197 NNE

650 NORTH 6TH STREET

SAN JOSE, CA 95112

1/2-1 0.769 mi. 4061 ft.

Relative: **ENVIROSTOR:**

Lower SAN JOSE DEPARTMENT OF PUBLIC WORKS Name:

Address: 650 NORTH 6TH STREET Actual: City,State,Zip: SAN JOSE, CA 95112 67 ft.

Facility ID: 43760002

Status: Refer: Other Agency

Status Date: 01/02/2002 Site Code: Not reported Site Type: Evaluation Site Type Detailed: Evaluation

S101482405

N/A

ENVIROSTOR

Direction Distance

Elevation Site Database(s) EPA ID Number

SAN JOSE DEPARTMENT OF PUBLIC WORKS (Continued)

S101482405

EDR ID Number

Acres: 0.5 NPL: NO

Regulatory Agencies: SANTA CLARA VALLEY WATER DISTRICT Lead Agency: SANTA CLARA VALLEY WATER DISTRICT

Program Manager: Not reported

Supervisor: Referred - Not Assigned Division Branch: Cleanup Berkeley

Assembly: 27 Senate: 15

Special Program: * Site Char & Assess Grant (CERCLA 104)

Restricted Use: NO

Site Mgmt Req: NONE SPECIFIED Funding: Not reported Latitude: 37.35057 Longitude: -121.8940 APN: 249-39-011

Past Use: VEHICLE MAINTENANCE

Potential COC: TPH-diesel TPH-gas TPH-MOTOR OIL

Confirmed COC: NONE SPECIFIED

Potential Description: SOIL

Alias Name: 249-39-011
Alias Type: APN
Alias Name: CAD980498901

Alias Type: EPA Identification Number

Alias Name: 43760002
Alias Type: Envirostor ID Number

Completed Info:

Completed Area Name: PROJECT WIDE
Completed Sub Area Name: Not reported
Completed Document Type: * Discovery
Completed Date: * 10/12/1983

Comments: FACILITY IDENTIFIED ID FROM ERRIS

Completed Area Name: PROJECT WIDE
Completed Sub Area Name: Not reported
Completed Document Type: Site Screening
Completed Date: 04/22/1987

Comments: SITE SCREENING DONE CERCLIS SITE. TOXIC TRIAGE SCORE=53

Completed Area Name: PROJECT WIDE
Completed Sub Area Name: Not reported
Completed Document Type: Site Screening
Completed Date: 01/02/2002

Comments: Santa Clara Valley Water District is the lead agency for remediation

of a past fuel spill. There are no other indications of contamination

at this site.

Not reported Future Area Name: Not reported Future Sub Area Name: Future Document Type: Not reported Not reported Future Due Date: Schedule Area Name: Not reported Schedule Sub Area Name: Not reported Not reported Schedule Document Type: Schedule Due Date: Not reported Schedule Revised Date: Not reported

MAP FINDINGS Map ID

Direction Distance

EDR ID Number Elevation Site Database(s) **EPA ID Number**

CUPA Listings

HAZMAT **CERS**

AM198 **DU ALL ANODIZING CO ENVIROSTOR** S103961881 WNW 730 CHESTNUT ST **CERS HAZ WASTE** N/A

SAN JOSE, CA 95110 1/2-1

0.780 mi.

Relative:

Lower

4117 ft. Site 2 of 2 in cluster AM

ENVIROSTOR:

DU-ALL ANODIZING CORPORATION Name: Address: 730 CHESTNUT STREET Actual: City,State,Zip: SAN JOSE, CA 95110 79 ft.

Facility ID: 60002626 Status: Active 03/22/2018 Status Date: Site Code: Not reported Tiered Permit Site Type: Site Type Detailed: **Tiered Permit** Acres: 0.75

NPL: NO **SMBRP** Regulatory Agencies: **SMBRP** Lead Agency: Program Manager: Not reported Supervisor: Robert Senga Cleanup Cypress Division Branch: Assembly: Not reported Not reported Senate: Special Program: Not reported

Restricted Use: NO Site Mgmt Req: NONE SPECIFIED Funding: Responsible Party

Latitude: Longitude:

NONE SPECIFIED APN: NONE SPECIFIED Past Use: Potential COC: NONE SPECIFIED Confirmed COC: NONE SPECIFIED Potential Description: NONE SPECIFIED Alias Name: 60002626

Envirostor ID Number Alias Type:

Completed Info:

Completed Area Name: PROJECT WIDE Completed Sub Area Name: Not reported Completed Document Type: Phase 1 Completed Date: 03/22/2018 Comments: Not reported

Future Area Name: Not reported Future Sub Area Name: Not reported Not reported Future Document Type: Future Due Date: Not reported Not reported Schedule Area Name: Not reported Schedule Sub Area Name: Schedule Document Type: Not reported Schedule Due Date: Not reported Schedule Revised Date: Not reported

CERS HAZ WASTE:

Name: **DU-ALL ANODIZING CORPORATION**

Address: 730 CHESTNUT STREET

Direction Distance

Elevation Site Database(s) EPA ID Number

DU ALL ANODIZING CO (Continued)

S103961881

EDR ID Number

City, State, Zip: SAN JOSE, CA 95110-1803

Site ID: 112809 CERS ID: 10355425

CERS Description: Hazardous Waste Onsite Treatment

Name: DU-ALL ANODIZING CORPORATION

Address: 730 CHESTNUT STREET
City,State,Zip: SAN JOSE, CA 95110-1803

Site ID: 112809 CERS ID: 10355425

CERS Description: Hazardous Waste Generator

CUPA SANTA CLARA:

Name: DU ALL ANODIZING CO
Address: 730 CHESTNUT ST
City, State, Zip: SAN JOSE, CA 951101803

Region: SANTA CLARA

PE#: 2205

Program Description: GENERATES 100 KG YR TO <5 TONS/YR

 Latitude:
 37.342186

 Longitude:
 -121.912628

 Record ID:
 PR0313471

 Facility ID:
 FA0210774

Name: DU ALL ANODIZING CO
Address: 730 CHESTNUT ST
City, State, Zip: SAN JOSE, CA 951101803

Region: SANTA CLARA
PE#: Not reported

Program Description: HMBP FACILITY, 16-21 CHEMICALS

 Latitude:
 37.342186

 Longitude:
 -121.912628

 Record ID:
 PR0396620

 Facility ID:
 FA0210774

Name:DU ALL ANODIZING COAddress:730 CHESTNUT STCity,State,Zip:SAN JOSE, CA 951101803

Region: SANTA CLARA

PE#: 2262

Program Description: CONDITIONALLY AUTHORIZED (CA)

 Latitude:
 37.342186

 Longitude:
 -121.912628

 Record ID:
 PR0402618

 Facility ID:
 FA0210774

Name: DU ALL ANODIZING CO Address: 730 CHESTNUT ST City,State,Zip: SAN JOSE, CA 951101803

Region: SANTA CLARA

PE#: 2225

Program Description: ONSITE HAZ WASTE RECYCLER > 100 KG/MO

 Latitude:
 37.342186

 Longitude:
 -121.912628

 Record ID:
 PR0415386

 Facility ID:
 FA0210774

Direction Distance

Elevation Site Database(s) EPA ID Number

DU ALL ANODIZING CO (Continued)

S103961881

EDR ID Number

SAN JOSE HAZMAT:

Name: DU ALL ANODIZING CO Address: 730 CHESTNUT ST City,State,Zip: SAN JOSE, CA 95110

Region: SAN JOSE File Num: 401369

Class: Metal Plating and Fabrication

CERS:

Name: DU-ALL ANODIZING CORPORATION

Address: 730 CHESTNUT STREET
City, State, Zip: SAN JOSE, CA 95110-1803

Site ID: 112809 CERS ID: 10355425

CERS Description: Chemical Storage Facilities

Violations:

Site ID: 112809

Site Name: Du-All Anodizing Corporation

Violation Date: 11/8/2016

Citation: HSC 6.5 Multiple - California Health and Safety Code, Chapter 6.5,

Section(s) Multiple

Violation Description: Hazardous Waste Generator Program - Administration/Documentation -

General

Violation Notes: An Official Notice of Inspection Report was issued on 6/8/2015, but no

written response with the corrective actions taken for each violation

was provided to HMCD.

Violation Division: Santa Clara County Environmental Health

Violation Program: HW
Violation Source: CERS

Site ID: 112809

Site Name: Du-All Anodizing Corporation

Violation Date: 11/8/2016

Citation: 22 CCR 45 67450.7 - California Code of Regulations, Title 22, Chapter

45, Section(s) 67450.7

Violation Description: Failure of the owner or operator of a facility who operates a

transportable treatment unit (TTU) or fixed treatment unit (FTU) under

a permit by rule to complete a corrective action program at the

facility. The corrective action shall consist of a phase 1

environmental assessment, which shall be submitted within one year of the initial notification of permit by rule treatment, and a subsequent corrective action conducted as necessary to protect human health and the environment for all releases of hazardous waste or constituents from any solid or hazardous waste management unit at the facility, regardless of the time at which waste was placed in the unit.

A Phase I Environmental Assessment has not been completed and

submitted to DTSC and HMCD.

Violation Division: Santa Clara County Environmental Health

Violation Program: PBR
Violation Source: CERS

Violation Notes:

Site ID: 112809

Site Name: Du-All Anodizing Corporation

Violation Date: 11/8/2016

Citation: 22 CCR 15 66265.14 - California Code of Regulations, Title 22, Chapter

15, Section(s) 66265.14

Map ID MAP FINDINGS Direction

Distance Elevation

EPA ID Number Site Database(s)

DU ALL ANODIZING CO (Continued)

S103961881

EDR ID Number

Violation Description: Failure to provide either a posted sign stating "Danger Hazardous

> Waste Area - Keep Out" or to provide one of the following means of security to the active hazardous waste portion of the facility: 1) A 24-hour surveillance system (e.g., television monitoring or surveillance by guards or facility personnel) which continuously monitors and controls entry; or 2) A) An artificial or natural barrier (e.g., a fence in good repair or a fence combined with a cliff), which completely surrounds area; and B) A means to control entry, at all times, through the gates or other entrances (e.g., an attendant, television monitors, locked entrance, or controlled roadway access to

the facility).

Violation Notes: While a fence is used to prevent and control entry into the facility,

security signage as identified below is not posted.

Violation Division: Santa Clara County Environmental Health

Violation Program: **PBR** Violation Source: **CERS**

Site ID: 112809

Violation Description:

Site Name: **Du-All Anodizing Corporation**

Violation Date: 11/8/2016

22 CCR 15 66265.16 - California Code of Regulations, Title 22, Chapter Citation:

15, Section(s) 66265.16

first six months after the date of their employment or assignment to a facility, or to a new position at a facility and annually thereafter. Training records on current personnel shall be kept until closure of the facility and for former employees the record shall be kept for at least three years from the date the employee last worked at the

Failure to provide employees with hazardous waste training within the

Violation Notes: Per Mr. Athans, hazardous waste management training is provided at the

> time of hire and refreshed at least annually and observations are consistent with this statement, but employee training is not documented in accordance with the requirements below.

Violation Division: Santa Clara County Environmental Health

HW Violation Program: Violation Source: **CERS**

Site ID: 112809

Site Name: **Du-All Anodizing Corporation**

Violation Date: 11/8/2016

40 CFR 1 265.173 - U.S. Code of Federal Regulations, Title 40, Chapter Citation:

1, Section(s) 265.173

Violation Description: Failure to meet the following container management requirements: (a) A

container holding hazardous waste must always be closed during storage, except when it is necessary to add or remove waste. (b) A container holding hazardous waste must not be opened, handled, or stored in a manner which may rupture the container or cause it to

Violation Notes: 1 x 55 gallon drum of wastewater treatment sludge is open when no

waste is being added or removed

Violation Division: Santa Clara County Environmental Health

Violation Program: Violation Source: **CERS**

Site ID: 112809

Du-All Anodizing Corporation Site Name:

Violation Date: 11/8/2016 Map ID MAP FINDINGS
Direction

Distance Site

Elevation Site Database(s) EPA ID Number

DU ALL ANODIZING CO (Continued)

S103961881

EDR ID Number

Citation: 22 CCR 12 66262.11 - California Code of Regulations, Title 22, Chapter

12, Section(s) 66262.11

Violation Description: Failure to determine if wastes generated are hazardous waste by using

generator knowledge or applying testing method.

Violation Notes: The wastewater treatment sludge waste is currently manifested as waste

code: 181 and identified as UN3262 Corrosive, Solid, Basic, Inorganic, n.o.s. (Sodium Hydroxide). Provide documentation as to why waste code F019 is not applied to the sludge waste as the waste appears to be "wastewater treatment sludges from the chemical conversion coating of

aluminum."

Violation Division: Santa Clara County Environmental Health

Violation Program: HW
Violation Source: CERS

Site ID: 112809

Site Name: Du-All Anodizing Corporation

Violation Date: 11/8/2016

Citation: 22 CCR 45 67450.3(c)(8) - California Code of Regulations, Title 22,

Chapter 45, Section(s) 67450.3(c)(8)

Violation Description: Failure to maintain the required documents at the facility where the

FTU is operating and upon request make these documents available to authorized agency, DTSC, the CUPA, or EPA, or local government agency.

Violation Notes: The facility has not prepared a written waste analysis plan for

hazardous waste treated on-site.

Violation Division: Santa Clara County Environmental Health

Violation Program: PBR
Violation Source: CERS

Site ID: 112809

Site Name: Du-All Anodizing Corporation

Violation Date: 11/8/2016

Citation: 22 CCR 45 67450.3(c)(8) - California Code of Regulations, Title 22,

Chapter 45, Section(s) 67450.3(c)(8)

Violation Description: Failure to maintain the required documents at the facility where the

FTU is operating and upon request make these documents available to authorized agency, DTSC, the CUPA, or EPA, or local government agency.

Violation Notes: The facility does not have a current copy of the San Jose Industrial

Wastewater Discharge Permit available for review.

Violation Division: Santa Clara County Environmental Health

Violation Program: PBR
Violation Source: CERS

Site ID: 112809

Site Name: Du-All Anodizing Corporation

Violation Date: 11/8/2016

Citation: 22 CCR 45 67450.2(b)(2) - California Code of Regulations, Title 22,

Chapter 45, Section(s) 67450.2(b)(2)

Violation Description: Failure to submit the signature page for the onsite treatment

notification.

Violation Notes: The facility performs hazardous waste treatment under a Permit by

Rule, but has not properly notified HMCD. Santa Clara County Environmental Health

Violation Division: Santa
Violation Program: PBR
Violation Source: CERS

Site ID: 112809

Site Name: Du-All Anodizing Corporation

Map ID MAP FINDINGS
Direction

Distance

Elevation Site Database(s) EPA ID Number

DU ALL ANODIZING CO (Continued)

S103961881

EDR ID Number

Violation Date: 11/8/2016

Citation: 22 CCR 15 66265.192(k) - California Code of Regulations, Title 22,

Chapter 15, Section(s) 66265.192(k)

Violation Description: Failure to include all required information in the new tank system

assessment.

Violation Notes: The 600 gallon hazardous waste neutralization tank and filter press do

not have a tank system assessment.

Violation Division: Santa Clara County Environmental Health

Violation Program: PBR
Violation Source: CERS

Site ID: 112809

Site Name: Du-All Anodizing Corporation

Violation Date: 11/8/2016

Citation: 22 CCR 12 66262.12 - California Code of Regulations, Title 22, Chapter

12, Section(s) 66262.12

Violation Description: Failure to obtain an Identification Number prior to treating, storing,

disposing of, transporting or offering for transportation any

hazardous waste.

Violation Notes: The facility has a California EPA ID Number: CAL000066905, but the ID

number has been inactive since 6/30/2015. A copy of DTSC FORM 1358

will be provided with this inspection report [HSC 25205.16(c)].

Violation Division: Santa Clara County Environmental Health

Violation Program: HW
Violation Source: CERS

Site ID: 112809

Site Name: Du-All Anodizing Corporation

Violation Date: 6/8/2015

Citation: HSC 6.95 25508(d) - California Health and Safety Code, Chapter 6.95,

Section(s) 25508(d)

Violation Description: Failure to complete and/or electronically submit a business plan when

storing/handling a hazardous material at or above reportable

quantities.

Violation Notes: No HMBP submittal noted on CERS. Facility must submit information

electronically instead of in hard copy and must ensure that

information is up to date, taking into account changes to information

to be reported.

Violation Division: Santa Clara County Environmental Health

Violation Program: HMRRP Violation Source: CERS

Site ID: 112809

Site Name: Du-All Anodizing Corporation

Violation Date: 11/8/2016

Citation: HSC 6.95 25508.2 - California Health and Safety Code, Chapter 6.95,

Section(s) 25508.2

Violation Description: Failure to annually review and electronically certify that the

business plan is complete and accurate on or before the annual due

date.

Violation Notes: The facility has not submitted an annual certification since

5/10/2012. This is a repeat, uncorrected violation from the 6/8/2015 Official Notice of Inspection and has subsequently been escalated to a

Class II violation.

Violation Division: Santa Clara County Environmental Health

Violation Program: HMRRP
Violation Source: CERS

Direction Distance

Elevation Site Database(s) EPA ID Number

DU ALL ANODIZING CO (Continued)

S103961881

EDR ID Number

Site ID: 112809

Site Name: Du-All Anodizing Corporation

Violation Date: 11/8/2016

Citation: 22 CCR 45 67450.3(c)(8) - California Code of Regulations, Title 22,

Chapter 45, Section(s) 67450.3(c)(8)

Violation Description: Failure to maintain the required documents at the facility where the

FTU is operating and upon request make these documents available to authorized agency, DTSC, the CUPA, or EPA, or local government agency.

Violation Notes: Daily inspection records with all required information are logged and

retained for 3 years, but a written inspection schedule has not been

prepared.

Violation Division: Santa Clara County Environmental Health

Violation Program: PBR
Violation Source: CERS

Site ID: 112809

Site Name: Du-All Anodizing Corporation

Violation Date: 11/8/2016

Citation: 22 CCR 45 67450.13(a)(1) - California Code of Regulations, Title 22,

Chapter 45, Section(s) 67450.13(a)(1)

Violation Description: Failure to prepare a written estimate of the cost of closing each unit

which includes the cost that would be incurred for closing a treatment unit when using the owner or operator or generator's own staff and/or personal equipment taking into account any salvage value that may be realized from the sale of wastes, facility structure or equipment, land or other facility assets. This estimate shall be submitted as an attachment to the Certification of Financial Assurance for Permit by Rule and Conditionally Authorized Operations/ Maintenance page(s) of

the Unified Program Consolidated Form (x/99)). A Closure Cost Estimate has not been prepared.

Violation Notes: A Closure Cost Estimate has not been prep Violation Division: Santa Clara County Environmental Health

Violation Program: PBR
Violation Source: CERS

Site ID: 112809

Site Name: Du-All Anodizing Corporation

Violation Date: 11/8/2016

Citation: HSC 6.95 25505(a)(4) - California Health and Safety Code, Chapter

6.95, Section(s) 25505(a)(4)

Violation Description: Failure to provide initial and annual training to all employees in

safety procedures in the event of a release or threatened release of a hazardous material or failure to document and maintain training

records for a minimum of three years.

Violation Notes: Mr. Athans stated that emergency response and safety procedures

training is provided upon hire and refreshed at least annually and observations are consistent with this statement, but the training is

not documented.

Violation Division: Santa Clara County Environmental Health

Violation Program: HMRRP
Violation Source: CERS

Site ID: 112809

Site Name: Du-All Anodizing Corporation

Violation Date: 6/8/2015

Citation: 22 CCR 45 67450.3(c)(8) - California Code of Regulations, Title 22,

Chapter 45, Section(s) 67450.3(c)(8)

Violation Description: Failure to maintain, reproduce, and provide the following documents at

Direction Distance Elevation

EDR ID Number EPA ID Number Site Database(s)

DU ALL ANODIZING CO (Continued)

Violation Notes:

S103961881

the facility where the FTU is operating: 1) The waste analysis plan for the treatment operation; 2) The written inspection schedule; 3) All training documents; 4) The contingency plan; 5) A copy of the most recent treatment notification and a copy of the most recent

acknowledgement received from the Department, CUPA or authorized agency; 6) A copy of any local Air District permit and other permits required for the operation of the FTU; 7) A copy of the closure plan; 8) A copy of documents related to the environmental investigation and any cleanup, abatement or other necessary remedial action taken; and 9) Documentation of any convictions, judgments, settlements, or orders

resulting from any action by any local, State, or federal

environmental or public health enforcement agency concerning the

operation of the facility within the last three years, as the

documents would be available under the California Public Records Act. Facility was determined to be subject to regulation as a Permit By Rule (PBR) treatment facility in 2012. In 2014 the facility was noted to have modified its operations so to be eligible for onsite recycling

exemptions, which removed the PBR operating requirements The facility asked for and was granted (by DEH) "deferred closure" of the

wastewater treatment system to allow for continued use of the system in the ongoing recycling activities. Because the system was once determined to be be subject to PBR, facility must generate and maintain a closure plan to be followed at the time of its closure.

Violation Division: Santa Clara County Environmental Health

Violation Program: **PBR** Violation Source: **CERS**

Site ID: 112809

Site Name: **Du-All Anodizing Corporation**

Violation Date: 11/8/2016

22 CCR 45 67450.3(c)(8) - California Code of Regulations, Title 22, Citation:

Chapter 45, Section(s) 67450.3(c)(8)

Failure to maintain the required documents at the facility where the Violation Description:

> FTU is operating and upon request make these documents available to authorized agency, DTSC, the CUPA, or EPA, or local government agency.

Violation Notes: The facility has not prepared a Closure Plan. Santa Clara County Environmental Health Violation Division:

Violation Program: **PBR** Violation Source: **CERS**

Site ID: 112809

Du-All Anodizing Corporation Site Name:

Violation Date: 11/8/2016

HSC 6.5 Multiple - California Health and Safety Code, Chapter 6.5, Citation:

Section(s) Multiple

Violation Description: Tiered Permitting - Administration/Documentation - General

The facility does not have a financial mechanism to cover the estimate Violation Notes:

costs of closure or provided a self-certification that the closure

cost estimate is less than \$10,000.

Violation Division: Santa Clara County Environmental Health

Violation Program: **PBR** Violation Source: **CERS**

Site ID: 112809

Du-All Anodizing Corporation Site Name:

Violation Date: 6/8/2015

HSC 6.5 Multiple - California Health and Safety Code, Chapter 6.5, Citation:

Map ID MAP FINDINGS
Direction

Distance EDR ID Number Elevation Site EDR ID Number Database(s) EPA ID Number

DU ALL ANODIZING CO (Continued)

S103961881

Section(s) Multiple

Violation Description: Haz Waste Generator Program - Administration/Documentation - General Violation Notes: Records of recycling not available during inspeciton. PLEASE PROVIDE

DOCUMENTATION SHOWING AMOUNTS OF WATER TREATED THROUGH SYSTEM AND

AMOUNT OF WATER DISCHARGED TO SEWER/RETURNED FOR RINSEWATER.

Violation Division: Santa Clara County Environmental Health

Violation Program: HWRecycler Violation Source: CERS

Site ID: 112809

Site Name: Du-All Anodizing Corporation

Violation Date: 11/8/2016

Citation: 22 CCR 15 66265.52 - California Code of Regulations, Title 22, Chapter

15, Section(s) 66265.52

Violation Description: Failure to include one or more elements in the Contingency Plan

including but not limited to the following: description of actions personnel will take in response to a release or emergency, arrangements with local authorities, list of emergency coordinators

including name, addresses & phone numbers, list of emergency equipment and their physical description, location and capabilities,- evacuation plan, and OES phone number. (If the owner or operator has already prepared a Spill Prevention, Control, and Countermeasures (SPCC) Plan or some other emergency or contingency plan, the owner or operator

need only amend that plan to incorporate hazardous waste management

provisions.)

Violation Notes: The facility's contingency plan is on-site, but does not include the

following required information: - Actions to be taken in response to fires, explosions, and unplanned releases of hazardous waste - Arrangements agreed to by local police departments, fire departments, hospitals, contractors, and State and local emergency response teams to coordinate emergency services or if they have been deemed not necessary - The location and a physical description of each item on the list, and a brief outline of its capabilities - An evacuation plan for facility personnel where there is a possibility that evacuation could be necessary, including signals to be used to begin evacuation, evacuation routes, and alternate evacuation routes (in cases where the

primary routes could be blocked by releases of hazardous waste or

fires

Violation Division: Santa Clara County Environmental Health

Violation Program: PBR
Violation Source: CERS

Site ID: 112809

Site Name: Du-All Anodizing Corporation

Violation Date: 6/8/2015

Citation: HSC 6.5 Multiple Sections - California Health and Safety Code, Chapter

6.5, Section(s) Multiple Sections

Violation Description: Haz Waste Generator Program - Operations/Maintenance - General

Violation Notes: Non-full drum of sludge had lid off.
Violation Division: Santa Clara County Environmental Health

Violation Program: HW
Violation Source: CERS

Site ID: 112809

Site Name: Du-All Anodizing Corporation

Violation Date: 11/8/2016

Citation: 22 CCR 12 66262.34(f) - California Code of Regulations, Title 22,

Map ID MAP FINDINGS Direction

Distance Elevation Site

EDR ID Number EPA ID Number Database(s)

DU ALL ANODIZING CO (Continued)

S103961881

Chapter 12, Section(s) 66262.34(f)

Violation Description: Failure to properly label hazardous waste accumulation containers and

portable tanks with the following requirements: "Hazardous Waste", name and address of the generator, physical and chemical characteristics of the Hazardous Waste, and starting accumulation

Violation Notes: The wastewater treatment sludge accumulation container under the

filter press is un-labeled. A completed hazardous waste label was

provided at the time of inspection.

Violation Division: Santa Clara County Environmental Health

HW Violation Program: **CERS** Violation Source:

Site ID: 112809

Site Name: **Du-All Anodizing Corporation**

Violation Date: 11/8/2016

HSC 6.5 Multiple - California Health and Safety Code, Chapter 6.5, Citation:

Section(s) Multiple

Violation Description: Hazardous Waste Generator Program - Administration/Documentation -

General

Violation Notes: The facility's most recent HMBP submitted on January 1, 2009 and

certified on 5/10/2012 does not address the recyclable material.

Violation Division: Santa Clara County Environmental Health

Violation Program: **HWRecycler** Violation Source: CERS

Site ID: 112809

Site Name: **Du-All Anodizing Corporation**

Violation Date: 11/8/2016

HSC 6.5 25143.10 - California Health and Safety Code, Chapter 6.5, Citation:

Section(s) 25143.10

Violation Description: Failure of any person who recycles more than 100 kilograms per month

> of recyclable material under a claim that the material qualifies for exclusion or exemption, to submit recyclable materials report every

two years.

Violation Notes: The facility recycles more than 100kg of recycled rinsewater per

month, but a Recyclable Materials Report was not submitted to HMCD by

July 1, 2016.

Violation Division: Santa Clara County Environmental Health

Violation Program: **HWRecycler** Violation Source: **CERS**

Site ID: 112809

Site Name: **Du-All Anodizing Corporation**

6/8/2015 Violation Date:

Citation: HSC 6.95 25505(a)(4) - California Health and Safety Code, Chapter

6.95, Section(s) 25505(a)(4)

Violation Description: Failure to provide initial and annual training to all employees in

> safety procedures in the event of a release or threatened release of a hazardous material or failure to document and maintain training

records for a minimum of three years.

Violation Notes: As of 1/1/15, annual HMBP training must be provided and documented.

Please provide this training to all personnel and document that it was

provided.

Violation Division: Santa Clara County Environmental Health

HMRRP Violation Program: Violation Source: **CERS**

Direction Distance

Elevation Site Database(s) EPA ID Number

DU ALL ANODIZING CO (Continued)

S103961881

EDR ID Number

Site ID: 112809

Site Name: Du-All Anodizing Corporation

Violation Date: 6/8/2015

Citation: HSC 6.95 25508(d) - California Health and Safety Code, Chapter 6.95,

Section(s) 25508(d)

Violation Description: Failure to complete and/or electronically submit a business plan when

storing/handling a hazardous material at or above reportable

quantities.

Violation Notes: HMBP has not been submitted since 2012 recertification of 2009 plan.

No CERS submittal noted as of 6/8/15.

Violation Division: Santa Clara County Environmental Health

Violation Program: HMRRP Violation Source: CERS

Evaluation:

Eval Division:

Eval General Type: Compliance Evaluation Inspection

Eval Date: 06-08-2015 Violations Found: Yes

Eval Type: Routine done by local agency

Eval Notes: Facility is anodizer, providing surface finishing to aluminum parts.

Does Type II , passivation, and chem film processes along with small pallette of dyes. Generate waste from onsite waste water treatment system. Three steps- pH adjust, floc/polymer and press dry. --Water from system is routed to a "final to city" tank which is valved to allow reuse of water in shop for static "fresh water" rinses or discharge to sanitary sewer. -- Have permit to discharge with city of San Jose, maintain quarterly discharge sample results, tested for pH, metals, organics, CN. Shop is operated as a wet floor operation. Per

Mr. Athans, floor is drained daily through lift station pump in

processing area, pumped to treatment system. STRONGLY RECOMMEND

FOLLOWING THE DTSC WET FLOOR GUIDANCE DOCUMENT. -do have procedures

calling for inspection of floors, but no documentation of doing such. Sludge, once pressed, is placed in drums and lid is set on, but ring

is not affixed or locked. Per [Truncated]
Santa Clara County Environmental Health

Eval Program: HW
Eval Source: CERS

Eval General Type: Compliance Evaluation Inspection

Eval Date: 11-08-2016 Violations Found: Yes

Eval Type: Routine done by local agency

Eval Notes: On-site for a routine excluded recyclable material inspection. The

facility operates a wastewater treatment system (see Permit by Rule Inspection Report) and a portion of the treated wastewater is reclaimed and re-used as "clean" rinse water pursuant to HSC 25143.2(d)(6). NOTES: - Tanks that reclaim the recyclable rinsewater are inspected daily and the inspections are logged. - A flow meter is

installed on the ancillary piping that returns the reclaimed

rinsewater to the rinsewater baths. The flow meter volumes are logged in the daily inspection log. RECOMMEND ACQUIRING ADDITIONAL

INFORMATION AS TO WHAT "TTL1" AND "TTL2" REFER TO ON THE FLOW METER, SO A MORE DETAILED RECORD OF RECYCLABLE MATERIAL COMPLIANCE CAN BE

MAINTAINED [HSC 25143.2(f)].

Eval Division: Santa Clara County Environmental Health

Eval Program: HWRecycler Eval Source: CERS

Direction Distance

EDR ID Number Elevation **EPA ID Number** Site Database(s)

DU ALL ANODIZING CO (Continued)

S103961881

Eval General Type: Compliance Evaluation Inspection

06-08-2015 Eval Date:

Violations Found: Yes

Routine done by local agency Eval Type:

Eval Notes: CERS ID 10355425. No submittals as of 6/8/15. Noted materials in baths

> in processing area as well as the following materials, all of which need to be reported on inventory: 1000 lb waste sludge 55 gal phosphoric acid containing triple clean 55 gal chem alum deox (nitric/HF) 55 Bonderite (Alumaseal) 55 ferrous sulfate 55 polymer

(diluted) 60 Sodium hydroxide 60 sulfuric acid

Eval Division: Santa Clara County Environmental Health

HMRRP Eval Program: **Eval Source: CERS**

Eval General Type: Other/Unknown **Eval Date:** 06-08-2015 Violations Found: Yes

Eval Type: Other, not routine, done by local agency

Eval Notes: Facility noted as being subject to PBR in 2012. In 2014 determined to

be recycling, and no longer regulated under PBR. Facility requested "delayed closure" of the PBR unit to allow for continued use. AS A

FACILITY WHICH HAD A WASTE TREATMENT UNIT THAT WAS REGULATED UNDER

PBR. YOU MUST ENSURE THAT AT THE TIME OF CLOSURE THAT ALL PBR CONDITIONS ARE MET FOR THE CLOSURE OF THE UNIT. THIS INCLUDES

FOLLOWING THE CLOSURE PLAN, APPLYING FOR A PERMIT WITH DEH FOR CLOSURE

OF A PBR UNIT AND SIGN-OFF OF THE CLOSURE OF THE UNIT BY A CERTIFIED

INDEPENDENT PE.

Eval Division: Santa Clara County Environmental Health

Eval Program: PBR Eval Source: **CERS**

Eval General Type: Compliance Evaluation Inspection

Eval Date: 11-08-2016 Violations Found: Yes

Eval Type: Routine done by local agency

On-site to conduct a routine hazardous materials business plan (HMBP) **Eval Notes:**

inpection. The following hazardous materials/wastes were observed in quantities at or above HMBP-reportable thresholds: 1) Nickel Acetate Tank: 1600 gallons 2) 2 x 5% Black Dye Tanks: 500 gallons, 550 gallons: 1050 gallons total 3) 5% Red Dye Tank: 500 gallons 4) 5% Gold Dye Tank: 150 gallons 5) Ferrous Sulfate Container for Treatment: 55 gallons 6) ABCO AC 2 Soap Tank: 100 gallons 7) 5% Sodium Hydroxide Tank: 1600 gallons 8) 17% Sulfuric Acid Tanks: 1700 gallons, 600 gallons: 2300 gallons 9) CED 5% Deox, 5% Nitric Tank: 150 gallons 10) Brite Dip: 500 gallons 11) Alumatte Etch Solid: 500 lb 12) 2 x 55 gallons Triple Clean: 110 gallons 13) Aero Bonderaite Anodize Aero 1000: 55 gallons 14) 3 x 55 gallon drums and 1 x 8 gallon container for hazardous waste sludge accumulation: 1500 lb 15) Rinse Water Tanks and Treatment Tanks: 3 x 200 gallons, 4 x 250 gallon, 750 gallons, 600

gallons 16) [Truncated]

Eval Division: Santa Clara County Environmental Health

Eval Program: **HMRRP Eval Source:** CERS

Eval General Type: Compliance Evaluation Inspection

06-08-2015 Eval Date: Violations Found: Yes

Map ID MAP FINDINGS Direction

Distance Elevation

EPA ID Number Site Database(s)

DU ALL ANODIZING CO (Continued)

S103961881

EDR ID Number

Eval Type: Routine done by local agency

Eval Notes: Facility is recycling treated rinsewaters for reuse as rinse water.

Recyclable materials report is required to be filed by July 1 of each even numbered year. Believe that facility qualifies for recycling under HSC 25143.2(d) "reuse in place of commercial product".

Eval Division: Santa Clara County Environmental Health

Eval Program: **HWRecycler** Eval Source: **CERS**

Eval General Type: Compliance Evaluation Inspection

11-08-2016 **Fval Date:** Violations Found: Yes

Eval Type: Routine done by local agency

Eval Notes: On-site to conduct a routine hazardous waste inspection. The facility

> is an aluminum parts anodizer that conducts Type II, passivation, chemical film processes. The facility generates between 11-12,000 gallons of hazardous waste per month from corrosive rinsewaters and wet floor aqueous wastes. All hazardous waste is "immediately" treated in an on-site hazardous waste treatment system and is excluded from RCRA waste counting per 40 CFR 261.5(c)(2), but is counted when determining California ("non-RCRA") generator status. Therefore, the facility is a non-RCRA large quantity generator. The following hazardous wastes are accumulating at the time of inspection: - 2 x 55 gallon drums of wastewater treatment sludge (Accumulation Dates:

> 8/13/2016, 10/8/2016) - 1 x approximately 8 gallon container accumulating filter press sludge (Empty Daily) - 1 x 600 gallon wastewater treatment tank (elementary neutralization) NOTES: - Sludge

> waste generated from on-site treatment [Truncated]

Santa Clara County Environmental Health

Eval Division: HW Eval Program: **CERS** Eval Source:

Eval General Type: Compliance Evaluation Inspection

Eval Date: 11-08-2016 Violations Found: Yes

Eval Type: Routine done by local agency

Eval Notes: On-site to conduct a routine inspection of an on-site hazardous waste

> treatment system deemed to have a Permit by Rule (PBR). Wastewaters generated from the rinsewater wastes, container rinsing residuals, and "wet floor" aqueous wastes are automatically directed to treatment system for on-site treatment. The "in-use" rinsewater baths were pH strip tested during the inspection: acidic rinsewater bath's pH = 1-2, caustic rinsewater bath's pH = 11-12, soap rinsewater bath's pH = 6-7. Two Fixed Treatment Units (FTUs) operate under Permit by Rule: All wastestreams* are combined and directed to Unit 1, "Mixer Tank," for elementary neutralization batch treatment (FTU "Unit 1"). The pH of the influent wastewater is monitored by a continuous pH meter and logged on a chart recorder. Depending on the pH of the influent wastewater, the wastewater is automatically neutralized with 30% sodium hydroxide or 50% sulfuric acid. *55 gallon drums are triple

rinsed for the purpose of [Truncated] Santa Clara County Environmental Health

Eval Division: Eval Program: **PBR CERS Eval Source:**

Enforcement Action:

Site ID: 112809

Direction Distance

Elevation Site Database(s) EPA ID Number

DU ALL ANODIZING CO (Continued)

S103961881

EDR ID Number

Site Name: Du-All Anodizing Corporation Site Address: 730 CHESTNUT STREET

 Site City:
 SAN JOSE

 Site Zip:
 95110-1803

 Enf Action Date:
 06-08-2015

Enf Action Type: Notice of Violation (Unified Program)

Enf Action Description: Notice of Violation Issued by the Inspector at the Time of Inspection

Enf Action Notes: Not reported

Enf Action Division: Santa Clara County Environmental Health

Enf Action Program: HMRRP Enf Action Source: CERS

Site ID: 112809

Site Name: Du-All Anodizing Corporation
Site Address: 730 CHESTNUT STREET

 Site City:
 SAN JOSE

 Site Zip:
 95110-1803

 Enf Action Date:
 06-08-2015

Enf Action Type: Notice of Violation (Unified Program)

Enf Action Description: Notice of Violation Issued by the Inspector at the Time of Inspection

Enf Action Notes: Not reported

Enf Action Division: Santa Clara County Environmental Health

Enf Action Program: HW
Enf Action Source: CERS

Site ID: 112809

Site Name: Du-All Anodizing Corporation
Site Address: 730 CHESTNUT STREET

 Site City:
 SAN JOSE

 Site Zip:
 95110-1803

 Enf Action Date:
 06-08-2015

Enf Action Type: Notice of Violation (Unified Program)

Enf Action Description: Notice of Violation Issued by the Inspector at the Time of Inspection

Enf Action Notes: Not reported

Enf Action Division: Santa Clara County Environmental Health

Enf Action Program: HWRecycler Enf Action Source: CERS

Site ID: 112809

Site Name: Du-All Anodizing Corporation
Site Address: 730 CHESTNUT STREET

 Site City:
 SAN JOSE

 Site Zip:
 95110-1803

 Enf Action Date:
 06-08-2015

Enf Action Type: Notice of Violation (Unified Program)

Enf Action Description: Notice of Violation Issued by the Inspector at the Time of Inspection

Enf Action Notes: Not reported

Enf Action Division: Santa Clara County Environmental Health

Enf Action Program: PBR
Enf Action Source: CERS

Affiliation:

Affiliation Type Desc:

Entity Name:

Entity Title:

Affiliation Address:

Affiliation City:

Legal Owner

Greg Marchand

Not reported

PO Box 21510

Bakersfield

Distance

Elevation Site Database(s) EPA ID Number

DU ALL ANODIZING CO (Continued)

S103961881

EDR ID Number

Affiliation State: CA

Affiliation Country: United States
Affiliation Zip: 93390-1510
Affiliation Phone: (408) 275-6694

Affiliation Type Desc: CUPA District

Entity Name: Santa Clara County Environmental Health

Entity Title: Not reported

Affiliation Address: 1555 Berger Drive, Suite 300

Affiliation City: San Jose
Affiliation State: CA

Affiliation Country: Not reported
Affiliation Zip: 95112-2716
Affiliation Phone: (408) 918-3400

Affiliation Type Desc: Onsite Treatment Unit Owner Operator

Entity Name: **Greg Marchand** Entity Title: President Affiliation Address: Not reported Affiliation City: Not reported Affiliation State: Not reported Affiliation Country: Not reported Not reported Affiliation Zip: Affiliation Phone: Not reported

Affiliation Type Desc: Operator **Entity Name:** Greg Marchand **Entity Title:** Not reported Affiliation Address: Not reported Affiliation City: Not reported Affiliation State: Not reported Not reported Affiliation Country: Affiliation Zip: Not reported Affiliation Phone: (408) 275-6694

Affiliation Type Desc:
Entity Name:
Entity Title:
Affiliation Address:
Affiliation City:
Bakersfield

Environmental Contact
Greg Marchand
Not reported
PO Box 21510
Bakersfield

Affiliation State: CA

Affiliation Country: Not reported
Affiliation Zip: 93390-1510
Affiliation Phone: Not reported

Identification Signer Affiliation Type Desc: Entity Name: Greg Marchand Entity Title: President Affiliation Address: Not reported Affiliation City: Not reported Affiliation State: Not reported Affiliation Country: Not reported Not reported Affiliation Zip: Affiliation Phone: Not reported

Affiliation Type Desc: Property Owner Entity Name: Jeffrey Marchand

MAP FINDINGS Map ID

Direction Distance

EDR ID Number Elevation Site Database(s) **EPA ID Number**

DU ALL ANODIZING CO (Continued)

S103961881

Entity Title: Not reported

Affiliation Address: 16651 Dog Valley Road

Affiliation City: Truckee Affiliation State: CA

United States Affiliation Country: 96161-2622 Affiliation Zip: Affiliation Phone: (530) 320-7889

Affiliation Type Desc: **Document Preparer**

Entity Name: Vyvy Ha, Chemical Data Management Systems

Entity Title: Not reported Affiliation Address: Not reported Affiliation City: Not reported Affiliation State: Not reported Affiliation Country: Not reported Affiliation Zip: Not reported Affiliation Phone: Not reported

Affiliation Type Desc: Facility Mailing Address **Entity Name:** Mailing Address Entity Title: Not reported Affiliation Address: PO Box 21510 Affiliation City: Bakersfield Affiliation State: CA

Affiliation Country: Not reported Affiliation Zip: 93390-1510 Affiliation Phone: Not reported

Parent Corporation Affiliation Type Desc: DU ALL ANODIZING CO **Entity Name:**

Entity Title: Not reported Affiliation Address: Not reported Affiliation City: Not reported Affiliation State: Not reported Not reported Affiliation Country: Affiliation Zip: Not reported Affiliation Phone: Not reported

199 **WILLIAMS MANUFACTURING**

560-595 EMORY ST

1/2-1 SAN JOSE, CA 95110 0.863 mi.

CPS-SLIC: Relative: Lower Name:

WNW

4558 ft.

WILLIAMS MANUFACTURING Address: 560-595 EMORY ST Actual: City,State,Zip: SAN JOSE, CA 95110 75 ft.

Region: STATE

Facility Status: Open - Assessment & Interim Remedial Action

Status Date: 02/20/2018 Global Id: SL0608583805

Lead Agency: SAN FRANCISCO BAY RWQCB (REGION 2)

Lead Agency Case Number: Not reported Latitude: 37.3439484427827 -121.914044022561 Longitude: Case Type: Cleanup Program Site CPS-SLIC

Notify 65

CERS

BROWNFIELDS

S109850922

N/A

Direction Distance

EDR ID Number Elevation **EPA ID Number** Site Database(s)

WILLIAMS MANUFACTURING (Continued)

S109850922

Case Worker: REG Not reported Local Agency: RB Case Number: 43S1112

File Location: All Files are on GeoTracker or in the Local Agency Database Potential Media Affected: Other Groundwater (uses other than drinking water), Soil, Soil Vapor Potential Contaminants of Concern: 1,1,1-Trichloroethane (TCA), Other Chlorinated Hydrocarbons,

Tetrachloroethylene (PCE), Trichloroethylene (TCE)

The Williams Manufacturing Facility encompasses 560 - 595 Emory Site History:

Street and 790 Chestnut Street parcels. The site is a former metal stamping facility family owned and operated since 1942. The facility ceased operations in 2003. The site comprises several buildings on

either side of Emory Street and is rented to different

commercial/industrial users. Soil, soil vapor, and GW sampling

results show elevated concentrations of TPG and VOCs (PCE & TCE) are present in all media. 790 Chestnut Street property- a former UST at this location; that case (43-3139) was closed in December 2008. Partial closure by RWQCB for the 760 Emory Street parcel - NFA letter 6/30/2014 (APN 259-09-020). One groundwater monitoring well MW-1 and 16 soil vapor extraction wells were decommissioned in October 2014. The NW corner of Chestnut and Emory St. remains open for solvent release; additional site characterization and recommendations for corrective action are required. Phase II Environmental Site

Assessment for the property located at 561-595 Emory Street (1-ac) was conducted in 2015; elevated concentrations of TCE up to 1,200

ug/L in the GW sample (B-1).

Click here to access the California GeoTracker records for this facility:

BROWNFIELDS:

WILLIAMS MANUFACTURING Name:

560-595 EMORY ST Address: City, State, Zip: SAN JOSE, CA 95110 Global ID: SL0608583805 37.343948443 Latitude: Longitude: -121.91404402 Project Type: Cleanup Program Site

Status: Open - Assessment & Interim Remedial Action

Status Date: 02/20/2018

SAN FRANCISCO BAY RWQCB (REGION 2) Lead Agency:

03/30/2020 Last Correspondence Date: Release Type: Unknown

Contaminant(s) of Concern: 1,1,1-Trichloroethane (TCA), Other Chlorinated Hydrocarbons, Tetrachloroethylene (PCE), Tri

Media of Concern: Other Groundwater (uses other than drinking water), Soil, Soil Vapor

Past Use(s) that Caused Contamination: MANUFACTURING - METAL

Human Health Exposure Controlled: NO Human Health Exposure Controlled Date: 01/29/2020 **Groundwater Migration Controlled:** NO Groundwater Migration Controlled Date: 01/01/2018 Primary Caseworker Name: **RON GOLOUBOW**

Primary Caseworker Organization Name: SAN FRANCISCO BAY RWQCB (REGION 2)

Primary Caseworker Phone Number: 510-622-2442

Primary Caseworker Address: 1515 CLAY STREET SUITE 1400

Primary Caseworker Address: OAKLAND Primary Caseworker Address:

Primary Caseworker Email: ron.goloubow@waterboards.ca.gov

Direction Distance Elevation

nce EDR ID Number tition Site Database(s) EPA ID Number

WILLIAMS MANUFACTURING (Continued)

S109850922

NOTIFY 65:

Name: WILLIAMS MANUFACTURING

Address: 560-595 EMORY ST City,State,Zip: SAN JOSE, CA 95110

Date Reported: Not reported Staff Initials: Not reported Not reported Board File Number: Facility Type: Not reported Discharge Date: Not reported Issue Date: 05/24/2017 Incident Description: Not reported Global ID: Not reported Not reported Status:

Name: WILLIAMS MANUFACTURING

Address: 560-595 EMORY ST City,State,Zip: SAN JOSE, CA 95110

Date Reported: Not reported Staff Initials: Not reported Board File Number: Not reported Facility Type: Not reported Not reported Discharge Date: Issue Date: Not reported Not reported Incident Description: Global ID: Not reported Status: Not reported

Name: WILLIAMS MANUFACTURING

Address: 560-595 EMORY ST City,State,Zip: SAN JOSE, CA 95110

Date Reported: Not reported Staff Initials: Not reported Board File Number: Not reported Facility Type: Not reported Discharge Date: Not reported Not reported Issue Date: Incident Description: Not reported Global ID: Not reported Not reported Status:

CERS:

Name: WILLIAMS MANUFACTURING

Address: 560-595 EMORY ST City,State,Zip: SAN JOSE, CA 95110

Site ID: 253897

CERS ID: SL0608583805
CERS Description: Cleanup Program Site

Affiliation:

Affiliation Type Desc: Regional Board Caseworker

Entity Name: RON GOLOUBOW - SAN FRANCISCO BAY RWQCB (REGION 2)

Entity Title: Not reported

Affiliation Address: 1515 Clay Street Suite 1400

Affiliation City: OAKLAND
Affiliation State: CA

Affiliation Country: Not reported Affiliation Zip: Not reported

Direction Distance

Elevation Site Database(s) EPA ID Number

WILLIAMS MANUFACTURING (Continued)

S109850922

EDR ID Number

Affiliation Phone: 5106222442

200 LAUREL GROVE FAMILY APARTMENTS AND THE PARK AVE SE ENVIROSTOR \$118757327

SSW 298 LAUREL GROVE LAND AND 370 LAUREL GROVE LAND VCP N/A
1/2-1 SAN JOSE, CA 95126 CUPA Listings
0.875 mi.
4621 ft. HWTS

Relative: ENVIROSTOR:

Higher Name: LAUREL GROVE FAMILY APARTMENTS AND THE PARK AVE SENIOR APARTMENTS

Actual: Address: 298 LAUREL GROVE LAND AND 370 LAUREL GROVE LAND

99 ft. City,State,Zip: SAN JOSE, CA 95126

Facility ID: 60002378
Status: No Further Action
Status Date: 01/20/2017
Site Code: 202100

Site Type: Voluntary Cleanup
Site Type Detailed: Voluntary Cleanup

Acres: 2.19

NPL: NO

Regulatory Agencies: SMBRP

Lead Agency: SMBRP

Program Manager: Nicole Yuen

Supervisor: Mark Piros

Division Branch: Cleanup Berkeley

Assembly: , 27 Senate: , 15

Special Program: Voluntary Cleanup Program

Restricted Use: NO

Site Mgmt Req: NONE SPECIFIED Funding: Responsible Party Latitude: 37.32679

Longitude: -121.9040

APN: 26136062, 26136070, 26136071, 26136091, 26136092, 26136093

Past Use: UNKNOWN
Potential COC: Lead
Confirmed COC: Lead
Potential Description: SOIL

26136062 Alias Name: Alias Type: APN Alias Name: 26136070 Alias Type: APN Alias Name: 26136071 Alias Type: APN Alias Name: 26136091 Alias Type: APN Alias Name: 26136092 Alias Type: APN Alias Name: 26136093 Alias Type: APN 202100 Alias Name:

Alias Type: Project Code (Site Code)

Alias Name: 60002378

Alias Type: Envirostor ID Number

Completed Info:

Completed Area Name: PROJECT WIDE

Direction Distance

Elevation Site Database(s) EPA ID Number

LAUREL GROVE FAMILY APARTMENTS AND THE PARK AVE SENIOR APART (Continued)

S118757327

EDR ID Number

Completed Sub Area Name: Not reported
Completed Document Type: Correspondence
Completed Date: 06/21/2016

Comments: Lead Agency Determination Letter.

Completed Area Name: PROJECT WIDE Completed Sub Area Name: Not reported

Completed Document Type: Standard Voluntary Agreement

Completed Date: 06/28/2016

Comments: Laurel Grove Lane LP entered into a Voluntary Cleanup Agreement for

DTSC to oversee a Preliminary Endangerment Assessment.

Completed Area Name: PROJECT WIDE
Completed Sub Area Name: Not reported
Completed Document Type: Application
Completed Date: 06/16/2016

Comments: Request for Agency Oversight Application.

Completed Area Name: PROJECT WIDE Completed Sub Area Name: Not reported

Completed Document Type: Preliminary Endangerment Assessment Report

Completed Date: 01/20/2017

Comments: DTSC reviewed several Phase I Environmental Site Assessment reports

as well as Limited Soil Sampling and Analysis Reports prepared for the site. Organochlorine pesticides and metals were detected at relatively low concentrations in soil samples collected from the site in June 2016. Lead was detected in 8 soil samples at concentrations greater than DTSC's screening level for residential land use. The lead screening exceedances were localized and limited in extent, with most of the exceedances at 1.5 feet below ground surface (bgs), with one exceedance at 3 feet bgs. The lead-impacted soil was removed when excavation for the construction of an underground parking garage occurred. The lead- and arsenic-impacted soil was disposed at

Republic Services Newby Island Landfill in Milpitas, California. DTSC concluded that no further action is required at the Site and that the

planned residential development is acceptable.

Future Area Name: Not reported Future Sub Area Name: Not reported Future Document Type: Not reported Future Due Date: Not reported Not reported Schedule Area Name: Schedule Sub Area Name: Not reported Not reported Schedule Document Type: Not reported Schedule Due Date: Schedule Revised Date: Not reported

VCP:

Name: LAUREL GROVE FAMILY APARTMENTS AND THE PARK AVE SENIOR APARTMENTS

Address: 298 LAUREL GROVE LAND AND 370 LAUREL GROVE LAND

City,State,Zip: SAN JOSE, CA 95126

Facility ID: 60002378

Site Type: Voluntary Cleanup
Site Type Detail: Voluntary Cleanup
Site Mgmt. Req.: NONE SPECIFIED

Acres: 2.19
National Priorities List: NO

Direction Distance

EDR ID Number Elevation Site Database(s) **EPA ID Number**

LAUREL GROVE FAMILY APARTMENTS AND THE PARK AVE SENIOR APART (Continued)

S118757327

Cleanup Oversight Agencies: SMBRP Lead Agency: **SMBRP**

Lead Agency Description: DTSC - Site Cleanup Program

Project Manager: Nicole Yuen Supervisor: Mark Piros Division Branch: Cleanup Berkeley

Site Code: 202100 Assembly: , 27 Senate: , 15

Special Programs Code: Voluntary Cleanup Program

No Further Action Status: 01/20/2017 Status Date:

Restricted Use: NO

Funding: Responsible Party Lat/Long: 37.32679 / -121.9040

APN: 26136062, 26136070, 26136071, 26136091, 26136092, 26136093

Past Use: **UNKNOWN** Potential COC: 30013 Confirmed COC: 30013 Potential Description: SOIL Alias Name: 26136062 Alias Type: APN Alias Name: 26136070 Alias Type: APN Alias Name: 26136071 Alias Type: APN Alias Name: 26136091 Alias Type: APN Alias Name: 26136092 Alias Type: APN 26136093 Alias Name: Alias Type: APN

Alias Type: Project Code (Site Code)

202100

Alias Name: 60002378

Envirostor ID Number Alias Type:

Completed Info:

Alias Name:

Completed Area Name: PROJECT WIDE Completed Sub Area Name: Not reported Correspondence Completed Document Type: Completed Date: 06/21/2016

Comments: Lead Agency Determination Letter.

Completed Area Name: PROJECT WIDE Completed Sub Area Name: Not reported

Completed Document Type: Standard Voluntary Agreement

Completed Date: 06/28/2016

Laurel Grove Lane LP entered into a Voluntary Cleanup Agreement for Comments:

DTSC to oversee a Preliminary Endangerment Assessment.

Completed Area Name: PROJECT WIDE Completed Sub Area Name: Not reported Completed Document Type: Application Completed Date: 06/16/2016

Comments: Request for Agency Oversight Application.

PROJECT WIDE Completed Area Name:

Direction Distance

EDR ID Number Elevation Site **EPA ID Number** Database(s)

LAUREL GROVE FAMILY APARTMENTS AND THE PARK AVE SENIOR APART (Continued)

S118757327

Completed Sub Area Name: Not reported

Completed Document Type: Preliminary Endangerment Assessment Report

Completed Date: 01/20/2017

Comments: DTSC reviewed several Phase I Environmental Site Assessment reports

> as well as Limited Soil Sampling and Analysis Reports prepared for the site. Organochlorine pesticides and metals were detected at relatively low concentrations in soil samples collected from the site in June 2016. Lead was detected in 8 soil samples at concentrations greater than DTSC's screening level for residential land use. The lead screening exceedances were localized and limited in extent, with most of the exceedances at 1.5 feet below ground surface (bgs), with one exceedance at 3 feet bgs. The lead-impacted soil was removed when excavation for the construction of an underground parking garage occurred. The lead- and arsenic-impacted soil was disposed at Republic Services Newby Island Landfill in Milpitas, California. DTSC concluded that no further action is required at the Site and that the

planned residential development is acceptable.

Future Area Name: Not reported Future Sub Area Name: Not reported Future Document Type: Not reported Future Due Date: Not reported Not reported Schedule Area Name: Schedule Sub Area Name: Not reported Schedule Document Type: Not reported Schedule Due Date: Not reported Schedule Revised Date: Not reported

CUPA SANTA CLARA:

LAUREL GROVE LANE LP Name: Address: 298 LAUREL GROVE LN City,State,Zip: SAN JOSE, CA 95116 Region: SANTA CLARA

PE#: Not reported

HMBP FACILITY, 1-3 CHEMICALS Program Description:

Latitude: 37.3272089 Longitude: -121.904346 Record ID: PR0432233 FA0283416 Facility ID:

HAZNET:

Name: LAUREL GROVE LANE LP Address: 298 LAUREL GROVE LANE

Address 2: Not reported

City,State,Zip: SAN JOSE, CA 95116 Contact: VIANEY NAVA Telephone: 4089932980 Mailing Name: Not reported

Mailing Address: 505 W JULIAN STREET

Year: 2016

CAC002878237 Gepaid: TSD EPA ID: CAD028409019

CA Waste Code: 134 - Aqueous solution with total organic residues less than 10

percent

Disposal Method: H141 - Storage, Bulking, And/Or Transfer Off Site--No

Direction Distance

Elevation Site Database(s) EPA ID Number

LAUREL GROVE FAMILY APARTMENTS AND THE PARK AVE SENIOR APART (Continued)

S118757327

EDR ID Number

Treatment/Reovery (H010-H129) Or (H131-H135)

Year: 2016

 Gepaid:
 CAC002878237

 TSD EPA ID:
 CAD009466392

CA Waste Code: 512 - Other empty containers 30 gallons or more

0.504

Disposal Method: H129 - Other Treatment

Tons: 0.25

HWTS:

Tons:

Name: LAUREL GROVE LANE LP Address: 298 LAUREL GROVE LANE

Address 2: Not reported

 City, State, Zip:
 SAN JOSE, CA 95116

 EPA ID:
 CAC002878237

 Inactive Date:
 12/17/2016

 Create Date:
 09/16/2016

 Last Act Date:
 12/17/2016

 Mailing Name:
 Not reported

Mailing Address: 505 W JULIAN STREET

Mailing Address 2: Not reported

Mailing City,State,Zip: SAN JOSE, CA 95110
Owner Name: LAUREL GROVE LANE LP
Owner Address: 505 W JULIAN STREET

Owner Address 2: Not reported

Owner City,State,Zip: SAN JOSE, CA 95110

Contact Name: VIANEY NAVA

Contact Address: 505 W JULIAN STREET

Contact Address 2: Not reported

City, State, Zip: SAN JOSE, CA 95110

NAICS:

EPA ID: CAC002878237

Create Date: 2016-09-16 15:44:48.130

NAICS Code: 99999

NAICS Description:
Issued EPA ID Date:
Inactive Date:
Facility Name:
Facility Address:

Not Otherwise Specified
2016-09-16 15:44:48.13000
2016-12-17 03:48:03.65300
LAUREL GROVE LANE LP
298 LAUREL GROVE LANE

Facility Address 2: Not reported Facility City: SAN JOSE Facility County: Not reported

Facility State: CA Facility Zip: 95116

Direction Distance

Distance EDR ID Number Database(s) EPA ID Number

201 STATE RADIATOR SJ REDEVEL ENVIROSTOR S103653353

 South
 331 GIFFORD AVE
 LUST
 N/A

 1/2-1
 SAN JOSE, CA 95126
 Cortese

 1/2-1
 SAN JOSE, CA 95126
 Cortese

 0.889 mi.
 HIST CORTESE

 4696 ft.
 HAZMAT

 CERS
 CERS

Relative:

Higher ENVIROSTOR:

Actual: Name: STATE RADIATOR
97 ft. Address: 331 GIFFORD AVE.
City,State,Zip: SAN JOSE, CA 95126

Facility ID: 43750007
Status: Refer: RWQCB
Status Date: 06/27/1995
Site Code: Not reported
Site Type: Evaluation
Site Type Detailed: Evaluation
Acres: 1

NPL: NO

Regulatory Agencies: SMBRP, RWQCB 2 - San Francisco Bay

Lead Agency: RWQCB 2 - San Francisco Bay

Program Manager: Claude Jemison
Supervisor: Karen Toth
Division Branch: Cleanup Berkeley

Assembly: 27 Senate: 15

Special Program: Not reported

Restricted Use: NO

Site Mgmt Req: NONE SPECIFIED Funding: Responsible Party Latitude: 37.32574

Longitude: -121.8967
APN: 264-20-089
Past Use: NONE SPECIFIED

Potential COC: * CONTAMINATED SOIL * UNSPECIFIED OIL CONTAINING WASTE * WASTE OIL &

MIXED OIL Lead

Confirmed COC: NONE SPECIFIED
Potential Description: NONE SPECIFIED
Alias Name: 331 GIFFORD AVE.
Alias Type: Alternate Name

Alias Name: SANTA CLARA AUTO BODY

Alias Type: Alternate Name
Alias Name: YAK GRAPHIC
Alias Type: Alternate Name
Alias Name: 264-20-089
Alias Type: APN
Alias Name: 43750007

Alias Type: Envirostor ID Number

Completed Info:

Completed Area Name: PROJECT WIDE
Completed Sub Area Name: Not reported
Completed Document Type: Site Screening
Completed Date: 12/27/1991

Comments: Completed Site Screening. In January 1989, additional sampling was

conducted at the site. Soil boring results detected total oil and grease (TOG) and total petroleum hydrocarbons as diesel (TPHd) in excess of 1000 ppm. Lead was detected at 938 ppm. In May 1989, two groundwater monitoring wells (MW-1 and MW-2) were installed at the property. Lead was detected in groundwater at a concentration of

Direction Distance Elevation

Site Database(s) **EPA ID Number**

STATE RADIATOR SJ REDEVEL (Continued)

S103653353

EDR ID Number

0.181 ppm. In May 1989, contaminated soil was removed from the previous sampled area. Final soil sample results indicated only one sample contained TOG at 780 ppm and lead at 191 ppm. The sample that contained the TOG and lead was collected beneath the foundation of the building. The excavations were backfilled with clean, imported

PROJECT WIDE Completed Area Name: Completed Sub Area Name: Not reported Completed Document Type: Site Screening Completed Date: 12/18/2001

Comments: Site cleaned up under RWQCB Oversight

Future Area Name: Not reported Future Sub Area Name: Not reported Future Document Type: Not reported Not reported Future Due Date: Schedule Area Name: Not reported Schedule Sub Area Name: Not reported Schedule Document Type: Not reported Schedule Due Date: Not reported Schedule Revised Date: Not reported

LUST REG 2:

2 Region: Facility Id: 43-1398 Facility Status: Case Closed Case Number: 07S1E18H01 How Discovered: Tank Closure Structure Failure Leak Cause:

Leak Source: Tank Date Leak Confirmed: Not reported Oversight Program: LUST

Prelim. Site Assesment Wokplan Submitted: Not reported 8/24/1989 Preliminary Site Assesment Began: Pollution Characterization Began: Not reported Pollution Remediation Plan Submitted: Not reported Date Remediation Action Underway: Not reported Date Post Remedial Action Monitoring Began: Not reported

LUST SANTA CLARA:

Name: STATE RADIATOR (SJ REDEVLPMNT)

Address: 331 GIFFORD AVE SAN JOSE, CA City, State, Zip: Region: SANTA CLARA SCVWD ID: 07S1E18H01F Date Closed: 06/27/1995 EDR Link ID: 07S1E18H01F

LUST:

Name: STATE RADIATOR SJ REDEVEL

331 GIFFORD AVE Address: SAN JOSE, CA 95126 City,State,Zip:

Lead Agency: SAN FRANCISCO BAY RWQCB (REGION 2)

Case Type: LUST Cleanup Site

Geo Track: http://geotracker.waterboards.ca.gov/profile_report.asp?global_id=T0608501373

Direction Distance

Elevation Site Database(s) EPA ID Number

STATE RADIATOR SJ REDEVEL (Continued)

S103653353

EDR ID Number

Global Id: T0608501373
Latitude: 37.326128
Longitude: -121.895805

Status: Completed - Case Closed

 Status Date:
 06/27/1995

 Case Worker:
 UUU

 RB Case Number:
 43-1398

Local Agency: SANTA CLARA COUNTY LOP

File Location: Not reported Local Case Number: Not reported

Potential Media Affect: Other Groundwater (uses other than drinking water)

Potential Contaminants of Concern: Waste Oil / Motor / Hydraulic / Lubricating

Site History: Not reported

LUST:

Global Id: T0608501373

Contact Type: Regional Board Caseworker
Contact Name: Regional Water Board

Organization Name: SAN FRANCISCO BAY RWQCB (REGION 2)

Address: 1515 CLAY ST SUITE 1400

City: OAKLAND
Email: Not reported
Phone Number: Not reported

Global Id: T0608501373

Contact Type: Local Agency Caseworker
Contact Name: UST CASE WORKER
Organization Name: SANTA CLARA COUNTY LOP
Address: 1555 Berger Drive, Suite 300

City: SAN JOSE
Email: Not reported
Phone Number: 4089183400

LUST:

Global Id: T0608501373
Action Type: RESPONSE
Date: 07/19/1990

Action: Other Report / Document

Global Id: T0608501373
Action Type: ENFORCEMENT
Date: 06/27/1995

Action: Closure/No Further Action Letter

 Global Id:
 T0608501373

 Action Type:
 Other

 Date:
 04/18/1990

 Action:
 Leak Reported

Global Id: T0608501373
Action Type: Other
Date: 04/18/1990
Action: Leak Discovery

Global Id: T0608501373
Action Type: Other
Date: 04/18/1990

Direction Distance

EDR ID Number Elevation Site Database(s) **EPA ID Number**

STATE RADIATOR SJ REDEVEL (Continued)

S103653353

Action: Leak Stopped

LUST:

Global Id: T0608501373

Status: Open - Case Begin Date

08/24/1989 Status Date:

Global Id: T0608501373

Status: Open - Site Assessment

Status Date: 08/24/1989

T0608501373 Global Id:

Status: Completed - Case Closed

Status Date: 06/27/1995

CORTESE:

Name: STATE RADIATOR SJ REDEVEL

331 GIFFORD AVE Address: City,State,Zip: SAN JOSE, CA 95126

Region: **CORTESE** Not reported Envirostor Id: T0608501373 Global ID:

LUST CLEANUP SITE Site/Facility Type:

Cleanup Status: **COMPLETED - CASE CLOSED**

Status Date: Not reported Site Code: Not reported Latitude: Not reported Longitude: Not reported Owner: Not reported Enf Type: Not reported Swat R: Not reported Flag: active Order No: Not reported Waste Discharge System No: Not reported Effective Date: Not reported

Region 2: Not reported WID Id: Not reported Solid Waste Id No: Not reported Waste Management Uit Name: Not reported Active Open

File Name:

HIST CORTESE:

STATE RADIATOR SJ REDEVEL edr_fname:

edr_fadd1: 331 GIFFORD City,State,Zip: SAN JOSE, CA CORTESE Region: Facility County Code: 43

LTNKA Reg By: Reg Id: 43-1398

edr_fname: 331 GIFFORD AVE edr_fadd1: 331 GIFFORD City,State,Zip: SAN JOSE, CA Region: CORTESE

Facility County Code: 43

Direction Distance

EDR ID Number Elevation Site Database(s) **EPA ID Number**

STATE RADIATOR SJ REDEVEL (Continued)

S103653353

Reg By: CALSI 43750007 Reg Id:

SAN JOSE HAZMAT:

Name: **OUT OF BUSINESS** 331 GIFFORD AV Address:

SAN JOSE, CA 95126-3632 City,State,Zip:

405558

AS OF 02/07/2014 Date of Data: Region: SAN JOSE

Class: Auto Wrecking/Misc Simple Facility

CERS:

File Num:

STATE RADIATOR SJ REDEVEL Name:

331 GIFFORD AVE Address: City,State,Zip: SAN JOSE, CA 95126

244550 Site ID: CERS ID: T0608501373

CERS Description: Leaking Underground Storage Tank Cleanup Site

Affiliation:

Local Agency Caseworker Affiliation Type Desc:

UST CASE WORKER - SANTA CLARA COUNTY LOP Entity Name:

Entity Title: Not reported

Affiliation Address: 1555 Berger Drive, Suite 300

SAN JOSE Affiliation City: Affiliation State: CA

Affiliation Country: Not reported Affiliation Zip: Not reported Affiliation Phone: 4089183400

Affiliation Type Desc: Regional Board Caseworker

Entity Name: Regional Water Board - SAN FRANCISCO BAY RWQCB (REGION 2)

Entity Title: Not reported

Affiliation Address: 1515 CLAY ST SUITE 1400

Affiliation City: OAKLAND Affiliation State: CA

Affiliation Country: Not reported Not reported Affiliation Zip: Affiliation Phone: Not reported

AN202 SANTA CLARA COUNTY JAIL **HIST Cal-Sites** S105628347 NNW **180 WEST HEDDING STREET** N/A

1/2-1 SAN JOSE, CA 95110

0.914 mi.

4825 ft. Site 1 of 3 in cluster AN

Relative: Calsite:

Lower Name: SANTA CLARA COUNTY JAIL 180 WEST HEDDING STREET Address: Actual:

SAN JOSE 68 ft. City: Region: **BERKELEY** Facility ID: 43920002

> Facility Type: RP

RESPONSIBLE PARTY Type:

NC Branch:

Direction Distance

Elevation Site Database(s) EPA ID Number

SANTA CLARA COUNTY JAIL (Continued)

S105628347

EDR ID Number

Branch Name: NORTH COAST
File Name: Not reported
State Senate District: 09011983

Status: CERTIFIED AS HAVING BEEN REMEDIED SATISFACTORILY UNDER DTSC OVERSIGHT

Status Name: CERTIFIED

Lead Agency: DEPT OF TOXIC SUBSTANCES CONTROL

NPL: Not Listed

SIC Code: 92

SIC Name: JUSTICE, PUBLIC ORDER & SAFETY

Access: Controlled Cortese: Not reported

Hazardous Ranking Score:
Date Site Hazard Ranked:
Not reported
Not reported
Unknown
Staff Member Responsible for Site:
Supervisor Responsible for Site:
Not reported
Not reported
Not reported

Region Water Control Board: SF

Region Water Control Board Name: SAN FRANCISCO BAY

Lat/Long Direction:Not reportedLat/Long (dms):0 0 0 / 0 0 0Lat/long Method:Not reportedLat/Long Description:Not reported

State Assembly District Code: 23
State Senate District Code: 13
Facility ID: 43920002

Activity: RA
Activity Name: REMOVAL ACTION

AWP Code: Not reported

Proposed Budget: (

AWP Completion Date:

Revised Due Date:

Comments Date:

Not reported
Not reported
09011983

Est Person-Yrs to complete: 0

Estimated Size: Not reported Request to Delete Activity: Not reported Activity Status: CERT Definition of Status: CERTIFIED

Liquids Removed (Gals): 0 Liquids Treated (Gals): 0

Action Included Capping:

Well Decommissioned:

Action Included Fencing:

Removal Action Certification:

Activity Comments:

Not reported

Not reported

Not reported

Not reported

 For Commercial Reuse:
 0

 For Industrial Reuse:
 0

 For Residential Reuse:
 0

 Unknown Type:
 0

 Facility ID:
 43920002

 Activity:
 CERT

Activity Name: CERTIFICATION AWP Code: Not reported

Proposed Budget: 0

AWP Completion Date: Not reported Revised Due Date: Not reported Comments Date: 09011983

Est Person-Yrs to complete: 0

Direction Distance

EDR ID Number Elevation Site **EPA ID Number** Database(s)

SANTA CLARA COUNTY JAIL (Continued)

S105628347

Estimated Size: Not reported Request to Delete Activity: Not reported Activity Status: CERT CERTIFIED **Definition of Status:**

Liquids Removed (Gals): 0 Liquids Treated (Gals): 0

Action Included Capping: Not reported Not reported Well Decommissioned: Action Included Fencing: Not reported Removal Action Certification: Not reported **Activity Comments:** Not reported

For Commercial Reuse: 0 For Industrial Reuse: 0 For Residential Reuse: 0 Unknown Type: 0

Alternate Address: 180 WEST HEDDING STREET

SAN JOSE, CA 95110 Alternate City, St, Zip:

Alternate Address: 1555 BERGER DRIVE - BUILDING 3

Alternate City, St, Zip: SAN JOSE, CA 95112

Background Info: In 1983 the Santa Clara County Jail had three transformers

> (located on the roof, in the basement and near a prisoner holding area) that leaked small quantities ("a teaspoonful to less than a coffee cupful") of polychlorinated biphenyl (PCB) contaminated oil. The contamination of the three spots ranged from 12 micrograms per sample to 6,600 micrograms per sample

before cleanup.

Comments Date: 09011983

Comments: CERT and RA - A cleanup level of 100 micrograms per square foot

Comments Date: 09011983

Comments: was chosen for the wipe tests. After cleanup, the areas tested

Comments Date: 09011983

Comments: were between non-detect and 25 micrograms per square foot. The

Comments Date: 09011983

Comments: cleanup was completed by September 1, 1983 and was certified.

ID Name: Not reported ID Value: Not reported

SANTA CLARA COUNTY JAIL Alternate Name:

Alternate Name: SANTA CLARA GENERAL SERVICES

Alternate Name: Not reported Special Programs Code: Not reported Special Programs Name: Not reported

AN203 SANTA CLARA COUNTY JAIL NNW **180 WEST HEDDING STREET** 1/2-1 SAN JOSE, CA 95110

S103636914 RESPONSE **ENVIROSTOR** N/A

0.914 mi.

68 ft.

4825 ft. Site 2 of 3 in cluster AN

Relative: RESPONSE:

Lower SANTA CLARA COUNTY JAIL Name: Address: 180 WEST HEDDING STREET Actual: City,State,Zip: SAN JOSE, CA 95110

43920002 Facility ID: Site Type: State Response Site Type Detail: State Response or NPL

Acres: 3.4 National Priorities List: NO Cleanup Oversight Agencies: SMBRP

Direction Distance

Elevation Site Database(s) EPA ID Number

SANTA CLARA COUNTY JAIL (Continued)

S103636914

EDR ID Number

Lead Agency Description: DTSC - Site Cleanup Program

Project Manager: Not reported
Supervisor: Karen Toth
Division Branch: Cleanup Berkeley
Site Code: Not reported
Site Mgmt. Req.: NONE SPECIFIED

Assembly: 27 Senate: 15

Special Program Status: Not reported Status: Certified Status Date: 09/01/1983
Restricted Use: NO

Funding: Responsible Party

Latitude: 37.35120 Longitude: -121.9059

APN: 230-37-034, 230-37-041

Past Use: PRISON

Potential COC: Polychlorinated biphenyls (PCBs

Confirmed COC: NONE SPECIFIED

Potential Description: CSS

Alias Name: SANTA CLARA GENERAL SERVICES

Alias Type: Alternate Name
Alias Name: 230-37-034
Alias Type: APN
Alias Name: 230-37-041
Alias Type: APN
Alias Name: 410033600033

 Alias Name:
 110033609922

 Alias Type:
 EPA (FRS #)

 Alias Name:
 43920002

Alias Type: Envirostor ID Number

Completed Info:

Completed Area Name: PROJECT WIDE
Completed Sub Area Name: Not reported
Completed Document Type: * Discovery
Completed Date: 01/02/2002

Comments: A site screening was conducted which confirmed that PCB contaminated soils were removed in 1983 and that no other releases have occurred.

Completed Area Name: PROJECT WIDE
Completed Sub Area Name: Not reported
Completed Document Type: Certification
Completed Date: 09/01/1983

Comments: Site was certified as requiring no further action because PCB

contaminated soils had been removed from the site.

Completed Area Name: PROJECT WIDE Completed Sub Area Name: Not reported

Completed Document Type: Removal Action Completion Report

Completed Date: 09/01/1983

Comments: A cleanup level of 100 micrograms per square foot was chosen for the

wipe tests. After cleanup, the areas tested were between non-detect

and 25 micrograms per square foot.

Future Area Name: Not reported
Future Sub Area Name: Not reported
Future Document Type: Not reported
Future Due Date: Not reported

Direction
Distance

Elevation Site Database(s) EPA ID Number

SANTA CLARA COUNTY JAIL (Continued)

S103636914

EDR ID Number

Schedule Area Name: Not reported Schedule Sub Area Name: Not reported Schedule Document Type: Not reported Schedule Due Date: Not reported Schedule Revised Date: Not reported

ENVIROSTOR:

Name: SANTA CLARA COUNTY JAIL Address: 180 WEST HEDDING STREET

City,State,Zip: SAN JOSE, CA 95110

Facility ID: 43920002
Status: Certified
Status Date: 09/01/1983
Site Code: Not reported
Site Type: State Response
Site Type Detailed: State Response or NPL

Acres: 3.4

NPL: NO

Regulatory Agencies: SMBRP

Lead Agency: SMBRP

Program Manager: Not reported

Supervisor: Karen Toth

Division Branch: Cleanup Berkeley

Assembly: 27 Senate: 15

Special Program: Not reported

Restricted Use: NO

Site Mgmt Req: NONE SPECIFIED Funding: Responsible Party

Latitude: 37.35120 Longitude: -121.9059

APN: 230-37-034, 230-37-041

Past Use: PRISON

Potential COC: Polychlorinated biphenyls (PCBs

Confirmed COC: NONE SPECIFIED

Potential Description: CSS

Alias Name: SANTA CLARA GENERAL SERVICES

Alias Type: Alternate Name
Alias Name: 230-37-034
Alias Type: APN
Alias Name: 230-37-041
Alias Type: APN

Alias Name: 110033609922
Alias Type: EPA (FRS #)
Alias Name: 43920002

Alias Type: Envirostor ID Number

Completed Info:

Completed Area Name: PROJECT WIDE
Completed Sub Area Name: Not reported
Completed Document Type: * Discovery
Completed Date: * 01/02/2002

Comments: A site screening was conducted which confirmed that PCB contaminated soils were removed in 1983 and that no other releases have occurred.

Completed Area Name: PROJECT WIDE Completed Sub Area Name: Not reported

Direction Distance

EDR ID Number Elevation Site Database(s) **EPA ID Number**

SANTA CLARA COUNTY JAIL (Continued)

S103636914

Completed Document Type: Certification Completed Date: 09/01/1983

Comments: Site was certified as requiring no further action because PCB

contaminated soils had been removed from the site.

PROJECT WIDE Completed Area Name: Completed Sub Area Name: Not reported

Completed Document Type: Removal Action Completion Report

Completed Date: 09/01/1983

Comments: A cleanup level of 100 micrograms per square foot was chosen for the

wipe tests. After cleanup, the areas tested were between non-detect

and 25 micrograms per square foot.

Future Area Name: Not reported Future Sub Area Name: Not reported Future Document Type: Not reported Not reported Future Due Date: Schedule Area Name: Not reported Schedule Sub Area Name: Not reported Schedule Document Type: Not reported Schedule Due Date: Not reported Schedule Revised Date: Not reported

204 **SEVEN ELEVEN #17496E** East **452 E SANTA CLARA ST** 1/2-1 SAN JOSE, CA 95112

0.929 mi. 4903 ft.

Relative: Higher

Actual: 86 ft.

CERS HAZ WASTE 1000282134 **SWEEPS UST** N/A

> **HIST UST CERS TANKS CUPA Listings EMI**

HIST CORTESE Notify 65 **CERS**

CERS HAZ WASTE:

7-ELEVEN INC #17496 Name: Address: 452 E SANTA CLARA ST City, State, Zip: SAN JOSE, CA 95112

Site ID: 87864 10165819 CERS ID:

CERS Description: Hazardous Waste Generator

SWEEPS UST:

SEVEN ELEVEN #17496E Name: Address: 452 E SANTA CLARA ST

City: SAN JOSE Status: Active Comp Number: 403207 Number: 9

Board Of Equalization: Not reported Referral Date: 09-30-92 09-08-92 Action Date: Created Date: 02-29-88 Owner Tank Id: Not reported

SWRCB Tank Id: 43-060-403207-000001

Tank Status: 10000 Capacity: Not reported Active Date:

Direction Distance

Elevation Site Database(s) EPA ID Number

SEVEN ELEVEN #17496E (Continued)

1000282134

EDR ID Number

Tank Use: M.V. FUEL

STG: P

Content: REG UNLEADED

Number Of Tanks: 2

Name: SEVEN ELEVEN #17496E Address: 452 E SANTA CLARA ST

City: SAN JOSE Status: Active Comp Number: 403207 Number: 9

Board Of Equalization: Not reported Referral Date: 09-30-92 Action Date: 09-08-92 Created Date: 02-29-88 Owner Tank Id: Not reported

SWRCB Tank ld: 43-060-403207-000002

Tank Status: A
Capacity: 10000
Active Date: Not reported
Tank Use: M.V. FUEL

STG: P

Content: REG UNLEADED Number Of Tanks: Not reported

HIST UST:

Name: 7-ELEVEN FOOD STORE 2222-17496

Address: 452 E SANTA CLARA ST City,State,Zip: SAN JOSE, CA 95112

File Number:
URL:
Region:
STATE
Facility ID:
Output
Other Type:
Not reported
Not reported
Output
Output
Not reported
Not reported
Not reported

Contact Name: MOHAMMED TAVAKKOLY

Telephone: 4082650533

Owner Name: THE SOUTHLAND CORPORATION
Owner Address: 5820 STONERIDGE MALL ROAD, SUI

Owner City, St, Zip: PLEASANTON, CA 94566

Total Tanks: 0002

Tank Num: 001
Container Num: 17496-1
Year Installed: 1975
Tank Capacity: 00010000
Tank Used for: PRODUCT
Type of Fuel: REGULAR
Container Construction Thickness: Not reported

Leak Detection: Visual, Stock Inventor

 Tank Num:
 002

 Container Num:
 17496-2

 Year Installed:
 1975

 Tank Capacity:
 00010000

 Tank Used for:
 PRODUCT

 Type of Fuel:
 UNLEADED

Direction Distance

EDR ID Number Elevation Site Database(s) **EPA ID Number**

SEVEN ELEVEN #17496E (Continued)

1000282134

Container Construction Thickness: Not reported

Visual, Stock Inventor Leak Detection:

CERS TANKS:

Name: 7-ELEVEN INC #17496 452 E SANTA CLARA ST Address: SAN JOSE, CA 95112 City,State,Zip:

Site ID: 87864 CERS ID: 10165819

CERS Description: **Underground Storage Tank**

CUPA SANTA CLARA:

Name: 7-ELEVEN INC #17496 452 E SANTA CLARA ST Address: SAN JOSE, CA 95112 City,State,Zip: Region: SANTA CLARA PE#: Not reported

HMBP FACILITY, 1-3 CHEMICALS Program Description:

37.340687 Latitude: Longitude: -121.880812 Record ID: PR0397748 Facility ID: FA0209539

7-ELEVEN INC #17496 Name: 452 E SANTA CLARA ST Address: City,State,Zip: SAN JOSE, CA 95112 Region: SANTA CLARA

PE#: 2205

Program Description: GENERATES 100 KG YR TO <5 TONS/YR

Latitude: 37.340687 Longitude: -121.880812 Record ID: PR0374866 FA0209539 Facility ID:

7-ELEVEN INC #17496 Name: Address: 452 E SANTA CLARA ST City, State, Zip: SAN JOSE, CA 95112 SANTA CLARA

Region: PE#: 2399

Program Description: UNDERGROUND STORAGE TANK PROGRAM RECORD

Latitude: 37.340687 Longitude: -121.880812 Record ID: PR0397867 Facility ID: FA0209539

EMI:

Name: SOUTHLAND CORPORATION Address: 452 E SANTA CLARA ST SAN JOSE, CA 95112 City,State,Zip:

1995 Year: County Code: 43 Air Basin: SF Facility ID: 8349 Air District Name: BA SIC Code: 4953

BAY AREA AQMD Air District Name:

Direction Distance

EDR ID Number Elevation Site Database(s) **EPA ID Number**

SEVEN ELEVEN #17496E (Continued)

1000282134

Community Health Air Pollution Info System: Not reported Not reported Consolidated Emission Reporting Rule:

Total Organic Hydrocarbon Gases Tons/Yr: 2 Reactive Organic Gases Tons/Yr: 0 Carbon Monoxide Emissions Tons/Yr: 0 NOX - Oxides of Nitrogen Tons/Yr: 0 SOX - Oxides of Sulphur Tons/Yr: 0 Particulate Matter Tons/Yr: 0 Part. Matter 10 Micrometers and Smllr Tons/Yr:0

HIST CORTESE:

edr_fname: 7 ELEVEN

edr_fadd1: 452 SANTA CLARA City,State,Zip: SAN JOSE, CA 95112

CORTESE Region: Facility County Code: 43 Reg By: **LTNKA** Reg Id: 43-0005

NOTIFY 65:

7-ELEVEN STORE #17496 Name: 452 EAST SANTA CLARA Address: City,State,Zip: SAN JOSE, CA 93212

Date Reported: Not reported Staff Initials: Not reported Board File Number: Not reported Facility Type: Not reported Discharge Date: Not reported Not reported Issue Date: Incident Description: Not reported Global ID: Not reported Status: Not reported

CERS:

7-ELEVEN INC #17496 Name: Address: 452 E SANTA CLARA ST City, State, Zip: SAN JOSE, CA 95112

Site ID: 87864 CERS ID: 10165819

CERS Description: Chemical Storage Facilities

Violations:

87864 Site ID:

7-Eleven INC #17496 Site Name:

Violation Date: 1/14/2016

Citation: 22 CCR 12 66262.40(a) - California Code of Regulations, Title 22,

Chapter 12, Section(s) 66262.40(a)

Violation Description: Failure to maintain uniform hazardous waste manifest, consolidated

manifest, or bills of lading copies for three years.

Violation Notes: Returned to compliance on 01/15/2016.

Copies of

the past three years of manifests (005784227FLE 2013; 007613819FLE 2014; 007647623FLE, 008698709FLE 2015) were not available for review. Obtain copies of the manifests and ensure at least three years worth

of manifests are able to be reviewed on-stie.

Distance

EDR ID Number Elevation Site Database(s) **EPA ID Number**

SEVEN ELEVEN #17496E (Continued)

1000282134

Santa Clara County Environmental Health Violation Division:

Violation Program: HW **CERS** Violation Source:

Site ID: 87864

7-Eleven INC #17496 Site Name:

1/14/2016 Violation Date:

Citation: 23 CCR 16 2636(f) - California Code of Regulations, Title 23, Chapter

16, Section(s) 2636(f)

Violation Description: Failure to continuously monitor the interstitial space of the tank,

piping and/or sumps sump such that the leak detection activates an

audible/visual alarm when a leak is detected.

Violation Notes: Returned to compliance on 01/14/2016.

The

Supreme annular senor did not function properly during testing. The sensor was repaired and functioned as required. No further corrective

actions required.

Violation Division: Santa Clara County Environmental Health

Violation Program: UST Violation Source: **CERS**

87864 Site ID:

Site Name: 7-Eleven INC #17496

1/12/2018 Violation Date:

Citation: 23 CCR 16 2715(e) - California Code of Regulations, Title 23, Chapter

16, Section(s) 2715(e)

Violation Description: Failure to maintain a copy of the designated operator monthly

inspections for the last 12 months on-site or off-site at a readily

available location, if approved by the UPA.

Returned to compliance on 02/12/2018. DUSTO Monthly reports for the Violation Notes:

following dates were only showing the alarm history header, and were missing complete system alarm history on the print outs: -5/26/17 -6/29/17 -7/21/17 -8/25/7 -10/17/17 -11/15/17 Ensure that DUSTO records include a print out of the Veeder root alarm history and are

attached to each DUSTO monthly report.

Violation Division: Santa Clara County Environmental Health

Violation Program: UST **CERS** Violation Source:

Site ID: 87864

7-Eleven INC #17496 Site Name:

Violation Date: 1/22/2014

23 CCR 16 2641(a) - California Code of Regulations, Title 23, Chapter Citation:

16, Section(s) 2641(a)

Violation Description: Failure of sensor to be located in the proper position/location.

Violation Notes: Returned to compliance on 03/12/2014. Test boots remain on the product

piping of both tanks in the STP sumps (87 and 91). Shrader valves are open and angled between one and two'oclock .Valves must be oriented downward between 3 and 9 o'clock or the test boot must be pulled back.

Violation Division: Santa Clara County Environmental Health

Violation Program: UST **CERS** Violation Source:

Site ID: 87864

7-Eleven INC #17496 Site Name:

Violation Date: 1/12/2018

Distance **EDR ID Number** Elevation **EPA ID Number** Site Database(s)

SEVEN ELEVEN #17496E (Continued)

HSC 6.75 25299.30-25299.34 - California Health and Safety Code,

Citation: Chapter 6.75, Section(s) 25299.30-25299.34

Failure to submit and maintain complete and current Certification of Violation Description:

Financial Responsibility or other mechanism of financial assurance. Violation Notes: Returned to compliance on 02/12/2018. The Certification of Financial

> Responsibility provided on the 10/16/17 CERS submittal shows that liability insurance coverage expired. Provide an updated insurance policy, Certification of Financial Responsibility and submit to CERS

within 30 days.

Violation Division: Santa Clara County Environmental Health

Violation Program: UST **CERS** Violation Source:

Site ID: 87864

Violation Notes:

Site Name: 7-Eleven INC #17496

Violation Date: 1/22/2014

HSC 6.75 25299.30-25299.34 - California Health and Safety Code, Citation:

Chapter 6.75, Section(s) 25299.30-25299.34

Violation Description: Failure to submit and maintain complete and current Certification of

> Financial Responsibility or other mechanism of financial assurance. Returned to compliance on 03/12/2014. Certificate of Financial

Responsibility (CFR) uses insurance as a mechanism and states it is

valid through 12-18-13. Submit a current CFR to the department and maintain a current copy of the insurance on-site at all times.

Violation Division: Santa Clara County Environmental Health

Violation Program: UST Violation Source: **CERS**

Site ID: 87864

7-Eleven INC #17496 Site Name:

Violation Date: 1/21/2015

Citation: 23 CCR 16 2632, 2634, 2636, 2666 - California Code of Regulations,

Title 23, Chapter 16, Section(s) 2632, 2634, 2636, 2666

Violation Description: Failure of the leak detection equipment to be properly programmed or

properly operated.

Returned to compliance on 01/14/2016. THE L2 AND L4 ANNULAR SPACE Violation Notes:

ALARMS COULD NOT BE CLEARED FROM THE VEEDER-ROOT MONITORING PANEL AFTER THE ANNUAL SENSOR TESTING WAS COMPLETED. TROUBLESHOOT THE CAUSE OF THE PROBLEM AND REPORT TO HMCD. NOTE THAT A PERMIT FROM HMCD IS

REQUIRED IF THE MONITORING PANEL NEEDS TO BE REPLACED OR IF A

COLD-START IS NEEDED.

Violation Division: Santa Clara County Environmental Health

Violation Program: UST Violation Source: **CERS**

Site ID: 87864

Site Name: 7-Eleven INC #17496

Violation Date: 1/14/2016

Citation: HSC 6.95 25508.2 - California Health and Safety Code, Chapter 6.95,

Section(s) 25508.2

Violation Description: Failure to annually review and electronically certify that the

business plan is complete, accurate, and up-to-date.

Violation Notes: Returned to compliance on 01/14/2016.

Facility

1000282134

submitted the annual certification one month beyond the 12 month limit (12/16/2014- 1/11/2016). Ensure the HMBP is certified each year by the end of the month in which it was submitted. No further corrective

Distance

Elevation Site Database(s) EPA ID Number

SEVEN ELEVEN #17496E (Continued)

1000282134

EDR ID Number

actions required.

Violation Division: Santa Clara County Environmental Health

Violation Program: HMRRP
Violation Source: CERS

Site ID: 87864

Site Name: 7-Eleven INC #17496

Violation Date: 1/12/2018

Citation: HSC 6.7 25284, 25286 - California Health and Safety Code, Chapter 6.7,

Section(s) 25284, 25286

Violation Description: Failure to submit a complete and accurate application for a permit to

operate a UST, or for renewal of the permit.

Violation Notes: Returned to compliance on 02/12/2018. The UST facility operating

permit application submitted to CERS is inaccurate. 7-Eleven Inc. is listed as the UST operator while the CERS facility information page lists "RICH & PERSIDES TATOM - RTJ 4711 INC." as the UST operator. Revise the UST facility operating permit application and resubmit to

CERS within 30 days.

Violation Division: Santa Clara County Environmental Health

Violation Program: UST Violation Source: CERS

Site ID: 87864

Site Name: 7-Eleven INC #17496

Violation Date: 1/14/2016

Citation: 23 CCR 16 2638 - California Code of Regulations, Title 23, Chapter 16,

Section(s) 2638

Violation Description: Failure to test leak detection equipment as required every 12 months

(VPH, sensor, LLD, ATG, etc.) and/or submit monitoring system certification to the CUPA within 30 days of completion of the test

Violation Notes: Returned to compliance on 01/14/2016.

___ The 2015

Monitoring System Certification report was not received by our office. Ensure the report is submitted directly to our office or uploaded to CERS within 30 days. A copy of the report was obtained during the

inspection. No further corrective actions required.

Violation Division: Santa Clara County Environmental Health

Violation Program: UST Violation Source: CERS

Site ID: 87864

Site Name: 7-Eleven INC #17496

Violation Date: 1/22/2014

Citation: HSC 6.67 Multiple - California Health and Safety Code, Chapter 6.67,

Section(s) Multiple

Violation Description: Haz Waste Generator Program - Administration/Documentation - General

Violation Notes: Returned to compliance on 03/12/2014. Facility failed to provide a

written response to an inspection performed on 1-23-2013.

Violation Division: Santa Clara County Environmental Health

Violation Program: HW
Violation Source: CERS

Site ID: 87864

Site Name: 7-Eleven INC #17496

Violation Date: 1/12/2018

Distance

Elevation Site Database(s) EPA ID Number

SEVEN ELEVEN #17496E (Continued)

1000282134

EDR ID Number

Citation: HSC 6.7 25284(a)(3)(A)&(B) - California Health and Safety Code,

Chapter 6.7, Section(s) 25284(a)(3)(A)&(B)

Violation Description: Failure to implement or maintain a written agreement between the UST

owner and operator.

Violation Notes: Returned to compliance on 02/12/2018. The UST Owner Operator Agreement

submitted to CERS is inaccurate. Ensure that the name of the tank owner and tank operator listed on the agreement matches name of tank owner and tank operator submitted to the CERS facility information page and the UST facility tank operating permit application. Revise owner operator agreement and resubmit to CERS within 30 days.

Violation Division: Santa Clara County Environmental Health

Violation Program: UST Violation Source: CERS

Site ID: 87864

Site Name: 7-Eleven INC #17496

Violation Date: 1/22/2014

Citation: 22 CCR 12 66262.40(c) - California Code of Regulations, Title 22,

Chapter 12, Section(s) 66262.40(c)

Violation Description: Failure to determine if the waste generated is a hazardous waste and

to maintain analysis results for three years.

Violation Notes: Returned to compliance on 03/27/2014. Facility ships solids

contaminated with gasoline off on a hazardous waste manifests as a state hazardous waste. Provide to the county within 30 days testing or other evidence demonstrating that the waste is not a federal RCRA

hazardous waste.

Violation Division: Santa Clara County Environmental Health

Violation Program: HW
Violation Source: CERS

Evaluation:

Eval General Type: Compliance Evaluation Inspection

Eval Date: 01-13-2017

Violations Found: No

Eval Type: Routine done by local agency

Eval Notes: Automotive fueling and convenience store facility. Currently storing

gasoline and liquid carbon dioxide in HMBP quantities. Also storing carbon dioxide gas and fuel contaminated debris in less than HMBP quantities. Training provided with the annual UST Designated Operator training. Logs kept in the compliance binder. CERS submittal on

1/9/2017 is accurate as observed.

Eval Division: Santa Clara County Environmental Health

Eval Program: HMRRP Eval Source: CERS

Eval General Type: Compliance Evaluation Inspection

Eval Date: 01-14-2016 Violations Found: Yes

Eval Type: Routine done by local agency

Eval Notes: EPA ID# CAD981465230 active. Emergency actions and emergency equipment

available and properly maintained. Observed inspection logs for waste

drum.

Eval Division: Santa Clara County Environmental Health

Eval Program: HW
Eval Source: CERS

Eval General Type: Compliance Evaluation Inspection

Distance
Elevation Site Database(s)

SEVEN ELEVEN #17496E (Continued)

1000282134

EDR ID Number

EPA ID Number

Eval Date: 01-19-2017

Violations Found: No

Eval Type: Routine done by local agency

Eval Notes: On site to witness the annual monitoring system certification performed by Mr. Jesus Saldivar (all certifications current) of

Tanknology. NOTE: The spill bucket testing and paperwork review were performed on 1/13/2017. See that inspection report for details. The annular, under dispenser containment (UDC) and sump sensors were tested in water and provided audible and visible alarms. The turbine sump and UDC sensors also provided positive shutdown of the turbines. Sensor out and power out (fail safe) triggered positive shutdown of all turbines. The electronic line leak detectors (ELLD) were tested and detected a simulated 3 gph leak at 10 PSI using the Tanknology LDT-5000 tester and provided turbine shutdown. Overfill protection is provided by flapper valves in the fill tubes. The emergency shut off (ESO) button was tested and shut down both turbines. email:

sbala4@yahoo.com, Jamil.Hershewe@7-11.com Submit a copy of the

Monitoring Certification and [Truncated]
Santa Clara County Environmental Health

Eval Program: UST Eval Source: CERS

Eval Division:

Eval General Type: Compliance Evaluation Inspection

Eval Date: 01-13-2017

Violations Found: No

Eval Type: Routine done by local agency

Eval Notes: Automotive fueling and convenience store facility. EPA ID#

CAD981465230 is active. Reviewed manifests through 2014. Emergency

posting and spill response equipment available and properly maintained. Currently accumulating one 55-gallon drum of fuel

contaminated debris. Training provided with the annual UST Designated

Operator training. Logs kept in the compliance binder.

Eval Division: Santa Clara County Environmental Health

Eval Program: HW
Eval Source: CERS

Eval General Type: Compliance Evaluation Inspection

Eval Date: 01-14-2016 Violations Found: Yes

Eval Type: Routine done by local agency

Eval Notes: On-site to witness the annual monitoring system certification and

spill bucket test performed by Mr. Jarrod Cooke (certifications current) of Tanknology. The annular, sump, and under dispenser containment (UDC) sensors were tested in water and provided audible and visible alarms except as noted above. The sump and UDC sensors also provided positive shutdown of the turbines. Sensor out and power out (fail safe) triggered positive shutdown of all turbines. The electronic line leak detectors (ELLD) were tested and detected a simulated 3 gph leak at 10 PSI and provided audible and visible alarms and turbine shutdown. Overfill protection is provided in all tanks by a flapper valve in the fill riser. The spill buckets are direct buried and passed a vacuum test at 30 inHg. The same issue noted in the 2015 inspection report with the L2 and L4 alarms not clearing occurred

today. Maintenance records of another company troubleshooting the

issue after the prior monitoring [Truncated]

Eval Division: Santa Clara County Environmental Health

Eval Program: UST

Distance Elevation Site

ation Site Database(s) EPA ID Number

SEVEN ELEVEN #17496E (Continued)

1000282134

EDR ID Number

Eval Source: CERS

Eval General Type: Compliance Evaluation Inspection

Eval Date: 01-14-2020 Violations Found: No

Eval Type: Routine done by local agency

Eval Notes: Routine done by local agency

On site to witness annual monitoring

On site to witness annual monitoring system certification with Clint Fuhrman of Tanknology. Mr. Fuhrman's certifications were verified and current. 2 tanks: 87 and 91 The following components were tested and functioned as required: - 2 tank annular sensors; audible and visual alarm - 2 STP sump sensors; positive shutdown was observed - 2 under dispenser containment sensors; positive shutdown was observed - sensor out and fail safe; positive shutdown was observed - 2 electronic line leak detectors; gross line fail was observed - 2 direct buried fill spill buckets were tested using Tanknology's vacuum testing apparatus; passed Reviewed site set up and alarm history DUSTO monthly reports,

passed Reviewed site set up and alarm history DUSTO monthly reports annual employee training, copies of testing reports and maintenance documentation were reviewed and current. Verified that all equipment tested today matches the CERS submittal dated 1/9/2020 Permit valid through Dec 31, 2021 Submit a copy of the completed monitoring

[Truncated]

Eval Division: Santa Clara County Environmental Health

Eval Program: UST Eval Source: CERS

Eval General Type: Compliance Evaluation Inspection

Eval Date: 01-15-2019

Violations Found: No

Eval Type: Routine done by local agency

Eval Notes: On site with Jesus Saldivar of Tanknology. Mr. Saldivar's

certifications were verified and current. 2 tanks: 87 and 91 The following components were tested and functioned as required: - 2 tank annular sensors; audible and visual alarm - 2 STP sump sensors; positive shutdown was observed - 2 under dispenser containment sensors; positive shutdown was observed - sensor out and fail safe; positive shutdown was observed - 2 electronic line leak detectors; positive shutdown was observed - 2 direct buried fill spill buckets were hydrostatically tested for 60 mins with no loss - mechanical overfill valves are installed for each tank DUSTO monthly reports, annual employee training, copies of testing reports and maintenance documentation were reviewed and current. Verified that all equipment tested today matches the CERS submittal dated 1/9/19 Permit valid through Dec 31, 2021 Submit a copy of the completed monitoring system

certification form and spill [Truncated]
Santa Clara County Environmental Health

Eval Division: Santa (
Eval Program: UST
Eval Source: CERS

Eval General Type: Compliance Evaluation Inspection

Eval Date: 01-22-2014

Violations Found: Yes

Eval Type: Routine done by local agency

Eval Notes: Not reported

Eval Division: Santa Clara County Environmental Health

Eval Program: HW
Eval Source: CERS

Direction Distance

Elevation Site Database(s) EPA ID Number

SEVEN ELEVEN #17496E (Continued)

1000282134

EDR ID Number

Eval General Type: Other/Unknown Eval Date: 12-02-2015

Violations Found: No

Eval Type: Other, not routine, done by local agency

Eval Notes: On-site to witness the underground storage tank system secondary

containment (SB989) testing performed by Mr. Jarrod Cooke (certifications current) of Tanknology. Product piping is flexible pipe and the secondary was tested at 5 psi for one hour with no loss. The annular space of the tanks were tested at 10 inHg for one hour. The regular passed one hour with no loss. The Super test could not be completed due to time constraints. The piping sumps and under dispenser containment (UDC) were tested with a Tanknology VPLT accelerated test. The sumps passed a 30 minute test and the UDCs passed a 15 minute test. Contact our office at least two days prior to testing the Premium tank annular space. Submit a copy of the Secondary Containment Test report to our office within 30 days and keep a copy available for review for at least 3 years. Reports may be sent via

email to USTinspector@deh.sccgov.org. Santa Clara County Environmental Health

Eval Program: UST Eval Source: CERS

Eval Division:

Eval General Type: Compliance Evaluation Inspection

Eval Date: 01-21-2015

Violations Found: Yes

Eval Type: Routine done by local agency

Eval Notes: TODAYG S ANNUAL UST MONITORING EQUIPMENT TESTING WAS PERFORMED BY UST

SERVICE TECHNICIAN BRENT BOWEN OF TANKNOLOGY INC. MR. BOWEN HAS CURRENT ICC UST SERVICE TECHNICIAN CERTIFICATION (EXP. 07/03/2015), VEEDER-ROOT LEVEL 2/3 CERTIFICATION (EXP. 03/12/2015) AND VMI TLDT-5000 TESTER (EXP. 03/25/2015). THE FOLLOWING UST MONITORING

EQUIPMENT WAS TESTED AND FUNCTIONED PROPERLY: TWO TANK ANNULAR SPACE SENSORS, TWO STP SUMP SENSORS AND TWO UDC SENSORS. THE TWO SPILL BUCKETS WERE HYDROSTATICALLY TESTED AND PASSED. SENSOR OUT AND POWER OUT PROVIDED POSITIVE TURBINE SHUTDOWN. THE TWO LINE LEAK DETECTORS

WERE TESTED WITH A SIMULATED 3.0 G.P.H. LEAK AND PASSED. FLAPPER VALVES WERE OBSERVED IN THE DROP TUBES OF BOTH FUEL TANKS. * AT THE END OF THE INSPECTION THE VEEDER-ROOT TLS 350 MONITORING PANEL WAS CHECKED AND IT WAS FOUND TO STILL SHOW TWO ALARMS FOR L2 AND L4 ANNULAR SPACE SENSORS THAT HAD NOT CLEARED FROM THE PANEL SCREEN. THE

UST SERVICE TECHNICIAN TROUBLESHOT THE SYSTEM [Truncated]

Eval Division: Santa Clara County Environmental Health

Eval Program: UST Eval Source: CERS

Eval General Type: Compliance Evaluation Inspection

Eval Date: 01-22-2014

Violations Found: Yes

Eval Type: Routine done by local agency

Eval Notes: On site 1-22-14 accompanied by Greg Breshears to oversee annual UST

monitoring system and spill bucket testing performed by Mr. Darren Sciume of Tanknology. Mr. Sciume holds valid ICC and Veeder-Root certifications. Site consists of two tanks (87 and 91). Monitoring

panel is a Veeder-Root TLS 350 panel. Sumps, annular spaces, and UDCs are monitored by veeder-Root sensors. Sumps were dry upon arrival. TESTING: 87 and 91 sump sensors were tested with water and provided audible and visible alarms in addition to positive shutdown of the

Distance EDR ID Number Elevation Site EDR ID Number Database(s) EPA ID Number

SEVEN ELEVEN #17496E (Continued)

1000282134

turbines. Annular space sensors (Veeder-Root 420) for the 2 tanks were tested in water and provided audible and visual alarms. UDC sensors (Veeder-Root 208) were tested in water and provided audible and visual alarms in addition to shutting off the turbines. Sensor out and power out (fail safe) provided positive shutdown of the turbines. Overfill protection is provided by flapper valves in the fill tube. Line Leak

Detectors detected a 3 [Truncated]

Eval Division: Santa Clara County Environmental Health

Eval Program: UST Eval Source: CERS

Eval General Type: Compliance Evaluation Inspection

Eval Date: 01-12-2018 Violations Found: Yes

Eval Type: Routine done by local agency

Eval Notes: On site with Ana Bui of HMCD to witness the annual monitoring system

certification performed by Jarrod Cooke of Tanknology. Verified Mr. Cooke's ICC Certification, ICC-8155550 expires 4/5/19, Veeder Root Certification, B35255 expires 5/9/18, and VMI Certification, expires 2/23/19. 2 tanks: 87 and 91. Annular, STP, and under dispenser

containment(UDC) sensors were tested in water and provided audible and visual alarms. STP and UDC sump sensors also provided positive shutdown. Sensor out and power out (fail safe) were tested and provided positive shutdown of all turbines. Overfill prevention is provided by flapper vales in the fill tubes. A 3 gph leak at 10 psi

was simulated using the Tanknology LDT-5000 apparatus. The electronic line leak detectors were able to detect the simulated leak and shut down all turbines. Spill buckets for 87 and 91 are direct buried and were tested using Tanknology's vacuum apparatus with no loss. DUSTO

monthly reports, DUSTO [Truncated]
Santa Clara County Environmental Health

Eval Program: UST Eval Source: CERS

Eval Division:

Eval General Type: Other/Unknown Eval Date: 01-13-2017

Violations Found: No

Eval Type: Other, not routine, done by local agency

Eval Notes: On site to witness the annual monitoring system certification and

spill bucket test performed by Mr. Steve Willems (all certifications current) of Tanknology. The site's dispenser handles have been

red-tagged by SCC Weights and Measures. Since the dispensers cannot be

activated to verify positive shutdown, failsafe and the line leak detectors, the sensor testing will have to be done after the red tags

have been properly removed by SCC Weights and Measures. Ensure sensor testing is performed by January 31, 2017 to remain in compliance with your testing schedule. Contact USTinspector@deh.sccgov.org to schedule

the testing. The spill buckets are direct buried and were

hydrostatically tested for one hour with no loss. Performed a limited inspection by reviewing DUSTO Monthly Reports, DUSTO Training records, testing reports and maintenance documentation. Tank and monitoring system information submitted to the California Environmental Reporting

System (CERS) on [Truncated]

Eval Division: Santa Clara County Environmental Health

Eval Program: UST Eval Source: CERS

Direction Distance

EDR ID Number Elevation **EPA ID Number** Site Database(s)

SEVEN ELEVEN #17496E (Continued)

1000282134

Compliance Evaluation Inspection Eval General Type:

01-14-2016 Eval Date:

Violations Found: Yes

Eval Type: Routine done by local agency

Eval Notes: Gas station and convenience store. Currently storing gasoline, carbon

dioxide (liquid cryogenic and gas) and gas-contaminated water. CERS submittal on 1/11/2016 is accurate as observed. NOTE: Beginning January 1, 2015 all annual HBMP training must be documented and the documents retained for 3 years. Contact me for more information. A

sample training log attached with this report. Santa Clara County Environmental Health

Eval Division: HMRRP Eval Program: Eval Source: **CERS**

Eval General Type: Compliance Evaluation Inspection

Eval Date: 01-22-2014

Violations Found: Nο

Routine done by local agency Eval Type:

Eval Notes: Not reported

Eval Division: Santa Clara County Environmental Health

Eval Program: **HMRRP Eval Source: CERS**

Eval General Type: Other/Unknown Eval Date: 01-27-2017

Violations Found: Nο

Eval Type: Other, not routine, done by local agency

Eval Notes: Cold start after ISD module install was performed in September 2016.

Hand off from install to testing company was missed. A full monitoring system certification occurred on January 19th, 2017 and no issues were observed. See report on that date for details. This report constitutes

final approval for this project.

Eval Division: Santa Clara County Environmental Health

Eval Program: UST **CERS Eval Source:**

Other/Unknown Eval General Type: Eval Date: 12-17-2018

Violations Found: No

Eval Type: Other, not routine, done by local agency

Eval Notes: I am on site at 452 E Santa Clara Street, San Jose, 7-Eleven INC

#17496, for the 2018 UST Secondary Containment Testing, Rahul Patel,

Cashier, 7-Eleven, is on site to provide access to facility and records. sbala4@yahoo.com Jarrod A. Cooke, UST Service Tech, Tanknology, is on site to conducte the Secondary Containment Testing. ICC # 8155550, expires 4/5/2019 Veedeer Root, B-35255, expires 4/17/2020 Tanknology (accelerated tester), 4/25/2019 Veeder-Root monitoring system status upon arrival, "All Functions Normal". 2 Steel USTs. both tested at 10 in. vacuum, Tank ID #17496-001, 87 Octane, holding at 60 minutes, OK Tank ID #17496-002, 91 Octanr, dropping at 60 minutes, OK 2 Flex double wall piping, Tank ID #17496-001, 87 Octane, dropping at 60 minutes, OK Tank ID #17496-002, 91 Octanr, holding at 60 minutes, OIK 2 STP Sumps, Tank ID #17496-001, 87 Octane,

accelerated test holding at 30 minutes, Tank ID #17496-002, 91 Octanr, accelerated test [Truncated]

Eval Division: Santa Clara County Environmental Health

Eval Program: UST

Direction Distance

Elevation Site Database(s) EPA ID Number

SEVEN ELEVEN #17496E (Continued)

1000282134

EDR ID Number

Eval Source: CERS

Enforcement Action:

Site ID:

Enf Action Date:

Site ID: 87864

Site Name: 7-Eleven INC #17496
Site Address: 452 E SANTA CLARA ST

 Site City:
 SAN JOSE

 Site Zip:
 95112

 Enf Action Date:
 01-21-2015

Enf Action Type: Notice of Violation (Unified Program)

Enf Action Description: Notice of Violation Issued by the Inspector at the Time of Inspection

Enf Action Notes: Not reported

Enf Action Division: Santa Clara County Environmental Health

87864

01-22-2014

Enf Action Program: UST
Enf Action Source: CERS

Site Name: 7-Eleven INC #17496

Site Address: 452 E SANTA CLARA ST Site City: SAN JOSE Site Zip: 95112

Enf Action Type: Notice of Violation (Unified Program)

Enf Action Description: Notice of Violation Issued by the Inspector at the Time of Inspection

Enf Action Notes: Not reported

Enf Action Division: Santa Clara County Environmental Health

Enf Action Program: HW
Enf Action Source: CERS

Site ID: 87864

Site Name: 7-Eleven INC #17496 Site Address: 452 E SANTA CLARA ST

 Site City:
 SAN JOSE

 Site Zip:
 95112

 Enf Action Date:
 01-22-2014

Enf Action Type: Notice of Violation (Unified Program)

Enf Action Description: Notice of Violation Issued by the Inspector at the Time of Inspection

Enf Action Notes: Not reported

Enf Action Division: Santa Clara County Environmental Health

Enf Action Program: UST Enf Action Source: CERS

Coordinates:

Site ID: 87864

Facility Name: 7-Eleven INC #17496

Env Int Type Code: HWG
Program ID: 10165819
Coord Name: Not reported

Ref Point Type Desc: Center of a facility or station.

Latitude: 37.340550 Longitude: -121.880520

Affiliation:

Affiliation Type Desc: CUPA District

Entity Name: Santa Clara County Environmental Health

Entity Title: Not reported

Direction Distance

Elevation Site Database(s) EPA ID Number

SEVEN ELEVEN #17496E (Continued)

1000282134

EDR ID Number

Affiliation Address: 1555 Berger Drive, Suite 300

Affiliation City: San Jose
Affiliation State: CA
Affiliation Country: Not reported
Affiliation Zip: 95112-2716
Affiliation Phone: (408) 918-3400

Affiliation Type Desc: Environmental Contact Entity Name: ETHAN VALBURG Entity Title: Not reported

Affiliation Address: PO BOX 711, ATTN: ENVIRONMENTAL DEPARTMENT

Affiliation City: DALLAS
Affiliation State: TX

Affiliation Country: Not reported Affiliation Zip: 75221
Affiliation Phone: Not reported

Affiliation Type Desc: Identification Signer Entity Name: STEPHEN BOYD

Entity Title: REGIONAL GASOLINE ENVIRONMENTAL COMPLIANCE MANAGER

Affiliation Address: Not reported
Affiliation City: Not reported
Affiliation State: Not reported
Affiliation Country: Not reported
Affiliation Zip: Not reported
Affiliation Phone: Not reported

Affiliation Type Desc:

Entity Name:

Entity Title:

Legal Owner
7-ELEVEN INC
Not reported

Affiliation Address: PO BOX 711, ATTN: ENVIRONMENTAL DEPARTMENT

Affiliation City: DALLAS
Affiliation State: TX

Affiliation Country: United States
Affiliation Zip: 75221

Affiliation Phone: (800) 828-0711

Affiliation Type Desc: Operator Entity Name: SASHI BALA Entity Title: Not reported Affiliation Address: Not reported Affiliation City: Not reported Affiliation State: Not reported Not reported Affiliation Country: Affiliation Zip: Not reported Affiliation Phone: (408) 298-0208

Affiliation Type Desc: Parent Corporation 7-ELEVEN INC. Entity Name: Entity Title: Not reported Affiliation Address: Not reported Affiliation City: Not reported Affiliation State: Not reported Affiliation Country: Not reported Affiliation Zip: Not reported Affiliation Phone: Not reported

Direction Distance

EDR ID Number Elevation Site Database(s) **EPA ID Number**

SEVEN ELEVEN #17496E (Continued)

1000282134

Affiliation Type Desc: **UST Tank Owner** 7-ELEVEN INC **Entity Name:** Entity Title: Not reported

Affiliation Address: PO BOX 711, ATTN: ENVIRONMENTAL DEPARTMENT

Affiliation City: **DALLAS** Affiliation State: TX

Affiliation Country: **United States** Affiliation Zip: 75221

Affiliation Phone: (800) 828-0711

Affiliation Type Desc: **Document Preparer** Entity Name: Steve Skanderson, Stantec

Entity Title: Not reported Affiliation Address: Not reported Affiliation City: Not reported Not reported Affiliation State: Affiliation Country: Not reported Affiliation Zip: Not reported Affiliation Phone: Not reported

Affiliation Type Desc: Facility Mailing Address Entity Name: Mailing Address Entity Title: Not reported

PO BOX 711, ATTN: ENVIRONMENTAL DEPARTMENT Affiliation Address:

Affiliation City: **DALLAS** Affiliation State: TX Affiliation Country: Not reported Affiliation Zip: 75221 Affiliation Phone: Not reported

Property Owner Affiliation Type Desc: Entity Name: LUCY C PON **Entity Title:** Not reported

179 GALEWOOD CIR Affiliation Address: SAN FRANCISCO Affiliation City:

Affiliation State: CA

Affiliation Country: **United States** Affiliation Zip: 94131 (800) 828-0711 Affiliation Phone:

UST Permit Applicant Affiliation Type Desc: Entity Name: STEPHEN BOYD

Entity Title: REGIONAL GASOLINE ENVIRONMENTAL COMPLIANCE MANAGER

Affiliation Address: Not reported Affiliation City: Not reported Affiliation State: Not reported Affiliation Country: Not reported Affiliation Zip: Not reported Affiliation Phone: (714) 771-5484

Affiliation Type Desc: **UST Property Owner Name**

Entity Name: LUCY C. PON Entity Title: Not reported

Affiliation Address: 179 GALEWOOD CIR. SAN FRANCISCO Affiliation City:

Affiliation State: CA

Affiliation Country: **United States**

Direction Distance

EDR ID Number Elevation Site Database(s) **EPA ID Number**

SEVEN ELEVEN #17496E (Continued)

1000282134

Affiliation Zip: 94131

Affiliation Phone: (800) 828-0711

Affiliation Type Desc: **UST Tank Operator Entity Name:** SASHI BALA **Entity Title:** Not reported

Affiliation Address: PO BOX 711, ATTN: ENVIRONMENTAL DEPARTMENT

Affiliation City: **DALLAS** Affiliation State: TX

Affiliation Country: **United States** Affiliation Zip: 75221 Affiliation Phone: (800) 828-0711

AN205 GEORGE L. RICHEY US ARMY RESERVE CENTER

ENVIROSTOR S104735531 **HIST Cal-Sites** N/A

NNW **155 WEST HEDDING STREET** 1/2-1 SAN JOSE, CA 95110

0.953 mi.

5032 ft. Site 3 of 3 in cluster AN

Relative: **ENVIROSTOR:**

Lower Name: GEORGE L. RICHEY US ARMY RESERVE CENTER

155 WEST HEDDING STREET Address: Actual:

City,State,Zip: SAN JOSE, CA 95110 67 ft.

Facility ID: 43970004 No Further Action Status: Status Date: 06/09/2016 Site Code: 201108

Military Evaluation Site Type: Site Type Detailed: Open Base

Acres: 8.6 NPL: NO Regulatory Agencies: DTSC DTSC Lead Agency: Program Manager: Not reported Supervisor: Charles Ridenour Division Branch: Cleanup Sacramento

Assembly: 27 Senate: 15

Special Program: Not reported

Restricted Use:

Site Mgmt Req: NONE SPECIFIED

Funding: **DERA** Latitude: 37.35255 Longitude: -121.9064 APN: NONE SPECIFIED

UNDERGROUND STORAGE TANKS, VEHICLE MAINTENANCE Past Use:

* OIL/WATER SEPARATION SLUDGE * HYDROCARBON SOLVENTS * UNSPECIFIED Potential COC:

SLUDGE WASTE * WASTE OIL & MIXED OIL * HALOGENATED SOLVENTS No

Contaminants found

Confirmed COC: No Contaminants found

Potential Description: NMA

GEORGE RICHEY USARC Alias Name:

Alias Type: Alternate Name Alias Name: USARC, SAN JOSE Alias Type: Alternate Name Alias Name: CA8210490407

Alias Type: **EPA Identification Number**

Direction Distance

Elevation Site Database(s) EPA ID Number

GEORGE L. RICHEY US ARMY RESERVE CENTER (Continued)

S104735531

EDR ID Number

 Alias Name:
 110019005253

 Alias Type:
 EPA (FRS #)

 Alias Name:
 T0608520795

 Alias Type:
 GeoTracker Global ID

Alias Name: 201108

Alias Type: Project Code (Site Code)

Alias Name: 43970004

Alias Type: Envirostor ID Number

Completed Info:

Completed Area Name: PROJECT WIDE Completed Sub Area Name: Not reported

Completed Document Type: Preliminary Assessment/Site Inspection Report (PA/SI)

Completed Date: 06/09/2016
Comments: Not reported

Future Area Name: Not reported Future Sub Area Name: Not reported Future Document Type: Not reported Future Due Date: Not reported Schedule Area Name: Not reported Not reported Schedule Sub Area Name: Schedule Document Type: Not reported Schedule Due Date: Not reported Schedule Revised Date: Not reported

Calsite:

Name: GEORGE L. RICHEY US ARMY RESERVE CENTER

Address: 155 WEST HEDDING STREET

City: SAN JOSE
Region: SACRAMENTO
Facility ID: 43970004
Facility Type: OPEN

Type: OPEN MILITARY BASE

Branch: NO

Branch Name: OMF-NORTHERN CALIF File Name: USARC, SAN JOSE

State Senate District: 07011998

Status: ANNUAL WORKPLAN (AWP) - ACTIVE SITE Status Name: ANNUAL WORKPLAN - ACTIVE SITE Lead Agency: DEPT OF TOXIC SUBSTANCES CONTROL

NPL: Not Listed

SIC Code: 97

SIC Name: NATIONAL SECURITY/INTERNATIONAL AFFAIRS

Access: Controlled Cortese: Not reported

Hazardous Ranking Score: Not reported Date Site Hazard Ranked: Not reported Groundwater Contamination: Unknown Staff Member Responsible for Site: Not reported Supervisor Responsible for Site: Not reported Region Water Control Board: Not reported Region Water Control Board Name: Not reported Lat/Long Direction: Not reported Lat/Long (dms): 000/000 Lat/long Method: Not reported Lat/Long Description: Not reported

Direction Distance

Elevation Site Database(s) EPA ID Number

GEORGE L. RICHEY US ARMY RESERVE CENTER (Continued)

S104735531

EDR ID Number

State Assembly District Code: 23
State Senate District Code: 10
Facility ID: 43970004
Activity: PEA

Activity Name: PRELIMINARY ENDANGERMENT ASSESSMENT

AWP Code: BASWD
Proposed Budget: 0
AWP Completion Date: 07012005
Revised Due Date: Not reported
Comments Date: Not reported

Est Person-Yrs to complete: 0

Estimated Size: Not reported Request to Delete Activity: Not reported Activity Status: AWP

Definition of Status: ANNUAL WORKPLAN - ACTIVE SITE

Liquids Removed (Gals): 0
Liquids Treated (Gals): 0

Action Included Capping:
Well Decommissioned:
Action Included Fencing:
Removal Action Certification:
Activity Comments:
Not reported
Not reported
Not reported

For Commercial Reuse: 0
For Industrial Reuse: 0
For Residential Reuse: 0
Unknown Type: 0

Alternate Address: 155 WEST HEDDING STREET

Alternate City,St,Zip: SAN JOSE, CA 95110

Background Info: Facility size is approx 7.0 acres. Sites include a grease rack a

nd inactive vehicle wash rack. A draft PA was completed in Febru ary 1999 and a final SI work plan was prepared in August 2000. The grease rack was constructed in the early 1950s and is no longe rused. The Army considers the vehicle wash rack and oil water seperator to be a compliance (RCRA) issue for funding purposes. The wash rack pad and oil water seperator were removed on August 15, 2000. Shallow soil sampling was conducted around the grease rack in 1997. A UST (fuel tank) was closed by County in the early 1990s. Contaminants of concern are primarily grease oil, fuels and solvents. Ground water is relatively shallow, approx 60 ft below ground surface. Impacts to groundwater from grease rack are unknown, but will be determined by the August 2000 SI field work.

Comments Date: 09012000

Comments: PA/SI Work in progress.

ID Name: EPA IDENTIFICATION NUMBER

ID Value: CA821049040

Alternate Name: GEORGE RICHEY USARC

Alternate Name: USARC, SAN JOSE

Alternate Name: GEORGE L. RICHEY US ARMY RESERVE CENTER

Alternate Name: Not reported Special Programs Code: DSMOA

Special Programs Name: DEFENSE MEMORANDUM OF AGREEMENT

Direction Distance

Elevation Site Database(s) **EPA ID Number**

AO206 **CONTINENTAL CAN CORP** SEMS 1000412905 NNE 357 E TAYLOR ST CORRACTS CAT000624643

1/2-1 SAN JOSE, CA 95112

0.959 mi.

5065 ft. Site 1 of 2 in cluster AO

Relative: Lower

Actual:

SEMS: 69 ft.

Site ID: 0900355 EPA ID: CAT000624643

CONTINENTAL CAN CO USA PLT 12 Name:

Address: 357 E TAYLOR ST Address 2: Not reported

City,State,Zip: SAN JOSE, CA 95112

Cong District: 10 FIPS Code: 06085 Latitude: Not reported Not reported Longitude:

FF:

NPL: Not on the NPL

Non NPL Status: Deferred to RCRA (Subtitle C)

SEMS Detail:

Region: 09 0900355 Site ID: EPA ID: CAT000624643

CONTINENTAL CAN CO USA PLT 12 Site Name:

NPL: Ν FF: Ν OU: 00 Action Code: PΑ Action Name: PΑ SEQ:

Start Date: Not reported 8/9/1991 4:00:00 AM Finish Date:

Qual:

Current Action Lead: **EPA Perf**

Region: 09 Site ID: 0900355 EPA ID: CAT000624643

Site Name: CONTINENTAL CAN CO USA PLT 12

NPL: FF: Ν OU: 00 Action Code: DS Action Name: **DISCVRY**

SEQ:

Start Date: 1991-01-01 05:00:00 Finish Date: 1/1/1991 5:00:00 AM Qual: Not reported **EPA Perf**

Current Action Lead:

CORRACTS:

Name: CONTINENTAL CAN CORP

Address: 357 E TAYLOR ST **EDR ID Number**

RCRA-SQG

HIST LUST HIST UST

HIST CORTESE

LUST

HWP

Distance

Elevation Site Database(s) EPA ID Number

CONTINENTAL CAN CORP (Continued)

1000412905

EDR ID Number

Address 2: Not reported
Area Name: ENTIRE FACILITY
Corrective Action: CA075ME

Actual Date: 1991-07-31 00:00:00.0

Air Release Indicator:

Groundwater Release Indicator:

Soil Release Indicator:

Surface Water Release Indicator:

Not reported

Not reported

Not reported

RCRA-SQG:

Date Form Received by Agency: 1995-11-29 00:00:00.0

Handler Name: CONTINENTAL CAN CORP

Handler Address: 357 E TAYLOR ST
Handler City,State,Zip: SAN JOSE, CA 95112
EPA ID: CAT000624643
Contact Name: FRANKLIN KESSLER
Contact Address: 927 CLINT MOORE RD
Contact City,State,Zip: BOCA RATON, FL 33487

Contact Telephone: 407-997-8400
Contact Fax: Not reported
Contact Email: Not reported
Contact Title: Not reported
EPA Region: 09

Land Type: Private

Federal Waste Generator Description:

Non-Notifier:

Small Quantity Generator
Not reported

Biennial Report Cycle:

Accessibility:

Active Site Indicator:

Not reported

Handler Activities

State District Owner: CA State District: 2

Mailing Address:357 E TAYLOR STMailing City,State,Zip:SAN JOSE, CA 95112Owner Name:CP ASSOC LLC

Owner Type: Private
Operator Name: Not reported
Operator Type: Not reported
Short-Term Generator Activity: No

Importer Activity: No Mixed Waste Generator: No Transporter Activity: No Transfer Facility Activity: No Recycler Activity with Storage: No Small Quantity On-Site Burner Exemption: No Smelting Melting and Refining Furnace Exemption: Nο **Underground Injection Control:** No Off-Site Waste Receipt: No Universal Waste Indicator: No Universal Waste Destination Facility: No Federal Universal Waste: No

Active Site Fed-Reg Treatment Storage and Disposal Facility:
Active Site Converter Treatment storage and Disposal Facility:
Active Site State-Reg Treatment Storage and Disposal Facility:
Not reported
Not reported

Active Site State-Reg Handler: ---

Federal Facility Indicator: Not reported

Hazardous Secondary Material Indicator: NN

Sub-Part K Indicator: Not reported

Distance Elevation Site EDR ID Number

Database(s) EPA ID Number

CONTINENTAL CAN CORP (Continued)

1000412905

Commercial TSD Indicator: No

Treatment Storage and Disposal Type: Not reported 2018 GPRA Permit Baseline: Not on the Baseline 2018 GPRA Renewals Baseline: Not on the Baseline Permit Renewals Workload Universe: Not reported Permit Workload Universe: Not reported Permit Progress Universe: Not reported Post-Closure Workload Universe: Not reported Closure Workload Universe: Not reported

202 GPRA Corrective Action Baseline: No Corrective Action Workload Universe: No Subject to Corrective Action Universe: No Non-TSDFs Where RCRA CA has Been Imposed Universe: No TSDFs Potentially Subject to CA Under 3004 (u)/(v) Universe: No TSDFs Only Subject to CA under Discretionary Auth Universe: No Corrective Action Priority Ranking: Medium **Environmental Control Indicator:** Nο Institutional Control Indicator: No Human Exposure Controls Indicator: N/A Groundwater Controls Indicator: N/A

Operating TSDF Universe:

Not reported
Full Enforcement Universe:

Not reported

Significant Non-Complier Universe: No Unaddressed Significant Non-Complier Universe: No Addressed Significant Non-Complier Universe: No Significant Non-Complier With a Compliance Schedule Universe: No

Financial Assurance Required: Not reported

Handler Date of Last Change: 2002-06-27 03:53:37.0

 Recognized Trader-Importer:
 No

 Recognized Trader-Exporter:
 No

 Importer of Spent Lead Acid Batteries:
 No

 Exporter of Spent Lead Acid Batteries:
 No

Recycler Activity Without Storage:

Manifest Broker:

Sub-Part P Indicator:

Not reported

Not reported

Not reported

Handler - Owner Operator:

Owner/Operator Indicator:
Owner/Operator Name:
CP ASSOC LLC
Legal Status:
Private
Date Became Current:
Not reported
Date Ended Current:
Not reported

Owner/Operator Address: OPC 401 E TAYLOR ST STE 9

Owner/Operator City, State, Zip:
Owner/Operator Telephone:
Owner/Operator Telephone Ext:
Owner/Operator Fax:
Owner/Operator Email:
SAN JOSE, CA 95112
408-297-0500
Not reported
Not reported
Not reported

Owner/Operator Indicator: Operator

Owner/Operator Name: CONTINENTAL CAN CO USA PLANT #12

Legal Status: Private
Date Became Current: Not reported
Date Ended Current: Not reported
Owner/Operator Address: PO BOX 1210

Owner/Operator City,State,Zip: CITY NOT REPORTED, CA 99999

Distance Elevation Site

Site Database(s) EPA ID Number

CONTINENTAL CAN CORP (Continued)

1000412905

EDR ID Number

Owner/Operator Telephone: 408-280-2852
Owner/Operator Telephone Ext: Not reported
Owner/Operator Fax: Not reported
Owner/Operator Email: Not reported

Historic Generators:

Receive Date: 1993-08-19 00:00:00.0

Handler Name: CONTINENTAL CAN CORP

Federal Waste Generator Description: Not a generator, verified

State District Owner:

CA
Large Quantity Handler of Universal Waste:

Recognized Trader Importer:

No
Recognized Trader Exporter:

No
Spent Lead Acid Battery Importer:

No
Spent Lead Acid Battery Exporter:

No
Current Record:

No

Non Storage Recycler Activity: Not reported Electronic Manifest Broker: Not reported

Receive Date: 1995-11-29 00:00:00.0

Handler Name: CONTINENTAL CAN CORP

Federal Waste Generator Description: Small Quantity Generator

State District Owner:

CA
Large Quantity Handler of Universal Waste:

No
Recognized Trader Importer:

No
Recognized Trader Exporter:

No
Spent Lead Acid Battery Importer:

No
Spent Lead Acid Battery Exporter:

No
Current Record:

Yes

Non Storage Recycler Activity:

Electronic Manifest Broker:

Not reported
Not reported

List of NAICS Codes and Descriptions:

NAICS Code: 332431

NAICS Description: METAL CAN MANUFACTURING

Facility Has Received Notices of Violation:

Found Violation: No Agency Which Determined Violation: Not reported Violation Short Description: Not reported Date Violation was Determined: Not reported Actual Return to Compliance Date: Not reported Return to Compliance Qualifier: Not reported Not reported Violation Responsible Agency: Scheduled Compliance Date: Not reported Enforcement Identifier: Not reported Not reported Date of Enforcement Action: Enforcement Responsible Agency: Not reported **Enforcement Docket Number:** Not reported **Enforcement Attorney:** Not reported Corrective Action Component: Not reported Not reported Appeal Initiated Date: Appeal Resolution Date: Not reported Disposition Status Date: Not reported Disposition Status: Not reported Disposition Status Description: Not reported

Distance Elevation Sit

Site Database(s) EPA ID Number

CONTINENTAL CAN CORP (Continued)

1000412905

EDR ID Number

Consent/Final Order Sequence Number:Not reported

Consent/Final Order Respondent Name: Not reported Consent/Final Order Lead Agency: Not reported

Enforcement Type: Not reported

Enforcement Responsible Person: Not reported Enforcement Responsible Sub-Organization: Not reported

SEP Sequence Number: Not reported

SEP Expenditure Amount: Not reported SEP Scheduled Completion Date: Not reported SEP Actual Date: Not reported SEP Defaulted Date: Not reported Not reported SEP Type: SEP Type Description: Not reported Proposed Amount: Not reported Final Monetary Amount: Not reported Paid Amount: Not reported Not reported Final Count: Final Amount: Not reported

Found Violation: Yes
Agency Which Determined Violation: State

Violation Short Description: TSD - General

Date Violation was Determined: 1987-03-25 00:00:00.0 Actual Return to Compliance Date: 1989-01-30 00:00:00.0

Return to Compliance Qualifier: Observed Violation Responsible Agency: State

Scheduled Compliance Date: 1987-08-13 00:00:00.0

Enforcement Identifier: 001

Date of Enforcement Action: 1987-07-02 00:00:00.0

Enforcement Responsible Agency: State
Enforcement Docket Number: Not reported
Enforcement Attorney: R9

Corrective Action Component:

Appeal Initiated Date:

No
Not reported

Appeal Resolution Date:

Disposition Status Date:

Not reported

Consent/Final Order Sequence Number:Not reported

Consent/Final Order Respondent Name:

Consent/Final Order Lead Agency:

Not reported

Responsible Person:

R9

Enforcement Responsible Sub-Organization:

Not reported

SEP Sequence Number: Not reported

SEP Expenditure Amount: Not reported SEP Scheduled Completion Date: Not reported SEP Actual Date: Not reported SEP Defaulted Date: Not reported Not reported SEP Type: SEP Type Description: Not reported Proposed Amount: Not reported Final Monetary Amount: Not reported Paid Amount: Not reported Final Count: Not reported Final Amount: Not reported

Distance Elevation Site EDR ID Number

Database(s) EPA ID Number

CONTINENTAL CAN CORP (Continued)

1000412905

Found Violation: No Not reported Agency Which Determined Violation: Violation Short Description: Not reported Date Violation was Determined: Not reported Actual Return to Compliance Date: Not reported Return to Compliance Qualifier: Not reported Violation Responsible Agency: Not reported Not reported Scheduled Compliance Date: Enforcement Identifier: Not reported Date of Enforcement Action: Not reported Not reported Enforcement Responsible Agency: **Enforcement Docket Number:** Not reported **Enforcement Attorney:** Not reported Corrective Action Component: Not reported Appeal Initiated Date: Not reported Appeal Resolution Date: Not reported Not reported Disposition Status Date: Disposition Status: Not reported Disposition Status Description: Not reported Consent/Final Order Sequence Number:Not reported Consent/Final Order Respondent Name: Not reported

Consent/Final Order Respondent Name: Not reported Consent/Final Order Lead Agency: Not reported

Enforcement Type: Not reported

Enforcement Responsible Person: Not reported Enforcement Responsible Sub-Organization: Not reported

SEP Sequence Number: Not reported

SEP Expenditure Amount: Not reported SEP Scheduled Completion Date: Not reported SEP Actual Date: Not reported SEP Defaulted Date: Not reported SEP Type: Not reported SEP Type Description: Not reported Proposed Amount: Not reported Final Monetary Amount: Not reported Paid Amount: Not reported Final Count: Not reported Final Amount: Not reported

Found Violation: No

Agency Which Determined Violation: Not reported Violation Short Description: Not reported Date Violation was Determined: Not reported Actual Return to Compliance Date: Not reported Return to Compliance Qualifier: Not reported Violation Responsible Agency: Not reported Scheduled Compliance Date: Not reported Enforcement Identifier: Not reported Date of Enforcement Action: Not reported Enforcement Responsible Agency: Not reported Not reported **Enforcement Docket Number: Enforcement Attorney:** Not reported Corrective Action Component: Not reported Appeal Initiated Date: Not reported Appeal Resolution Date: Not reported Disposition Status Date: Not reported Disposition Status: Not reported Disposition Status Description: Not reported

Distance Elevation

Site Database(s) EPA ID Number

Not reported

No

CONTINENTAL CAN CORP (Continued)

Final Count:

Found Violation:

1000412905

EDR ID Number

Cons	sent/Fina	al O	rder	Sequence	Number:Not	reported

Consent/Final Order Respondent Name: Not reported Consent/Final Order Lead Agency: Not reported

Enforcement Type: Not reported

Enforcement Responsible Person: Not reported Enforcement Responsible Sub-Organization: Not reported

SEP Sequence Number: Not reported

SEP Expenditure Amount: Not reported SEP Scheduled Completion Date: Not reported SEP Actual Date: Not reported SEP Defaulted Date: Not reported SEP Type: Not reported SEP Type Description: Not reported Proposed Amount: Not reported Final Monetary Amount: Not reported Paid Amount: Not reported

Final Amount: Not reported

Agency Which Determined Violation:

Violation Short Description:

Date Violation was Determined:

Actual Return to Compliance Date:

Return to Compliance Qualifier:

Not reported

Not reported

Not reported

Violation Responsible Agency:
Scheduled Compliance Date:
Not reported
Enforcement Identifier:
Not reported
Date of Enforcement Action:
Not reported
Enforcement Responsible Agency:
Not reported

Enforcement Docket Number:

Enforcement Attorney:

Corrective Action Component:

Appeal Initiated Date:

Appeal Resolution Date:

Disposition Status Date:

Not reported

Not reported

Not reported

Not reported

Not reported

Disposition Status:

Disposition Status Description:

Not reported

Not reported

Consent/Final Order Sequence Number:Not reported

Consent/Final Order Respondent Name: Not reported Consent/Final Order Lead Agency: Not reported

Enforcement Type: Not reported

Enforcement Responsible Person: Not reported Enforcement Responsible Sub-Organization: Not reported

SEP Sequence Number: Not reported

SEP Expenditure Amount: Not reported SEP Scheduled Completion Date: Not reported SEP Actual Date: Not reported SEP Defaulted Date: Not reported SEP Type: Not reported SEP Type Description: Not reported Proposed Amount: Not reported Final Monetary Amount: Not reported Paid Amount: Not reported Final Count: Not reported Final Amount: Not reported

Distance Elevation Site

ion Site Database(s) EPA ID Number

CONTINENTAL CAN CORP (Continued)

1000412905

EDR ID Number

Evaluation Action Summary:

Evaluation Date: 1988-01-05 00:00:00.0

Evaluation Responsible Agency: State Found Violation: No

Evaluation Type Description: FINANCIAL RECORD REVIEW

Evaluation Responsible Person Identifier: R9

Evaluation Responsible Sub-Organization:

Actual Return to Compliance Date:

Scheduled Compliance Date:

Date of Request:

Date Response Received:

Request Agency:

Former Citation:

Not reported

Not reported

Not reported

Not reported

Evaluation Date: 1987-03-25 00:00:00.0

Evaluation Responsible Agency: State Found Violation: Yes

Evaluation Type Description: COMPLIANCE EVALUATION INSPECTION ON-SITE

Evaluation Responsible Person Identifier: R9

Evaluation Responsible Sub-Organization: Not reported

Actual Return to Compliance Date: 1989-01-30 00:00:00.0 Scheduled Compliance Date: 1987-08-13 00:00:00.0

Date of Request:

Date Response Received:

Request Agency:

Former Citation:

Not reported

Not reported

Not reported

Not reported

Evaluation Date: 1992-07-14 00:00:00.0

Evaluation Responsible Agency: State Found Violation: No

Evaluation Type Description: COMPLIANCE EVALUATION INSPECTION ON-SITE

Evaluation Responsible Person Identifier: R9

Evaluation Responsible Sub-Organization:

Actual Return to Compliance Date:

Scheduled Compliance Date:

Date of Request:

Date Response Received:

Request Agency:

Former Citation:

Not reported

Not reported

Not reported

Not reported

Evaluation Date: 1989-01-30 00:00:00.0

Evaluation Responsible Agency: State Found Violation: No

Evaluation Type Description: COMPLIANCE EVALUATION INSPECTION ON-SITE

Evaluation Responsible Person Identifier: R9

Evaluation Responsible Sub-Organization:

Actual Return to Compliance Date:

Scheduled Compliance Date:

Date of Request:

Date Response Received:

Request Agency:

Former Citation:

Not reported

Not reported

Not reported

Not reported

Not reported

Evaluation Date: 1992-07-29 00:00:00.0

Evaluation Responsible Agency: State Found Violation: No

Evaluation Type Description: FINANCIAL RECORD REVIEW

Direction Distance

Elevation Site Database(s) EPA ID Number

CONTINENTAL CAN CORP (Continued)

1000412905

EDR ID Number

Evaluation Responsible Person Identifier: R9

Evaluation Responsible Sub-Organization:

Actual Return to Compliance Date:

Scheduled Compliance Date:

Date of Request:

Date Response Received:

Request Agency:

Former Citation:

Not reported

LUST REG 2:

Region: 2

Facility Id: Not reported

Facility Status: Pollution Characterization

Case Number: 07S1E05E02f
How Discovered: Not reported
Leak Cause: Not reported
Leak Source: Not reported
Date Leak Confirmed: Not reported
Oversight Program: LUST

Prelim. Site Assesment Wokplan Submitted: Not reported Preliminary Site Assesment Began: 11/6/1986
Pollution Characterization Began: 9/25/1990
Pollution Remediation Plan Submitted: Not reported Date Remediation Action Underway: Not reported Date Post Remedial Action Monitoring Began: Not reported

HIST LUST SANTA CLARA:

Name:Continental CanAddress:357 E Taylor StCity:San JoseRegion:SANTA CLARA

Region Code: 2

SCVWD ID: 07S1E05E02 Oversite Agency: SCCDEH

Date Listed: 1992-10-15 00:00:00
Closed Date: Not reported

HIST UST:

Name: CONTINENTAL CAN COMPANY
Address: 357 EAST TAYLOR STREET
City,State,Zip: SAN JOSE, CA 95112

File Number: 0002D1D1

URL: http://geotracker.waterboards.ca.gov/ustpdfs/pdf/0002D1D1.pdf

Region: STATE
Facility ID: 00000021759
Facility Type: Other

Direction Distance

Elevation Site Database(s) EPA ID Number

CONTINENTAL CAN CORP (Continued)

1000412905

EDR ID Number

Other Type: CAN MANUFACTURE

Contact Name: M.A. OSTROFSKY (PLT. MGR)

Telephone: 4082802800

Owner Name: CONTINENTAL CAN COMPANY
Owner Address: 357 EAST TAYLOR STREET
Owner City,St,Zip: SAN JOSE, CA 95112

Total Tanks: 0004

Tank Num: 001 Container Num: 300

Year Installed:

Tank Capacity:

Tank Used for:

Type of Fuel:

Container Construction Thickness:

Leak Detection:

Not reported

REGULAR

Not reported

Stock Inventor

002 Tank Num: Container Num: 200 1953 Year Installed: Tank Capacity: 00004000 **PRODUCT** Tank Used for: Type of Fuel: Not reported Container Construction Thickness: Not reported Leak Detection: Stock Inventor

Tank Num: 003 Container Num: 400

Year Installed:

Tank Capacity:

Tank Used for:

Type of Fuel:

Container Construction Thickness:

Leak Detection:

Not reported

REGULAR

Not reported

Stock Inventor

004 Tank Num: Container Num: 100 Year Installed: 1953 00007000 Tank Capacity: **PRODUCT** Tank Used for: Type of Fuel: Not reported Container Construction Thickness: Not reported Leak Detection: Stock Inventor

Click here for Geo Tracker PDF:

HIST CORTESE:

edr_fname: CONTINENTAL CAN CORP

edr_fadd1: 357 TAYLOR City,State,Zip: SAN JOSE, CA 95112

Region: CORTESE
Facility County Code: 43
Reg By: LTNKA
Reg Id: 43-0410

HWP:

MAP FINDINGS Map ID

Direction Distance

EDR ID Number Elevation Site Database(s) **EPA ID Number**

CONTINENTAL CAN CORP (Continued)

1000412905

Name: CONTINENTAL CAN CO USA PLT. #12

357 E TAYLOR ST Address: City,State,Zip: SAN JOSE, CA 951120000

EPA Id: CAT000624643 Cleanup Status: PROTECTIVE FILER

Latitude: 37.35324 Longitude: -121.8923

Facility Type: Historical - Non-Operating

Facility Size: Not reported Team: Not reported Not reported Supervisor: Site Code: Not reported

Assembly District: 27 Senate District: 10

Public Information Officer: Not reported Public Information Officer: Not reported

Activities:

EPA Id: CAT000624643

Facility Type: Historical - Non-Operating

CONTAIN1 Unit Names:

Protective Filer Status - PROTECTIVE FILER (RECEIVED) **Event Description:**

Actual Date: 04/04/1983

EPA Id: CAT000624643

Historical - Non-Operating Facility Type:

Unit Names: CONTAIN1

Event Description: Protective Filer Status - PROTECTIVE FILER (APPROVED)

Actual Date: 03/08/1989

CONTINENTAL CAN CO USA PLT. #12 AO207

NNE 357 E TAYLOR ST 1/2-1 SAN JOSE, CA 95112

5065 ft. Site 2 of 2 in cluster AO

Relative:

0.959 mi.

Lower **ENVIROSTOR:**

CONTINENTAL CAN CO USA PLT. #12 Name: Actual:

357 E TAYLOR ST Address: 69 ft.

> City, State, Zip: SAN JOSE, CA 951120000

Facility ID: 80001805

Status: Inactive - Needs Evaluation

Status Date: 06/22/2009 Site Code: Not reported Site Type: Corrective Action Site Type Detailed: Corrective Action

Acres: NPL: NO

Regulatory Agencies: NONE SPECIFIED NONE SPECIFIED Lead Agency: Program Manager: Not reported Mark Piros Supervisor: Division Branch: Cleanup Berkeley

Assembly: 27 Senate: 10

Special Program: Not reported **ENVIROSTOR \$103655146**

LUST

CERS HAZ WASTE

CUPA Listings

HAZMAT CERS N/A

Direction Distance

Elevation Site Database(s) EPA ID Number

CONTINENTAL CAN CO USA PLT. #12 (Continued)

S103655146

EDR ID Number

Restricted Use: NO

NONE SPECIFIED Site Mgmt Req: Funding: Not reported Latitude: 37.35324 Longitude: -121.8923 APN: 249-07-006 NONE SPECIFIED Past Use: Potential COC: NONE SPECIFIED Confirmed COC: NONE SPECIFIED Potential Description: NONE SPECIFIED Alias Name: 249-07-006 Alias Type: APN

Alias Name: CAT000624643

Alias Type: EPA Identification Number

Alias Name: 80001805

Alias Type: Envirostor ID Number

Completed Info:

Completed Area Name: PROJECT WIDE Completed Sub Area Name: Not reported

Completed Document Type: Preliminary Assessment Report

Completed Date: 07/31/1991 Comments: Not reported

Completed Area Name: PROJECT WIDE Completed Sub Area Name: Not reported

Completed Document Type: Preliminary Assessment Report

Completed Date: 12/17/2003

Comments: Groundwater contamination being addressed by Santa Clara Water

District.

Future Area Name: Not reported Future Sub Area Name: Not reported Future Document Type: Not reported Not reported Future Due Date: Not reported Schedule Area Name: Schedule Sub Area Name: Not reported Schedule Document Type: Not reported Schedule Due Date: Not reported Schedule Revised Date: Not reported

LUST SANTA CLARA:

Name: CONTINENTAL CAN
Address: 357 E TAYLOR ST
City,State,Zip: SAN JOSE, CA
Region: SANTA CLARA
SCVWD ID: 07S1E05E02F
Date Closed: Not reported
EDR Link ID: 07S1E05E02F

CERS HAZ WASTE:

Name: GORDON BIERSCH BREWING CO

Address: 357 E TAYLOR ST City,State,Zip: SAN JOSE, CA 95112

Site ID: 120254 CERS ID: 10352215

CERS Description: Hazardous Waste Generator

Direction Distance

Elevation Site Database(s) EPA ID Number

CONTINENTAL CAN CO USA PLT. #12 (Continued)

S103655146

EDR ID Number

CUPA SANTA CLARA:

Name: GORDON BIERSCH BREWING CO

Address: 357 E TAYLOR ST
City,State,Zip: SAN JOSE, CA 95112
Region: SANTA CLARA

PE#: 2205

Program Description: GENERATES 100 KG YR TO <5 TONS/YR

 Latitude:
 37.352769

 Longitude:
 -121.892706

 Record ID:
 PR0375338

 Facility ID:
 FA0256891

Name: GORDON BIERSCH BREWING CO

Address: 357 E TAYLOR ST
City,State,Zip: SAN JOSE, CA 95112
Region: SANTA CLARA
PE#: Not reported

Program Description: HMBP FACILITY, 16-21 CHEMICALS

 Latitude:
 37.352769

 Longitude:
 -121.892706

 Record ID:
 PR0396951

 Facility ID:
 FA0256891

SAN JOSE HAZMAT:

Name: GORDON BIERSCH BREWING CO

Address: 357 E TAYLOR ST City,State,Zip: SAN JOSE, CA 95112

Region: SAN JOSE File Num: 406597

Class: Misc. Complex firms and labs

CERS:

Name: GORDON BIERSCH BREWING CO

Address: 357 E TAYLOR ST City,State,Zip: SAN JOSE, CA 95112

Site ID: 120254 CERS ID: 10352215

CERS Description: Chemical Storage Facilities

Violations:

Site ID: 120254

Site Name: GORDON BIERSCH BREWING CO

Violation Date: 5/4/2017

Citation: HSC 6.95 25508.1(a)-(f) - California Health and Safety Code, Chapter

6.95, Section(s) 25508.1(a)-(f)

Violation Description: Failure to electronically update business plan within 30 days of any

one of the following events: A 100 percent or more increase in the quantity of a previously disclosed material. Any handling of a previously undisclosed hazardous materials at or above reportable quantities. A change of business address, business ownership, or business name. A substantial change in the handler's operations that

requires modification to any portion of the business plan.

Violation Notes: - Lerasept SR: 165 gallons observed - 55 gallons of Lerades CSR is

reported in the Hazardous Materials Inventory, but 115 gallons was observed. - 304 cubic feet of Nitrogen is reported, but 1340 cubic feet was observed. - 55 gallons of bleach is reported, but 288 gallons

Distance Elevation Site

on Site Database(s) EPA ID Number

CONTINENTAL CAN CO USA PLT. #12 (Continued)

S103655146

EDR ID Number

was observed.

Violation Division: Santa Clara County Environmental Health

Violation Program: HMRRP Violation Source: CERS

Site ID: 120254

Site Name: GORDON BIERSCH BREWING CO

Violation Date: 1/2/2017

Citation: 2014-0057-DWQ - Industrial General Permit

Violation Description: SW - Deficient Report

Violation Notes: Failed to submit Level 1 ERA Report by 1/1/17 deadline

Violation Division: Water Boards
Violation Program: INDSTW
Violation Source: SMARTS

Site ID: 120254

Site Name: GORDON BIERSCH BREWING CO

Violation Date: 5/4/2017

Citation: 22 CCR 15 66265.52 - California Code of Regulations, Title 22, Chapter

15, Section(s) 66265.52

Violation Description: Failure to include one or more elements in the Contingency Plan

including but not limited to the following: description of actions personnel will take in response to a release or emergency, arrangements with local authorities, list of emergency coordinators including name, addresses & phone numbers, list of emergency equipment and their physical description, location and capabilities,- evacuation plan, and OES phone number. (If the owner or operator has already prepared a Spill Prevention, Control, and Countermeasures (SPCC) Plan or some other emergency or contingency plan, the owner or operator need only amend that plan to incorporate hazardous waste management

provisions.)

Violation Notes: The facilityG s Contingency Plan does not contain the required

information: - The names, addresses, and phone numbers (office and home) of all persons qualified to act as emergency coordinator. Note: Where more than one person is listed, one shall be named as primary emergency coordinator and others shall be listed in the order in which they will assume responsibility as alternates. - All of the emergency equipment at the facility (such as fire extinguishing systems, spill control equipment, communications and alarm systems (internal and external), and decontamination equipment). Furthermore, the plan does not include a physical description of each item on the list, and a

brief outline of its capabilities.

Violation Division: Santa Clara County Environmental Health

Violation Program: HW
Violation Source: CERS

Site ID: 120254

Site Name: GORDON BIERSCH BREWING CO

Violation Date: 5/4/2017

Citation: 22 CCR 12 66262.11 - California Code of Regulations, Title 22, Chapter

12, Section(s) 66262.11

Violation Description: Failure to determine if wastes generated are hazardous waste by using

generator knowledge or applying testing method.

Violation Notes: 1) Chemical Room: A white-ish, opaque liquid with a small amount of

foam was observed in the 5 gallon open bucket container located underneath the 50% sodium hydroxide and 36% sulfuric acid fill ports that is used as a spill bucket during deliveries. Mr. Chavez stated

Distance Elevation Site

on Site Database(s) EPA ID Number

CONTINENTAL CAN CO USA PLT. #12 (Continued)

S103655146

EDR ID Number

that the liquid in the container cannot be used and is a waste. NOTE: While Mr. Chavez stated that the same spill bucket is not used for both the sulfuric acid and sodium hydroxide fill ports, no other spill bucket was observed in the room. Ensure that incompatible hazardous wastes (sulfuric acid and sodium hydroxide) are not commingled in the same container. Determine if the liquid is a hazardous waste, as instructed below. 2) Room near Cooling Tower: The lid of a 5 gallon container labeled as G Scale SolveG descaler was observed to be broken and a brown, pungent smelling liquid was observed to be spilling out of the container and onto the floor. Determine if the contents of the

container is a waste or is [Truncated]

Violation Division: Santa Clara County Environmental Health

Violation Program: HW
Violation Source: CERS

Site ID: 120254

Site Name: GORDON BIERSCH BREWING CO

Violation Date: 5/4/2017

Citation: 40 CFR 1 265.33 - U.S. Code of Federal Regulations, Title 40, Chapter

1, Section(s) 265.33

Violation Description: Failure to test and maintain as necessary all facility communications

or alarm systems, fire protection equipment, spill control equipment, and decontamination equipment to assure its proper operation in time

of emergency.

Violation Notes: Chemical Storage Room: Observed one emergency eye wash bottle marked

with an expired expiration date (02/2017).

Violation Division: Santa Clara County Environmental Health

Violation Program: HW
Violation Source: CERS

Site ID: 120254

Site Name: GORDON BIERSCH BREWING CO

Violation Date: 5/4/2017

Citation: HSC 6.5 25201 - California Health and Safety Code, Chapter 6.5,

Section(s) 25201

Violation Description: Failure to obtain a permit or grant of interim status after generator

has accumulated hazardous waste on-site for longer than 90 days.

Violation Notes: Used oil generated from facility-wide equipment maintenance is

consolidated into 5 gallon containers in the used oil accumulation area on the second floor and is taken to a household hazardous waste (HHW) drop-off location to be discarded. Mr. Chavez stated that pumps and equipment require oil changes approximately once per year and equipment and pumps observed during inspection were labeled with the most recent G serviceG dateG and next service due date. The five gallon bucket currently used to accumulate used oil was observed to be marked with an initial accumulation date of 2/11/2017, but per the augerG s label, the used oil consolidated into the container during inspection (see corrected container marking violation below) was generated on approximately 1/26/2017. Furthermore, HHW receipts reviewed during inspection only identified used oil being disposed of on 3/29/2017 and 4/2/2015 during the past three years. Hazardous waste

cannot accumulate on-site for longer than [Truncated]

Violation Division: Santa Clara County Environmental Health

Violation Program: HW
Violation Source: CERS

Site ID: 120254

Distance Elevation

EDR ID Number tion Site Database(s) EPA ID Number

CONTINENTAL CAN CO USA PLT. #12 (Continued)

S103655146

Site Name: GORDON BIERSCH BREWING CO

Violation Date: 5/4/2017

Citation: 22 CCR 12 66262.12 - California Code of Regulations, Title 22, Chapter

12, Section(s) 66262.12

Violation Description: Failure to obtain an Identification Number prior to treating, storing,

disposing of, transporting or offering for transportation any

hazardous waste.

Violation Notes: The facility routinely generates hazardous waste and has CA EPA ID

Number CAL000335296, but the ID Number has been inactive since 6/30/2014. Furthermore, the facility has repeatedly obtained temporary EPA ID Numbers to dispose of hazardous waste at household hazardous

waste collection facilities (see comments section below). All generators who routinely generate hazardous waste must obtain a permanent EPA ID Number and the EPA ID Number must remain active pursuant to HSC 25205.16(c). Temporary EPA ID Numbers are not for use by generators who routinely generate hazardous waste. A copy of DTSC

FORM 1358 will be provided with this inspection report.

Violation Division: Santa Clara County Environmental Health

Violation Program: HW
Violation Source: CERS

Site ID: 120254

Site Name: GORDON BIERSCH BREWING CO

Violation Date: 5/4/2017

Citation: HSC 6.5 25201(a) - California Health and Safety Code, Chapter 6.5,

Section(s) 25201(a)

Violation Description: Failure to dispose of hazardous waste at a facility which has a permit

from DTSC or disposing of hazardous waste at any point which is not

authorized according to this chapter.

Violation Notes: 1) The pH chart recorder for the two wastewater neutralization tanks

and sampling point prior to POTW discharge were reviewed for the time period between 11/29/2016 G 4/11/2017. At least five occurrences of the sample pointG s pH being at or greater than 12.5 (e.g. 12.9, 12.5-12.7, 12.8) and the pH of the second neutralization tank being greater than 12.5 were observed on the chart recorders for the time period between 3/5/2017-4/11/2017. Three of the corrosive discharges continued for a prolonged period of time, while the others were short spikes. The sample pointG s pH was also recorded as 12.6 for least one

time period between 2/3/2017-3/5/2017 and once between

11/29/2016-1/4/2017. 2) HMCD was notified by San Jose-Santa Clara Regional Wastewater that a sample of the facilityG s discharged corrosive wastewater on 12/30/2015 had a pH of 1.8. Upon inquiry as to what caused the illegal discharge of pH 1.8 corrosive wastewater on

12/30/2015, Mr. Chavez said that there was a [Truncated]

Violation Division: Santa Clara County Environmental Health

Violation Program: HW
Violation Source: CERS

Site ID: 120254

Site Name: GORDON BIERSCH BREWING CO

Violation Date: 5/10/2017

Citation: HSC 6.95 25508(a)(1) - California Health and Safety Code, Chapter

6.95, Section(s) 25508(a)(1)

Violation Description: Failure to complete and electronically submit a site map with all

required content.

Violation Notes: The site map does not include adjacent streets, locations of storm and

sewer drains, and the location of emergency response equipment.

Direction Distance

Elevation Site Database(s) EPA ID Number

CONTINENTAL CAN CO USA PLT. #12 (Continued)

S103655146

EDR ID Number

Violation Division: Santa Clara County Environmental Health

Violation Program: HMRRP Violation Source: CERS

Site ID: 120254

Site Name: GORDON BIERSCH BREWING CO

Violation Date: 5/4/2017

Citation: 22 CCR 15 66265.16 - California Code of Regulations, Title 22, Chapter

15, Section(s) 66265.16

Violation Description: Failure to provide employees with hazardous waste training within the

first six months after the date of their employment or assignment to a facility, or to a new position at a facility and annually thereafter. Training records on current personnel shall be kept until closure of the facility and for former employees the record shall be kept for at least three years from the date the employee last worked at the

facility.

Violation Notes: Employee hazardous waste training records are maintained, but do not

contain all of the required information identified below.

Violation Division: Santa Clara County Environmental Health

Violation Program: HW
Violation Source: CERS

Site ID: 120254

Site Name: GORDON BIERSCH BREWING CO

Violation Date: 5/4/2017

Citation: 40 CFR 1 265.31 - U.S. Code of Federal Regulations, Title 40, Chapter

1, Section(s) 265.31

Violation Description: Failure to maintain and operate the facility to minimize the

possibility of a fire, explosion, or any unplanned sudden or

non-sudden release of hazardous waste or hazardous waste constituents to air, soil, or surface water which could threaten human health or

the environment.

Violation Notes: Used oil was observed to be leaking and accumulating on the floor near

the mixing tank. Some of the spill was observed to still be in liquid form, while dried used oil residue was observed in other places on the floor. Furthermore, the drains in the floor are automatically directed to the on-site elementary neutralization unit (before POTW discharge), which is not equipped to separate and capture used oil from the other aqueous waste streams. Ensure that any spilled used oil is immediately

collected and managed as hazardous waste.

Violation Division: Santa Clara County Environmental Health

Violation Program: HW
Violation Source: CERS

Site ID: 120254

Site Name: GORDON BIERSCH BREWING CO

Violation Date: 2/14/2014

Citation: HSC 6.95 25503.6 - California Health and Safety Code, Chapter 6.95,

Section(s) 25503.6

Violation Description: Failure to notify property owner in writing that the business is

subject to the business plan program and has complied with its

provisions.

Violation Notes: Returned to compliance on 03/06/2014.
Violation Division: Santa Clara County Environmental Health

Violation Program: HMRRP Violation Source: CERS

Direction Distance

Elevation Site Database(s) EPA ID Number

CONTINENTAL CAN CO USA PLT. #12 (Continued)

S103655146

EDR ID Number

Site ID: 120254

Site Name: GORDON BIERSCH BREWING CO

Violation Date: 5/4/2017

Citation: 22 CCR 12 66262.34(f) - California Code of Regulations, Title 22,

Chapter 12, Section(s) 66262.34(f)

Violation Description: Failure to properly label hazardous waste accumulation containers and

portable tanks with the following requirements: "Hazardous Waste", name and address of the generator, physical and chemical

characteristics of the Hazardous Waste, and starting accumulation

date.

Violation Notes: Laboratory Area: One 500 mL beaker used to accumulate waste iso-octane

in the fume hood area prior to the wasteG s consolidation in the hazardous waste container in the flammable cabinet is labeled only as G organic wasteG with no other required information outlined below. Note that G Empty DailyG can be used for an initial accumulation date if the beakerG s contents are transferred to the consolidation container daily. Otherwise, a date (month/day/year) must be used. Mixing Tank Area: Observed one 3 gallon, un-labeled container of used

oil.

Violation Division: Santa Clara County Environmental Health

Violation Program: HW
Violation Source: CERS

Site ID: 120254

Site Name: GORDON BIERSCH BREWING CO

Violation Date: 5/4/2017

Citation: HSC 6.95 25508(a)(1) - California Health and Safety Code, Chapter

6.95, Section(s) 25508(a)(1)

Violation Description: Failure to complete and electronically submit hazardous material

inventory information for all reportable hazardous materials on site

at or above reportable quantities.

Violation Notes: The following hazardous materials/wastes were observed in HMBP

reportable quantities, but not included in the HMBP: - Diatomaceous Earth: Approximately 6,000 pounds. - Lerapur 3800XP: 60 gallons - The two wastewater settling tanks, two elementary neutralization tanks , and one reclaim tank used to accumulate and treat wastewater - The propylene glycol tank and propylene glycol in the fermentation tank cooling system - Sodium Hydroxide G Caustic TankG for CIP activities - Sulfuric Acid G Acid TankG for CIP activities - Battery Electrolyte (e.g. forklift batteries) The following hazardous materials are incorrectly reported: - Carbon dioxide compressed gas incorrectly reported in pounds, rather than cubic feet - Lerasept Special CC is

incorrectly reported in pounds, rather than gallons

Violation Division: Santa Clara County Environmental Health

Violation Program: HMRRP
Violation Source: CERS

Site ID: 120254

Site Name: GORDON BIERSCH BREWING CO

Violation Date: 5/4/2017

Citation: HSC 6.5 Multiple - California Health and Safety Code, Chapter 6.5,

Section(s) Multiple

Violation Description: Hazardous Waste Generator Program - Abandonment/Illegal

Disposal/Unauthorized Treatment - General

Violation Notes: 1) The facility is a brewery who is in SIC Code Major Group 20 (SIC

Code 2082) and is exempted from obtaining a hazardous waste treatment

permit for the elementary neutralization of their 2.8%-5% sodium

Distance Elevation Site

EPA ID Number Database(s)

CONTINENTAL CAN CO USA PLT. #12 (Continued)

S103655146

EDR ID Number

hydroxide wastes and 1.4%-5% sulfuric acid wastes generated from CIP activities pursuant to HSC 25201.13(c). However, the facility also directs any corrosive wastes, including wastes which meet hazardous waste corrosivity criteria, generated from leaking pipes, equipment malfunctions, and spills to the neutralization units via the drains located throughout the facility. At the time of inspection, a pipe associated with the G caustic tankG holding 5% sodium hydroxide used for CIP activities was leaking and mixing with the water condensate on

the floor underneath and in front of the tank. The resultant

caustic-water condensate mixture was pH stripped and determined to have a pH = 11, which is consistent with the spilled caustic solution

having a pH > 12.5. Mr. Chavez and [Truncated]

Violation Division: Santa Clara County Environmental Health

Violation Program: Violation Source: **CERS**

Evaluation:

Eval General Type: Compliance Evaluation Inspection

Eval Date: 05-10-2017 Violations Found: Yes

Eval Type: Routine done by local agency

Eval Notes: The following minor violations were observed during inspection: 1)

G020C: Marking of Hazardous Waste: Auger Area: A small quantity of used oil accumulating in an un-labeled 5 gallon, red bucket was observed. The used oil was transferred into the properly labeled hazardous waste container in the used oil consolidation area during inspection, 2) G023C: Open Container: Auger Area: Used oil accumulating in an un-labeled 5 gallon, red bucket was observed, but

transferred into the properly labeled hazardous waste container in the used oil consolidation area during inspection. NOTES TO FACILITY: 1) Ensure hazardous waste container transfer and storage areas are

inspected at least weekly, looking for container leaks and

deterioration. [CCR 66265.174]. 2) Ensure that a hazardous waste determination is conducted on any debris (filters, rags, disposable wipes, q-tips, rollers, etc.) heavily contaminated or saturated with maintenance chemicals, such as degreasers, [Truncated]

Santa Clara County Environmental Health

Eval Division:

Eval Program: HW **Eval Source: CERS**

Eval General Type: Compliance Evaluation Inspection

Eval Date: 02-14-2014

Violations Found: No

Eval Type: Routine done by local agency

Eval Notes: Observed 1x5 gal of used oil with improper hazardous properties.

Facility has changed it from "combustible" to "toxic".

Eval Division: Santa Clara County Environmental Health

Eval Program: HW Eval Source: **CERS**

Eval General Type: Compliance Evaluation Inspection

Eval Date: 02-14-2014 Violations Found: Yes

Routine done by local agency Eval Type:

Eval Notes: Routine inspection performed. Visual walk-through portion confirmed 13

reportable materials and permit will be reduced from BP05 (16-21) to BP04 (10-15). HMBP submitted on CERS 12-16-13 was reviewed prior to

Direction Distance

Elevation Site Database(s) EPA ID Number

CONTINENTAL CAN CO USA PLT. #12 (Continued)

S103655146

EDR ID Number

inspection and found consistent with visual inspection. Some reportable materials were only listed by their product name. Next inventory submission you must specify actual hazardous constituents

instead of a generic product name.

Santa Clara County Environmental Health

Eval Program: HMRRP Eval Source: CERS

Eval Division:

Eval General Type: Compliance Evaluation Inspection

Eval Date: 05-10-2017 Violations Found: Yes

Eval Type: Routine done by local agency

Eval Notes: NOTES TO FACILITY: Employees are provided with HMBP training and the

training is documented for 2017. However, the facilityG s

environmental compliance contact stated that employees were formerly provided with annual refresher training, but refresher training has

recently been conducted less frequently than annually. ENSURE THAT ALL EMPLOYEES ARE PROVIDED WITH INITIAL AND ANNUAL REFRESHER HMBP TRAINING, THE TRAINING IS DOCUMENTED, AND THE TRAINING RECORDS ARE READILY AVAILABLE FOR REVIEW FOR THREE YEARS [HSC 25505(a)(4)].

On-site to conduct a routine hazardous materials business plan (HMBP) inspection. The following hazardous materials/wastes were observed in quantities at or above HMBP-reportable thresholds: 1) Lerasapt SR: 165 gallons total 2) Carbon Dioxide compressed gas: 1384 cubic (cuft) total 3) CBL Ultra: 85 gallons total 4) Leracid KMS-10: 610 gallons total 5) Lerasept Special CC: 110 gallons total 6) Lerapur 283: 490

gallons total 7) Lerapur 3800XP: 60 [Truncated] Santa Clara County Environmental Health

Eval Program: HMRRP Eval Source: CERS

Eval General Type: Other/Unknown
Eval Date: 06-16-2017
Violations Found: No

Eval Type: Construction Storm Water Compliance Evaluation

Eval Notes: Billing Invoice UNPAID. Business operational. Schedule full inspection

in FY2017-18. May qualify for NEC permit.

Eval Division: Water Boards
Eval Program: INDSTW
Eval Source: SMARTS

Enforcement Action:

Eval Division:

Site ID: 120254

Site Name: GORDON BIERSCH BREWING CO

 Site Address:
 357 E TAYLOR ST

 Site City:
 SAN JOSE

 Site Zip:
 95112

 Enf Action Date:
 02-14-2014

Enf Action Type: Notice of Violation (Unified Program)

Enf Action Description: Notice of Violation Issued by the Inspector at the Time of Inspection

Enf Action Notes: Not reported

Enf Action Division: Santa Clara County Environmental Health

Enf Action Program: HMRRP
Enf Action Source: CERS

Site ID: 120254

Site Name: GORDON BIERSCH BREWING CO

MAP FINDINGS Map ID

Direction Distance

EDR ID Number Elevation Site Database(s) **EPA ID Number**

CONTINENTAL CAN CO USA PLT. #12 (Continued)

S103655146

357 E TAYLOR ST Site Address: SAN JOSE Site City: Site Zip: 95112 Enf Action Date: 02-28-2017 Enf Action Type: Notice of Violation Enf Action Description: Notice of Violation

Enf Action Notes: Notification of failure to submit Level 1 ERA Report, and requirement

to submit by 4/29/2017.

Enf Action Division: Water Boards Enf Action Program: **INDSTW** Enf Action Source: **SMARTS**

Coordinates:

Site ID: 120254

Facility Name: GORDON BIERSCH BREWING CO

Env Int Type Code: **HWG** Program ID: 10352215 Coord Name: Not reported

Ref Point Type Desc: Center of a facility or station.

Latitude: 37.354140 Longitude: -121.892860

Affiliation:

Affiliation Type Desc: **Environmental Contact**

Entity Name: Luis Chavez Entity Title: Not reported Affiliation Address: 357 E. Taylor Street

Affiliation City: San Jose Affiliation State: CA

Affiliation Country: Not reported Affiliation Zip: 95112 Affiliation Phone: Not reported

Affiliation Type Desc: Legal Owner

Entity Name: GORDON BIERSCH BREWING CO INC

Entity Title: Not reported 357 E TAYLOR ST Affiliation Address: Affiliation City: SAN JOSE

Affiliation State: CA

Affiliation Country:

United States Affiliation Zip: 95112

Affiliation Phone: (408) 278-1008

Affiliation Type Desc: Operator Entity Name: Dan Gordon **Entity Title:** Not reported Affiliation Address: Not reported Affiliation City: Not reported Affiliation State: Not reported Not reported Affiliation Country: Affiliation Zip: Not reported Affiliation Phone: (408) 792-1546

Affiliation Type Desc: Property Owner Entity Name: Exeter Brewerv LLC Entity Title: Not reported

MAP FINDINGS Map ID

Direction Distance

EDR ID Number Elevation Site Database(s) **EPA ID Number**

CONTINENTAL CAN CO USA PLT. #12 (Continued)

Affiliation Address: 10801 W. Charleston Blvd #600

Affiliation City: Las Vegas Affiliation State: NV Affiliation Country: **United States** Affiliation Zip: 89135

Affiliation Phone: (408) 297-0500

Affiliation Type Desc: **CUPA District**

Entity Name: Santa Clara County Environmental Health

Entity Title: Not reported

Affiliation Address: 1555 Berger Drive, Suite 300

Affiliation City: San Jose Affiliation State: CA Affiliation Country:

Not reported 95112-2716 Affiliation Zip: Affiliation Phone: (408) 918-3400

Document Preparer Affiliation Type Desc: Entity Name: Kelly McKenna Entity Title: Not reported Affiliation Address: Not reported Affiliation City: Not reported Affiliation State: Not reported Affiliation Country: Not reported Not reported Affiliation Zip: Affiliation Phone: Not reported

Affiliation Type Desc: Owner/Operator **Entity Name:** Dan Gordon Entity Title: Operator Affiliation Address: 357 E Taylor St Affiliation City: San Jose Affiliation State:

Affiliation Country: Not reported Affiliation Zip: 95112 Affiliation Phone: Not reported

Affiliation Type Desc: Parent Corporation

GORDON BIERSCH BREWING CO **Entity Name:**

Entity Title: Not reported Affiliation Address: Not reported Affiliation City: Not reported Affiliation State: Not reported Affiliation Country: Not reported Affiliation Zip: Not reported Affiliation Phone: Not reported

Affiliation Type Desc: Facility Mailing Address

Entity Name: Mailing Address **Entity Title:** Not reported Affiliation Address: 357 E TAYLOR ST

Affiliation City: SAN JOSE Affiliation State: CA Not reported Affiliation Country:

Affiliation Zip: 95112 Affiliation Phone: Not reported S103655146

Distance

Elevation Site Database(s) EPA ID Number

CONTINENTAL CAN CO USA PLT. #12 (Continued)

S103655146

EDR ID Number

Identification Signer Affiliation Type Desc: **Entity Name:** Robert Roffey Entity Title: Sr. Director Affiliation Address: Not reported Affiliation City: Not reported Not reported Affiliation State: Not reported Affiliation Country: Affiliation Zip: Not reported Affiliation Phone: Not reported

Name: GORDON BIERSCH BREWING CO

Address: 357 E TAYLOR ST City,State,Zip: SAN JOSE, CA 95112

 Site ID:
 120254

 CERS ID:
 828988

CERS Description: Industrial Facility Storm Water

Violations:

Site ID: 120254

Site Name: GORDON BIERSCH BREWING CO

Violation Date: 5/4/2017

Citation: HSC 6.95 25508.1(a)-(f) - California Health and Safety Code, Chapter

6.95, Section(s) 25508.1(a)-(f)

Violation Description: Failure to electronically update business plan within 30 days of any

one of the following events: A 100 percent or more increase in the quantity of a previously disclosed material. Any handling of a previously undisclosed hazardous materials at or above reportable quantities. A change of business address, business ownership, or business name. A substantial change in the handler's operations that

requires modification to any portion of the business plan.

Violation Notes: - Lerasept SR: 165 gallons observed - 55 gallons of Lerades CSR is

reported in the Hazardous Materials Inventory, but 115 gallons was observed. - 304 cubic feet of Nitrogen is reported, but 1340 cubic feet was observed. - 55 gallons of bleach is reported, but 288 gallons

was observed.

Violation Division: Santa Clara County Environmental Health

Violation Program: HMRRP
Violation Source: CERS

Site ID: 120254

Site Name: GORDON BIERSCH BREWING CO

Violation Date: 1/2/2017

Citation: 2014-0057-DWQ - Industrial General Permit

Violation Description: SW - Deficient Report

Violation Notes: Failed to submit Level 1 ERA Report by 1/1/17 deadline

Violation Division: Water Boards
Violation Program: INDSTW
Violation Source: SMARTS

Site ID: 120254

Site Name: GORDON BIERSCH BREWING CO

Violation Date: 5/4/2017

Citation: 22 CCR 15 66265.52 - California Code of Regulations, Title 22, Chapter

15, Section(s) 66265.52

Violation Description: Failure to include one or more elements in the Contingency Plan

including but not limited to the following: description of actions personnel will take in response to a release or emergency,

Distance Elevation Site EDR ID Number

Database(s) EPA ID Number

CONTINENTAL CAN CO USA PLT. #12 (Continued)

S103655146

arrangements with local authorities, list of emergency coordinators including name, addresses & phone numbers, list of emergency equipment and their physical description, location and capabilities,- evacuation plan, and OES phone number. (If the owner or operator has already prepared a Spill Prevention, Control, and Countermeasures (SPCC) Plan or some other emergency or contingency plan, the owner or operator need only amend that plan to incorporate hazardous waste management provisions.)

Violation Notes: The facilit

The facilityG s Contingency Plan does not contain the required information: - The names, addresses, and phone numbers (office and home) of all persons qualified to act as emergency coordinator. Note: Where more than one person is listed, one shall be named as primary emergency coordinator and others shall be listed in the order in which they will assume responsibility as alternates. - All of the emergency equipment at the facility (such as fire extinguishing systems, spill control equipment, communications and alarm systems (internal and external), and decontamination equipment). Furthermore, the plan does not include a physical description of each item on the list, and a brief outline of its capabilities.

Santa Clara County Environmental Health

Violation Program: HW
Violation Source: CERS

Violation Division:

Site ID: 120254

Site Name: GORDON BIERSCH BREWING CO

Violation Date: 5/4/2017

Citation: 22 CCR 12 66262.11 - California Code of Regulations, Title 22, Chapter

12, Section(s) 66262.11

Violation Description: Failure to determine if wastes generated are hazardous waste by using

generator knowledge or applying testing method.

Violation Notes: 1) Chemical Room: A white-ish, opaque liquid with a small amount of

foam was observed in the 5 gallon open bucket container located underneath the 50% sodium hydroxide and 36% sulfuric acid fill ports that is used as a spill bucket during deliveries. Mr. Chavez stated that the liquid in the container cannot be used and is a waste. NOTE: While Mr. Chavez stated that the same spill bucket is not used for both the sulfuric acid and sodium hydroxide fill ports, no other spill bucket was observed in the room. Ensure that incompatible hazardous wastes (sulfuric acid and sodium hydroxide) are not commingled in the same container. Determine if the liquid is a hazardous waste, as instructed below. 2) Room near Cooling Tower: The lid of a 5 gallon container labeled as G Scale SolveG descaler was observed to be broken and a brown, pungent smelling liquid was observed to be spilling out of the container and onto the floor. Determine if the contents of the

container is a waste or is [Truncated]
Santa Clara County Environmental Health

Violation Division: Santa Clara County Environmental Health

Violation Program: HW
Violation Source: CERS

Site ID: 120254

Site Name: GORDON BIERSCH BREWING CO

Violation Date: 5/4/2017

Citation: 40 CFR 1 265.33 - U.S. Code of Federal Regulations, Title 40, Chapter

1, Section(s) 265.33

Violation Description: Failure to test and maintain as necessary all facility communications

or alarm systems, fire protection equipment, spill control equipment, and decontamination equipment to assure its proper operation in time

Distance

Elevation Site Database(s) EPA ID Number

CONTINENTAL CAN CO USA PLT. #12 (Continued)

S103655146

EDR ID Number

of emergency.

Violation Notes: Chemical Storage Room: Observed one emergency eye wash bottle marked

with an expired expiration date (02/2017).

Violation Division: Santa Clara County Environmental Health

Violation Program: HW
Violation Source: CERS

Site ID: 120254

Site Name: GORDON BIERSCH BREWING CO

Violation Date: 5/4/2017

Citation: HSC 6.5 25201 - California Health and Safety Code, Chapter 6.5,

Section(s) 25201

Violation Description: Failure to obtain a permit or grant of interim status after generator

has accumulated hazardous waste on-site for longer than 90 days.

Violation Notes: Used oil generated from facility-wide equipment maintenance is

consolidated into 5 gallon containers in the used oil accumulation area on the second floor and is taken to a household hazardous waste (HHW) drop-off location to be discarded. Mr. Chavez stated that pumps and equipment require oil changes approximately once per year and equipment and pumps observed during inspection were labeled with the most recent G serviceG dateG and next service due date. The five gallon bucket currently used to accumulate used oil was observed to be marked with an initial accumulation date of 2/11/2017, but per the augerG s label, the used oil consolidated into the container during inspection (see corrected container marking violation below) was generated on approximately 1/26/2017. Furthermore, HHW receipts reviewed during inspection only identified used oil being disposed of on 3/29/2017 and 4/2/2015 during the past three years. Hazardous waste

cannot accumulate on-site for longer than [Truncated]

Violation Division: Santa Clara County Environmental Health

Violation Program: HW
Violation Source: CERS

Site ID: 120254

Site Name: GORDON BIERSCH BREWING CO

Violation Date: 5/4/2017

Citation: 22 CCR 12 66262.12 - California Code of Regulations, Title 22, Chapter

12, Section(s) 66262.12

Violation Description: Failure to obtain an Identification Number prior to treating, storing,

disposing of, transporting or offering for transportation any

hazardous waste.

Violation Notes: The facility routinely generates hazardous waste and has CA EPA ID

Number CAL000335296, but the ID Number has been inactive since 6/30/2014. Furthermore, the facility has repeatedly obtained temporary EPA ID Numbers to dispose of hazardous waste at household hazardous

waste collection facilities (see comments section below). All generators who routinely generate hazardous waste must obtain a permanent EPA ID Number and the EPA ID Number must remain active pursuant to HSC 25205.16(c). Temporary EPA ID Numbers are not for use by generators who routinely generate hazardous waste. A copy of DTSC

FORM 1358 will be provided with this inspection report.

Violation Division: Santa Clara County Environmental Health Violation Program: HW

Violation Source: CERS
Site ID: 120254

Site Name: GORDON BIERSCH BREWING CO

Distance

EDR ID Number Elevation **EPA ID Number** Site Database(s)

CONTINENTAL CAN CO USA PLT. #12 (Continued)

S103655146

Violation Date: 5/4/2017

HSC 6.5 25201(a) - California Health and Safety Code, Chapter 6.5, Citation:

Section(s) 25201(a)

Violation Description: Failure to dispose of hazardous waste at a facility which has a permit

from DTSC or disposing of hazardous waste at any point which is not

authorized according to this chapter.

1) The pH chart recorder for the two wastewater neutralization tanks Violation Notes:

and sampling point prior to POTW discharge were reviewed for the time period between 11/29/2016 G 4/11/2017. At least five occurrences of the sample pointG s pH being at or greater than 12.5 (e.g. 12.9, 12.5-12.7, 12.8) and the pH of the second neutralization tank being greater than 12.5 were observed on the chart recorders for the time period between 3/5/2017-4/11/2017. Three of the corrosive discharges continued for a prolonged period of time, while the others were short spikes. The sample pointG s pH was also recorded as 12.6 for least one

time period between 2/3/2017-3/5/2017 and once between

11/29/2016-1/4/2017. 2) HMCD was notified by San Jose-Santa Clara Regional Wastewater that a sample of the facilityG s discharged corrosive wastewater on 12/30/2015 had a pH of 1.8. Upon inquiry as to what caused the illegal discharge of pH 1.8 corrosive wastewater on

12/30/2015, Mr. Chavez said that there was a [Truncated]

Violation Division: Santa Clara County Environmental Health

Violation Program: HW Violation Source: **CERS**

Site ID: 120254

Site Name: GORDON BIERSCH BREWING CO

Violation Date: 5/10/2017

Citation: HSC 6.95 25508(a)(1) - California Health and Safety Code, Chapter

6.95, Section(s) 25508(a)(1)

Violation Description: Failure to complete and electronically submit a site map with all

required content.

Violation Notes: The site map does not include adjacent streets, locations of storm and

sewer drains, and the location of emergency response equipment.

Violation Division: Santa Clara County Environmental Health

Violation Program: **HMRRP** Violation Source: **CERS**

Site ID: 120254

Site Name: GORDON BIERSCH BREWING CO

Violation Date: 5/4/2017

Citation: 22 CCR 15 66265.16 - California Code of Regulations, Title 22, Chapter

15, Section(s) 66265.16

Violation Description: Failure to provide employees with hazardous waste training within the

first six months after the date of their employment or assignment to a facility, or to a new position at a facility and annually thereafter. Training records on current personnel shall be kept until closure of the facility and for former employees the record shall be kept for at least three years from the date the employee last worked at the

Violation Notes: Employee hazardous waste training records are maintained, but do not

contain all of the required information identified below.

Violation Division: Santa Clara County Environmental Health

Violation Program: HW Violation Source: **CERS**

Site ID: 120254

Distance

Elevation Site Database(s) EPA ID Number

CONTINENTAL CAN CO USA PLT. #12 (Continued)

S103655146

EDR ID Number

Site Name: GORDON BIERSCH BREWING CO

Violation Date: 5/4/2017

Citation: 40 CFR 1 265.31 - U.S. Code of Federal Regulations, Title 40, Chapter

1, Section(s) 265.31

Violation Description: Failure to maintain and operate the facility to minimize the

possibility of a fire, explosion, or any unplanned sudden or

non-sudden release of hazardous waste or hazardous waste constituents

to air, soil, or surface water which could threaten human health or

the environment.

Violation Notes: Used oil was observed to be leaking and accumulating on the floor near

the mixing tank. Some of the spill was observed to still be in liquid form, while dried used oil residue was observed in other places on the floor. Furthermore, the drains in the floor are automatically directed to the on-site elementary neutralization unit (before POTW discharge), which is not equipped to separate and capture used oil from the other aqueous waste streams. Ensure that any spilled used oil is immediately

collected and managed as hazardous waste.

Violation Division: Santa Clara County Environmental Health

Violation Program: HW
Violation Source: CERS

Site ID: 120254

Site Name: GORDON BIERSCH BREWING CO

Violation Date: 2/14/2014

Citation: HSC 6.95 25503.6 - California Health and Safety Code, Chapter 6.95,

Section(s) 25503.6

Violation Description: Failure to notify property owner in writing that the business is

subject to the business plan program and has complied with its

provisions

Violation Notes: Returned to compliance on 03/06/2014.
Violation Division: Santa Clara County Environmental Health

Violation Program: HMRRP Violation Source: CERS

Site ID: 120254

Site Name: GORDON BIERSCH BREWING CO

Violation Date: 5/4/2017

Citation: 22 CCR 12 66262.34(f) - California Code of Regulations, Title 22,

Chapter 12, Section(s) 66262.34(f)

Violation Description: Failure to properly label hazardous waste accumulation containers and

portable tanks with the following requirements: "Hazardous Waste", name and address of the generator, physical and chemical

characteristics of the Hazardous Waste, and starting accumulation

date.

Violation Notes: Laboratory Area: One 500 mL beaker used to accumulate waste iso-octane

in the fume hood area prior to the wasteG s consolidation in the hazardous waste container in the flammable cabinet is labeled only as G organic wasteG with no other required information outlined below. Note that G Empty DailyG can be used for an initial accumulation date

if the beakerG s contents are transferred to the consolidation container daily. Otherwise, a date (month/day/year) must be used. Mixing Tank Area: Observed one 3 gallon, un-labeled container of used

oil.

Violation Division: Santa Clara County Environmental Health

Violation Program: HW
Violation Source: CERS

Distance

Elevation **EPA ID Number** Site Database(s)

CONTINENTAL CAN CO USA PLT. #12 (Continued)

S103655146

EDR ID Number

Site ID: 120254

GORDON BIERSCH BREWING CO Site Name:

Violation Date: 5/4/2017

HSC 6.95 25508(a)(1) - California Health and Safety Code, Chapter Citation:

6.95, Section(s) 25508(a)(1)

Failure to complete and electronically submit hazardous material Violation Description:

inventory information for all reportable hazardous materials on site

at or above reportable quantities.

Violation Notes: The following hazardous materials/wastes were observed in HMBP

> reportable quantities, but not included in the HMBP: - Diatomaceous Earth: Approximately 6,000 pounds. - Lerapur 3800XP: 60 gallons - The two wastewater settling tanks, two elementary neutralization tanks, and one reclaim tank used to accumulate and treat wastewater - The propylene glycol tank and propylene glycol in the fermentation tank cooling system - Sodium Hydroxide G Caustic TankG for CIP activities -Sulfuric Acid G Acid TankG for CIP activities - Battery Electrolyte (e.g. forklift batteries) The following hazardous materials are incorrectly reported: - Carbon dioxide compressed gas incorrectly reported in pounds, rather than cubic feet - Lerasept Special CC is

incorrectly reported in pounds, rather than gallons

Violation Division: Santa Clara County Environmental Health

Violation Program: **HMRRP CERS** Violation Source:

Site ID: 120254

Site Name: GORDON BIERSCH BREWING CO

Violation Date: 5/4/2017

Citation: HSC 6.5 Multiple - California Health and Safety Code, Chapter 6.5, Section(s) Multiple

Hazardous Waste Generator Program - Abandonment/Illegal Violation Description:

Disposal/Unauthorized Treatment - General

Violation Notes: 1) The facility is a brewery who is in SIC Code Major Group 20 (SIC

Code 2082) and is exempted from obtaining a hazardous waste treatment permit for the elementary neutralization of their 2.8%-5% sodium hydroxide wastes and 1.4%-5% sulfuric acid wastes generated from CIP activities pursuant to HSC 25201.13(c). However, the facility also directs any corrosive wastes, including wastes which meet hazardous waste corrosivity criteria, generated from leaking pipes, equipment malfunctions, and spills to the neutralization units via the drains located throughout the facility. At the time of inspection, a pipe

associated with the G caustic tankG holding 5% sodium hydroxide used for CIP activities was leaking and mixing with the water condensate on

the floor underneath and in front of the tank. The resultant

caustic-water condensate mixture was pH stripped and determined to have a pH = 11, which is consistent with the spilled caustic solution

having a pH > 12.5. Mr. Chavez and [Truncated] Santa Clara County Environmental Health

Violation Program: HW Violation Source: **CERS**

Evaluation:

Violation Division:

Eval General Type: Compliance Evaluation Inspection

05-10-2017 Eval Date: Violations Found: Yes

Eval Type: Routine done by local agency

Eval Notes: The following minor violations were observed during inspection: 1)

G020C: Marking of Hazardous Waste: Auger Area: A small quantity of

Distance

Elevation Site Database(s) EPA ID Number

CONTINENTAL CAN CO USA PLT. #12 (Continued)

S103655146

EDR ID Number

used oil accumulating in an un-labeled 5 gallon, red bucket was observed. The used oil was transferred into the properly labeled hazardous waste container in the used oil consolidation area during inspection. 2) G023C: Open Container: Auger Area: Used oil accumulating in an un-labeled 5 gallon, red bucket was observed, but transferred into the properly labeled hazardous waste container in the used oil consolidation area during inspection. NOTES TO FACILITY: 1) Ensure hazardous waste container transfer and storage areas are inspected at least weekly, looking for container leaks and

deterioration. [CCR 66265.174]. 2) Ensure that a hazardous waste determination is conducted on any debris (filters, rags, disposable wipes, q-tips, rollers, etc.) heavily contaminated or saturated with maintenance chemicals, such as degreasers, [Truncated]

Santa Clara County Environmental Health

Eval Program: HW Eval Source: CERS

Eval Division:

Eval General Type: Compliance Evaluation Inspection

Eval Date: 02-14-2014

Violations Found: No

Eval Type: Routine done by local agency

Eval Notes: Observed 1x5 gal of used oil with improper hazardous properties.

Facility has changed it from "combustible" to "toxic".

Eval Division: Santa Clara County Environmental Health

Eval Program: HW Eval Source: CERS

Eval General Type: Compliance Evaluation Inspection

Eval Date: 02-14-2014 Violations Found: Yes

Eval Type: Routine done by local agency

Eval Notes: Routine inspection performed. Visual walk-through portion confirmed 13

reportable materials and permit will be reduced from BP05 (16-21) to BP04 (10-15). HMBP submitted on CERS 12-16-13 was reviewed prior to

inspection and found consistent with visual inspection. Some reportable materials were only listed by their product name. Next inventory submission you must specify actual hazardous constituents

instead of a generic product name.

Eval Division: Santa Clara County Environmental Health

Eval Program: HMRRP Eval Source: CERS

Eval General Type: Compliance Evaluation Inspection

Eval Date: 05-10-2017 Violations Found: Yes

Eval Type: Routine done by local agency

Eval Notes: NOTES TO FACILITY: Employees are provided with HMBP training and the

training is documented for 2017. However, the facilityG s

environmental compliance contact stated that employees were formerly provided with annual refresher training, but refresher training has recently been conducted less frequently than annually. ENSURE THAT ALL

EMPLOYEES ARE PROVIDED WITH INITIAL AND ANNUAL REFRESHER HMBP
TRAINING, THE TRAINING IS DOCUMENTED, AND THE TRAINING RECORDS ARE

READILY AVAILABLE FOR REVIEW FOR THREE YEARS [HSC 25505(a)(4)]. On-site to conduct a routine hazardous materials business plan (HMBP) inspection. The following hazardous materials/wastes were observed in quantities at or above HMBP-reportable thresholds: 1) Lerasapt SR: 165

Direction Distance

Elevation Site Database(s) EPA ID Number

CONTINENTAL CAN CO USA PLT. #12 (Continued)

S103655146

EDR ID Number

gallons total 2) Carbon Dioxide compressed gas: 1384 cubic (cuft) total 3) CBL Ultra: 85 gallons total 4) Leracid KMS-10: 610 gallons total 5) Lerasept Special CC: 110 gallons total 6) Lerapur 283: 490

gallons total 7) Lerapur 3800XP: 60 [Truncated] Santa Clara County Environmental Health

Eval Program: HMRRP Eval Source: CERS

Eval General Type: Other/Unknown Eval Date: 06-16-2017

Violations Found: No

Eval Type: Construction Storm Water Compliance Evaluation

Eval Notes: Billing Invoice UNPAID. Business operational. Schedule full inspection

in FY2017-18. May qualify for NEC permit.

Eval Division: Water Boards
Eval Program: INDSTW
Eval Source: SMARTS

Enforcement Action:

Eval Division:

Site ID: 120254

Site Name: GORDON BIERSCH BREWING CO

 Site Address:
 357 E TAYLOR ST

 Site City:
 SAN JOSE

 Site Zip:
 95112

 Enf Action Date:
 02-14-2014

Enf Action Type: Notice of Violation (Unified Program)

Enf Action Description: Notice of Violation Issued by the Inspector at the Time of Inspection

Enf Action Notes: Not reported

Enf Action Division: Santa Clara County Environmental Health

Enf Action Program: HMRRP Enf Action Source: CERS

Site ID: 120254

Site Name: GORDON BIERSCH BREWING CO

 Site Address:
 357 E TAYLOR ST

 Site City:
 SAN JOSE

 Site Zip:
 95112

 Enf Action Date:
 02-28-2017

 Enf Action Type:
 Notice of Violation

Enf Action Date: 02-28-2017
Enf Action Type: Notice of Violation
Enf Action Description: Notice of Violation
Enf Action Notes: Notification of failur

Enf Action Notes: Notification of failure to submit Level 1 ERA Report, and requirement

to submit by 4/29/2017.

Enf Action Division: Water Boards
Enf Action Program: INDSTW
Enf Action Source: SMARTS

Coordinates:

Site ID: 120254

Facility Name: GORDON BIERSCH BREWING CO

Env Int Type Code: HWG
Program ID: 10352215
Coord Name: Not reported

Ref Point Type Desc: Center of a facility or station.

Latitude: 37.354140 Longitude: -121.892860

Direction Distance Elevation

ion Site Database(s) EPA ID Number

CONTINENTAL CAN CO USA PLT. #12 (Continued)

S103655146

EDR ID Number

Affiliation:

Affiliation Type Desc: Environmental Contact

Entity Name: Luis Chavez
Entity Title: Not reported
Affiliation Address: 357 E. Taylor Street

Affiliation City: San Jose
Affiliation State: CA

Affiliation Country: Not reported
Affiliation Zip: 95112
Affiliation Phone: Not reported

Affiliation Type Desc: Legal Owner

Entity Name: GORDON BIERSCH BREWING CO INC

Entity Title: Not reported
Affiliation Address: 357 E TAYLOR ST

Affiliation City: SAN JOSE Affiliation State: CA

Affiliation Country: United States
Affiliation Zip: 95112

Affiliation Phone: (408) 278-1008

Affiliation Type Desc: Operator Entity Name: Dan Gordon Entity Title: Not reported Affiliation Address: Not reported Affiliation City: Not reported Not reported Affiliation State: Affiliation Country: Not reported Affiliation Zip: Not reported (408) 792-1546 Affiliation Phone:

Affiliation Type Desc: Property Owner
Entity Name: Exeter Brewery LLC

Entity Title: Not reported

Affiliation Address: 10801 W. Charleston Blvd #600

Affiliation City:

Affiliation State:

Affiliation Country:

Affiliation Zip:

Affiliation Phone:

Las Vegas

NV

United States

89135

(408) 297-0500

Affiliation Type Desc: CUPA District

Entity Name: Santa Clara County Environmental Health

Entity Title: Not reported

Affiliation Address: 1555 Berger Drive, Suite 300
Affiliation City: San Jose

Affiliation State: CA
Affiliation Country: Not reported
Affiliation Zip: 95112-2716
Affiliation Phone: (408) 918-3400

Affiliation Type Desc:
Entity Name:
Entity Title:
Affiliation Address:
Affiliation City:
Affiliation State:
Document Preparer
Kelly McKenna
Not reported
Not reported
Not reported
Not reported

Direction Distance

Elevation Site Database(s) EPA ID Number

CONTINENTAL CAN CO USA PLT. #12 (Continued)

S103655146

EDR ID Number

Affiliation Country: Not reported Affiliation Zip: Not reported Affiliation Phone: Not reported

Owner/Operator Affiliation Type Desc: Entity Name: Dan Gordon Entity Title: Operator Affiliation Address: 357 E Taylor St Affiliation City: San Jose Affiliation State: CA Affiliation Country: Not reported 95112 Affiliation Zip:

Affiliation Phone:

Affiliation Type Desc: Parent Corporation

Entity Name: GORDON BIERSCH BREWING CO

Not reported

Entity Title: Not reported
Affiliation Address: Not reported
Affiliation City: Not reported
Affiliation State: Not reported
Affiliation Country: Not reported
Affiliation Zip: Not reported
Affiliation Phone: Not reported

Affiliation Type Desc: Facility Mailing Address

Entity Name: Mailing Address
Entity Title: Not reported
Affiliation Address: 357 E TAYLOR ST

Affiliation City: SAN JOSE

Affiliation State: CA

Affiliation Country: Not reported
Affiliation Zip: 95112
Affiliation Phone: Not reported

Affiliation Type Desc: Identification Signer Entity Name: Robert Roffey Entity Title: Sr. Director Affiliation Address: Not reported Affiliation City: Not reported Affiliation State: Not reported Affiliation Country: Not reported Affiliation Zip: Not reported Affiliation Phone: Not reported

Name: CONTINENTAL CAN CO USA PLT. #12

Address: 357 E TAYLOR ST

City, State, Zip: SAN JOSE, CA 951120000

Site ID: 219084

CERS ID: CAT000624643
CERS Description: Hazardous Waste

Affiliation:

Affiliation Type Desc: Facility Owner

Entity Name: CONTINENTAL CAN CO USA PLANT #

Entity Title: Not reported
Affiliation Address: PO BOX 1210
Affiliation City: SAN JOSE

Direction Distance

Distance Elevation Site EDR ID Number

Database(s) EPA ID Number

CONTINENTAL CAN CO USA PLT. #12 (Continued)

S103655146

Affiliation State: CA

Affiliation Country: Not reported
Affiliation Zip: 951080000
Affiliation Phone: 4082802852

Affiliation Type Desc: Facility Contact

Entity Name: INACTIVE SOLD OUT 1995

Entity Title: Not reported
Affiliation Address: PO BOX 1210
Affiliation City: SAN JOSE

Affiliation State: CA

Affiliation Country: Not reported Affiliation Zip: 951080000 Affiliation Phone: 4082802852

AP208 CIRCUIT LINK ENVIROSTOR \$104574732 SSW 804 A PARK AVENUE EMI N/A

1/2-1 SAN JOSE, CA 95126

0.973 mi.

5135 ft. Site 1 of 3 in cluster AP

Relative: ENVIROSTOR:
Higher Name: CIRO

HigherName:CIRCUIT LINKActual:Address:804 A PARK AVENUE103 ft.City,State,Zip:SAN JOSE, CA 95126

Facility ID: 71003660
Status: No Further Action
Status Date: 07/26/2001
Site Code: Not reported
Site Type: Tiered Permit
Site Type Detailed: Tiered Permit

Acres: 0 NPL: NO

Regulatory Agencies:
Lead Agency:
Program Manager:
Supervisor:
Division Branch:

NONE SPECIFIED
NONE SPECIFIED
None specified
Mark Piros
Cleanup Berkeley

Assembly: 28 Senate: 15

Special Program: Not reported

Restricted Use: NO

Site Mgmt Req: NONE SPECIFIED Funding: Not reported Latitude: 37.32549 Longitude: -121.9052

APN: NONE SPECIFIED
Past Use: NONE SPECIFIED
Potential COC: NONE SPECIFIED
Confirmed COC: NONE SPECIFIED
Potential Description: NONE SPECIFIED
Alias Name: CAD982351264

Alias Type: EPA Identification Number

Alias Name: 71003660

Alias Type: Envirostor ID Number

Completed Info:

MAP FINDINGS Map ID Direction

Distance

EDR ID Number Elevation Site Database(s) **EPA ID Number**

CIRCUIT LINK (Continued) S104574732

Completed Area Name: PROJECT WIDE Completed Sub Area Name: Not reported Completed Document Type: * Order Completed Date: 03/26/2003 Comments: Not reported

Completed Area Name: PROJECT WIDE Completed Sub Area Name: Not reported Completed Document Type: Consent Agreement Completed Date: 11/15/2004 Comments: Not reported

PROJECT WIDE Completed Area Name: Completed Sub Area Name: Not reported

Completed Document Type: Acknowledgement of Satisfaction

Completed Date: 12/16/2005 Comments: Not reported

Completed Area Name: PROJECT WIDE Completed Sub Area Name: Not reported Completed Document Type: Consent Agreement Completed Date: 11/15/2004

Comments: Not reported

Completed Area Name: PROJECT WIDE Completed Sub Area Name: Not reported

Completed Document Type: Preliminary Endangerment Assessment Report

Completed Date: 12/20/2005 Comments: Not reported

PROJECT WIDE Completed Area Name: Completed Sub Area Name: Not reported Completed Document Type: Phase 1 Completed Date: 07/26/2001 Comments: Not reported

PROJECT WIDE Completed Area Name: Completed Sub Area Name: Not reported Completed Document Type: * Other Completed Date: 09/15/2004

Comments: Inspection report sent on 9/15/2004

Completed Area Name: PROJECT WIDE Completed Sub Area Name: Not reported Completed Document Type: Consent Agreement Completed Date: 06/30/2002 Comments: Not reported

Completed Area Name: PROJECT WIDE Completed Sub Area Name: Not reported Completed Document Type: Phase I Verification Completed Date: 09/18/2001

Comments: Inspection report sent on 9/18/2001

Completed Area Name: PROJECT WIDE Completed Sub Area Name: Not reported Completed Document Type: Consent Agreement

Direction
Distance
Elevation

tance EDR ID Number vation Site Database(s) EPA ID Number

CIRCUIT LINK (Continued) S104574732

Completed Date: 06/27/2002 Comments: Not reported

Completed Area Name: PROJECT WIDE
Completed Sub Area Name: Not reported
Completed Document Type: Consent Agreement
11/09/2004
Comments: Not reported

Completed Area Name: PROJECT WIDE
Completed Sub Area Name: Not reported
Completed Document Type: * Other
Completed Date: 02/09/2005

Comments: Inspection report sent on 2/9/2005

Completed Area Name: PROJECT WIDE
Completed Sub Area Name: Not reported
Completed Document Type: Phase I Verification

Completed Date: 09/18/2001

Comments: Inspection report sent on 9/18/2001

Completed Area Name: PROJECT WIDE Completed Sub Area Name: Not reported

Completed Document Type: Corrective Action Completion Determination

Completed Date: 12/16/2005 Comments: Not reported

Completed Area Name: PROJECT WIDE Completed Sub Area Name: Not reported

Completed Document Type: No Further Action Letter

Completed Date: 12/20/2005 Comments: Not reported

Completed Area Name: PROJECT WIDE
Completed Sub Area Name: Not reported
Completed Document Type: * Order
Completed Date: 11/09/2004
Comments: Not reported

Future Area Name: Not reported Not reported Future Sub Area Name: Not reported Future Document Type: Future Due Date: Not reported Schedule Area Name: Not reported Not reported Schedule Sub Area Name: Schedule Document Type: Not reported Schedule Due Date: Not reported Schedule Revised Date: Not reported

EMI:

 Name:
 CIRCUIT LINK INC

 Address:
 804 PARK AVE, UNIT A

 City,State,Zip:
 SAN JOSE, CA 951260000

 Year:
 1998

 County Code:
 43

 Air Basin:
 SF

 Facility ID:
 12028

Direction Distance

Elevation Site Database(s) EPA ID Number

CIRCUIT LINK (Continued) S104574732

Air District Name: BA SIC Code: 3672

Air District Name:

Community Health Air Pollution Info System:

Consolidated Emission Reporting Rule:

BAY AREA AQMD

Not reported

Not reported

Total Organic Hydrocarbon Gases Tons/Yr: 4
Reactive Organic Gases Tons/Yr: 2
Carbon Monoxide Emissions Tons/Yr: 0
NOX - Oxides of Nitrogen Tons/Yr: 0
SOX - Oxides of Sulphur Tons/Yr: 0
Particulate Matter Tons/Yr: 0
Part. Matter 10 Micrometers and Smllr Tons/Yr:0

 Name:
 CIRCUIT LINK INC

 Address:
 804 PARK AVE, UNIT A

 City,State,Zip:
 SAN JOSE, CA 951260000

 Year:
 1999

 County Code:
 43

 Air Basin:
 SF

 Facility ID:
 12028

 Air District Name:
 BA

 SIC Code:
 3672

Air District Name: BAY AREA AQMD
Community Health Air Pollution Info System: Not reported
Consolidated Emission Reporting Rule: Not reported

Total Organic Hydrocarbon Gases Tons/Yr: 4
Reactive Organic Gases Tons/Yr: 3
Carbon Monoxide Emissions Tons/Yr: 0
NOX - Oxides of Nitrogen Tons/Yr: 0
SOX - Oxides of Sulphur Tons/Yr: 0
Particulate Matter Tons/Yr: 0
Part. Matter 10 Micrometers and Smllr Tons/Yr:0

Name: CIRCUIT LINK INC
Address: 804 PARK AVE, UNIT A
City,State,Zip: SAN JOSE, CA 951260000

 Year:
 2000

 County Code:
 43

 Air Basin:
 SF

 Facility ID:
 12028

 Air District Name:
 BA

 SIC Code:
 3672

Air District Name: BAY AREA AQMD
Community Health Air Pollution Info System: Not reported
Consolidated Emission Reporting Rule: Not reported

Total Organic Hydrocarbon Gases Tons/Yr: 4
Reactive Organic Gases Tons/Yr: 3
Carbon Monoxide Emissions Tons/Yr: 0
NOX - Oxides of Nitrogen Tons/Yr: 0
SOX - Oxides of Sulphur Tons/Yr: 0
Particulate Matter Tons/Yr: 0
Part. Matter 10 Micrometers and Smllr Tons/Yr:0

EDR ID Number

Direction Distance

Elevation Site Database(s) EPA ID Number

AP209 OUT OF BUSINESS ENVIROSTOR S107149875 SSW 810 PARK AV SUITE STE. A HAZMAT N/A

1/2-1 0.973 mi.

5135 ft. Site 2 of 3 in cluster AP

SAN JOSE, CA 95126

Relative: ENVIROSTOR:

HigherName:UNITED PLATING SERVICESActual:Address:810 A PARK AVENUE103 ft.City,State,Zip:SAN JOSE, CA 95126

Facility ID: 71003686

Status: Inactive - Needs Evaluation

Status Date: Not reported
Site Code: Not reported
Site Type: Tiered Permit
Site Type Detailed: Tiered Permit
Acres: Not reported
NPL: NO

Regulatory Agencies:
Lead Agency:
Program Manager:
Supervisor:
Division Branch:

NONE SPECIFIED
NONE SPECIFIED
Not reported
Not reported
Cleanup Berkeley

Assembly: 28 Senate: 15

Special Program: Not reported

Restricted Use: NO

Site Mgmt Req: NONE SPECIFIED Funding: Not reported Latitude: 37.32578 Longitude: -121.9048

APN: NONE SPECIFIED
Past Use: NONE SPECIFIED
Potential COC: NONE SPECIFIED
Confirmed COC: NONE SPECIFIED
Potential Description: NONE SPECIFIED
Alias Name: CAR000013052

Alias Type: EPA Identification Number

Alias Name: 71003686

Alias Type: Envirostor ID Number

Completed Info:

Completed Area Name: PROJECT WIDE
Completed Sub Area Name: Not reported
Completed Document Type: Correspondence
Completed Date: 12/31/2019
Comments: Not reported

Future Area Name: Not reported Future Sub Area Name: Not reported Not reported Future Document Type: Not reported Future Due Date: Schedule Area Name: Not reported Schedule Sub Area Name: Not reported Schedule Document Type: Not reported Not reported Schedule Due Date: Schedule Revised Date: Not reported

SAN JOSE HAZMAT:

EDR ID Number

Direction Distance

Elevation Site Database(s) EPA ID Number

OUT OF BUSINESS (Continued) S107149875

Name: OUT OF BUSINESS
Address: 810 PARK AV SUITE STE. A
City,State,Zip: SAN JOSE, CA 95126
Date of Data: AS OF 02/07/2014
Region: SAN JOSE

File Num: 407005 Class: Not reported

 210
 UNIVERSITY PLATING CO
 RCRA-LQG
 1000431658

 WNW
 650 UNIVERSITY AVE
 ENVIROSTOR
 CAD009112269

1/2-1 SAN JOSE, CA 95110 CERS HAZ WASTE 0.981 mi. CUPA Listings 5179 ft. NPDES HAZMAT CIWQS CERS

Actual:

78 ft. RCRA-LQG:

Date Form Received by Agency: 2020-02-27 00:00:00.0

Handler Name: UNIVERSITY PLATING CO

Handler Address: 650 UNIVERSITY AVE
Handler City,State,Zip: SAN JOSE, CA 95110-0000

 EPA ID:
 CAD009112269

 Contact Name:
 SHARON R HANE

 Contact Address:
 PIERCY ROAD

 Contact City, State, Zip:
 SAN JOSE, CA 95138

 Contact Telephone:
 408-227-6500

Contact Feephone. 408-227-0300 Contact Fax: 408-227-7700

Contact Email: UNIVERSITYPLATING@GMAIL.COM

Contact Title: PRESIDENT EPA Region: 09 Land Type: Private

Federal Waste Generator Description: Large Quantity Generator

Non-Notifier:

Biennial Report Cycle:

Accessibility:

Active Site Indicator:

State District Owner:

State District:

Mailing Address:

Not reported

Mailing City, State, Zip: SAN JOSE, CA 95110-0000

Owner Name: SHARON HANE

Owner Type: Private

Operator Name: UNIVERSITY PLATING COMPANY

Operator Type: Private Short-Term Generator Activity: No Importer Activity: No Mixed Waste Generator: No Transporter Activity: No Transfer Facility Activity: No Recycler Activity with Storage: No Small Quantity On-Site Burner Exemption: No Smelting Melting and Refining Furnace Exemption: Nο **Underground Injection Control:** No Off-Site Waste Receipt: No Universal Waste Indicator: No Universal Waste Destination Facility: No Federal Universal Waste: No

EDR ID Number

Direction Distance Elevation

Site Database(s) EPA ID Number

UNIVERSITY PLATING CO (Continued)

1000431658

EDR ID Number

Active Site Fed-Reg Treatment Storage and Disposal Facility:
Active Site Converter Treatment storage and Disposal Facility:
Active Site State-Reg Treatment Storage and Disposal Facility:
Active Site State-Reg Handler:

Not reported
Not reported

Federal Facility Indicator: Not reported

Hazardous Secondary Material Indicator: N

Sub-Part K Indicator: Not reported

Commercial TSD Indicator: No

Treatment Storage and Disposal Type: Not reported 2018 GPRA Permit Baseline: Not on the Baseline 2018 GPRA Renewals Baseline: Not on the Baseline Permit Renewals Workload Universe: Not reported Permit Workload Universe: Not reported Permit Progress Universe: Not reported Post-Closure Workload Universe: Not reported Closure Workload Universe: Not reported

202 GPRA Corrective Action Baseline:

No Corrective Action Workload Universe:

No Subject to Corrective Action Universe:

No Non-TSDFs Where RCRA CA has Been Imposed Universe:

No TSDFs Potentially Subject to CA Under 3004 (u)/(v) Universe:

No TSDFs Only Subject to CA under Discretionary Auth Universe:

No

Corrective Action Priority Ranking: No NCAPS ranking

Full Enforcement Universe:

Significant Non-Complier Universe:

Not reported

No

Unaddressed Significant Non-Complier Universe: No Addressed Significant Non-Complier Universe: No Significant Non-Complier With a Compliance Schedule Universe: No

Financial Assurance Required: Not reported

Handler Date of Last Change: 2020-10-01 18:57:36.0

Recognized Trader-Importer:

Recognized Trader-Exporter:

No
Importer of Spent Lead Acid Batteries:

No
Exporter of Spent Lead Acid Batteries:

No
Recycler Activity Without Storage:

No
Manifest Broker:

No
Sub-Part P Indicator:

No

Biennial: List of Years

Year: 2017

Click Here for Biennial Reporting System Data: Year: 2015

Click Here for Biennial Reporting System Data: Year: 2005

Click Here for Biennial Reporting System Data: Year: 2001

Click Here for Biennial Reporting System Data:

Distance
Elevation Site

EDR ID Number Database(s) EPA ID Number

UNIVERSITY PLATING CO (Continued)

1000431658

Hazardous Waste Summary:

Waste Code: D002

Waste Description: CORROSIVE WASTE

Waste Code: D007

Waste Description: CHROMIUM

Waste Code: F000

Waste Description: WASTEWATER TREATMENT SLUDGES FROM ELECTROPLATING OPERATIONS, EXCEPT

FROM THE FOLLOWING PROCESSES: (1) SULFURIC ACID ANODIZING OF ALUMINUM; (2) TIN PLATING ON CARBON STEEL; (3) ZINC PLATING (SEGREGATED BASIS) ON CARBON STEEL; (4) ALUMINUM OR ZINC-ALUMINUM PLATING ON CARBON STEEL; (5) CLEANING/STRIPPING ASSOCIATED WITH TIN, ZINC, AND ALUMINUM PLATING ON CARBON STEEL; AND (6) CHEMICAL ETCHING AND MILLING OF

ALUMINUM.

Handler - Owner Operator:

Owner/Operator Indicator: Owner

Owner/Operator Name: CARTER HANE

Legal Status: Private

Date Became Current: 1978-01-01 00:00:00.

Date Ended Current: Not reported

Owner/Operator Address: 650 UNIVERSITY AVE
Owner/Operator City,State,Zip: SAN JOSE, CA 95110

Owner/Operator Telephone: 408-292-2140
Owner/Operator Telephone Ext: Not reported
Owner/Operator Fax: Not reported
Owner/Operator Email: Not reported

Owner/Operator Indicator: Operator

Owner/Operator Name: UNIVERSITY PLATING COMPANY

Legal Status: Private

Date Became Current: 1977-12-16 00:00:00.

Date Ended Current: Not reported

Owner/Operator Address: 650 UNIVERSITY AVE
Owner/Operator City, State, Zip: SAN JOSE, CA 95110-0000

Owner/Operator Telephone:408-227-6500Owner/Operator Telephone Ext:Not reportedOwner/Operator Fax:408-227-7700

Owner/Operator Email: UNIVERSITYPLATING@GMAIL.COM

Owner/Operator Indicator: Owner

Owner/Operator Name: SHARON HANE

Legal Status: Private

Date Became Current: 2017-12-27 00:00:00.

Date Ended Current: Not reported

Owner/Operator Address: 2160 WOOD HOLLOW CT Owner/Operator City, State, Zip: SAN JOSE, CA 95138 Owner/Operator Telephone: 408-227-6500

Owner/Operator Telephone: 408-227-6500
Owner/Operator Telephone Ext: Not reported
Owner/Operator Fax: 408-227-7700

Owner/Operator Email: SHARON.HANE@GMAIL.COM

Owner/Operator Indicator: Operator
Owner/Operator Name: CARTER HANE

Legal Status: Private

Distance Elevation

Site Database(s) EPA ID Number

UNIVERSITY PLATING CO (Continued)

1000431658

EDR ID Number

Date Became Current: 1978-01-01 00:00:00.

Date Ended Current:

Owner/Operator Address:

Owner/Operator City, State, Zip:

Owner/Operator Telephone:

Owner/Operator Telephone Ext:

Owner/Operator Fax:

Owner/Operator Fax:

Owner/Operator Email:

Not reported

Not reported

Not reported

Owner/Operator Indicator: Operator
Owner/Operator Name: CARTER HANE

Legal Status: Private

Date Became Current: 1978-01-01 00:00:00.

Date Ended Current:

Owner/Operator Address:

Owner/Operator City,State,Zip:

Owner/Operator Telephone:

Owner/Operator Telephone Ext:

Owner/Operator Fax:

Owner/Operator Fax:

Owner/Operator Email:

Not reported

Not reported

Not reported

Owner/Operator Indicator: Operator

Owner/Operator Name: UNIVERSITY PLATING COMPANY

Legal Status: Private

Date Became Current: 1977-12-16 00:00:00.

Date Ended Current: Not reported

Owner/Operator Address: 650 UNIVERSITY AVE
Owner/Operator City, State, Zip: SAN JOSE, CA 95110-0000

Owner/Operator Telephone:408-227-6500Owner/Operator Telephone Ext:Not reportedOwner/Operator Fax:408-227-7700

Owner/Operator Email: UNIVERSITYPLATING@GMAIL.COM

Owner/Operator Indicator: Owner

Owner/Operator Name: CARTER HANE

Legal Status: Private

Date Became Current: 1978-01-01 00:00:00.

Date Ended Current:

Owner/Operator Address:

Owner/Operator City,State,Zip:

Owner/Operator Telephone:

Owner/Operator Telephone Ext:

Owner/Operator Telephone Ext:

Owner/Operator Fax:

Owner/Operator Fax:

Owner/Operator Email:

Not reported

Not reported

Owner/Operator Indicator: Operator
Owner/Operator Name: CARTER HANE

Legal Status: Private

Date Became Current: 1978-01-01 00:00:00.

Date Ended Current:

Owner/Operator Address:

Owner/Operator City,State,Zip:

Owner/Operator Telephone:

Owner/Operator Telephone Ext:

Owner/Operator Fax:

Owner/Operator Fax:

Not reported

Direction Distance Elevation

tion Site Database(s) EPA ID Number

UNIVERSITY PLATING CO (Continued)

1000431658

EDR ID Number

Owner/Operator Indicator: Owner

Owner/Operator Name: SHARON HANE

Legal Status: Private

Date Became Current: 2017-12-27 00:00:00.

Date Ended Current: Not reported

Owner/Operator Address:2160 WOOD HOLLOW CTOwner/Operator City, State, Zip:SAN JOSE, CA 95138Owner/Operator Telephone:408-227-6500

Owner/Operator Telephone Ext:

Owner/Operator Fax:

Vot reported
408-227-7700

Owner/Operator Email: SHARON.HANE@GMAIL.COM

Owner/Operator Indicator: Operator

Owner/Operator Name: NOT REQUIRED

Legal Status: Private
Date Became Current: Not reported
Date Ended Current: Not reported
Owner/Operator Address: NOT REQUIRED

Owner/Operator City, State, Zip: NOT REQUIRED, ME 99999

Owner/Operator Telephone: 415-555-1212
Owner/Operator Telephone Ext: Not reported
Owner/Operator Fax: Not reported
Owner/Operator Email: Not reported

Owner/Operator Indicator: Owner

Owner/Operator Name: HANE & HANE
Legal Status: Private
Date Became Current: Not reported
Date Ended Current: Not reported
Owner/Operator Address: NOT REQUIRED

Owner/Operator City, State, Zip: NOT REQUIRED, ME 99999

Owner/Operator Telephone: 415-555-1212
Owner/Operator Telephone Ext: Not reported
Owner/Operator Fax: Not reported
Owner/Operator Email: Not reported

Owner/Operator Indicator: Owner

Owner/Operator Name: CARTER HANE

Legal Status: Private

Date Became Current: 1978-01-01 00:00:00.

Date Ended Current: Not reported

Owner/Operator Address: 650 UNIVERSITY AVE
Owner/Operator City,State,Zip: SAN JOSE, CA 95110

Owner/Operator Telephone:

Owner/Operator Telephone Ext:

Owner/Operator Fax:

Owner/Operator Email:

Not reported

Not reported

Not reported

Historic Generators:

Receive Date: 2016-05-19 00:00:00.0

Handler Name: UNIVERSITY PLATING CO

Federal Waste Generator Description: Large Quantity Generator

State District Owner: Not reported

Large Quantity Handler of Universal Waste: No Recognized Trader Importer: No Recognized Trader Exporter: No Spent Lead Acid Battery Importer: No

Distance Elevation

Site Database(s) EPA ID Number

UNIVERSITY PLATING CO (Continued)

1000431658

EDR ID Number

Spent Lead Acid Battery Exporter: No Current Record: No

Non Storage Recycler Activity:

Electronic Manifest Broker:

Not reported

Not reported

Receive Date: 2018-06-07 00:00:00.0

Handler Name: UNIVERSITY PLATING CO

Federal Waste Generator Description: Large Quantity Generator

State District Owner: Not reported

Large Quantity Handler of Universal Waste: No Recognized Trader Importer: No Recognized Trader Exporter: No Spent Lead Acid Battery Importer: No Spent Lead Acid Battery Exporter: No Current Record: No Non Storage Recycler Activity: No Electronic Manifest Broker: No

Receive Date: 2020-02-27 00:00:00.0

Handler Name: UNIVERSITY PLATING CO

Federal Waste Generator Description: Large Quantity Generator

State District Owner: Not reported

Large Quantity Handler of Universal Waste: No Recognized Trader Importer: No Recognized Trader Exporter: No Spent Lead Acid Battery Importer: No Spent Lead Acid Battery Exporter: Nο Current Record: Yes Non Storage Recycler Activity: No Electronic Manifest Broker: No

Receive Date: 1996-09-01 00:00:00.0

Handler Name: UNIVERSITY PLATING CO

Federal Waste Generator Description: Small Quantity Generator

State District Owner:

Large Quantity Handler of Universal Waste:

Recognized Trader Importer:

No
Recognized Trader Exporter:

No
Spent Lead Acid Battery Importer:

No
Spent Lead Acid Battery Exporter:

No
Current Record:

No

Non Storage Recycler Activity: Not reported Electronic Manifest Broker: Not reported

Receive Date: 1980-08-18 00:00:00.0

Handler Name: UNIVERSITY PLATING CO

Federal Waste Generator Description: Large Quantity Generator

State District Owner:

Large Quantity Handler of Universal Waste:

Recognized Trader Importer:

No
Recognized Trader Exporter:

No
Spent Lead Acid Battery Importer:

No
Spent Lead Acid Battery Exporter:

No
Current Record:

No

Non Storage Recycler Activity: Not reported Electronic Manifest Broker: Not reported

Direction Distance

Elevation Site Database(s) EPA ID Number

UNIVERSITY PLATING CO (Continued)

1000431658

EDR ID Number

Receive Date: 1992-04-01 00:00:00.0

Handler Name: UNIVERSITY PLATING

Federal Waste Generator Description: Large Quantity Generator

State District Owner: Not reported

Large Quantity Handler of Universal Waste:

Recognized Trader Importer:

No
Recognized Trader Exporter:

No
Spent Lead Acid Battery Importer:

No
Spent Lead Acid Battery Exporter:

No
Current Record:

No

Non Storage Recycler Activity: Not reported Electronic Manifest Broker: Not reported

Receive Date: 2000-10-12 00:00:00.0

Handler Name: UNIVERSITY PLATING COMPANY

Federal Waste Generator Description: Large Quantity Generator

State District Owner: Not reported

Large Quantity Handler of Universal Waste:

Recognized Trader Importer:

No
Recognized Trader Exporter:

No
Spent Lead Acid Battery Importer:

No
Spent Lead Acid Battery Exporter:

No
Current Record:

No

Non Storage Recycler Activity: Not reported Electronic Manifest Broker: Not reported

Receive Date: 2002-02-13 00:00:00.0

Handler Name: UNIVERSITY PLATING COMPANY

Federal Waste Generator Description: Large Quantity Generator

State District Owner: Not reported

Large Quantity Handler of Universal Waste: No Recognized Trader Importer: No Recognized Trader Exporter: No Spent Lead Acid Battery Importer: No Spent Lead Acid Battery Exporter: No Current Record: No

Non Storage Recycler Activity:

Electronic Manifest Broker:

Not reported

Not reported

Receive Date: 2006-01-04 00:00:00.0

Handler Name: UNIVERSITY PLATING COMPANY

Federal Waste Generator Description: Large Quantity Generator

State District Owner: Not reported

Large Quantity Handler of Universal Waste:

Recognized Trader Importer:

No
Recognized Trader Exporter:

No
Spent Lead Acid Battery Importer:

No
Spent Lead Acid Battery Exporter:

No
Current Record:

No

Non Storage Recycler Activity:

Electronic Manifest Broker:

Not reported

Not reported

List of NAICS Codes and Descriptions:

NAICS Code: 332813

NAICS Description: ELECTROPLATING, PLATING, POLISHING, ANODIZING, AND COLORING

Distance
Elevation Site Database(s)

UNIVERSITY PLATING CO (Continued)

1000431658

EDR ID Number

EPA ID Number

Facility Has Received Notices of Violation:

Found Violation: Yes
Agency Which Determined Violation: State

Violation Short Description:Generators - GeneralDate Violation was Determined:2003-07-14 00:00:00.0Actual Return to Compliance Date:2003-07-24 00:00:00.0

Return to Compliance Qualifier:
Violation Responsible Agency:
Scheduled Compliance Date:
Enforcement Identifier:

Observed
State
Not reported
501

Date of Enforcement Action: 2003-07-14 00:00:00.0

Enforcement Responsible Agency:

Enforcement Docket Number:

Enforcement Attorney:

Not reported

Not reported

Corrective Action Component: No

Appeal Initiated Date:
Appeal Resolution Date:
Disposition Status Date:
Disposition Status:
Not reported

Consent/Final Order Sequence Number:Not reported

Consent/Final Order Respondent Name:

Consent/Final Order Lead Agency:

Not reported

Enforcement Type:

WRITTEN INFORMAL

Enforcement Responsible Person:

Enforcement Responsible Sub-Organization:

Not reported

Not reported

SEP Sequence Number: Not reported

SEP Expenditure Amount: Not reported SEP Scheduled Completion Date: Not reported Not reported SEP Actual Date: SEP Defaulted Date: Not reported SEP Type: Not reported SEP Type Description: Not reported Not reported Proposed Amount: Final Monetary Amount: Not reported Paid Amount: Not reported Final Count: Not reported Final Amount: Not reported

Found Violation: Yes Agency Which Determined Violation: State

Violation Short Description: Generators - Records/Reporting

Date Violation was Determined: 2015-11-09 00:00:00.0

Actual Return to Compliance Date: Not reported Return to Compliance Qualifier: Not reported Violation Responsible Agency: State Scheduled Compliance Date: Not reported Not reported Enforcement Identifier: Not reported Date of Enforcement Action: Enforcement Responsible Agency: Not reported Not reported **Enforcement Docket Number: Enforcement Attorney:** Not reported Not reported Corrective Action Component: Not reported Appeal Initiated Date: Appeal Resolution Date: Not reported Disposition Status Date: Not reported Disposition Status: Not reported

Direction Distance Elevation

Site Database(s) EPA ID Number

UNIVERSITY PLATING CO (Continued)

1000431658

EDR ID Number

Disposition Status Description: Not reported

Consent/Final Order Sequence Number:Not reported

Consent/Final Order Respondent Name: Not reported Consent/Final Order Lead Agency: Not reported

Enforcement Type: Not reported

Enforcement Responsible Person: Not reported Enforcement Responsible Sub-Organization: Not reported

SEP Sequence Number: Not reported

SEP Expenditure Amount: Not reported SEP Scheduled Completion Date: Not reported SEP Actual Date: Not reported SEP Defaulted Date: Not reported SEP Type: Not reported SEP Type Description: Not reported Proposed Amount: Not reported Final Monetary Amount: Not reported Not reported Paid Amount: Final Count: Not reported Final Amount: Not reported

Found Violation: Yes Agency Which Determined Violation: State

Violation Short Description:Generators - Pre-transportDate Violation was Determined:2019-01-16 00:00:00.0Actual Return to Compliance Date:2019-02-14 00:00:00.0Return to Compliance Qualifier:Documented

Violation Responsible Agency: State Scheduled Compliance Date: Not reported Enforcement Identifier: Not reported Not reported Date of Enforcement Action: Enforcement Responsible Agency: Not reported **Enforcement Docket Number:** Not reported Enforcement Attorney: Not reported Corrective Action Component: Not reported Appeal Initiated Date: Not reported Not reported Appeal Resolution Date: Disposition Status Date: Not reported **Disposition Status:** Not reported Disposition Status Description: Not reported

Consent/Final Order Sequence Number:Not reported

Consent/Final Order Respondent Name: Not reported Consent/Final Order Lead Agency: Not reported

Enforcement Type: Not reported

Enforcement Responsible Person: Not reported Enforcement Responsible Sub-Organization: Not reported

SEP Sequence Number: Not reported

SEP Expenditure Amount: Not reported SEP Scheduled Completion Date: Not reported SEP Actual Date: Not reported SEP Defaulted Date: Not reported SEP Type: Not reported SEP Type Description: Not reported Proposed Amount: Not reported Final Monetary Amount: Not reported Paid Amount: Not reported Final Count: Not reported Final Amount: Not reported

Distance
Elevation Site

Site Database(s) EPA ID Number

UNIVERSITY PLATING CO (Continued)

1000431658

EDR ID Number

Found Violation: Yes
Agency Which Determined Violation: State

Violation Short Description: Generators - General
Date Violation was Determined: 2015-11-09 00:00:00.0

Actual Return to Compliance Date: Not reported Return to Compliance Qualifier: Not reported Violation Responsible Agency: State

Scheduled Compliance Date: Not reported Enforcement Identifier: Not reported Date of Enforcement Action: Not reported Not reported Enforcement Responsible Agency: **Enforcement Docket Number:** Not reported **Enforcement Attorney:** Not reported Corrective Action Component: Not reported Appeal Initiated Date: Not reported Appeal Resolution Date: Not reported Not reported Disposition Status Date: Disposition Status: Not reported Disposition Status Description: Not reported

Consent/Final Order Sequence Number:Not reported

Consent/Final Order Respondent Name: Not reported Consent/Final Order Lead Agency: Not reported

Enforcement Type: Not reported

Enforcement Responsible Person: Not reported Enforcement Responsible Sub-Organization: Not reported

SEP Sequence Number: Not reported

SEP Expenditure Amount: Not reported SEP Scheduled Completion Date: Not reported SEP Actual Date: Not reported Not reported SEP Defaulted Date: SEP Type: Not reported SEP Type Description: Not reported Proposed Amount: Not reported Final Monetary Amount: Not reported Paid Amount: Not reported Final Count: Not reported Final Amount: Not reported

Found Violation: Yes
Agency Which Determined Violation: State

Violation Short Description: Generators - Pre-transport
Date Violation was Determined: 2015-11-09 00:00:00.0

Actual Return to Compliance Date:

Return to Compliance Qualifier:

Violation Responsible Agency:

Scheduled Compliance Date:

Not reported

State

Not reported

Not reported

Not reported

Not reported Enforcement Identifier: Not reported Date of Enforcement Action: Not reported Enforcement Responsible Agency: Not reported Not reported **Enforcement Docket Number: Enforcement Attorney:** Not reported Corrective Action Component: Not reported Appeal Initiated Date: Not reported Appeal Resolution Date: Not reported Disposition Status Date: Not reported Disposition Status: Not reported Disposition Status Description: Not reported

Distance Elevation

Site Database(s) EPA ID Number

Not reported

UNIVERSITY PLATING CO (Continued)

1000431658

EDR ID Number

Consent/Final Order Sequence Number:Not reported

Consent/Final Order Respondent Name: Not reported Consent/Final Order Lead Agency: Not reported

Enforcement Type: Not reported

Enforcement Responsible Person: Not reported Enforcement Responsible Sub-Organization: Not reported

SEP Sequence Number: Not reported

SEP Expenditure Amount: Not reported SEP Scheduled Completion Date: Not reported SEP Actual Date: Not reported SEP Defaulted Date: Not reported Not reported SEP Type: SEP Type Description: Not reported Proposed Amount: Not reported Final Monetary Amount: Not reported Paid Amount: Not reported Not reported Final Count: Final Amount: Not reported

Found Violation: Yes
Agency Which Determined Violation: State

Violation Short Description:Generators - GeneralDate Violation was Determined:2019-01-16 00:00:00.0Actual Return to Compliance Date:2019-02-13 00:00:00.0

Return to Compliance Qualifier: Documented Violation Responsible Agency: State Not reported Scheduled Compliance Date: Enforcement Identifier: Not reported Date of Enforcement Action: Not reported Enforcement Responsible Agency: Not reported Enforcement Docket Number: Not reported **Enforcement Attorney:** Not reported Corrective Action Component: Not reported Appeal Initiated Date: Not reported Appeal Resolution Date: Not reported Disposition Status Date: Not reported **Disposition Status:** Not reported

Consent/Final Order Sequence Number:Not reported

Disposition Status Description:

Consent/Final Order Respondent Name: Not reported Consent/Final Order Lead Agency: Not reported

Enforcement Type: Not reported

Enforcement Responsible Person:

Enforcement Responsible Sub-Organization:

Not reported
Not reported

SEP Sequence Number: Not reported

SEP Expenditure Amount: Not reported SEP Scheduled Completion Date: Not reported SEP Actual Date: Not reported SEP Defaulted Date: Not reported Not reported SEP Type: SEP Type Description: Not reported Proposed Amount: Not reported Final Monetary Amount: Not reported Paid Amount: Not reported Final Count: Not reported Final Amount: Not reported

Distance Elevation Site EDR ID Number

Database(s) EPA ID Number

Not reported

UNIVERSITY PLATING CO (Continued)

Disposition Status Description:

1000431658

Found Violation: Yes
Agency Which Determined Violation: State

Violation Short Description:Generators - Pre-transportDate Violation was Determined:2019-01-16 00:00:00.0Actual Return to Compliance Date:2019-02-14 00:00:00.0

Return to Compliance Qualifier: Documented Violation Responsible Agency: State Scheduled Compliance Date: Not reported Enforcement Identifier: Not reported Date of Enforcement Action: Not reported Not reported Enforcement Responsible Agency: **Enforcement Docket Number:** Not reported **Enforcement Attorney:** Not reported Corrective Action Component: Not reported Appeal Initiated Date: Not reported Appeal Resolution Date: Not reported Not reported Disposition Status Date: Disposition Status: Not reported

Consent/Final Order Sequence Number:Not reported

Consent/Final Order Respondent Name: Not reported Consent/Final Order Lead Agency: Not reported

Enforcement Type: Not reported

Enforcement Responsible Person: Not reported Enforcement Responsible Sub-Organization: Not reported

SEP Sequence Number: Not reported

SEP Expenditure Amount: Not reported SEP Scheduled Completion Date: Not reported SEP Actual Date: Not reported Not reported SEP Defaulted Date: SEP Type: Not reported SEP Type Description: Not reported Proposed Amount: Not reported Final Monetary Amount: Not reported Paid Amount: Not reported Final Count: Not reported Final Amount: Not reported

Found Violation: Yes
Agency Which Determined Violation: State

Violation Short Description:Generators - GeneralDate Violation was Determined:2006-03-08 00:00:00.0Actual Return to Compliance Date:2006-03-29 00:00:00.0

Return to Compliance Qualifier:

Violation Responsible Agency:

Scheduled Compliance Date:

Observed

State

Not reported

Enforcement Identifier: 501

Date of Enforcement Action: 2006-03-08 00:00:00.0

Enforcement Responsible Agency: State

Enforcement Docket Number: Not reported Enforcement Attorney: Not reported

Corrective Action Component: No

Appeal Initiated Date:

Appeal Resolution Date:

Disposition Status Date:

Disposition Status:

Not reported

Direction Distance Elevation

Site Database(s) EPA ID Number

UNIVERSITY PLATING CO (Continued)

1000431658

EDR ID Number

Consent/Final Order Sequence Number:Not reported

Consent/Final Order Respondent Name:

Consent/Final Order Lead Agency:

Enforcement Type:

Enforcement Responsible Person:

Enforcement Responsible Sub-Organization:

Not reported

Not reported

Not reported

SEP Sequence Number: Not reported

SEP Expenditure Amount: Not reported SEP Scheduled Completion Date: Not reported SEP Actual Date: Not reported SEP Defaulted Date: Not reported Not reported SEP Type: SEP Type Description: Not reported Proposed Amount: Not reported Final Monetary Amount: Not reported Paid Amount: Not reported Not reported Final Count: Final Amount: Not reported

Found Violation: Yes
Agency Which Determined Violation: State

Violation Short Description:Generators - GeneralDate Violation was Determined:2019-01-16 00:00:00.0Actual Return to Compliance Date:2019-02-14 00:00:00.0

Return to Compliance Qualifier: Documented Violation Responsible Agency: State Not reported Scheduled Compliance Date: Enforcement Identifier: Not reported Date of Enforcement Action: Not reported Enforcement Responsible Agency: Not reported Enforcement Docket Number: Not reported **Enforcement Attorney:** Not reported Corrective Action Component: Not reported Appeal Initiated Date: Not reported Appeal Resolution Date: Not reported Disposition Status Date: Not reported **Disposition Status:** Not reported Disposition Status Description: Not reported

Consent/Final Order Sequence Number:Not reported

Consent/Final Order Respondent Name: Not reported Consent/Final Order Lead Agency: Not reported

Enforcement Type: Not reported

Enforcement Responsible Person:

Enforcement Responsible Sub-Organization:

Not reported
Not reported

SEP Sequence Number: Not reported

SEP Expenditure Amount: Not reported SEP Scheduled Completion Date: Not reported SEP Actual Date: Not reported SEP Defaulted Date: Not reported Not reported SEP Type: SEP Type Description: Not reported Proposed Amount: Not reported Final Monetary Amount: Not reported Paid Amount: Not reported Final Count: Not reported Final Amount: Not reported

Distance Elevation Site EDR ID Number

Database(s) EPA ID Number

Not reported

Not reported

UNIVERSITY PLATING CO (Continued)

Disposition Status:

Disposition Status Description:

1000431658

Found Violation: Yes
Agency Which Determined Violation: State

Violation Short Description:Generators - Pre-transportDate Violation was Determined:2019-01-16 00:00:00.0Actual Return to Compliance Date:2019-02-14 00:00:00.0

Return to Compliance Qualifier: Documented Violation Responsible Agency: State Scheduled Compliance Date: Not reported Enforcement Identifier: Not reported Date of Enforcement Action: Not reported Not reported Enforcement Responsible Agency: **Enforcement Docket Number:** Not reported **Enforcement Attorney:** Not reported Corrective Action Component: Not reported Appeal Initiated Date: Not reported Appeal Resolution Date: Not reported Not reported Disposition Status Date:

Consent/Final Order Sequence Number:Not reported

Consent/Final Order Respondent Name: Not reported Consent/Final Order Lead Agency: Not reported

Enforcement Type: Not reported

Enforcement Responsible Person: Not reported Enforcement Responsible Sub-Organization: Not reported

SEP Sequence Number: Not reported

SEP Expenditure Amount: Not reported SEP Scheduled Completion Date: Not reported SEP Actual Date: Not reported Not reported SEP Defaulted Date: SEP Type: Not reported SEP Type Description: Not reported Proposed Amount: Not reported Final Monetary Amount: Not reported Paid Amount: Not reported Final Count: Not reported Final Amount: Not reported

Found Violation: Yes
Agency Which Determined Violation: State

Violation Short Description: Generators - Pre-transport
Date Violation was Determined: 2015-11-09 00:00:00.0

Actual Return to Compliance Date:

Return to Compliance Qualifier:

Violation Responsible Agency:

Scheduled Compliance Date:

Not reported

State

Not reported

Not reported

Enforcement Identifier: Not reported Date of Enforcement Action: Not reported Enforcement Responsible Agency: Not reported Not reported **Enforcement Docket Number: Enforcement Attorney:** Not reported Corrective Action Component: Not reported Appeal Initiated Date: Not reported Appeal Resolution Date: Not reported Disposition Status Date: Not reported Disposition Status: Not reported Disposition Status Description: Not reported

Distance Elevation Site

Site Database(s) EPA ID Number

UNIVERSITY PLATING CO (Continued)

1000431658

EDR ID Number

Consent/Final Order Sequence Number:Not reported

Consent/Final Order Respondent Name: Not reported Consent/Final Order Lead Agency: Not reported

Enforcement Type: Not reported

Enforcement Responsible Person: Not reported Enforcement Responsible Sub-Organization: Not reported

SEP Sequence Number: Not reported

SEP Expenditure Amount: Not reported SEP Scheduled Completion Date: Not reported SEP Actual Date: Not reported SEP Defaulted Date: Not reported Not reported SEP Type: SEP Type Description: Not reported Proposed Amount: Not reported Final Monetary Amount: Not reported Paid Amount: Not reported Not reported Final Count: Final Amount: Not reported

Found Violation: Yes
Agency Which Determined Violation: State

Violation Short Description: Generators - Records/Reporting

Date Violation was Determined: 2015-11-09 00:00:00.0

Actual Return to Compliance Date: Not reported Return to Compliance Qualifier: Not reported Violation Responsible Agency: State Scheduled Compliance Date: Not reported Enforcement Identifier: Not reported Date of Enforcement Action: Not reported Enforcement Responsible Agency: Not reported Enforcement Docket Number: Not reported **Enforcement Attorney:** Not reported Corrective Action Component: Not reported Appeal Initiated Date: Not reported Appeal Resolution Date: Not reported Disposition Status Date: Not reported **Disposition Status:** Not reported Disposition Status Description: Not reported

Consent/Final Order Sequence Number:Not reported

Consent/Final Order Respondent Name: Not reported Consent/Final Order Lead Agency: Not reported

Enforcement Type: Not reported

Enforcement Responsible Person:

Enforcement Responsible Sub-Organization:

Not reported
Not reported

SEP Sequence Number: Not reported

SEP Expenditure Amount: Not reported SEP Scheduled Completion Date: Not reported SEP Actual Date: Not reported SEP Defaulted Date: Not reported Not reported SEP Type: SEP Type Description: Not reported Proposed Amount: Not reported Final Monetary Amount: Not reported Paid Amount: Not reported Final Count: Not reported Final Amount: Not reported

Distance
Elevation Site

Site Database(s) EPA ID Number

UNIVERSITY PLATING CO (Continued)

1000431658

EDR ID Number

Evaluation Action Summary:

Evaluation Date: 2003-07-14 00:00:00.0 Evaluation Responsible Agency: State Contractor/Grantee

Found Violation: Yes

Evaluation Type Description: COMPLIANCE EVALUATION INSPECTION ON-SITE

Evaluation Responsible Person Identifier: Not reported Evaluation Responsible Sub-Organization: Not reported

Actual Return to Compliance Date: 2003-07-24 00:00:00.0

Scheduled Compliance Date:

Date of Request:

Date Response Received:

Request Agency:

Former Citation:

Not reported

Not reported

Not reported

Not reported

Evaluation Date: 2015-11-09 00:00:00.0

Evaluation Responsible Agency: State Found Violation: Yes

Evaluation Type Description: COMPLIANCE EVALUATION INSPECTION ON-SITE

Evaluation Responsible Person Identifier: Not reported Evaluation Responsible Sub-Organization: Not reported Actual Return to Compliance Date: Not reported Not reported Scheduled Compliance Date: Date of Request: Not reported Date Response Received: Not reported Request Agency: Not reported Former Citation: Not reported

Evaluation Date: 2019-01-16 00:00:00.0

Evaluation Responsible Agency: State Found Violation: Yes

Evaluation Type Description: COMPLIANCE EVALUATION INSPECTION ON-SITE

Evaluation Responsible Person Identifier: Not reported Evaluation Responsible Sub-Organization: Not reported

Actual Return to Compliance Date: 2019-02-14 00:00:00.0

Scheduled Compliance Date:

Date of Request:

Not reported

Not reported

Not reported

Not reported

Not reported

Not reported

Request Agency:

Not reported

Not reported

Not reported

Not reported

Evaluation Date: 2015-11-09 00:00:00.0

Evaluation Responsible Agency: State Found Violation: Yes

Evaluation Type Description: COMPLIANCE EVALUATION INSPECTION ON-SITE

Evaluation Responsible Person Identifier: Not reported Evaluation Responsible Sub-Organization: Not reported Actual Return to Compliance Date: Not reported Scheduled Compliance Date: Not reported Date of Request: Not reported Date Response Received: Not reported Request Agency: Not reported Former Citation: Not reported

Evaluation Date: 2015-11-09 00:00:00.0

Evaluation Responsible Agency: State Found Violation: Yes

Evaluation Type Description: COMPLIANCE EVALUATION INSPECTION ON-SITE

Distance Elevation Site EDR ID Number

Database(s) EPA ID Number

UNIVERSITY PLATING CO (Continued)

1000431658

Evaluation Responsible Person Identifier: Not reported Evaluation Responsible Sub-Organization: Not reported Actual Return to Compliance Date: Not reported Scheduled Compliance Date: Not reported Date of Request: Not reported Date Response Received: Not reported Request Agency: Not reported Former Citation: Not reported

Evaluation Date: 2019-01-16 00:00:00.0

Evaluation Responsible Agency: State Found Violation: Yes

Evaluation Type Description: COMPLIANCE EVALUATION INSPECTION ON-SITE

Evaluation Responsible Person Identifier: Not reported Evaluation Responsible Sub-Organization: Not reported

Actual Return to Compliance Date: 2019-02-13 00:00:00.0

Scheduled Compliance Date:

Date of Request:

Not reported

Not reported

Not reported

Not reported

Not reported

Not reported

Request Agency:

Not reported

Former Citation:

Not reported

Evaluation Date: 2019-01-16 00:00:00.0

Evaluation Responsible Agency: State Found Violation: Yes

Evaluation Type Description: COMPLIANCE EVALUATION INSPECTION ON-SITE

Evaluation Responsible Person Identifier: Not reported Evaluation Responsible Sub-Organization: Not reported

Actual Return to Compliance Date: 2019-02-14 00:00:00.0

Scheduled Compliance Date:

Date of Request:

Not reported

Not reported

Not reported

Not reported

Not reported

Not reported

Request Agency:

Not reported

Not reported

Not reported

Not reported

Evaluation Date: 2006-03-08 00:00:00.0 Evaluation Responsible Agency: State Contractor/Grantee

Found Violation: Yes

Evaluation Type Description: COMPLIANCE EVALUATION INSPECTION ON-SITE

Evaluation Responsible Person Identifier: Not reported Evaluation Responsible Sub-Organization: Not reported

Actual Return to Compliance Date: 2006-03-29 00:00:00.0

Scheduled Compliance Date:

Date of Request:

Not reported

Date Response Received:

Request Agency:

Former Citation:

Not reported

Not reported

Not reported

Evaluation Date: 2019-01-16 00:00:00.0

Evaluation Responsible Agency: State Found Violation: Yes

Evaluation Type Description: COMPLIANCE EVALUATION INSPECTION ON-SITE

Evaluation Responsible Person Identifier: Not reported Evaluation Responsible Sub-Organization: Not reported

Actual Return to Compliance Date: 2019-02-14 00:00:00.0

Scheduled Compliance Date: Not reported Date of Request: Not reported

Distance

Elevation Site Database(s) EPA ID Number

UNIVERSITY PLATING CO (Continued)

1000431658

EDR ID Number

Date Response Received:
Request Agency:
Not reported
Former Citation:
Not reported
Not reported

Evaluation Date: 2019-01-16 00:00:00.0

Evaluation Responsible Agency: State Found Violation: Yes

Evaluation Type Description: COMPLIANCE EVALUATION INSPECTION ON-SITE

Evaluation Responsible Person Identifier: Not reported Evaluation Responsible Sub-Organization: Not reported

Actual Return to Compliance Date: 2019-02-14 00:00:00.0

Scheduled Compliance Date:

Date of Request:

Not reported

Not reported

Not reported

Not reported

Not reported

Not reported

Request Agency:

Not reported

Not reported

Not reported

Not reported

Evaluation Date: 2015-11-09 00:00:00.0

Evaluation Responsible Agency: State Found Violation: Yes

Evaluation Type Description: COMPLIANCE EVALUATION INSPECTION ON-SITE

Evaluation Responsible Person Identifier: Not reported Evaluation Responsible Sub-Organization: Not reported Actual Return to Compliance Date: Not reported Scheduled Compliance Date: Not reported Date of Request: Not reported Date Response Received: Not reported Request Agency: Not reported Former Citation: Not reported

Evaluation Date: 2015-11-09 00:00:00.0

Evaluation Responsible Agency: State Found Violation: Yes

Evaluation Type Description: COMPLIANCE EVALUATION INSPECTION ON-SITE

Evaluation Responsible Person Identifier: Not reported Evaluation Responsible Sub-Organization: Not reported Actual Return to Compliance Date: Not reported Scheduled Compliance Date: Not reported Date of Request: Not reported Date Response Received: Not reported Request Agency: Not reported Not reported Former Citation:

ENVIROSTOR:

Name: UNIVERSITY PLATING CO. Address: 650 UNIVERSITY AVENUE City,State,Zip: SAN JOSE, CA 95110

Facility ID: 71002255

Status: Inactive - Needs Evaluation

Status Date: Not reported
Site Code: Not reported
Site Type: Tiered Permit
Site Type Detailed: Tiered Permit
Acres: Not reported

NPL: NO

Regulatory Agencies: NONE SPECIFIED

Direction Distance

Elevation Site Database(s) EPA ID Number

UNIVERSITY PLATING CO (Continued)

1000431658

EDR ID Number

Lead Agency: NONE SPECIFIED Program Manager: Not reported Supervisor: Not reported Division Branch: Cleanup Berkeley

Assembly: 27 Senate: 15

Special Program: Not reported

Restricted Use: NO

Site Mgmt Req: NONE SPECIFIED Funding: Not reported Latitude: 37.34370 Longitude: -121.9161

APN: NONE SPECIFIED
Past Use: NONE SPECIFIED
Potential COC: NONE SPECIFIED
Confirmed COC: NONE SPECIFIED
Potential Description: NONE SPECIFIED
Alias Name: CAD009112269

Alias Type: EPA Identification Number

Alias Name: 110002634944 Alias Type: EPA (FRS #) Alias Name: 71002255

Alias Type: Envirostor ID Number

Completed Info:

Completed Area Name: Not reported
Completed Sub Area Name: Not reported
Completed Document Type: Not reported
Completed Date: Not reported
Comments: Not reported
Not reported

Future Area Name: Not reported Future Sub Area Name: Not reported Future Document Type: Not reported Future Due Date: Not reported Not reported Schedule Area Name: Not reported Schedule Sub Area Name: Schedule Document Type: Not reported Schedule Due Date: Not reported Not reported Schedule Revised Date:

CERS HAZ WASTE:

Name: UNIVERSITY PLATING
Address: 650 UNIVERSITY AV
City,State,Zip: SAN JOSE, CA 95110

 Site ID:
 79175

 CERS ID:
 10354795

CERS Description: Hazardous Waste Generator

Name: UNIVERSITY PLATING
Address: 650 UNIVERSITY AV
City,State,Zip: SAN JOSE, CA 95110

 Site ID:
 79175

 CERS ID:
 10354795

CERS Description: Hazardous Waste Onsite Treatment

Direction Distance

Elevation Site Database(s) EPA ID Number

UNIVERSITY PLATING CO (Continued)

1000431658

EDR ID Number

CUPA SANTA CLARA:

Name: UNIVERSITY PLATING
Address: 650 UNIVERSITY AV
City,State,Zip: SAN JOSE, CA 95110
Region: SANTA CLARA

PE#: 2261

Program Description: PERMIT BY RULE (PBR)

 Latitude:
 37.343856

 Longitude:
 -121.915824

 Record ID:
 PR0364987

 Facility ID:
 FA0210518

Name: UNIVERSITY PLATING
Address: 650 UNIVERSITY AV
City,State,Zip: SAN JOSE, CA 95110
Region: SANTA CLARA

PE#: 2261

Program Description: PERMIT BY RULE (PBR)

 Latitude:
 37.343856

 Longitude:
 -121.915824

 Record ID:
 PR0402342

 Facility ID:
 FA0210518

Name: UNIVERSITY PLATING
Address: 650 UNIVERSITY AV
City,State,Zip: SAN JOSE, CA 95110
Region: SANTA CLARA
PE#: Not reported

Program Description: GENERATES 5 TO <25 TONS/YR (RCRA LQG)

 Latitude:
 37.343856

 Longitude:
 -121.915824

 Record ID:
 PR0313137

 Facility ID:
 FA0210518

Name: UNIVERSITY PLATING
Address: 650 UNIVERSITY AV
City,State,Zip: SAN JOSE, CA 95110
Region: SANTA CLARA
PE#: Not reported

Program Description: HMBP FACILITY, 10-15 CHEMICALS

 Latitude:
 37.343856

 Longitude:
 -121.915824

 Record ID:
 PR0396605

 Facility ID:
 FA0210518

NPDES:

Name:UNIVERSITY PLATING COAddress:650 UNIVERSITY AVECity,State,Zip:SAN JOSE, CA 95110

Facility Status: Active
NPDES Number: CAS000001
Region: 2
Agency Number: 0

Regulatory Measure ID: 412287
Place ID: Not reported
Order Number: 97-03-DWQ

Distance Elevation

Site Database(s) EPA ID Number

UNIVERSITY PLATING CO (Continued)

1000431658

EDR ID Number

WDID: 2 431023029 Regulatory Measure Type: Enrollee Program Type: Industrial Adoption Date Of Regulatory Measure: Not reported Effective Date Of Regulatory Measure: 02/23/2011 Termination Date Of Regulatory Measure: Not reported Expiration Date Of Regulatory Measure: Not reported Discharge Address: 650 University Ave Discharge Name: University Plating Co

Discharge City: San Jose Discharge State: California Discharge Zip: 95110 Status: Not reported Status Date: Not reported Operator Name: Not reported Operator Address: Not reported Not reported Operator City: Operator State: Not reported Operator Zip: Not reported

NPDES as of 03/2018:

Contact Title:

Contact Phone:
Contact Phone Ext:

NPDES Number: Not reported Status: Not reported Agency Number: Not reported Not reported

Region: Regulatory Measure ID: 412287 Order Number: Not reported Industrial Regulatory Measure Type: Place ID: Not reported WDID: 2 431023029 Program Type: Not reported Adoption Date Of Regulatory Measure: Not reported Effective Date Of Regulatory Measure: Not reported **Expiration Date Of Regulatory Measure:** Not reported Termination Date Of Regulatory Measure: Not reported Not reported Discharge Name: Discharge Address: Not reported Discharge City: Not reported Discharge State: Not reported Discharge Zip: Not reported Received Date: 02/23/2011 Processed Date: 02/23/2011 Status: Active Status Date: 02/23/2011 Place Size: 6500 Place Size Unit: SqFt Contact: Carter Hane

Contact Email: carterhane@hotmail.com
Operator Name: University Plating Co
Operator Address: 650 University Ave

President 408-292-2140

Not reported

Operator City: San Jose
Operator State: California
Operator Zip: 95110
Operator Contact: Carter Hane
Operator Contact Title: President

MAP FINDINGS Map ID Direction

Distance

EDR ID Number Elevation Site Database(s) **EPA ID Number**

UNIVERSITY PLATING CO (Continued)

1000431658

Operator Contact Phone: 408-292-2140 Operator Contact Phone Ext: Not reported

carterhane@hotmail.com Operator Contact Email:

Operator Type: **Private Business** Developer: Not reported Developer Address: Not reported Not reported Developer City: Developer State: California Developer Zip: Not reported **Developer Contact:** Not reported **Developer Contact Title:** Not reported Constype Linear Utility Ind: Not reported **Emergency Phone:** Not reported **Emergency Phone Ext:** Not reported Constype Above Ground Ind: Not reported Constype Below Ground Ind: Not reported Constype Cable Line Ind: Not reported Constype Comm Line Ind: Not reported Constype Commertial Ind: Not reported Constype Electrical Line Ind: Not reported Constype Gas Line Ind: Not reported Constype Industrial Ind: Not reported Constype Other Description: Not reported Constype Other Ind: Not reported Constype Recons Ind: Not reported Constype Residential Ind: Not reported Constype Transport Ind: Not reported Constype Utility Description: Not reported Constype Utility Ind: Not reported Constype Water Sewer Ind: Not reported

Dir Discharge Uswater Ind:

Receiving Water Name: San Francisco Bay Certifier: Carter Hane Certifier Title: President 05-MAY-15 Certification Date:

Primary Sic: 3471-Electroplating, Plating, Polishing, Anodizing, and Coloring

Secondary Sic: Not reported **Tertiary Sic:** Not reported

CAS000001 NPDES Number: Active Status: Agency Number: 0 Region: 2 Regulatory Measure ID: 412287 Order Number: 97-03-DWQ Regulatory Measure Type: Enrollee Place ID: Not reported WDID: 2 431023029 Program Type: Industrial Adoption Date Of Regulatory Measure: Not reported Effective Date Of Regulatory Measure: 02/23/2011 Expiration Date Of Regulatory Measure: Not reported Not reported Termination Date Of Regulatory Measure:

Discharge Name: University Plating Co Discharge Address: 650 University Ave

Discharge City: San Jose Discharge State: California

Distance Elevation Sit

Site Database(s) EPA ID Number

UNIVERSITY PLATING CO (Continued)

1000431658

EDR ID Number

Discharge Zip: 95110 Received Date: Not reported Processed Date: Not reported Status: Not reported Status Date: Not reported Place Size: Not reported Not reported Place Size Unit: Contact: Not reported Not reported Contact Title: Contact Phone: Not reported Contact Phone Ext: Not reported Contact Email: Not reported Operator Name: Not reported Operator Address: Not reported Operator City: Not reported Operator State: Not reported Not reported Operator Zip: **Operator Contact:** Not reported Operator Contact Title: Not reported Operator Contact Phone: Not reported Operator Contact Phone Ext: Not reported Operator Contact Email: Not reported Not reported Operator Type: Developer: Not reported Developer Address: Not reported Developer City: Not reported Developer State: Not reported Developer Zip: Not reported **Developer Contact:** Not reported Not reported **Developer Contact Title:** Constype Linear Utility Ind: Not reported **Emergency Phone:** Not reported Emergency Phone Ext: Not reported Constype Above Ground Ind: Not reported Not reported Constype Below Ground Ind: Constype Cable Line Ind: Not reported Constype Comm Line Ind: Not reported Constype Commertial Ind: Not reported Constype Electrical Line Ind: Not reported Constype Gas Line Ind: Not reported Constype Industrial Ind: Not reported Constype Other Description: Not reported Constype Other Ind: Not reported Constype Recons Ind: Not reported Constype Residential Ind: Not reported Constype Transport Ind: Not reported Constype Utility Description: Not reported Constype Utility Ind: Not reported Constype Water Sewer Ind: Not reported Not reported Dir Discharge Uswater Ind: Receiving Water Name: Not reported Certifier: Not reported Certifier Title: Not reported Certification Date: Not reported Primary Sic: Not reported Secondary Sic: Not reported Tertiary Sic: Not reported

Distance Elevation Site

Site Database(s) EPA ID Number

UNIVERSITY PLATING CO (Continued)

1000431658

EDR ID Number

Name: UNIVERSITY PLATING CO
Address: 650 UNIVERSITY AVE
City,State,Zip: SAN JOSE, CA 95110
Facility Status: Not reported

NPDES Number: Not reported Not reported Region: Not reported Agency Number: Regulatory Measure ID: Not reported Place ID: Not reported Order Number: Not reported WDID: 2 431023029 Regulatory Measure Type: Industrial Program Type: Not reported Adoption Date Of Regulatory Measure: Not reported Effective Date Of Regulatory Measure: Not reported Termination Date Of Regulatory Measure: Not reported Expiration Date Of Regulatory Measure: Not reported Discharge Address: Not reported Discharge Name: Not reported Discharge City: Not reported Discharge State: Not reported Discharge Zip: Not reported Status: Active Status Date: 02/23/2011

Operator Name: University Plating Co Operator Address: 650 University Ave

Operator City: San Jose
Operator State: California
Operator Zip: 95110

NPDES as of 03/2018:

Place Size Unit:

NPDES Number: Not reported Status: Not reported Agency Number: Not reported

Region: 2
Regulatory Measure ID: 412287
Order Number: Not reported
Regulatory Measure Type: Industrial
Place ID: Not reported

WDID: 2 431023029 Program Type: Not reported Adoption Date Of Regulatory Measure: Not reported Effective Date Of Regulatory Measure: Not reported Expiration Date Of Regulatory Measure: Not reported Not reported Termination Date Of Regulatory Measure: Discharge Name: Not reported Discharge Address: Not reported Discharge City: Not reported Discharge State: Not reported Discharge Zip: Not reported 02/23/2011 Received Date: Processed Date: 02/23/2011 Status: Active 02/23/2011 Status Date: Place Size: 6500

Contact: Carter Hane Contact Title: President

SqFt

Direction Distance

Elevation Site Database(s) EPA ID Number

UNIVERSITY PLATING CO (Continued)

1000431658

EDR ID Number

Contact Phone: 408-292-2140
Contact Phone Ext: Not reported

Contact Email: carterhane@hotmail.com
Operator Name: University Plating Co
Operator Address: 650 University Ave

Operator City:
Operator State:
Operator State:
Operator Zip:
Operator Contact:
Operator Contact:
Operator Contact Title:
Operator Contact Phone:
Operator Contact Phone Ext:

Operator Contact Email: carterhane@hotmail.com

Operator Type: **Private Business** Developer: Not reported Developer Address: Not reported Developer City: Not reported Developer State: California Developer Zip: Not reported **Developer Contact:** Not reported **Developer Contact Title:** Not reported Constype Linear Utility Ind: Not reported **Emergency Phone:** Not reported **Emergency Phone Ext:** Not reported Constype Above Ground Ind: Not reported Constype Below Ground Ind: Not reported Constype Cable Line Ind: Not reported Constype Comm Line Ind: Not reported Constype Commertial Ind: Not reported Constype Electrical Line Ind: Not reported Constype Gas Line Ind: Not reported Constype Industrial Ind: Not reported Constype Other Description: Not reported Constype Other Ind: Not reported Constype Recons Ind: Not reported Constype Residential Ind: Not reported Not reported Constype Transport Ind: Constype Utility Description: Not reported Constype Utility Ind: Not reported

Dir Discharge Uswater Ind: N

Constype Water Sewer Ind:

Receiving Water Name:

Certifier:

Certifier Title:

Certification Date:

San Francisco Bay
Carter Hane
President
05-MAY-15

Primary Sic: 3471-Electroplating, Plating, Polishing, Anodizing, and Coloring

Not reported

Secondary Sic: Not reported Tertiary Sic: Not reported

 NPDES Number:
 CAS000001

 Status:
 Active

 Agency Number:
 0

 Region:
 2

 Regulatory Measure ID:
 412287

 Order Number:
 97-03-DWQ

 Regulatory Measure Type:
 Enrollee

 Place ID:
 Not reported

Distance Elevation Site

Site Data

EDR ID Number Database(s) EPA ID Number

UNIVERSITY PLATING CO (Continued)

1000431658

WDID: 2 431023029 Program Type: Industrial Adoption Date Of Regulatory Measure: Not reported Effective Date Of Regulatory Measure: 02/23/2011 **Expiration Date Of Regulatory Measure:** Not reported Termination Date Of Regulatory Measure: Not reported Discharge Name: University Plating Co Discharge Address: 650 University Ave

Discharge City: San Jose Discharge State: California Discharge Zip: 95110 Not reported Received Date: Processed Date: Not reported Status: Not reported Status Date: Not reported Place Size: Not reported Place Size Unit: Not reported Contact: Not reported Contact Title: Not reported Contact Phone: Not reported Contact Phone Ext: Not reported Contact Email: Not reported Operator Name: Not reported Operator Address: Not reported Operator City: Not reported Operator State: Not reported Operator Zip: Not reported **Operator Contact:** Not reported Operator Contact Title: Not reported **Operator Contact Phone:** Not reported Operator Contact Phone Ext: Not reported Operator Contact Email: Not reported Operator Type: Not reported Developer: Not reported Developer Address: Not reported Developer City: Not reported Developer State: Not reported Developer Zip: Not reported **Developer Contact:** Not reported **Developer Contact Title:** Not reported Constype Linear Utility Ind: Not reported **Emergency Phone:** Not reported **Emergency Phone Ext:** Not reported Constype Above Ground Ind: Not reported Constype Below Ground Ind: Not reported Constype Cable Line Ind: Not reported Constype Comm Line Ind: Not reported Constype Commertial Ind: Not reported Constype Electrical Line Ind: Not reported Not reported Constype Gas Line Ind: Constype Industrial Ind: Not reported Constype Other Description: Not reported Constype Other Ind: Not reported Constype Recons Ind: Not reported Constype Residential Ind: Not reported Constype Transport Ind: Not reported Constype Utility Description: Not reported

Elevation Site

Distance

Site Database(s) EPA ID Number

UNIVERSITY PLATING CO (Continued)

1000431658

EDR ID Number

Constype Utility Ind: Not reported Constype Water Sewer Ind: Not reported Dir Discharge Uswater Ind: Not reported Receiving Water Name: Not reported Certifier: Not reported Certifier Title: Not reported Certification Date: Not reported Primary Sic: Not reported Secondary Sic: Not reported **Tertiary Sic:** Not reported

Name:UNIVERSITY PLATING COAddress:650 UNIVERSITY AVECity,State,Zip:SAN JOSE, CA 95110

Facility Status: Active
NPDES Number: CAS000001

 Region:
 2

 Agency Number:
 0

 Regulatory Measure ID:
 501775

 Place ID:
 Not reported

 Order Number:
 97-03-DWQ

 WDID:
 2 43NEC004517

 Pegulatory Measure Type:
 Enrolled

Regulatory Measure Type: Enrollee Program Type: Industrial Adoption Date Of Regulatory Measure: Not reported Effective Date Of Regulatory Measure: 09/20/2018 Termination Date Of Regulatory Measure: Not reported Expiration Date Of Regulatory Measure: Not reported Discharge Address: 650 University Ave Discharge Name: University Plating Co

Discharge City: San Jose Discharge State: California Discharge Zip: 95110 Status: Not reported Not reported Status Date: Operator Name: Not reported Operator Address: Not reported Operator City: Not reported Not reported Operator State: Operator Zip: Not reported

Name:UNIVERSITY PLATING COAddress:650 UNIVERSITY AVECity,State,Zip:SAN JOSE, CA 95110

Facility Status: Not reported NPDES Number: Not reported Region: Not reported Agency Number: Not reported Regulatory Measure ID: Not reported Not reported Place ID: Order Number: Not reported WDID: 2 43NEC004517 Regulatory Measure Type: Industrial Program Type: Not reported Adoption Date Of Regulatory Measure: Not reported Effective Date Of Regulatory Measure: Not reported

Direction Distance

Elevation Site Database(s) EPA ID Number

UNIVERSITY PLATING CO (Continued)

1000431658

EDR ID Number

Termination Date Of Regulatory Measure: Not reported Expiration Date Of Regulatory Measure: Not reported Discharge Address: Not reported Discharge Name: Not reported Discharge City: Not reported Discharge State: Not reported Discharge Zip: Not reported Status: Active Status Date: 09/20/2018

Operator Name: University Plating Co
Operator Address: 650 University Ave
Operator City: San Jose

Operator City: San Jose
Operator State: California
Operator Zip: 95110

SAN JOSE HAZMAT:

Name: UNIVERSITY PLATING Address: 650 UNIVERSITY AV 1 City,State,Zip: SAN JOSE, CA 95110

Region: SAN JOSE File Num: 401563

Class: Metal Plating and Fabrication

CIWQS:

Name: UNIVERSITY PLATING CO
Address: 650 UNIVERSITY AVE
City,State,Zip: SAN JOSE, CA 95110
Agency: University Plating Co

Agency Address: 650 University Ave, San Jose, CA 95110

Place/Project Type: Industrial - Electroplating, Plating, Polishing, Anodizing, and

Coloring

SIC/NAICS: 3471
Region: 2
Program: INDSTW
Regulatory Measure Status: Active

Regulatory Measure Type: Storm water industrial Order Number: 2014-0057-DWQ WDID: 2 431023029 NPDES Number: CAS000001 Adoption Date: Not reported Effective Date: 02/23/2011 Termination Date: Not reported Expiration/Review Date: Not reported Not reported Design Flow: Major/Minor: Not reported Complexity: Not reported TTWQ: Not reported Enforcement Actions within 5 years: 0

Violations within 5 years: 0
Latitude: 37.34397
Longitude: -121.91594

Name: UNIVERSITY PLATING CO
Address: 650 UNIVERSITY AVE
City,State,Zip: SAN JOSE, CA 95110
Agency: University Plating Co

Direction
Distance

Elevation Site Database(s) EPA ID Number

UNIVERSITY PLATING CO (Continued)

SIC/NAICS:

1000431658

EDR ID Number

Agency Address: 650 University Ave, San Jose, CA 95110

Place/Project Type: Industrial - Electroplating, Plating, Polishing, Anodizing, and

Coloring 3471

Region: 2
Program: INDSTW
Regulatory Measure Status: Active

Regulatory Measure Type: Storm water industrial Order Number: 2014-0057-DWQ WDID: 2 43NEC004517 NPDES Number: CAS000001 Adoption Date: Not reported Effective Date: 09/20/2018 Termination Date: Not reported Expiration/Review Date: Not reported Design Flow: Not reported Major/Minor: Not reported Complexity: Not reported TTWQ: Not reported

Enforcement Actions within 5 years: 0
Violations within 5 years: 0
Latitude: 37.34372
Longitude: -121.91553

CERS:

Name: UNIVERSITY PLATING CO Address: 650 UNIVERSITY AVE City,State,Zip: SAN JOSE, CA 95110

 Site ID:
 545465

 CERS ID:
 808077

CERS Description: Industrial Facility Storm Water

Violations:

Site ID: 545465

Site Name: University Plating Co

Violation Date: 7/2/2011

Citation: 2014-0057-DWQ - Industrial General Permit

Violation Description: SW - Late Report

Violation Notes: Failure to submit the 2010-11 Annual Report by the July 1st due date.

Violation Division: Water Boards
Violation Program: INDSTW
Violation Source: SMARTS

Enforcement Action:

Site ID: 545465

Site Name: University Plating Co Site Address: 650 UNIVERSITY AVE

 Site City:
 SAN JOSE

 Site Zip:
 95110

 Enf Action Date:
 08-31-2011

Enf Action Type: Expedited Payment Letter Enf Action Description: Expedited Payment Letter

Enf Action Notes: NOV for Late 2010-11 Annual Report and EPL settlement.

Enf Action Division: Water Boards
Enf Action Program: INDSTW
Enf Action Source: SMARTS

MAP FINDINGS Map ID

Direction Distance

EDR ID Number Elevation Site Database(s) **EPA ID Number**

UNIVERSITY PLATING CO (Continued)

1000431658

Coordinates:

Site ID: 545465

University Plating Co Facility Name:

Env Int Type Code: **SMSWIND** Program ID: 808077 Coord Name: Not reported Ref Point Type Desc: Unknown 37.343970 Latitude: Longitude: -121.915940

Affiliation:

Owner/Operator Affiliation Type Desc: **Entity Name:** University Plating Co

Entity Title: Operator

Affiliation Address: 650 University Ave

Affiliation City: San Jose Affiliation State: CA

Affiliation Country: Not reported Affiliation Zip: 95110 Affiliation Phone: Not reported

Name: UNIVERSITY PLATING CO Address: 650 UNIVERSITY AVE City,State,Zip: SAN JOSE, CA 95110

Site ID: 545465 CERS ID: 867141

CERS Description: Industrial Facility Storm Water

Violations:

Site ID: 545465

Site Name: University Plating Co

Violation Date: 7/2/2011

2014-0057-DWQ - Industrial General Permit Citation:

Violation Description: SW - Late Report

Failure to submit the 2010-11 Annual Report by the July 1st due date. Violation Notes:

Violation Division: Water Boards Violation Program: **INDSTW SMARTS** Violation Source:

Enforcement Action:

Site ID: 545465

Site Name: University Plating Co 650 UNIVERSITY AVE Site Address:

Site City: SAN JOSE Site Zip: 95110 Enf Action Date: 08-31-2011

Enf Action Type: **Expedited Payment Letter** Enf Action Description: **Expedited Payment Letter**

Enf Action Notes: NOV for Late 2010-11 Annual Report and EPL settlement.

Enf Action Division: Water Boards **INDSTW** Enf Action Program: Enf Action Source: **SMARTS**

Coordinates:

Site ID: 545465

Distance

Elevation Site Database(s) EPA ID Number

UNIVERSITY PLATING CO (Continued)

1000431658

EDR ID Number

Facility Name: University Plating Co

Env Int Type Code: SMSWIND
Program ID: 808077
Coord Name: Not reported
Ref Point Type Desc: Unknown
Latitude: 37.343970
Longitude: -121.915940

Affiliation:

Affiliation Type Desc: Owner/Operator
Entity Name: University Plating Co

Entity Title: Operator

Affiliation Address: 650 University Ave

Affiliation City: San Jose
Affiliation State: CA

Affiliation Country: Not reported
Affiliation Zip: 95110
Affiliation Phone: Not reported

Name: UNIVERSITY PLATING
Address: 650 UNIVERSITY AV
City,State,Zip: SAN JOSE, CA 95110

Site ID: 79175 CERS ID: 10354795

CERS Description: Chemical Storage Facilities

Violations:

Site ID: 79175

Site Name: UNIVERSITY PLATING

Violation Date: 11/9/2015

Citation: 22 CCR 15 66265.16 - California Code of Regulations, Title 22, Chapter

15, Section(s) 66265.16

Violation Description: Failure to provide employees within the first six months after the

date of their employment, or assignment to the facility, or to work unsupervised, or to a new position at a facility with hazardous waste training to ensure employees are competent in the following areas: hazardous waste management procedures (including contingency plan implementation) relevant to the positions in which they are employed, emergency response and emergency equipment, and procedures for using, inspecting, repairing, and replacing facility emergency and monitoring

requipment. In addition, the owner/operator shall ensure facility personnel take part in an annual review of the initial training and training records training records on current personnel shall be kept until closure of the facility. Training records on former employees shall be kept for at least three years from the date the employee last worked at the facility. The records shall include the following: the job title for each position at the facility related to hazardous waste management, and the name of the employee filling each job; a written job description for each position, duties of facility personnel

assigned to each position, and a written description of the type and amount of both introductory and continuing training that will be given

to each person filling a position.

Violation Notes: Training record indicates that hazardous waste training will be

provided by an outside vendor every 3 years. last noted exterior

provider training was by Du-All Safety in 2009.

Violation Division: Santa Clara County Environmental Health

Distance Elevation Sit

ion Site Database(s) EPA ID Number

UNIVERSITY PLATING CO (Continued)

1000431658

EDR ID Number

Violation Program: HWLQG Violation Source: CERS

Site ID: 79175

Site Name: UNIVERSITY PLATING

Violation Date: 11/9/2015

Citation: HSC 6.5 Multiple - California Health and Safety Code, Chapter 6.5,

Section(s) Multiple

Violation Description: Tiered Permitting Program - Operations/Maintenance - General Violation Notes: Chromate system utilizes addition of metabisulfite to reduce Cr6+ to

Cr3+. Addition of chemicals is done manually, where regulations

require automated addition.

Violation Division: Santa Clara County Environmental Health

Violation Program: PBR
Violation Source: CERS

Site ID: 79175

Site Name: UNIVERSITY PLATING

Violation Date: 1/16/2019

Citation: 22 CCR 15 66265.16 - California Code of Regulations, Title 22, Chapter

15, Section(s) 66265.16

Violation Description: Failure to provide employees with hazardous waste training program of

class room instructions or on-the-job training within the first six months after the date of their employment or assignment to a facility, or to a new position at a facility and annually thereafter. Training records on current personnel shall be kept until closure of the facility and for former employees the record shall be kept for at least three years from the date the employee last worked at the facility. The records shall include the following: the job title for each position at the facility related to hazardous waste management, and the name of the employee filling each job; a written job description for each position, duties of facility personnel assigned to each position, and a written description of the type and amount of

person filling a position.

Violation Notes: Returned to compliance on 02/14/2019. Facility relies on training

indication/plan included in the template contingency/emergency plan, but as a LQG, this template version does not address all the items noted below. Please develop a comprehensive training matrix that

both introductory and continuing training that will be given to each

addresses the items below.

Violation Division: Santa Clara County Environmental Health

Violation Program: HWLQG Violation Source: CERS

Site ID: 79175

Site Name: UNIVERSITY PLATING

Violation Date: 1/16/2019

Citation: 22 CCR 15 66265.52 - California Code of Regulations, Title 22, Chapter

15, Section(s) 66265.52

Violation Description: Failure to include all of the following in the Contingency Plan:

description of actions personnel will take in response to a release or emergency, arrangements with local authorities, list of emergency coordinators including name, addresses & phone numbers, list of emergency equipment and their physical description, location and capabilities,- evacuation plan, and OES phone number. (If the owner or

operator has already prepared a Spill Prevention, Control, and

Countermeasures (SPCC) Plan or some other emergency or contingency

Distance EDR ID Number Elevation Site EDR ID Number Database(s) EPA ID Number

UNIVERSITY PLATING CO (Continued)

1000431658

plan, the owner or operator need only amend that plan to incorporate

hazardous waste management provisions.)

Violation Notes: Returned to compliance on 02/14/2019. Contingency plan posted to CERS

does not indicate the emergency contacts. Versions onsite do, but are old format/version and lack other information. PLEASE UPDATE ONLINE

VERSION TO ADD EMERGENCY CONTACTS.

Violation Division: Santa Clara County Environmental Health

Violation Program: HWLQG Violation Source: CERS

Site ID: 79175

Site Name: UNIVERSITY PLATING

Violation Date: 11/9/2015

Citation: 22 CCR 45 67450.3(c)(8) - California Code of Regulations, Title 22,

Chapter 45, Section(s) 67450.3(c)(8)

Violation Description: Failure to maintain, reproduce, and provide the following documents at

the facility where the FTU is operating: 1) The waste analysis plan for the treatment operation; 2) The written inspection schedule; 3) All training documents; 4) The contingency plan; 5) A copy of the most

recent treatment notification and a copy of the most recent

acknowledgement received from the Department, CUPA or authorized agency; 6) A copy of any local Air District permit and other permits required for the operation of the FTU; 7) A copy of the closure plan; 8) A copy of documents related to the environmental investigation and any cleanup, abatement or other necessary remedial action taken; and 9) Documentation of any convictions, judgments, settlements, or orders

resulting from any action by any local, State, or federal

environmental or public health enforcement agency concerning the

operation of the facility within the last three years, as the

documents would be available under the California Public Records Act. Waste analysis plan was not available on day of inspection. This was a

repeat violation from the prior inspection.

Violation Division: Santa Clara County Environmental Health

Violation Program: PBR
Violation Source: CERS

Violation Notes:

Site ID: 79175

Site Name: UNIVERSITY PLATING

Violation Date: 1/16/2019

Citation: 22 CCR 15 66265.173 - California Code of Regulations, Title 22,

Chapter 15, Section(s) 66265.173

Violation Description: Failure to meet the following container management requirements: (a) A

container holding hazardous waste must always be closed during storage, except when it is necessary to add or remove waste. (b) A container holding hazardous waste must not be opened, handled, or stored in a manner which may rupture the container or cause it to

leak.

Violation Notes: Returned to compliance on 02/14/2019. Solid lab waste container was

open without waste being actively added or removed. - Open solid lab

waste container is a repeat violation from 2015

Violation Division: Santa Clara County Environmental Health

Violation Program: HWLQG Violation Source: CERS

Site ID: 79175

Site Name: UNIVERSITY PLATING

Violation Date: 1/16/2019

Direction Distance

EDR ID Number Elevation **EPA ID Number** Site Database(s)

UNIVERSITY PLATING CO (Continued)

1000431658

Citation: HSC 6.5 Multiple - California Health and Safety Code, Chapter 6.5,

Section(s) Multiple

Violation Description: RCRA Large Quantity Generator - Administration/Documentation - General Returned to compliance on 02/13/2019. Completed, signed return to Violation Notes:

compliance was not provided to HMCD in response to 2015 inspection. Violations noted during the 2015 inspection were noted as having been addressed (except as otherwise noted above or below). Business is responsible to (a) correct items noted in report, and (b) inform HMCD

of corrective actions taken with certification of correction by returning report with appropriate signiture(s). Copy of report 2015

report provided.

Violation Division: Santa Clara County Environmental Health

Violation Program: **HWLQG** Violation Source: **CERS**

Site ID: 79175

UNIVERSITY PLATING Site Name:

Violation Date: 11/9/2015

Citation: HSC 6.5 Multiple - California Health and Safety Code, Chapter 6.5,

Section(s) Multiple

Violation Description: Tiered Permitting Program - Administration/Documentation - General Violation Notes: Tank assessment provided did not include all elements required by

Title 22, section 66265,192(h).

Violation Division: Santa Clara County Environmental Health

Violation Program: **PBR** Violation Source: **CERS**

Site ID: 79175

UNIVERSITY PLATING Site Name:

1/16/2019 Violation Date:

22 CCR 45 67450.13(a)(2) - California Code of Regulations, Title 22, Citation:

Chapter 45, Section(s) 67450.13(a)(2)

Violation Description: Failure to adjust Closure Costs for inflation / deflation by March 1st Violation Notes: Returned to compliance on 02/14/2019. Detailed closure cost estimate

> submitted with 1/15/19 annual renewal was not adjusted for inflation. Marked up copy of detailed CCE and print out of CERS submitttal page

provided to facility with report.

Violation Division: Santa Clara County Environmental Health

PBR Violation Program: Violation Source: **CERS**

Site ID: 79175

Site Name: UNIVERSITY PLATING

Violation Date: 1/16/2019

22 CCR 12 66262.34(f) - California Code of Regulations, Title 22, Citation:

Chapter 12, Section(s) 66262.34(f)

Violation Description: Failure to properly label hazardous waste accumulation containers with

> the following requirements: "Hazardous Waste", name and address of the generator, physical and chemical characteristics of the Hazardous

Waste, and starting accumulation date.

Violation Notes: Returned to compliance on 02/14/2019. Label used on liquid lab waste

container does not have space to indicate hazardous properties or

physical state of waste. Label provided.

Violation Division: Santa Clara County Environmental Health

Violation Program: **HWLQG** Violation Source: **CERS**

Distance EDR ID Number Elevation Site EDR ID Number Database(s) EPA ID Number

UNIVERSITY PLATING CO (Continued)

1000431658

Site ID: 79175

Site Name: UNIVERSITY PLATING

Violation Date: 1/16/2019

Citation: HSC 6.95 25508(a)(1) - California Health and Safety Code, Chapter

6.95, Section(s) 25508(a)(1)

Violation Description: Failure to complete and electronically submit hazardous material

inventory information for all reportable hazardous materials on site

at or above reportable quantities.

Violation Notes: Returned to compliance on 02/14/2019. The following materials were

underreported in the 1/15/19 inventory submittal: propane: reported 8 gallons, observed 4x8 gallon cyclinders available (Mr. Parra noted that 3 were currently empty, but reporting must be for max onsite at any point in the year) Area 5, Tanks 37, 38, 39 (alodine dyes): reported as 50 gallons, but container is 55 gallon drum with top cut off. Storage area 2: Corak 777 reported as 54.8 gallons, container is 55 gal. Storage area 8: potassium chloride reported at 300 lb, observed 20+ 55 lb bags in storage area during inspection.

Santa Clara County Environmental Health

Violation Program: HMRRP Violation Source: CERS

Violation Division:

Site ID: 79175

Site Name: UNIVERSITY PLATING

Violation Date: 11/9/2015

Citation: HSC 6.5 Multiple - California Health and Safety Code, Chapter 6.5,

Section(s) Multiple

Violation Description: RCRA Large Quantity Generator Program - Administration/Documentation -

General

Violation Notes: Facility generated over 12,000kg of hazardous waste in a reporting

year and failed to conduct a source reduction evaluation review and plan pursuant to CCR 67100.5. Facility stated that they do not meet the requirements to create a Waste Minimization Plan, because the facility shipped less than 12,000 kg of waste in 2006, 2010 and 2014. FacilityG s waste generation calculation is only based on the amount of waste shipped offsite and not based on the amount of waste generated prior to treatment. Treatment logs indicated that >12,000kg of waste were treated in 2014. Complete a source reduction evaluation review and plan pursuant the plan format requirements of CCR 67100.5, including but not limited to 1) the name and location of the site, phone number, and identification number, 2) SIC codes, 3) type of business or activity conducted, 4) length of time the company has been

in business, 5) products manufactured and services provided, 6) number of employees, 7) description [Truncated]

Violation Division: Santa Clara County Environmental Health

Violation Program: HWLQG Violation Source: CERS

Site ID: 79175

Site Name: UNIVERSITY PLATING

Violation Date: 11/9/2015

Citation: 22 CCR 45 67450.3(c)(8) - California Code of Regulations, Title 22,

Chapter 45, Section(s) 67450.3(c)(8)

Violation Description: Failure to maintain, reproduce, and provide the following documents at

the facility where the FTU is operating: 1) The waste analysis plan for the treatment operation; 2) The written inspection schedule; 3) All training documents; 4) The contingency plan; 5) A copy of the most

recent treatment notification and a copy of the most recent

Distance **EDR ID Number** Elevation **EPA ID Number** Site Database(s)

UNIVERSITY PLATING CO (Continued)

1000431658

acknowledgement received from the Department, CUPA or authorized agency; 6) A copy of any local Air District permit and other permits required for the operation of the FTU; 7) A copy of the closure plan; 8) A copy of documents related to the environmental investigation and any cleanup, abatement or other necessary remedial action taken; and 9) Documentation of any convictions, judgments, settlements, or orders resulting from any action by any local, State, or federal environmental or public health enforcement agency concerning the operation of the facility within the last three years, as the documents would be available under the California Public Records Act. Closure plan is incomplete in that it does not address the following:

- When each FTU will be closed and the maximum extent of operation during the life of the FTUs. - Closure Plan states that all FTU containment system will be washed, decontaminated, and inspected, but

a description of the steps that will be required to remove hazardous waste and decontaminate the equipment, containers, tank systems, and contaminated soils is not provided. - Closure Plan states that it will continue to decontaminate the treatment system until the samples taken of G wash down solutionsG and G the unitG are rendered non-hazardous, but the how the facility will demonstrate that the solutions and unit are non-hazardous in accordance with CCR 66261.3(d)-(e) is not addressed. - An expected year of closure is not included in the

Closure Plan. - A broad schedule for final closure activities is provided, but a schedule for final closure of each FTU, including the total time requirement to close [Truncated]

Santa Clara County Environmental Health

Violation Program: **PBR** Violation Source: **CERS**

Site ID: 79175

UNIVERSITY PLATING Site Name:

Violation Date: 11/9/2015

22 CCR 15 66265.194 - California Code of Regulations, Title 22, Citation:

Chapter 15, Section(s) 66265.194

Violation Description: Failure to maintain the following general tank operating requirements:

> a) Hazardous wastes or treatment reagents shall not be placed in a tank system if they could cause the tank, its ancillary equipment, or the secondary containment system to rupture, leak, corrode, or otherwise fail. b) The owner or operator shall use appropriate controls and practices to prevent spills and overflows from tank or secondary containment systems. These include at a minimum: 1) Spill prevention controls (e.g., check valves, dry discount couplings); 2) Overfill prevention controls (e.g., level sensing devices, high level alarms, automatic feed cutoff, or bypass to a standby tank); and 3) Maintenance of sufficient freeboard in uncovered tanks to prevent overtopping by wave or wind action or by precipitation. Uncovered tanks shall be operated to ensure at least 60 centimeters (2 feet) of freeboard, unless the tank is equipped with a containment structure (e.g., dike or trench), a drainage control system or a diversion structure (e.g., standby tank) with a capacity that equals or exceeds

> the volume of the top 60 centimeters (2 feet) of the tank. Tanks are indicated as being 350 gallons in size and are operated with

an open top. Logs of treatment quantities indicate batches of 350 gallons routinely treated. Tanks area not equipped with overfill prevention and do not appear to have at least two feet of freeboard

maintained while waste is in the tanks. Santa Clara County Environmental Health

Violation Division:

Violation Notes:

Violation Division:

Violation Notes:

Distance
Elevation Site Database(s)

UNIVERSITY PLATING CO (Continued)

1000431658

EDR ID Number

EPA ID Number

Violation Program: PBR
Violation Source: CERS

Site ID: 79175

Site Name: UNIVERSITY PLATING

Violation Date: 11/9/2015

Citation: 22 CCR 12 66262.40(a) - California Code of Regulations, Title 22,

Chapter 12, Section(s) 66262.40(a)

Violation Description: Failure to maintain uniform hazardous waste manifest, consolidated

manifest, or bills of lading copies for three years.

Violation Notes: The TSDF copy of Manifest #012207871JJK (Ship Date: 11/27/2013) was

not retained onsite. If facility did not receive a TSDF copy, an

exception report is required to be submitted to DTSC within 45 days of

the waste shipment [CCR 66262.42].

Violation Division: Santa Clara County Environmental Health

Violation Program: HWLQG Violation Source: CERS

Site ID: 79175

Site Name: UNIVERSITY PLATING

Violation Date: 1/16/2019

Citation: HSC 6.95 25508(a)(1) - California Health and Safety Code, Chapter

6.95, Section(s) 25508(a)(1)

Violation Description: Failure to complete and electronically submit a site map with all

required content.

Violation Notes: Returned to compliance on 02/14/2019. Map(s) uploaded do not include

clear depiction of all adjacent streets and storm drains. Onsite with old paper HMBPs, secondary map with this information was

location. Please include and upload to CERS Santa Clara County Environmental Health

Violation Division: Santa Clara Co
Violation Program: HMRRP
Violation Source: CERS

Site ID: 79175

Site Name: UNIVERSITY PLATING

Violation Date: 11/9/2015

Citation: 22 CCR 12 66262.23(a)(4) - California Code of Regulations, Title 22,

Chapter 12, Section(s) 66262.23(a)(4)

Violation Description: Failure to send hazardous waste manifest copies to DTSC.

Violation Notes: Both the TSDF and Generator copy of Manifest #013367497JJK (Ship Date:

9/29/2014) were reviewed at the facility, but a copy of the manifest

was not submitted to DTSC.

Violation Division: Santa Clara County Environmental Health

Violation Program: HWLQG Violation Source: CERS

Site ID: 79175

Site Name: UNIVERSITY PLATING

Violation Date: 11/9/2015

Citation: 22 CCR 45 67450.13(a)(1) - California Code of Regulations, Title 22,

Chapter 45, Section(s) 67450.13(a)(1)

Violation Description: Failure to prepare a written estimate of the cost of closing each unit

which includes the cost that would be incurred for closing a treatment unit when using the owner or operator or generator's own staff and/or personal equipment taking into account any salvage value that may be realized from the sale of wastes, facility structure or equipment, land or other facility assets. This estimate shall be submitted as an

Distance Elevation Site EDR ID Number

Database(s) EPA ID Number

UNIVERSITY PLATING CO (Continued)

1000431658

attachment to the Certification of Financial Assurance for Permit by Rule and Conditionally Authorized Operations/ Maintenance page(s) of

the Unified Program Consolidated Form (x/99)).

Violation Notes: Closure cost estimate for 2015 was incomplete in that it does not

reflect the following: - The cost of a PE certification that the closure is completed in accordance with the facilityG s Closure Plan and the requirements of Chapter 45, Title 22, CCR [67450.3(c)(11)(G)]. - The cost of sampling at the time of closure. - A PBR Closure permit required by HMCD (\$2598.00). - The final hazardous waste pick-up to occur. - Costs associated with the decontamination of the filter press. - Additionally, the Closure Cost Estimate accounts for the decontamination of 5x55 gallon containers, but 7x55 gallon and 1 x 100

gallon containers (zinc strip) are used for onsite treatment.

Violation Division: Santa Clara County Environmental Health

Violation Program: PBR
Violation Source: CERS

Site ID: 79175

Site Name: UNIVERSITY PLATING

Violation Date: 11/9/2015

Citation: 22 CCR 15 66265.173 - California Code of Regulations, Title 22,

Chapter 15, Section(s) 66265.173

Violation Description: Failure to properly close hazardous waste containers when not in

active use.

Violation Notes: Bucket of waste in lab is open.

Violation Division: Santa Clara County Environmental Health

Violation Program: HWLQG Violation Source: CERS

Site ID: 79175

Site Name: UNIVERSITY PLATING

Violation Date: 11/9/2015

Citation: HSC 6.95 25508(a)(1) - California Health and Safety Code, Chapter

6.95, Section(s) 25508(a)(1)

Violation Description: Failure to complete and electronically submit hazardous material

inventory information for all reportable hazardous materials on site

at or above reportable quantities.

Violation Notes: Last HMBP information submitted accounts only for materials stored in

the waste treatment area. A complete HMBP must account for all materials stored onsite at or above reporting thresholds (including

all plating and rinse baths).

Violation Division: Santa Clara County Environmental Health

Violation Program: HMRRP Violation Source: CERS

Site ID: 79175

Site Name: UNIVERSITY PLATING

Violation Date: 11/9/2015

Citation: 22 CCR 45 67450.2(c)(10) - California Code of Regulations, Title 22,

Chapter 45, Section(s) 67450.2(c)(10)

Violation Description: Failure of the generator to prepare, maintain, and submit to CUPA an

annual report containing the following information: (A) The serial number(s) of the FTU(s) involved in treatment; (B) The physical and mailing address of the business entity which owns or operates the FTU(s); (C) The name, title and telephone number of each FTU contact person; (D) The name and address or legal description of the facility; (E) The facility identification number; (F) The number of days each

Distance EDR ID Number Elevation Site EDR ID Number Database(s) EPA ID Number

UNIVERSITY PLATING CO (Continued)

1000431658

FTU was operated; (G) The quantity of hazardous waste(s) treated by each FTU; (H) The composition and hazardous characteristics of the influent hazardous waste(s); (I) The treatment method(s) used for each hazardous waste treated by each FTU; (J) The quantity, composition and hazardous characteristic(s) of any treatment effluent or residual discharged from each FTU to a POTW, if applicable; and (K) The quantity, composition, hazardous characteristic(s) and disposition of any FTU treatment effluent or residual that was not discharged to a POTW, if applicable.

Violation Notes: Annual treatment renewal submitted 2/2015 includes additional

information not pertinent to the system. Marked up copy of

notification provided.

Violation Division: Santa Clara County Environmental Health

Violation Program: PBR
Violation Source: CERS

Site ID: 79175

Site Name: UNIVERSITY PLATING

Violation Date: 11/9/2015

Citation: 22 CCR 15 66265.52 - California Code of Regulations, Title 22, Chapter

15, Section(s) 66265.52

Violation Description: Failure to include all of the following in the Contingency Plan: 1) A

description of actions the facility personnel shall take response to fires, explosions, or any unplanned sudden or non-sudden release of hazardous waste or hazardous waste constituents to air, soil, or surface water at the facility; 2) A description of arrangements agreed to by local police departments, fire departments, hospitals, contractors, and State and local emergency response teams to coordinate emergency services; 3) All names, addresses, and phone numbers (office and home) of all persons qualified to act as emergency coordinator and this list shall be kept up to date. Where more than one person is listed, one shall be named as primary emergency coordinator and others shall be listed in the order in which they will assume responsibility as alternates; 4) A list of all emergency equipment at the facility (such as fire extinguishing systems, spill control equipment, communications and alarm systems (internal and external), and decontamination equipment), where this equipment is required. This list shall be kept up to date. In addition, the plan shall include the location and a physical description of each item on the list, and a brief outline of its capabilities; 5) An evacuation

plan for facility personnel where there is a possibility that evacuation could be necessary. This plan is to describe signal(s) to be used to begin evacuation, evacuation routes, and alternate evacuation routes (in cases where the primary routes could be blocked by releases of hazardous waste or fires); 6) The current telephone number of the California Emergency Management Agency; and 7) If the owner or operator has already prepared a Spill Prevention, Control, and Countermeasures (SPCC) or some other emergency or contingency plan, the owner or operator need only amend that plan to incorporate hazardous waste management provisions that are sufficient to comply

with the requirements of this chapter.

Violation Notes: Facility could not produce a complete contingency plan. Portions of

the plan were available but a complete plan was not available. Unidocs version of the Contingency plan from 2012 was onsite, but was incomplete in that it did not have updated phone numbers for the CUPA

or the names or emergency contacts.

Violation Division: Santa Clara County Environmental Health

Distance EDR ID Number Elevation Site EDR ID Number Database(s) EPA ID Number

UNIVERSITY PLATING CO (Continued)

1000431658

Violation Program: HWLQG Violation Source: CERS

Site ID: 79175

Site Name: UNIVERSITY PLATING

Violation Date: 11/9/2015

Citation: 22 CCR 15 66265.197 - California Code of Regulations, Title 22,

Chapter 15, Section(s) 66265.197

Violation Description: Failure to properly close a hazardous waste tank system ensuring the

minimization of further maintenance and that the following requirements are met: a) The owner or operator shall remove or decontaminate all waste residues, contaminated containment system components (liners, etc.), contaminated soils, and structures and

equipment contaminated with waste, and manage them as hazardous waste.

The closure plan, closure activities, cost estimates for closure, and financial responsibility for tank systems shall meet all of the requirements specified in articles 7 and 8 of this chapter. b) If the owner or operator demonstrates that not all contaminated soils can be practicably removed or decontaminated as required in subsection (a) of this section, then the owner or operator shall close the tank system and perform post-closure care in accordance with the closure and post-closure care requirements that apply to landfills (section 66265.310). In addition, for the purposes of closure, post-closure, and financial responsibility, such a tank system is then considered to be a landfill, and the owner or operator shall meet all of the

requirements for landfills specified in articles 7 and 8 of this chapter. c) If an owner or operator has a tank system which does not

have secondary containment that meets the requirements of section 66265.193(b) through (f) and which has not been granted a variance from the secondary containment requirements in accordance with section 66265.193(g), then: 1) The closure plan for the tank system shall include both a plan for complying with subsection (a) of this section and a contingent plan for complying with subsection b) of this section; 2) A contingent post-closure plan for complying with subsection (b) of this section shall be prepared and submitted as part of the permit application; 3) The cost estimates calculated for closure and post-closure care shall reflect the costs of complying with the contingent closure plan and the contingent post-closure plan,

if these costs are greater than the

Violation Notes: Three tanks used for the treatment of hazardous waste were replaced in

2015 but documentation of proper closure and disposal of the tanks was not available. Corrective Action: Please explain how these tanks were closed and were disposed of. Tanks must either be managed as hazardous

wastes or must be certified as clean according to Title 22, CCR,

section 67383.3 standards.

Violation Division: Santa Clara County Environmental Health

79175

Violation Program: PBR
Violation Source: CERS

Site ID:

Site Name: UNIVERSITY PLATING

Violation Date: 1/16/2019

Citation: 22 CCR 45 67450.3(c)(8)(A)(c)(9)(A) - California Code of Regulations,

Title 22, Chapter 45, Section(s) 67450.3(c)(8)(A)(c)(9)(A)

Violation Description: Failure of an owner or operator to obtain a detailed chemical and

physical analysis of a representative sample of the waste, which includes all information necessary to manage waste in accordance with

Direction Distance

Elevation Site Database(s) EPA ID Number

UNIVERSITY PLATING CO (Continued)

1000431658

EDR ID Number

the requirements, and to meet LDR requirements; Failure to analyze wastes according to the frequency specified in the plan and to retain

waste analysis documentation for three years.

Violation Notes: Returned to compliance on 01/16/2019. Waste analysis plan could not be

located onsite. Copy located in county files and provided to site.

Violation Division: Santa Clara County Environmental Health

Violation Program: PBR
Violation Source: CERS

Site ID: 79175

Site Name: UNIVERSITY PLATING

Violation Date: 11/9/2015

Citation: HSC 6.95 25508(a)(1) - California Health and Safety Code, Chapter

6.95, Section(s) 25508(a)(1)

Violation Description: Failure to complete and electronically submit a site map with all

required content.

Violation Notes: Site map submitted 7/1/15 is incomplete. CERS response on 8/2/15 asked

for map to be revised prior to next inspection. Map does not indicate storage areas 8, 2, 3, or 5 or the oxidizer shed. It also is missing the locations of local water and gas shut-offs, locations of emergency

equipment or the location of University Avenue.

Violation Division: Santa Clara County Environmental Health

Violation Program: HMRRP Violation Source: CERS

Evaluation:

Eval General Type: Compliance Evaluation Inspection

Eval Date: 01-16-2019 Violations Found: Yes

Eval Type: Routine done by local agency

Eval Notes: Chromate treatment System is a batch treatment system consisting of

one 350 gallon batch treatment tank, two sludge holding tanks, and one filter press. (WT2, WT4A, WT4B, Filter Press) Receive wastes from the clear zinc processes, alodining processes and associated rinses and floor drain system along alodine/anodize line. All wastes are manually pumped to the batch treatment tank and treated according to operating instructions (similar to a recipe). Agitation is done via air bubbling from bottom of tank. At end of batch, water is drained via valve to pipe which delivers it to the "pH adjust tank" for final polish/pH adjust prior to sewer. At end of batch, sludge is manually pumped to the press for de watering. Water removed by the press is routed back into tank WT9 (Neutralization tank) Tank WT2 was replaced in 2015. Tanks are not fitted with overfill prevention, but are marked with indicator that allows tankl only to be filled to point that allows for

2 feet [Truncated]

Eval Division: Santa Clara County Environmental Health

Eval Program: PBR Eval Source: CERS

Eval General Type: Compliance Evaluation Inspection

Eval Date: 11-09-2015 Violations Found: Yes

Eval Type: Routine done by local agency

Eval Notes: CERS ID 10354795 Last submittal 7/1/15. Administratively accepted by

HMCD 8/2/15.

Eval Division: Santa Clara County Environmental Health

Eval Program: HMRRP

Map ID MAP FINDINGS
Direction

Distance Elevation Site EDR ID Number

Database(s) EPA ID Number

UNIVERSITY PLATING CO (Continued)

1000431658

Eval Source: CERS

Eval General Type: Compliance Evaluation Inspection

Eval Date: 11-09-2015 Violations Found: Yes

Eval Type: Routine done by local agency

Eval Notes: Zinc treatment System is a batch treatment system consisting of one

350 gallon batch treatment tank and sludge holding tank.(WT7, WT6A) Filter Press is shared with chromate treatment system and is notified for as part of that system. Receive wastes from the zinc rinses and floor drain system along zinc line. All wastes are manually pumped to the batch treatment tank and treated according to operating

the batch treatment tank and treated according to operating instructions (similar to a recipe). Agitation is done via air bubbling from bottom of tank. At end of batch, water is drained via valve to pipe which delivers it to the "pH adjust tank" for final polish/pH adjust prior to sewer. At end of batch, sludge is manually pumped to

the press for de watering. Tank WT7 was replaced in 2015.

Eval Division: Santa Clara County Environmental Health

Eval Program: PBR Eval Source: CERS

Eval General Type: Compliance Evaluation Inspection

Eval Date: 11-09-2015

Violations Found: Yes

Eval Type: Routine done by local agency

Eval Notes: Chromate treatment System is a batch treatment system consisting of

one 350 gallon batch treatment tank, two sludge holding tanks, and one filter press. (WT2, WT4A, WT4B, Filter Press) Receive wastes from the clear zinc processes, alodining processes and associated rinses and floor drain system along alodine/anodize line. All wastes are manually pumped to the batch treatment tank and treated according to operating instructions (similar to a recipe). Agitation is done via air bubbling from bottom of tank. At end of batch, water is drained via valve to pipe which delivers it to the "pH adjust tank" for final polish/pH adjust prior to sewer. At end of batch, sludge is manually pumped to the press for de watering. Water removed by the press is routed back into tank WT9 (Neutralization tank) Tank WT2 was replaced in 2015.

Eval Division: Santa Clara County Environmental Health

Eval Program: PBR Eval Source: CERS

Eval General Type: Compliance Evaluation Inspection

Eval Date: 01-16-2019

Violations Found: Yes

Eval Type: Routine done by local agency

Eval Notes: CERS ID 10354795 Annual submittal 1/15/19 prior: 1/19/18 and 4/24/17

Map included (see above) Emergency plan and training plan using template. (see HW violations) Training documentation for 2018 and 2017 evacuation/emergency response reviewed. Business owns property

Eval Division: Santa Clara County Environmental Health

Eval Program: HMRRP Eval Source: CERS

Eval General Type: Compliance Evaluation Inspection

Eval Date: 11-09-2015 Violations Found: Yes

Eval Type: Routine done by local agency

Map ID MAP FINDINGS
Direction

Distance EDR ID Number
Elevation Site EDR ID Number

UNIVERSITY PLATING CO (Continued)

1000431658

Eval Notes:

Eval Division:

Facility is job plating shop that does zinc plating, alodine/dying and anodizing. Rinses are managed as counter-current with primary rinse used as much as needed to make up water for plating solutions. Most rinses are static. Do have some spray rinsing stations, with spray rinse taking place in the aisles between bath/rinse tanks. Floors are "dry floors" with liner system above floors which routes all dragout and rinse to a collection point from which it is transferred to a waste treatment area. -Facility has received training on and states that is practices MFA Nor Cal floor management practices. -have inspection logs noting the daily inspection of plating area floors. Sludge from treatment process is drained to hopper which is labeled as HW, and then transferred to 55 gallon drums for disposal. --PPE used on the plating line as well as blast media are also added to these drums. Onsite lab waste is added to waste treatment system. Have blast cabinet used to [Truncated]

Santa Clara County Environmental Health

Eval Program: HWLQG Eval Source: CERS

Eval General Type: Compliance Evaluation Inspection

Eval Date: 01-16-2019

Violations Found: Yes

Eval Type: Routine done by local agency

Eval Notes: Facility is job plating shop that does zinc plating, alodine/dying and anodizing. Site uses counter-current rinsing with first rinse used to

make up water for plating solutions. Most rinses are static. Do have some spray rinsing stations, with spray rinse taking place in the aisles between bath/rinse tanks or at dedicated spray rinse "booths. Floors are "dry floors" with liner system above floors which routes

all dragout and rinse to a collection point from which it is transferred to a waste treatment area. -Facility has received training on and states that is practices MFA Nor Cal floor management practices. Observed certification for Mr. E. Parra and Mr. J. Parra on this topic. -have inspection logs noting the daily inspection of plating area floors. Sludge from treatment process is pressed dry as part of authorized treatment system and placed in supersack for offsite disposal --PPE, blast media, and solid lab debris are also

added. Container properly labeled [Truncated]
Santa Clara County Environmental Health

Eval Division: Santa Clara C Eval Program: HWLQG Eval Source: CERS

Eval General Type: Compliance Evaluation Inspection

Eval Date: 01-16-2019

Violations Found: No

Eval Type: Routine done by local agency

Eval Notes: Zinc treatment System is a batch treatment system consisting of one

350 gallon batch treatment tank and sludge holding tank.(WT7, WT6A) Filter Press is shared with chromate treatment system and is notified for as part of that system. Receive wastes from the zinc rinses and floor drain system along zinc line. All wastes are manually pumped to the batch treatment tank and treated according to operating instructions (similar to a recipe). Agitation is done via air bubbling from bottom of tank. At end of batch, water is drained via valve to

pipe which delivers it to the "pH adjust tank" for final polish/pH adjust prior to sewer. At end of batch, sludge is manually pumped to the press for de watering. Tank WT7 was replaced in 2015. See above

MAP FINDINGS Map ID

Direction Distance

EDR ID Number Elevation Site Database(s) **EPA ID Number**

UNIVERSITY PLATING CO (Continued)

1000431658

section (Chromate treatment) for details of inspection/ items reviewed

and violations.

Eval Division: Santa Clara County Environmental Health

Eval Program: PBR **Eval Source: CERS**

Affiliation:

CUPA District Affiliation Type Desc:

Entity Name: Santa Clara County Environmental Health

Entity Title: Not reported

Affiliation Address: 1555 Berger Drive, Suite 300

Affiliation City: San Jose Affiliation State: CA Affiliation Country: Not reported Affiliation Zip: 95112-2716 Affiliation Phone: (408) 918-3400

Affiliation Type Desc: **Document Preparer** Entity Name: Sharon Hane Entity Title: Not reported Affiliation Address: Not reported Affiliation City: Not reported Affiliation State: Not reported Affiliation Country: Not reported Not reported Affiliation Zip: Affiliation Phone: Not reported

Affiliation Type Desc: Facility Mailing Address

Entity Name: Mailing Address Not reported Entity Title:

Affiliation Address: 650 UNIVERSITY AV

Affiliation City: SAN JOSE Affiliation State: CA

Affiliation Country: Not reported Affiliation Zip: 95110 Affiliation Phone: Not reported

Affiliation Type Desc: Identification Signer **Entity Name:** Sharon Hane Entity Title: President Affiliation Address: Not reported Affiliation City: Not reported Affiliation State: Not reported Not reported Affiliation Country: Affiliation Zip: Not reported Affiliation Phone: Not reported

Affiliation Type Desc: **Environmental Contact**

Entity Name: Edgar parra Entity Title: Not reported

Affiliation Address: 650 University Avenue

Affiliation City: San Jose Affiliation State: CA Affiliation Country: Not reported Affiliation Zip: 95110

Affiliation Phone: Not reported

Direction Distance

Elevation Site Database(s) EPA ID Number

UNIVERSITY PLATING CO (Continued)

1000431658

EDR ID Number

Affiliation Type Desc: Legal Owner

Entity Name: UNIVERSITY PLATING

Entity Title: Not reported

Affiliation Address: 650 UNIVERSITY AV

Affiliation City: SAN JOSE

Affiliation State: CA

Affiliation Country: United States
Affiliation Zip: 95110

Affiliation Phone: (408) 292-2140

Affiliation Type Desc: Parent Corporation
Entity Name: UNIVERSITY PLATING

Entity Title: Not reported
Affiliation Address: Not reported
Affiliation City: Not reported
Affiliation State: Not reported
Affiliation Country: Not reported
Affiliation Zip: Not reported
Affiliation Phone: Not reported

Affiliation Type Desc: Onsite Treatment Unit Owner Operator

Entity Name: carter hane **Entity Title:** president Affiliation Address: Not reported Affiliation City: Not reported Not reported Affiliation State: Affiliation Country: Not reported Affiliation Zip: Not reported Affiliation Phone: Not reported

Affiliation Type Desc: Operator

Entity Name: UNIVERSITY PLATING CO.

Entity Title:

Affiliation Address:

Affiliation City:

Affiliation State:

Affiliation Country:

Affiliation Country:

Affiliation Zip:

Affiliation Phone:

Not reported

Affiliation Type Desc: Property Owner
Entity Name: Sharon Hane
Entity Title: Not reported

Affiliation Address: 650 University Avenue

Affiliation City: San Jose

Affiliation State: CA

Affiliation Country: United States
Affiliation Zip: 95110

Affiliation Phone: (408) 292-2140

Direction Distance

Elevation Site Database(s) EPA ID Number

AP211 IONIZATION RESEARCH CO INC/ECOSOLUTIONS ICE \$102332192

SSW 820 PARK AVE HWP N/A

1/2-1 SAN JOSE, CA 95126 CERS

0.984 mi.

5193 ft. Site 3 of 3 in cluster AP

Relative: ICE:

Higher Envirostor ID: 3001004

Actual: Name: IONIZATION RESEARCH CO INC/ECOSOLUTIONS

 104 ft.
 Address:
 820 PARK AVE

 City,State,Zip:
 SAN JOSE, CA 95126

EPA ID: CAL000082530
Site Type: INSPECTION
Facility Status: No Action

Enforcement:

Action Type: Enforcement Order Issued (210)

Action Date: 09/25/1998

Action Type: Final Administrative Settlement (310)

Action Date: 01/07/1999

Action Type: Consent Order with Enforcement and Settlement - Federal CA/FO (385)

Action Date: 09/26/1996

Inspection:

Action Type: Compliance Evaluation Inspection - Standardized Permit

Action Date: 04/21/1999
Violation Class: No Violations
RTC Date: Not reported

Action Type: Compliance Evaluation Inspection - Standardized Permit

Action Date: 05/22/1997

Violation Class: Class 1, Class 2, Minor

RTC Date: 08/21/1997

Action Type: Financial Records Review - Standardized Permit

 Action Date:
 06/06/2003

 Violation Class:
 Class 2

 RTC Date:
 09/29/2004

HWP:

Name: IONIZATION RESEARCH CO INC/ECOSOLUTIONS

Address: 820 PARK AVE

City, State, Zip: SAN JOSE, CA 951260000

EPA Id: CAL000082530
Cleanup Status: CLOSED
Latitude: 37.32594
Longitude: -121.9057

Facility Type: Historical - Non-Operating

Facility Size: Not reported Team: Not reported Supervisor: Not reported Not reported Site Code: Assembly District: Not reported Senate District: Not reported Public Information Officer: Not reported Public Information Officer: Not reported

EDR ID Number

Direction Distance

Elevation Site Database(s) EPA ID Number

IONIZATION RESEARCH CO INC/ECOSOLUTIONS (Continued)

S102332192

EDR ID Number

Closure:

EPA Id: CAL000082530

Facility Type: Historical - Non-Operating

Unit Names: IR1, IR2, IR3

Event Description: Closure Final - RECEIVE CLOSURE CERTIFICATION

Actual Date: 06/21/1999

EPA Id: CAL000082530

Facility Type: Historical - Non-Operating

Unit Names: IR1, IR2, IR3

Event Description: Closure Final - ISSUE CLOSURE VERIFICATION

Actual Date: 09/13/1999

CERS:

Name: IONIZATION RESEARCH CO INC/ECOSOLUTIONS

Address: 820 PARK AVE

City, State, Zip: SAN JOSE, CA 951260000

Site ID: 251356

CERS ID: CAL000082530
CERS Description: Hazardous Waste

Evaluation:

Eval General Type: Compliance Evaluation Inspection

Eval Date: 05-22-1997 Violations Found: Yes

Eval Type: DTSC Compliance Evaluation Inspection

Eval Notes: Compliance Evaluation Inspection - Standardized Permit Return To

Compliance: 1997-08-21 00:00:00

Eval Division: Department of Toxic Substances Control

Eval Program: DTSC_ENF Eval Source: ENVSTORHAZ

Eval General Type: Information Request

Eval Date: 06-06-2003

Violations Found: Yes

Eval Type: DTSC Financial Records Review

Eval Notes: Financial Records Review - Standardized Permit Return To Compliance:

2004-09-29 00:00:00

Eval Division: Department of Toxic Substances Control

Eval Program: DTSC_ENF Eval Source: ENVSTORHAZ

Eval General Type: Compliance Evaluation Inspection

Eval Date: 04-21-1999

Violations Found: No

Eval Type: DTSC Compliance Evaluation Inspection

Eval Notes: Compliance Evaluation Inspection - Standardized Permit

Eval Division: Department of Toxic Substances Control

Eval Program: DTSC_ENF
Eval Source: ENVSTORHAZ

Enforcement Action:

Site ID: 251356

Site Name: IONIZATION RESEARCH CO INC/ECOSOLUTIONS

Site Address: 820 PARK AVE

Direction Distance

Elevation Site Database(s) EPA ID Number

IONIZATION RESEARCH CO INC/ECOSOLUTIONS (Continued)

S102332192

EDR ID Number

 Site City:
 SAN JOSE

 Site Zip:
 951260000

 Enf Action Date:
 01-07-1999

Enf Action Type: Final Administrative Settlement Enf Action Description: Final Administrative Settlement

Enf Action Notes: Not reported

Enf Action Division: Department of Toxic Substances Control

Enf Action Program: DTSC_ENF Enf Action Source: ENVSTORHAZ

Site ID: 251356

Site Name: IONIZATION RESEARCH CO INC/ECOSOLUTIONS

 Site Address:
 820 PARK AVE

 Site City:
 SAN JOSE

 Site Zip:
 951260000

 Enf Action Date:
 09-25-1998

Enf Action Type: Enforcement Order Issued Enf Action Description: Enforcement Order Issued

Enf Action Notes: Not reported

Enf Action Division: Department of Toxic Substances Control

Enf Action Program: DTSC_ENF
Enf Action Source: ENVSTORHAZ

Affiliation:

Affiliation Type Desc: Facility Contact
Entity Name: TONY WALI
Entity Title: Not reported
Affiliation Address: 1823 HOUNT CT
Affiliation City: MILPITAS

Affiliation State: CA

Affiliation Country: Not reported
Affiliation Zip: 950350000
Affiliation Phone: 4089358051

Affiliation Type Desc: Facility Owner

Entity Name: IONIZATION RESEARCH INC

Entity Title: Not reported
Affiliation Address: 820 PARK AVE
Affiliation City: MILPITAS
Affiliation State: CA

Affiliation Country: Not reported
Affiliation Zip: 950350000
Affiliation Phone: 4082411764

Count: 6 records. ORPHAN SUMMARY

City	EDR ID	Site Name	Site Address	Zip	Database(s)
SAN JOSE	1003878928	PG&E GAS PLANT SAN JOSE 408 5	SW COR SAN AUGUSTINE & MONTG-Y	95110	SEMS-ARCHIVE
SAN JOSE	S107538527		FOUND AT PROSPECT & WILFORD ST		CDL
SAN JOSE	1023304054	GUADALUPE RIVER-3A PHASE I	GUADALUPE RIVER NEAR JULIAN ST	95126	FINDS
SAN JOSE	S109254214		MONTGOMERY & SAN CARLOS RD (UN	95126	CDL
SAN JOSE	S107539517		NEAR INTERS OF CAMDEN & ROSS	95110	CDL
SAN JOSE	S107996778	SCVTA - RYLAND STREET PROPERTY	RYLAND ST		LUST

To maintain currency of the following federal and state databases, EDR contacts the appropriate governmental agency on a monthly or quarterly basis, as required.

Number of Days to Update: Provides confirmation that EDR is reporting records that have been updated within 90 days from the date the government agency made the information available to the public.

STANDARD ENVIRONMENTAL RECORDS

Federal NPL site list

NPL: National Priority List

National Priorities List (Superfund). The NPL is a subset of CERCLIS and identifies over 1,200 sites for priority cleanup under the Superfund Program. NPL sites may encompass relatively large areas. As such, EDR provides polygon coverage for over 1,000 NPL site boundaries produced by EPA's Environmental Photographic Interpretation Center (EPIC) and regional EPA offices.

Date of Government Version: 10/28/2020 Source: EPA
Date Data Arrived at EDR: 11/05/2020 Telephone: N/A

Date Made Active in Reports: 11/25/2020 Last EDR Contact: 12/02/2020

Number of Days to Update: 20 Next Scheduled EDR Contact: 01/11/2021
Data Release Frequency: Quarterly

NPL Site Boundaries

Sources

EPA's Environmental Photographic Interpretation Center (EPIC)

Telephone: 202-564-7333

EPA Region 1 EPA Region 6

Telephone 617-918-1143 Telephone: 214-655-6659

EPA Region 3 EPA Region 7

Telephone 215-814-5418 Telephone: 913-551-7247

EPA Region 4 EPA Region 8

Telephone 404-562-8033 Telephone: 303-312-6774

EPA Region 5 EPA Region 9

Telephone 312-886-6686 Telephone: 415-947-4246

EPA Region 10

Telephone 206-553-8665

Proposed NPL: Proposed National Priority List Sites

A site that has been proposed for listing on the National Priorities List through the issuance of a proposed rule in the Federal Register. EPA then accepts public comments on the site, responds to the comments, and places on the NPL those sites that continue to meet the requirements for listing.

Date of Government Version: 10/28/2020 Source: EPA
Date Data Arrived at EDR: 11/05/2020 Telephone: N/A

Date Made Active in Reports: 11/25/2020 Last EDR Contact: 12/02/2020

Next Scheduled EDR Contact: 01/11/2021 Data Release Frequency: Quarterly

NPL LIENS: Federal Superfund Liens

Number of Days to Update: 20

Federal Superfund Liens. Under the authority granted the USEPA by CERCLA of 1980, the USEPA has the authority to file liens against real property in order to recover remedial action expenditures or when the property owner received notification of potential liability. USEPA compiles a listing of filed notices of Superfund Liens.

Date of Government Version: 10/15/1991 Date Data Arrived at EDR: 02/02/1994 Date Made Active in Reports: 03/30/1994

Number of Days to Update: 56

Source: EPA

Telephone: 202-564-4267 Last EDR Contact: 08/15/2011

Next Scheduled EDR Contact: 11/28/2011 Data Release Frequency: No Update Planned

Federal Delisted NPL site list

Delisted NPL: National Priority List Deletions

The National Oil and Hazardous Substances Pollution Contingency Plan (NCP) establishes the criteria that the EPA uses to delete sites from the NPL. In accordance with 40 CFR 300.425.(e), sites may be deleted from the NPL where no further response is appropriate.

Date of Government Version: 10/28/2020 Date Data Arrived at EDR: 11/05/2020 Date Made Active in Reports: 11/25/2020

Number of Days to Update: 20

Source: EPA Telephone: N/A

Last EDR Contact: 12/02/2020

Next Scheduled EDR Contact: 01/11/2021 Data Release Frequency: Quarterly

Federal CERCLIS list

FEDERAL FACILITY: Federal Facility Site Information listing

A listing of National Priority List (NPL) and Base Realignment and Closure (BRAC) sites found in the Comprehensive Environmental Response, Compensation and Liability Information System (CERCLIS) Database where EPA Federal Facilities Restoration and Reuse Office is involved in cleanup activities.

Date of Government Version: 04/03/2019 Date Data Arrived at EDR: 04/05/2019 Date Made Active in Reports: 05/14/2019

Number of Days to Update: 39

Source: Environmental Protection Agency

Telephone: 703-603-8704 Last EDR Contact: 12/23/2020

Next Scheduled EDR Contact: 04/12/2021 Data Release Frequency: Varies

SEMS: Superfund Enterprise Management System

SEMS (Superfund Enterprise Management System) tracks hazardous waste sites, potentially hazardous waste sites, and remedial activities performed in support of EPA's Superfund Program across the United States. The list was formerly know as CERCLIS, renamed to SEMS by the EPA in 2015. The list contains data on potentially hazardous waste sites that have been reported to the USEPA by states, municipalities, private companies and private persons, pursuant to Section 103 of the Comprehensive Environmental Response, Compensation, and Liability Act (CERCLA). This dataset also contains sites which are either proposed to or on the National Priorities List (NPL) and the sites which are in the screening and assessment phase for possible inclusion on the NPL.

Date of Government Version: 10/28/2020 Date Data Arrived at EDR: 11/05/2020 Date Made Active in Reports: 11/25/2020

Number of Days to Update: 20

Source: EPA

Telephone: 800-424-9346 Last EDR Contact: 12/02/2020

Next Scheduled EDR Contact: 01/25/2021 Data Release Frequency: Quarterly

Federal CERCLIS NFRAP site list

SEMS-ARCHIVE: Superfund Enterprise Management System Archive

SEMS-ARCHIVE (Superfund Enterprise Management System Archive) tracks sites that have no further interest under the Federal Superfund Program based on available information. The list was formerly known as the CERCLIS-NFRAP, renamed to SEMS ARCHIVE by the EPA in 2015. EPA may perform a minimal level of assessment work at a site while it is archived if site conditions change and/or new information becomes available. Archived sites have been removed and archived from the inventory of SEMS sites. Archived status indicates that, to the best of EPA's knowledge, assessment at a site has been completed and that EPA has determined no further steps will be taken to list the site on the National Priorities List (NPL), unless information indicates this decision was not appropriate or other considerations require a recommendation for listing at a later time. The decision does not necessarily mean that there is no hazard associated with a given site; it only means that based upon available information, the location is not judged to be potential NPL site.

Date of Government Version: 10/28/2020 Date Data Arrived at EDR: 11/05/2020 Date Made Active in Reports: 11/25/2020

Number of Days to Update: 20

Source: EPA

Telephone: 800-424-9346 Last EDR Contact: 12/02/2020

Next Scheduled EDR Contact: 01/25/2021 Data Release Frequency: Quarterly

Federal RCRA CORRACTS facilities list

CORRACTS: Corrective Action Report

CORRACTS identifies hazardous waste handlers with RCRA corrective action activity.

Date of Government Version: 12/14/2020 Date Data Arrived at EDR: 12/17/2020 Date Made Active in Reports: 12/22/2020

Number of Days to Update: 5

Source: EPA

Telephone: 800-424-9346 Last EDR Contact: 12/17/2020

Next Scheduled EDR Contact: 04/05/2021 Data Release Frequency: Quarterly

Federal RCRA non-CORRACTS TSD facilities list

RCRA-TSDF: RCRA - Treatment, Storage and Disposal

RCRAInfo is EPA's comprehensive information system, providing access to data supporting the Resource Conservation and Recovery Act (RCRA) of 1976 and the Hazardous and Solid Waste Amendments (HSWA) of 1984. The database includes selective information on sites which generate, transport, store, treat and/or dispose of hazardous waste as defined by the Resource Conservation and Recovery Act (RCRA). Transporters are individuals or entities that move hazardous waste from the generator offsite to a facility that can recycle, treat, store, or dispose of the waste. TSDFs treat, store, or dispose of the waste.

Date of Government Version: 12/14/2020 Date Data Arrived at EDR: 12/17/2020 Date Made Active in Reports: 12/22/2020

Number of Days to Update: 5

Source: Environmental Protection Agency

Telephone: (415) 495-8895 Last EDR Contact: 12/17/2020

Next Scheduled EDR Contact: 04/05/2021 Data Release Frequency: Quarterly

Federal RCRA generators list

RCRA-LQG: RCRA - Large Quantity Generators

RCRAInfo is EPA's comprehensive information system, providing access to data supporting the Resource Conservation and Recovery Act (RCRA) of 1976 and the Hazardous and Solid Waste Amendments (HSWA) of 1984. The database includes selective information on sites which generate, transport, store, treat and/or dispose of hazardous waste as defined by the Resource Conservation and Recovery Act (RCRA). Large quantity generators (LQGs) generate over 1,000 kilograms (kg) of hazardous waste, or over 1 kg of acutely hazardous waste per month.

Date of Government Version: 12/14/2020 Date Data Arrived at EDR: 12/17/2020 Date Made Active in Reports: 12/22/2020

Number of Days to Update: 5

Source: Environmental Protection Agency

Telephone: (415) 495-8895 Last EDR Contact: 12/17/2020

Next Scheduled EDR Contact: 04/05/2021 Data Release Frequency: Quarterly

RCRA-SQG: RCRA - Small Quantity Generators

RCRAInfo is EPA's comprehensive information system, providing access to data supporting the Resource Conservation and Recovery Act (RCRA) of 1976 and the Hazardous and Solid Waste Amendments (HSWA) of 1984. The database includes selective information on sites which generate, transport, store, treat and/or dispose of hazardous waste as defined by the Resource Conservation and Recovery Act (RCRA). Small quantity generators (SQGs) generate between 100 kg and 1,000 kg of hazardous waste per month.

Date of Government Version: 12/14/2020 Date Data Arrived at EDR: 12/17/2020 Date Made Active in Reports: 12/22/2020

Number of Days to Update: 5

Source: Environmental Protection Agency

Telephone: (415) 495-8895 Last EDR Contact: 12/17/2020

Next Scheduled EDR Contact: 04/05/2021 Data Release Frequency: Quarterly

RCRA-VSQG: RCRA - Very Small Quantity Generators (Formerly Conditionally Exempt Small Quantity Generators)
RCRAInfo is EPA's comprehensive information system, providing access to data supporting the Resource Conservation
and Recovery Act (RCRA) of 1976 and the Hazardous and Solid Waste Amendments (HSWA) of 1984. The database
includes selective information on sites which generate, transport, store, treat and/or dispose of hazardous waste
as defined by the Resource Conservation and Recovery Act (RCRA). Very small quantity generators (VSQGs) generate
less than 100 kg of hazardous waste, or less than 1 kg of acutely hazardous waste per month.

Date of Government Version: 12/14/2020 Date Data Arrived at EDR: 12/17/2020 Date Made Active in Reports: 12/22/2020

Number of Days to Update: 5

Source: Environmental Protection Agency

Telephone: (415) 495-8895 Last EDR Contact: 12/17/2020

Next Scheduled EDR Contact: 04/05/2021 Data Release Frequency: Quarterly

Federal institutional controls / engineering controls registries

LUCIS: Land Use Control Information System

LUCIS contains records of land use control information pertaining to the former Navy Base Realignment and Closure properties.

Date of Government Version: 08/06/2020 Date Data Arrived at EDR: 08/21/2020 Date Made Active in Reports: 11/11/2020

Number of Days to Update: 82

Source: Department of the Navy Telephone: 843-820-7326 Last EDR Contact: 11/05/2020

Next Scheduled EDR Contact: 02/22/2021 Data Release Frequency: Varies

US ENG CONTROLS: Engineering Controls Sites List

A listing of sites with engineering controls in place. Engineering controls include various forms of caps, building foundations, liners, and treatment methods to create pathway elimination for regulated substances to enter environmental media or effect human health.

Date of Government Version: 10/28/2020 Date Data Arrived at EDR: 11/05/2020 Date Made Active in Reports: 11/18/2020

Number of Days to Update: 13

Source: Environmental Protection Agency

Telephone: 703-603-0695 Last EDR Contact: 11/05/2020

Next Scheduled EDR Contact: 03/08/2021 Data Release Frequency: Varies

US INST CONTROLS: Institutional Controls Sites List

A listing of sites with institutional controls in place. Institutional controls include administrative measures, such as groundwater use restrictions, construction restrictions, property use restrictions, and post remediation care requirements intended to prevent exposure to contaminants remaining on site. Deed restrictions are generally required as part of the institutional controls.

Date of Government Version: 10/28/2020 Date Data Arrived at EDR: 11/05/2020 Date Made Active in Reports: 11/18/2020

Number of Days to Update: 13

Source: Environmental Protection Agency

Telephone: 703-603-0695 Last EDR Contact: 11/05/2020

Next Scheduled EDR Contact: 03/08/2021

Data Release Frequency: Varies

Federal ERNS list

ERNS: Emergency Response Notification System

Emergency Response Notification System. ERNS records and stores information on reported releases of oil and hazardous substances.

Date of Government Version: 12/14/2020 Date Data Arrived at EDR: 12/15/2020 Date Made Active in Reports: 12/22/2020

Number of Days to Update: 7

Source: National Response Center, United States Coast Guard

Telephone: 202-267-2180 Last EDR Contact: 12/15/2020

Next Scheduled EDR Contact: 04/05/2021 Data Release Frequency: Quarterly

State- and tribal - equivalent NPL

RESPONSE: State Response Sites

Identifies confirmed release sites where DTSC is involved in remediation, either in a lead or oversight capacity.

These confirmed release sites are generally high-priority and high potential risk.

Date of Government Version: 07/27/2020 Date Data Arrived at EDR: 07/27/2020 Date Made Active in Reports: 10/08/2020

Number of Days to Update: 73

Source: Department of Toxic Substances Control

Telephone: 916-323-3400 Last EDR Contact: 10/26/2020

Next Scheduled EDR Contact: 02/08/2021 Data Release Frequency: Quarterly

State- and tribal - equivalent CERCLIS

ENVIROSTOR: EnviroStor Database

The Department of Toxic Substances Control's (DTSC's) Site Mitigation and Brownfields Reuse Program's (SMBRP's) EnviroStor database identifes sites that have known contamination or sites for which there may be reasons to investigate further. The database includes the following site types: Federal Superfund sites (National Priorities List (NPL)); State Response, including Military Facilities and State Superfund; Voluntary Cleanup; and School sites. EnviroStor provides similar information to the information that was available in CalSites, and provides additional site information, including, but not limited to, identification of formerly-contaminated properties that have been released for reuse, properties where environmental deed restrictions have been recorded to prevent inappropriate land uses, and risk characterization information that is used to assess potential impacts to public health and the environment at contaminated sites.

Date of Government Version: 07/27/2020 Date Data Arrived at EDR: 07/27/2020 Date Made Active in Reports: 10/08/2020

Number of Days to Update: 73

Source: Department of Toxic Substances Control

Telephone: 916-323-3400 Last EDR Contact: 10/26/2020

Next Scheduled EDR Contact: 02/08/2021 Data Release Frequency: Quarterly

State and tribal landfill and/or solid waste disposal site lists

SWF/LF (SWIS): Solid Waste Information System

Active, Closed and Inactive Landfills. SWF/LF records typically contain an inventory of solid waste disposal facilities or landfills. These may be active or inactive facilities or open dumps that failed to meet RCRA Section 4004 criteria for solid waste landfills or disposal sites.

Date of Government Version: 05/11/2020 Date Data Arrived at EDR: 05/12/2020 Date Made Active in Reports: 07/27/2020

Number of Days to Update: 76

Source: Department of Resources Recycling and Recovery

Telephone: 916-341-6320 Last EDR Contact: 11/10/2020

Next Scheduled EDR Contact: 02/22/2021 Data Release Frequency: Quarterly

State and tribal leaking storage tank lists

LUST REG 6L: Leaking Underground Storage Tank Case Listing

For more current information, please refer to the State Water Resources Control Board's LUST database.

Date of Government Version: 09/09/2003 Date Data Arrived at EDR: 09/10/2003 Date Made Active in Reports: 10/07/2003

Number of Days to Update: 27

Source: California Regional Water Quality Control Board Lahontan Region (6)

Telephone: 530-542-5572 Last EDR Contact: 09/12/2011

Next Scheduled EDR Contact: 12/26/2011 Data Release Frequency: No Update Planned

LUST REG 8: Leaking Underground Storage Tanks

California Regional Water Quality Control Board Santa Ana Region (8). For more current information, please refer to the State Water Resources Control Board's LUST database.

Date of Government Version: 02/14/2005 Date Data Arrived at EDR: 02/15/2005 Date Made Active in Reports: 03/28/2005

Number of Days to Update: 41

Source: California Regional Water Quality Control Board Santa Ana Region (8)

Telephone: 909-782-4496 Last EDR Contact: 08/15/2011

Next Scheduled EDR Contact: 11/28/2011 Data Release Frequency: No Update Planned

LUST REG 4: Underground Storage Tank Leak List

Los Angeles, Ventura counties. For more current information, please refer to the State Water Resources Control Board's LUST database.

Date of Government Version: 09/07/2004 Date Data Arrived at EDR: 09/07/2004 Date Made Active in Reports: 10/12/2004

Number of Days to Update: 35

Source: California Regional Water Quality Control Board Los Angeles Region (4)

Telephone: 213-576-6710 Last EDR Contact: 09/06/2011

Next Scheduled EDR Contact: 12/19/2011 Data Release Frequency: No Update Planned

LUST REG 7: Leaking Underground Storage Tank Case Listing

Leaking Underground Storage Tank locations. Imperial, Riverside, San Diego, Santa Barbara counties.

Date of Government Version: 02/26/2004 Date Data Arrived at EDR: 02/26/2004 Date Made Active in Reports: 03/24/2004

Number of Days to Update: 27

Source: California Regional Water Quality Control Board Colorado River Basin Region (7)

Telephone: 760-776-8943 Last EDR Contact: 08/01/2011

Next Scheduled EDR Contact: 11/14/2011 Data Release Frequency: No Update Planned

LUST REG 1: Active Toxic Site Investigation

Del Norte, Humboldt, Lake, Mendocino, Modoc, Siskiyou, Sonoma, Trinity counties. For more current information, please refer to the State Water Resources Control Board's LUST database.

Date of Government Version: 02/01/2001 Date Data Arrived at EDR: 02/28/2001 Date Made Active in Reports: 03/29/2001

Number of Days to Update: 29

Source: California Regional Water Quality Control Board North Coast (1)

Telephone: 707-570-3769 Last EDR Contact: 08/01/2011

Next Scheduled EDR Contact: 11/14/2011 Data Release Frequency: No Update Planned

LUST REG 2: Fuel Leak List

Leaking Underground Storage Tank locations. Alameda, Contra Costa, Marin, Napa, San Francisco, San Mateo, Santa Clara, Solano, Sonoma counties.

Date of Government Version: 09/30/2004 Date Data Arrived at EDR: 10/20/2004 Date Made Active in Reports: 11/19/2004

Number of Days to Update: 30

Source: California Regional Water Quality Control Board San Francisco Bay Region (2)

Telephone: 510-622-2433 Last EDR Contact: 09/19/2011

Next Scheduled EDR Contact: 01/02/2012 Data Release Frequency: No Update Planned

LUST REG 9: Leaking Underground Storage Tank Report

Orange, Riverside, San Diego counties. For more current information, please refer to the State Water Resources Control Board's LUST database.

Date of Government Version: 03/01/2001 Date Data Arrived at EDR: 04/23/2001 Date Made Active in Reports: 05/21/2001

Number of Days to Update: 28

Source: California Regional Water Quality Control Board San Diego Region (9)

Telephone: 858-637-5595 Last EDR Contact: 09/26/2011

Next Scheduled EDR Contact: 01/09/2012 Data Release Frequency: No Update Planned

LUST: Leaking Underground Fuel Tank Report (GEOTRACKER)

Leaking Underground Storage Tank (LUST) Sites included in GeoTracker. GeoTracker is the Water Boards data management system for sites that impact, or have the potential to impact, water quality in California, with emphasis on groundwater.

Date of Government Version: 09/08/2020 Date Data Arrived at EDR: 09/08/2020 Date Made Active in Reports: 11/30/2020

Number of Days to Update: 83

Source: State Water Resources Control Board

Telephone: see region list Last EDR Contact: 12/04/2020

Next Scheduled EDR Contact: 03/22/2021 Data Release Frequency: Quarterly

LUST REG 3: Leaking Underground Storage Tank Database

Leaking Underground Storage Tank locations. Monterey, San Benito, San Luis Obispo, Santa Barbara, Santa Cruz counties.

Date of Government Version: 05/19/2003 Date Data Arrived at EDR: 05/19/2003 Date Made Active in Reports: 06/02/2003

Number of Days to Update: 14

Source: California Regional Water Quality Control Board Central Coast Region (3)

Telephone: 805-542-4786 Last EDR Contact: 07/18/2011

Next Scheduled EDR Contact: 10/31/2011 Data Release Frequency: No Update Planned

LUST REG 5: Leaking Underground Storage Tank Database

Leaking Underground Storage Tank locations. Alameda, Alpine, Amador, Butte, Colusa, Contra Costa, Calveras, El Dorado, Fresno, Glenn, Kern, Kings, Lake, Lassen, Madera, Mariposa, Merced, Modoc, Napa, Nevada, Placer, Plumas, Sacramento, San Joaquin, Shasta, Solano, Stanislaus, Sutter, Tehama, Tulare, Tuolumne, Yolo, Yuba counties.

Date of Government Version: 07/01/2008 Date Data Arrived at EDR: 07/22/2008 Date Made Active in Reports: 07/31/2008

Number of Days to Update: 9

Source: California Regional Water Quality Control Board Central Valley Region (5)

Telephone: 916-464-4834 Last EDR Contact: 07/01/2011

Next Scheduled EDR Contact: 10/17/2011 Data Release Frequency: No Update Planned

LUST REG 6V: Leaking Underground Storage Tank Case Listing

Leaking Underground Storage Tank locations. Inyo, Kern, Los Angeles, Mono, San Bernardino counties.

Date of Government Version: 06/07/2005 Date Data Arrived at EDR: 06/07/2005 Date Made Active in Reports: 06/29/2005

Number of Days to Update: 22

Source: California Regional Water Quality Control Board Victorville Branch Office (6)

Telephone: 760-241-7365 Last EDR Contact: 09/12/2011

Next Scheduled EDR Contact: 12/26/2011 Data Release Frequency: No Update Planned

INDIAN LUST R10: Leaking Underground Storage Tanks on Indian Land LUSTs on Indian land in Alaska, Idaho, Oregon and Washington.

Date of Government Version: 04/14/2020 Date Data Arrived at EDR: 05/20/2020 Date Made Active in Reports: 08/12/2020

Number of Days to Update: 84

Source: EPA Region 10 Telephone: 206-553-2857 Last EDR Contact: 12/16/2020

Next Scheduled EDR Contact: 02/01/2021 Data Release Frequency: Varies

INDIAN LUST R1: Leaking Underground Storage Tanks on Indian Land
A listing of leaking underground storage tank locations on Indian Land.

Date of Government Version: 04/29/2020 Date Data Arrived at EDR: 05/20/2020 Date Made Active in Reports: 08/12/2020

Number of Days to Update: 84

Source: EPA Region 1 Telephone: 617-918-1313 Last EDR Contact: 12/16/2020

Next Scheduled EDR Contact: 02/01/2021 Data Release Frequency: Varies

INDIAN LUST R4: Leaking Underground Storage Tanks on Indian Land LUSTs on Indian land in Florida, Mississippi and North Carolina.

Date of Government Version: 04/14/2020 Date Data Arrived at EDR: 05/26/2020 Date Made Active in Reports: 08/12/2020

Number of Days to Update: 78

Source: EPA Region 4 Telephone: 404-562-8677 Last EDR Contact: 12/16/2020

Next Scheduled EDR Contact: 02/01/2021 Data Release Frequency: Varies

INDIAN LUST R5: Leaking Underground Storage Tanks on Indian Land

Leaking underground storage tanks located on Indian Land in Michigan, Minnesota and Wisconsin.

Date of Government Version: 04/14/2020 Date Data Arrived at EDR: 05/20/2020 Date Made Active in Reports: 08/12/2020

Number of Days to Update: 84

Source: EPA, Region 5 Telephone: 312-886-7439 Last EDR Contact: 12/16/2020

Next Scheduled EDR Contact: 02/01/2021 Data Release Frequency: Varies

INDIAN LUST R9: Leaking Underground Storage Tanks on Indian Land LUSTs on Indian land in Arizona, California, New Mexico and Nevada

Date of Government Version: 04/08/2020 Date Data Arrived at EDR: 05/20/2020 Date Made Active in Reports: 08/12/2020

Number of Days to Update: 84

Source: Environmental Protection Agency Telephone: 415-972-3372

Next Scheduled EDR Contact: 02/01/2021 Data Release Frequency: Varies

INDIAN LUST R8: Leaking Underground Storage Tanks on Indian Land

LUSTs on Indian land in Colorado, Montana, North Dakota, South Dakota, Utah and Wyoming.

Date of Government Version: 04/14/2020 Date Data Arrived at EDR: 05/20/2020 Date Made Active in Reports: 08/12/2020

Number of Days to Update: 84

Source: EPA Region 8 Telephone: 303-312-6271 Last EDR Contact: 12/16/2020

Last EDR Contact: 12/16/2020

Next Scheduled EDR Contact: 02/01/2021 Data Release Frequency: Varies

INDIAN LUST R7: Leaking Underground Storage Tanks on Indian Land

LUSTs on Indian land in Iowa, Kansas, and Nebraska

Date of Government Version: 04/15/2020 Date Data Arrived at EDR: 05/20/2020 Date Made Active in Reports: 08/12/2020

Number of Days to Update: 84

Source: EPA Region 7 Telephone: 913-551-7003 Last EDR Contact: 12/16/2020

Next Scheduled EDR Contact: 02/01/2021 Data Release Frequency: Varies

INDIAN LUST R6: Leaking Underground Storage Tanks on Indian Land

LUSTs on Indian land in New Mexico and Oklahoma.

Date of Government Version: 04/08/2020 Date Data Arrived at EDR: 05/20/2020 Date Made Active in Reports: 08/12/2020

Number of Days to Update: 84

Source: EPA Region 6 Telephone: 214-665-6597 Last EDR Contact: 12/16/2020

Next Scheduled EDR Contact: 02/01/2021 Data Release Frequency: Varies

CPS-SLIC: Statewide SLIC Cases (GEOTRACKER)

Cleanup Program Sites (CPS; also known as Site Cleanups [SC] and formerly known as Spills, Leaks, Investigations, and Cleanups [SLIC] sites) included in GeoTracker. GeoTracker is the Water Boards data management system for sites that impact, or have the potential to impact, water quality in California, with emphasis on groundwater.

Date of Government Version: 09/08/2020 Date Data Arrived at EDR: 09/08/2020 Date Made Active in Reports: 11/30/2020

Number of Days to Update: 83

Source: State Water Resources Control Board Telephone: 866-480-1028

Last EDR Contact: 12/04/2020

Next Scheduled EDR Contact: 03/22/2021

Data Release Frequency: Varies

SLIC REG 1: Active Toxic Site Investigations

The SLIC (Spills, Leaks, Investigations and Cleanup) program is designed to protect and restore water quality

from spills, leaks, and similar discharges.

Date of Government Version: 04/03/2003 Date Data Arrived at EDR: 04/07/2003 Date Made Active in Reports: 04/25/2003

Number of Days to Update: 18

Source: California Regional Water Quality Control Board, North Coast Region (1)

Telephone: 707-576-2220 Last EDR Contact: 08/01/2011

Next Scheduled EDR Contact: 11/14/2011 Data Release Frequency: No Update Planned

SLIC REG 2: Spills, Leaks, Investigation & Cleanup Cost Recovery Listing

The SLIC (Spills, Leaks, Investigations and Cleanup) program is designed to protect and restore water quality

from spills, leaks, and similar discharges.

Date of Government Version: 09/30/2004 Date Data Arrived at EDR: 10/20/2004 Date Made Active in Reports: 11/19/2004

Number of Days to Update: 30

Source: Regional Water Quality Control Board San Francisco Bay Region (2)

Telephone: 510-286-0457 Last EDR Contact: 09/19/2011

Next Scheduled EDR Contact: 01/02/2012 Data Release Frequency: No Update Planned

SLIC REG 3: Spills, Leaks, Investigation & Cleanup Cost Recovery Listing

The SLIC (Spills, Leaks, Investigations and Cleanup) program is designed to protect and restore water quality

from spills, leaks, and similar discharges.

Date of Government Version: 05/18/2006 Date Data Arrived at EDR: 05/18/2006 Date Made Active in Reports: 06/15/2006

Number of Days to Update: 28

Source: California Regional Water Quality Control Board Central Coast Region (3)

Telephone: 805-549-3147 Last EDR Contact: 07/18/2011

Next Scheduled EDR Contact: 10/31/2011 Data Release Frequency: No Update Planned

SLIC REG 4: Spills, Leaks, Investigation & Cleanup Cost Recovery Listing

The SLIC (Spills, Leaks, Investigations and Cleanup) program is designed to protect and restore water quality

from spills, leaks, and similar discharges.

Date of Government Version: 11/17/2004 Date Data Arrived at EDR: 11/18/2004 Date Made Active in Reports: 01/04/2005

Number of Days to Update: 47

Source: Region Water Quality Control Board Los Angeles Region (4)

Telephone: 213-576-6600 Last EDR Contact: 07/01/2011

Next Scheduled EDR Contact: 10/17/2011
Data Release Frequency: No Update Planned

SLIC REG 5: Spills, Leaks, Investigation & Cleanup Cost Recovery Listing

The SLIC (Spills, Leaks, Investigations and Cleanup) program is designed to protect and restore water quality

from spills, leaks, and similar discharges.

Date of Government Version: 04/01/2005 Date Data Arrived at EDR: 04/05/2005 Date Made Active in Reports: 04/21/2005

Number of Days to Update: 16

Source: Regional Water Quality Control Board Central Valley Region (5)

Telephone: 916-464-3291 Last EDR Contact: 09/12/2011

Next Scheduled EDR Contact: 12/26/2011 Data Release Frequency: No Update Planned

SLIC REG 6V: Spills, Leaks, Investigation & Cleanup Cost Recovery Listing

The SLIC (Spills, Leaks, Investigations and Cleanup) program is designed to protect and restore water quality

from spills, leaks, and similar discharges.

Date of Government Version: 05/24/2005 Date Data Arrived at EDR: 05/25/2005 Date Made Active in Reports: 06/16/2005

Number of Days to Update: 22

Source: Regional Water Quality Control Board, Victorville Branch

Telephone: 619-241-6583 Last EDR Contact: 08/15/2011

Next Scheduled EDR Contact: 11/28/2011 Data Release Frequency: No Update Planned

SLIC REG 6L: SLIC Sites

The SLIC (Spills, Leaks, Investigations and Cleanup) program is designed to protect and restore water quality

from spills, leaks, and similar discharges.

Date of Government Version: 09/07/2004 Date Data Arrived at EDR: 09/07/2004 Date Made Active in Reports: 10/12/2004

Number of Days to Update: 35

Source: California Regional Water Quality Control Board, Lahontan Region

Telephone: 530-542-5574 Last EDR Contact: 08/15/2011

Next Scheduled EDR Contact: 11/28/2011 Data Release Frequency: No Update Planned

SLIC REG 7: SLIC List

The SLIC (Spills, Leaks, Investigations and Cleanup) program is designed to protect and restore water quality

from spills, leaks, and similar discharges.

Date of Government Version: 11/24/2004 Date Data Arrived at EDR: 11/29/2004 Date Made Active in Reports: 01/04/2005

Number of Days to Update: 36

Source: California Regional Quality Control Board, Colorado River Basin Region

Telephone: 760-346-7491 Last EDR Contact: 08/01/2011

Next Scheduled EDR Contact: 11/14/2011 Data Release Frequency: No Update Planned

SLIC REG 8: Spills, Leaks, Investigation & Cleanup Cost Recovery Listing

The SLIC (Spills, Leaks, Investigations and Cleanup) program is designed to protect and restore water quality

from spills, leaks, and similar discharges.

Date of Government Version: 04/03/2008 Date Data Arrived at EDR: 04/03/2008 Date Made Active in Reports: 04/14/2008

Number of Days to Update: 11

Source: California Region Water Quality Control Board Santa Ana Region (8)

Telephone: 951-782-3298 Last EDR Contact: 09/12/2011

Next Scheduled EDR Contact: 12/26/2011 Data Release Frequency: No Update Planned

SLIC REG 9: Spills, Leaks, Investigation & Cleanup Cost Recovery Listing

The SLIC (Spills, Leaks, Investigations and Cleanup) program is designed to protect and restore water quality

from spills, leaks, and similar discharges.

Date of Government Version: 09/10/2007 Date Data Arrived at EDR: 09/11/2007 Date Made Active in Reports: 09/28/2007

Number of Days to Update: 17

Source: California Regional Water Quality Control Board San Diego Region (9)

Telephone: 858-467-2980 Last EDR Contact: 08/08/2011

Next Scheduled EDR Contact: 11/21/2011
Data Release Frequency: No Update Planned

State and tribal registered storage tank lists

FEMA UST: Underground Storage Tank Listing

A listing of all FEMA owned underground storage tanks.

Date of Government Version: 07/21/2020 Date Data Arrived at EDR: 09/03/2020 Date Made Active in Reports: 11/25/2020

Number of Days to Update: 83

Source: FEMA

Telephone: 202-646-5797 Last EDR Contact: 10/01/2020

Next Scheduled EDR Contact: 01/18/2021 Data Release Frequency: Varies

UST CLOSURE: Proposed Closure of Underground Storage Tank (UST) Cases

UST cases that are being considered for closure by either the State Water Resources Control Board or the Executive Director have been posted for a 60-day public comment period. UST Case Closures being proposed for consideration by the State Water Resources Control Board. These are primarily UST cases that meet closure criteria under the decisional framework in State Water Board Resolution No. 92-49 and other Board orders. UST Case Closures proposed for consideration by the Executive Director pursuant to State Water Board Resolution No. 2012-0061. These are cases that meet the criteria of the Low-Threat UST Case Closure Policy. UST Case Closure Review Denials and Approved Orders.

Date of Government Version: 09/03/2020 Date Data Arrived at EDR: 09/08/2020 Date Made Active in Reports: 12/03/2020

Number of Days to Update: 86

Source: State Water Resources Control Board

Telephone: 916-327-7844 Last EDR Contact: 12/08/2020

Next Scheduled EDR Contact: 03/22/2021 Data Release Frequency: Varies

UST: Active UST Facilities

Active UST facilities gathered from the local regulatory agencies

Date of Government Version: 09/08/2020 Date Data Arrived at EDR: 09/08/2020 Date Made Active in Reports: 11/30/2020

Number of Days to Update: 83

Source: SWRCB Telephone: 916-341-5851 Last EDR Contact: 12/04/2020

Next Scheduled EDR Contact: 03/22/2021 Data Release Frequency: Semi-Annually

MILITARY UST SITES: Military UST Sites (GEOTRACKER)

Military ust sites

Date of Government Version: 09/08/2020 Date Data Arrived at EDR: 09/08/2020 Date Made Active in Reports: 11/30/2020

Number of Days to Update: 83

Source: State Water Resources Control Board

Telephone: 866-480-1028 Last EDR Contact: 12/04/2020

Next Scheduled EDR Contact: 03/22/2021 Data Release Frequency: Varies

AST: Aboveground Petroleum Storage Tank Facilities

A listing of aboveground storage tank petroleum storage tank locations.

Date of Government Version: 07/06/2016 Date Data Arrived at EDR: 07/12/2016 Date Made Active in Reports: 09/19/2016

Number of Days to Update: 69

Source: California Environmental Protection Agency

Telephone: 916-327-5092 Last EDR Contact: 12/09/2020

Next Scheduled EDR Contact: 03/29/2021 Data Release Frequency: Varies

INDIAN UST R6: Underground Storage Tanks on Indian Land

The Indian Underground Storage Tank (UST) database provides information about underground storage tanks on Indian land in EPA Region 6 (Louisiana, Arkansas, Oklahoma, New Mexico, Texas and 65 Tribes).

Date of Government Version: 04/08/2020 Date Data Arrived at EDR: 05/20/2020 Date Made Active in Reports: 08/12/2020

Number of Days to Update: 84

Source: EPA Region 6 Telephone: 214-665-7591 Last EDR Contact: 12/16/2020

Next Scheduled EDR Contact: 02/01/2021 Data Release Frequency: Varies

INDIAN UST R7: Underground Storage Tanks on Indian Land

The Indian Underground Storage Tank (UST) database provides information about underground storage tanks on Indian land in EPA Region 7 (Iowa, Kansas, Missouri, Nebraska, and 9 Tribal Nations).

Date of Government Version: 04/03/2020 Date Data Arrived at EDR: 05/20/2020 Date Made Active in Reports: 08/12/2020

Number of Days to Update: 84

Source: EPA Region 7 Telephone: 913-551-7003 Last EDR Contact: 12/16/2020

Next Scheduled EDR Contact: 02/01/2021 Data Release Frequency: Varies

INDIAN UST R9: Underground Storage Tanks on Indian Land

The Indian Underground Storage Tank (UST) database provides information about underground storage tanks on Indian land in EPA Region 9 (Arizona, California, Hawaii, Nevada, the Pacific Islands, and Tribal Nations).

Date of Government Version: 04/08/2020 Date Data Arrived at EDR: 05/20/2020 Date Made Active in Reports: 08/12/2020

Number of Days to Update: 84

Source: EPA Region 9 Telephone: 415-972-3368 Last EDR Contact: 12/16/2020

Next Scheduled EDR Contact: 02/01/2021 Data Release Frequency: Varies

INDIAN UST R10: Underground Storage Tanks on Indian Land

The Indian Underground Storage Tank (UST) database provides information about underground storage tanks on Indian land in EPA Region 10 (Alaska, Idaho, Oregon, Washington, and Tribal Nations).

Date of Government Version: 04/14/2020 Date Data Arrived at EDR: 05/20/2020 Date Made Active in Reports: 08/12/2020

Number of Days to Update: 84

Source: EPA Region 10 Telephone: 206-553-2857 Last EDR Contact: 12/15/2020

Next Scheduled EDR Contact: 02/01/2021 Data Release Frequency: Varies

INDIAN UST R1: Underground Storage Tanks on Indian Land

The Indian Underground Storage Tank (UST) database provides information about underground storage tanks on Indian land in EPA Region 1 (Connecticut, Maine, Massachusetts, New Hampshire, Rhode Island, Vermont and ten Tribal Nations).

Date of Government Version: 04/29/2020 Date Data Arrived at EDR: 05/20/2020 Date Made Active in Reports: 08/12/2020

Number of Days to Update: 84

Source: EPA, Region 1 Telephone: 617-918-1313 Last EDR Contact: 11/16/2020

Next Scheduled EDR Contact: 02/01/2021 Data Release Frequency: Varies

INDIAN UST R8: Underground Storage Tanks on Indian Land

The Indian Underground Storage Tank (UST) database provides information about underground storage tanks on Indian land in EPA Region 8 (Colorado, Montana, North Dakota, South Dakota, Utah, Wyoming and 27 Tribal Nations).

Date of Government Version: 04/14/2020 Date Data Arrived at EDR: 05/20/2020 Date Made Active in Reports: 08/13/2020

Number of Days to Update: 85

Source: EPA Region 8 Telephone: 303-312-6137 Last EDR Contact: 12/16/2020

Next Scheduled EDR Contact: 02/01/2021 Data Release Frequency: Varies

INDIAN UST R4: Underground Storage Tanks on Indian Land

The Indian Underground Storage Tank (UST) database provides information about underground storage tanks on Indian land in EPA Region 4 (Alabama, Florida, Georgia, Kentucky, Mississippi, North Carolina, South Carolina, Tennessee and Tribal Nations)

Date of Government Version: 04/14/2020 Date Data Arrived at EDR: 05/26/2020 Date Made Active in Reports: 08/12/2020

Number of Days to Update: 78

Source: EPA Region 4 Telephone: 404-562-9424 Last EDR Contact: 12/16/2020

Next Scheduled EDR Contact: 02/01/2021 Data Release Frequency: Varies

INDIAN UST R5: Underground Storage Tanks on Indian Land

The Indian Underground Storage Tank (UST) database provides information about underground storage tanks on Indian land in EPA Region 5 (Michigan, Minnesota and Wisconsin and Tribal Nations).

Date of Government Version: 04/14/2020 Date Data Arrived at EDR: 05/20/2020 Date Made Active in Reports: 08/12/2020

Number of Days to Update: 84

Source: EPA Region 5 Telephone: 312-886-6136 Last EDR Contact: 12/16/2020

Next Scheduled EDR Contact: 02/01/2021 Data Release Frequency: Varies

State and tribal voluntary cleanup sites

VCP: Voluntary Cleanup Program Properties

Contains low threat level properties with either confirmed or unconfirmed releases and the project proponents have request that DTSC oversee investigation and/or cleanup activities and have agreed to provide coverage for DTSC's costs.

Date of Government Version: 07/27/2020 Date Data Arrived at EDR: 07/27/2020 Date Made Active in Reports: 10/08/2020

Number of Days to Update: 73

Source: Department of Toxic Substances Control

Telephone: 916-323-3400 Last EDR Contact: 10/26/2020

Next Scheduled EDR Contact: 02/08/2021 Data Release Frequency: Quarterly

INDIAN VCP R1: Voluntary Cleanup Priority Listing

A listing of voluntary cleanup priority sites located on Indian Land located in Region 1.

Date of Government Version: 07/27/2015
Date Data Arrived at EDR: 09/29/2015
Date Made Active in Reports: 02/18/2016

Number of Days to Update: 142

Source: EPA, Region 1 Telephone: 617-918-1102 Last EDR Contact: 12/15/2020

Next Scheduled EDR Contact: 04/05/2021 Data Release Frequency: Varies

INDIAN VCP R7: Voluntary Cleanup Priority Lisitng

A listing of voluntary cleanup priority sites located on Indian Land located in Region 7.

Date of Government Version: 03/20/2008 Date Data Arrived at EDR: 04/22/2008 Date Made Active in Reports: 05/19/2008

Number of Days to Update: 27

Source: EPA, Region 7 Telephone: 913-551-7365 Last EDR Contact: 04/20/2009

Next Scheduled EDR Contact: 07/20/2009 Data Release Frequency: Varies

State and tribal Brownfields sites

BROWNFIELDS: Considered Brownfieds Sites Listing

A listing of sites the SWRCB considers to be Brownfields since these are sites have come to them through the MOA Process.

Date of Government Version: 09/21/2020 Date Data Arrived at EDR: 09/22/2020 Date Made Active in Reports: 12/11/2020

Number of Days to Update: 80

Source: State Water Resources Control Board

Telephone: 916-323-7905 Last EDR Contact: 12/17/2020

Next Scheduled EDR Contact: 04/05/2021 Data Release Frequency: Quarterly

ADDITIONAL ENVIRONMENTAL RECORDS

Local Brownfield lists

US BROWNFIELDS: A Listing of Brownfields Sites

Brownfields are real property, the expansion, redevelopment, or reuse of which may be complicated by the presence or potential presence of a hazardous substance, pollutant, or contaminant. Cleaning up and reinvesting in these properties takes development pressures off of undeveloped, open land, and both improves and protects the environment. Assessment, Cleanup and Redevelopment Exchange System (ACRES) stores information reported by EPA Brownfields grant recipients on brownfields properties assessed or cleaned up with grant funding as well as information on Targeted Brownfields Assessments performed by EPA Regions. A listing of ACRES Brownfield sites is obtained from Cleanups in My Community. Cleanups in My Community provides information on Brownfields properties for which information is reported back to EPA, as well as areas served by Brownfields grant programs.

Date of Government Version: 09/14/2020 Date Data Arrived at EDR: 09/15/2020 Date Made Active in Reports: 12/10/2020

Number of Days to Update: 86

Source: Environmental Protection Agency

Telephone: 202-566-2777 Last EDR Contact: 12/11/2020

Next Scheduled EDR Contact: 03/29/2021 Data Release Frequency: Semi-Annually

Local Lists of Landfill / Solid Waste Disposal Sites

WMUDS/SWAT: Waste Management Unit Database

Waste Management Unit Database System. WMUDS is used by the State Water Resources Control Board staff and the Regional Water Quality Control Boards for program tracking and inventory of waste management units. WMUDS is composed of the following databases: Facility Information, Scheduled Inspections Information, Waste Management Unit Information, SWAT Program Information, SWAT Report Summary Information, SWAT Report Summary Data, Chapter 15 (formerly Subchapter 15) Information, Chapter 15 Monitoring Parameters, TPCA Program Information, RCRA Program Information, Closure Information, and Interested Parties Information.

Date of Government Version: 04/01/2000 Date Data Arrived at EDR: 04/10/2000 Date Made Active in Reports: 05/10/2000

Number of Days to Update: 30

Source: State Water Resources Control Board

Telephone: 916-227-4448 Last EDR Contact: 10/20/2020

Next Scheduled EDR Contact: 02/08/2021 Data Release Frequency: No Update Planned

SWRCY: Recycler Database

A listing of recycling facilities in California.

Date of Government Version: 09/08/2020 Date Data Arrived at EDR: 09/08/2020 Date Made Active in Reports: 11/30/2020

Number of Days to Update: 83

Source: Department of Conservation

Telephone: 916-323-3836 Last EDR Contact: 12/08/2020

Next Scheduled EDR Contact: 03/22/2021 Data Release Frequency: Quarterly

HAULERS: Registered Waste Tire Haulers Listing A listing of registered waste tire haulers.

Date of Government Version: 05/28/2020 Date Data Arrived at EDR: 05/29/2020 Date Made Active in Reports: 08/12/2020

Number of Days to Update: 75

Source: Integrated Waste Management Board

Telephone: 916-341-6422 Last EDR Contact: 11/05/2020

Next Scheduled EDR Contact: 02/22/2021 Data Release Frequency: Varies

INDIAN ODI: Report on the Status of Open Dumps on Indian Lands

Location of open dumps on Indian land.

Date of Government Version: 12/31/1998 Date Data Arrived at EDR: 12/03/2007 Date Made Active in Reports: 01/24/2008

Number of Days to Update: 52

Source: Environmental Protection Agency

Telephone: 703-308-8245 Last EDR Contact: 10/20/2020

Next Scheduled EDR Contact: 02/08/2021 Data Release Frequency: Varies

DEBRIS REGION 9: Torres Martinez Reservation Illegal Dump Site Locations

A listing of illegal dump sites location on the Torres Martinez Indian Reservation located in eastern Riverside County and northern Imperial County, California.

Date of Government Version: 01/12/2009

Date Data Arrived at EDR: 05/07/2009 Date Made Active in Reports: 09/21/2009

Number of Days to Update: 137

Source: EPA, Region 9 Telephone: 415-947-4219 Last EDR Contact: 10/13/2020

Next Scheduled EDR Contact: 02/01/2021
Data Release Frequency: No Update Planned

ODI: Open Dump Inventory

An open dump is defined as a disposal facility that does not comply with one or more of the Part 257 or Part 258 Subtitle D Criteria.

Date of Government Version: 06/30/1985 Date Data Arrived at EDR: 08/09/2004 Date Made Active in Reports: 09/17/2004

Number of Days to Update: 39

Source: Environmental Protection Agency

Telephone: 800-424-9346 Last EDR Contact: 06/09/2004 Next Scheduled EDR Contact: N/A

Data Release Frequency: No Update Planned

IHS OPEN DUMPS: Open Dumps on Indian Land

A listing of all open dumps located on Indian Land in the United States.

Date of Government Version: 04/01/2014
Date Data Arrived at EDR: 08/06/2014
Date Made Active in Reports: 01/29/2015

Number of Days to Update: 176

Source: Department of Health & Human Serivces, Indian Health Service

Telephone: 301-443-1452 Last EDR Contact: 10/30/2020

Next Scheduled EDR Contact: 02/08/2021 Data Release Frequency: Varies

Local Lists of Hazardous waste / Contaminated Sites

US HIST CDL: National Clandestine Laboratory Register

A listing of clandestine drug lab locations that have been removed from the DEAs National Clandestine Laboratory Register.

Date of Government Version: 03/18/2020 Date Data Arrived at EDR: 03/19/2020 Date Made Active in Reports: 06/09/2020

Number of Days to Update: 82

Source: Drug Enforcement Administration

Telephone: 202-307-1000 Last EDR Contact: 11/16/2020

Next Scheduled EDR Contact: 03/08/2021 Data Release Frequency: No Update Planned

HIST CAL-SITES: Calsites Database

The Calsites database contains potential or confirmed hazardous substance release properties. In 1996, California EPA reevaluated and significantly reduced the number of sites in the Calsites database. No longer updated by the state agency. It has been replaced by ENVIROSTOR.

Date of Government Version: 08/08/2005 Date Data Arrived at EDR: 08/03/2006 Date Made Active in Reports: 08/24/2006

Number of Days to Update: 21

Source: Department of Toxic Substance Control

Telephone: 916-323-3400 Last EDR Contact: 02/23/2009

Next Scheduled EDR Contact: 05/25/2009 Data Release Frequency: No Update Planned

SCH: School Property Evaluation Program

This category contains proposed and existing school sites that are being evaluated by DTSC for possible hazardous materials contamination. In some cases, these properties may be listed in the CalSites category depending on the level of threat to public health and safety or the environment they pose.

Date of Government Version: 07/27/2020 Date Data Arrived at EDR: 07/27/2020 Date Made Active in Reports: 10/08/2020

Number of Days to Update: 73

Source: Department of Toxic Substances Control

Telephone: 916-323-3400 Last EDR Contact: 10/26/2020

Next Scheduled EDR Contact: 02/08/2021 Data Release Frequency: Quarterly

CDL: Clandestine Drug Labs

A listing of drug lab locations. Listing of a location in this database does not indicate that any illegal drug lab materials were or were not present there, and does not constitute a determination that the location either requires or does not require additional cleanup work.

Date of Government Version: 06/30/2019 Date Data Arrived at EDR: 05/28/2020 Date Made Active in Reports: 08/12/2020

Number of Days to Update: 76

Source: Department of Toxic Substances Control

Telephone: 916-255-6504 Last EDR Contact: 11/11/2020

Next Scheduled EDR Contact: 01/18/2021 Data Release Frequency: Varies

TOXIC PITS: Toxic Pits Cleanup Act Sites

Toxic PITS Cleanup Act Sites. TOXIC PITS identifies sites suspected of containing hazardous substances where cleanup has not yet been completed.

Date of Government Version: 07/01/1995 Date Data Arrived at EDR: 08/30/1995 Date Made Active in Reports: 09/26/1995

Number of Days to Update: 27

Source: State Water Resources Control Board

Telephone: 916-227-4364 Last EDR Contact: 01/26/2009

Next Scheduled EDR Contact: 04/27/2009 Data Release Frequency: No Update Planned

CERS HAZ WASTE: CERS HAZ WASTE

List of sites in the California Environmental Protection Agency (CalEPA) Regulated Site Portal which fall under the Hazardous Chemical Management, Hazardous Waste Onsite Treatment, Household Hazardous Waste Collection, Hazardous Waste Generator, and RCRA LQ HW Generator programs.

Date of Government Version: 07/20/2020 Date Data Arrived at EDR: 07/21/2020 Date Made Active in Reports: 10/07/2020

Number of Days to Update: 78

Source: CalEPA

Telephone: 916-323-2514 Last EDR Contact: 10/19/2020

Next Scheduled EDR Contact: 02/01/2021 Data Release Frequency: Quarterly

US CDL: Clandestine Drug Labs

A listing of clandestine drug lab locations. The U.S. Department of Justice ("the Department") provides this web site as a public service. It contains addresses of some locations where law enforcement agencies reported they found chemicals or other items that indicated the presence of either clandestine drug laboratories or dumpsites. In most cases, the source of the entries is not the Department, and the Department has not verified the entry and does not guarantee its accuracy. Members of the public must verify the accuracy of all entries by, for example, contacting local law enforcement and local health departments.

Date of Government Version: 03/18/2020 Date Data Arrived at EDR: 03/19/2020 Date Made Active in Reports: 06/09/2020

Number of Days to Update: 82

Source: Drug Enforcement Administration

Telephone: 202-307-1000 Last EDR Contact: 11/16/2020

Next Scheduled EDR Contact: 03/08/2021 Data Release Frequency: Quarterly

PFAS: PFAS Contamination Site Location Listing

A listing of PFAS contaminated sites included in the GeoTracker database.

Date of Government Version: 09/08/2020 Date Data Arrived at EDR: 09/08/2020 Date Made Active in Reports: 12/01/2020

Number of Days to Update: 84

Source: State Water Resources Control Board

Telephone: 866-480-1028 Last EDR Contact: 12/08/2020

Next Scheduled EDR Contact: 03/22/2021

Data Release Frequency: Varies

Local Lists of Registered Storage Tanks

SWEEPS UST: SWEEPS UST Listing

Statewide Environmental Evaluation and Planning System. This underground storage tank listing was updated and maintained by a company contacted by the SWRCB in the early 1990's. The listing is no longer updated or maintained. The local agency is the contact for more information on a site on the SWEEPS list.

Date of Government Version: 06/01/1994 Date Data Arrived at EDR: 07/07/2005 Date Made Active in Reports: 08/11/2005

Number of Days to Update: 35

Source: State Water Resources Control Board

Telephone: N/A

Last EDR Contact: 06/03/2005 Next Scheduled EDR Contact: N/A

Data Release Frequency: No Update Planned

UST MENDOCINO: Mendocino County UST Database

A listing of underground storage tank locations in Mendocino County.

Date of Government Version: 05/20/2020 Date Data Arrived at EDR: 05/20/2020 Date Made Active in Reports: 08/06/2020

Number of Days to Update: 78

Source: Department of Public Health Telephone: 707-463-4466

Last EDR Contact: 11/16/2020

Next Scheduled EDR Contact: 03/08/2021 Data Release Frequency: Annually

HIST UST: Hazardous Substance Storage Container Database

The Hazardous Substance Storage Container Database is a historical listing of UST sites. Refer to local/county source for current data.

Date of Government Version: 10/15/1990 Date Data Arrived at EDR: 01/25/1991 Date Made Active in Reports: 02/12/1991

Number of Days to Update: 18

Source: State Water Resources Control Board

Telephone: 916-341-5851 Last EDR Contact: 07/26/2001 Next Scheduled EDR Contact: N/A

Data Release Frequency: No Update Planned

SAN FRANCISCO AST: Aboveground Storage Tank Site Listing

Aboveground storage tank sites

Date of Government Version: 08/03/2020 Date Data Arrived at EDR: 08/05/2020 Date Made Active in Reports: 10/22/2020

Number of Days to Update: 78

Source: San Francisco County Department of Public Health

Telephone: 415-252-3896 Last EDR Contact: 10/28/2020

Next Scheduled EDR Contact: 02/15/2021 Data Release Frequency: Varies

CA FID UST: Facility Inventory Database

The Facility Inventory Database (FID) contains a historical listing of active and inactive underground storage tank locations from the State Water Resource Control Board. Refer to local/county source for current data.

Date of Government Version: 10/31/1994 Date Data Arrived at EDR: 09/05/1995 Date Made Active in Reports: 09/29/1995

Number of Days to Update: 24

Source: California Environmental Protection Agency

Telephone: 916-341-5851 Last EDR Contact: 12/28/1998 Next Scheduled EDR Contact: N/A

Data Release Frequency: No Update Planned

CERS TANKS: California Environmental Reporting System (CERS) Tanks

List of sites in the California Environmental Protection Agency (CalEPA) Regulated Site Portal which fall under the Aboveground Petroleum Storage and Underground Storage Tank regulatory programs.

Date of Government Version: 07/20/2020 Date Data Arrived at EDR: 07/21/2020 Date Made Active in Reports: 10/07/2020

Number of Days to Update: 78

Source: California Environmental Protection Agency

Telephone: 916-323-2514 Last EDR Contact: 10/19/2020

Next Scheduled EDR Contact: 02/01/2021 Data Release Frequency: Quarterly

Local Land Records

LIENS: Environmental Liens Listing

A listing of property locations with environmental liens for California where DTSC is a lien holder.

Date of Government Version: 08/26/2020 Date Data Arrived at EDR: 08/28/2020 Date Made Active in Reports: 11/17/2020

Number of Days to Update: 81

Source: Department of Toxic Substances Control

Telephone: 916-323-3400 Last EDR Contact: 11/23/2020

Next Scheduled EDR Contact: 03/15/2021

Data Release Frequency: Varies

LIENS 2: CERCLA Lien Information

A Federal CERCLA ('Superfund') lien can exist by operation of law at any site or property at which EPA has spent Superfund monies. These monies are spent to investigate and address releases and threatened releases of contamination. CERCLIS provides information as to the identity of these sites and properties.

Date of Government Version: 10/28/2020 Date Data Arrived at EDR: 11/05/2020 Date Made Active in Reports: 11/25/2020

Number of Days to Update: 20

Source: Environmental Protection Agency

Telephone: 202-564-6023 Last EDR Contact: 12/02/2020

Next Scheduled EDR Contact: 01/11/2021 Data Release Frequency: Semi-Annually

DEED: Deed Restriction Listing

Site Mitigation and Brownfields Reuse Program Facility Sites with Deed Restrictions & Hazardous Waste Management Program Facility Sites with Deed / Land Use Restriction. The DTSC Site Mitigation and Brownfields Reuse Program (SMBRP) list includes sites cleaned up under the program's oversight and generally does not include current or former hazardous waste facilities that required a hazardous waste facility permit. The list represents deed restrictions that are active. Some sites have multiple deed restrictions. The DTSC Hazardous Waste Management Program (HWMP) has developed a list of current or former hazardous waste facilities that have a recorded land use restriction at the local county recorder's office. The land use restrictions on this list were required by the DTSC HWMP as a result of the presence of hazardous substances that remain on site after the facility (or part of the facility) has been closed or cleaned up. The types of land use restriction include deed notice, deed restriction, or a land use restriction that binds current and future owners.

Date of Government Version: 08/31/2020 Date Data Arrived at EDR: 08/31/2020 Date Made Active in Reports: 11/20/2020

Number of Days to Update: 81

Source: DTSC and SWRCB Telephone: 916-323-3400 Last EDR Contact: 12/01/2020

Next Scheduled EDR Contact: 03/15/2021 Data Release Frequency: Semi-Annually

Records of Emergency Release Reports

HMIRS: Hazardous Materials Information Reporting System

Hazardous Materials Incident Report System. HMIRS contains hazardous material spill incidents reported to DOT.

Date of Government Version: 09/20/2020 Date Data Arrived at EDR: 09/22/2020 Date Made Active in Reports: 12/14/2020

Number of Days to Update: 83

Source: U.S. Department of Transportation

Telephone: 202-366-4555 Last EDR Contact: 12/17/2020

Next Scheduled EDR Contact: 04/05/2021 Data Release Frequency: Quarterly

CHMIRS: California Hazardous Material Incident Report System

California Hazardous Material Incident Reporting System. CHMIRS contains information on reported hazardous material incidents (accidental releases or spills).

Date of Government Version: 06/30/2020 Date Data Arrived at EDR: 07/21/2020 Date Made Active in Reports: 10/07/2020

Number of Days to Update: 78

Source: Office of Emergency Services

Telephone: 916-845-8400 Last EDR Contact: 10/19/2020

Next Scheduled EDR Contact: 02/01/2021 Data Release Frequency: Semi-Annually

LDS: Land Disposal Sites Listing (GEOTRACKER)

Land Disposal sites (Landfills) included in GeoTracker. GeoTracker is the Water Boards data management system for sites that impact, or have the potential to impact, water quality in California, with emphasis on groundwater.

Date of Government Version: 09/08/2020 Date Data Arrived at EDR: 09/08/2020 Date Made Active in Reports: 11/30/2020

Number of Days to Update: 83

Source: State Water Qualilty Control Board

Telephone: 866-480-1028 Last EDR Contact: 12/04/2020

Next Scheduled EDR Contact: 03/22/2021 Data Release Frequency: Quarterly

MCS: Military Cleanup Sites Listing (GEOTRACKER)

Military sites (consisting of: Military UST sites; Military Privatized sites; and Military Cleanup sites [formerly known as DoD non UST]) included in GeoTracker. GeoTracker is the Water Boards data management system for sites that impact, or have the potential to impact, water quality in California, with emphasis on groundwater.

Date of Government Version: 09/08/2020 Date Data Arrived at EDR: 09/08/2020 Date Made Active in Reports: 11/30/2020

Number of Days to Update: 83

Source: State Water Resources Control Board

Telephone: 866-480-1028 Last EDR Contact: 12/04/2020

Next Scheduled EDR Contact: 03/22/2021 Data Release Frequency: Quarterly

SPILLS 90: SPILLS90 data from FirstSearch

Spills 90 includes those spill and release records available exclusively from FirstSearch databases. Typically, they may include chemical, oil and/or hazardous substance spills recorded after 1990. Duplicate records that are already included in EDR incident and release records are not included in Spills 90.

Date of Government Version: 06/06/2012 Date Data Arrived at EDR: 01/03/2013 Date Made Active in Reports: 02/22/2013

Number of Days to Update: 50

Source: FirstSearch Telephone: N/A

Last EDR Contact: 01/03/2013 Next Scheduled EDR Contact: N/A

Data Release Frequency: No Update Planned

Other Ascertainable Records

RCRA NonGen / NLR: RCRA - Non Generators / No Longer Regulated

RCRAInfo is EPA's comprehensive information system, providing access to data supporting the Resource Conservation and Recovery Act (RCRA) of 1976 and the Hazardous and Solid Waste Amendments (HSWA) of 1984. The database includes selective information on sites which generate, transport, store, treat and/or dispose of hazardous waste as defined by the Resource Conservation and Recovery Act (RCRA). Non-Generators do not presently generate hazardous waste.

Date of Government Version: 12/14/2020 Date Data Arrived at EDR: 12/17/2020 Date Made Active in Reports: 12/22/2020

Number of Days to Update: 5

Source: Environmental Protection Agency

Telephone: (415) 495-8895 Last EDR Contact: 12/17/2020

Next Scheduled EDR Contact: 04/05/2021 Data Release Frequency: Quarterly

FUDS: Formerly Used Defense Sites

The listing includes locations of Formerly Used Defense Sites properties where the US Army Corps of Engineers is actively working or will take necessary cleanup actions.

Date of Government Version: 08/05/2020 Date Data Arrived at EDR: 08/13/2020 Date Made Active in Reports: 10/21/2020

Number of Days to Update: 69

Source: U.S. Army Corps of Engineers

Telephone: 202-528-4285 Last EDR Contact: 11/17/2020

Next Scheduled EDR Contact: 03/01/2021 Data Release Frequency: Varies

DOD: Department of Defense Sites

This data set consists of federally owned or administered lands, administered by the Department of Defense, that have any area equal to or greater than 640 acres of the United States, Puerto Rico, and the U.S. Virgin Islands.

Date of Government Version: 12/31/2005 Date Data Arrived at EDR: 11/10/2006 Date Made Active in Reports: 01/11/2007

Number of Days to Update: 62

Source: USGS

Telephone: 888-275-8747 Last EDR Contact: 10/13/2020

Next Scheduled EDR Contact: 01/25/2021 Data Release Frequency: Semi-Annually

FEDLAND: Federal and Indian Lands

Federally and Indian administrated lands of the United States. Lands included are administrated by: Army Corps of Engineers, Bureau of Reclamation, National Wild and Scenic River, National Wildlife Refuge, Public Domain Land, Wilderness, Wilderness Study Area, Wildlife Management Area, Bureau of Indian Affairs, Bureau of Land Management, Department of Justice, Forest Service, Fish and Wildlife Service, National Park Service.

Date of Government Version: 04/02/2018
Date Data Arrived at EDR: 04/11/2018
Date Made Active in Reports: 11/06/2019

Number of Days to Update: 574

Source: U.S. Geological Survey Telephone: 888-275-8747 Last EDR Contact: 10/08/2020

Next Scheduled EDR Contact: 01/18/2021

Data Release Frequency: N/A

SCRD DRYCLEANERS: State Coalition for Remediation of Drycleaners Listing

The State Coalition for Remediation of Drycleaners was established in 1998, with support from the U.S. EPA Office of Superfund Remediation and Technology Innovation. It is comprised of representatives of states with established drycleaner remediation programs. Currently the member states are Alabama, Connecticut, Florida, Illinois, Kansas, Minnesota, Missouri, North Carolina, Oregon, South Carolina, Tennessee, Texas, and Wisconsin.

Date of Government Version: 01/01/2017 Date Data Arrived at EDR: 02/03/2017 Date Made Active in Reports: 04/07/2017

Number of Days to Update: 63

Source: Environmental Protection Agency

Telephone: 615-532-8599 Last EDR Contact: 11/09/2020

Next Scheduled EDR Contact: 02/22/2021 Data Release Frequency: Varies

US FIN ASSUR: Financial Assurance Information

All owners and operators of facilities that treat, store, or dispose of hazardous waste are required to provide proof that they will have sufficient funds to pay for the clean up, closure, and post-closure care of their facilities.

Date of Government Version: 09/21/2020 Date Data Arrived at EDR: 09/22/2020 Date Made Active in Reports: 12/14/2020

Number of Days to Update: 83

Source: Environmental Protection Agency

Telephone: 202-566-1917 Last EDR Contact: 12/17/2020

Next Scheduled EDR Contact: 04/05/2021 Data Release Frequency: Quarterly

EPA WATCH LIST: EPA WATCH LIST

EPA maintains a "Watch List" to facilitate dialogue between EPA, state and local environmental agencies on enforcement matters relating to facilities with alleged violations identified as either significant or high priority. Being on the Watch List does not mean that the facility has actually violated the law only that an investigation by EPA or a state or local environmental agency has led those organizations to allege that an unproven violation has in fact occurred. Being on the Watch List does not represent a higher level of concern regarding the alleged violations that were detected, but instead indicates cases requiring additional dialogue between EPA, state and local agencies - primarily because of the length of time the alleged violation has gone unaddressed or unresolved.

Date of Government Version: 08/30/2013 Date Data Arrived at EDR: 03/21/2014 Date Made Active in Reports: 06/17/2014

Number of Days to Update: 88

Source: Environmental Protection Agency

Telephone: 617-520-3000 Last EDR Contact: 11/02/2020

Next Scheduled EDR Contact: 02/15/2021 Data Release Frequency: Quarterly

2020 COR ACTION: 2020 Corrective Action Program List

The EPA has set ambitious goals for the RCRA Corrective Action program by creating the 2020 Corrective Action Universe. This RCRA cleanup baseline includes facilities expected to need corrective action. The 2020 universe contains a wide variety of sites. Some properties are heavily contaminated while others were contaminated but have since been cleaned up. Still others have not been fully investigated yet, and may require little or no remediation. Inclusion in the 2020 Universe does not necessarily imply failure on the part of a facility to meet its RCRA obligations.

Date of Government Version: 09/30/2017 Date Data Arrived at EDR: 05/08/2018 Date Made Active in Reports: 07/20/2018

Number of Days to Update: 73

Source: Environmental Protection Agency

Telephone: 703-308-4044 Last EDR Contact: 11/06/2020

Next Scheduled EDR Contact: 02/15/2021 Data Release Frequency: Varies

TSCA: Toxic Substances Control Act

Toxic Substances Control Act. TSCA identifies manufacturers and importers of chemical substances included on the TSCA Chemical Substance Inventory list. It includes data on the production volume of these substances by plant site.

Date of Government Version: 12/31/2016 Date Data Arrived at EDR: 06/17/2020 Date Made Active in Reports: 09/10/2020

Number of Days to Update: 85

Source: EPA

Telephone: 202-260-5521 Last EDR Contact: 12/18/2020

Next Scheduled EDR Contact: 03/29/2021 Data Release Frequency: Every 4 Years

TRIS: Toxic Chemical Release Inventory System

Toxic Release Inventory System. TRIS identifies facilities which release toxic chemicals to the air, water and land in reportable quantities under SARA Title III Section 313.

Date of Government Version: 12/31/2018 Date Data Arrived at EDR: 08/14/2020 Date Made Active in Reports: 11/04/2020

Number of Days to Update: 82

Source: EPA

Telephone: 202-566-0250 Last EDR Contact: 11/17/2020

Next Scheduled EDR Contact: 03/01/2021 Data Release Frequency: Annually

SSTS: Section 7 Tracking Systems

Section 7 of the Federal Insecticide, Fungicide and Rodenticide Act, as amended (92 Stat. 829) requires all registered pesticide-producing establishments to submit a report to the Environmental Protection Agency by March 1st each year. Each establishment must report the types and amounts of pesticides, active ingredients and devices being produced, and those having been produced and sold or distributed in the past year.

Date of Government Version: 07/20/2020 Date Data Arrived at EDR: 07/21/2020 Date Made Active in Reports: 10/08/2020

Number of Days to Update: 79

Source: EPA

Telephone: 202-564-4203 Last EDR Contact: 10/19/2020

Next Scheduled EDR Contact: 02/01/2021 Data Release Frequency: Annually

ROD: Records Of Decision

Record of Decision. ROD documents mandate a permanent remedy at an NPL (Superfund) site containing technical and health information to aid in the cleanup.

Date of Government Version: 10/28/2020 Date Data Arrived at EDR: 11/05/2020 Date Made Active in Reports: 11/25/2020

Number of Days to Update: 20

Source: EPA

Telephone: 703-416-0223 Last EDR Contact: 12/02/2020

Next Scheduled EDR Contact: 03/15/2021 Data Release Frequency: Annually

RMP: Risk Management Plans

When Congress passed the Clean Air Act Amendments of 1990, it required EPA to publish regulations and guidance for chemical accident prevention at facilities using extremely hazardous substances. The Risk Management Program Rule (RMP Rule) was written to implement Section 112(r) of these amendments. The rule, which built upon existing industry codes and standards, requires companies of all sizes that use certain flammable and toxic substances to develop a Risk Management Program, which includes a(n): Hazard assessment that details the potential effects of an accidental release, an accident history of the last five years, and an evaluation of worst-case and alternative accidental releases; Prevention program that includes safety precautions and maintenance, monitoring, and employee training measures; and Emergency response program that spells out emergency health care, employee training measures and procedures for informing the public and response agencies (e.g the fire department) should an accident occur.

Date of Government Version: 07/24/2020 Date Data Arrived at EDR: 08/03/2020 Date Made Active in Reports: 10/21/2020

Number of Days to Update: 79

Source: Environmental Protection Agency

Telephone: 202-564-8600 Last EDR Contact: 10/14/2020

Next Scheduled EDR Contact: 02/01/2021 Data Release Frequency: Varies

RAATS: RCRA Administrative Action Tracking System

RCRA Administration Action Tracking System. RAATS contains records based on enforcement actions issued under RCRA pertaining to major violators and includes administrative and civil actions brought by the EPA. For administration actions after September 30, 1995, data entry in the RAATS database was discontinued. EPA will retain a copy of the database for historical records. It was necessary to terminate RAATS because a decrease in agency resources made it impossible to continue to update the information contained in the database.

Date of Government Version: 04/17/1995 Date Data Arrived at EDR: 07/03/1995 Date Made Active in Reports: 08/07/1995

Number of Days to Update: 35

Source: EPA

Telephone: 202-564-4104 Last EDR Contact: 06/02/2008

Next Scheduled EDR Contact: 09/01/2008 Data Release Frequency: No Update Planned

PRP: Potentially Responsible Parties

A listing of verified Potentially Responsible Parties

Date of Government Version: 04/27/2020 Date Data Arrived at EDR: 05/06/2020 Date Made Active in Reports: 06/09/2020

Number of Days to Update: 34

Source: EPA

Telephone: 202-564-6023 Last EDR Contact: 12/02/2020

Next Scheduled EDR Contact: 02/15/2021 Data Release Frequency: Quarterly

PADS: PCB Activity Database System

PCB Activity Database. PADS Identifies generators, transporters, commercial storers and/or brokers and disposers of PCB's who are required to notify the EPA of such activities.

Date of Government Version: 10/09/2019 Date Data Arrived at EDR: 10/11/2019 Date Made Active in Reports: 12/20/2019

Number of Days to Update: 70

Source: EPA

Telephone: 202-566-0500 Last EDR Contact: 10/02/2020

Next Scheduled EDR Contact: 01/18/2021 Data Release Frequency: Annually

ICIS: Integrated Compliance Information System

The Integrated Compliance Information System (ICIS) supports the information needs of the national enforcement and compliance program as well as the unique needs of the National Pollutant Discharge Elimination System (NPDES) program.

Date of Government Version: 11/18/2016 Date Data Arrived at EDR: 11/23/2016 Date Made Active in Reports: 02/10/2017

Number of Days to Update: 79

Source: Environmental Protection Agency

Telephone: 202-564-2501 Last EDR Contact: 10/01/2020

Next Scheduled EDR Contact: 01/18/2021 Data Release Frequency: Quarterly

FTTS: FIFRA/ TSCA Tracking System - FIFRA (Federal Insecticide, Fungicide, & Rodenticide Act)/TSCA (Toxic Substances Control Act)

FTTS tracks administrative cases and pesticide enforcement actions and compliance activities related to FIFRA, TSCA and EPCRA (Emergency Planning and Community Right-to-Know Act). To maintain currency, EDR contacts the Agency on a quarterly basis.

Date of Government Version: 04/09/2009 Date Data Arrived at EDR: 04/16/2009 Date Made Active in Reports: 05/11/2009

Number of Days to Update: 25

Source: EPA/Office of Prevention, Pesticides and Toxic Substances

Telephone: 202-566-1667 Last EDR Contact: 08/18/2017

Next Scheduled EDR Contact: 12/04/2017 Data Release Frequency: No Update Planned

FTTS INSP: FIFRA/ TSCA Tracking System - FIFRA (Federal Insecticide, Fungicide, & Rodenticide Act)/TSCA (Toxic Substances Control Act) A listing of FIFRA/TSCA Tracking System (FTTS) inspections and enforcements.

Date of Government Version: 04/09/2009 Date Data Arrived at EDR: 04/16/2009 Date Made Active in Reports: 05/11/2009

Number of Days to Update: 25

Source: EPA

Telephone: 202-566-1667 Last EDR Contact: 08/18/2017

Next Scheduled EDR Contact: 12/04/2017 Data Release Frequency: No Update Planned

MLTS: Material Licensing Tracking System

MLTS is maintained by the Nuclear Regulatory Commission and contains a list of approximately 8,100 sites which possess or use radioactive materials and which are subject to NRC licensing requirements. To maintain currency, EDR contacts the Agency on a quarterly basis.

Date of Government Version: 08/05/2020 Date Data Arrived at EDR: 08/10/2020 Date Made Active in Reports: 10/08/2020

Number of Days to Update: 59

Source: Nuclear Regulatory Commission Telephone: 301-415-7169

Last EDR Contact: 10/12/2020

Next Scheduled EDR Contact: 01/31/2021 Data Release Frequency: Quarterly

COAL ASH DOE: Steam-Electric Plant Operation Data
A listing of power plants that store ash in surface ponds.

Date of Government Version: 12/31/2018 Date Data Arrived at EDR: 12/04/2019 Date Made Active in Reports: 01/15/2020

Number of Days to Update: 42

Source: Department of Energy Telephone: 202-586-8719 Last EDR Contact: 12/01/2020

Next Scheduled EDR Contact: 03/15/2021 Data Release Frequency: Varies

COAL ASH EPA: Coal Combustion Residues Surface Impoundments List

A listing of coal combustion residues surface impoundments with high hazard potential ratings.

Date of Government Version: 01/12/2017 Date Data Arrived at EDR: 03/05/2019 Date Made Active in Reports: 11/11/2019

Number of Days to Update: 251

Source: Environmental Protection Agency

Telephone: N/A

Last EDR Contact: 11/30/2020

Next Scheduled EDR Contact: 03/15/2021 Data Release Frequency: Varies

PCB TRANSFORMER: PCB Transformer Registration Database

The database of PCB transformer registrations that includes all PCB registration submittals.

Date of Government Version: 09/13/2019 Date Data Arrived at EDR: 11/06/2019 Date Made Active in Reports: 02/10/2020

Number of Days to Update: 96

Source: Environmental Protection Agency

Telephone: 202-566-0517 Last EDR Contact: 11/06/2021

Next Scheduled EDR Contact: 02/15/2021 Data Release Frequency: Varies

RADINFO: Radiation Information Database

The Radiation Information Database (RADINFO) contains information about facilities that are regulated by U.S. Environmental Protection Agency (EPA) regulations for radiation and radioactivity.

Date of Government Version: 07/01/2019 Date Data Arrived at EDR: 07/01/2019 Date Made Active in Reports: 09/23/2019

Number of Days to Update: 84

Source: Environmental Protection Agency

Telephone: 202-343-9775 Last EDR Contact: 09/24/2020

Next Scheduled EDR Contact: 01/11/2021 Data Release Frequency: Quarterly

HIST FTTS: FIFRA/TSCA Tracking System Administrative Case Listing

A complete administrative case listing from the FIFRA/TSCA Tracking System (FTTS) for all ten EPA regions. The information was obtained from the National Compliance Database (NCDB). NCDB supports the implementation of FIFRA (Federal Insecticide, Fungicide, and Rodenticide Act) and TSCA (Toxic Substances Control Act). Some EPA regions are now closing out records. Because of that, and the fact that some EPA regions are not providing EPA Headquarters with updated records, it was decided to create a HIST FTTS database. It included records that may not be included in the newer FTTS database updates. This database is no longer updated.

Date of Government Version: 10/19/2006 Date Data Arrived at EDR: 03/01/2007 Date Made Active in Reports: 04/10/2007

Number of Days to Update: 40

Source: Environmental Protection Agency

Telephone: 202-564-2501 Last EDR Contact: 12/17/2007

Next Scheduled EDR Contact: 03/17/2008

Data Release Frequency: No Update Planned

HIST FTTS INSP: FIFRA/TSCA Tracking System Inspection & Enforcement Case Listing

A complete inspection and enforcement case listing from the FIFRA/TSCA Tracking System (FTTS) for all ten EPA regions. The information was obtained from the National Compliance Database (NCDB). NCDB supports the implementation of FIFRA (Federal Insecticide, Fungicide, and Rodenticide Act) and TSCA (Toxic Substances Control Act). Some EPA regions are now closing out records. Because of that, and the fact that some EPA regions are not providing EPA Headquarters with updated records, it was decided to create a HIST FTTS database. It included records that may not be included in the newer FTTS database updates. This database is no longer updated.

Date of Government Version: 10/19/2006 Date Data Arrived at EDR: 03/01/2007 Date Made Active in Reports: 04/10/2007

Number of Days to Update: 40

Source: Environmental Protection Agency

Telephone: 202-564-2501 Last EDR Contact: 12/17/2008

Next Scheduled EDR Contact: 03/17/2008 Data Release Frequency: No Update Planned

DOT OPS: Incident and Accident Data

Department of Transporation, Office of Pipeline Safety Incident and Accident data.

Date of Government Version: 01/02/2020 Date Data Arrived at EDR: 01/28/2020 Date Made Active in Reports: 04/17/2020

Number of Days to Update: 80

Source: Department of Transporation, Office of Pipeline Safety

Telephone: 202-366-4595 Last EDR Contact: 10/27/2020

Next Scheduled EDR Contact: 02/08/2021 Data Release Frequency: Quarterly

CONSENT: Superfund (CERCLA) Consent Decrees

Major legal settlements that establish responsibility and standards for cleanup at NPL (Superfund) sites. Released periodically by United States District Courts after settlement by parties to litigation matters.

Date of Government Version: 06/30/2020 Date Data Arrived at EDR: 07/15/2020 Date Made Active in Reports: 07/21/2020

Number of Days to Update: 6

Source: Department of Justice, Consent Decree Library

Telephone: Varies

Last EDR Contact: 10/01/2020

Next Scheduled EDR Contact: 01/18/2021

Data Release Frequency: Varies

BRS: Biennial Reporting System

The Biennial Reporting System is a national system administered by the EPA that collects data on the generation and management of hazardous waste. BRS captures detailed data from two groups: Large Quantity Generators (LQG) and Treatment, Storage, and Disposal Facilities.

Date of Government Version: 12/31/2017 Date Data Arrived at EDR: 06/22/2020 Date Made Active in Reports: 11/20/2020

Number of Days to Update: 151

Source: EPA/NTIS Telephone: 800-424-9346 Last EDR Contact: 12/23/2020

Next Scheduled EDR Contact: 04/05/2021 Data Release Frequency: Biennially

INDIAN RESERV: Indian Reservations

This map layer portrays Indian administered lands of the United States that have any area equal to or greater than 640 acres.

Date of Government Version: 12/31/2014 Date Data Arrived at EDR: 07/14/2015 Date Made Active in Reports: 01/10/2017

Number of Days to Update: 546

Source: USGS

Telephone: 202-208-3710 Last EDR Contact: 10/06/2020

Next Scheduled EDR Contact: 01/18/2021 Data Release Frequency: Semi-Annually

FUSRAP: Formerly Utilized Sites Remedial Action Program

DOE established the Formerly Utilized Sites Remedial Action Program (FUSRAP) in 1974 to remediate sites where radioactive contamination remained from Manhattan Project and early U.S. Atomic Energy Commission (AEC) operations.

Date of Government Version: 08/08/2017 Date Data Arrived at EDR: 09/11/2018 Date Made Active in Reports: 09/14/2018

Number of Days to Update: 3

Source: Department of Energy Telephone: 202-586-3559 Last EDR Contact: 11/06/2020

Next Scheduled EDR Contact: 02/15/2021 Data Release Frequency: Varies

UMTRA: Uranium Mill Tailings Sites

Uranium ore was mined by private companies for federal government use in national defense programs. When the mills shut down, large piles of the sand-like material (mill tailings) remain after uranium has been extracted from the ore. Levels of human exposure to radioactive materials from the piles are low; however, in some cases tailings were used as construction materials before the potential health hazards of the tailings were recognized.

Date of Government Version: 08/30/2019 Date Data Arrived at EDR: 11/15/2019 Date Made Active in Reports: 01/28/2020

Number of Days to Update: 74

Source: Department of Energy Telephone: 505-845-0011 Last EDR Contact: 11/20/2020

Next Scheduled EDR Contact: 03/01/2021 Data Release Frequency: Varies

LEAD SMELTER 1: Lead Smelter Sites

A listing of former lead smelter site locations.

Date of Government Version: 10/28/2020 Date Data Arrived at EDR: 11/05/2020 Date Made Active in Reports: 11/25/2020

Number of Days to Update: 20

Source: Environmental Protection Agency

Telephone: 703-603-8787 Last EDR Contact: 12/02/2020

Next Scheduled EDR Contact: 01/11/2021 Data Release Frequency: Varies

LEAD SMELTER 2: Lead Smelter Sites

A list of several hundred sites in the U.S. where secondary lead smelting was done from 1931and 1964. These sites

may pose a threat to public health through ingestion or inhalation of contaminated soil or dust

Date of Government Version: 04/05/2001 Date Data Arrived at EDR: 10/27/2010 Date Made Active in Reports: 12/02/2010

Number of Days to Update: 36

Source: American Journal of Public Health Telephone: 703-305-6451

Last EDR Contact: 12/02/2009 Next Scheduled EDR Contact: N/A

Data Release Frequency: No Update Planned

US AIRS (AFS): Aerometric Information Retrieval System Facility Subsystem (AFS)

The database is a sub-system of Aerometric Information Retrieval System (AIRS). AFS contains compliance data on air pollution point sources regulated by the U.S. EPA and/or state and local air regulatory agencies. This information comes from source reports by various stationary sources of air pollution, such as electric power plants, steel mills, factories, and universities, and provides information about the air pollutants they produce. Action, air program, air program pollutant, and general level plant data. It is used to track emissions and compliance data from industrial plants.

Date of Government Version: 10/12/2016 Date Data Arrived at EDR: 10/26/2016 Date Made Active in Reports: 02/03/2017

Number of Days to Update: 100

Source: EPA

Telephone: 202-564-2496 Last EDR Contact: 09/26/2017

Next Scheduled EDR Contact: 01/08/2018 Data Release Frequency: Annually

US AIRS MINOR: Air Facility System Data A listing of minor source facilities.

Date of Government Version: 10/12/2016 Date Data Arrived at EDR: 10/26/2016 Date Made Active in Reports: 02/03/2017

Number of Days to Update: 100

Source: EPA

Telephone: 202-564-2496 Last EDR Contact: 09/26/2017

Next Scheduled EDR Contact: 01/08/2018 Data Release Frequency: Annually

US MINES: Mines Master Index File

Contains all mine identification numbers issued for mines active or opened since 1971. The data also includes violation information.

Date of Government Version: 08/04/2020 Date Data Arrived at EDR: 08/25/2020 Date Made Active in Reports: 11/18/2020

Number of Days to Update: 85

Source: Department of Labor, Mine Safety and Health Administration

Telephone: 303-231-5959 Last EDR Contact: 11/23/2020

Next Scheduled EDR Contact: 03/08/2021 Data Release Frequency: Semi-Annually

MINES VIOLATIONS: MSHA Violation Assessment Data

Mines violation and assessment information. Department of Labor, Mine Safety & Health Administration.

Date of Government Version: 09/10/2020 Date Data Arrived at EDR: 09/15/2020 Date Made Active in Reports: 11/20/2020

Number of Days to Update: 66

Source: DOL, Mine Safety & Health Admi

Telephone: 202-693-9424 Last EDR Contact: 11/24/2020

Next Scheduled EDR Contact: 03/15/2021 Data Release Frequency: Quarterly

US MINES 2: Ferrous and Nonferrous Metal Mines Database Listing

This map layer includes ferrous (ferrous metal mines are facilities that extract ferrous metals, such as iron ore or molybdenum) and nonferrous (Nonferrous metal mines are facilities that extract nonferrous metals, such as gold, silver, copper, zinc, and lead) metal mines in the United States.

Date of Government Version: 05/06/2020 Date Data Arrived at EDR: 05/27/2020 Date Made Active in Reports: 08/13/2020

Number of Days to Update: 78

Source: USGS

Telephone: 703-648-7709 Last EDR Contact: 11/25/2020

Next Scheduled EDR Contact: 03/08/2021 Data Release Frequency: Varies

US MINES 3: Active Mines & Mineral Plants Database Listing

Active Mines and Mineral Processing Plant operations for commodities monitored by the Minerals Information Team of the USGS.

Date of Government Version: 04/14/2011 Date Data Arrived at EDR: 06/08/2011 Date Made Active in Reports: 09/13/2011

Number of Days to Update: 97

Source: USGS

Telephone: 703-648-7709 Last EDR Contact: 11/25/2020

Next Scheduled EDR Contact: 03/08/2021 Data Release Frequency: Varies

ABANDONED MINES: Abandoned Mines

An inventory of land and water impacted by past mining (primarily coal mining) is maintained by OSMRE to provide information needed to implement the Surface Mining Control and Reclamation Act of 1977 (SMCRA). The inventory contains information on the location, type, and extent of AML impacts, as well as, information on the cost associated with the reclamation of those problems. The inventory is based upon field surveys by State, Tribal, and OSMRE program officials. It is dynamic to the extent that it is modified as new problems are identified and existing problems are reclaimed.

Date of Government Version: 09/16/2020 Date Data Arrived at EDR: 09/17/2020 Date Made Active in Reports: 12/10/2020

Number of Days to Update: 84

Source: Department of Interior Telephone: 202-208-2609 Last EDR Contact: 12/10/2020

Next Scheduled EDR Contact: 03/22/2021 Data Release Frequency: Quarterly

FINDS: Facility Index System/Facility Registry System

Facility Index System. FINDS contains both facility information and 'pointers' to other sources that contain more detail. EDR includes the following FINDS databases in this report: PCS (Permit Compliance System), AIRS (Aerometric Information Retrieval System), DOCKET (Enforcement Docket used to manage and track information on civil judicial enforcement cases for all environmental statutes), FURS (Federal Underground Injection Control), C-DOCKET (Criminal Docket System used to track criminal enforcement actions for all environmental statutes), FFIS (Federal Facilities Information System), STATE (State Environmental Laws and Statutes), and PADS (PCB Activity Data System).

Date of Government Version: 09/04/2020 Date Data Arrived at EDR: 09/15/2020 Date Made Active in Reports: 11/20/2020

Number of Days to Update: 66

Source: EPA

Telephone: (415) 947-8000 Last EDR Contact: 12/01/2020

Next Scheduled EDR Contact: 03/15/2021 Data Release Frequency: Quarterly

UXO: Unexploded Ordnance Sites

A listing of unexploded ordnance site locations

Date of Government Version: 12/31/2018 Date Data Arrived at EDR: 07/02/2020 Date Made Active in Reports: 09/17/2020

Number of Days to Update: 77

Source: Department of Defense Telephone: 703-704-1564 Last EDR Contact: 10/08/2020

Next Scheduled EDR Contact: 01/25/2021 Data Release Frequency: Varies

ECHO: Enforcement & Compliance History Information

ECHO provides integrated compliance and enforcement information for about 800,000 regulated facilities nationwide.

Date of Government Version: 06/27/2020 Date Data Arrived at EDR: 07/02/2020 Date Made Active in Reports: 09/28/2020

Number of Days to Update: 88

Source: Environmental Protection Agency

Telephone: 202-564-2280 Last EDR Contact: 10/06/2020

Next Scheduled EDR Contact: 01/18/2021 Data Release Frequency: Quarterly

DOCKET HWC: Hazardous Waste Compliance Docket Listing

A complete list of the Federal Agency Hazardous Waste Compliance Docket Facilities.

Date of Government Version: 05/31/2018 Date Data Arrived at EDR: 07/26/2018 Date Made Active in Reports: 10/05/2018

Number of Days to Update: 71

Source: Environmental Protection Agency

Telephone: 202-564-0527 Last EDR Contact: 11/17/2020

Next Scheduled EDR Contact: 03/08/2021 Data Release Frequency: Varies

FUELS PROGRAM: EPA Fuels Program Registered Listing

This listing includes facilities that are registered under the Part 80 (Code of Federal Regulations) EPA Fuels

Programs. All companies now are required to submit new and updated registrations.

Date of Government Version: 08/17/2020 Date Data Arrived at EDR: 08/17/2020 Date Made Active in Reports: 10/21/2020

Number of Days to Update: 65

Source: EPA

Telephone: 800-385-6164 Last EDR Contact: 11/13/2020

Next Scheduled EDR Contact: 03/01/2021 Data Release Frequency: Quarterly

CA BOND EXP. PLAN: Bond Expenditure Plan

Department of Health Services developed a site-specific expenditure plan as the basis for an appropriation of

Hazardous Substance Cleanup Bond Act funds. It is not updated.

Date of Government Version: 01/01/1989 Date Data Arrived at EDR: 07/27/1994 Date Made Active in Reports: 08/02/1994

Number of Days to Update: 6

Source: Department of Health Services

Telephone: 916-255-2118 Last EDR Contact: 05/31/1994 Next Scheduled EDR Contact: N/A

Data Release Frequency: No Update Planned

CORTESE: "Cortese" Hazardous Waste & Substances Sites List

The sites for the list are designated by the State Water Resource Control Board (LUST), the Integrated Waste

Board (SWF/LS), and the Department of Toxic Substances Control (Cal-Sites).

Date of Government Version: 06/22/2020 Date Data Arrived at EDR: 06/22/2020 Date Made Active in Reports: 09/04/2020

Number of Days to Update: 74

Source: CAL EPA/Office of Emergency Information

Telephone: 916-323-3400 Last EDR Contact: 12/17/2020

Next Scheduled EDR Contact: 04/05/2021 Data Release Frequency: Quarterly

CUPA LIVERMORE-PLEASANTON: CUPA Facility Listing

list of facilities associated with the various CUPA programs in Livermore-Pleasanton

Date of Government Version: 05/01/2019 Date Data Arrived at EDR: 05/14/2019 Date Made Active in Reports: 07/17/2019

Number of Days to Update: 64

Source: Livermore-Pleasanton Fire Department

Telephone: 925-454-2361 Last EDR Contact: 11/13/2020

Next Scheduled EDR Contact: 02/22/2021 Data Release Frequency: Varies

DRYCLEAN AVAQMD: Antelope Valley Air Quality Management District Drycleaner Listing A listing of dry cleaners in the Antelope Valley Air Quality Management District.

Date of Government Version: 08/25/2020 Date Data Arrived at EDR: 08/26/2020 Date Made Active in Reports: 11/13/2020

Number of Days to Update: 79

Source: Antelope Valley Air Quality Management District

Telephone: 661-723-8070 Last EDR Contact: 11/23/2020

Next Scheduled EDR Contact: 03/15/2021 Data Release Frequency: Varies

DRYCLEANERS: Cleaner Facilities

A list of drycleaner related facilities that have EPA ID numbers. These are facilities with certain SIC codes: power laundries, family and commercial; garment pressing and cleaner's agents; linen supply; coin-operated laundries and cleaning; drycleaning plants, except rugs; carpet and upholster cleaning; industrial launderers; laundry and garment services.

Date of Government Version: 08/06/2020 Date Data Arrived at EDR: 08/28/2020 Date Made Active in Reports: 11/17/2020

Number of Days to Update: 81

Source: Department of Toxic Substance Control

Telephone: 916-327-4498 Last EDR Contact: 11/23/2020

Next Scheduled EDR Contact: 03/15/2021 Data Release Frequency: Annually

DRYCLEAN SOUTH COAST: South Coast Air Quality Management District Drycleaner Listing

A listing of dry cleaners in the South Coast Air Quality Management District

Date of Government Version: 08/19/2020 Date Data Arrived at EDR: 08/21/2020 Date Made Active in Reports: 09/04/2020

Number of Days to Update: 14

Source: South Coast Air Quality Management District

Telephone: 909-396-3211 Last EDR Contact: 11/16/2020

Next Scheduled EDR Contact: 03/08/2021 Data Release Frequency: Varies

EMI: Emissions Inventory Data

Toxics and criteria pollutant emissions data collected by the ARB and local air pollution agencies.

Date of Government Version: 12/31/2018 Date Data Arrived at EDR: 06/16/2020 Date Made Active in Reports: 08/28/2020

Number of Days to Update: 73

Source: California Air Resources Board

Telephone: 916-322-2990 Last EDR Contact: 12/18/2020

Next Scheduled EDR Contact: 03/29/2021

Data Release Frequency: Varies

ENF: Enforcement Action Listing

A listing of Water Board Enforcement Actions. Formal is everything except Oral/Verbal Communication, Notice of Violation, Expedited Payment Letter, and Staff Enforcement Letter.

Date of Government Version: 07/20/2020 Date Data Arrived at EDR: 07/21/2020 Date Made Active in Reports: 10/07/2020

Number of Days to Update: 78

Source: State Water Resoruces Control Board

Telephone: 916-445-9379 Last EDR Contact: 10/19/2020

Next Scheduled EDR Contact: 02/01/2021 Data Release Frequency: Varies

Financial Assurance 1: Financial Assurance Information Listing

Financial Assurance information

Date of Government Version: 07/13/2020 Date Data Arrived at EDR: 07/16/2020 Date Made Active in Reports: 09/29/2020

Number of Days to Update: 75

Source: Department of Toxic Substances Control

Telephone: 916-255-3628 Last EDR Contact: 10/13/2020

Next Scheduled EDR Contact: 02/01/2021 Data Release Frequency: Varies

Financial Assurance 2: Financial Assurance Information Listing

A listing of financial assurance information for solid waste facilities. Financial assurance is intended to ensure that resources are available to pay for the cost of closure, post-closure care, and corrective measures if the owner or operator of a regulated facility is unable or unwilling to pay.

Date of Government Version: 08/05/2020 Date Data Arrived at EDR: 08/05/2020 Date Made Active in Reports: 10/23/2020

Number of Days to Update: 79

Source: California Integrated Waste Management Board

Telephone: 916-341-6066 Last EDR Contact: 11/04/2020

Next Scheduled EDR Contact: 02/22/2021 Data Release Frequency: Varies

HAZNET: Facility and Manifest Data

Facility and Manifest Data. The data is extracted from the copies of hazardous waste manifests received each year by the DTSC. The annual volume of manifests is typically 700,000 - 1,000,000 annually, representing approximately 350,000 - 500,000 shipments. Data are from the manifests submitted without correction, and therefore many contain some invalid values for data elements such as generator ID, TSD ID, waste category, and disposal method. This database begins with calendar year 1993.

Date of Government Version: 12/31/2019 Date Data Arrived at EDR: 04/15/2020 Date Made Active in Reports: 07/02/2020

Number of Days to Update: 78

Source: California Environmental Protection Agency

Telephone: 916-255-1136 Last EDR Contact: 10/05/2020

Next Scheduled EDR Contact: 01/18/2021 Data Release Frequency: Annually

ICE: ICE

Contains data pertaining to the Permitted Facilities with Inspections / Enforcements sites tracked in Envirostor.

Date of Government Version: 08/17/2020 Date Data Arrived at EDR: 08/17/2020 Date Made Active in Reports: 11/05/2020

Number of Days to Update: 80

Source: Department of Toxic Subsances Control

Telephone: 877-786-9427 Last EDR Contact: 11/13/2020

Next Scheduled EDR Contact: 03/01/2021 Data Release Frequency: Quarterly

HIST CORTESE: Hazardous Waste & Substance Site List

The sites for the list are designated by the State Water Resource Control Board [LUST], the Integrated Waste Board [SWF/LS], and the Department of Toxic Substances Control [CALSITES]. This listing is no longer updated by the state agency.

Date of Government Version: 04/01/2001 Date Data Arrived at EDR: 01/22/2009 Date Made Active in Reports: 04/08/2009

Number of Days to Update: 76

Source: Department of Toxic Substances Control

Telephone: 916-323-3400 Last EDR Contact: 01/22/2009 Next Scheduled EDR Contact: N/A

Data Release Frequency: No Update Planned

HWP: EnviroStor Permitted Facilities Listing

Detailed information on permitted hazardous waste facilities and corrective action ("cleanups") tracked in EnviroStor.

Date of Government Version: 08/17/2020 Date Data Arrived at EDR: 08/17/2020 Date Made Active in Reports: 11/05/2020

Number of Days to Update: 80

Source: Department of Toxic Substances Control

Telephone: 916-323-3400 Last EDR Contact: 11/13/2020

Next Scheduled EDR Contact: 03/01/2021 Data Release Frequency: Quarterly

HWT: Registered Hazardous Waste Transporter Database

A listing of hazardous waste transporters. In California, unless specifically exempted, it is unlawful for any person to transport hazardous wastes unless the person holds a valid registration issued by DTSC. A hazardous waste transporter registration is valid for one year and is assigned a unique registration number.

Date of Government Version: 10/05/2020 Date Data Arrived at EDR: 10/06/2020 Date Made Active in Reports: 12/23/2020

Number of Days to Update: 78

Source: Department of Toxic Substances Control

Telephone: 916-440-7145 Last EDR Contact: 10/06/2020

Next Scheduled EDR Contact: 01/18/2021 Data Release Frequency: Quarterly

MINES: Mines Site Location Listing

A listing of mine site locations from the Office of Mine Reclamation.

Date of Government Version: 09/08/2020 Date Data Arrived at EDR: 09/08/2020 Date Made Active in Reports: 11/30/2020

Number of Days to Update: 83

Source: Department of Conservation Telephone: 916-322-1080

Last EDR Contact: 12/08/2020

Next Scheduled EDR Contact: 03/22/2021 Data Release Frequency: Quarterly

MWMP: Medical Waste Management Program Listing

The Medical Waste Management Program (MWMP) ensures the proper handling and disposal of medical waste by permitting and inspecting medical waste Offsite Treatment Facilities (PDF) and Transfer Stations (PDF) throughout the

state. MWMP also oversees all Medical Waste Transporters.

Date of Government Version: 08/31/2020 Date Data Arrived at EDR: 08/31/2020 Date Made Active in Reports: 11/20/2020

Number of Days to Update: 81

Source: Department of Public Health

Telephone: 916-558-1784 Last EDR Contact: 12/01/2020

Next Scheduled EDR Contact: 03/15/2021 Data Release Frequency: Varies

NPDES: NPDES Permits Listing

A listing of NPDES permits, including stormwater.

Date of Government Version: 08/10/2020 Date Data Arrived at EDR: 08/10/2020 Date Made Active in Reports: 10/29/2020

Number of Days to Update: 80

Source: State Water Resources Control Board

Telephone: 916-445-9379 Last EDR Contact: 11/09/2020

Next Scheduled EDR Contact: 02/22/2021 Data Release Frequency: Quarterly

PEST LIC: Pesticide Regulation Licenses Listing

A listing of licenses and certificates issued by the Department of Pesticide Regulation. The DPR issues licenses and/or certificates to: Persons and businesses that apply or sell pesticides; Pest control dealers and brokers; Persons who advise on agricultural pesticide applications.

Date of Government Version: 08/31/2020 Date Data Arrived at EDR: 08/31/2020 Date Made Active in Reports: 11/20/2020

Number of Days to Update: 81

Source: Department of Pesticide Regulation

Telephone: 916-445-4038 Last EDR Contact: 12/01/2020

Next Scheduled EDR Contact: 03/15/2021 Data Release Frequency: Quarterly

PROC: Certified Processors Database A listing of certified processors.

> Date of Government Version: 09/08/2020 Date Data Arrived at EDR: 09/08/2020 Date Made Active in Reports: 12/01/2020

Number of Days to Update: 84

Source: Department of Conservation

Telephone: 916-323-3836 Last EDR Contact: 12/08/2020

Next Scheduled EDR Contact: 03/22/2021 Data Release Frequency: Quarterly

NOTIFY 65: Proposition 65 Records

Listings of all Proposition 65 incidents reported to counties by the State Water Resources Control Board and the Regional Water Quality Control Board. This database is no longer updated by the reporting agency.

Date of Government Version: 12/07/2020 Date Data Arrived at EDR: 12/09/2020 Date Made Active in Reports: 12/10/2020

Number of Days to Update: 1

Source: State Water Resources Control Board

Telephone: 916-445-3846 Last EDR Contact: 12/07/2020

Next Scheduled EDR Contact: 03/29/2021 Data Release Frequency: No Update Planned

UIC: UIC Listing

A listing of wells identified as underground injection wells, in the California Oil and Gas Wells database.

Date of Government Version: 09/08/2020 Date Data Arrived at EDR: 09/08/2020 Date Made Active in Reports: 12/01/2020

Number of Days to Update: 84

Source: Deaprtment of Conservation

Telephone: 916-445-2408 Last EDR Contact: 12/08/2020

Next Scheduled EDR Contact: 03/22/2021 Data Release Frequency: Varies

UIC GEO: Underground Injection Control Sites (GEOTRACKER)

Underground control injection sites

Date of Government Version: 09/08/2020 Date Data Arrived at EDR: 09/08/2020 Date Made Active in Reports: 11/30/2020

Number of Days to Update: 83

Source: State Water Resource Control Board

Telephone: 866-480-1028 Last EDR Contact: 12/04/2020

Next Scheduled EDR Contact: 03/22/2021

Data Release Frequency: Varies

WASTEWATER PITS: Oil Wastewater Pits Listing

Water officials discovered that oil producers have been dumping chemical-laden wastewater into hundreds of unlined pits that are operating without proper permits. Inspections completed by the Central Valley Regional Water Quality Control Board revealed the existence of previously unidentified waste sites. The water boards review found that more than one-third of the region's active disposal pits are operating without permission.

Date of Government Version: 11/19/2019 Date Data Arrived at EDR: 01/07/2020 Date Made Active in Reports: 03/09/2020

Number of Days to Update: 62

Source: RWQCB, Central Valley Region

Telephone: 559-445-5577 Last EDR Contact: 10/09/2020

Next Scheduled EDR Contact: 01/18/2021

Data Release Frequency: Varies

WDS: Waste Discharge System

Sites which have been issued waste discharge requirements.

Date of Government Version: 06/19/2007 Date Data Arrived at EDR: 06/20/2007 Date Made Active in Reports: 06/29/2007

Number of Days to Update: 9

Source: State Water Resources Control Board

Telephone: 916-341-5227 Last EDR Contact: 11/13/2020

Next Scheduled EDR Contact: 03/01/2021 Data Release Frequency: No Update Planned

WIP: Well Investigation Program Case List

Well Investigation Program case in the San Gabriel and San Fernando Valley area.

Date of Government Version: 07/03/2009 Date Data Arrived at EDR: 07/21/2009 Date Made Active in Reports: 08/03/2009

Number of Days to Update: 13

Source: Los Angeles Water Quality Control Board

Telephone: 213-576-6726 Last EDR Contact: 12/15/2020

Next Scheduled EDR Contact: 04/05/2021 Data Release Frequency: No Update Planned

MILITARY PRIV SITES: Military Privatized Sites (GEOTRACKER)

Military privatized sites

Date of Government Version: 09/08/2020 Date Data Arrived at EDR: 09/08/2020 Date Made Active in Reports: 11/30/2020

Number of Days to Update: 83

Source: State Water Resources Control Board

Telephone: 866-480-1028 Last EDR Contact: 12/04/2020

Next Scheduled EDR Contact: 03/22/2021

Data Release Frequency: Varies

PROJECT: Project Sites (GEOTRACKER)

Projects sites

Date of Government Version: 09/08/2020 Date Data Arrived at EDR: 09/08/2020 Date Made Active in Reports: 11/30/2020

Number of Days to Update: 83

Source: State Water Resources Control Board

Telephone: 866-480-1028 Last EDR Contact: 12/04/2020

Next Scheduled EDR Contact: 03/22/2021 Data Release Frequency: Varies

WDR: Waste Discharge Requirements Listing

In general, the Waste Discharge Requirements (WDRs) Program (sometimes also referred to as the "Non Chapter 15 (Non 15) Program") regulates point discharges that are exempt pursuant to Subsection 20090 of Title 27 and not subject to the Federal Water Pollution Control Act. Exemptions from Title 27 may be granted for nine categories of discharges (e.g., sewage, wastewater, etc.) that meet, and continue to meet, the preconditions listed for each specific exemption. The scope of the WDRs Program also includes the discharge of wastes classified as inert, pursuant to section 20230 of Title 27.

Date of Government Version: 09/08/2020 Date Data Arrived at EDR: 09/08/2020 Date Made Active in Reports: 12/01/2020

Number of Days to Update: 84

Source: State Water Resources Control Board

Telephone: 916-341-5810 Last EDR Contact: 12/08/2020

Next Scheduled EDR Contact: 03/22/2021 Data Release Frequency: Quarterly

CIWQS: California Integrated Water Quality System

The California Integrated Water Quality System (CIWQS) is a computer system used by the State and Regional Water Quality Control Boards to track information about places of environmental interest, manage permits and other orders, track inspections, and manage violations and enforcement activities.

Date of Government Version: 08/31/2020 Date Data Arrived at EDR: 08/31/2020 Date Made Active in Reports: 11/20/2020

Number of Days to Update: 81

Source: State Water Resources Control Board

Telephone: 866-794-4977 Last EDR Contact: 12/01/2020

Next Scheduled EDR Contact: 03/01/2021

Data Release Frequency: Varies

CERS: CalEPA Regulated Site Portal Data

The CalEPA Regulated Site Portal database combines data about environmentally regulated sites and facilities in California into a single database. It combines data from a variety of state and federal databases, and provides an overview of regulated activities across the spectrum of environmental programs for any given location in California. These activities include hazardous materials and waste, state and federal cleanups, impacted ground and surface waters, and toxic materials

Date of Government Version: 07/20/2020 Date Data Arrived at EDR: 07/21/2020 Date Made Active in Reports: 10/07/2020

Number of Days to Update: 78

Source: California Environmental Protection Agency

Telephone: 916-323-2514 Last EDR Contact: 10/19/2020

Next Scheduled EDR Contact: 02/01/2021 Data Release Frequency: Varies

NON-CASE INFO: Non-Case Information Sites (GEOTRACKER)

Non-Case Information sites

Date of Government Version: 09/08/2020 Date Data Arrived at EDR: 09/08/2020 Date Made Active in Reports: 11/30/2020

Number of Days to Update: 83

Source: State Water Resources Control Board

Telephone: 866-480-1028 Last EDR Contact: 12/04/2020

Next Scheduled EDR Contact: 03/22/2021 Data Release Frequency: Varies

OTHER OIL GAS: Other Oil & Gas Projects Sites (GEOTRACKER)

Other Oil & Gas Projects sites

Date of Government Version: 09/08/2020 Date Data Arrived at EDR: 09/08/2020 Date Made Active in Reports: 11/30/2020

Number of Days to Update: 83

Source: State Water Resources Control Board

Telephone: 866-480-1028 Last EDR Contact: 12/04/2020

Next Scheduled EDR Contact: 03/22/2021 Data Release Frequency: Varies

PROD WATER PONDS: Produced Water Ponds Sites (GEOTRACKER)

Produced water ponds sites

Date of Government Version: 09/08/2020 Date Data Arrived at EDR: 09/08/2020 Date Made Active in Reports: 11/30/2020

Number of Days to Update: 83

Source: State Water Resources Control Board

Telephone: 866-480-1028 Last EDR Contact: 12/04/2020

Next Scheduled EDR Contact: 03/22/2021 Data Release Frequency: Varies

SAMPLING POINT: Sampling Point? Public Sites (GEOTRACKER)

Sampling point - public sites

Date of Government Version: 09/08/2020 Date Data Arrived at EDR: 09/08/2020 Date Made Active in Reports: 11/30/2020

Number of Days to Update: 83

Source: State Water Resources Control Board

Telephone: 866-480-1028 Last EDR Contact: 12/04/2020

Next Scheduled EDR Contact: 03/22/2021

Data Release Frequency: Varies

WELL STIM PROJ: Well Stimulation Project (GEOTRACKER)

Includes areas of groundwater monitoring plans, a depiction of the monitoring network, and the facilities, boundaries, and subsurface characteristics of the oilfield and the features (oil and gas wells, produced water ponds, UIC

wells, water supply wells, etc?) being monitored

Date of Government Version: 09/08/2020 Date Data Arrived at EDR: 09/08/2020 Date Made Active in Reports: 11/30/2020

Number of Days to Update: 83

Source: State Water Resources Control Board

Telephone: 866-480-1028 Last EDR Contact: 12/04/2020

Next Scheduled EDR Contact: 03/22/2021

Data Release Frequency: Varies

PCS INACTIVE: Listing of Inactive PCS Permits

An inactive permit is a facility that has shut down or is no longer discharging.

Date of Government Version: 11/05/2014 Date Data Arrived at EDR: 01/06/2015 Date Made Active in Reports: 05/06/2015

Number of Days to Update: 120

Source: EPA

Telephone: 202-564-2496 Last EDR Contact: 10/02/2020

Next Scheduled EDR Contact: 01/18/2021 Data Release Frequency: Semi-Annually

PCS: Permit Compliance System

PCS is a computerized management information system that contains data on National Pollutant Discharge Elimination System (NPDES) permit holding facilities. PCS tracks the permit, compliance, and enforcement status of NPDES facilities.

Date of Government Version: 07/14/2011 Date Data Arrived at EDR: 08/05/2011 Date Made Active in Reports: 09/29/2011

Number of Days to Update: 55

Source: EPA, Office of Water Telephone: 202-564-2496 Last EDR Contact: 10/02/2020

Next Scheduled EDR Contact: 01/18/2021 Data Release Frequency: Semi-Annually

HWTS: Hazardous Waste Tracking System

DTSC maintains the Hazardous Waste Tracking System that stores ID number information since the early 1980s and manifest data since 1993. The system collects both manifest copies from the generator and destination facility.

Date of Government Version: 10/13/2020 Date Data Arrived at EDR: 10/14/2020 Date Made Active in Reports: 11/03/2020

Number of Days to Update: 20

Source: Department of Toxic Substances Control

Telephone: 916-324-2444 Last EDR Contact: 10/01/2020

Next Scheduled EDR Contact: 01/18/2021 Data Release Frequency: Varies

PCS ENF: Enforcement data

No description is available for this data

Date of Government Version: 12/31/2014 Date Data Arrived at EDR: 02/05/2015 Date Made Active in Reports: 03/06/2015

Number of Days to Update: 29

Source: EPA

Telephone: 202-564-2497 Last EDR Contact: 10/02/2020

Next Scheduled EDR Contact: 01/18/2021 Data Release Frequency: Varies

MINES MRDS: Mineral Resources Data System

Mineral Resources Data System

Date of Government Version: 04/06/2018 Date Data Arrived at EDR: 10/21/2019 Date Made Active in Reports: 10/24/2019

Number of Days to Update: 3

Source: USGS

Telephone: 703-648-6533 Last EDR Contact: 11/25/2020

Next Scheduled EDR Contact: 03/08/2021

Data Release Frequency: Varies

EDR HIGH RISK HISTORICAL RECORDS

EDR Exclusive Records

EDR MGP: EDR Proprietary Manufactured Gas Plants

The EDR Proprietary Manufactured Gas Plant Database includes records of coal gas plants (manufactured gas plants) compiled by EDR's researchers. Manufactured gas sites were used in the United States from the 1800's to 1950's to produce a gas that could be distributed and used as fuel. These plants used whale oil, rosin, coal, or a mixture of coal, oil, and water that also produced a significant amount of waste. Many of the byproducts of the gas production, such as coal tar (oily waste containing volatile and non-volatile chemicals), sludges, oils and other compounds are potentially hazardous to human health and the environment. The byproduct from this process was frequently disposed of directly at the plant site and can remain or spread slowly, serving as a continuous source of soil and groundwater contamination.

Date of Government Version: N/A Source: EDR, Inc.
Date Data Arrived at EDR: N/A Telephone: N/A
Date Made Active in Reports: N/A Last EDR Contact: N/A

Number of Days to Update: N/A Next Scheduled EDR Contact: N/A

Data Release Frequency: No Update Planned

EDR Hist Auto: EDR Exclusive Historical Auto Stations

EDR has searched selected national collections of business directories and has collected listings of potential gas station/filling station/service station sites that were available to EDR researchers. EDR's review was limited to those categories of sources that might, in EDR's opinion, include gas station/filling station/service station establishments. The categories reviewed included, but were not limited to gas, gas station, gasoline station, filling station, auto, automobile repair, auto service station, service station, etc. This database falls within a category of information EDR classifies as "High Risk Historical Records", or HRHR. EDR's HRHR effort presents unique and sometimes proprietary data about past sites and operations that typically create environmental concerns, but may not show up in current government records searches.

Date of Government Version: N/A Source: EDR, Inc.

Date Data Arrived at EDR: N/A Telephone: N/A

Date Made Active in Reports: N/A Last EDR Contact: N/A

Number of Days to Update: N/A Next Scheduled EDR Contact: N/A Data Release Frequency: Varies

EDR Hist Cleaner: EDR Exclusive Historical Cleaners

EDR has searched selected national collections of business directories and has collected listings of potential dry cleaner sites that were available to EDR researchers. EDR's review was limited to those categories of sources that might, in EDR's opinion, include dry cleaning establishments. The categories reviewed included, but were not limited to dry cleaners, cleaners, laundry, laundromat, cleaning/laundry, wash & dry etc. This database falls within a category of information EDR classifies as "High Risk Historical Records", or HRHR. EDR's HRHR effort presents unique and sometimes proprietary data about past sites and operations that typically create environmental concerns, but may not show up in current government records searches.

Date of Government Version: N/A
Date Data Arrived at EDR: N/A
Date Made Active in Reports: N/A
Number of Days to Update: N/A

Source: EDR, Inc. Telephone: N/A Last EDR Contact: N/A

Next Scheduled EDR Contact: N/A Data Release Frequency: Varies

EDR RECOVERED GOVERNMENT ARCHIVES

Exclusive Recovered Govt. Archives

RGA LF: Recovered Government Archive Solid Waste Facilities List

The EDR Recovered Government Archive Landfill database provides a list of landfills derived from historical databases and includes many records that no longer appear in current government lists. Compiled from Records formerly available from the Department of Resources Recycling and Recovery in California.

Date of Government Version: N/A
Date Data Arrived at EDR: 07/01/2013
Date Made Active in Reports: 01/13/2014
Number of Days to Update: 196

Source: Department of Resources Recycling and Recovery Telephone: $\ensuremath{\mathsf{N}/\mathsf{A}}$

Last EDR Contact: 06/01/2012 Next Scheduled EDR Contact: N/A Data Release Frequency: Varies

RGA LUST: Recovered Government Archive Leaking Underground Storage Tank

The EDR Recovered Government Archive Leaking Underground Storage Tank database provides a list of LUST incidents derived from historical databases and includes many records that no longer appear in current government lists. Compiled from Records formerly available from the State Water Resources Control Board in California.

Date of Government Version: N/A
Date Data Arrived at EDR: 07/01/2013
Date Made Active in Reports: 12/30/2013
Number of Days to Update: 182

Source: State Water Resources Control Board

Telephone: N/A
Last EDR Contact

Last EDR Contact: 06/01/2012 Next Scheduled EDR Contact: N/A Data Release Frequency: Varies

COUNTY RECORDS

ALAMEDA COUNTY:

CS ALAMEDA: Contaminated Sites

A listing of contaminated sites overseen by the Toxic Release Program (oil and groundwater contamination from chemical releases and spills) and the Leaking Underground Storage Tank Program (soil and ground water contamination from leaking petroleum USTs).

Date of Government Version: 01/09/2019 Date Data Arrived at EDR: 01/11/2019 Date Made Active in Reports: 03/05/2019

Source: Alameda County Environmental Health Services

Source: Alameda County Environmental Health Services

Telephone: 510-567-6700 Last EDR Contact: 10/01/2020

Number of Days to Update: 53 Next Scheduled EDR Contact: 01/18/2021
Data Release Frequency: Semi-Annually

UST ALAMEDA: Underground Tanks

Underground storage tank sites located in Alameda county.

Date of Government Version: 10/01/2020 Date Data Arrived at EDR: 10/06/2020 Date Made Active in Reports: 12/23/2020

Telephone: 510-567-6700

Last EDR Contact: 10/01/2020

Number of Days to Update: 78

Next Scheduled EDR Contact: 01/18/2021 Data Release Frequency: Semi-Annually

AMADOR COUNTY:

CUPA AMADOR: CUPA Facility List

Cupa Facility List

Date of Government Version: 05/18/2020 Date Data Arrived at EDR: 05/19/2020 Date Made Active in Reports: 06/01/2020

Number of Days to Update: 13

Source: Amador County Environmental Health

Telephone: 209-223-6439 Last EDR Contact: 10/19/2020

Next Scheduled EDR Contact: 02/15/2021

Data Release Frequency: Varies

BUTTE COUNTY:

CUPA BUTTE: CUPA Facility Listing

Cupa facility list.

Date of Government Version: 04/21/2017 Date Data Arrived at EDR: 04/25/2017 Date Made Active in Reports: 08/09/2017

Number of Days to Update: 106

Source: Public Health Department Telephone: 530-538-7149 Last EDR Contact: 10/01/2020

Next Scheduled EDR Contact: 01/18/2021 Data Release Frequency: No Update Planned

CALVERAS COUNTY:

CUPA CALVERAS: CUPA Facility Listing

Cupa Facility Listing

Date of Government Version: 12/15/2020 Date Data Arrived at EDR: 12/16/2020 Date Made Active in Reports: 12/24/2020

Number of Days to Update: 8

Source: Calveras County Environmental Health

Telephone: 209-754-6399 Last EDR Contact: 12/15/2020

Next Scheduled EDR Contact: 04/05/2021 Data Release Frequency: Quarterly

COLUSA COUNTY:

CUPA COLUSA: CUPA Facility List

Cupa facility list.

Date of Government Version: 04/06/2020 Date Data Arrived at EDR: 04/23/2020 Date Made Active in Reports: 07/10/2020

Number of Days to Update: 78

Source: Health & Human Services Telephone: 530-458-0396 Last EDR Contact: 10/28/2020

Next Scheduled EDR Contact: 02/15/2021 Data Release Frequency: Semi-Annually

CONTRA COSTA COUNTY:

SL CONTRA COSTA: Site List

List includes sites from the underground tank, hazardous waste generator and business plan/2185 programs.

Date of Government Version: 07/16/2020 Date Data Arrived at EDR: 07/22/2020 Date Made Active in Reports: 10/08/2020

Number of Days to Update: 78

Source: Contra Costa Health Services Department

Telephone: 925-646-2286 Last EDR Contact: 10/20/2020

Next Scheduled EDR Contact: 02/08/2021 Data Release Frequency: Semi-Annually

DEL NORTE COUNTY:

CUPA DEL NORTE: CUPA Facility List

Cupa Facility list

Date of Government Version: 06/08/2020 Date Data Arrived at EDR: 08/13/2020 Date Made Active in Reports: 10/22/2020

Number of Days to Update: 70

Source: Del Norte County Environmental Health Division

Telephone: 707-465-0426 Last EDR Contact: 10/20/2020

Next Scheduled EDR Contact: 02/08/2021

Data Release Frequency: Varies

EL DORADO COUNTY:

CUPA EL DORADO: CUPA Facility List

CUPA facility list.

Date of Government Version: 08/13/2020 Date Data Arrived at EDR: 08/13/2020 Date Made Active in Reports: 10/22/2020

Number of Days to Update: 70

Source: El Dorado County Environmental Management Department

Telephone: 530-621-6623 Last EDR Contact: 10/20/2020

Next Scheduled EDR Contact: 02/08/2021

Data Release Frequency: Varies

FRESNO COUNTY:

CUPA FRESNO: CUPA Resources List

Certified Unified Program Agency. CUPA's are responsible for implementing a unified hazardous materials and hazardous waste management regulatory program. The agency provides oversight of businesses that deal with hazardous materials, operate underground storage tanks or aboveground storage tanks.

Date of Government Version: 10/02/2020 Date Data Arrived at EDR: 10/06/2020 Date Made Active in Reports: 12/22/2020

Number of Days to Update: 77

Source: Dept. of Community Health Telephone: 559-445-3271 Last EDR Contact: 12/22/2020

Next Scheduled EDR Contact: 04/12/2021 Data Release Frequency: Semi-Annually

GLENN COUNTY:

CUPA GLENN: CUPA Facility List

Cupa facility list

Date of Government Version: 01/22/2018 Date Data Arrived at EDR: 01/24/2018 Date Made Active in Reports: 03/14/2018

Number of Days to Update: 49

Source: Glenn County Air Pollution Control District

Telephone: 830-934-6500 Last EDR Contact: 10/13/2020

Next Scheduled EDR Contact: 02/01/2021 Data Release Frequency: No Update Planned

HUMBOLDT COUNTY:

CUPA HUMBOLDT: CUPA Facility List

CUPA facility list.

Date of Government Version: 08/13/2020 Date Data Arrived at EDR: 08/17/2020 Date Made Active in Reports: 11/05/2020

Number of Days to Update: 80

Source: Humboldt County Environmental Health

Telephone: N/A

Last EDR Contact: 11/11/2020

Next Scheduled EDR Contact: 03/01/2021 Data Release Frequency: Semi-Annually

IMPERIAL COUNTY:

CUPA IMPERIAL: CUPA Facility List

Cupa facility list.

Date of Government Version: 07/14/2020 Date Data Arrived at EDR: 07/16/2020 Date Made Active in Reports: 09/29/2020

Number of Days to Update: 75

Source: San Diego Border Field Office

Telephone: 760-339-2777 Last EDR Contact: 10/13/2020

Next Scheduled EDR Contact: 02/01/2021 Data Release Frequency: Varies

INYO COUNTY:

CUPA INYO: CUPA Facility List

Cupa facility list.

Date of Government Version: 04/02/2018 Date Data Arrived at EDR: 04/03/2018 Date Made Active in Reports: 06/14/2018

Number of Days to Update: 72

Source: Inyo County Environmental Health Services

Telephone: 760-878-0238 Last EDR Contact: 11/11/2020

Next Scheduled EDR Contact: 03/01/2021

Data Release Frequency: Varies

KERN COUNTY:

CUPA KERN: CUPA Facility List

A listing of sites included in the Kern County Hazardous Material Business Plan.

Date of Government Version: 07/28/2020 Date Data Arrived at EDR: 07/30/2020 Date Made Active in Reports: 10/13/2020

Number of Days to Update: 75

Source: Kern County Public Health Telephone: 661-321-3000 Last EDR Contact: 10/28/2020

Next Scheduled EDR Contact: 02/15/2021 Data Release Frequency: Varies

UST KERN: Underground Storage Tank Sites & Tank Listing

Kern County Sites and Tanks Listing.

Date of Government Version: 07/28/2020 Date Data Arrived at EDR: 07/30/2020 Date Made Active in Reports: 10/14/2020

Number of Days to Update: 76

Source: Kern County Environment Health Services Department

Telephone: 661-862-8700 Last EDR Contact: 10/28/2020

Next Scheduled EDR Contact: 02/15/2021 Data Release Frequency: Quarterly

KINGS COUNTY:

CUPA KINGS: CUPA Facility List

A listing of sites included in the county's Certified Unified Program Agency database. California's Secretary for Environmental Protection established the unified hazardous materials and hazardous waste regulatory program as required by chapter 6.11 of the California Health and Safety Code. The Unified Program consolidates the administration, permits, inspections, and enforcement activities.

Date of Government Version: 05/11/2020 Date Data Arrived at EDR: 05/12/2020 Date Made Active in Reports: 07/27/2020

Number of Days to Update: 76

Source: Kings County Department of Public Health

Telephone: 559-584-1411 Last EDR Contact: 12/15/2020

Next Scheduled EDR Contact: 03/01/2021 Data Release Frequency: Varies

LAKE COUNTY:

CUPA LAKE: CUPA Facility List

Cupa facility list

Date of Government Version: 08/13/2020 Date Data Arrived at EDR: 08/13/2020 Date Made Active in Reports: 10/23/2020

Number of Days to Update: 71

Source: Lake County Environmental Health

Telephone: 707-263-1164 Last EDR Contact: 10/07/2020

Next Scheduled EDR Contact: 01/25/2021 Data Release Frequency: Varies

LASSEN COUNTY:

CUPA LASSEN: CUPA Facility List

Cupa facility list

Date of Government Version: 07/31/2020 Date Data Arrived at EDR: 08/21/2020 Date Made Active in Reports: 11/09/2020

Number of Days to Update: 80

Source: Lassen County Environmental Health

Telephone: 530-251-8528 Last EDR Contact: 10/13/2020

Next Scheduled EDR Contact: 02/01/2021 Data Release Frequency: Varies

LOS ANGELES COUNTY:

AOCONCERN: Key Areas of Concerns in Los Angeles County

San Gabriel Valley areas where VOC contamination is at or above the MCL as designated by region 9 EPA office. Date of Government Version: 3/30/2009 Exide Site area is a cleanup plan of lead-impacted soil surrounding the former

Exide Facility as designated by the DTSC. Date of Government Version: 7/17/2017

Date of Government Version: 03/30/2009 Date Data Arrived at EDR: 03/31/2009 Date Made Active in Reports: 10/23/2009

Number of Days to Update: 206

Source: N/A Telephone: N/A

Last EDR Contact: 12/09/2020

Next Scheduled EDR Contact: 03/29/2021 Data Release Frequency: No Update Planned

HMS LOS ANGELES: HMS: Street Number List

Industrial Waste and Underground Storage Tank Sites.

Date of Government Version: 07/06/2020 Date Data Arrived at EDR: 07/10/2020 Date Made Active in Reports: 09/28/2020

Number of Days to Update: 80

Source: Department of Public Works

Telephone: 626-458-3517 Last EDR Contact: 10/01/2020

Next Scheduled EDR Contact: 01/18/2021 Data Release Frequency: Semi-Annually

LF LOS ANGELES: List of Solid Waste Facilities Solid Waste Facilities in Los Angeles County.

> Date of Government Version: 10/09/2020 Date Data Arrived at EDR: 10/09/2020 Date Made Active in Reports: 12/29/2020

Number of Days to Update: 81

Source: La County Department of Public Works

Telephone: 818-458-5185 Last EDR Contact: 10/09/2020

Next Scheduled EDR Contact: 01/25/2021 Data Release Frequency: Varies

LF LOS ANGELES CITY: City of Los Angeles Landfills

Landfills owned and maintained by the City of Los Angeles.

Date of Government Version: 12/31/2019 Date Data Arrived at EDR: 08/17/2020 Date Made Active in Reports: 11/05/2020

Number of Days to Update: 80

Source: Engineering & Construction Division

Telephone: 213-473-7869 Last EDR Contact: 10/07/2020

Next Scheduled EDR Contact: 01/25/2021 Data Release Frequency: Varies

LOS ANGELES AST: Active & Inactive AST Inventory

A listing of active & inactive above ground petroleum storage tank site locations, located in the City of Los Angeles.

Date of Government Version: 06/01/2019 Date Data Arrived at EDR: 06/25/2019 Date Made Active in Reports: 08/22/2019

Number of Days to Update: 58

Source: Los Angeles Fire Department

Telephone: 213-978-3800 Last EDR Contact: 12/18/2020

Next Scheduled EDR Contact: 04/05/2021 Data Release Frequency: Varies

LOS ANGELES CO LF METHANE: Methane Producing Landfills

This data was created on April 30, 2012 to represent known disposal sites in Los Angeles County that may produce and emanate methane gas. The shapefile contains disposal sites within Los Angeles County that once accepted degradable refuse material. Information used to create this data was extracted from a landfill survey performed by County Engineers (Major Waste System Map, 1973) as well as historical records from CalRecycle, Regional Water Quality Control Board, and Los Angeles County Department of Public Health

Date of Government Version: 04/30/2012 Date Data Arrived at EDR: 04/17/2019 Date Made Active in Reports: 05/29/2019

Number of Days to Update: 42

Source: Los Angeles County Department of Public Works

Telephone: 626-458-6973 Last EDR Contact: 10/12/2020

Next Scheduled EDR Contact: 01/25/2021 Data Release Frequency: No Update Planned

LOS ANGELES HM: Active & Inactive Hazardous Materials Inventory

A listing of active & inactive hazardous materials facility locations, located in the City of Los Angeles.

Date of Government Version: 06/01/2019 Date Data Arrived at EDR: 06/25/2019 Date Made Active in Reports: 08/22/2019

Number of Days to Update: 58

Source: Los Angeles Fire Department

Telephone: 213-978-3800 Last EDR Contact: 12/18/2020

Next Scheduled EDR Contact: 04/05/2021 Data Release Frequency: Varies

LOS ANGELES UST: Active & Inactive UST Inventory

A listing of active & inactive underground storage tank site locations and underground storage tank historical sites, located in the City of Los Angeles.

Date of Government Version: 06/01/2019 Date Data Arrived at EDR: 06/25/2019 Date Made Active in Reports: 08/22/2019

Number of Days to Update: 58

Source: Los Angeles Fire Department

Telephone: 213-978-3800 Last EDR Contact: 12/18/2020

Next Scheduled EDR Contact: 04/05/2021 Data Release Frequency: Varies

SITE MIT LOS ANGELES: Site Mitigation List

Industrial sites that have had some sort of spill or complaint.

Date of Government Version: 07/20/2020 Date Data Arrived at EDR: 10/09/2020 Date Made Active in Reports: 12/29/2020

Number of Days to Update: 81

Source: Community Health Services

Telephone: 323-890-7806 Last EDR Contact: 10/09/2020

Next Scheduled EDR Contact: 01/25/2021 Data Release Frequency: Annually

UST EL SEGUNDO: City of El Segundo Underground Storage Tank

Underground storage tank sites located in El Segundo city.

Date of Government Version: 01/21/2017 Date Data Arrived at EDR: 04/19/2017 Date Made Active in Reports: 05/10/2017

Number of Days to Update: 21

Source: City of El Segundo Fire Department

Telephone: 310-524-2236 Last EDR Contact: 10/07/2020

Next Scheduled EDR Contact: 01/25/2021 Data Release Frequency: No Update Planned

UST LONG BEACH: City of Long Beach Underground Storage Tank
Underground storage tank sites located in the city of Long Beach.

Date of Government Version: 04/22/2019 Date Data Arrived at EDR: 04/23/2019 Date Made Active in Reports: 06/27/2019

Number of Days to Update: 65

Source: City of Long Beach Fire Department

Telephone: 562-570-2563 Last EDR Contact: 10/13/2020

Next Scheduled EDR Contact: 02/01/2021 Data Release Frequency: Varies

UST TORRANCE: City of Torrance Underground Storage Tank
Underground storage tank sites located in the city of Torrance.

Date of Government Version: 09/11/2020 Date Data Arrived at EDR: 10/07/2020 Date Made Active in Reports: 12/23/2020

Number of Days to Update: 77

Source: City of Torrance Fire Department

Telephone: 310-618-2973 Last EDR Contact: 10/05/2020

Next Scheduled EDR Contact: 02/01/2021 Data Release Frequency: Semi-Annually

MADERA COUNTY:

CUPA MADERA: CUPA Facility List

A listing of sites included in the county's Certified Unified Program Agency database. California's Secretary for Environmental Protection established the unified hazardous materials and hazardous waste regulatory program as required by chapter 6.11 of the California Health and Safety Code. The Unified Program consolidates the administration, permits, inspections, and enforcement activities.

Date of Government Version: 08/10/2020 Date Data Arrived at EDR: 08/12/2020 Date Made Active in Reports: 10/23/2020

Number of Days to Update: 72

Source: Madera County Environmental Health

Telephone: 559-675-7823 Last EDR Contact: 11/11/2020

Next Scheduled EDR Contact: 03/01/2021

Data Release Frequency: Varies

MARIN COUNTY:

UST MARIN: Underground Storage Tank Sites Currently permitted USTs in Marin County.

> Date of Government Version: 09/26/2018 Date Data Arrived at EDR: 10/04/2018 Date Made Active in Reports: 11/02/2018

Number of Days to Update: 29

Source: Public Works Department Waste Management

Telephone: 415-473-6647 Last EDR Contact: 12/21/2020

Next Scheduled EDR Contact: 04/12/2021 Data Release Frequency: Semi-Annually

MERCED COUNTY:

CUPA MERCED: CUPA Facility List CUPA facility list.

Date of Government Version: 07/28/2020 Date Data Arrived at EDR: 07/30/2020 Date Made Active in Reports: 07/31/2020

Number of Days to Update: 1

Source: Merced County Environmental Health

Telephone: 209-381-1094 Last EDR Contact: 11/11/2020

Next Scheduled EDR Contact: 03/01/2021

Data Release Frequency: Varies

MONO COUNTY:

CUPA MONO: CUPA Facility List **CUPA Facility List**

> Date of Government Version: 08/20/2020 Date Data Arrived at EDR: 08/24/2020 Date Made Active in Reports: 11/09/2020

Number of Days to Update: 77

Source: Mono County Health Department

Telephone: 760-932-5580 Last EDR Contact: 11/15/2020

Next Scheduled EDR Contact: 03/08/3021 Data Release Frequency: Varies

MONTEREY COUNTY:

CUPA MONTEREY: CUPA Facility Listing

CUPA Program listing from the Environmental Health Division.

Date of Government Version: 07/13/2020 Date Data Arrived at EDR: 07/15/2020 Date Made Active in Reports: 07/31/2020

Number of Days to Update: 16

Telephone: 831-796-1297

Last EDR Contact: 12/21/2020

Next Scheduled EDR Contact: 04/12/2021

Source: Monterey County Health Department

Data Release Frequency: Varies

NAPA COUNTY:

LUST NAPA: Sites With Reported Contamination

A listing of leaking underground storage tank sites located in Napa county.

Date of Government Version: 01/09/2017 Date Data Arrived at EDR: 01/11/2017 Date Made Active in Reports: 03/02/2017

Number of Days to Update: 50

Source: Napa County Department of Environmental Management

Telephone: 707-253-4269 Last EDR Contact: 11/16/2020

Next Scheduled EDR Contact: 03/08/2021 Data Release Frequency: No Update Planned

UST NAPA: Closed and Operating Underground Storage Tank Sites

Underground storage tank sites located in Napa county.

Date of Government Version: 09/05/2019 Date Data Arrived at EDR: 09/09/2019 Date Made Active in Reports: 10/31/2019

Number of Days to Update: 52

Source: Napa County Department of Environmental Management

Telephone: 707-253-4269 Last EDR Contact: 11/16/2020

Next Scheduled EDR Contact: 03/08/2021 Data Release Frequency: No Update Planned

NEVADA COUNTY:

CUPA NEVADA: CUPA Facility List CUPA facility list.

> Date of Government Version: 07/29/2020 Date Data Arrived at EDR: 07/30/2020 Date Made Active in Reports: 10/13/2020

Number of Days to Update: 75

Source: Community Development Agency

Telephone: 530-265-1467 Last EDR Contact: 10/20/2020

Next Scheduled EDR Contact: 02/08/2021 Data Release Frequency: Varies

ORANGE COUNTY:

IND SITE ORANGE: List of Industrial Site Cleanups

Petroleum and non-petroleum spills.

Date of Government Version: 06/10/2020 Date Data Arrived at EDR: 08/03/2020 Date Made Active in Reports: 10/19/2020

Number of Days to Update: 77

Source: Health Care Agency Telephone: 714-834-3446 Last EDR Contact: 11/02/2020

Next Scheduled EDR Contact: 02/15/2021 Data Release Frequency: Annually

LUST ORANGE: List of Underground Storage Tank Cleanups Orange County Underground Storage Tank Cleanups (LUST).

Date of Government Version: 07/02/2020 Date Data Arrived at EDR: 08/05/2020 Date Made Active in Reports: 10/23/2020

Number of Days to Update: 79

Source: Health Care Agency Telephone: 714-834-3446 Last EDR Contact: 11/02/2020

Next Scheduled EDR Contact: 02/15/2021 Data Release Frequency: Quarterly

UST ORANGE: List of Underground Storage Tank Facilities
Orange County Underground Storage Tank Facilities (UST).

Date of Government Version: 07/01/2020 Date Data Arrived at EDR: 08/03/2020 Date Made Active in Reports: 10/19/2020

Number of Days to Update: 77

Source: Health Care Agency Telephone: 714-834-3446 Last EDR Contact: 11/03/2020

Next Scheduled EDR Contact: 02/15/2021 Data Release Frequency: Quarterly

PLACER COUNTY:

MS PLACER: Master List of Facilities

List includes aboveground tanks, underground tanks and cleanup sites.

Date of Government Version: 11/24/2020 Date Data Arrived at EDR: 11/24/2020 Date Made Active in Reports: 11/25/2020

Number of Days to Update: 1

Source: Placer County Health and Human Services

Telephone: 530-745-2363 Last EDR Contact: 11/23/2020

Next Scheduled EDR Contact: 03/15/2021 Data Release Frequency: Semi-Annually

PLUMAS COUNTY:

CUPA PLUMAS: CUPA Facility List

Plumas County CUPA Program facilities.

Date of Government Version: 03/31/2019 Date Data Arrived at EDR: 04/23/2019 Date Made Active in Reports: 06/26/2019

Number of Days to Update: 64

Source: Plumas County Environmental Health

Telephone: 530-283-6355 Last EDR Contact: 10/13/2020

Next Scheduled EDR Contact: 02/01/2021 Data Release Frequency: Varies

RIVERSIDE COUNTY:

LUST RIVERSIDE: Listing of Underground Tank Cleanup Sites

Riverside County Underground Storage Tank Cleanup Sites (LUST).

Date of Government Version: 10/06/2020 Date Data Arrived at EDR: 10/07/2020 Date Made Active in Reports: 11/03/2020

Number of Days to Update: 27

Source: Department of Environmental Health

Telephone: 951-358-5055 Last EDR Contact: 12/09/2020

Next Scheduled EDR Contact: 03/29/2021 Data Release Frequency: Quarterly

UST RIVERSIDE: Underground Storage Tank Tank List

Underground storage tank sites located in Riverside county.

Date of Government Version: 10/06/2020 Date Data Arrived at EDR: 10/07/2020 Date Made Active in Reports: 11/03/2020

Number of Days to Update: 27

Source: Department of Environmental Health

Telephone: 951-358-5055 Last EDR Contact: 12/09/2020

Next Scheduled EDR Contact: 03/29/2021 Data Release Frequency: Quarterly

SACRAMENTO COUNTY:

CS SACRAMENTO: Toxic Site Clean-Up List

List of sites where unauthorized releases of potentially hazardous materials have occurred.

Date of Government Version: 02/18/2020 Date Data Arrived at EDR: 03/31/2020 Date Made Active in Reports: 06/15/2020

Number of Days to Update: 76

Source: Sacramento County Environmental Management

Telephone: 916-875-8406 Last EDR Contact: 10/02/2020

Next Scheduled EDR Contact: 01/11/2021 Data Release Frequency: Quarterly

ML SACRAMENTO: Master Hazardous Materials Facility List

Any business that has hazardous materials on site - hazardous material storage sites, underground storage tanks,

waste generators.

Date of Government Version: 02/24/2020 Date Data Arrived at EDR: 03/31/2020 Date Made Active in Reports: 06/17/2020

Number of Days to Update: 78

Source: Sacramento County Environmental Management

Telephone: 916-875-8406 Last EDR Contact: 10/02/2020

Next Scheduled EDR Contact: 01/11/2021 Data Release Frequency: Quarterly

SAN BENITO COUNTY:

CUPA SAN BENITO: CUPA Facility List

Cupa facility list

Date of Government Version: 08/04/2020 Date Data Arrived at EDR: 08/05/2020 Date Made Active in Reports: 10/22/2020

Number of Days to Update: 78

Telephone: N/A

Last EDR Contact: 10/28/2020

Next Scheduled EDR Contact: 02/15/2021 Data Release Frequency: Varies

Source: San Benito County Environmental Health

SAN BERNARDINO COUNTY:

PERMITS SAN BERNARDINO: Hazardous Material Permits

This listing includes underground storage tanks, medical waste handlers/generators, hazardous materials handlers, hazardous waste generators, and waste oil generators/handlers.

Date of Government Version: 08/04/2020 Date Data Arrived at EDR: 08/05/2020 Date Made Active in Reports: 10/26/2020

Number of Days to Update: 82

Source: San Bernardino County Fire Department Hazardous Materials Division

Telephone: 909-387-3041 Last EDR Contact: 10/28/2020

Next Scheduled EDR Contact: 02/15/2021 Data Release Frequency: Quarterly

SAN DIEGO COUNTY:

HMMD SAN DIEGO: Hazardous Materials Management Division Database

The database includes: HE58 - This report contains the business name, site address, business phone number, establishment 'H' permit number, type of permit, and the business status. HE17 - In addition to providing the same information provided in the HE58 listing, HE17 provides inspection dates, violations received by the establishment, hazardous waste generated, the quantity, method of storage, treatment/disposal of waste and the hauler, and information on underground storage tanks. Unauthorized Release List - Includes a summary of environmental contamination cases in San Diego County (underground tank cases, non-tank cases, groundwater contamination, and soil contamination are included.)

Date of Government Version: 08/31/2020 Date Data Arrived at EDR: 08/31/2020 Date Made Active in Reports: 11/23/2020

Number of Days to Update: 84

Source: Hazardous Materials Management Division

Telephone: 619-338-2268 Last EDR Contact: 12/01/2020

Next Scheduled EDR Contact: 03/15/2021 Data Release Frequency: Quarterly

LF SAN DIEGO: Solid Waste Facilities
San Diego County Solid Waste Facilities.

Date of Government Version: 04/18/2018 Date Data Arrived at EDR: 04/24/2018 Date Made Active in Reports: 06/19/2018

Number of Days to Update: 56

Source: Department of Health Services

Telephone: 619-338-2209 Last EDR Contact: 11/16/2020

Next Scheduled EDR Contact: 02/01/2021 Data Release Frequency: Varies

SAN DIEGO CO LOP: Local Oversight Program Listing

A listing of all LOP release sites that are or were under the County of San Diego's jurisdiction. Included are closed or transferred cases, open cases, and cases that did not have a case type indicated. The cases without a case type are mostly complaints; however, some of them could be LOP cases.

Date of Government Version: 07/14/2020 Date Data Arrived at EDR: 07/16/2020 Date Made Active in Reports: 09/29/2020

Number of Days to Update: 75

Source: Department of Environmental Health

Telephone: 858-505-6874 Last EDR Contact: 10/13/2020

Next Scheduled EDR Contact: 02/01/2021 Data Release Frequency: Varies

SAN DIEGO CO SAM: Environmental Case Listing

The listing contains all underground tank release cases and projects pertaining to properties contaminated with hazardous substances that are actively under review by the Site Assessment and Mitigation Program.

Date of Government Version: 03/23/2010 Date Data Arrived at EDR: 06/15/2010 Date Made Active in Reports: 07/09/2010

Number of Days to Update: 24

Source: San Diego County Department of Environmental Health

Telephone: 619-338-2371 Last EDR Contact: 11/23/2020

Next Scheduled EDR Contact: 03/15/2021 Data Release Frequency: No Update Planned

SAN FRANCISCO COUNTY:

CUPA SAN FRANCISCO CO: CUPA Facility Listing

Cupa facilities

Date of Government Version: 08/03/2020 Date Data Arrived at EDR: 08/05/2020 Date Made Active in Reports: 10/22/2020

Number of Days to Update: 78

Source: San Francisco County Department of Environmental Health

Telephone: 415-252-3896 Last EDR Contact: 10/28/2020

Next Scheduled EDR Contact: 02/15/2021

Data Release Frequency: Varies

LUST SAN FRANCISCO: Local Oversite Facilities

A listing of leaking underground storage tank sites located in San Francisco county.

Date of Government Version: 09/19/2008 Date Data Arrived at EDR: 09/19/2008 Date Made Active in Reports: 09/29/2008

Number of Days to Update: 10

Source: Department Of Public Health San Francisco County

Telephone: 415-252-3920 Last EDR Contact: 10/28/2020

Next Scheduled EDR Contact: 02/15/2021 Data Release Frequency: No Update Planned

UST SAN FRANCISCO: Underground Storage Tank Information
Underground storage tank sites located in San Francisco county.

Date of Government Version: 08/03/2020 Date Data Arrived at EDR: 08/05/2020 Date Made Active in Reports: 10/26/2020

Number of Days to Update: 82

Source: Department of Public Health Telephone: 415-252-3920 Last EDR Contact: 10/28/2020

Next Scheduled EDR Contact: 02/15/2021 Data Release Frequency: Quarterly

SAN JOAQUIN COUNTY:

UST SAN JOAQUIN: San Joaquin Co. UST

A listing of underground storage tank locations in San Joaquin county.

Date of Government Version: 06/22/2018 Date Data Arrived at EDR: 06/26/2018 Date Made Active in Reports: 07/11/2018

Number of Days to Update: 15

Source: Environmental Health Department

Telephone: N/A

Last EDR Contact: 12/09/2020

Next Scheduled EDR Contact: 03/29/2021 Data Release Frequency: Semi-Annually

SAN LUIS OBISPO COUNTY:

CUPA SAN LUIS OBISPO: CUPA Facility List Cupa Facility List.

Date of Government Version: 07/27/2020 Date Data Arrived at EDR: 08/12/2020 Date Made Active in Reports: 10/26/2020

Number of Days to Update: 75

Source: San Luis Obispo County Public Health Department

Telephone: 805-781-5596 Last EDR Contact: 11/11/2020

Next Scheduled EDR Contact: 03/01/2021

Data Release Frequency: Varies

SAN MATEO COUNTY:

BI SAN MATEO: Business Inventory

List includes Hazardous Materials Business Plan, hazardous waste generators, and underground storage tanks.

Date of Government Version: 02/20/2020 Date Data Arrived at EDR: 02/20/2020 Date Made Active in Reports: 04/24/2020

Number of Days to Update: 64

Source: San Mateo County Environmental Health Services Division

Telephone: 650-363-1921 Last EDR Contact: 12/11/2020

Next Scheduled EDR Contact: 03/22/2021 Data Release Frequency: Annually

LUST SAN MATEO: Fuel Leak List

A listing of leaking underground storage tank sites located in San Mateo county.

Date of Government Version: 03/29/2019 Date Data Arrived at EDR: 03/29/2019 Date Made Active in Reports: 05/29/2019

Number of Days to Update: 61

Source: San Mateo County Environmental Health Services Division

Telephone: 650-363-1921 Last EDR Contact: 12/01/2020

Next Scheduled EDR Contact: 03/22/2021 Data Release Frequency: Semi-Annually

SANTA BARBARA COUNTY:

CUPA SANTA BARBARA: CUPA Facility Listing

CUPA Program Listing from the Environmental Health Services division.

Date of Government Version: 09/08/2011 Date Data Arrived at EDR: 09/09/2011 Date Made Active in Reports: 10/07/2011

Number of Days to Update: 28

Source: Santa Barbara County Public Health Department

Telephone: 805-686-8167 Last EDR Contact: 11/11/2020

Next Scheduled EDR Contact: 03/01/2021 Data Release Frequency: No Update Planned

SANTA CLARA COUNTY:

CUPA SANTA CLARA: Cupa Facility List

Cupa facility list

Date of Government Version: 08/20/2020 Date Data Arrived at EDR: 08/20/2020 Date Made Active in Reports: 11/09/2020

Number of Days to Update: 81

Source: Department of Environmental Health

Telephone: 408-918-1973 Last EDR Contact: 11/11/2020

Next Scheduled EDR Contact: 03/01/2021 Data Release Frequency: Varies

HIST LUST SANTA CLARA: HIST LUST - Fuel Leak Site Activity Report

A listing of open and closed leaking underground storage tanks. This listing is no longer updated by the county.

Leaking underground storage tanks are now handled by the Department of Environmental Health.

Date of Government Version: 03/29/2005 Date Data Arrived at EDR: 03/30/2005 Date Made Active in Reports: 04/21/2005

Number of Days to Update: 22

Source: Santa Clara Valley Water District

Telephone: 408-265-2600 Last EDR Contact: 03/23/2009

Next Scheduled EDR Contact: 06/22/2009 Data Release Frequency: No Update Planned

LUST SANTA CLARA: LOP Listing

A listing of leaking underground storage tanks located in Santa Clara county.

Date of Government Version: 03/03/2014 Date Data Arrived at EDR: 03/05/2014 Date Made Active in Reports: 03/18/2014

Number of Days to Update: 13

Source: Department of Environmental Health

Telephone: 408-918-3417 Last EDR Contact: 11/16/2020

Next Scheduled EDR Contact: 03/08/2021 Data Release Frequency: No Update Planned

SAN JOSE HAZMAT: Hazardous Material Facilities

Hazardous material facilities, including underground storage tank sites.

Date of Government Version: 07/30/2020 Date Data Arrived at EDR: 07/31/2020 Date Made Active in Reports: 10/16/2020

Number of Days to Update: 77

Source: City of San Jose Fire Department

Telephone: 408-535-7694 Last EDR Contact: 10/28/2020

Next Scheduled EDR Contact: 02/15/2021 Data Release Frequency: Annually

SANTA CRUZ COUNTY:

CUPA SANTA CRUZ: CUPA Facility List

CUPA facility listing.

Date of Government Version: 01/21/2017 Date Data Arrived at EDR: 02/22/2017 Date Made Active in Reports: 05/23/2017

Number of Days to Update: 90

Source: Santa Cruz County Environmental Health

Telephone: 831-464-2761 Last EDR Contact: 11/11/2020

Next Scheduled EDR Contact: 03/01/2021 Data Release Frequency: Varies

SHASTA COUNTY:

CUPA SHASTA: CUPA Facility List

Cupa Facility List.

Date of Government Version: 06/15/2017 Date Data Arrived at EDR: 06/19/2017 Date Made Active in Reports: 08/09/2017

Number of Days to Update: 51

Source: Shasta County Department of Resource Management

Telephone: 530-225-5789 Last EDR Contact: 11/11/2020

Next Scheduled EDR Contact: 03/01/2021 Data Release Frequency: Varies

SOLANO COUNTY:

LUST SOLANO: Leaking Underground Storage Tanks

A listing of leaking underground storage tank sites located in Solano county.

Date of Government Version: 06/04/2019 Date Data Arrived at EDR: 06/06/2019 Date Made Active in Reports: 08/13/2019

Number of Days to Update: 68

Source: Solano County Department of Environmental Management

Telephone: 707-784-6770 Last EDR Contact: 06/03/2019

Next Scheduled EDR Contact: 03/15/2021 Data Release Frequency: Quarterly

UST SOLANO: Underground Storage Tanks

Underground storage tank sites located in Solano county.

Date of Government Version: 08/25/2020 Date Data Arrived at EDR: 08/26/2020 Date Made Active in Reports: 09/16/2020

Number of Days to Update: 21

Source: Solano County Department of Environmental Management

Telephone: 707-784-6770 Last EDR Contact: 12/03/2020

Next Scheduled EDR Contact: 03/15/2021 Data Release Frequency: Quarterly

SONOMA COUNTY:

CUPA SONOMA: Cupa Facility List

Cupa Facility list

Date of Government Version: 12/15/2020 Date Data Arrived at EDR: 12/16/2020 Date Made Active in Reports: 12/23/2020

Number of Days to Update: 7

Source: County of Sonoma Fire & Emergency Services Department

Telephone: 707-565-1174 Last EDR Contact: 12/15/2020

Next Scheduled EDR Contact: 04/05/2021 Data Release Frequency: Varies

LUST SONOMA: Leaking Underground Storage Tank Sites

A listing of leaking underground storage tank sites located in Sonoma county.

Date of Government Version: 09/18/2020 Date Data Arrived at EDR: 09/22/2020 Date Made Active in Reports: 12/14/2020

Number of Days to Update: 83

Source: Department of Health Services

Telephone: 707-565-6565 Last EDR Contact: 12/15/2020

Next Scheduled EDR Contact: 04/05/2021 Data Release Frequency: Quarterly

STANISLAUS COUNTY:

CUPA STANISLAUS: CUPA Facility List

Cupa facility list

Date of Government Version: 10/01/2020 Date Data Arrived at EDR: 10/06/2020 Date Made Active in Reports: 12/22/2020

Number of Days to Update: 77

Source: Stanislaus County Department of Ennvironmental Protection

Telephone: 209-525-6751 Last EDR Contact: 10/02/2020

Next Scheduled EDR Contact: 01/25/2021 Data Release Frequency: Varies

SUTTER COUNTY:

UST SUTTER: Underground Storage Tanks

Underground storage tank sites located in Sutter county.

Date of Government Version: 08/25/2020 Date Data Arrived at EDR: 08/26/2020 Date Made Active in Reports: 11/17/2020

Number of Days to Update: 83

Source: Sutter County Environmental Health Services

Telephone: 530-822-7500 Last EDR Contact: 11/23/2020

Next Scheduled EDR Contact: 03/15/2021 Data Release Frequency: Semi-Annually

TEHAMA COUNTY:

CUPA TEHAMA: CUPA Facility List

Cupa facilities

Date of Government Version: 08/11/2020 Date Data Arrived at EDR: 08/12/2020 Date Made Active in Reports: 10/26/2020

Number of Days to Update: 75

Source: Tehama County Department of Environmental Health

Telephone: 530-527-8020 Last EDR Contact: 11/11/2020

Next Scheduled EDR Contact: 02/15/2021

Data Release Frequency: Varies

TRINITY COUNTY:

CUPA TRINITY: CUPA Facility List

Cupa facility list

Date of Government Version: 07/14/2020 Date Data Arrived at EDR: 07/16/2020 Date Made Active in Reports: 09/29/2020

Number of Days to Update: 75

Source: Department of Toxic Substances Control

Telephone: 760-352-0381 Last EDR Contact: 10/13/2020

Next Scheduled EDR Contact: 02/01/2021

Data Release Frequency: Varies

TULARE COUNTY:

CUPA TULARE: CUPA Facility List Cupa program facilities

Date of Government Version: 08/06/2020 Date Data Arrived at EDR: 08/06/2020 Date Made Active in Reports: 10/26/2020

Number of Days to Update: 81

Source: Tulare County Environmental Health Services Division

Telephone: 559-624-7400 Last EDR Contact: 10/28/2020

Next Scheduled EDR Contact: 02/15/2021

Data Release Frequency: Varies

TUOLUMNE COUNTY:

CUPA TUOLUMNE: CUPA Facility List

Cupa facility list

Date of Government Version: 04/23/2018 Date Data Arrived at EDR: 04/25/2018 Date Made Active in Reports: 06/25/2018

Number of Days to Update: 61

Source: Divison of Environmental Health

Telephone: 209-533-5633 Last EDR Contact: 10/13/2020

Next Scheduled EDR Contact: 02/01/2021 Data Release Frequency: Varies

VENTURA COUNTY:

BWT VENTURA: Business Plan, Hazardous Waste Producers, and Operating Underground Tanks

The BWT list indicates by site address whether the Environmental Health Division has Business Plan (B), Waste

Producer (W), and/or Underground Tank (T) information.

Date of Government Version: 07/10/2020 Date Data Arrived at EDR: 07/22/2020 Date Made Active in Reports: 10/08/2020

Number of Days to Update: 78

Source: Ventura County Environmental Health Division

Telephone: 805-654-2813 Last EDR Contact: 10/19/2020

Next Scheduled EDR Contact: 02/01/2021 Data Release Frequency: Quarterly

LF VENTURA: Inventory of Illegal Abandoned and Inactive Sites

Ventura County Inventory of Closed, Illegal Abandoned, and Inactive Sites.

Date of Government Version: 12/01/2011 Date Data Arrived at EDR: 12/01/2011 Date Made Active in Reports: 01/19/2012

Number of Days to Update: 49

Source: Environmental Health Division

Telephone: 805-654-2813 Last EDR Contact: 12/21/2020

Next Scheduled EDR Contact: 04/12/2021 Data Release Frequency: No Update Planned

LUST VENTURA: Listing of Underground Tank Cleanup Sites

Ventura County Underground Storage Tank Cleanup Sites (LUST).

Date of Government Version: 05/29/2008 Date Data Arrived at EDR: 06/24/2008 Date Made Active in Reports: 07/31/2008

Number of Days to Update: 37

Source: Environmental Health Division

Telephone: 805-654-2813 Last EDR Contact: 11/05/2020

Next Scheduled EDR Contact: 02/22/2021 Data Release Frequency: No Update Planned

MED WASTE VENTURA: Medical Waste Program List

To protect public health and safety and the environment from potential exposure to disease causing agents, the Environmental Health Division Medical Waste Program regulates the generation, handling, storage, treatment and disposal of medical waste throughout the County.

Date of Government Version: 07/10/2020 Date Data Arrived at EDR: 07/22/2020 Date Made Active in Reports: 10/07/2020

Number of Days to Update: 77

Source: Ventura County Resource Management Agency

Telephone: 805-654-2813 Last EDR Contact: 10/19/2020

Next Scheduled EDR Contact: 02/01/2021 Data Release Frequency: Quarterly

UST VENTURA: Underground Tank Closed Sites List

Ventura County Operating Underground Storage Tank Sites (UST)/Underground Tank Closed Sites List.

Date of Government Version: 08/26/2020 Date Data Arrived at EDR: 09/08/2020 Date Made Active in Reports: 12/01/2020

Number of Days to Update: 84

Source: Environmental Health Division

Telephone: 805-654-2813 Last EDR Contact: 12/08/2020

Next Scheduled EDR Contact: 03/22/2021 Data Release Frequency: Quarterly

YOLO COUNTY:

UST YOLO: Underground Storage Tank Comprehensive Facility Report Underground storage tank sites located in Yolo county.

Date of Government Version: 06/23/2020 Date Data Arrived at EDR: 06/29/2020 Date Made Active in Reports: 09/15/2020

Number of Days to Update: 78

Source: Yolo County Department of Health

Telephone: 530-666-8646 Last EDR Contact: 12/20/2020

Next Scheduled EDR Contact: 04/11/2021 Data Release Frequency: Annually

YUBA COUNTY:

CUPA YUBA: CUPA Facility List

CUPA facility listing for Yuba County.

Date of Government Version: 08/06/2020 Date Data Arrived at EDR: 08/07/2020 Date Made Active in Reports: 10/26/2020

Number of Days to Update: 80

Source: Yuba County Environmental Health Department

Telephone: 530-749-7523 Last EDR Contact: 11/03/2020

Next Scheduled EDR Contact: 02/08/2021

Data Release Frequency: Varies

OTHER DATABASE(S)

Depending on the geographic area covered by this report, the data provided in these specialty databases may or may not be complete. For example, the existence of wetlands information data in a specific report does not mean that all wetlands in the area covered by the report are included. Moreover, the absence of any reported wetlands information does not necessarily mean that wetlands do not exist in the area covered by the report.

CT MANIFEST: Hazardous Waste Manifest Data

Facility and manifest data. Manifest is a document that lists and tracks hazardous waste from the generator through transporters to a tsd facility.

Date of Government Version: 08/10/2020 Date Data Arrived at EDR: 10/20/2020 Date Made Active in Reports: 11/02/2020

Number of Days to Update: 13

Source: Department of Energy & Environmental Protection

Telephone: 860-424-3375 Last EDR Contact: 11/09/2020

Next Scheduled EDR Contact: 02/22/2021 Data Release Frequency: No Update Planned

NJ MANIFEST: Manifest Information

Hazardous waste manifest information.

Date of Government Version: 12/31/2018 Date Data Arrived at EDR: 04/10/2019 Date Made Active in Reports: 05/16/2019

Number of Days to Update: 36

Source: Department of Environmental Protection

Telephone: N/A

Last EDR Contact: 10/09/2020

Next Scheduled EDR Contact: 01/18/2021 Data Release Frequency: Annually

NY MANIFEST: Facility and Manifest Data

Manifest is a document that lists and tracks hazardous waste from the generator through transporters to a TSD

facility.

Date of Government Version: 01/01/2019 Date Data Arrived at EDR: 04/29/2020 Date Made Active in Reports: 07/10/2020

Number of Days to Update: 72

Source: Department of Environmental Conservation

Telephone: 518-402-8651 Last EDR Contact: 10/30/2020

Next Scheduled EDR Contact: 02/08/2021 Data Release Frequency: Quarterly

PA MANIFEST: Manifest Information

Hazardous waste manifest information.

Date of Government Version: 06/30/2018 Date Data Arrived at EDR: 07/19/2019 Date Made Active in Reports: 09/10/2019

Number of Days to Update: 53

Source: Department of Environmental Protection

Telephone: 717-783-8990 Last EDR Contact: 10/07/2020

Next Scheduled EDR Contact: 01/25/2021 Data Release Frequency: Annually

RI MANIFEST: Manifest information

Hazardous waste manifest information

Date of Government Version: 12/31/2018 Date Data Arrived at EDR: 10/02/2019 Date Made Active in Reports: 12/10/2019

Number of Days to Update: 69

Source: Department of Environmental Management

Telephone: 401-222-2797 Last EDR Contact: 11/11/2020

Next Scheduled EDR Contact: 03/01/2021 Data Release Frequency: Annually

WI MANIFEST: Manifest Information

Hazardous waste manifest information.

Date of Government Version: 05/31/2018 Date Data Arrived at EDR: 06/19/2019 Date Made Active in Reports: 09/03/2019

Number of Days to Update: 76

Source: Department of Natural Resources

Telephone: N/A

Last EDR Contact: 12/03/2020

Next Scheduled EDR Contact: 03/22/2021 Data Release Frequency: Annually

Oil/Gas Pipelines

Source: Endeavor Business Media

Petroleum Bundle (Crude Oil, Refined Products, Petrochemicals, Gas Liquids (LPG/NGL), and Specialty Gases (Miscellaneous)) N = Natural Gas Bundle (Natural Gas, Gas Liquids (LPG/NGL), and Specialty Gases (Miscellaneous)). This map includes information copyrighted by Endeavor Business Media. This information is provided on a best effort basis and Endeavor Business Media does not guarantee its accuracy nor warrant its fitness for any particular purpose. Such information has been reprinted with the permission of Endeavor Business Media.

Electric Power Transmission Line Data

Source: Endeavor Business Media

This map includes information copyrighted by Endeavor Business Media. This information is provided on a best effort basis and Endeavor Business Media does not guarantee its accuracy nor warrant its fitness for any particular purpose. Such information has been reprinted with the permission of Endeavor Business Media.

Sensitive Receptors: There are individuals deemed sensitive receptors due to their fragile immune systems and special sensitivity to environmental discharges. These sensitive receptors typically include the elderly, the sick, and children. While the location of all sensitive receptors cannot be determined, EDR indicates those buildings and facilities - schools, daycares, hospitals, medical centers, and nursing homes - where individuals who are sensitive receptors are likely to be located.

AHA Hospitals:

Source: American Hospital Association, Inc.

Telephone: 312-280-5991

The database includes a listing of hospitals based on the American Hospital Association's annual survey of hospitals.

Medical Centers: Provider of Services Listing

Source: Centers for Medicare & Medicaid Services

Telephone: 410-786-3000

A listing of hospitals with Medicare provider number, produced by Centers of Medicare & Medicaid Services,

a federal agency within the U.S. Department of Health and Human Services.

Nursing Homes

Source: National Institutes of Health

Telephone: 301-594-6248

Information on Medicare and Medicaid certified nursing homes in the United States.

Public Schools

Source: National Center for Education Statistics

Telephone: 202-502-7300

The National Center for Education Statistics' primary database on elementary

and secondary public education in the United States. It is a comprehensive, annual, national statistical database of all public elementary and secondary schools and school districts, which contains data that are comparable across all states.

Private Schools

Source: National Center for Education Statistics

Telephone: 202-502-7300

The National Center for Education Statistics' primary database on private school locations in the United States.

Daycare Centers: Licensed Facilities Source: Department of Social Services

Telephone: 916-657-4041

Flood Zone Data: This data was obtained from the Federal Emergency Management Agency (FEMA). It depicts 100-year and 500-year flood zones as defined by FEMA. It includes the National Flood Hazard Layer (NFHL) which incorporates Flood Insurance Rate Map (FIRM) data and Q3 data from FEMA in areas not covered by NFHL.

Source: FEMA

Telephone: 877-336-2627

Date of Government Version: 2003, 2015

NWI: National Wetlands Inventory. This data, available in select counties across the country, was obtained by EDR in 2002, 2005 and 2010 from the U.S. Fish and Wildlife Service.

State Wetlands Data: Wetland Inventory
Source: Department of Fish and Wildlife

Telephone: 916-445-0411

Current USGS 7.5 Minute Topographic Map Source: U.S. Geological Survey

STREET AND ADDRESS INFORMATION

© 2015 TomTom North America, Inc. All rights reserved. This material is proprietary and the subject of copyright protection and other intellectual property rights owned by or licensed to Tele Atlas North America, Inc. The use of this material is subject to the terms of a license agreement. You will be held liable for any unauthorized copying or disclosure of this material.



APPENDIX B - HISTORICAL AERIAL PHOTOGRAPHS AND TOPOGRAPHIC MAPS

Phase I ESA

201 West Julian Street San Jose, CA 95110

Inquiry Number: 4196168.9

February 03, 2015

The EDR Aerial Photo Decade Package



EDR Aerial Photo Decade Package

Environmental Data Resources, Inc. (EDR) Aerial Photo Decade Package is a screening tool designed to assist environmental professionals in evaluating potential liability on a target property resulting from past activities. EDR's professional researchers provide digitally reproduced historical aerial photographs, and when available, provide one photo per decade.

When delivered electronically by EDR, the aerial photo images included with this report are for ONE TIME USE ONLY. Further reproduction of these aerial photo images is prohibited without permission from EDR. For more information contact your EDR Account Executive.

Thank you for your business.
Please contact EDR at 1-800-352-0050
with any questions or comments.

Disclaimer - Copyright and Trademark Notice

This Report contains certain information obtained from a variety of public and other sources reasonably available to Environmental Data Resources, Inc. It cannot be concluded from this Report that coverage information for the target and surrounding properties does not exist from other sources. NO WARRANTY EXPRESSED OR IMPLIED, IS MADE WHATSOEVER IN CONNECTION WITH THIS REPORT. ENVIRONMENTAL DATA RESOURCES, INC. SPECIFICALLY DISCLAIMS THE MAKING OF ANY SUCH WARRANTIES, INCLUDING WITHOUT LIMITATION, MERCHANTABILITY OR FITNESS FOR A PARTICULAR USE OR PURPOSE. ALL RISK IS ASSUMED BY THE USER. IN NO EVENT SHALL ENVIRONMENTAL DATA RESOURCES, INC. BE LIABLE TO ANYONE, WHETHER ARISING OUT OF ERRORS OR OMISSIONS, NEGLIGENCE, ACCIDENT OR ANY OTHER CAUSE, FOR ANY LOSS OF DAMAGE, INCLUDING, WITHOUT LIMITATION, SPECIAL, INCIDENTAL, CONSEQUENTIAL, OR EXEMPLARY DAMAGES. ANY LIABILITY ON THE PART OF ENVIRONMENTAL DATA RESOURCES, INC. IS STRICTLY LIMITED TO A REFUND OF THE AMOUNT PAID FOR THIS REPORT. Purchaser accepts this Report AS IS. Any analyses, estimates, ratings, environmental risk levels or risk codes provided in this Report are provided for illustrative purposes only, and are not intended to provide, nor should they be interpreted as providing any facts regarding, or prediction or forecast of, any environmental risk for any property. Only a Phase I Environmental Site Assessment performed by an environmental professional can provide information regarding the environmental risk for any property. Additionally, the information provided in this Report is not to be construed as legal advice.

Copyright 2015 by Environmental Data Resources, Inc., All rights reserved. Reproduction in any media or format, in whole or in part, of any report or map of Environmental Data Resources, Inc., or its affiliates, is prohibited without prior written permission.

EDR and its logos (including Sanborn and Sanborn Map) are trademarks of Environmental Data Resources, Inc. or its affiliates. All other trademarks used herein are the property of their respective owners.

Date EDR Searched Historical Sources:


Aerial Photography February 03, 2015

Target Property:

201 West Julian Street San Jose, CA 95110

<u>Year</u>	<u>Scale</u>	<u>Details</u>	<u>Source</u>
1939	Aerial Photograph. Scale: 1"=500'	Flight Year: 1939	USGS
1948	Aerial Photograph. Scale: 1"=500'	Flight Year: 1948	USGS
1950	Aerial Photograph. Scale: 1"=500'	Flight Year: 1950	USGS
1956	Aerial Photograph. Scale: 1"=500'	Flight Year: 1956	USGS
1968	Aerial Photograph. Scale: 1"=500'	Flight Year: 1968	USGS
1974	Aerial Photograph. Scale: 1"=500'	Flight Year: 1974	USGS
1982	Aerial Photograph. Scale: 1"=500'	Flight Year: 1982	USGS
1993	Aerial Photograph. Scale: 1"=500'	/DOQQ - acquisition dates: 1993	USGS/DOQQ
1998	Aerial Photograph. Scale: 1"=500'	Flight Year: 1998 Best Copy Available from original source	USGS
2005	Aerial Photograph. Scale: 1"=500'	Flight Year: 2005	USDA/NAIP
2006	Aerial Photograph. Scale: 1"=500'	Flight Year: 2006	USDA/NAIP
2009	Aerial Photograph. Scale: 1"=500'	Flight Year: 2009	USDA/NAIP
2010	Aerial Photograph. Scale: 1"=500'	Flight Year: 2010	USDA/NAIP
2012	Aerial Photograph. Scale: 1"=500'	Flight Year: 2012	USDA/NAIP






























Phase I ESA

201 West Julian Street San Jose, CA 95110

Inquiry Number: 4196168.3

February 02, 2015

Certified Sanborn® Map Report



Certified Sanborn® Map Report

2/02/15

Site Name: Client Name:

Phase I ESA Cornerstone Earth Group
201 West Julian Street 1259 Oakmead Parkway
San Jose, CA 95110 Sunnyvale, CA 94085

EDR Inquiry # 4196168.3 Contact: Stason Foster



The Sanborn Library has been searched by EDR and maps covering the target property location as provided by Cornerstone Earth Group were identified for the years listed below. The Sanborn Library is the largest, most complete collection of fire insurance maps. The collection includes maps from Sanborn, Bromley, Perris & Browne, Hopkins, Barlow, and others. Only Environmental Data Resources Inc. (EDR) is authorized to grant rights for commercial reproduction of maps by the Sanborn Library LLC, the copyright holder for the collection. Results can be authenticated by visiting www.edrnet.com/sanborn.

The Sanborn Library is continually enhanced with newly identified map archives. This report accesses all maps in the collection as of the day this report was generated.

Certified Sanborn Results:

Site Name: Phase I ESA

Address: 201 West Julian Street **City, State, Zip:** San Jose, CA 95110

Cross Street:

P.O. # 100-32-1 Project: Julian Street Certification # 5505-41C7-AD23

Maps Provided:

1969

1950

1915

1891

1884



Sanborn® Library search results Certification # 5505-41C7-AD23

The Sanborn Library includes more than 1.2 million fire insurance maps from Sanborn, Bromley, Perris & Browne, Hopkins, Barlow and others which track historical property usage in approximately 12,000 American cities and towns. Collections searched:

Library of Congress

University Publications of America

▼ EDR Private Collection

The Sanborn Library LLC Since 1866™

Limited Permission To Make Copies

Cornerstone Earth Group (the client) is permitted to make up to FIVE photocopies of this Sanborn Map transmittal and each fire insurance map accompanying this report solely for the limited use of its customer. No one other than the client is authorized to make copies. Upon request made directly to an EDR Account Executive, the client may be permitted to make a limited number of additional photocopies. This permission is conditioned upon compliance by the client, its customer and their agents with EDR's copyright policy; a copy of which is available upon request.

Disclaimer - Copyright and Trademark notice

This Report contains certain information obtained from a variety of public and other sources reasonably available to Environmental Data Resources, Inc. It cannot be concluded from this Report that coverage information for the target and surrounding properties does not exist from other sources. NO WARRANTY EXPRESSED OR IMPLIED, IS MADE WHATSOEVER IN CONNECTION WITH THIS REPORT. ENVIRONMENTAL DATA RESOURCES, INC. SPECIFICALLY DISCLAIMS THE MAKING OF ANY SUCH WARRANTIES, INCLUDING WITHOUT LIMITATION, MERCHANTABILITY OR FITNESS FOR A PARTICULAR USE OR PURPOSE. ALL RISK IS ASSUMED BY THE USER. IN NO EVENT SHALL ENVIRONMENTAL DATA RESOURCES, INC. BE LIABLE TO ANYONE, WHETHER ARISING OUT OF ERRORS OR OMISSIONS, NEGLIGENCE, ACCIDENT OR ANY OTHER CAUSE, FOR ANY LOSS OF DAMAGE, INCLUDING, WITHOUT LIMITATION, SPECIAL, INCIDENTAL CONSEQUENTIAL, OR EXEMPLARY DAMAGES. ANY LIABILITY ON THE PART OF ENVIRONMENTAL DATA RESOURCES, INC. IS STRICTLY LIMITED TO A REFUND OF THE AMOUNT PAID FOR THIS REPORT. Purchaser accepts this Report "AS IS". Any analyses, estimates, ratings, environmental risk levels or risk codes provided in this Report are provided for illustrative purposes only, and are not intended to provide, nor should they be interpreted as providing any facts regarding, or prediction or forecast of, any environmental risk for any property. Only a Phase I Environmental Site Assessment performed by an environmental professional can provide information regarding the environmental risk for any property. Additionally, the information provided in this Report is not to be construed as legal advice.

Copyright 2015 by Environmental Data Resources, Inc. All rights reserved. Reproduction in any media or format, in whole or in part, of any report or map of Environmental Data Resources, Inc., or its affiliates, is prohibited without prior written permission.

EDR and its logos (including Sanborn and Sanborn Map) are trademarks of Environmental Data Resources, Inc. or its affiliates. All other trademarks used herein are the property of their respective owners.

Sanborn Sheet Thumbnails

This Certified Sanborn Map Report is based upon the following Sanborn Fire Insurance map sheets.



1969 Source Sheets



Volume 1, Sheet xxxx



Volume 1, Sheet 75



Volume 1, Sheet 76



Volume 1, Sheet 77



Volume 1, Sheet 80

1950 Source Sheets



Volume 1, Sheet 76



Volume 1, Sheet 80



Volume 1, Sheet xxxx

1915 Source Sheets



Volume 1, Sheet xxxx



Volume 1, Sheet 79



Volume 1, Sheet 80



Volume 1, Sheet 75




Volume 1, Sheet 76

1891 Source Sheets



Volume 2, Sheet 44



Volume 2, Sheet 52


1884 Source Sheets

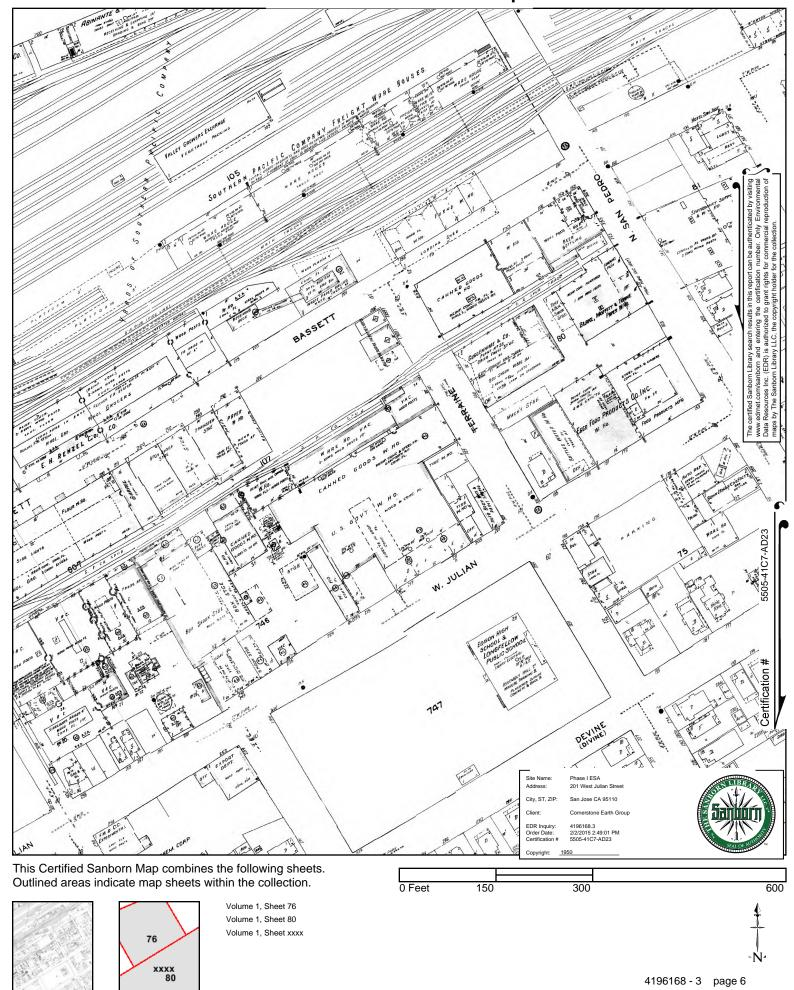


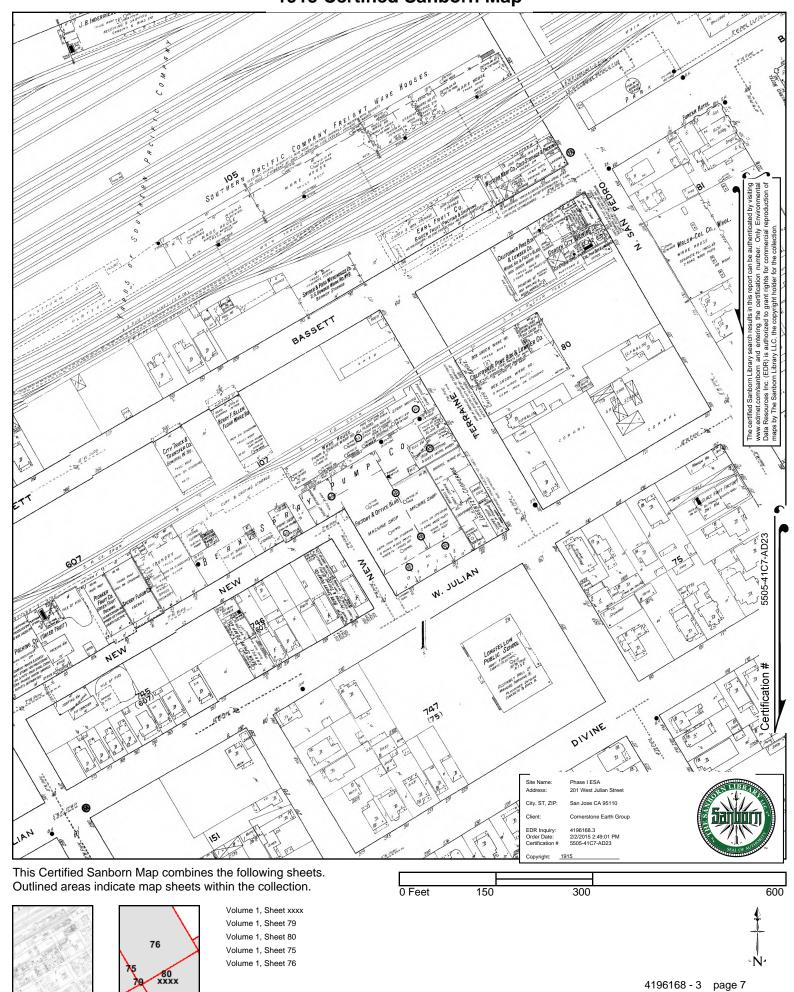


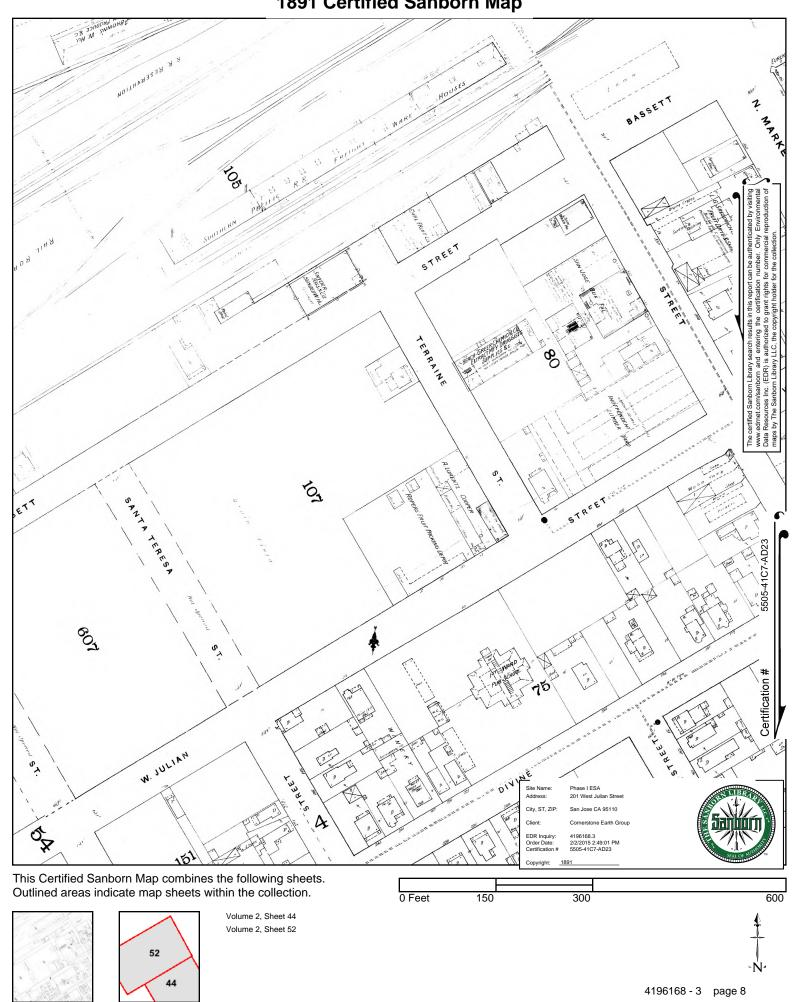
Volume 1, Sheet 3

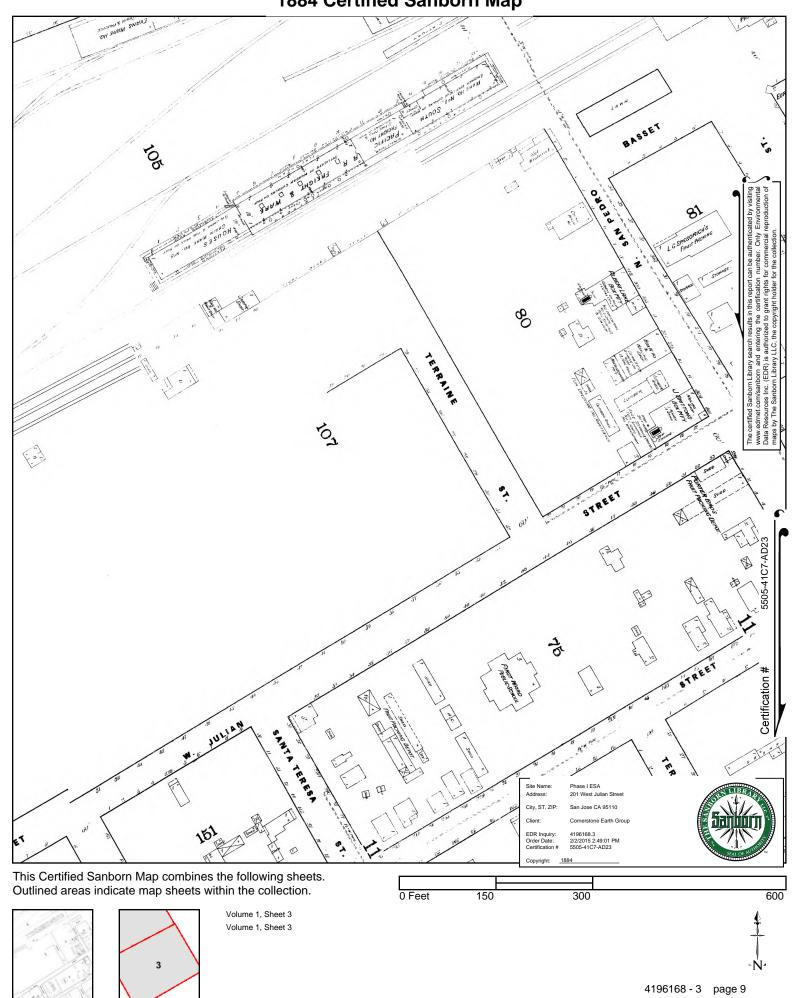
Volume 1, Sheet 3











Phase I ESA

201 West Julian Street San Jose, CA 95110

Inquiry Number: 4196168.4

February 02, 2015

EDR Historical Topographic Map Report



EDR Historical Topographic Map Report

Environmental Data Resources, Inc.s (EDR) Historical Topographic Map Report is designed to assist professionals in evaluating potential liability on a target property resulting from past activities. EDRs Historical Topographic Map Report includes a search of a collection of public and private color historical topographic maps, dating back to the early 1900s.

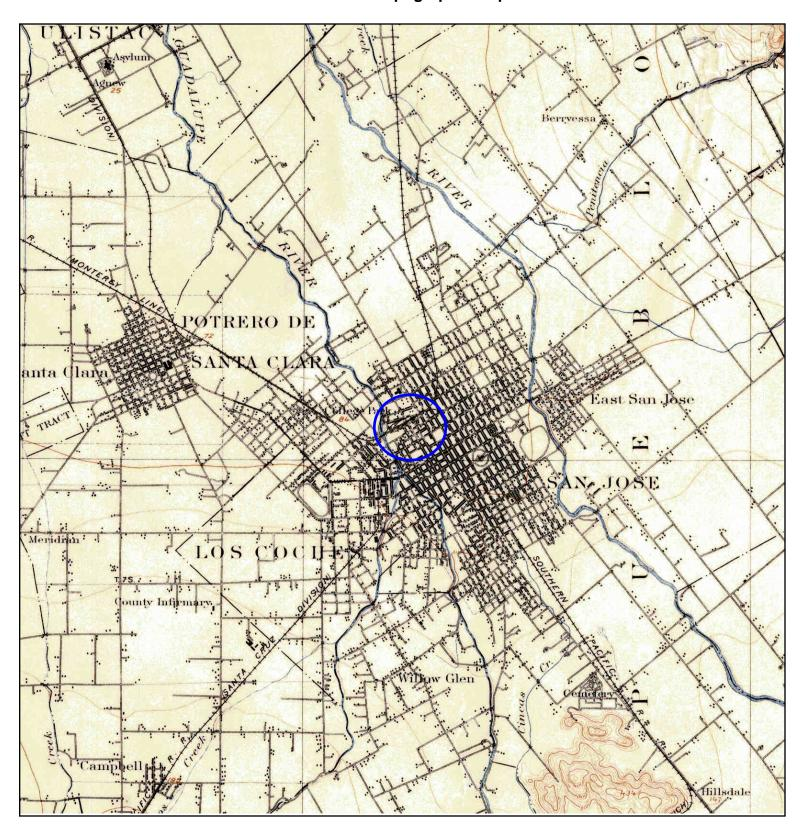
Thank you for your business.
Please contact EDR at 1-800-352-0050 with any questions or comments.

Disclaimer - Copyright and Trademark Notice

This Report contains certain information obtained from a variety of public and other sources reasonably available to Environmental Data Resources, Inc. It cannot be concluded from this Report that coverage information for the target and surrounding properties does not exist from other sources. NO WARRANTY EXPRESSED OR IMPLIED, IS MADE WHATSOEVER IN CONNECTION WITH THIS REPORT. ENVIRONMENTAL DATA RESOURCES, INC. SPECIFICALLY DISCLAIMS THE MAKING OF ANY SUCH WARRANTIES, INCLUDING WITHOUT LIMITATION, MERCHANTABILITY OR FITNESS FOR A PARTICULAR USE OR PURPOSE. ALL RISK IS ASSUMED BY THE USER. IN NO EVENT SHALL ENVIRONMENTAL DATA RESOURCES, INC. BE LIABLE TO ANYONE, WHETHER ARISING OUT OF ERRORS OR OMISSIONS, NEGLIGENCE, ACCIDENT OR ANY OTHER CAUSE, FOR ANY LOSS OF DAMAGE, INCLUDING, WITHOUT LIMITATION, SPECIAL, INCIDENTAL, CONSEQUENTIAL, OR EXEMPLARY DAMAGES. ANY LIABILITY ON THE PART OF ENVIRONMENTAL DATA RESOURCES, INC. IS STRICTLY LIMITED TO A REFUND OF THE AMOUNT PAID FOR THIS REPORT. Purchaser accepts this Report AS IS. Any analyses, estimates, ratings, environmental risk levels or risk codes provided in this Report are provided for illustrative purposes only, and are not intended to provide, nor should they be interpreted as providing any facts regarding, or prediction or forecast of, any environmental risk for any property. Only a Phase I Environmental Site Assessment performed by an environmental professional can provide information regarding the environmental risk for any property. Additionally, the information provided in this Report is not to be construed as legal advice.

Copyright 2015 by Environmental Data Resources, Inc. All rights reserved. Reproduction in any media or format, in whole or in part, of any report or map of Environmental Data Resources, Inc., or its affiliates, is prohibited without prior written permission.

EDR and its logos (including Sanborn and Sanborn Map) are trademarks of Environmental Data Resources, Inc. or its affiliates. All other trademarks used herein are the property of their respective owners.





TARGET QUAD

NAME: SAN JOSE

MAP YEAR: 1899

SERIES: 15 SCALE: 1:62500 SITE NAME: Phase I ESA

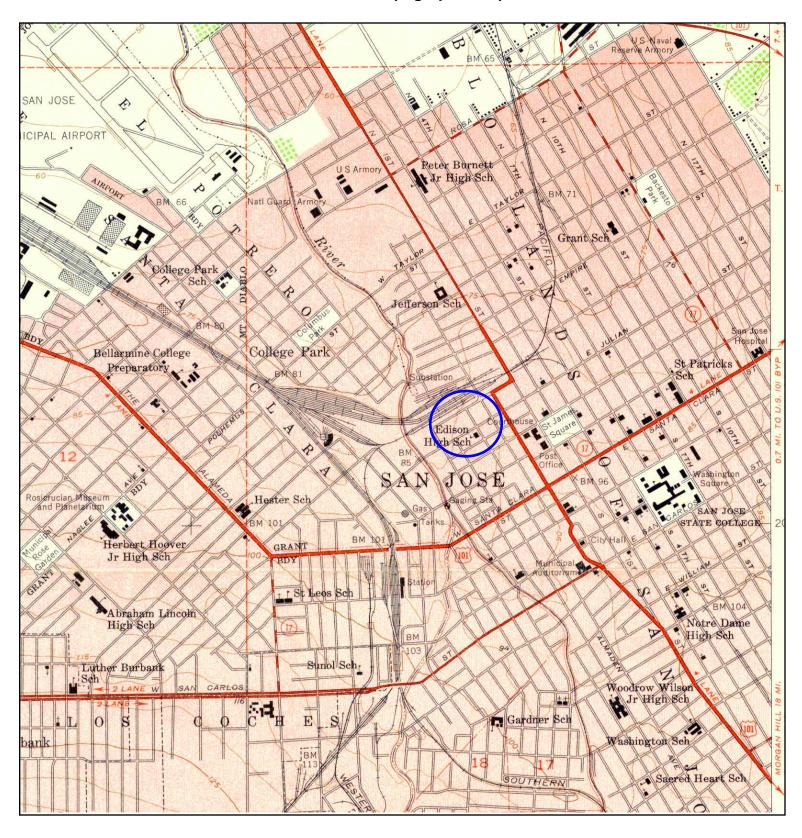
ADDRESS: 201 West Julian Street

San Jose, CA 95110

LAT/LONG: 37.3394 / -121.8979

CLIENT: Cornerstone Earth Group

CONTACT: Stason Foster
INQUIRY#: 4196168.4
RESEARCH DATE: 02/02/2015





TARGET QUAD

NAME: SAN JOSE WEST

MAP YEAR: 1953

SERIES: 7.5 SCALE: 1:24000 SITE NAME: Phase I ESA

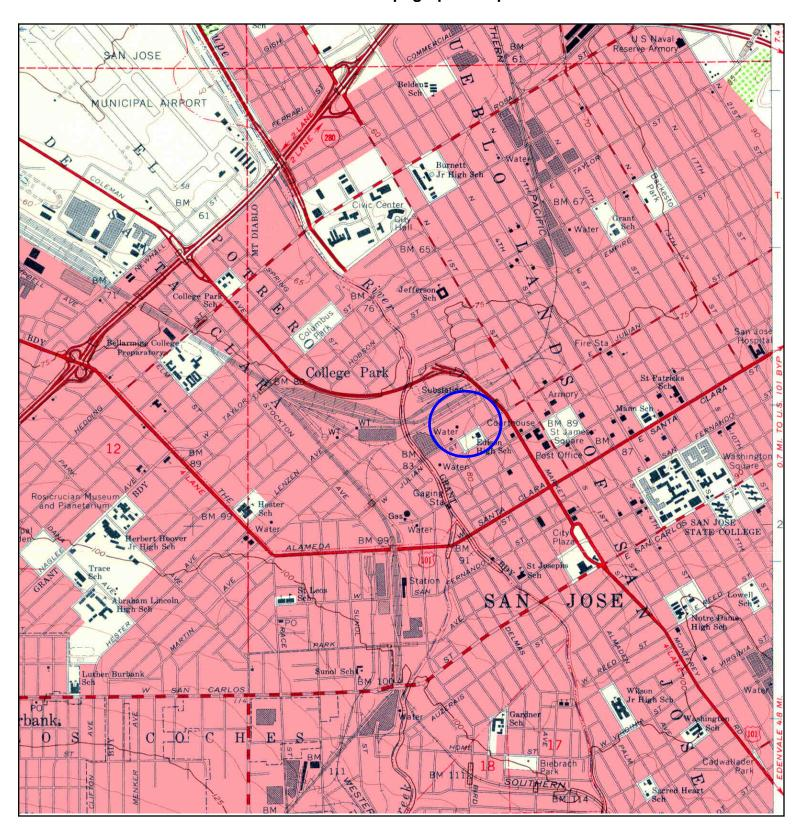
ADDRESS: 201 West Julian Street

San Jose, CA 95110

LAT/LONG: 37.3394 / -121.8979

CLIENT: Cornerstone Earth Group

CONTACT: Stason Foster
INQUIRY#: 4196168.4
RESEARCH DATE: 02/02/2015





TARGET QUAD

NAME: SAN JOSE WEST

MAP YEAR: 1961

SERIES: 7.5 SCALE: 1:24000 SITE NAME: Phase I ESA

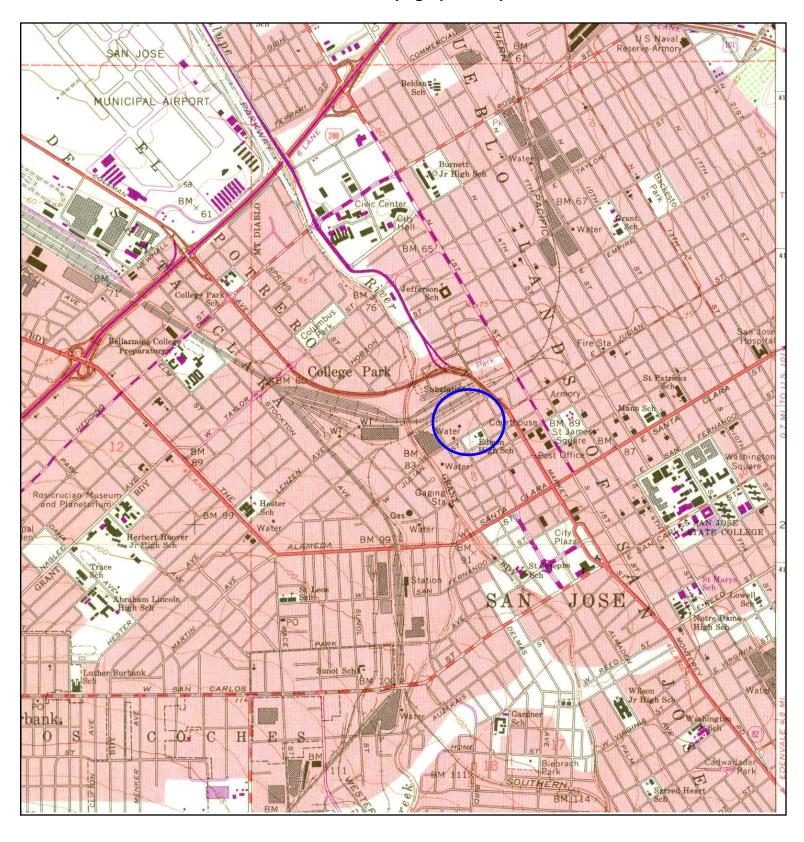
ADDRESS: 201 West Julian Street

San Jose, CA 95110

LAT/LONG: 37.3394 / -121.8979

CLIENT: Cornerstone Earth Group

CONTACT: Stason Foster
INQUIRY#: 4196168.4
RESEARCH DATE: 02/02/2015





TARGET QUAD

NAME: SAN JOSE WEST

MAP YEAR: 1968

PHOTOREVISED FROM: 1961

SERIES: 7.5 SCALE: 1:24000 SITE NAME: Phase I ESA

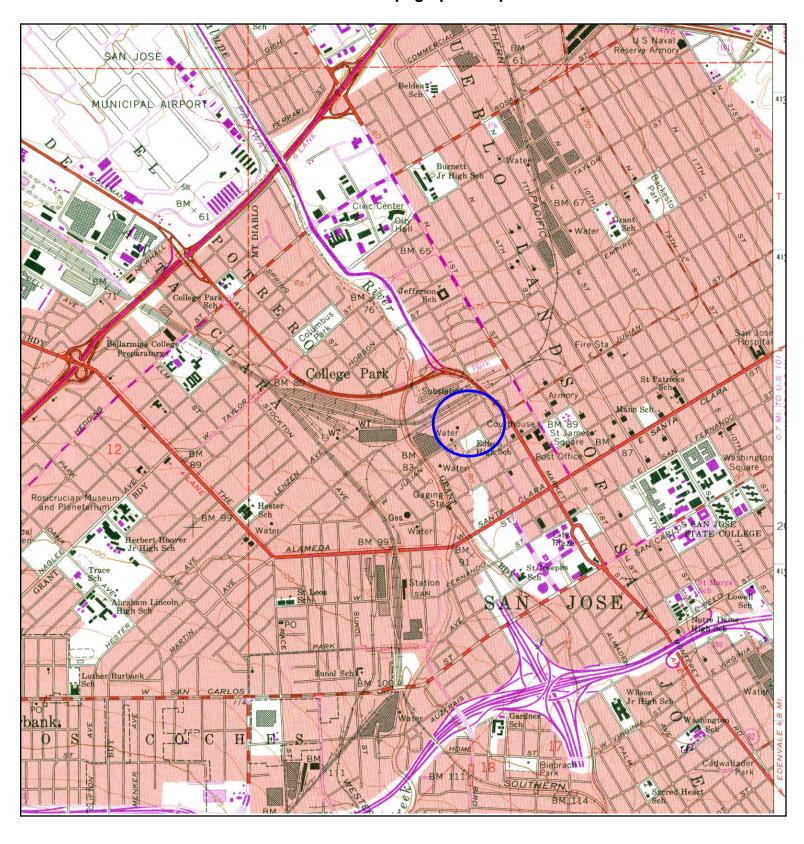
ADDRESS: 201 West Julian Street

San Jose, CA 95110

LAT/LONG: 37.3394 / -121.8979

CLIENT: Cornerstone Earth Group

CONTACT: Stason Foster INQUIRY#: 4196168.4 RESEARCH DATE: 02/02/2015





TARGET QUAD

NAME: SAN JOSE WEST

MAP YEAR: 1973

PHOTOREVISED FROM: 1961

SERIES: 7.5 SCALE: 1:24000 SITE NAME: Phase I ESA

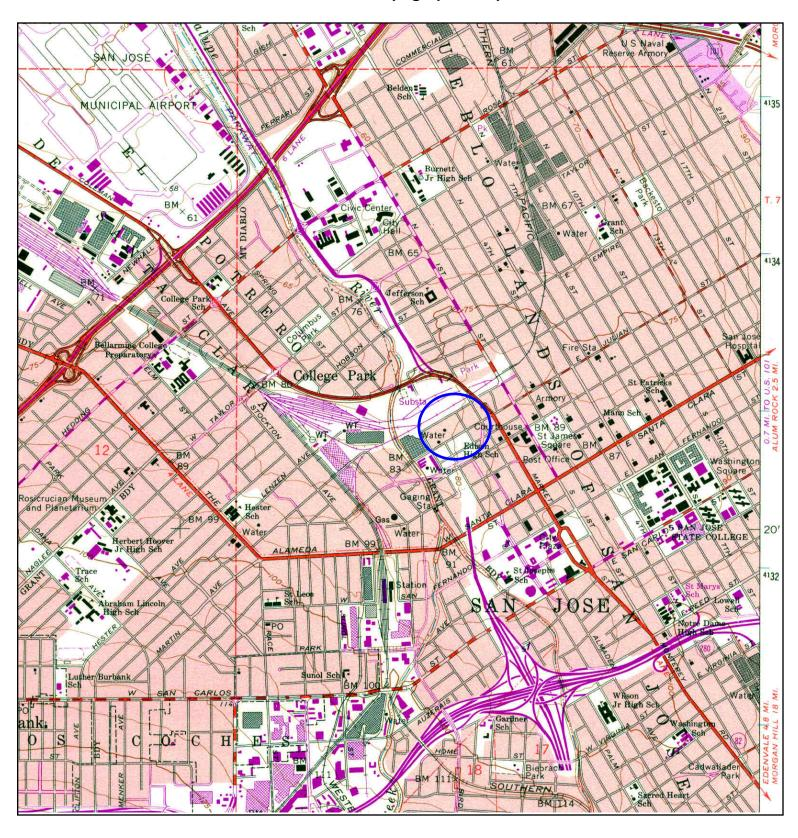
ADDRESS: 201 West Julian Street

San Jose, CA 95110

LAT/LONG: 37.3394 / -121.8979

CLIENT: Cornerstone Earth Group

CONTACT: Stason Foster INQUIRY#: 4196168.4 RESEARCH DATE: 02/02/2015





TARGET QUAD

NAME: SAN JOSE WEST

MAP YEAR: 1980

PHOTOREVISED FROM: 1961

SERIES: 7.5 SCALE: 1:24000 SITE NAME: Phase I ESA

ADDRESS: 201 West Julian Street

San Jose, CA 95110

LAT/LONG: 37.3394 / -121.8979

CLIENT: Cornerstone Earth Group

CONTACT: Stason Foster INQUIRY#: 4196168.4 RESEARCH DATE: 02/02/2015



APPENDIX C - LOCAL STREET DIRECTORY SEARCH RESULTS

Phase I ESA

201 West Julian Street San Jose, CA 95110

Inquiry Number: 4196168.5

February 02, 2015

The EDR-City Directory Abstract



TABLE OF CONTENTS

SECTION

Executive Summary

Findings

City Directory Images

Thank you for your business.Please contact EDR at 1-800-352-0050 with any questions or comments.

Disclaimer - Copyright and Trademark Notice

This Report contains certain information obtained from a variety of public and other sources reasonably available to Environmental Data Resources, Inc. It cannot be concluded from this Report that coverage information for the target and surrounding properties does not exist from other sources. NO WARRANTY EXPRESSED OR IMPLIED, IS MADE WHATSOEVER IN CONNECTION WITH THIS REPORT. ENVIRONMENTAL DATA RESOURCES, INC. SPECIFICALLY DISCLAIMS THE MAKING OF ANY SUCH WARRANTIES, INCLUDING WITHOUT LIMITATION, MERCHANTABILITY OR FITNESS FOR A PARTICULAR USE OR PURPOSE. ALL RISK IS ASSUMED BY THE USER. IN NO EVENT SHALL ENVIRONMENTAL DATA RESOURCES, INC. BE LIABLE TO ANYONE, WHETHER ARISING OUT OF ERRORS OR OMISSIONS, NEGLIGENCE, ACCIDENT OR ANY OTHER CAUSE, FOR ANY LOSS OR DAMAGE, INCLUDING. WITHOUT LIMITATION, SPECIAL, INCIDENTAL, CONSEQUENTIAL, OR EXEMPLARY DAMAGES. ANY LIABILITY ON THE PART OF ENVIRONMENTAL DATA RESOURCES, INC. IS STRICTLY LIMITED TO A REFUND OF THE AMOUNT PAID FOR THIS REPORT. Purchaser accepts this Report "AS IS". Any analyses, estimates, ratings, environmental risk levels or risk codes provided in this Report are provided for illustrative purposes only, and are not intended to provide, nor should they be interpreted as providing any facts regarding, or prediction orforecast of, any environmental risk for any property. Only a Phase I Environmental Site Assessment performed by an environmental professional can provide information regarding the environmental risk for any property. Additionally, the information provided in this Report is not to be construed as legal advice.

Copyright 2015 by Environmental Data Resources, Inc. All rights reserved. Reproduction in any media or format, in whole or in part, of any report or map of Environmental Data Resources, Inc. or its affiliates is prohibited without prior written permission.

EDR and its logos (including Sanborn and Sanborn Map) are trademarks of Environmental Data Resources, Inc. or its affiliates. All other trademarks used herein are the property of their respective owners.

EXECUTIVE SUMMARY

DESCRIPTION

Environmental Data Resources, Inc.'s (EDR) City Directory Abstract is a screening tool designed to assist environmental professionals in evaluating potential liability on a target property resulting from past activities. EDR's City Directory Abstract includes a search and abstract of available city directory data. For each address, the directory lists the name of the corresponding occupant at five year intervals.

Business directories including city, cross reference and telephone directories were reviewed, if available, at approximately five year intervals for the years spanning 1922 through 2013. This report compiles information gathered in this review by geocoding the latitude and longitude of properties identified and gathering information about properties within 660 feet of the target property.

A summary of the information obtained is provided in the text of this report.

RESEARCH SUMMARY

The following research sources were consulted in the preparation of this report. An "X" indicates where information was identified in the source and provided in this report.

<u>Year</u>	Source	<u>TP</u>	<u>Adjoining</u>	Text Abstract	Source Image
2013	Cole Information Services	-	Χ	X	-
2008	Cole Information Services	-	X	X	-
2006	Haines Company, Inc.	-	X	Χ	-
2001	Haines Company, Inc.	-	-	-	-
2000	Haines & Company	Χ	X	Χ	-
1996	Pacific Bell	-	X	Χ	-
1991	PACIFIC BELL WHITE PAGES	-	X	Χ	-
1986	Pacific Bell	-	X	Χ	-
	Pacific Telephone	-	X	X	-
1985	Pacific Bell	-	X	X	-
	Pacific Bell	Χ	X	X	-
1982	Pacific Telephone	-	-	-	-
1980	Pacific Telephone	-	X	X	-
	Pacific Telephone	Χ	X	Χ	-
1978	R. L. Polk & Co.	-	-	-	-
1975	Pacific Telephone	Χ	X	Χ	-
1974	R. L. Polk & Co.	-	-	-	-
1970	R. L. Polk & Co.	Χ	X	Χ	-
1968	R. L. Polk & Co.	-	-	-	-
1966	R. L. Polk & Co.	Χ	X	Χ	-
1965	R. L. Polk & Co.	-	-	-	-
1964	R. L. Polk Co.	-	-	-	-
1963	Pacific Telephone	-	X	Χ	-
	Pacific Telephone	Χ	X	X	-
1962	R. L. Polk & Co.	-	-	-	-

EXECUTIVE SUMMARY

<u>Year</u>	Source	<u>TP</u>	<u>Adjoining</u>	Text Abstract	Source Image
1960	R. L. Polk & Co.	Χ	X	X	-
1957	Pacific Telephone	-	X	X	-
	Pacific Telephone	Χ	X	X	-
	R. L. Polk Co.	-	X	X	-
	R. L. Polk Co.	Χ	X	X	-
1955	R. L. Polk & Co.	Χ	X	X	-
1950	R. L. Polk & Co.	Χ	X	Χ	-
1946	R.L. Polk	-	-	-	-
1945	R. L. Polk & Co.	Χ	X	X	-
1942	R.L. Polk	-	-	-	-
1940	R. L. Polk & Co.	Χ	X	X	-
1936	R. L. Polk & Co.	-	-	-	-
1935	R. L. Polk & Co. of California	Χ	X	X	-
1931	R. L. Polk & Co.	-	-	-	-
1930	R. L. Polk & Co. of California	Χ	X	X	-
1926	R. L. Polk Co.	-	-	-	-
1925	R. L. Polk & Co.	-	X	X	-
1922	R. L. Polk & Co.	-	X	X	-

EXECUTIVE SUMMARY

SELECTED ADDRESSES

The following addresses were selected by the client, for EDR to research. An "X" indicates where information was identified.

<u>Address</u>	<u>Type</u>	<u>Findings</u>
203 West Julian Street	Client Entered	
205 West Julian Street	Client Entered	X
207 West Julian Street	Client Entered	
209 West Julian Street	Client Entered	
211 West Julian Street	Client Entered	
213 West Julian Street	Client Entered	
215 West Julian Street	Client Entered	
217 West Julian Street	Client Entered	X
235 West Julian Street	Client Entered	
200 Bassett Street	Client Entered	X
202 Bassett Street	Client Entered	
204 Bassett Street	Client Entered	
206 Bassett Street	Client Entered	X
208 Bassett Street	Client Entered	
210 Bassett Street	Client Entered	
212 Bassett Street	Client Entered	
214 Bassett Street	Client Entered	
216 Bassett Street	Client Entered	
218 Bassett Street	Client Entered	
220 Bassett Street	Client Entered	
222 Bassett Street	Client Entered	
224 Bassett Street	Client Entered	
226 Bassett Street	Client Entered	
301 Terrain Street	Client Entered	
359 Terrain Street	Client Entered	

TARGET PROPERTY INFORMATION

ADDRESS

201 West Julian Street San Jose, CA 95110

FINDINGS DETAIL

Target Property research detail.

BASSETT

206 BASSETT

<u>Year</u>	<u>Uses</u>	<u>Source</u>
1957	REFRIGERATION MAINTENANCE INC	R. L. Polk Co.

BASSETT LN

210 BASSETT LN

<u>Year</u>	<u>Uses</u>	<u>Source</u>
1957	KAY H R	Pacific Telephone
	KIN: KOURT APTS	Pacific Telephone

220 BASSETT LN

<u>Year</u>	<u>Uses</u>	<u>Source</u>
1957	THORNTON B W	Pacific Telephone

BASSETT ST

206 BASSETT ST

<u>Year</u>	<u>Uses</u>	<u>Source</u>
1975	Independent Paper Stock Co Stge	Pacific Telephone
1966	SUR T DRAYAGE INC	R. L. Polk & Co.
1960	Le Roy Robt Uphol	R. L. Polk & Co.
1955	Food Machy & Chemical Corp Niagara Chemical Div	R. L. Polk & Co.
1950	Niagara Chemical Div	R. L. Polk & Co.

Bassett Street

200 Bassett Street

<u>Year</u> <u>Uses</u> <u>Source</u>

2000 NO CURRENT LISTING Haines & Company

202 Bassett Street

<u>Year</u> <u>Uses</u> <u>Source</u>

204 Bassett Street

<u>Year</u> <u>Uses</u> <u>Source</u>

206 Bassett Street

<u>Year</u> <u>Uses</u> <u>Source</u> 1975 Pacific Telephone Independent Paper Stock Co Stge 1966 R. L. Polk & Co. SUR T DRAYAGE INC 1960 R. L. Polk & Co. Le Roy Robt Uphol Food Machy & Chemical Corp Niagara 1955 R. L. Polk & Co. Chemical Div 1950 R. L. Polk & Co. Niagara Chemical Div

208 Bassett Street

<u>Year</u> <u>Uses</u> <u>Source</u>

210 Bassett Street

<u>Year</u> <u>Uses</u> <u>Source</u>

212 Bassett Street

<u>Year</u> <u>Uses</u> <u>Source</u>

214 Bassett Street

<u>Year</u> <u>Uses</u> <u>Source</u>

216 Bassett Street

<u>Year</u> <u>Uses</u> <u>Source</u>

218 Bassett Street

<u>Year</u> <u>Uses</u> <u>Source</u>

220 Bassett Street

<u>Year</u> <u>Uses</u> <u>Source</u>

222 Bassett Street

<u>Year</u> <u>Uses</u> <u>Source</u>

224 Bassett Street

<u>Year</u> <u>Uses</u> <u>Source</u>

226 Bassett Street

<u>Year</u> <u>Uses</u> <u>Source</u>

JULIAN ST W

201 JULIAN ST W

<u>Year</u>	<u>Uses</u>	<u>Source</u>
2000	NO CURRENT LISTING	Haines & Company
1975	Save A Buck furn	Pacific Telephone
1970	Save A Buck furn	R. L. Polk & Co.
1966	SAVE A BUCK FURN	R. L. Polk & Co.
1960	Save A Buck furn	R. L. Polk & Co.
1955	Vacant	R. L. Polk & Co.
1950	Murrays auto pntrs	R. L. Polk & Co.
1945	Lorentz E & Son coopers	R. L. Polk & Co.
1940	Lorentz E & Son coopers	R. L. Polk & Co.
1935	Lorentz & Son coopers	R. L. Polk & Co. of California
1930	Lorentz H V cooper	R. L. Polk & Co. of California

Terrain Street

301 Terrain Street

<u>Year</u> <u>Uses</u> <u>Source</u>

359 Terrain Street

<u>Year</u> <u>Uses</u> <u>Source</u>

West Julian Street

203 West Julian Street

<u>Year</u> <u>Uses</u> <u>Source</u>

205 West Julian Street

<u>Year</u> <u>Uses</u> <u>Source</u>

1957 VICENTE RAYMOND Pacific Telephone

207 West Julian Street

<u>Year</u> <u>Uses</u> <u>Source</u>

209 West Julian Street

<u>Year</u> <u>Uses</u> <u>Source</u>

211 West Julian Street

<u>Year</u> <u>Uses</u> <u>Source</u>

213 West Julian Street

<u>Year</u> <u>Uses</u> <u>Source</u>

215 West Julian Street

<u>Year</u> <u>Uses</u> <u>Source</u>

217 West Julian Street

<u>Year</u>	<u>Uses</u>	<u>Source</u>
1985	RANDAZZO S ENTERPRISES INC	Pacific Bell
1980	Advantic	Pacific Telephone
	Sun Advertising Co	Pacific Telephone
1975	Advertising Building	Pacific Telephone
	ADVERTISING SIGNS	Pacific Telephone
	Advertising Signs sign mkrs	Pacific Telephone

<u>Year</u>	<u>Uses</u>	<u>Source</u>
1975	CAMPAGNA SIGNS	Pacific Telephone
	D & R Press pmtrs	Pacific Telephone
	D& R PRESS	Pacific Telephone
	KENNETH PRINTING	Pacific Telephone
	Kenneth Printing Co	Pacific Telephone
	NATIONAL DIVERS MANUFACTURING	Pacific Telephone
	National Divers Mfg equip	Pacific Telephone
	PICTURE FRAME WORK SHOP CUSTOM FRAMING	Pacific Telephone
	Picture Frame Workshop	Pacific Telephone
	Sun Advertising	Pacific Telephone
	SUN ADVERTISING CO	Pacific Telephone
	TRADE IMPRINT	Pacific Telephone
	TRAVELITE CO CAMPERPRODS	Pacific Telephone
	Travelite Co car campers	Pacific Telephone
1970	Advertising Building	R. L. Polk & Co.
	D & R Press prntrs	R. L. Polk & Co.
	Sun Advertising	R. L. Polk & Co.
	Trade Imprint	R. L. Polk & Co.
1966	AD MAIL LETTER SHOP	R. L. Polk & Co.
	ADVERTISING BUILDING	R. L. Polk & Co.
	D & R PRESS PRNTRS	R. L. Polk & Co.
	DENTAL HYGIENE CO SUP	R. L. Polk & Co.
	SAN JOSE PRINTING EQUIPMENT CO	R. L. Polk & Co.
	SUN ADVERTISING	R. L. Polk & Co.
	TYPOGRAPHIC ARTS	R. L. Polk & Co.
1963	Dugdale & Erich Inc	Pacific Telephone
	Farley Al	Pacific Telephone
	Inland Sales Co	Pacific Telephone
	Sigma Engr Corp	Pacific Telephone
	T & G Lithograph Inc	Pacific Telephone
	Typographic Service	Pacific Telephone
1960	Vacant	R. L. Polk & Co.
1957	HYSTAD INGARD A	Pacific Telephone
1955	Internatl Business Machs Corp research & development laby	R. L. Polk & Co.
1950	Reserved Corps	R. L. Polk & Co.
	USA Organized	R. L. Polk & Co.
1945	Bean Cutler Div Food Machy Corp	R. L. Polk & Co.

<u>Year</u>	<u>Uses</u>	<u>Source</u>
1940	Bean John Div Food Mach Corp	R. L. Polk & Co.
1935	Bean John Mfg Co machy	R. L. Polk & Co. of California
	Farmers Service Co	R. L. Polk & Co. of California
1930	Bean John Mfg Co spraying mach	R. L. Polk & Co. of California
	Food Machinery Corporation spraying machy	R. L. Polk & Co. of California

235 West Julian Street

<u>irce</u>

4196168-5

ADJOINING PROPERTY DETAIL

The following Adjoining Property addresses were researched for this report. Detailed findings are provided for each address.

BASSETT LN

201 BASSETT LN

<u>Year</u>	<u>Uses</u>	<u>Source</u>
1991	INDEPENDENT PAPER STOCK CO	PACIFIC BELL WHITE PAGES
1975	INDEPENDENT PAPER STOCK CO	Pacific Telephone

240 BASSETT LN

<u>Year</u>	<u>Uses</u>	<u>Source</u>
1957	HARMAN EARL	Pacific Telephone

250 BASSETT LN

<u>Year</u>	<u>Uses</u>	<u>Source</u>
1957	WILSON GAVIN Y	Pacific Telephone
	COSTIGAN WARREN E	Pacific Telephone
	ROGERS DON ALLEN	Pacific Telephone

BASSETT ST

170 BASSETT ST

<u>Year</u>	<u>Uses</u>	<u>Source</u>
1963	CRAFT CARPET SERVICE	Pacific Telephone
	Tera Lite Mfg Co	Pacific Telephone
	Fieldgrove Clen B Craft Carpt Serv	Pacific Telephone
1935	Dick C L & Co fruit pkrs	R. L. Polk & Co. of California
1930	Jenks W T Co fruit pkrs	R. L. Polk & Co. of California

177 BASSETT ST

<u>Year</u>	<u>Uses</u>	<u>Source</u>
1955	Smilin Bills Furn Co whse	R. L. Polk & Co.
1950	S J Home Purn whs	R. L. Polk & Co.
1945	Walker Beverage Co	R. L. Polk & Co.

179 BASSETT ST

<u>Year</u>	<u>Uses</u>	<u>Source</u>
1945	Modern Mfg Co furn mfrs	R. L. Polk & Co.
1940	Vacant	R. L. Polk & Co.

<u>Year</u>	<u>Uses</u>	Source
1935	California Spray Chemical Corp	R. L. Polk & Co. of California
1930	Earl Fruit Co	R. L. Polk & Co. of California
	California Spray Chemical Co	R. L. Polk & Co. of California

190 BASSETT ST

<u>Year</u>	<u>Uses</u>	<u>Source</u>
1935	Lambert Marketing Co fruit pkrs	R. L. Polk & Co. of California
1930	Pioneer Fruit Co	R. L. Polk & Co. of California

197 BASSETT ST

<u>Year</u>	<u>Uses</u>	<u>Source</u>
2000	NO CURRENT LISTING	Haines & Company
1991	Best Move	PACIFIC BELL WHITE PAGES
	I Best Move	PACIFIC BELL WHITE PAGES

199 BASSETT ST

<u>Year</u>	<u>Uses</u>	<u>Source</u>
2013	JETPRO PERSONAL WATERCRAFT	Cole Information Services
2008	JETPRO PERSONAL WEATHERCRAFT	Cole Information Services
	MEKTRA INC	Cole Information Services
2006	JETPRO PERSONAL	Haines Company, Inc.
	WATERCRAFT	Haines Company, Inc.
2000	JETPRO PERSONAL WATERCRAFT	Haines & Company
	ROBISON David	Haines & Company
1996	A JETPRO PERSONAL WATERCRAFT	Pacific Bell
	A PROTOPIPE EXHAU ST SYSTEMS	Pacific Bell
1991	JETPRO	PACIFIC BELL WHITE PAGES
	PROTOPIPE EXHAUST SYSTEMS	PACIFIC BELL WHITE PAGES
	Jetpro	PACIFIC BELL WHITE PAGES
	Protopipe Exhaust Systems	PACIFIC BELL WHITE PAGES
1986	DOYLE TOM CO t v & appi distr	Pacific Bell
	Razorback Wood Products	Pacific Bell
1985	DOYLE TOM CO T V & APPI DISTR	Pacific Bell
1980	J & M Distributors	Pacific Telephone
1975	Doyle Tom Co whol appls	Pacific Telephone
1970	Doyle Tom Co whol appis	R. L. Polk & Co.
1966	DOYLE TOM CO WHOL APPLS	R. L. Polk & Co.
1963	DOYLE TOM CO TV & appl distr	Pacific Telephone
1960	Doyle Tom Co whol appliances	R. L. Polk & Co.

<u>Year</u>	<u>Uses</u>	<u>Source</u>
1957	DOYLE TOM CO	Pacific Telephone

201 BASSETT ST

<u>Year</u>	<u>Uses</u>	<u>Source</u>
2000	NO CURRENT LISTING	Haines & Company
1986	I Independent Paper Stock Co	Pacific Bell
1985	INDEPENDENT PAPER STOCK CO	Pacific Bell
1980	Independent Paper Stock Co	Pacific Telephone
1963	Independent Paper Stock Co	Pacific Telephone

215 BASSETT ST

<u>Year</u>	<u>Uses</u>	<u>Source</u>
1975	Independent Paper Stock Co paper	Pacific Telephone
1970	Independent Paper Stock Co waste paper	R. L. Polk & Co.
1966	INDEPENDENT PAPER STOCK CO WASTE PAPER	R. L. Polk & Co.
1963	Cook Chas H	Pacific Telephone
1960	Independent Paper Stock Co wastepaper	R. L. Polk & Co.
1955	Independent Paper Stock Co wastepaper	R. L. Polk & Co.
1950	Independent Paper Stock Co waste paper	R. L. Polk & Co.
1945	Independent Paper Stock Co	R. L. Polk & Co.

225 BASSETT ST

<u>Year</u>	<u>Uses</u>	<u>Source</u>
1935	Renzel Grocery Co whol	R. L. Polk & Co. of California

230 BASSETT ST

<u>Year</u>	<u>Uses</u>	<u>Source</u>
2000	NO CURRENT LISTING	Haines & Company
1975	Independent Paper Stock Co Stge	Pacific Telephone
1970	Elephant Hdw whse	R. L. Polk & Co.
	Property Maintenance Co Div Pink	R. L. Polk & Co.
1966	PROPERTY MAINTENCE CO DIV PINK ELEPHANT HARDWARE	R. L. Polk & Co.
1963	DELTA ELECTRIC	Pacific Telephone
1960	James Transfer & Stge Co whse	R. L. Polk & Co.
1955	James Trans & Stge Co whse	R. L. Polk & Co.
1950	James Transf & Stge Co whs	R. L. Polk & Co.
1945	230 240 James Transf & Stge Co	R. L. Polk & Co.
1940	Westerlund Box Co	R. L. Polk & Co.
1935	Vacant	R. L. Polk & Co. of California

<u>Year</u>	<u>Uses</u>	<u>Source</u>
1930	230 240 Grange Warehouse & Storage Co	R. L. Polk & Co. of California

240 BASSETT ST

<u>Year</u>	<u>Uses</u>	<u>Source</u>
1963	Morton Gary C	Pacific Telephone
1945	230 240 James Transf & Stge Co	R. L. Polk & Co.
1935	Rainier Products Co whol beer	R. L. Polk & Co. of California
1930	230 240 Grange Warehouse & Storage Co	R. L. Polk & Co. of California

250 BASSETT ST

<u>Year</u>	<u>Uses</u>	<u>Source</u>
1970	Vacant	R. L. Polk & Co.
1966	AMERICAN MODEL WHSE	R. L. Polk & Co.
1960	Smilin Bills Furn Co whse	R. L. Polk & Co.
1945	Vacant	R. L. Polk & Co.
1940	Stearns G L insecticides	R. L. Polk & Co.
1935	Stearns G L spraying matl	R. L. Polk & Co. of California

255 BASSETT ST

<u>Year</u>	<u>Uses</u>	<u>Source</u>
2000	RENZEL Robert	Haines & Company
1975	Institutional Marketeers	Pacific Telephone
	JOHNSON HARRY	Pacific Telephone
1970	Jay N Co Inc fiurn whse	R. L. Polk & Co.
	Institutional Marketeers	R. L. Polk & Co.
	Design Interiors Whse	R. L. Polk & Co.
1966	CLANTONS MOVING & STORAGE	R. L. Polk & Co.
1960	Renzel E H Co whol gro	R. L. Polk & Co.
1957	Headquarters	R. L. Polk Co.
	Red & White Stores	R. L. Polk Co.
	RENREL E H CO WHSLE GROCS	Pacific Telephone
	RED & WHITE STORES	Pacific Telephone
1955	Renzel E H Co whol gro	R. L. Polk & Co.
1950	Renzel E H Co whol gro	R. L. Polk & Co.
1945	San Jose Cash & Carry whol gro	R. L. Polk & Co.
	Renzel E H Co whol gro	R. L. Polk & Co.
1940	Renzel E H Co whol gro	R. L. Polk & Co.
1930	Renzel Gro Co whol gro	R. L. Polk & Co. of California

260 BASSETT ST

<u>Year</u>	<u>Uses</u>	<u>Source</u>
1945	Vacant	R. L. Polk & Co.
1940	Guggenheim & Co whs	R. L. Polk & Co.
1935	United States Products whse	R. L. Polk & Co. of California

265 BASSETT ST

<u> Year</u>	<u>Uses</u>	Source
2000	NO CURRENT LISTING	Haines & Company
1980	Ganko Deburring	Pacific Telephone

269 BASSETT ST

<u>Year</u>	<u>Uses</u>	<u>Source</u>
1966	TALLON MARY MRS	R. L. Polk & Co.
1963	Tallon M Mrs	Pacific Telephone
1960	Tallon Mary Mrs	R. L. Polk & Co.
1957	TALLON MI MRS R	Pacific Telephone
	Talcon MI Mrs r	R. L. Polk Co.
1955	Vacant	R. L. Polk & Co.
1950	Tallon Matilda Mrs	R. L. Polk & Co.
1945	Tallon Matilda Mrs	R. L. Polk & Co.
1940	Tallon Matilda Mrs	R. L. Polk & Co.
1935	Tallon Matilda Mrs o	R. L. Polk & Co. of California
1930	Tallon Matilda Mrs o	R. L. Polk & Co. of California
1925	Tallon Mrs Matilda	R. L. Polk & Co.
1922	Tallon Mrs Matilda	R. L. Polk & Co.

280 BASSETT ST

<u>Year</u>	<u>Uses</u>	<u>Source</u>
2006	EL CHEBIER Deslee	Haines Company, Inc.
	JANG Philip	Haines Company, Inc.
	JONES Gregory M	Haines Company, Inc.
	LAURITZEN Cam	Haines Company, Inc.
	MARI ON LINE INC	Haines Company, Inc.
	RAMELB Jennier	Haines Company, Inc.
	ROSS Davida	Haines Company, Inc.
	TABARROKAmir	Haines Company, Inc.
	WANG Hanyu	Haines Company, Inc.
	WESELOHJeff	Haines Company, Inc.
	WONGMIchelle	Haines Company, Inc.

<u>Year</u>	<u>Uses</u>	<u>Source</u>
2006	ZARese Resh TI AG	Haines Company, Inc.
	ZAVALAJorge A	Haines Company, Inc.
	APARTMENTS	Haines Company, Inc.
	ANGLE M	Haines Company, Inc.
1970	Vacant	R. L. Polk & Co.
1966	VACANT	R. L. Polk & Co.
1960	Genl Mills Inc Sperry Operations flour	R. L. Polk & Co.
1957	SPERRY FLOUR CO SEE GENERAL MILLS INC-SPERRY OPERATIONS	Pacific Telephone
	GENERAL MILLS INC-SPERRY OPERATIONS	Pacific Telephone
	Sperry Flour Co see General Mills Inc Sperry Operations	R. L. Polk Co.
1950	Genl Mills Inc	R. L. Polk & Co.
	West Div	R. L. Polk & Co.
	Sperry Flour Co	R. L. Polk & Co.
1945	Genl Mills Westn	R. L. Polk & Co.
	Sperry Flour Co	R. L. Polk & Co.
1940	Sperry Flour Co	R. L. Polk & Co.
1930	Globe Grain & Milling Co	R. L. Polk & Co. of California
	Millers Distributing Co trucking	R. L. Polk & Co. of California

DEVINE ST

165 DEVINE ST

<u>Year</u>	<u>Uses</u>	<u>Source</u>
1940	Horton Viola	R. L. Polk & Co.
1935	Higuera Joaquin	R. L. Polk & Co. of California
1930	Higuera Joaquin	R. L. Polk & Co. of California
1925	Engberg Lauritz	R. L. Polk & Co.
1922	Pew Mrs A N	R. L. Polk & Co.
	San Jose Day Nursery	R. L. Polk & Co.

175 DEVINE ST

<u>Year</u>	<u>Uses</u>	<u>Source</u>
1966	COCHRAN EUG J	R. L. Polk & Co.
1960	Cochran Eug J	R. L. Polk & Co.
1957	COCHRAN LINNIE MRS	Pacific Telephone
1955	Cochran Eug J	R. L. Polk & Co.

177 DEVINE ST

<u>Year</u>	<u>Uses</u>	Source
2000	NO CURRENT LISTING	Haines & Company
1970	Aguirre Fernando H	R. L. Polk & Co.
	Rummelsburg Henry	R. L. Polk & Co.
	Rear Vacant	R. L. Polk & Co.
1966	AGUIRRE FERNANDO H	R. L. Polk & Co.
	RUMMELSBURG HENRY	R. L. Polk & Co.
	REAR GRANT BENJ	R. L. Polk & Co.
1963	Aguirre Fernando	Pacific Telephone
	Rummelsburg Henry	Pacific Telephone
1960	Aguirre Fernando H	R. L. Polk & Co.
1957	AGUIRRE FERNANDO	Pacific Telephone
	AGUIRRE LORENCE	Pacific Telephone
	RUMMELSBURG HENRY	Pacific Telephone
	Aguirre Fernando	R. L. Polk Co.
	Aguirre Lorence	R. L. Polk Co.
	Rummelsburg Henry	R. L. Polk Co.
1955	Aguirre Fernando H	R. L. Polk & Co.
1950	Bruce J A	R. L. Polk & Co.
	Cannon Gus	R. L. Polk & Co.
	Glenn Robt	R. L. Polk & Co.
	Mc Glashon D R	R. L. Polk & Co.
	Rummelsburg Henry	R. L. Polk & Co.
	Walker Mamie Mrs	R. L. Polk & Co.
1945	Cahill M M	R. L. Polk & Co.
	Debona S L	R. L. Polk & Co.
	Johnson W O	R. L. Polk & Co.
	Rummelsburg Henry	R. L. Polk & Co.
1940	Brown M W	R. L. Polk & Co.
	Rogers F J	R. L. Polk & Co.
	Shroyer J L	R. L. Polk & Co.
	Spitts F E	R. L. Polk & Co.
	Whitehead C A	R. L. Polk & Co.
1935	Bell E M	R. L. Polk & Co. of California
	Poison Cecil	R. L. Polk & Co. of California
	Sievers Martha Mrs	R. L. Polk & Co. of California
1930	Barrutti Jos	R. L. Polk & Co. of California
	Eimbring Wm	R. L. Polk & Co. of California

<u>Year</u>	<u>Uses</u>	<u>Source</u>
1930	Osborne E W	R. L. Polk & Co. of California
	Wright Gerald	R. L. Polk & Co. of California
1925	Barsi E A	R. L. Polk & Co.
	Hughes Mrs Regina	R. L. Polk & Co.
	Vacant rear	R. L. Polk & Co.
1922	Calliri Mrs Lillie	R. L. Polk & Co.
	Hughes Mrs R e g i n a rear	R. L. Polk & Co.

178 DEVINE ST

<u>Year</u>	<u>Uses</u>	<u>Source</u>
1966	VACANT	R. L. Polk & Co.
1963	Duley A C Sr	Pacific Telephone
1960	Duley Andrew C	R. L. Polk & Co.
1957	DULEY A C SR R	Pacific Telephone
1955	Duley Andrew C	R. L. Polk & Co.
1950	Duley A C	R. L. Polk & Co.
1945	Duley A C	R. L. Polk & Co.
1940	Zattera J A	R. L. Polk & Co.
	Batice A A Mrs	R. L. Polk & Co.
1935	Pianto John	R. L. Polk & Co. of California
1930	Zemanek Adam	R. L. Polk & Co. of California
1925	Carledge J A	R. L. Polk & Co.
1922	Lindsey J S	R. L. Polk & Co.

180 DEVINE ST

<u>Year</u>	<u>Uses</u>	<u>Source</u>
2000	NO CURRENT LISTING	Haines & Company
1970	Brisbin Edith I Mrs	R. L. Polk & Co.
1966	BRISBIN EDITH I MRS	R. L. Polk & Co.
1963	Brisbin R F	Pacific Telephone
1960	Brisbin Ethel I Mrs	R. L. Polk & Co.
1957	BRISBIN R F R	Pacific Telephone
	Brisbin R F r	R. L. Polk Co.
1955	Brisbin Ethel I Mrs	R. L. Polk & Co.
1950	Brisbin E I Mrs	R. L. Polk & Co.
1945	Brisbin E I Mrs	R. L. Polk & Co.
1940	Brisbin R F	R. L. Polk & Co.
1935	Brisbin R F	R. L. Polk & Co. of California
1930	Brisbin R F	R. L. Polk & Co. of California

<u>Year</u>	<u>Uses</u>	<u>Source</u>
1925	Brisbin R F	R. L. Polk & Co.
1922	Brisbin R F	R. L. Polk & Co.

181 DEVINE ST

IOI DEV	INE OT	
<u>Year</u>	<u>Uses</u>	<u>Source</u>
2013	BRAUN GEOFFREY A	Cole Information Services
	ACHESON MARY M ATTORNEY AT LAW	Cole Information Services
	KORTEN DOUGLAS R	Cole Information Services
	KRAFT DAVID	Cole Information Services
	LAW OFFICE OF GRIFFIN RYAN D	Cole Information Services
	ZASLOW NATHAN LAW OFFICE	Cole Information Services
	SCHROEDER WESLEY	Cole Information Services
	HAZEL MARINERO LAW OFFICES	Cole Information Services
	LAW OFFICES OF KILDUFF VINCE	Cole Information Services
2008	LAW OFFICES JAMES LEININGER	Cole Information Services
	DAVID KRAFT ATTORNEY AT LAW	Cole Information Services
	SCHROEDER WESLEY	Cole Information Services
	GEOFFREY A BRAUN	Cole Information Services
	REGAN GREGORY	Cole Information Services
	DOUGLAS KORTEN ATTORNEY	Cole Information Services
	ANGEL ANNRAE M ATTORNEY AT LAW	Cole Information Services
	ACHESON MARY LAW OFFICES	Cole Information Services
	VICTORIAN LAW OFFICES	Cole Information Services
2006	OFFICES OF	Haines Company, Inc.
	KORTEN DOUGLAS	Haines Company, Inc.
	RAMi Y	Haines Company, Inc.
	LEININGERJAMES	Haines Company, Inc.
	LAW OFFICE	Haines Company, Inc.
	REGAN GREGORY	Haines Company, Inc.
	SCHROEDER	Haines Company, Inc.
	WESLEYAT	Haines Company, Inc.
	ACHESON MARY M	Haines Company, Inc.
	ANGELANNRAE	Haines Company, Inc.
	ATTORNEY AT LAW	Haines Company, Inc.
	BRAUN GEOFFREY	Haines Company, Inc.
	BURLAND DAN	Haines Company, Inc.
	AMi Y	Haines Company, Inc.
	KILDUFF VINCE LAW	Haines Company, Inc.

<u>Year</u>	<u>Uses</u>	Source
2000	BUILDING	Haines & Company
	ACHESON MARY M ATTY	Haines & Company
	BRAUN GEOFFREY ATTY	Haines & Company
	BURLAND DAN ATTY	Haines & Company
	DUELLCAZES TRACY ATTORNEY LAW	Haines & Company
	HERNANDEZ DANL ATTY	Haines & Company
	KILDUFF VINCE LAW OFFICES OF	Haines & Company
	KORTEN Baugher	Haines & Company
	KORTEN DOUGLAS R ATTY	Haines & Company
	KRAFT DAVID ATTY	Haines & Company
	REGAN GREGORY ATTY	Haines & Company
	ZINGALE DENISE M ATTY	Haines & Company
1996	KORTEN DOUGLAS R	Pacific Bell
	REGAN GREGORY	Pacific Bell
	SCHROEDER WESLEY	Pacific Bell
	KILOUFF V 1 NCE LAW OFFICES OF	Pacific Bell
	BRAUN GEOFFREY A	Pacific Bell
	HERNANDEZ DANIEL A	Pacific Bell
	BURLAND DAN ATTORNEY AT LAW	Pacific Bell
	KRAFT DAVID	Pacific Bell
	ACHESON MARY M ATTORNEY AT LAW	Pacific Bell
	ANDERSON JACQUELINE A A LAW CORP	Pacific Bell
1991	BAUGHE R W M E DW ARD ATTY	PACIFIC BELL WHITE PAGES
	DECLIN CLARINDA A ATTY	PACIFIC BELL WHITE PAGES
	FLEISHMAN ALLEN H ATTY	PACIFIC BELL WHITE PAGES
	HE RN AN DE Z DAN IE L A ATTY	PACIFIC BELL WHITE PAGES
	KORTE N DOUGLAS R ALTY	PACIFIC BELL WHITE PAGES
	KRAFT DAVIDATTY	PACIFIC BELL WHITE PAGES
	MAN S FIE LD PAULA A	PACIFIC BELL WHITE PAGES
	REGAN GERALD J	PACIFIC BELL WHITE PAGES
	Declin Clarinda A atty	PACIFIC BELL WHITE PAGES
	Fleishman Allen H atty	PACIFIC BELL WHITE PAGES
	HERNANDEZ DANIEL A atty	PACIFIC BELL WHITE PAGES
	Kraft Davidatty	PACIFIC BELL WHITE PAGES
1986	Baugher Wm Edward atty	Pacific Bell
	Garbiras David R atty	Pacific Bell
	HERNANDEZ DANIEL A atty	Pacific Bell

<u>Year</u>	<u>Uses</u>	<u>Source</u>
1986	Kigawa Mamoru	Pacific Bell
	iger Design Direct Response	Pacific Bell
	Korten Douglas R atty	Pacific Bell
	Minium Jerry W CPA	Pacific Bell
	Hernandez Daniel A atty	Pacific Bell
	HERNANDEZ DANIEL A ATTY	Pacific Telephone
	Postelle Donald G	Pacific Bell
	Regan Gregory atty	Pacific Bell
1985	BAUGHER WM EDWARD ATTY	Pacific Bell
	GARBIRAS DAVID R ATTY	Pacific Bell
	KORTEN DOUGLAS R ATTY	Pacific Bell
	MINIUM JERRY W CPA	Pacific Bell
	POSTELLE DONALD G	Pacific Bell
	REGAN GREGORY ATTY	Pacific Bell
	VENTRESCA BENITA A ATTY	Pacific Bell
1980	Gutierrez Joe	Pacific Telephone
	Lewis Bill A	Pacific Telephone
1975	Gutierrez Baldomaro	Pacific Telephone
	Rear Gutierrez Joseph	Pacific Telephone
1970	Gutierrez Boldomaro	R. L. Polk & Co.
	Rear Baselt Antonio	R. L. Polk & Co.
1966	GUTIERREZ JOSEPH	R. L. Polk & Co.
	REAR GUTIERREZ JOE	R. L. Polk & Co.
1963	Gutierrez Joe	Pacific Telephone
1960	Sanchez Pedro C	R. L. Polk & Co.
	No Return	R. L. Polk & Co.
1955	Gutierrez Lawrence	R. L. Polk & Co.
	Rodriguez Ruben	R. L. Polk & Co.
1950	Gutierrez Baldomero	R. L. Polk & Co.
1945	Jimenez Felipe	R. L. Polk & Co.
1940	Tabacco Corino	R. L. Polk & Co.
1935	Barsi K A	R. L. Polk & Co. of California
	Tabacco Dominic o	R. L. Polk & Co. of California
1930	Barsi Edwin	R. L. Polk & Co. of California
	Tabacco Domenico	R. L. Polk & Co. of California
1925	Tabacco Domenico	R. L. Polk & Co.
1922	Tabacco Domenico	R. L. Polk & Co.

185 DEVINE ST

<u>Year</u>	<u>Uses</u>	<u>Source</u>
1966	EL EXCENTRICO MAGAZINE PUBL	R. L. Polk & Co.

195 DEVINE ST

<u>Uses</u>	<u>Source</u>
Dabraio Stella	Pacific Telephone
Garcia Humberto	R. L. Polk & Co.
GARCIA HUMBERTO	R. L. Polk & Co.
El Excentrico	Pacific Telephone
Garcia Humberto	Pacific Telephone
El Excentrico publication	R. L. Polk & Co.
Garcia Humberto	R. L. Polk & Co.
ONeil Cecilia C	R. L. Polk & Co.
ONeil Cecilia	R. L. Polk & Co.
ONeill Cecelia	R. L. Polk & Co.
O Neil Cecelia	R. L. Polk & Co.
ONeil Mary Mrs	R. L. Polk & Co. of California
ONeil Timothy o	R. L. Polk & Co. of California
ONeil Timothy	R. L. Polk & Co.
ONeil Timothy	R. L. Polk & Co.
	Dabraio Stella Garcia Humberto GARCIA HUMBERTO El Excentrico Garcia Humberto El Excentrico publication Garcia Humberto ONeil Cecilia C ONeil Cecilia ONeill Cecelia O Neil Cecelia O Neil Cecelia ONeil Timothy o ONeil Timothy

E JULIAN ST

235 E JULIAN ST

<u>Year</u>	<u>Uses</u>	<u>Source</u>
2013	MI PUEBLO	Cole Information Services
	MI PUEBLOS FOODS INC	Cole Information Services
	FRED LOYA INSURANCE	Cole Information Services
2008	NOVEDADES AZTECA	Cole Information Services
	AUTO REGISTRATION	Cole Information Services
	CELULARES AZTECA	Cole Information Services
	MI PUEBLO SAN JOSE INC	Cole Information Services

JULIAN ST W

100 JULIAN ST W

<u>Year</u>	<u>Uses</u>	<u>Source</u>
2000	NO CURRENT LISTING	Haines & Company

101 JULIAN ST W

<u>Year</u>	<u>Uses</u>	<u>Source</u>
2000	BALDWIN Tnna A	Haines & Company
	MASHAYEKH Camron	Haines & Company

105 JULIAN ST W

<u>Year</u>	<u>Uses</u>	<u>Source</u>
1945	Skiff O M Mrs	R. L. Polk & Co.
1940	Skiff M Mrs	R. L. Polk & Co.
1935	Skiff O M Mrs o	R. L. Polk & Co. of California
1930	Skiff Herman	R. L. Polk & Co. of California
	Balleweg A W	R. L. Polk & Co. of California
1925	Brundage F D	R. L. Polk & Co.
1922	Brundage F D	R. L. Polk & Co.

115 JULIAN ST W

<u>Year</u>	<u>Uses</u>	<u>Source</u>
1960	Bronson Niles	R. L. Polk & Co.
1955	Vacant	R. L. Polk & Co.
1950	Olsen O G	R. L. Polk & Co.
1945	Olsen G	R. L. Polk & Co.
1940	Olsen G	R. L. Polk & Co.
1935	Olsen O G	R. L. Polk & Co. of California
1930	Brundage F D	R. L. Polk & Co. of California
1925	Phillips R J	R. L. Polk & Co.
1922	Smith F Z	R. L. Polk & Co.

129 JULIAN ST W

<u>Year</u>	<u>Uses</u>	<u>Source</u>
2000	BRANDENBURG S	Haines & Company
1975	Marshall Isaac H	Pacific Telephone
1970	Marshall Isaac H	R. L. Polk & Co.
1966	MARSHALL ISAAC H	R. L. Polk & Co.
1960	Camarillo Arth V	R. L. Polk & Co.
1955	Camarillo Arth V	R. L. Polk & Co.
	San Jose Refrigeration Serv	R. L. Polk & Co.
1950	Asimakes Paul	R. L. Polk & Co.
1945	Asimakes Paul	R. L. Polk & Co.
1940	Brundage F D	R. L. Polk & Co.
	Sioli Paolina Mrs	R. L. Polk & Co.

<u>Year</u>	<u>Uses</u>	<u>Source</u>
1935	Brundage F D	R. L. Polk & Co. of California
	Sioli Pauline Mrs o	R. L. Polk & Co. of California
1930	Sioli Pauline Mrs	R. L. Polk & Co. of California
1925	Sioli Guido	R. L. Polk & Co.
1922	Geoffroy Aug	R. L. Polk & Co.

140 JULIAN ST W

<u>Year</u>	<u>Uses</u>	<u>Source</u>
1975	Vacant	Pacific Telephone

141 JULIAN ST W

<u>Year</u>	<u>Uses</u>	<u>Source</u>
1930	Santone John	R. L. Polk & Co. of California
1925	Vacant	R. L. Polk & Co.
1922	Bent W W	R. L. Polk & Co.

142 JULIAN ST W

<u>Year</u>	<u>Uses</u>	<u>Source</u>
1955	142 48 Mainline Industries Inc whol genl mdse	R. L. Polk & Co.
1950	142 148 Moore & Clark whol genl mdse	R. L. Polk & Co.
1945	142 148 Hasen G M Co whol genl mdse	R. L. Polk & Co.

148 JULIAN ST W

<u>Year</u>	<u>Uses</u>	<u>Source</u>
1975	Stge	Pacific Telephone
1970	Vacant	R. L. Polk & Co.
1960	County Welfare Re employment Ofc	R. L. Polk & Co.
1955	142 48 Mainline Industries Inc whol genl mdse	R. L. Polk & Co.
1950	142 148 Moore & Clark whol genl mdse	R. L. Polk & Co.
1945	142 148 Hasen G M Co whol genl mdse	R. L. Polk & Co.
1940	Hasen Geo M & Co whol genl mdse	R. L. Polk & Co.
1935	Hasen Geo M & Co whol genl mdse	R. L. Polk & Co. of California

149 JULIAN ST W

<u>Year</u>	<u>Uses</u>	<u>Source</u>
2000	BRANDENBURG S	Haines & Company
1970	Pats Cafe	R. L. Polk & Co.
1966	MON & POPS CAFE	R. L. Polk & Co.
1960	Mom & Pops Cafe	R. L. Polk & Co.

<u>Year</u>	<u>Uses</u>	<u>Source</u>
1960	Vors Roy Oil Co gas sta	R. L. Polk & Co.
1955	De Santiago Lawrence gas sta	R. L. Polk & Co.
	Chris Alpine Cafe	R. L. Polk & Co.
1950	Bennati Veraldi restr	R. L. Polk & Co.
	Rodriguez & Sons gas sta	R. L. Polk & Co.
1945	Happ A W restr	R. L. Polk & Co.
1940	Rowe N E gas sta	R. L. Polk & Co.
	Happ A W restr	R. L. Polk & Co.
1935	Sullivan Timothy gas sta	R. L. Polk & Co. of California
	Channel B C restr	R. L. Polk & Co. of California

153 JULIAN ST W

<u>Year</u>	<u>Uses</u>	Source
2000	A CALL CARPET CLEANERS	Haines & Company
	BRANDENBURG S	Haines & Company
	FRIESEN REFURBISHING	Haines & Company
	A CALL CARPET	Haines & Company
1996	BRADY DON & ASSOCIATES	Pacific Bell
1975	F D E Industries Inc furn mfg	Pacific Telephone
1970	Vacant	R. L. Polk & Co.
1966	VACANT	R. L. Polk & Co.
1960	Eggo Food Products Inc mfrs	R. L. Polk & Co.
1955	Eggo Food Products Inc mfrs	R. L. Polk & Co.
1950	Eggo Food Products	R. L. Polk & Co.
1945	Eggo Food Products	R. L. Polk & Co.
1940	Eggo Milling Co food prods	R. L. Polk & Co.
	Garden City Chip Co potato chips	R. L. Polk & Co.
1935	Dietz C H potato chips	R. L. Polk & Co. of California
1930	Dietz C H	R. L. Polk & Co. of California
	Garden City Chip Co	R. L. Polk & Co. of California

157 JULIAN ST W

<u>Year</u>	<u>Uses</u>	<u>Source</u>
1940	Hagedohn I T bldg matls	R. L. Polk & Co.
1935	Mundell J M whol paper	R. L. Polk & Co. of California

159 JULIAN ST W

<u>Year</u>	<u>Uses</u>	<u>Source</u>
1935	Globe Grain & Milling Co	R. L. Polk & Co. of California

160 JULIAN ST W

<u>Year</u>	<u>Uses</u>	<u>Source</u>
2000	DOWNTOWN OFFICE FRNTR OUTLET	Haines & Company
1975	Garden City Body Shop reprs	Pacific Telephone
1970	Garden City Body Shop reprs	R. L. Polk & Co.
1966	GARDEN CITY BODY SHOP REPRS	R. L. Polk & Co.
1960	Garden City Body Shop	R. L. Polk & Co.
1955	Vacant	R. L. Polk & Co.
1950	Estensen Motor Serv	R. L. Polk & Co.

161 JULIAN ST W

<u>Year</u>	<u>Uses</u>	<u>Source</u>
1940	Byrd P W toilet prep mfr	R. L. Polk & Co.
1935	Byrd P W toilet preparations mfrs	R. L. Polk & Co. of California
1930	161 165 Rosicrucian Press book publrs	R. L. Polk & Co. of California

162 JULIAN ST W

<u>Year</u>	<u>Uses</u>	<u>Source</u>
1935	Foster John auto repr	R. L. Polk & Co. of California
	Rollison Geo batteries	R. L. Polk & Co. of California

165 JULIAN ST W

<u>Year</u>	<u>Uses</u>	<u>Source</u>
1940	Vacant	R. L. Polk & Co.
1930	161 165 Rosicrucian Press book publrs	R. L. Polk & Co. of California

175 JULIAN ST W

<u>Year</u>	<u>Uses</u>	<u>Source</u>
2000	NO CURRENT LISTING	Haines & Company
1996	STAGES UNLIMITED	Pacific Bell

185 JULIAN ST W

<u>Year</u>	<u>Uses</u>	<u>Source</u>
2000	C&H AUTO BODY & REPAIR	Haines & Company
	BRANDENBURG S	Haines & Company
1996	WEST COAST AUTO BODY SHOP	Pacific Bell
	WEST COAST AUTO BODY SHOP	Pacific Bell
1975	Budget Automotive repair	Pacific Telephone
1970	Vacant	R. L. Polk & Co.
1966	DIMENSIONAL SIGN CORP PLASTIC SIGN	R. L. Polk & Co.

<u>Year</u>	<u>Uses</u>	Source
1960	Refgr Mtce Inc	R. L. Polk & Co.
1955	Place & Gera Inc whol drugs	R. L. Polk & Co.
1950	Waltuck Distr Co beverages	R. L. Polk & Co.
1945	Food Machy Corp whs	R. L. Polk & Co.
1940	Holmes Express	R. L. Polk & Co.
	Holmes Whs Co	R. L. Polk & Co.
	Stuart Oxygen Co	R. L. Polk & Co.
1935	Albers Bros Milling Co	R. L. Polk & Co. of California
	Holmes Express	R. L. Polk & Co. of California
1930	Hoerler Rudolph	R. L. Polk & Co. of California
	Holmes Express Valley Truck Line	R. L. Polk & Co. of California

186 JULIAN ST W

<u>Year</u>	<u>Uses</u>	<u>Source</u>
1945	Smith Kelley	R. L. Polk & Co.
	Tucker Ezekiel	R. L. Polk & Co.
	Hannah Wm	R. L. Polk & Co.
1940	Gomez P L	R. L. Polk & Co.
1935	Seward W F	R. L. Polk & Co. of California
1930	Klukan Jos	R. L. Polk & Co. of California
1925	Lingua Henry	R. L. Polk & Co.
1922	Carabjal Salvador	R. L. Polk & Co.

188 JULIAN ST W

<u>Year</u>	<u>Uses</u>	Source
2000	BRANDENBURG S	Haines & Company
1945	Oates R S	R. L. Polk & Co.
1940	Oates R S	R. L. Polk & Co.
1935	Wade W W o	R. L. Polk & Co. of California
1930	Wade W W o	R. L. Polk & Co. of California
1925	Wade W W	R. L. Polk & Co.
	Taylor J F	R. L. Polk & Co.
1922	Taylor J	R. L. Polk & Co.

189 JULIAN ST W

<u>Year</u>	<u>Uses</u>	<u>Source</u>
2000	NO CURRENT LISTING	Haines & Company

190 JULIAN ST W

<u>Year</u>	<u>Uses</u>	<u>Source</u>
2000	BRANDENBURG S	Haines & Company
1945	Vacant	R. L. Polk & Co.
1940	Vacant	R. L. Polk & Co.
1935	Lingua Celardo	R. L. Polk & Co. of California
1930	Vacant	R. L. Polk & Co. of California
1925	Bennett Chas	R. L. Polk & Co.
1922	Rodrigues Mauro	R. L. Polk & Co.
	Meza Salvadore	R. L. Polk & Co.

192 JULIAN ST W

<u>Year</u>	<u>Uses</u>	<u>Source</u>
1925	Isaia Tony	R. L. Polk & Co.
1922	Rodrigues Santiago	R. L. Polk & Co.

194 JULIAN ST W

<u>Year</u>	<u>Uses</u>	<u>Source</u>
1955	Vacant	R. L. Polk & Co.
1950	Vacant	R. L. Polk & Co.
1945	Food Machy drafting ofc	R. L. Polk & Co.
1940	White Edw signs	R. L. Polk & Co.

195 JULIAN ST W

<u>Year</u>	<u>Uses</u>	<u>Source</u>
2000	BRANDENBURG S	Haines & Company
1966	VACANT	R. L. Polk & Co.
1960	Whittington Dillard M	R. L. Polk & Co.
1955	Arballo Trinidad Mrs	R. L. Polk & Co.
1950	Sutcliife V M Mrs	R. L. Polk & Co.
1945	Sutcliffe V M Mrs	R. L. Polk & Co.
1940	Sutcliffe V M Mrs	R. L. Polk & Co.
1935	Sutcliffe C I o	R. L. Polk & Co. of California
1930	Sutcliffe C I o	R. L. Polk & Co. of California
1925	Smith Mrs Lillian	R. L. Polk & Co.
1922	Wade R A	R. L. Polk & Co.

196 JULIAN ST W

<u>Year</u>	<u>Uses</u>	<u>Source</u>
2000	NO CURRENT LISTING	Haines & Company
1975	Art Studio Workshop	Pacific Telephone

<u>Year</u>	<u>Uses</u>	Source
1966	NORDBERG IDA MRS	R. L. Polk & Co.
1960	Nordberg Ida Mrs	R. L. Polk & Co.
1955	Drewes Gene Mrs leather craft	R. L. Polk & Co.
1935	Vacant	R. L. Polk & Co. of California
1930	Vacant	R. L. Polk & Co. of California

198 JULIAN ST W

<u>Year</u>	<u>Uses</u>	<u>Source</u>
1996	Alvarado Joel	Pacific Bell
1975	Vacant	Pacific Telephone
1970	Idas Cafe	R. L. Polk & Co.
1966	IDAS CAFE	R. L. Polk & Co.
1960	Ida Cafe	R. L. Polk & Co.
1955	Marges Cafe	R. L. Polk & Co.
	Cardanas Margie	R. L. Polk & Co.
1950	Long Josephine restr	R. L. Polk & Co.
1945	Biersdorff F L restr	R. L. Polk & Co.
1940	Peters Bros restr	R. L. Polk & Co.
1935	Jenott G W restr	R. L. Polk & Co. of California
1930	San Jose Box Lunch	R. L. Polk & Co. of California

217 JULIAN ST W

<u>Year</u>	<u>Uses</u>	<u>Source</u>
1975	Sun Advertising	Pacific Telephone
	Travelite Co car campers	Pacific Telephone
	Advertising Signs sign mkrs	Pacific Telephone
	National Divers Mfg equip	Pacific Telephone
	Picture Frame Workshop	Pacific Telephone
	Kenneth Printing Co	Pacific Telephone
	D & R Press pmtrs	Pacific Telephone
	Advertising Building	Pacific Telephone
1970	Sun Advertising	R. L. Polk & Co.
	Trade Imprint	R. L. Polk & Co.
	D & R Press prntrs	R. L. Polk & Co.
	Advertising Building	R. L. Polk & Co.
1966	SAN JOSE PRINTING EQUIPMENT CO	R. L. Polk & Co.
	SUN ADVERTISING	R. L. Polk & Co.
	TYPOGRAPHIC ARTS	R. L. Polk & Co.
	DENTAL HYGIENE CO SUP	R. L. Polk & Co.

<u>Year</u>	<u>Uses</u>	Source
1966	D & R PRESS PRNTRS	R. L. Polk & Co.
	AD MAIL LETTER SHOP	R. L. Polk & Co.
	ADVERTISING BUILDING	R. L. Polk & Co.
1960	Vacant	R. L. Polk & Co.
1955	Internatl Business Machs Corp research & development laby	R. L. Polk & Co.
1950	Reserved Corps	R. L. Polk & Co.
	USA Organized	R. L. Polk & Co.
1945	Bean Cutler Div Food Machy Corp	R. L. Polk & Co.
1940	Bean John Div Food Mach Corp	R. L. Polk & Co.
1935	Bean John Mfg Co machy	R. L. Polk & Co. of California
	Farmers Service Co	R. L. Polk & Co. of California
1930	Bean John Mfg Co spraying mach	R. L. Polk & Co. of California
	Food Machinery Corporation spraying machy	R. L. Polk & Co. of California

219 JULIAN ST W

<u>Year</u>	<u>Uses</u>	<u>Source</u>
1975	Vacant	Pacific Telephone
1970	K G Tent & Canvas Repair	R. L. Polk & Co.
1966	K G TENT & CANVAS REPAIR	R. L. Polk & Co.
1960	Vacant	R. L. Polk & Co.
1955	Monroe Fire Equip Co	R. L. Polk & Co.

221 JULIAN ST W

<u>Year</u>	<u>Uses</u>	<u>Source</u>
1975	R P M Automotive Repair	Pacific Telephone
	C & M canvas products	Pacific Telephone
1970	C & M canvas products	R. L. Polk & Co.
1966	C & M CANVAS PRODUCTS	R. L. Polk & Co.
1960	C & M canvas products	R. L. Polk & Co.

223 JULIAN ST W

<u>Year</u>	<u>Uses</u>	<u>Source</u>
1922	c Vacant	R. L. Polk & Co.
	b Vacant	R. L. Polk & Co.
	Vacant	R. L. Polk & Co.
	a Vacant	R. L. Polk & Co.

225 JULIAN ST W

<u>Year</u>	<u>Uses</u>	<u>Source</u>
1960	Dean Van Lines	R. L. Polk & Co.
	Cal Central Moving & Stge CY	R. L. Polk & Co.

229 JULIAN ST W

<u>Year</u>	<u>Uses</u>	Source
1940	Ganas Florence Mrs	R. L. Polk & Co.
1935	Southwick J W	R. L. Polk & Co. of California
	Chartier A M Mrs o	R. L. Polk & Co. of California
1930	Roach E E	R. L. Polk & Co. of California
1925	Chartier Mrs A M	R. L. Polk & Co.

238 JULIAN ST W

<u>Year</u>	<u>Uses</u>	<u>Source</u>
1922	Vacant	R. L. Polk & Co.

240 JULIAN ST W

<u>Year</u>	<u>Uses</u>	<u>Source</u>
1955	Food Machy & Chem Corp export div	R. L. Polk & Co.

241 JULIAN ST W

<u>Year</u>	<u>Uses</u>	<u>Source</u>
1975	Vacant	Pacific Telephone
1950	Vacant	R. L. Polk & Co.
1945	Wood W E sht mtl wks	R. L. Polk & Co.

250 JULIAN ST W

<u>Year</u>	<u>Uses</u>	<u>Source</u>
1966	VACANT	R. L. Polk & Co.

252 JULIAN ST W

<u>Year</u>	<u>Uses</u>	<u>Source</u>
1960	Vacant	R. L. Polk & Co.
1945	Valley Exp Co	R. L. Polk & Co.
	Frasher Truck Co Pac Frt Lines	R. L. Polk & Co.

254 JULIAN ST W

<u>Year</u>	<u>Uses</u>	<u>Source</u>
1975	Vacant	Pacific Telephone
1970	Vacant	R. L. Polk & Co.
1960	Vacant	R. L. Polk & Co.

<u>Year</u>	<u>Uses</u>	<u>Source</u>
1940	Clark Bros Transptn Co	R. L. Polk & Co.
	Frasher Truck Co	R. L. Polk & Co.
	Valley Exp Co	R. L. Polk & Co.
1930	Farmers Service Co well drilling	R. L. Polk & Co. of California

255 JULIAN ST W

<u>Year</u>	<u>Uses</u>	<u>Source</u>
2000	BUILDING	Haines & Company
	ABBOTT & WOO LAW OFC	Haines & Company
	BERKI RONALD Z THE LAW OFC OF	Haines & Company
	BOLD RAY SURVEYING	Haines & Company
	C J ADVISORY	Haines & Company
	CENTER FOR SYSTEMS MANAGEMENT	Haines & Company
	CHRISTENSON G ATTY	Haines & Company
	D K B HOMES LLC	Haines & Company
	DKD	Haines & Company
	TEIFELD & CO	Haines & Company
	SMITH DENNIS W ATTY	Haines & Company
	UHLAN GRAHAM & EAGLE	Haines & Company
	US WEB CORPORATION	Haines & Company
	ZEMETRA M B ATTY	Haines & Company
	TEIFELD & CO INS SERV	Haines & Company
	LOGAN ROBERT J LAW OFCS ATTY	Haines & Company
	LIU MARY CPA	Haines & Company
	L&D CONSTRUCTION	Haines & Company
	INFONETICS RESEARCH INST INC	Haines & Company
	DAVIDSON CHAS W CO	Haines & Company
1996	INFONETICS RESEARCH ITUINSTITUTEI NC	Pacific Bell
	SMITH DENNIS WM	Pacific Bell
	ZEMETRA MICHAE L B	Pacific Bell
	200 L & D CONSTRUCTION	Pacific Bell
	200 DKB HOMES LLC	Pacific Bell
	200 BOLD RAY SURVEYING CO	Pacific Bell
	200 DAVIDSON CHAS We O	Pacific Bell
	401 DIGITAL DARKROOMPC TRAINING CENTER	Pacific Bell
	401 TEIFELD & COMPANYINSURANCE SERVICE INC	Pacific Bell

<u>Year</u>	<u>Uses</u>	<u>Source</u>
1996	501 ABBOTT & WOO LAW OFFICES	Pacific Bell
	501 CHRISTENSOW 0 SCOTT	Pacific Bell
	504 LIU MARY CPA	Pacific Bell
	507 C J ADVISORY	Pacific Bell
	601 JUHLAN GRAHAM & EAGLE	Pacific Bell

259 JULIAN ST W

<u>Year</u>	<u>Uses</u>	<u>Source</u>
1970	Food Machinery & Chemical Corp Stge	R. L. Polk & Co.
1966	FOOD MACHINERY & CHEMICAL CORP STGE	R. L. Polk & Co.
1960	Food Machy & Chem Corp stge	R. L. Polk & Co.
1955	Food Machy & Chem Corp rec frt depot	R. L. Polk & Co.
1950	Vacant	R. L. Polk & Co.

4160 JULIAN ST W

<u>Year</u>	<u>Uses</u>	<u>Source</u>
1970	Lopez Mary Mrs	R. L. Polk & Co.

93 JULIAN ST W

<u>Year</u>	<u>Uses</u>	<u>Source</u>
1975	Weir Robt H lwyr	Pacific Telephone
	Mc Mahon Patk lwyr	Pacific Telephone
	Malnick & Henner lwyrs	Pacific Telephone
1970	Schalk Robt P lwyr	R. L. Polk & Co.
	Weir Robt H lwyr	R. L. Polk & Co.
1960	Vacant	R. L. Polk & Co.
1955	Lees Signal Serv gas sta	R. L. Polk & Co.
1950	Oliver Frank gas sta	R. L. Polk & Co.
1945	Rodriguez B L gas sta	R. L. Polk & Co.
1935	Signal Oil & Gas Co gas sta	R. L. Polk & Co. of California
1930	Bennett R B	R. L. Polk & Co. of California
1925	Benjamin W H	R. L. Polk & Co.
1922	Neill Robt	R. L. Polk & Co.
	Bush Jos	R. L. Polk & Co.
	Van Dalsem J G	R. L. Polk & Co.
	Redfield A L	R. L. Polk & Co.

99 JULIAN ST W

<u>Year</u>	<u>Uses</u>	<u>Source</u>
<u>rear</u>	<u>uses</u>	<u>Source</u>

2000 DREISBACH Matt Haines & Company

MARKET ST N

288 MARKET ST N

<u>Year</u>	<u>Uses</u>	<u>Source</u>
1966	VACANT	R. L. Polk & Co.
1960	Bi Rite Auto SIs used cars	R. L. Polk & Co.
1955	Croft Rental Co trailers	R. L. Polk & Co.
1950	Vacant	R. L. Polk & Co.
1945	Gear H B used cars	R. L. Polk & Co.

292 MARKET ST N

<u>Year</u>	<u>Uses</u>	<u>Source</u>
<u>r cur</u>	<u>0303</u>	<u>oource</u>

2000 NO CURRENT LISTING Haines & Company

294 MARKET ST N

<u>Year</u>	<u>Uses</u>	<u>Source</u>
1930	Serrano Alphonso	R. L. Polk & Co. of California
1925	Fabretti Jos	R. L. Polk & Co.
1922	Fabretti Jos	R. L. Polk & Co.

295 MARKET ST N

<u>Year</u>	<u>Uses</u>	Source
2000	NO CURRENT LISTING	Haines & Company
1975	Vacant	Pacific Telephone
1970	Brouses Service Station	R. L. Polk & Co.
1966	BROUSES SERVICE STATION	R. L. Polk & Co.
1960	Brouses Serv Sta gas	R. L. Polk & Co.
1955	Brouses Associated Serv	R. L. Polk & Co.
1940	Rosenthal Max gas	R. L. Polk & Co.
1935	Rosenthal Max gas sta	R. L. Polk & Co. of California

298 MARKET ST N

<u>Year</u>	<u>Uses</u>	<u>Source</u>
1930	Pilia Alfonso	R. L. Polk & Co. of California
1925	Mason W M	R. L. Polk & Co.
1922	Mason Wm	R. L. Polk & Co.

299 MARKET ST N

<u>Year</u>	<u>Uses</u>	<u>Source</u>
1950	Brouse G C gas sta	R. L. Polk & Co.
1945	Brouse G C gas sta	R. L. Polk & Co.

303 MARKET ST N

<u>Year</u>	<u>Uses</u>	<u>Source</u>
1960	Munday & Collins motion picture rental	R. L. Polk & Co.

305 MARKET ST N

<u>Year</u>	<u>Uses</u>	<u>Source</u>
1960	Manila Barber Shop	R. L. Polk & Co.
1955	Manila Barber Shop	R. L. Polk & Co.

307 MARKET ST N

<u>Year</u>	<u>Uses</u>	<u>Source</u>
1960	Vacant	R. L. Polk & Co.
1955	Le Roys Robt Upholstering	R. L. Polk & Co.

311 MARKET ST N

<u>Year</u>	<u>Uses</u>	<u>Source</u>
1955	Franks Printing Co	R. L. Polk & Co.

315 MARKET ST N

<u>Year</u>	<u>Uses</u>	<u>Source</u>
1925	Mc Quaid P S	R. L. Polk & Co.
1922	Orel Chas	R. L. Polk & Co.

317 MARKET ST N

<u>Year</u>	<u>Uses</u>	<u>Source</u>
1925	Porter J J	R. L. Polk & Co.
1922	Wilhelm A M	R. L. Polk & Co.

319 MARKET ST N

<u>Year</u>	<u>Uses</u>	<u>Source</u>
1925	Vacant	R. L. Polk & Co.
1922	Cahill Eugene	R. L. Polk & Co.

321 MARKET ST N

<u>Year</u>	<u>Uses</u>	<u>Source</u>
1960	Letcher Hotel lodgings	R. L. Polk & Co.
	Cole Maude D Mrs	R. L. Polk & Co.

<u>Year</u>	<u>Uses</u>	<u>Source</u>
1955	Letcher Hotel	R. L. Polk & Co.
	Adams John O mgr	R. L. Polk & Co.
1950	Miller H R	R. L. Polk & Co.
	Letcher Hotel	R. L. Polk & Co.
1945	Letcher Hotel	R. L. Polk & Co.
	Barlet Wm	R. L. Polk & Co.
	Brundage F D	R. L. Polk & Co.
1940	Letcher Hotel	R. L. Polk & Co.
	Balleweg Enid Mrs drsmkr	R. L. Polk & Co.
	Wilkin C J	R. L. Polk & Co.
1935	Letcher Hotel	R. L. Polk & Co. of California
	Wilkin C J o	R. L. Polk & Co. of California
1930	Letcher Hotel	R. L. Polk & Co. of California
	Mc Quaid W W o	R. L. Polk & Co. of California
1925	Letcher The	R. L. Polk & Co.
	Mc Quaid W W	R. L. Polk & Co.
1922	Letcher The	R. L. Polk & Co.
	Mc Quaid W W	R. L. Polk & Co.

329 MARKET ST N

<u>Year</u>	<u>Uses</u>	<u>Source</u>
1960	329 57 Goodwill Industries whse	R. L. Polk & Co.
1945	Vacant	R. L. Polk & Co.
1940	S J Cash & Carry Whol Gro	R. L. Polk & Co.
1935	Western States Gro Co	R. L. Polk & Co. of California
1930	Walsh Col Co whol gro	R. L. Polk & Co. of California

357 MARKET ST N

<u>Year</u>	<u>Uses</u>	<u>Source</u>
1960	Vacant	R. L. Polk & Co.
	329 57 Goodwill Industries whse	R. L. Polk & Co.
1955	Cazares Abato food products	R. L. Polk & Co.
1950	Mignano Chas barber	R. L. Polk & Co.
1945	Mignano Chas barber	R. L. Polk & Co.
1940	Progress Barber Shop	R. L. Polk & Co.
1935	Salvato Gioacchino barber	R. L. Polk & Co. of California
1930	Zanizow E W	R. L. Polk & Co. of California
	Gioacchi Salvato barber	R. L. Polk & Co. of California

359 MARKET ST N

<u>Year</u>	<u>Uses</u>	<u>Source</u>
1940	Vacant	R. L. Polk & Co.
1935	Vacant	R. L. Polk & Co. of California

363 MARKET ST N

<u>Year</u>	<u>Uses</u>	<u>Source</u>
1935	Hotel San Jose	R. L. Polk & Co. of California
	Gandolfo Giacomo	R. L. Polk & Co. of California
1930	Gandolfo Giacomo	R. L. Polk & Co. of California
	Hotel San Jose	R. L. Polk & Co. of California

365 MARKET ST N

<u>Year</u>	<u>Uses</u>	Source
1930	Vacant	R. L. Polk & Co. of California

367 MARKET ST N

<u>Year</u>	<u>Uses</u>	<u>Source</u>
1960	Vacant	R. L. Polk & Co.
1955	San Jose Coffee Shop	R. L. Polk & Co.
1945	Vacant	R. L. Polk & Co.

369 MARKET ST N

<u>Year</u>	<u>Uses</u>	<u>Source</u>
2000	LIN Tolomas	Haines & Company
	NO SANJSECTYPKS PLAZA DE CHAVEZ	Haines & Company
1960	Stubbs Eunice Mrs	R. L. Polk & Co.
	Hotel San Jose lodgings	R. L. Polk & Co.
1955	Hotel San Jose	R. L. Polk & Co.
1950	Hotel San Jose	R. L. Polk & Co.
	Oliver Frank liquors	R. L. Polk & Co.
1945	Hotel San Jose	R. L. Polk & Co.
	Lynch M J	R. L. Polk & Co.
	Mc Govern T J	R. L. Polk & Co.
1940	Hotel San Jose	R. L. Polk & Co.
1935	n end Southern Pacific depot	R. L. Polk & Co. of California
	Gandolfo Giacomo restr	R. L. Polk & Co. of California
1930	Gandolfo Giacomo restr	R. L. Polk & Co. of California
1925	Boitano Jos	R. L. Polk & Co.
	Eureka Hotel	R. L. Polk & Co.

371 MARKET ST N

<u>Year</u> <u>Uses</u> <u>Source</u>

1922 Eureka Hotel R. L. Polk & Co.

375 MARKET ST N

<u>Year</u> <u>Uses</u> <u>Source</u>

1960 Club San Jose cocktails
 R. L. Polk & Co.
 1955 Club San Jose cocktails
 R. L. Polk & Co.

N MARKET

357 N MARKET

YearUsesSource1957A B C Bookkeeping ServiceR. L. Polk Co.A B C BOOKKEEPING SERVICEPacific TelephoneMc Ilroy Alvin RR. L. Polk Co.

375 N MARKET

<u>Year</u> <u>Uses</u> <u>Source</u>

1957 CLUB SAN JOSE Pacific Telephone

N MARKET ST

311 N MARKET ST

<u>Year</u> <u>Uses</u> <u>Source</u>

1980 San Jose Pacific Telephone

U S Army Reserve Area Organizational Pacific Telephone

Maintenance

321 N MARKET ST

<u>Year</u> <u>Uses</u> <u>Source</u>

1957 LETCHER HOTEL Pacific Telephone
Letcher Hotel R. L. Polk Co.

369 N MARKET ST

<u>Year</u> <u>Uses</u> <u>Source</u>

1957 San Jose Hotel R. L. Polk Co.

SAN JOSE HOSPITAL Pacific Telephone

N SAN PEDRO

229 N SAN PEDRO

<u>Year</u>	<u>Uses</u>	<u>Source</u>
1963	Martinez Phyllis F	Pacific Telephone
	Gonzales L E	Pacific Telephone
	Martinez Edw H	Pacific Telephone

230 N SAN PEDRO

<u>Year</u>	<u>Uses</u>	<u>Source</u>
1963	Nordic Letter Shop	Pacific Telephone
	Santa CLara County Pharmacists Guild	Pacific Telephone
	Pharmacists Guild of Santa Clara County	Pacific Telephone
1957	Santa Clara County Dental Society	R. L. Polk Co.
	Nordic Letter Shop	R. L. Polk Co.

231 N SAN PEDRO

<u>Year</u>	<u>Uses</u>	<u>Source</u>
1963	Supnet Virginia	Pacific Telephone
	Supnet Casimiro	Pacific Telephone
1957	Pratt C E r	R. L. Polk Co.

249 N SAN PEDRO

<u>Year</u>	<u>Uses</u>	<u>Source</u>
1957	Howard Theo	R. L. Polk Co.

287 N SAN PEDRO

<u>Year</u>	<u>Uses</u>	<u>Source</u>
1963	Bonn Candy Co	Pacific Telephone
1957	Bonn Candy Co	R. L. Polk Co.

320 N SAN PEDRO

<u>Year</u>	<u>Uses</u>	<u>Source</u>
1957	Si Na Manuel	R. L. Polk Co.

328 N SAN PEDRO

<u>Year</u>	<u>Uses</u>	<u>Source</u>
1963	Briseno Yolanda	Pacific Telephone

345 N SAN PEDRO

<u>Year</u>	<u>Uses</u>	<u>Source</u>
1963	Parcel Post Annex	Pacific Telephone

<u>Year</u> <u>Uses</u>	<u>Source</u>
-------------------------	---------------

1963 U S Government Pacific Telephone
 1957 Slake Moffitt & Towne R. L. Polk Co.
 Blake Marion R. L. Polk Co.

355 N SAN PEDRO

<u>Year</u>	<u>Uses</u>	<u>Source</u>
1963	CAL NEON SIGN CO	Pacific Telephone
1957	Cal Neon Sign Co	R. L. Polk Co.

N SAN PEDRO ST

230 N SAN PEDRO ST

<u>Year</u>	<u>Uses</u>	<u>Source</u>
1957	NORDIC LETTER SHOP	Pacific Telephone

231 N SAN PEDRO ST

<u> Year</u>	<u>Uses</u>	<u>Source</u>
1957	PRATT C E R	Pacific Telephone

287 N SAN PEDRO ST

<u>Year</u>	<u>Uses</u>	<u>Source</u>
1975	SAVARIN CANDY COMPANY	Pacific Telephone
1957	BONN CANDY CO	Pacific Telephone

320 N SAN PEDRO ST

<u>Year</u>	<u>Uses</u>	<u>Source</u>
1957	SILVA MANUEL	Pacific Telephone

345 N SAN PEDRO ST

<u>Year</u>	<u>Uses</u>	<u>Source</u>
1991	Structural Hardware & Supply	PACIFIC BELL WHITE PAGES
	STRUCTURAL HARDWARE & SUPPLY	PACIFIC BELL WHITE PAGES
1980	Conway Import Co Inc	Pacific Telephone
1975	CONWAY IMPORT CO INC	Pacific Telephone
1957	BLAKE MOFFITT & TOWNE	Pacific Telephone

351 N SAN PEDRO ST

<u>Year</u>	<u>Uses</u>	<u>Source</u>
1980	Mc Enery Citizens For	Pacific Telephone

353 N SAN PEDRO ST

<u>Year</u>	<u>Uses</u>	<u>Source</u>
1985	STRUCTURAL HARDWARE &SUPPLY	Pacific Bell
1957	GEOFFROY R H CO	Pacific Telephone

355 N SAN PEDRO ST

<u>Year</u>	<u>Uses</u>	<u>Source</u>
2006	ALLAMERTOW	Haines Company, Inc.
	SERVICE	Haines Company, Inc.
1957	CAL-LAY SCALE MODELS	Pacific Telephone

361 N SAN PEDRO ST

<u>Year</u>	<u>Uses</u>	<u>Source</u>
2013	MEKTRA INC	Cole Information Services
1991	National Safe Depository	PACIFIC BELL WHITE PAGES
	NATIONAL SAFE DEPOSITORY	PACIFIC BELL WHITE PAGES
1986	SAN JOSE POTATO & ONION DISTRIBUTORS	Pacific Bell
1985	SAN JOSE POTATO & ONION DISTRIBUTORS	Pacific Bell
1980	DISTRIBUTORS	Pacific Telephone
	SAN JOSE POTATO & ONION 2	Pacific Telephone
	Leon Ray San Jose Potato & Onion Distributors I	Pacific Telephone
1975	SAN JOSE POST-RECORD NEWSPR	Pacific Telephone

OLD W JULIAN ST

101 OLD W JULIAN ST

<u>Year</u>	<u>Uses</u>	<u>Source</u>
1991	HEDMAN P E	PACIFIC BELL WHITE PAGES

SAN PEDRO ST N

229 SAN PEDRO ST N

<u>Year</u>	<u>Uses</u>	<u>Source</u>
1975	Ojeda Wm	Pacific Telephone
1970	Garcia Jose	R. L. Polk & Co.
1966	VACANT	R. L. Polk & Co.
	1/2 VACANT	R. L. Polk & Co.
1960	1/2 Hugy Chas W sht mtl	R. L. Polk & Co.
	Label Richd L	R. L. Polk & Co.

<u>Year</u>	<u>Uses</u>	<u>Source</u>
1955	1/2 Hunt Anna M Mrs	R. L. Polk & Co.
	Sears Herman	R. L. Polk & Co.
1950	Paler J K	R. L. Polk & Co.
	1/2 Tucker E Louise	R. L. Polk & Co.
1945	Gripenstraw L A F	R. L. Polk & Co.
	1/2 Cook E C	R. L. Polk & Co.
1940	Gripenstraw L A F	R. L. Polk & Co.
	1/2 Mac Lean A A	R. L. Polk & Co.
1935	Hansen Wm o	R. L. Polk & Co. of California
	1/2 Donahue W R	R. L. Polk & Co. of California
1930	Hansen Wm	R. L. Polk & Co. of California
	1/2 Johnson W B	R. L. Polk & Co. of California
1925	Hansen Wm	R. L. Polk & Co.
	1/2 Ashcratt L C	R. L. Polk & Co.
1922	Hansen Wm	R. L. Polk & Co.

230 SAN PEDRO ST N

<u>Year</u>	<u>Uses</u>	<u>Source</u>
1970	Vacant	R. L. Polk & Co.
1966	WAHLBEPG NESTOR V CY	R. L. Polk & Co.
	NORDIC LETTER SHOP	R. L. Polk & Co.
1960	Wahlberg Nestor V	R. L. Polk & Co.
	S C County Dental Soc	R. L. Polk & Co.
	Nordic Letter Shop	R. L. Polk & Co.
1955	Wahlberg Nestor V	R. L. Polk & Co.
	Nordic Letter Shop	R. L. Polk & Co.
1950	Cherry Prank	R. L. Polk & Co.
1945	Cherry Melvin	R. L. Polk & Co.
1940	Cherry Melvin	R. L. Polk & Co.
1935	Geoffroy Geo	R. L. Polk & Co. of California
	Geoffroy Barbara Mrs o	R. L. Polk & Co. of California
	Geoffroy J T	R. L. Polk & Co. of California
1930	Geoffroy Barbara Mrs o	R. L. Polk & Co. of California
1925	Geoffroy Mrs Barbara	R. L. Polk & Co.
1922	Geoffroy Wm	R. L. Polk & Co.

231 SAN PEDRO ST N

<u>Year</u>	<u>Uses</u>	<u>Source</u>
2000	NO CURRENT LISTING	Haines & Company

<u>Year</u>	<u>Uses</u>	Source
1975	Serrano Ramon	Pacific Telephone
1970	Serrano Ramon	R. L. Polk & Co.
1966	NO RETURN	R. L. Polk & Co.
1960	Vacant	R. L. Polk & Co.
1955	Pratt Chas E	R. L. Polk & Co.
1950	Pratt C E	R. L. Polk & Co.
1945	Pratt C E	R. L. Polk & Co.
1940	Sinnott L M	R. L. Polk & Co.
1935	Wendt Alice Mrs o	R. L. Polk & Co. of California
1930	Wendt Alice Mrs o	R. L. Polk & Co. of California
1925	Wendt A F	R. L. Polk & Co.
1922	Wendt A F	R. L. Polk & Co.

240 SAN PEDRO ST N

<u>Year</u>	<u>Uses</u>	<u>Source</u>
1930	Van Wagner Lucia Mrs o	R. L. Polk & Co. of California
1925	Van Wregner Nelson	R. L. Polk & Co.
1922	Van Wagner Nelson	R. L. Polk & Co.

249 SAN PEDRO ST N

<u>Year</u>	<u>Uses</u>	<u>Source</u>
1970	Davis Walter J	R. L. Polk & Co.
1966	MOISA JAMES	R. L. Polk & Co.
1960	Howard Theo	R. L. Polk & Co.
1955	King Frank W auto plshr	R. L. Polk & Co.
1950	Eggebraaten L E	R. L. Polk & Co.
1945	Eggebraaten L E	R. L. Polk & Co.
1940	Stabo Michl	R. L. Polk & Co.
1935	Stabo Michl o	R. L. Polk & Co. of California
1930	Stabo Michl o	R. L. Polk & Co. of California
1925	Stabo Michl	R. L. Polk & Co.
1922	Stabo Michael	R. L. Polk & Co.

253 SAN PEDRO ST N

<u>Year</u>	<u>Uses</u>	<u>Source</u>
1950	Vacant	R. L. Polk & Co.

266 SAN PEDRO ST N

<u>Year</u>	<u>Uses</u>	<u>Source</u>
2000	NO CURRENT LISTING	Haines & Company

274 SAN PEDRO ST N

<u>Year</u>	<u>Uses</u>	<u>Source</u>
-------------	-------------	---------------

1966 VACANT R. L. Polk & Co.

275 SAN PEDRO ST N

<u>Year</u>	<u>Uses</u>	<u>Source</u>
1960	James Transfer & Stge Co yds	R. L. Polk & Co.

277 SAN PEDRO ST N

<u>Year</u>	<u>Uses</u>	<u>Source</u>
1935	Vacant	R. L. Polk & Co. of California
1930	Vacant	R. L. Polk & Co. of California
1925	Nelson H E	R. L. Polk & Co.
	Escobar H G	R. L. Polk & Co.
1922	Vacant	R. L. Polk & Co.

279 SAN PEDRO ST N

<u>Year</u>	<u>Uses</u>	<u>Source</u>
1940	Disabled Am Veterans Salvage Whs	R. L. Polk & Co.
1935	Griffoul H W mach	R. L. Polk & Co. of California
1925	Maxwell C E	R. L. Polk & Co.
1922	Washburn Lucy M	R. L. Polk & Co.
	Trowbridge Mrs E J	R. L. Polk & Co.

280 SAN PEDRO ST N

<u>Year</u>	<u>Uses</u>	<u>Source</u>
1996	POSTER PRESS	Pacific Bell
1970	Santa Clara County Library Sch Div	R. L. Polk & Co.
1966	SANTA CLARA COUNTY LIBRARY SCH DIV	R. L. Polk & Co.

287 SAN PEDRO ST N

<u>Year</u>	<u>Uses</u>	<u>Source</u>
1970	Vacant	R. L. Polk & Co.
1966	BONN CANDY CO MFRS	R. L. Polk & Co.
1960	287 89 Bonn Candy Co mfrs	R. L. Polk & Co.
1955	287 89 Bonn Candy Co mfrs	R. L. Polk & Co.

289 SAN PEDRO ST N

<u>Year</u>	<u>Uses</u>	<u>Source</u>
1975	Vacant	Pacific Telephone
1960	287 89 Bonn Candy Co mfrs	R. L. Polk & Co.

<u>Year</u>	<u>Uses</u>	<u>Source</u>
1955	287 89 Bonn Candy Co mfrs	R. L. Polk & Co.
1950	Stern Werner confy mfr	R. L. Polk & Co.
1945	Stern Werner confy mfr	R. L. Polk & Co.
1940	Bonn C C confy mfr	R. L. Polk & Co.
1935	Bonn C C mfg confr	R. L. Polk & Co. of California
1930	Bonn C C whol conf	R. L. Polk & Co. of California

298 SAN PEDRO ST N

<u>Year</u>	<u>Uses</u>	<u>Source</u>
1925	Darling Richd	R. L. Polk & Co.
1922	Evcevich Paul	R. L. Polk & Co.

299 SAN PEDRO ST N

<u>Year</u>	<u>Uses</u>	<u>Source</u>
1945	Estensen A F gas sta	R. L. Polk & Co.
1940	Estensen Motor Service	R. L. Polk & Co.
1935	Bosshardt H C gas sta	R. L. Polk & Co. of California

320 SAN PEDRO ST N

<u>Year</u>	<u>Uses</u>	<u>Source</u>
2000	BRANDENBURGS	Haines & Company
1975	Ojeda Jose	Pacific Telephone
1970	Ojeda Jose	R. L. Polk & Co.
1966	CUVAIS PEDRO	R. L. Polk & Co.
1960	Silva Manuel CY	R. L. Polk & Co.
1955	Silva Manuel	R. L. Polk & Co.
1950	Leal J A Mrs	R. L. Polk & Co.
1945	Bettencourt Anthony	R. L. Polk & Co.
1940	Nardi M J	R. L. Polk & Co.
1935	Vacant	R. L. Polk & Co. of California
1930	Whito Edw	R. L. Polk & Co. of California
1925	Peterson Andrew	R. L. Polk & Co.
1922	Arata L D	R. L. Polk & Co.

323 SAN PEDRO ST N

<u>Year</u>	<u>Uses</u>	<u>Source</u>
1935	Bell C A	R. L. Polk & Co. of California
1930	Bell C A	R. L. Polk & Co. of California
1925	Howard O E	R. L. Polk & Co.
1922	Nash R P	R. L. Polk & Co.

328 SAN PEDRO ST N

<u>Year</u>	<u>Uses</u>	<u>Source</u>
2000	BRANDENBURGS	Haines & Company
1975	Beruman Manuel	Pacific Telephone
1970	Beruman Manuel	R. L. Polk & Co.
1966	RAMIREZ PAUL	R. L. Polk & Co.
1960	Donicio Cordoza B	R. L. Polk & Co.
	Donicio Cordoza B	R. L. Polk & Co.
1955	Garcia David F	R. L. Polk & Co.
1950	De Soto J W Mrs	R. L. Polk & Co.
1945	Bettencourt Anthony	R. L. Polk & Co.
1940	De Soto J W	R. L. Polk & Co.
1935	De Soto J W o	R. L. Polk & Co. of California
1930	De Soto Jos o	R. L. Polk & Co. of California
1925	North D A	R. L. Polk & Co.
1922	North D A	R. L. Polk & Co.

340 SAN PEDRO ST N

<u>Year</u>	<u>Uses</u>	<u>Source</u>
1975	City Dept Bicycle Stge	Pacific Telephone
1970	City Police Dept Bicycle Stge	R. L. Polk & Co.
1966	VACANT	R. L. Polk & Co.
1960	Goodwill Indsutries whse	R. L. Polk & Co.
1955	Bank of America whse	R. L. Polk & Co.
1950	Bank of America sup whse	R. L. Polk & Co.
1945	Vacant	R. L. Polk & Co.
1940	Mutual Gro Co whol	R. L. Polk & Co.

345 SAN PEDRO ST N

<u>Year</u>	<u>Uses</u>	<u>Source</u>
2000	BRANDENBURGS STN	Haines & Company
1975	Conway Import Co Whse	Pacific Telephone
1970	Conway Import Co	R. L. Polk & Co.
1966	VACANT	R. L. Polk & Co.
1960	Vacant	R. L. Polk & Co.
1955	Blake Moffitt & Towne paper dirs	R. L. Polk & Co.
1950	Blake Moffitt & Towne paper	R. L. Polk & Co.
1945	Blake Moffitt & Towne paper dlrs	R. L. Polk & Co.
1940	Blake Moffitt & Town Whol paper	R. L. Polk & Co.
1935	Blake Moffitt & Towne paper dlrs	R. L. Polk & Co. of California

<u>Year</u>	<u>Uses</u>	<u>Source</u>
1930	Blake Moffitt & Towne whol paper	R. L. Polk & Co. of California

351 SAN PEDRO ST N

<u>Year</u>	<u>Uses</u>	<u>Source</u>
1970	Wash Wax automatic car wash	R. L. Polk & Co.
1966	WASH WAX AUTOMATIC CAR WASH	R. L. Polk & Co.

353 SAN PEDRO ST N

<u>Year</u>	<u>Uses</u>	<u>Source</u>
2000	BRANDENBURGS	Haines & Company
1975	Conway Import Co Bus Ofc	Pacific Telephone
1960	Goeffroy R H Co trucking	R. L. Polk & Co.
1955	Geoffroy R H Co	R. L. Polk & Co.
1950	Geoffroy Bros brewers agts	R. L. Polk & Co.
1945	Geoffroy Bros brewers agts	R. L. Polk & Co.
1940	Geoffroy Bros brewers agts	R. L. Polk & Co.
1935	Garden City Brewing Co	R. L. Polk & Co. of California

355 SAN PEDRO ST N

<u>Year</u>	<u>Uses</u>	<u>Source</u>
2000	ALL AMERICAN	Haines & Company
1996	STRUCTURAL HARDWARE & SUPPLY	Pacific Bell
1970	Mail Delivery Service Inc	R. L. Polk & Co.
1966	VACANT	R. L. Polk & Co.
1960	James Van Lines whse	R. L. Polk & Co.
	Cal Neon Sign Co	R. L. Polk & Co.
1955	Cal Neon Sign Co	R. L. Polk & Co.
	Basset James Van Lines whse	R. L. Polk & Co.
1950	Cal Neon Sign Co	R. L. Polk & Co.

356 SAN PEDRO ST N

<u>Year</u>	<u>Uses</u>	<u>Source</u>
1945	Cupples Mary Mrs	R. L. Polk & Co.
1940	Cupples S R	R. L. Polk & Co.
1935	Cupples S R	R. L. Polk & Co. of California
1930	Cupples S H	R. L. Polk & Co. of California
	Cupples R A	R. L. Polk & Co. of California
1925	Cupples S H	R. L. Polk & Co.
1922	Vacant	R. L. Polk & Co.

358 SAN PEDRO ST N

<u>Year</u>	<u>Uses</u>	<u>Source</u>
1945	Panelli Domenico	R. L. Polk & Co.
1940	Panelli Dominico	R. L. Polk & Co.
1935	Simmoni Vincent	R. L. Polk & Co. of California
1930	Lucchesi Jos	R. L. Polk & Co. of California
1925	Lucchesi Giuseppi	R. L. Polk & Co.

361 SAN PEDRO ST N

<u>Year</u>	<u>Uses</u>	<u>Source</u>
2000	CAPITOL RECYCLING	Haines & Company
1996	CAPITOL RECYCLING CENTER	Pacific Bell
1975	San Jose Potato & Onion Distributors	Pacific Telephone
	SP CO TRACKS CROSS	Pacific Telephone

ST JAMES ST W

180 ST JAMES ST W

<u>Year</u>	<u>Uses</u>	<u>Source</u>
2000	NO CURRENT LISTING	Haines & Company
1975	Cuffaro Philip A ins	Pacific Telephone
	Smith & Mc Kay Printing Co	Pacific Telephone
1970	c Cuffaro Philip A ins	R. L. Polk & Co.
	b Columbia Pump & Engineering	R. L. Polk & Co.
	Smith & Me Kay Printing Co	R. L. Polk & Co.
1966	C CUFFARO PHILIP A INS	R. L. Polk & Co.
	B COLUMBIA PUMP & ENGINEERING	R. L. Polk & Co.
	A HOWARD & CO PRNTRS	R. L. Polk & Co.
	SMITH & MC KAY PRINTIN CO	R. L. Polk & Co.
1960	Smith & Mc Kay Prntg Co	R. L. Polk & Co.
	a Adhesive Printing tape prntg	R. L. Polk & Co.
	b Rebellos Towing Serv br	R. L. Polk & Co.
	c Cuffaro Philip A ins	R. L. Polk & Co.
1955	Del Georgio Agostino	R. L. Polk & Co.
	Louis Bakery	R. L. Polk & Co.
1950	Petrlno Louis baker	R. L. Polk & Co.
1945	Petrino Louis baker	R. L. Polk & Co.
1940	Petrino Louis baker	R. L. Polk & Co.
1935	Petrino Louis bakery o	R. L. Polk & Co. of California
1930	Louis Bakery	R. L. Polk & Co. of California

R. L. Polk & Co.

R. L. Polk & Co.

R. L. Polk & Co.

R. L. Polk & Co. of California

R. L. Polk & Co. of California

<u>Year</u>	<u>Uses</u>	<u>Source</u>	
1930	Petrino Louis o	R. L. Polk & Co. of California	
183 ST JAMES ST W			
<u>Year</u>	<u>Uses</u>	<u>Source</u>	
1970	Vacant	R. L. Polk & Co.	
1966	HOSKINS MARGUERITE MRS	R. L. Polk & Co.	
1960	Pellier Frances C Mrs	R. L. Polk & Co.	
1955	Pellier Frances C Mrs	R. L. Polk & Co.	
1950	Pellier F C Mrs	R. L. Polk & Co.	
1945	Pellier F C Mrs	R. L. Polk & Co.	
1940	Pellier Frances Mrs	R. L. Polk & Co.	
1935	Pellier E P L o	R. L. Polk & Co. of California	
1925	Pellier E J L	R. L. Polk & Co.	
1922	Pellier L A	R. L. Polk & Co.	
184 ST J	184 ST JAMES ST W		
<u>Year</u>	<u>Uses</u>	<u>Source</u>	
1955	Dalton Anthony C	R. L. Polk & Co.	
1950	Dalton A C	R. L. Polk & Co.	
1945	Dalton A C	R. L. Polk & Co.	
1940	Dalton A C	R. L. Polk & Co.	
1935	Santone John	R. L. Polk & Co. of California	
1930	Donati Filomena Mrs	R. L. Polk & Co. of California	
1925	Grosso Jasper	R. L. Polk & Co.	
1922	Bricarello F I	R. L. Polk & Co.	
193 ST J	AMES ST W		
<u>Year</u>	<u>Uses</u>	<u>Source</u>	
1930	Pellier L A o	R. L. Polk & Co. of California	
195 ST J	AMES ST W		
<u>Year</u>	<u>Uses</u>	<u>Source</u>	
1966	VACANT	R. L. Polk & Co.	
1960	Brophy Josephine	R. L. Polk & Co.	
1955	Brophy Josephine	R. L. Polk & Co.	

1950

1945

1940

1935

1930

Brophy Josephine Mrs

Grattapaglia Rose Mrs o

Grattapaglia Rosie Mrs o

Vacant

Murphy Barney

<u>Year</u>	<u>Uses</u>	<u>Source</u>
1925	Murphy Martin	R. L. Polk & Co.
	Grattapaglia Mrs Rosa	R. L. Polk & Co.
	Dell Acqua Ernest	R. L. Polk & Co.
1922	Murphy Martin	R. L. Polk & Co.
	Grattapaglia Mrs Rosa	R. L. Polk & Co.

196 ST JAMES ST W

<u>Year</u>	<u>Uses</u>	<u>Source</u>
2000	NO CURRENT LISTING	Haines & Company
1975	Gabbani Charles Gallery art gallery	Pacific Telephone
	Gabbani Charles	Pacific Telephone
1970	Delaplaine Annie Mrs	R. L. Polk & Co.
1966	DELAPLAINE REUEL B	R. L. Polk & Co.
1960	Delaplaine Reuel B	R. L. Polk & Co.
1955	Pasetta Anna Mrs	R. L. Polk & Co.
1950	Pasetta Ann Mrs	R. L. Polk & Co.
1945	Pasetta Ann Mrs	R. L. Polk & Co.
1940	Pasetta Ann Mrs	R. L. Polk & Co.
1935	Pasetta Ann Mrs	R. L. Polk & Co. of California
1930	Pasetta M J o	R. L. Polk & Co. of California
1925	Passetta M J	R. L. Polk & Co.
1922	Passetta M J	R. L. Polk & Co.

201 ST JAMES ST W

<u> year</u>	<u>Uses</u>	Source
1935	Vacant	R. L. Polk & Co. of California

203 ST JAMES ST W

<u>Year</u>	<u>Uses</u>	<u>Source</u>
1970	Apartments	R. L. Polk & Co.
	Drace Steph M	R. L. Polk & Co.
	Vacant	R. L. Polk & Co.
	Igenbergs Edw	R. L. Polk & Co.
	Dias Mary Mrs	R. L. Polk & Co.
1966	APARTMENTS	R. L. Polk & Co.
	DIAS MARY MRS	R. L. Polk & Co.
	DRACOPOULOS STEPH M	R. L. Polk & Co.
	IGENBERGS EDW	R. L. Polk & Co.
	WREN EVERETT C	R. L. Polk & Co.

<u>Year</u>	<u>Uses</u>	<u>Source</u>
1960	Duffy Forrest	R. L. Polk & Co.
	Street continued	R. L. Polk & Co.
	Lgenbergs Edw	R. L. Polk & Co.
	Diaz Cecilia M Mrs	R. L. Polk & Co.
	Vacant	R. L. Polk & Co.
	Apartments	R. L. Polk & Co.
1955	Trovato Leo	R. L. Polk & Co.
	Greiner Lucy Mrs	R. L. Polk & Co.
	Wright Sally Mrs	R. L. Polk & Co.
	Apartments	R. L. Polk & Co.
	Barredo Jos J	R. L. Polk & Co.
1950	Cobel E J	R. L. Polk & Co.
	Brown Geraldine Mrs	R. L. Polk & Co.
	Wright Margt	R. L. Polk & Co.
	Shadwick M P	R. L. Polk & Co.
	Careaga J T	R. L. Polk & Co.
1945	Franklin G J	R. L. Polk & Co.
1940	Addico Frank	R. L. Polk & Co.
	Cognato F P	R. L. Polk & Co.
	Petersen A M Mrs	R. L. Polk & Co.
	Wright Margt	R. L. Polk & Co.
	Yarimie Arth	R. L. Polk & Co.
1935	Eddy C L	R. L. Polk & Co. of California
	Kennedy R K	R. L. Polk & Co. of California
	Pasich Tony	R. L. Polk & Co. of California
	Pometta Candido o	R. L. Polk & Co. of California
1930	Vacant	R. L. Polk & Co. of California
1925	Mohal Chas	R. L. Polk & Co.
	Sellers H E	R. L. Polk & Co.
1922	Fate Lena	R. L. Polk & Co.

204 ST JAMES ST W

<u>Year</u>	<u>Uses</u>	<u>Source</u>
1970	Romayor Juan	R. L. Polk & Co.
1966	ROMAYOR JUAN	R. L. Polk & Co.
1960	Savullo Russell E	R. L. Polk & Co.
1955	Poss Carlos B	R. L. Polk & Co.
1950	Morris J J	R. L. Polk & Co.
1945	Morris Jas	R. L. Polk & Co.

<u>Year</u>	<u>Uses</u>	<u>Source</u>
1940	Morris Jas	R. L. Polk & Co.
1935	Morris Jas	R. L. Polk & Co. of California
1930	Dalto A C	R. L. Polk & Co. of California
1925	Noonan J V	R. L. Polk & Co.
1922	Noonan J V	R. L. Polk & Co.

206 ST JAMES ST W

<u>Year</u>	<u>Uses</u>	<u>Source</u>
1975	Bermudez Gabriel	Pacific Telephone
1970	Danahy D	R. L. Polk & Co.
1966	NO RETURN	R. L. Polk & Co.
1960	Diehl Roy O	R. L. Polk & Co.
1955	Little Leslie	R. L. Polk & Co.
1950	ZBrady A	R. L. Polk & Co.

207 ST JAMES ST W

<u>Year</u>	<u>Uses</u>	Source
1970	Ellingson John T	R. L. Polk & Co.
	Charlie John	R. L. Polk & Co.
1966	MARTINEZ JOSE	R. L. Polk & Co.
	CHARLIE JOHN	R. L. Polk & Co.
1960	Fensterer Molly Mrs	R. L. Polk & Co.
	Sauliere Ernest A	R. L. Polk & Co.
1955	Sauliere Ernest A	R. L. Polk & Co.
	Peak Herbert L	R. L. Polk & Co.
1950	Sauliere F R	R. L. Polk & Co.
	Sauliere E A	R. L. Polk & Co.
	Hackett W D	R. L. Polk & Co.
1945	Kraft Matthew	R. L. Polk & Co.
	Sauliere E A	R. L. Polk & Co.
1940	Harris R H	R. L. Polk & Co.
	DArcy A G	R. L. Polk & Co.
	Sauliere E A	R. L. Polk & Co.
1935	Sauliere Ernest	R. L. Polk & Co. of California
	Mise M S	R. L. Polk & Co. of California
	Bauer Jos	R. L. Polk & Co. of California
1930	Sauliere Ernest	R. L. Polk & Co. of California
1925	Sauliere E A	R. L. Polk & Co.
	Mougin Justin	R. L. Polk & Co.

<u>Year</u>	<u>Uses</u>	<u>Source</u>
1922	Mougin Frank	R. L. Polk & Co.

208 ST JAMES ST W

<u>Year</u>	<u>Uses</u>	<u>Source</u>
1975	Vacant	Pacific Telephone
1970	Vazquez Arturo	R. L. Polk & Co.
1966	VAZQUEZ ARTURO	R. L. Polk & Co.
1960	Chaney Wm	R. L. Polk & Co.
1955	Diehl Roy O	R. L. Polk & Co.
1950	Little L G	R. L. Polk & Co.
1945	Hogan F W	R. L. Polk & Co.
1940	Hogan F W	R. L. Polk & Co.
1935	Hogan F W o	R. L. Polk & Co. of California
1930	Hogan F W o	R. L. Polk & Co. of California
1925	Hogan F W	R. L. Polk & Co.
1922	Hogan F W	R. L. Polk & Co.

210 ST JAMES ST W

<u>Year</u>	<u>Uses</u>	<u>Source</u>
1975	Saidivar E	Pacific Telephone
1970	Cosimano Marion	R. L. Polk & Co.
1966	VACANT	R. L. Polk & Co.
1960	Bloomquist Doris M Mrs	R. L. Polk & Co.
1955	Vacant	R. L. Polk & Co.
1950	Haney G T	R. L. Polk & Co.
1945	Mitchell C W	R. L. Polk & Co.

211 ST JAMES ST W

<u>Year</u>	<u>Uses</u>	<u>Source</u>
1975	Apartments	Pacific Telephone
1970	Apartments	R. L. Polk & Co.
	Hinojas Rachael	R. L. Polk & Co.
	Craig Charles G	R. L. Polk & Co.
	Ochoa Ray	R. L. Polk & Co.
	Neely Robt J	R. L. Polk & Co.
1966	APARTMENTS	R. L. Polk & Co.
	MORGAN STANLEY	R. L. Polk & Co.
	COUSINS BERTHA	R. L. Polk & Co.
	OCHORA RAY	R. L. Polk & Co.

<u>Year</u>	<u>Uses</u>	<u>Source</u>
1966	FEGUEROA SANTOS	R. L. Polk & Co.
1960	Apartments	R. L. Polk & Co.
	Rosso Lena Mrs	R. L. Polk & Co.
	Coffland Octavia Mrs	R. L. Polk & Co.
	Fitch Wesley R	R. L. Polk & Co.
	Burchett Laurence	R. L. Polk & Co.
	Street continued	R. L. Polk & Co.
1955	Fitch Wesley R	R. L. Polk & Co.
	White A B	R. L. Polk & Co.
	Apartments	R. L. Polk & Co.
	Rosso Lena Mrs	R. L. Polk & Co.
	Dieckhoff Loren J	R. L. Polk & Co.
1950	Fitch W R	R. L. Polk & Co.
	Mac Donald J R	R. L. Polk & Co.
	Rosso Lena Mrs	R. L. Polk & Co.
	Shipplich O E	R. L. Polk & Co.
1945	Fitch W R	R. L. Polk & Co.
	Fitch W R	R. L. Polk & Co.
	OReilly M C Mrs	R. L. Polk & Co.
	Rossi Lena	R. L. Polk & Co.
	Sarina John	R. L. Polk & Co.
1940	Cockram T C	R. L. Polk & Co.
	Fitch W R	R. L. Polk & Co.
	OReilly M C Mrs	R. L. Polk & Co.
	Petrini Eug	R. L. Polk & Co.
1935	Arone Jos	R. L. Polk & Co. of California
	Fitch W R	R. L. Polk & Co. of California
	OReilly L P o	R. L. Polk & Co. of California
	Weber Huber	R. L. Polk & Co. of California
1930	OReilly L P o	R. L. Polk & Co. of California
	Perry F W	R. L. Polk & Co. of California
1925	OReilly L P	R. L. Polk & Co.
1922	OReilly L P	R. L. Polk & Co.

212 ST JAMES ST W

<u>Year</u>	<u>Uses</u>	<u>Source</u>
1975	Steele Mary Mrs	Pacific Telephone
1970	Me Carty Kathleen Mrs	R. L. Polk & Co.
1966	KIRKLAND ARCHIE M	R. L. Polk & Co.

<u>Year</u>	<u>Uses</u>	<u>Source</u>
1960	Cage Helen G Mrs	R. L. Polk & Co.
1955	Cage Helen G Mrs	R. L. Polk & Co.
1950	Keenan Benj	R. L. Polk & Co.
1945	Fitzgerald Ralph	R. L. Polk & Co.
1935	Palenske Ada Mrs	R. L. Polk & Co. of California
1930	Vacant	R. L. Polk & Co. of California
1925	Lorentz H V	R. L. Polk & Co.
1922	Lorentz H V	R. L. Polk & Co.

214 ST JAMES ST W

<u>Year</u>	<u>Uses</u>	<u>Source</u>
1970	Moreno Benny L	R. L. Polk & Co.
	Castro Antonio H	R. L. Polk & Co.
1966	CASTRO ANTONIO H	R. L. Polk & Co.
	MORENO BENNY L	R. L. Polk & Co.
1960	Petersen Chas J	R. L. Polk & Co.
1955	Prairie Martha G Mrs	R. L. Polk & Co.
	Goldberg Jos H	R. L. Polk & Co.
1950	Cangros M A Mrs	R. L. Polk & Co.
	Prairie M G Mrs	R. L. Polk & Co.
1945	Cangros M A Mrs	R. L. Polk & Co.
	Prairie Martha Mrs	R. L. Polk & Co.
1940	Pfau Mathilda	R. L. Polk & Co.
	Prairie Martha Mrs	R. L. Polk & Co.
1935	Pfau Mathilda	R. L. Polk & Co. of California
	Prairie Martha Mrs o	R. L. Polk & Co. of California
1930	Pfau Mathilda Mrs	R. L. Polk & Co. of California
	Prairie Martha Mrs o	R. L. Polk & Co. of California
1925	Pfau Matilda	R. L. Polk & Co.
	Prairie Arthur	R. L. Polk & Co.
1922	Vacant	R. L. Polk & Co.

215 ST JAMES ST W

<u>Year</u>	<u>Uses</u>	<u>Source</u>
1966	VACANT	R. L. Polk & Co.
1960	Apartments	R. L. Polk & Co.
	Andrahe Beatrice Mrs	R. L. Polk & Co.
	Rojas Raul G	R. L. Polk & Co.
	Banks M F	R. L. Polk & Co.

<u>Year</u>	<u>Uses</u>	<u>Source</u>
1960	Vacant	R. L. Polk & Co.
	Street continued	R. L. Polk & Co.
1955	Barber Geo	R. L. Polk & Co.
	Faso Vincent P	R. L. Polk & Co.
	Payton Kenneth	R. L. Polk & Co.
	Soito Filbert F	R. L. Polk & Co.
1950	Congdon J E	R. L. Polk & Co.
	Larson Bonnie Mrs	R. L. Polk & Co.
	Pryor R B	R. L. Polk & Co.
	Silva W J	R. L. Polk & Co.
1945	Congdon J E	R. L. Polk & Co.
	Dossey Iva Mrs	R. L. Polk & Co.
	Rush Martha Mrs	R. L. Polk & Co.
	Scrudder Bonnie	R. L. Polk & Co.
1940	Howell D L	R. L. Polk & Co.
	Milligan C E	R. L. Polk & Co.
	Scattini Leo	R. L. Polk & Co.
1935	Lipelt Al	R. L. Polk & Co. of California
1930	Berrios R E	R. L. Polk & Co. of California
	Cline R W	R. L. Polk & Co. of California
	Gould R E	R. L. Polk & Co. of California
	Market HALL OF JUSTICE	R. L. Polk & Co. of California
1925	Cline Robt	R. L. Polk & Co.
	Rossman Saml	R. L. Polk & Co.
1922	Rayner Mrs E D	R. L. Polk & Co.

216 ST JAMES ST W

<u>Year</u>	<u>Uses</u>	<u>Source</u>
1970	Commercial Bindery	R. L. Polk & Co.
1966	COMMERCIAL BINDERY	R. L. Polk & Co.
1960	Coml Bindery	R. L. Polk & Co.
1955	Coml Bindery	R. L. Polk & Co.

218 ST JAMES ST W

<u>Year</u>	<u>Uses</u>	<u>Source</u>
1975	Vacant	Pacific Telephone
1970	Vacant	R. L. Polk & Co.
1966	HERRERA ALICIA	R. L. Polk & Co.
1960	Stellrecht Elsie Mrs	R. L. Polk & Co.

<u>Year</u>	<u>Uses</u>	<u>Source</u>
1955	Hioki Shigeo	R. L. Polk & Co.

220 ST JAMES ST W

<u>Year</u>	<u>Uses</u>	<u>Source</u>
1975	Delara Pedro	Pacific Telephone
1970	Lopez Jose R	R. L. Polk & Co.
1966	VACANT	R. L. Polk & Co.
1960	Salvano Ray L	R. L. Polk & Co.
1955	James John J	R. L. Polk & Co.
1950	Vacant	R. L. Polk & Co.
1945	Bruno Lauro	R. L. Polk & Co.
	Leonetti Mary	R. L. Polk & Co.
1940	Henson W L	R. L. Polk & Co.
	Lorentz Sophia Mrs	R. L. Polk & Co.
1935	Lorentz Sophia Mrs o	R. L. Polk & Co. of California
	Henson W L	R. L. Polk & Co. of California
1930	Conti Saml	R. L. Polk & Co. of California
	Lorentz Sophia Mrs o	R. L. Polk & Co. of California
1925	Clint J F	R. L. Polk & Co.
	Lorentz Mrs Sophie	R. L. Polk & Co.
1922	Lorentz Mrs Sophie	R. L. Polk & Co.

221 ST JAMES ST W

<u>Year</u>	<u>Uses</u>	<u>Source</u>
1975	Slavich Marcia Mrs	Pacific Telephone
1970	Slavich Marcia Mrs	R. L. Polk & Co.
1966	SLAVICH MARCIA MRS	R. L. Polk & Co.
1960	Slavich Marcia Mrs	R. L. Polk & Co.
1955	Slavich Marcia Mrs	R. L. Polk & Co.
1950	Slavich J V	R. L. Polk & Co.
1945	Slavich J V	R. L. Polk & Co.
1940	Slavich J V	R. L. Polk & Co.
1935	Slavich J V o	R. L. Polk & Co. of California
1930	Slavich J V o	R. L. Polk & Co. of California
1925	Slavich Mrs Marica	R. L. Polk & Co.
1922	Slavich L V	R. L. Polk & Co.

224 ST JAMES ST W

<u>Year</u>	<u>Uses</u>	<u>Source</u>
1966	MONTINEZ CELINA MRS	R. L. Polk & Co.
	1/2 GARCIA OSCAR	R. L. Polk & Co.
1960	Garcia Christine Mrs	R. L. Polk & Co.
	Martinez Vicki Mrs	R. L. Polk & Co.
	1/2 Marquez Alfred	R. L. Polk & Co.
1955	Vacant	R. L. Polk & Co.
	1/2 Salinas Josephine Mrs	R. L. Polk & Co.
1950	Bedoya Rita Mrs	R. L. Polk & Co.
	Riaza C P	R. L. Polk & Co.
	Salinas Patk	R. L. Polk & Co.
	1/2 Cleary Robt	R. L. Polk & Co.
1945	Lynchard C T	R. L. Polk & Co.
	1/2 Deringer Chalen	R. L. Polk & Co.
1940	Cecil J E	R. L. Polk & Co.
	1/2 OGara Dominic	R. L. Polk & Co.
1935	Dalton Anton	R. L. Polk & Co. of California
	Monroe Mera E	R. L. Polk & Co. of California
	Vacant	R. L. Polk & Co. of California
1930	Russell W P	R. L. Polk & Co. of California
	Canon Chas	R. L. Polk & Co. of California
	Minters Martha Mrs	R. L. Polk & Co. of California
1925	Mc Cormick O A	R. L. Polk & Co.
	Russell W P	R. L. Polk & Co.
	Chessman Albt rear	R. L. Polk & Co.
1922	Russell W P	R. L. Polk & Co.
	Masterson Guy rear	R. L. Polk & Co.

225 ST JAMES ST W

<u>Year</u>	<u>Uses</u>	<u>Source</u>
1970	Carattini Theo	R. L. Polk & Co.
1966	ROGERS WM G	R. L. Polk & Co.
1960	Lepesh Nicholas N	R. L. Polk & Co.
1955	Lepesh Nicholas N	R. L. Polk & Co.
1950	Lepesh N N	R. L. Polk & Co.
1945	Lepesh N N	R. L. Polk & Co.
1940	Lepesh N A	R. L. Polk & Co.
1935	Lepesh N A o	R. L. Polk & Co. of California
1930	Lepesh N N	R. L. Polk & Co. of California

<u>Year</u>	<u>Uses</u>	<u>Source</u>
1925	Lepesh N N	R. L. Polk & Co.
1922	Anticevich A G	R. L. Polk & Co.

228 ST JAMES ST W

	Mana Mana	Cauras
<u>Year</u>	<u>Uses</u>	<u>Source</u>
1975	Apartments	Pacific Telephone
	Ramirez Joseph G	Pacific Telephone
	a Vacant	Pacific Telephone
	Lopez Raul	Pacific Telephone
	Vacant	Pacific Telephone
	Vacant	Pacific Telephone
	Vacant	Pacific Telephone
	Morguecho Jesus	Pacific Telephone
1970	Apartments	R. L. Polk & Co.
	Ramirez Joseph G	R. L. Polk & Co.
	Clay Theresa Mrs	R. L. Polk & Co.
	Cesena Richd	R. L. Polk & Co.
	Quiroz Evelyn	R. L. Polk & Co.
	Krestas Richd	R. L. Polk & Co.
	Teruel Everardo	R. L. Polk & Co.
1966	APARTMENTS	R. L. Polk & Co.
	RIOS BINITA E	R. L. Polk & Co.
	RICHCREEK SANDY	R. L. Polk & Co.
	ALLEN TERRY	R. L. Polk & Co.
	PENSA CAROLINA MRS	R. L. Polk & Co.
	WEST W BOYD	R. L. Polk & Co.
	VACANT	R. L. Polk & Co.
1960	Apartments	R. L. Polk & Co.
	Grogan James	R. L. Polk & Co.
	Connors Harry E	R. L. Polk & Co.
	Grogan Melvin	R. L. Polk & Co.
	Peniche Julio	R. L. Polk & Co.
	Middleton Anne T Mrs	R. L. Polk & Co.
	Murray Manuel	R. L. Polk & Co.
	Street continued	R. L. Polk & Co.
1955	Apartments	R. L. Polk & Co.
	Blaylock Irvin W	R. L. Polk & Co.
	Montgomery Leonard C	R. L. Polk & Co.
	Schoeninger Wm C	R. L. Polk & Co.

<u>Year</u>	<u>Uses</u>	<u>Source</u>
1955	Lonera Helen Mrs	R. L. Polk & Co.
	Spear Stanley	R. L. Polk & Co.
	Brawley Herman	R. L. Polk & Co.
1950	Rasmuson D A	R. L. Polk & Co.
	West W B	R. L. Polk & Co.
1945	Sparks W T	R. L. Polk & Co.
	West W B	R. L. Polk & Co.
1940	Herinx John	R. L. Polk & Co.
	Sjoberg S S	R. L. Polk & Co.
	Van Fossen E L	R. L. Polk & Co.
1935	Jones V G	R. L. Polk & Co. of California
	Arribas Frank o	R. L. Polk & Co. of California
	Galbraith R W	R. L. Polk & Co. of California
1930	Arribas Frank	R. L. Polk & Co. of California
	Bradley D M	R. L. Polk & Co. of California
1925	Fitch W R	R. L. Polk & Co.
	Mc Quaid Arthur	R. L. Polk & Co.
	Noll C C	R. L. Polk & Co.
	Slack C L	R. L. Polk & Co.
1922	Pascoe Thos	R. L. Polk & Co.
	Mc Quail Arthur	R. L. Polk & Co.

229 ST JAMES ST W

<u>Year</u>	<u>Uses</u>	<u>Source</u>
1970	Rea Roxanne	R. L. Polk & Co.
	Sartoris Charles	R. L. Polk & Co.
1966	SARTORIS CHARLES	R. L. Polk & Co.
	VERNON JACK	R. L. Polk & Co.
	REAR TALLERDIA JOE	R. L. Polk & Co.
1960	Glisch Esther Mrs ACY	R. L. Polk & Co.
	Rea Rose	R. L. Polk & Co.
1955	Glisch Vernon	R. L. Polk & Co.
	Rea Rose Mrs	R. L. Polk & Co.
1950	Bonacorsi Mary Mrs	R. L. Polk & Co.
	Harrison Amelia Mrs	R. L. Polk & Co.
1945	Harrison Amelia	R. L. Polk & Co.
	Bonacorsi Antonio	R. L. Polk & Co.
1940	Harrison Amelia Mrs	R. L. Polk & Co.
1935	Buero Romilda	R. L. Polk & Co. of California

<u>Year</u>	<u>Uses</u>	<u>Source</u>
1930	Buero Adeline Mrs o	R. L. Polk & Co. of California
1925	Vacant	R. L. Polk & Co.
1922	Buero Mrs Adelaide	R. L. Polk & Co.

230 ST JAMES ST W

<u>Year</u>	<u>Uses</u>	<u>Source</u>
1970	Francesconi Nazarena Mrs	R. L. Polk & Co.
1966	FRANCESCONI DANTE J	R. L. Polk & Co.
1960	Francesconi Dante J	R. L. Polk & Co.
1955	Francesconi Dante J	R. L. Polk & Co.
1950	Francesconi D G	R. L. Polk & Co.
1945	Francesconi D G	R. L. Polk & Co.
1940	Francesconi Dante	R. L. Polk & Co.
1935	Francesconi Dante o	R. L. Polk & Co. of California
1930	Francesconi Donti o	R. L. Polk & Co. of California
1925	Vacant	R. L. Polk & Co.
1922	Spinetti N L	R. L. Polk & Co.
	Lorentz E C	R. L. Polk & Co.

231 ST JAMES ST W

<u>Year</u>	<u>Uses</u>	<u>Source</u>
1970	Renye Dora Mrs	R. L. Polk & Co.
1966	1/2 ALLUE JUAQUIN	R. L. Polk & Co.
	BELLI EUCLIDE	R. L. Polk & Co.
1960	1/2 Baker O Everett	R. L. Polk & Co.
	Belli Euclid	R. L. Polk & Co.
1955	Giampaoli Albert V	R. L. Polk & Co.
	1/2 Giampaoli Luigi	R. L. Polk & Co.
	Belli Euclid	R. L. Polk & Co.
	Belli Ail L	R. L. Polk & Co.
1950	Belli Euclid	R. L. Polk & Co.
	1/2 Giampaoli Luigi	R. L. Polk & Co.
1945	1/2 Meloni Louis	R. L. Polk & Co.
	Belli Euclid	R. L. Polk & Co.
	Belli A L	R. L. Polk & Co.
1940	1/2 Meloni Louis	R. L. Polk & Co.
	Belli Euclid	R. L. Polk & Co.
1935	1/2 Meloni Louis o	R. L. Polk & Co. of California
	Belli Edw o	R. L. Polk & Co. of California

<u>Year</u>	<u>Uses</u>	<u>Source</u>
1930	1/2 Meloni Louis o	R. L. Polk & Co. of California
	Belli Edw o	R. L. Polk & Co. of California
1925	Francesconi Dante	R. L. Polk & Co.
	Belli Edw	R. L. Polk & Co.
1922	1/2 Semas Mrs Agnes	R. L. Polk & Co.
	Belli Edw	R. L. Polk & Co.

232 ST JAMES ST W

<u>Year</u>	<u>Uses</u>	Source
1970	Montes Shelba J	R. L. Polk & Co.
1966	PIEROTTI MARIA MRS	R. L. Polk & Co.
1960	Pierotti Maria Mrs	R. L. Polk & Co.
1955	Pierotti Isidoro	R. L. Polk & Co.
1950	Pierotti Isidoro	R. L. Polk & Co.
1945	Pierotti Isidoro	R. L. Polk & Co.
1940	Pierotti Maria Mrs	R. L. Polk & Co.
1935	Pierotti I F	R. L. Polk & Co. of California
1930	Pierotti I	R. L. Polk & Co. of California
1925	Pierotti I F	R. L. Polk & Co.
1922	Pierotti Isidore	R. L. Polk & Co.

233 ST JAMES ST W

<u>Year</u>	<u>Uses</u>	<u>Source</u>
1970	Ibarra Jose S	R. L. Polk & Co.
1966	STEFANINI MARIO P	R. L. Polk & Co.
1960	Stefanini Mario P	R. L. Polk & Co.
1955	Francesconi Angela M Mrs	R. L. Polk & Co.
1950	Prancesconi Angelina	R. L. Polk & Co.
1945	Gaiotto Louis	R. L. Polk & Co.
1940	Gaiotto Louis	R. L. Polk & Co.
1935	Gaiotto Louis	R. L. Polk & Co. of California
1930	Gaiotto John o	R. L. Polk & Co. of California
1925	Gaiotto John	R. L. Polk & Co.
1922	Gaiotto John	R. L. Polk & Co.

234 ST JAMES ST W

<u>Year</u>	<u>Uses</u>	<u>Source</u>
1970	Balbiani Aldo	R. L. Polk & Co.
1966	BALBIANI ALDO	R. L. Polk & Co.

<u>Year</u>	<u>Uses</u>	<u>Source</u>
1960	Balbani Aldo A acct	R. L. Polk & Co.
1955	Balbiani Aldo	R. L. Polk & Co.
	Ghidoni Dario A	R. L. Polk & Co.
1950	Eaton L B Mrs	R. L. Polk & Co.
	Spinetti J N	R. L. Polk & Co.
1945	Eaton Ernest	R. L. Polk & Co.
	Spinetti J N	R. L. Polk & Co.
1940	Spinetti Eliz Mrs	R. L. Polk & Co.
	Spinetti J N	R. L. Polk & Co.
1935	Spinetti J N	R. L. Polk & Co. of California
	Spinetti N L o	R. L. Polk & Co. of California
1930	Spinetti J N o	R. L. Polk & Co. of California
	Spinetti N L	R. L. Polk & Co. of California
1925	Spinetti N L	R. L. Polk & Co.
1922	Musso John	R. L. Polk & Co.
	Schweitzer J A	R. L. Polk & Co.

235 ST JAMES ST W

<u>Year</u>	<u>Uses</u>	<u>Source</u>
1970	Chavez Alberto G	R. L. Polk & Co.
1966	CHAVEZ ALBERTO	R. L. Polk & Co.
1960	Popovich Nicholas T	R. L. Polk & Co.
1955	Popovich Nick T	R. L. Polk & Co.
1950	Popovich Nicholas	R. L. Polk & Co.
1945	Popovich Nicholas	R. L. Polk & Co.
1940	Popovich Nick	R. L. Polk & Co.
1935	Popovich Nick o	R. L. Polk & Co. of California
1930	Popovich Nich o	R. L. Polk & Co. of California
1925	Popovich Nikola	R. L. Polk & Co.
1922	Popovich Nikola	R. L. Polk & Co.

249 ST JAMES ST W

<u>Year</u>	<u>Uses</u>	<u>Source</u>
1970	Le Vesque Louis J	R. L. Polk & Co.
1966	VACANT	R. L. Polk & Co.
1960	Wescoatt Geo O	R. L. Polk & Co.
1955	Wescoatt Geo	R. L. Polk & Co.
1950	Wescoatt G O	R. L. Polk & Co.
1945	Wescoatt G O	R. L. Polk & Co.

<u>Year</u>	<u>Uses</u>	<u>Source</u>
1940	Greco Salvatore	R. L. Polk & Co.
1935	Greco Salvator o	R. L. Polk & Co. of California
1930	Greco Salvatore o	R. L. Polk & Co. of California
1925	Greco Salvadore	R. L. Polk & Co.
	Lena Leno	R. L. Polk & Co.
1922	Greco Salvadore	R. L. Polk & Co.

271 ST JAMES ST W

<u>Year</u>	<u>Uses</u>	Source
1970	Vasquez Francis	R. L. Polk & Co.
1966	VASQUEZ FRANCES MRS	R. L. Polk & Co.
1960	Santiago Vincent	R. L. Polk & Co.
	Vasquez Frances N Mrs	R. L. Polk & Co.
1955	Chavez All A	R. L. Polk & Co.
	Vasqucz Frances N Mrs	R. L. Polk & Co.
1950	Garza Eusabio	R. L. Polk & Co.
1945	Diefenbacher M A Mrs	R. L. Polk & Co.
1940	Diefenbacher M A Mrs	R. L. Polk & Co.
1935	Diefenbacher A H	R. L. Polk & Co. of California
1930	Diefenbacher Alfd o	R. L. Polk & Co. of California
1925	Diefenbacher A H	R. L. Polk & Co.
1922	Diefenbacher A H	R. L. Polk & Co.

273 ST JAMES ST W

<u>Year</u>	<u>Uses</u>	<u>Source</u>
1970	Martinez Celine Mrs	R. L. Polk & Co.
1966	WALKER MAYME MRS	R. L. Polk & Co.
1960	Cannon Gus	R. L. Polk & Co.
1955	Cannon Gus	R. L. Polk & Co.
1950	Le Fevre L J	R. L. Polk & Co.
1945	Sellmer P S Mrs	R. L. Polk & Co.
1940	Baehr Fred	R. L. Polk & Co.
1935	Ballas Peter	R. L. Polk & Co. of California
1930	Leonetti Jos o	R. L. Polk & Co. of California
1925	Leonetti Jos	R. L. Polk & Co.
1922	Leonetti Jos	R. L. Polk & Co.

274 ST JAMES ST W

<u>Year</u>	<u>Uses</u>	<u>Source</u>
1970	Vacant	R. L. Polk & Co.
1966	AGUILAR RAUL	R. L. Polk & Co.
1960	Aguilar Raul	R. L. Polk & Co.
1955	Evans Oma B Mrs	R. L. Polk & Co.
1950	Evans Roy	R. L. Polk & Co.
	Cotton L N	R. L. Polk & Co.
1945	Bruchou Raymond	R. L. Polk & Co.
1940	Vacant	R. L. Polk & Co.
1935	Humberg Henry carpet clnr	R. L. Polk & Co. of California
1930	Humburg Henry carpet clnr	R. L. Polk & Co. of California

275 ST JAMES ST W

<u>Year</u>	<u>Uses</u>	<u>Source</u>
1970	Martin Minnie D Mrs	R. L. Polk & Co.
1966	CALVELLO ELLEN	R. L. Polk & Co.
1960	Martin Minnie D Mrs	R. L. Polk & Co.
1955	Martin Minnie D Mrs	R. L. Polk & Co.
1950	Calvello Theresa Mrs	R. L. Polk & Co.
1945	Calvello Theresa Mrs	R. L. Polk & Co.
1940	Castignani Marino	R. L. Polk & Co.
1935	Panighetti Alphonso	R. L. Polk & Co. of California
1930	Keller Claude	R. L. Polk & Co. of California
	Keller Fred	R. L. Polk & Co. of California
1925	Rodgers Theo	R. L. Polk & Co.
1922	Vacant	R. L. Polk & Co.

277 ST JAMES ST W

<u>Year</u>	<u>Uses</u>	<u>Source</u>
1970	Stark Walter R	R. L. Polk & Co.
1966	STARK WALTER R	R. L. Polk & Co.
1960	Hutchison Claude F	R. L. Polk & Co.
1955	Hutchinson Claude F	R. L. Polk & Co.
1950	DAnna B J	R. L. Polk & Co.
1945	DAnna J P	R. L. Polk & Co.
1940	Matusko G C	R. L. Polk & Co.
1935	Duggan J J o	R. L. Polk & Co. of California
1930	Duggan J J	R. L. Polk & Co. of California

279 ST JAMES ST W

<u>Year</u>	<u>Uses</u>	<u>Source</u>
1970	Mendez Mariano M	R. L. Polk & Co.
1966	MENDEZ MARIANO M	R. L. Polk & Co.
1960	Mendez Mariano M	R. L. Polk & Co.
1955	Mendez Mariano M	R. L. Polk & Co.
1950	Mendez Mariano	R. L. Polk & Co.
1945	Mendez Petronila Mrs	R. L. Polk & Co.
1940	Caselli Anthony	R. L. Polk & Co.
1935	Matusko John o	R. L. Polk & Co. of California
1930	Matusko John o	R. L. Polk & Co. of California
1925	Matusko John	R. L. Polk & Co.
1922	Matsko John	R. L. Polk & Co.

293 ST JAMES ST W

<u>Year</u>	<u>Uses</u>	Source
1970	No Return	R. L. Polk & Co.
1966	FLORES VIRGINIA MRS	R. L. Polk & Co.
1960	Bothelio John R	R. L. Polk & Co.
1955	Bothello John R	R. L. Polk & Co.
1950	Martinez Mary Mrs	R. L. Polk & Co.
1945	Martinez Louis	R. L. Polk & Co.
1940	Visca Anna Mrs	R. L. Polk & Co.
1935	Visca Anna Mrs	R. L. Polk & Co. of California
1930	Ruano J	R. L. Polk & Co. of California
1925	Kreiss J W	R. L. Polk & Co.

296 ST JAMES ST W

<u>Year</u>	<u>Uses</u>	<u>Source</u>
1975	Peerless Stages Garage Inc auto repr	Pacific Telephone
1970	Peerless Stages Garage	R. L. Polk & Co.
1966	GIGLIOTTI JOHN A	R. L. Polk & Co.
	PEERLESS STAGES GARAGE	R. L. Polk & Co.
1960	Peerless Stages Inc garage	R. L. Polk & Co.
1955	Peerless Stages Inc garage	R. L. Polk & Co.
1950	Peerless Stages Inc garage	R. L. Polk & Co.
1945	Peerless Stages Inc garage	R. L. Polk & Co.
1940	Peerless Stages Inc garage	R. L. Polk & Co.
1935	Peerless Stages Garage	R. L. Polk & Co. of California

307 ST JAMES ST W

<u>Year</u>	<u>Uses</u>	<u>Source</u>
1970	Rodriguez Pablo Jr	R. L. Polk & Co.
1966	GONZALES BEATRICE G MRS	R. L. Polk & Co.
1960	Gonzales Beatrice G Mrs	R. L. Polk & Co.
1955	Gonzalez Beatrice G Mrs	R. L. Polk & Co.
1950	Girolami Caesar	R. L. Polk & Co.
1945	Girolami Caesar	R. L. Polk & Co.
1940	Girolami Caesar	R. L. Polk & Co.
1935	Esaia Erma Mrs o	R. L. Polk & Co. of California
1930	Esala Antonio o	R. L. Polk & Co. of California
1925	Esaia Antonio	R. L. Polk & Co.
1922	Esaia Antonio	R. L. Polk & Co.

313 ST JAMES ST W

<u>Year</u>	<u>Uses</u>	<u>Source</u>
1970	Vacant	R. L. Polk & Co.
1966	VALDEY JULIA MRS	R. L. Polk & Co.
1960	Cabral Albert H	R. L. Polk & Co.
1955	Cabral Albert H	R. L. Polk & Co.
1950	Di Benedetto Jos	R. L. Polk & Co.
1945	Di Benedetto Jos	R. L. Polk & Co.
1940	Ferrari Louise Mrs	R. L. Polk & Co.
1935	Ferrari Louise Mrs o	R. L. Polk & Co. of California
1930	Ferrari Michl o	R. L. Polk & Co. of California
1925	Ferrari Michl	R. L. Polk & Co.
1922	Ferrario Michael	R. L. Polk & Co.

315 ST JAMES ST W

<u>Year</u>	<u>Uses</u>	<u>Source</u>
1922	Kelly Frank	R. L. Polk & Co.

325 ST JAMES ST W

<u>Year</u>	<u>Uses</u>	<u>Source</u>
1966	KING HERBERT	R. L. Polk & Co.
1960	Ramirez Manuel	R. L. Polk & Co.
1955	Martinez J	R. L. Polk & Co.
1950	Ramirez P S	R. L. Polk & Co.
1945	Ramirez Porfirio	R. L. Polk & Co.
1940	Tagliaferro Antone	R. L. Polk & Co.

<u>Year</u>	<u>Uses</u>	<u>Source</u>
1935	Tagliaferro Antone o	R. L. Polk & Co. of California
1930	Tagliaferro Antone	R. L. Polk & Co. of California
1925	Moretti Alfd	R. L. Polk & Co.

338 ST JAMES ST W

<u>Year</u>	<u>Uses</u>	<u>Source</u>
1975	Smith Norma C	Pacific Telephone
1970	Cano Lena Mrs	R. L. Polk & Co.
1966	A CANO LENA MRS	R. L. Polk & Co.
1960	a Cano Lena Mrs	R. L. Polk & Co.
	b Irving Tom	R. L. Polk & Co.
1955	Conley Eckie I	R. L. Polk & Co.
	Gonzalcs Donna Mrs	R. L. Polk & Co.
1950	Cano L D Mrs	R. L. Polk & Co.
1945	Cano L D Mrs	R. L. Polk & Co.
1940	Cano Manuel	R. L. Polk & Co.
	Cano Rowe	R. L. Polk & Co.
1935	Cano Manuel	R. L. Polk & Co. of California
	Smith Richd	R. L. Polk & Co. of California
1930	Cane Manuel o	R. L. Polk & Co. of California
1925	Cano Manuel	R. L. Polk & Co.
1922	Bryan Frank	R. L. Polk & Co.

352 ST JAMES ST W

<u>Year</u>	<u>Uses</u>	Source
1975	Rodriguez Roque	Pacific Telephone
1970	Ardanuy Manuel C	R. L. Polk & Co.
1966	ARDANUY MANUEL C	R. L. Polk & Co.
1960	Ardanuy Manuel C	R. L. Polk & Co.
1955	Ardanuy Manuel C	R. L. Polk & Co.
1950	Ardanuy C M	R. L. Polk & Co.
1945	Saenz Manuel	R. L. Polk & Co.
1940	Laden Paul	R. L. Polk & Co.
1935	De Bona S L o	R. L. Polk & Co. of California
1930	Debona Saml o	R. L. Polk & Co. of California
1925	Parra Eugene	R. L. Polk & Co.
1922	Fremont R C	R. L. Polk & Co.

365 ST JAMES ST W

<u>Year</u>	<u>Uses</u>	<u>Source</u>
1970	Garcia Emile E	R. L. Polk & Co.
1966	GARCIA EMILE E	R. L. Polk & Co.
1960	Garcia Emile E	R. L. Polk & Co.
1955	Garcia Emile E	R. L. Polk & Co.
1950	Franzino A L	R. L. Polk & Co.
	Visca Ines Mrs	R. L. Polk & Co.
1945	Visca Carlo	R. L. Polk & Co.
1940	Visca Carlo	R. L. Polk & Co.
1935	Visca Carlo o	R. L. Polk & Co. of California
1930	Visca Carlo o	R. L. Polk & Co. of California
1925	Visco Carlo	R. L. Polk & Co.
1922	Lane R A	R. L. Polk & Co.

366 ST JAMES ST W

<u>Year</u>	<u>Uses</u>	<u>Source</u>
1975	Pacheco Edw	Pacific Telephone
1970	Pacheco Edw	R. L. Polk & Co.
1966	PORRO LUCILLE E	R. L. Polk & Co.
1960	Porro Lucille E	R. L. Polk & Co.
1955	Porro Dominica Mrs	R. L. Polk & Co.
	Porro Lucille E	R. L. Polk & Co.
1950	Porro Dominica Mrs	R. L. Polk & Co.
1945	Porro Dominica Mrs	R. L. Polk & Co.
1940	Porro Frank	R. L. Polk & Co.
1935	Porro Frank o	R. L. Polk & Co. of California
1930	Porro Frank o	R. L. Polk & Co. of California
1925	Porro Frank	R. L. Polk & Co.
1922	Poro Frank	R. L. Polk & Co.

375 ST JAMES ST W

<u>Year</u>	<u>Uses</u>	<u>Source</u>
1970	Howard Ella Mrs	R. L. Polk & Co.
1966	BUCKNER LOIS	R. L. Polk & Co.
1960	Bryant Odell B	R. L. Polk & Co.
1955	Bryant Odell B	R. L. Polk & Co.
1950	Bryant Odell	R. L. Polk & Co.
1945	Melendez Donato	R. L. Polk & Co.
1940	Isaia Frank	R. L. Polk & Co.

<u>Year</u>	<u>Uses</u>	Source
1935	Esaia Fred	R. L. Polk & Co. of California
1930	Esala Fredk o	R. L. Polk & Co. of California
1925	Esaia Fret	R. L. Polk & Co.
1922	Enos R W	R. L. Polk & Co.

TERRAINE

330 TERRAINE

<u>Year</u>	<u>Uses</u>	<u>Source</u>
1980	Murphy James L Industrial lube & Steel Co	Pacific Telephone

380 TERRAINE

<u>Year</u>	<u>Uses</u>	<u>Source</u>
1985	ETONOLINE EXPRESS	Pacific Bell

TERRAINE ST

201 TERRAINE ST

<u>Year</u>	<u>Uses</u>	<u>Source</u>
1985	L & D CONSTRUCTION CO	Pacific Bell

221 TERRAINE ST

<u>Year</u>	<u>Uses</u>	<u>Source</u>
1970	Schafino Cruz	R. L. Polk & Co.
1966	BROWN LENA MRS	R. L. Polk & Co.
1963	Brown E L Bud	Pacific Telephone
1960	Brown Eug L	R. L. Polk & Co.
1957	Brown E L Bud	R. L. Polk Co.
	BROWN E L BUD	Pacific Telephone
1955	Brown Eug L	R. L. Polk & Co.
1950	Brown E L	R. L. Polk & Co.
1945	Brown E L	R. L. Polk & Co.
1940	Brown E L	R. L. Polk & Co.
1935	Brown E L	R. L. Polk & Co. of California
1930	Brown E L	R. L. Polk & Co. of California
1925	Brown E L	R. L. Polk & Co.
1922	Brown E L	R. L. Polk & Co.

223 TERRAINE ST

<u>Year</u>	<u>Uses</u>	<u>Source</u>
1970	William Eric L	R. L. Polk & Co.
1966	KNOWLES EMMA S MRS	R. L. Polk & Co.
1963	Knowles Emma F	Pacific Telephone
1960	Knowles Emma F Mrs	R. L. Polk & Co.
1957	KNOWLES EMMNA F R	Pacific Telephone
	Klnowles Emma F r	R. L. Polk Co.
	Knowle	R. L. Polk Co.
1955	Knowles Emma F Mrs	R. L. Polk & Co.
1950	Knowles E F Mrs	R. L. Polk & Co.
	Musso John	R. L. Polk & Co.
1945	Musso John	R. L. Polk & Co.
1940	Muso John	R. L. Polk & Co.
1935	Musso John o	R. L. Polk & Co. of California
1930	Musso John o	R. L. Polk & Co. of California
1925	Waterhouse F J	R. L. Polk & Co.
1922	Barsi Wgisto	R. L. Polk & Co.

225 TERRAINE ST

<u>Year</u>	<u>Uses</u>	<u>Source</u>
1970	Addiego Wm P	R. L. Polk & Co.
1966	ADDIEGO WM P	R. L. Polk & Co.
1963	Addiego Wm P	Pacific Telephone
1960	Giunta Saml	R. L. Polk & Co.
1957	GIUHTA SANI	Pacific Telephone
	Giunta:Sam I	R. L. Polk Co.
1955	Giunta Saml	R. L. Polk & Co.
1950	Addiego W P	R. L. Polk & Co.
1945	Addiego Florence	R. L. Polk & Co.
1940	Addiego Guiseppi	R. L. Polk & Co.
1935	Addiego Guiseppe	R. L. Polk & Co. of California
1930	Kelly J F	R. L. Polk & Co. of California
1925	Spang Albt	R. L. Polk & Co.
1922	Horton R D	R. L. Polk & Co.

226 TERRAINE ST

<u>Year</u>	<u>Uses</u>	<u>Source</u>
1975	Vacant	Pacific Telephone
1970	Villarreal Gloria Mrs	R. L. Polk & Co.

<u>Year</u>	<u>Uses</u>	<u>Source</u>
1966	VILLAREAL GLORIA MRS	R. L. Polk & Co.
1960	Villareal Gloria Mrs	R. L. Polk & Co.
1955	Lozinia Jose	R. L. Polk & Co.
	Villarreal Jose	R. L. Polk & Co.
1950	Raiola Louis	R. L. Polk & Co.
	Young R D	R. L. Polk & Co.
1945	Pelayo Alfonso	R. L. Polk & Co.
1940	Barnard Josephine	R. L. Polk & Co.
1935	De Smet Mary Mrs o	R. L. Polk & Co. of California
1930	De Smet May Mrs o	R. L. Polk & Co. of California
1925	De Smet Mrs Mary	R. L. Polk & Co.
1922	De Smet Mrs Mary	R. L. Polk & Co.
	Kluge T O Jr	R. L. Polk & Co.

227 TERRAINE ST

<u>Year</u>	<u>Uses</u>	<u>Source</u>
1970	Me Cormick Willie H	R. L. Polk & Co.
1966	GARCIA ROBT	R. L. Polk & Co.
1963	Garcia Robt	Pacific Telephone
1960	Garcia Robt	R. L. Polk & Co.
1955	Richardson Geo S	R. L. Polk & Co.
	Brunero Antonio	R. L. Polk & Co.
1950	Picetti Rose Mrs	R. L. Polk & Co.
1945	Picetti Rose Mrs	R. L. Polk & Co.
1940	Picetti Rose Mrs	R. L. Polk & Co.
1935	Picetti Rose Mrs o	R. L. Polk & Co. of California
1930	Picetti Dominic o	R. L. Polk & Co. of California
1925	Picetti Dominic	R. L. Polk & Co.
1922	Picetti Dominic	R. L. Polk & Co.

230 TERRAINE ST

<u>Year</u>	<u>Uses</u>	<u>Source</u>
1970	Rojas Rifael	R. L. Polk & Co.
1966	FERNANDEZ DONNA MRS	R. L. Polk & Co.
1960	De Leon Mary A	R. L. Polk & Co.
1950	Fernandez Diana Mrs	R. L. Polk & Co.
1945	Collezo Mary Mrs	R. L. Polk & Co.
1940	Taormina Leonard	R. L. Polk & Co.
1935	Hoffman F C	R. L. Polk & Co. of California

<u>Year</u>	<u>Uses</u>	<u>Source</u>
1930	Hoffman Frank	R. L. Polk & Co. of California
1925	Hoffman F G	R. L. Polk & Co.
1922	Hoffman F G	R. L. Polk & Co.

234 TERRAINE ST

<u>Year</u>	<u>Uses</u>	<u>Source</u>
1975	GARCIA PIEDAD	Pacific Telephone
	Sierras Jesse M	Pacific Telephone
1970	Sierras Jesse M	R. L. Polk & Co.
1966	GARCIA ENARMACION V	R. L. Polk & Co.
1963	Garcia Paul O	Pacific Telephone
	Garcia Lilly	Pacific Telephone
1960	Economy Upholstery	R. L. Polk & Co.
	Garcia Encarnacion V	R. L. Polk & Co.
1957	GARCIA E V	Pacific Telephone
	Garctia E V	R. L. Polk Co.
1955	DAgostino Orazio	R. L. Polk & Co.
1950	Rafferty E C Mrs	R. L. Polk & Co.
1945	Rafferty F M	R. L. Polk & Co.
1940	Rafferfty F M	R. L. Polk & Co.
1935	Rafferty F M o	R. L. Polk & Co. of California
1930	Rafferty F M o	R. L. Polk & Co. of California
1925	Rafferty Frank	R. L. Polk & Co.
1922	Fleener O	R. L. Polk & Co.

274 TERRAINE ST

<u>Year</u>	<u>Uses</u>	<u>Source</u>
1985	PHANARATH KAYSONE	Pacific Bell
1980	Garcia Printing	Pacific Telephone
	El Excentrico magzn	Pacific Telephone
1975	GARCLA S PRINTING	Pacific Telephone
	GARCIA HUMBERTO	Pacific Telephone
	Garcia Bert Jr	Pacific Telephone
	Garcia Printing	Pacific Telephone
1970	El Excentrico Magazine	R. L. Polk & Co.
1966	VACANT	R. L. Polk & Co.
1945	Hurmuses Paul	R. L. Polk & Co.
1940	Brown C O	R. L. Polk & Co.

275 TERRAINE ST

<u>Year</u>	<u>Uses</u>	<u>Source</u>
1970	Edison High School	R. L. Polk & Co.
	Longfellow Elementry School	R. L. Polk & Co.
1966	EDISON HIGH SCHOOL	R. L. Polk & Co.
	LONGFELLOW SCHOOL CY	R. L. Polk & Co.
1963	San Jose Parent Participating Nursery School	Pacific Telephone
	Longfellow	Pacific Telephone
	SAN JOSE UNIFIED SCHOOL DISTRICT contd Junior High Schools	Pacific Telephone
	Edison	Pacific Telephone
1960	Edison High Sch	R. L. Polk & Co.
	Longfellow School	R. L. Polk & Co.
1957	Longfellow School	R. L. Polk Co.
	San Jose Evening Jr College	R. L. Polk Co.
	SOCIAL HALL	Pacific Telephone
1955	Edison High Sch	R. L. Polk & Co.
	Longfellow Grammar School	R. L. Polk & Co.
1950	Edison High Sch	R. L. Polk & Co.
	Longfellow	R. L. Polk & Co.
	Grammar School	R. L. Polk & Co.
1945	Edison High Sch	R. L. Polk & Co.
	Longfellow Grammar School	R. L. Polk & Co.
1940	Edison High School	R. L. Polk & Co.
	Longfellow Grammar School	R. L. Polk & Co.
1935	Longfellow Grammar School	R. L. Polk & Co. of California
	Part Time High School	R. L. Polk & Co. of California
1930	Longfellow Grammar School	R. L. Polk & Co. of California
	Part Time High School	R. L. Polk & Co. of California

276 TERRAINE ST

<u>Year</u>	<u>Uses</u>	<u>Source</u>
2000	BRANDENBURG Lee	Haines & Company
1991	NGUYEN DUNG	PACIFIC BELL WHITE PAGES
	NGUYEN RICHARD	PACIFIC BELL WHITE PAGES
	Nguyen Dung	PACIFIC BELL WHITE PAGES
	Nguyen Richard	PACIFIC BELL WHITE PAGES
1986	N D Auto Body Parts	Pacific Bell
1985	MN D AUTO BODY PARTS	Pacific Bell

<u>Yea</u>	<u>r</u>	<u>Uses</u>	<u>Source</u>
1980	0	Lopes Solidad	Pacific Telephone
197	5	REYES JOSE L	Pacific Telephone
		Mercado Reyes	Pacific Telephone
1970	0	Vacant	R. L. Polk & Co.
1966	6	SANTA CLARA GENEOLOGICAL SOCIETY LIBRARY	R. L. Polk & Co.
1960	0	Sun Advertising Co display forms	R. L. Polk & Co.
1957	7	Le Roy Robt uphlstry	R. L. Polk Co.
		LE ROY ROBT UPHLILSTIRY	Pacific Telephone
195	5	Sun Advertising Co display forms	R. L. Polk & Co.
1950	0	Bena A J news dir	R. L. Polk & Co.
194	5	Beach Flora Mrs gro	R. L. Polk & Co.
1940	0	Beach B F	R. L. Polk & Co.
193	5	Beach B F	R. L. Polk & Co. of California
		Beach Flora Mrs gro	R. L. Polk & Co. of California
1930	0	Beach B F gro o	R. L. Polk & Co. of California
192	5	Toesca Maurice	R. L. Polk & Co.
1922	2	Fredericks K R	R. L. Polk & Co.

278 TERRAINE ST

<u>Year</u>	<u>Uses</u>	Source
2000	NO CURRENT LISTING	Haines & Company
1985	TRAN THA	Pacific Bell
1975	Gutierrez Maria	Pacific Telephone
1970	Beavers Merrel	R. L. Polk & Co.
1966	VACANT	R. L. Polk & Co.
1960	Wilson Jean Mrs	R. L. Polk & Co.
	Beavers Alvin	R. L. Polk & Co.
1957	Scheffler Jas	R. L. Polk Co.
	SCHEFFLER JAS	Pacific Telephone
1955	Wilson Jean Mrs	R. L. Polk & Co.
1950	Vacant	R. L. Polk & Co.
1945	Hornbuckle H F	R. L. Polk & Co.
1940	Lingua H C	R. L. Polk & Co.
1935	Lingua H C o	R. L. Polk & Co. of California
1930	Lingua Josephine Mrs o	R. L. Polk & Co. of California
1925	Lingua Mrs Josephine	R. L. Polk & Co.
1922	Lingua Henry	R. L. Polk & Co.

280 TERRAINE ST

<u>Year</u>	<u>Uses</u>	<u>Source</u>
1935	Bay Shore Freight Lines Inc	R. L. Polk & Co. of California
1930	Bay Shore Freight Lines	R. L. Polk & Co. of California

288 TERRAINE ST

<u>Year</u>	<u>Uses</u>	<u>Source</u>
2000	NO CURRENT LISTING	Haines & Company
1975	Vacant	Pacific Telephone
1970	Vacant	R. L. Polk & Co.
1966	COIN O MATIC SERVICE CO	R. L. Polk & Co.
1963	Margason Dave Coin O Matic Sales Co	Pacific Telephone
	Coin O Matic Sales Co	Pacific Telephone
1960	Coin O Matic Service Co	R. L. Polk & Co.
1957	Coin O Matic Service Co	R. L. Polk Co.
1955	Margason Dave Amusement Co vending mach	R. L. Polk & Co.
1950	Boehm Larry sht mtl wks	R. L. Polk & Co.
1945	Vacant	R. L. Polk & Co.
1940	Rose Henry plmbr	R. L. Polk & Co.

290 TERRAINE ST

230 TERRAINE OF			
<u>Year</u>	<u>Uses</u>	<u>Source</u>	
2000	SZUCS Elizabeth	Haines & Company	
1991	Pham Van	PACIFIC BELL WHITE PAGES	
	i Le Hai	PACIFIC BELL WHITE PAGES	
	Le Hal	PACIFIC BELL WHITE PAGES	
	PHAM VAN	PACIFIC BELL WHITE PAGES	
1986	Khuu Thu Y	Pacific Bell	
1980	Gonzalez Justina	Pacific Telephone	
1975	GONZALEZ JUSTINA	Pacific Telephone	
	Vacant	Pacific Telephone	
1970	Gonzalez Maria Mrs	R. L. Polk & Co.	
1960	Bonilla Joseph C	R. L. Polk & Co.	
1957	Bonilla Joe C	R. L. Polk Co.	
	BONLIFA JOE C	Pacific Telephone	
1955	Jones Robt E	R. L. Polk & Co.	
1950	Rogers Frank	R. L. Polk & Co.	
	Mc Neely G M Mrs	R. L. Polk & Co.	
1945	Miller R L	R. L. Polk & Co.	

<u>Year</u>	<u>Uses</u>	<u>Source</u>
1940	Brown W F	R. L. Polk & Co.
	Blackman O E	R. L. Polk & Co.

330 TERRAINE ST

<u>Year</u>	<u>Uses</u>	<u>Source</u>
2000	NO CURRENT LISTING	Haines & Company
1980	Industrial Tube & Steel Co	Pacific Telephone
1975	Industrial Tube & Steel Co steel	Pacific Telephone
	MURPHY JAMES L INDUSTRIAL TUBE & STEEL CO	Pacific Telephone

331 TERRAINE ST

<u>Year</u>	<u>Uses</u>	<u>Source</u>
2000	NO CURRENT LISTING	Haines & Company
1975	Industrial Tube & Steel Co Whse	Pacific Telephone
1970	Industrial Tube & Steel Co Whse	R. L. Polk & Co.
1966	CONSOLIDATED TERMINALS	R. L. Polk & Co.
1963	Cal Tech Systems Inc	Pacific Telephone
	Metro Metal Products Co	Pacific Telephone
1960	Metro Mtl Products fdry	R. L. Polk & Co.

340 TERRAINE ST

<u>Year</u>	<u>Uses</u>	<u>Source</u>
2000	BRANDENBURG S	Haines & Company
1940	Cal Pine Box Distrib	R. L. Polk & Co.
1935	California Pine Box Distributors	R. L. Polk & Co. of California
1930	California Pine Box Distributors	R. L. Polk & Co. of California

341 TERRAINE ST

<u>Year</u>	<u>Uses</u>	<u>Source</u>
2000	NO CURRENT LISTING	Haines & Company
1975	Vacant	Pacific Telephone
1970	Marcus Products Co car polishing products	R. L. Polk & Co.
1966	MARCUS PRODUCTS CO CAR POLISHING PRODUCTS	R. L. Polk & Co.
1957	North Amer Van Lines Agent	R. L. Polk Co.
	MERSHON MOVING CO	R. L. Polk Co.
	MERSLHON LILLIAN	Pacific Telephone
	NORTH I AMER VAN LINES AGENT	Pacific Telephone
	NORTH AMER VAN LINES AGT	Pacific Telephone

360 TERRAINE ST

<u>Year</u>	<u>Uses</u>	<u>Source</u>
1996	US SHEET METAL	Pacific Bell

380 TERRAINE ST

<u>Year</u>	<u>Uses</u>	Source
2000	BERNIES RESTAURANT SUPPLY	Haines & Company
	INTL FOOD EQUIPMENT	Haines & Company
1996	INTERNATIONAL FOOD ELOIIPMENT	Pacific Bell
1991	ARK INNOVATIONS INC	PACIFIC BELL WHITE PAGES
	Ark Innovations Inc	PACIFIC BELL WHITE PAGES
1986	Econoline Express	Pacific Bell
	MTC	Pacific Bell
	Marks Thor Corporation	Pacific Bell
1985	MTC	Pacific Bell
	MARKS THOR CORPORATION	Pacific Bell
1980	Pipe Shields Inc	Pacific Telephone
1975	Eng Skell Co Whse	Pacific Telephone
1970	Eng Skelt Co Whse	R. L. Polk & Co.
	Van Trucking Service	R. L. Polk & Co.
1966	DORN STORES INC DEPT STORE	R. L. Polk & Co.
	SP CO TRACKS CROSS	R. L. Polk & Co.
1963	Liquor Division	Pacific Telephone
	MCKESSON & ROBBINS INC	Pacific Telephone
1960	Mc Kesson & Robbins Inc whol liquors CY	R. L. Polk & Co.
1957	Mc Kesson & Robbins Inc liqr div	R. L. Polk Co.
	MC KESSON & ROBBINS INC LIQR DIV	Pacific Telephone
1955	Mc Kesson & Robbins Inc whol liquor	R. L. Polk & Co.
1950	Bettencourts Mkts whs and ofc	R. L. Polk & Co.

390 TERRAINE ST

<u> Year</u>	<u>Uses</u>	Source
2000	US SHEET METAL	Haines & Company

W JULIAN

129 W JULIAN

<u>Year</u>	<u>Uses</u>	<u>Source</u>
1957	Camarillo Arthur	R. L. Polk Co.

160 W JULIAN

<u>Year</u> <u>Uses</u> <u>Source</u>

1991 BODY & FENDER SHOP PACIFIC BELL WHITE PAGES

185 W JULIAN

YearUsesSource1957Place & Gera IncR. L. Polk Co.

198 W JULIAN

YearUsesSource1985BEAR PRINTINGPacific Bell

217 W JULIAN

YearUsesSource1980Right Of Way Relocation AssistancePacific TelephoneCALLENDERS MARIE PIESPacific Telephone1957Research LaboratoryR. L. Polk Co.I B M International Business Machines
Corp Customer Engineeririg SchoolR. L. Polk Co.

219 W JULIAN

YearUsesSource1957Trl M Distributing Co&whsle suri plus gdsR. L. Polk Co.

221 W JULIAN

YearUsesSource1957C & M canvs rprngR. L. Polk Co.

252 W JULIAN

YearUsesSource1957G G IncR. L. Polk Co.Gini Products IncR. L. Polk Co.Richetti Anthony V furn decrtrR. L. Polk Co.

255 W JULIAN

YearUsesSource1986Davidson Kavanagh & Brezzo
Development CoPacific Bell

93 W JULIAN

YearUsesSource1986Weir Robert H Law Offices Of
Professional CorporationPacific Bell

<u>Year</u>	<u>Uses</u>	<u>Source</u>
1985	HARTFORD JOHN J ATTY	Pacific Bell
	SACKETT HARVEY P ATTY	Pacific Bell
1980	Weir Robert H Law Offices Of Professional Corporation	Pacific Telephone
1957	Aversentis Service	R. L. Polk Co.

W JULIAN ST

217 W JULIAN ST

<u>Year</u>	<u>Uses</u>	<u>Source</u>
1985	RANDAZZO S ENTERPRISES INC	Pacific Bell
1980	Advantic	Pacific Telephone
	Sun Advertising Co	Pacific Telephone
1975	KENNETH PRINTING	Pacific Telephone
	D& R PRESS	Pacific Telephone
	CAMPAGNA SIGNS	Pacific Telephone
	ADVERTISING SIGNS	Pacific Telephone
	TRAVELITE CO CAMPERPRODS	Pacific Telephone
	TRADE IMPRINT	Pacific Telephone
	SUN ADVERTISING CO	Pacific Telephone
	PICTURE FRAME WORK SHOP CUSTOM FRAMING	Pacific Telephone
	NATIONAL DIVERS MANUFACTURING	Pacific Telephone
1963	Sigma Engr Corp	Pacific Telephone
	Inland Sales Co	Pacific Telephone
	Farley Al	Pacific Telephone
	Dugdale & Erich Inc	Pacific Telephone
	Typographic Service	Pacific Telephone
	T & G Lithograph Inc	Pacific Telephone
1957	HYSTAD INGARD A	Pacific Telephone

219 W JULIAN ST

<u>Year</u>	<u>Uses</u>	<u>Source</u>
1957	TRI-M DISTRIBUTING CO AHSLE SURPLUS GDS	Pacific Telephone

221 W JULIAN ST

<u>Year</u>	<u>Uses</u>	<u>Source</u>
1975	C & M CANVS REPRNG	Pacific Telephone
1963	C & M canvs rprng	Pacific Telephone
1957	C & M CANVS RPRNG	Pacific Telephone

252 W JULIAN ST

<u>Year</u>	<u>Uses</u>	<u>Source</u>
1957	RICHETTI ANTHONY V FURN DECRTR	Pacific Telephone
	GINI PRODUCTS INC	Pacific Telephone

255 W JULIAN ST

<u>Year</u>	<u>Uses</u>	<u>Source</u>
2013	TEIFE D & COMPANY	Cole Information Services
	ICONIX INC	Cole Information Services
	CREATV	Cole Information Services
	IRIS OUTDOOR ADVERTISING LLC	Cole Information Services
	CHARLES DAVIDSON COMPANY	Cole Information Services
	DAL PROPERTIES LLC	Cole Information Services
	DKD PROPERTY MANAGEMENT	Cole Information Services
	KITCHELL	Cole Information Services
	CHRISTINE F BERALDO ATTORNEY AT LAW	Cole Information Services
	CREAT TV SAN JOSE	Cole Information Services
	KGOTV SOUTH BAY NEWS BUREAU	Cole Information Services
	MARCELLINO ANDREW LAW OFFICE OF	Cole Information Services
	CHACON RIGO ABRAZOS & BOOKS	Cole Information Services
	SMITH DENNIS WILLIAM	Cole Information Services
	LAW OFFICE OF CHLEORA AGLIPAYFRANCO	Cole Information Services
	CADY MICHAEL B LAND MARKETING	Cole Information Services
	DKB HOMES LLC	Cole Information Services
	L & D CONSTRUCTION	Cole Information Services
	LIU MARY CPA	Cole Information Services
2008	LAW OFFICE OF ROBERT LOGAN	Cole Information Services
	SHASTA TERRACE ASSOCS	Cole Information Services
	BOLD RAY SURVEYING CO	Cole Information Services
	L & D CONSTRUCTION INC	Cole Information Services
	SOUNDS OF SPEED INC	Cole Information Services
	EDENVALE CONSTRUCTION CO	Cole Information Services
	RIGO CHACON & ASSOCS	Cole Information Services
	LAS CASITAS ASSOCIATES	Cole Information Services
	MARY LIU CPA	Cole Information Services
	ATTORNEY MICHAEL D ZEMETRA	Cole Information Services
	DKB HOMES LLC	Cole Information Services

<u>Year</u>	<u>Uses</u>	<u>Source</u>
2008	SMITH DENNIS WILLIAM LAW OFFICE OF	Cole Information Services
	TEIFELD & CO	Cole Information Services
	CHARLES W DAVIDSON CO	Cole Information Services
	CADY MICHEAL B LAND MARKETING	Cole Information Services
2006	BUILDING	Haines Company, Inc.
	BERKI RONALDZ	Haines Company, Inc.
	THE LAW OFC OF	Haines Company, Inc.
	BOLD RAY	Haines Company, Inc.
	SURVEYING	Haines Company, Inc.
	CADY MICHEAL B	Haines Company, Inc.
	LAND MARKETING	Haines Company, Inc.
	CHACON POGO	Haines Company, Inc.
	CCHANNEL 7 SOUTH	Haines Company, Inc.
	BAY News BUR	Haines Company, Inc.
	DAL PROPERTIES	Haines Company, Inc.
	DAVIDSON	Haines Company, Inc.
	DAVIDSON CHAS W	Haines Company, Inc.
	DAVIOSON CHAS W	Haines Company, Inc.
	DKD PROPERTY	Haines Company, Inc.
	MANAGEMENT	Haines Company, Inc.
	KGO 1 V SOUTH BAY	Haines Company, Inc.
	News BUREAU	Haines Company, Inc.
	CONSTRUCTION	Haines Company, Inc.
	LIU MARY CPA	Haines Company, Inc.
	LOGAN & POWELL	Haines Company, Inc.
	LOGAN ROBERT J	Haines Company, Inc.
	POWELL KIRSTEN M	Haines Company, Inc.
	RIGO CHACON	Haines Company, Inc.
	ASSOCIATES	Haines Company, Inc.
	SMITH DENNISW	Haines Company, Inc.
	TEIFELD & CO	Haines Company, Inc.
	ZEMETRA MICHAEL	Haines Company, Inc.
	B ATY	Haines Company, Inc.
1991	ABM SWEEPING SERVICES	PACIFIC BELL WHITE PAGES
	ALFA TE CH CON S ULTIN G E N GIN E E RS	PACIFIC BELL WHITE PAGES
	BACA MIMI	PACIFIC BELL WHITE PAGES
	BOLD RAY SURVEYING CO	PACIFIC BELL WHITE PAGES

Year	Hoos	Source
	<u>Uses</u>	Source
1991	BOLGER BRENNA	PACIFIC BELL WHITE PAGES
	C-J ADVISORY	PACIFIC BELL WHITE PAGES
	CERTIFIED RESOURCE INC	PACIFIC BELL WHITE PAGES
	CE RTIFIE D TAX S E RVICE IN C	PACIFIC BELL WHITE PAGES
	DAVIDSON BUILDING	PACIFIC BELL WHITE PAGES
	DAVIDS ON CHAS W CO	PACIFIC BELL WHITE PAGES
	DODD J D FINANCIAL SERVICES	PACIFIC BELL WHITE PAGES
	FINI JEFF ALFA TECH CONSULTING ENGINEERS	PACIFIC BELL WHITE PAGES
	L&D CONSTRUCTION	PACIFIC BELL WHITE PAGES
	LEE QUAILS D FINANCIAL INSURANCE & SERVICES INC	PACIFIC BELL WHITE PAGES
	LIU MARY CPA	PACIFIC BELL WHITE PAGES
	NORTHWEST MORTGAGE	PACIFIC BELL WHITE PAGES
	PRX	PACIFIC BELL WHITE PAGES
	PRX IN C-PRXTE CH	PACIFIC BELL WHITE PAGES
	QUAILS LEE D FINANCIAL INSURANCE & SERVICES INC	PACIFIC BELL WHITE PAGES
	SMITH DENNIS WM ATTY	PACIFIC BELL WHITE PAGES
	TELFEID & COMPANY INSURANCE SERVICE INC	PACIFIC BELL WHITE PAGES
	ZEMETRA MICHAEL B	PACIFIC BELL WHITE PAGES
	ABM Sweeping Services	PACIFIC BELL WHITE PAGES
	Bold Ray Surveying Co	PACIFIC BELL WHITE PAGES
	Bolger Brenna	PACIFIC BELL WHITE PAGES
	C J Advisory	PACIFIC BELL WHITE PAGES
	Certified Resource Inc	PACIFIC BELL WHITE PAGES
	CERTIFIED TAX SERVICE INC	PACIFIC BELL WHITE PAGES
	Davidson Building	PACIFIC BELL WHITE PAGES
	Fini Jeff Alfa Tech Consulting Engineers	PACIFIC BELL WHITE PAGES
	Liu Mary CPA	PACIFIC BELL WHITE PAGES
	Northwest Mortgage	PACIFIC BELL WHITE PAGES
	PRX INC PRXTECH	PACIFIC BELL WHITE PAGES
	Smith Dennis Wm atty	PACIFIC BELL WHITE PAGES
	lemetra Michael Batty	PACIFIC BELL WHITE PAGES
	ZEMAITISINC	PACIFIC BELL WHITE PAGES
1986	Bold Ray Surveying Co	Pacific Bell
	Davidson Building	Pacific Bell
	DAVIDSON CHAS W CO	Pacific Bell
	L& D Construction	Pacific Bell

93 W JULIAN ST

<u>Year</u>	<u>Uses</u>	Source
1991	Canfield James Canfield Law Offices	PACIFIC BELL WHITE PAGES
	Canfield Law Offices	PACIFIC BELL WHITE PAGES
	Lawler & Lawler attys	PACIFIC BELL WHITE PAGES
	Lawler Martin J atty	PACIFIC BELL WHITE PAGES
	Levin Philip M atty	PACIFIC BELL WHITE PAGES
	Weir Robert H Law Offices Of Professional Corporation	PACIFIC BELL WHITE PAGES
	WEIR ROBERT H LAW OFFICES OF PROFESSIONAL CORPORATION	PACIFIC BELL WHITE PAGES
	LEVIN PHILIP M ATTY	PACIFIC BELL WHITE PAGES
	LAWLER MARTIN J ATTY	PACIFIC BELL WHITE PAGES
	LAWLER & LAWLER ATTYS	PACIFIC BELL WHITE PAGES
	CARROLL CHRIS A ATTY	PACIFIC BELL WHITE PAGES
	CANFIELD LAW OFFICES	PACIFIC BELL WHITE PAGES
	CANFIELD JAMES CANFIELD LAW OFFICES	PACIFIC BELL WHITE PAGES
	BRIGAGLIANO CHRISTINE	PACIFIC BELL WHITE PAGES
	Brigagliano Christine	PACIFIC BELL WHITE PAGES
1986	MALNICK DAVID E attyatlaw	Pacific Bell
	Hessen Bea atty	Pacific Bell
	DRISCOLL GARY G ESQUIRE atty	Pacific Bell
	Carroll Chris A atty	Pacific Bell
	Bunstock Susan Law Offices Of	Pacific Bell
	MALNICK DAVID E atty at law	Pacific Bell
	MALNICK DAVID E ATTY AT LAW	Pacific Telephone
1985	BUNSTOCK SUSAN LAW OFFICES OF	Pacific Bell
	DRISCOLL GARY G ESQUIRE ATTY	Pacific Bell
	EMPLOYMENT RIGHTS CENTER	Pacific Bell
	PFEIFFER THERESA L ATTY	Pacific Bell
	MALNICK DAVID E ATTYATLAW	Pacific Bell
1980	Sackett Harvey P alty	Pacific Telephone
1975	WEIR ROBERT H LAW OFFICES OF PROFESSIONAL CORPORATION	Pacific Telephone
	MC MAHON PATRICK R ATTY	Pacific Telephone
	MALNLCK(& HENNER ATTYS	Pacific Telephone
	HENNER MARTIN E MALNICK & HENNER ATTYS	Pacific Telephone
1957	AVERSENTI S SERVICE	Pacific Telephone

W SAINT JAMES ST

175 W SAINT JAMES ST

<u>Year</u> <u>Uses</u> <u>Source</u>

2013 CARLTON BODIES IN MOTION Cole Information Services

W ST JAMES

180 W ST JAMES

<u>Year</u>	<u>Uses</u>	<u>Source</u>
1963	Wallabag Co The	Pacific Telephone
	Smith & Mc Kay Printing Co	Pacific Telephone
	Mc Kay & Smith Printing Co	Pacific Telephone
	CUFFARO PHIL A invstgtr	Pacific Telephone
	Chemical Exhaust Fire Protection Co of Northern California	Pacific Telephone
	Adhesive Printing	Pacific Telephone
	A Chemical Exhaust Fire Protection Co	Pacific Telephone

183 W ST JAMES

<u>Year</u>	<u>Uses</u>	<u>Source</u>
1963	Pellier E J L Mrs	Pacific Telephone
1957	Pellier E J L Mrs r	R. L. Polk Co.

195 W ST JAMES

<u> Year</u>	<u>Uses</u>	Source
1963	Brophy Josephine	Pacific Telephone

196 W ST JAMES

<u>Year</u>	<u>Uses</u>	<u>Source</u>
1963	Delaplaine R B	Pacific Telephone

203 W ST JAMES

<u>Year</u>	<u>Uses</u>	<u>Source</u>
1963	Wren E C	Pacific Telephone

204 W ST JAMES

<u>Year</u>	<u>Uses</u>	<u>Source</u>
1963	Savullo Russell E	Pacific Telephone

206 W ST JAMES

<u>Year</u> <u>Uses</u> <u>Source</u>

1963 Diehl R O Pacific Telephone

207 W ST JAMES

<u>Year</u> <u>Uses</u> <u>Source</u>

1963 Neal Chester Lee Pacific Telephone

Balk Barbara Pacific Telephone

208 W ST JAMES

<u>Year</u> <u>Uses</u> <u>Source</u>

1963 Pantazes Betty Pacific Telephone

210 W ST JAMES

<u>Year</u> <u>Uses</u> <u>Source</u>

1963 Cook Arthur Pacific Telephone

Cook Akiko Pacific Telephone

211 W ST JAMES

<u>Year</u> <u>Uses</u> <u>Source</u>

1963 Fitch W R Pacific Telephone

212 W ST JAMES

<u>Year</u> <u>Uses</u> <u>Source</u>

Stuefloten Jerry T
 Pacific Telephone
 Cage Helen G r
 R. L. Polk Co.

214 W ST JAMES

<u>Year</u> <u>Uses</u> <u>Source</u>

1963 Moreno Marina C Pacific Telephone

Moreno Pedro G Pacific Telephone

215 W ST JAMES

<u>Year</u> <u>Uses</u> <u>Source</u>

1963 Rojas Raul Pacific Telephone

216 W ST JAMES

<u>Year</u> <u>Uses</u> <u>Source</u>

1963 Garner Virgil Coml Bindry Pacific Telephone

Commercial Bindery Pacific Telephone

1957 Commercial Bindery R. L. Polk Co.

Garber Virgil Com I Bindry : R. L. Polk Co.

218 W ST JAMES

<u>Year</u> <u>Uses</u> <u>Source</u>

1963 Lawrence Beatrice Pacific Telephone

Lawrence Nathan S Pacific Telephone

220 W ST JAMES

<u>Year</u> <u>Uses</u> <u>Source</u>

1963 Jones Sarah W Pacific Telephone

221 W ST JAMES

<u>Year</u> <u>Uses</u> <u>Source</u>

1963 Slavich Marcia Pacific Telephone
 1957 Slavich Marcia r R. L. Polk Co.

224 W ST JAMES

<u>Year</u> <u>Uses</u> <u>Source</u>

1963 Marquez Corina Pacific Telephone

Marquez Mike Pacific Telephone

225 W ST JAMES

<u>Year</u> <u>Uses</u> <u>Source</u>

1963 Rogers Wm G Pacific Telephone
 1957 Lepesh Nick N r R. L. Polk Co.

228 W ST JAMES

<u>Year</u> <u>Uses</u> <u>Source</u>

1963 Pensa C Pacific Telephone
Medina Caroline F Pacific Telephone
Medina Rafael M Pacific Telephone
Estrada Edw R Pacific Telephone

Silva Adrian A Pacific Telephone

229 W ST JAMES

<u>Year</u> <u>Uses</u> <u>Source</u>

1963 Sartoris Chas Pacific Telephone

Vernon Jack W Pacific Telephone

Tawlerico Joe Pacific Telephone

230 W ST JAMES

<u>Year</u> <u>Uses</u> <u>Source</u>

1963 Francesconi D
 1957 Francesconi D r
 R. L. Polk Co.

231 W ST JAMES

<u>Year</u> <u>Uses</u> <u>Source</u>

1963 Allue Isabel Pacific Telephone
Belli Euclide Pacific Telephone

1957 Belli Euclide r R. L. Polk Co.

232 W ST JAMES

<u>Year</u> <u>Uses</u> <u>Source</u>

1963 Pierotti I
1957 Pierlotti I r
R. L. Polk Co.

233 W ST JAMES

<u>Year</u> <u>Uses</u> <u>Source</u>

1963 Stefanini Mario Pacific Telephone

234 W ST JAMES

<u>Year</u> <u>Uses</u> <u>Source</u>

1963 Lonigro Jos Pacific Telephone
Residence Pacific Telephone
Balbiani Aldo pub acct Pacific Telephone

1957 Balbiani Aldo r R. L. Polk Co.

235 W ST JAMES

YearUsesSource1957Popovich N Mrs rR. L. Polk Co.

249 W ST JAMES

<u>Year</u> <u>Uses</u> <u>Source</u>

1963 Bryant W P Pacific Telephone

271 W ST JAMES

<u>Year</u> <u>Uses</u> <u>Source</u>

1963 Vasquez Frances Pacific Telephone

273 W ST JAMES

<u>Year</u> <u>Uses</u> <u>Source</u>

1963 Walker Mayme Pacific Telephone1957 Cannon G r R. L. Polk Co.

274 W ST JAMES

<u>Year</u> <u>Uses</u> <u>Source</u>

1963 Aguilar Raul Pacific Telephone

279 W ST JAMES

<u>Year</u> <u>Uses</u> <u>Source</u>

1963 Mendez Raul Pacific Telephone
 1957 MI endez Jos R. L. Polk Co.
 i Vlendez M r R. L. Polk Co.

307 W ST JAMES

<u>Year</u> <u>Uses</u> <u>Source</u>

1963 Gonzalez Beatrice G Pacific Telephone

313 W ST JAMES

<u>Year</u> <u>Uses</u> <u>Source</u>

1963 Valdez Julia Pacific Telephone

325 W ST JAMES

<u>Year</u> <u>Uses</u> <u>Source</u>

1963 Castillo Andres Pacific Telephone

338 W ST JAMES

<u>Year</u> <u>Uses</u> <u>Source</u>

1963 Smith Norma Pacific Telephone
Cano Lena Pacific Telephone

352 W ST JAMES

<u>Year</u> <u>Uses</u> <u>Source</u>

1963 Ardanuy M C
 1957 Ardanuy M C r
 R. L. Polk Co.

365 W ST JAMES

<u>Year</u> <u>Uses</u> <u>Source</u>

1963 Garcia Emile E Pacific Telephone

366 W ST JAMES

<u>Year</u> <u>Uses</u> <u>Source</u>

1957 Porro Lucille r R. L. Polk Co.

375 W ST JAMES

<u>Year</u> <u>Uses</u> <u>Source</u>

1963 Bryant Dolores
 1957 Bryant Dolores r
 R. L. Polk Co.

W ST JAMES ST

180 W ST JAMES ST

180 W ST JAMES ST			
<u>Year</u>	<u>Uses</u>	<u>Source</u>	
1991	Kopy Kat Kwik Print	PACIFIC BELL WHITE PAGES	
	Podgorsek Wm R Spartan Printing Co Inc	PACIFIC BELL WHITE PAGES	
	Spartan Printlng Co Inc	PACIFIC BELL WHITE PAGES	
1986	Spartan Printing Co Inc	Pacific Bell	
	Rubber Poly Stamp Co	Pacific Bell	
	Podgorsek Wm R Spartan Printing Co Inc	Pacific Bell	
	Kopy Kat Kwik Print	Pacific Bell	
1980	Rubber Poly Stamp Co	Pacific Telephone	
	Podgorsek Wm R Spartan Printing Co Inc	Pacific Telephone	
1975	ME KAY & SMITH PRINTING CO	Pacific Telephone	
1957	SMITH & MC KAY PRINTING CO	Pacific Telephone	
183 W ST JAMES ST			
<u>Year</u>	<u>Uses</u>	<u>Source</u>	
1957	PELLIER E J L MRS R	Pacific Telephone	

195 W ST JAMES ST

<u>Year</u>	<u>Uses</u>	<u>Source</u>
1957	BROPHY JOSEPHINE	Pacific Telephone

196 W ST JAMES ST

<u>Year</u>	<u>Uses</u>	<u>Source</u>
980	Sierras Mary & Jessie	Pacific Telephone
975	GABBANL CV	Pacific Telephone
	980	980 Sierras Mary & Jessie

206 W ST JAMES ST

<u>Year</u>	<u>Uses</u>	<u>Source</u>
1980	Bermudez Gabriel	Pacific Telephone

208 W ST JAMES ST

<u>Year</u>	<u>Uses</u>	<u>Source</u>
1975	GONZALEZ A	Pacific Telephone
1957	LITTLE LESLIE	Pacific Telephone

210 W ST JAMES ST

<u>Year</u>	<u>Uses</u>	<u>Source</u>
1975	SALDIVAR ESTHER	Pacific Telephone

211 W ST JAMES ST

<u>Year</u> <u>Uses</u> <u>Source</u>

1957 FITCH W R R Pacific Telephone

212 W ST JAMES ST

<u>Year</u> <u>Uses</u> <u>Source</u>

1957 CAGE HELEN G R Pacific Telephone

214 W ST JAMES ST

<u>Year</u> <u>Uses</u> <u>Source</u>

1957 WARD NORA A Pacific Telephone

216 W ST JAMES ST

<u>Year</u> <u>Uses</u> <u>Source</u>

1957 COMMERCIAL BINDERY Pacific Telephone

GARBER VIRGIL COMI BINDRY Pacific Telephone

218 W ST JAMES ST

<u>Year</u> <u>Uses</u> <u>Source</u>

1957 HIOKI SHI EO: Pacific Telephone

220 W ST JAMES ST

<u>Year</u> <u>Uses</u> <u>Source</u>

1975 GUTIERREZ ERNESTO Pacific Telephone

221 W ST JAMES ST

<u>Year Uses</u> <u>Source</u>

1957 SLAVICH MARCIA R Pacific Telephone

224 W ST JAMES ST

<u>Year</u> <u>Uses</u> <u>Source</u>

1957 CORONADO RUDY Pacific Telephone

228 W ST JAMES ST

<u>Year</u> <u>Uses</u> <u>Source</u>

1975 WURST CT Pacific Telephone
QU IROZ EVELYN Pacific Telephone

1957 BRAWLEY THURMOND Pacific Telephone

229 W ST JAMES ST

<u>Year</u> <u>Uses</u> <u>Source</u>

1957 GLISCH ESTHER Pacific Telephone

230 W ST JAMES ST

<u>Year</u> <u>Uses</u> <u>Source</u>

1957 FRANCESCONI D R Pacific Telephone

231 W ST JAMES ST

<u>Year</u> <u>Uses</u> <u>Source</u>

1957 BELLI EUCLIDE R Pacific Telephone

232 W ST JAMES ST

<u>Year</u> <u>Uses</u> <u>Source</u>

1957 PIEROTTI I R Pacific Telephone

233 W ST JAMES ST

<u>Year</u> <u>Uses</u> <u>Source</u>

1957 STEFANIIM MARIO Pacific Telephone

234 W ST JAMES ST

<u>Year</u> <u>Uses</u> <u>Source</u>

1957 BALBIANI ALDO R Pacific Telephone

LONIGRO JOS Pacific Telephone

235 W ST JAMES ST

<u>Year</u> <u>Uses</u> <u>Source</u>

1957 POPOVICH N MRS R Pacific Telephone

271 W ST JAMES ST

<u>Year Uses</u> <u>Source</u>

1957 VASQUEZ FRANCES R Pacific Telephone

273 W ST JAMES ST

<u>Year</u> <u>Uses</u> <u>Source</u>

1957 CANNON G R Pacific Telephone

274 W ST JAMES ST

<u>Year</u> <u>Uses</u> <u>Source</u>

1957 EVANS OMA B Pacific Telephone

279 W ST JAMES ST

<u>Year</u> <u>Uses</u> <u>Source</u>

1957 MENDEZ MRE Pacific Telephone

293 W ST JAMES ST

<u>Year</u> <u>Uses</u> <u>Source</u>

1957 BOTHELLO JOHN R JR Pacific Telephone

307 W ST JAMES ST

<u>Year</u> <u>Uses</u> <u>Source</u>

1957 G BEATRICE G Pacific Telephone

338 W ST JAMES ST

<u>Year</u> <u>Uses</u> <u>Source</u>

1957 GONZALES DONNA MRS Pacific Telephone

352 W ST JAMES ST

YearUsesSource1980Rodriguez RoquePacific Telephone

1975 RODRIGUEZ ROQUE Pacific Telephone
1957 ARDANUY M C R Pacific Telephone

366 W ST JAMES ST

<u>Year</u> <u>Uses</u> <u>Source</u>

1991 Jennings Mike PACIFIC BELL WHITE PAGES

1957 PORRO LUCILLE R Pacific Telephone

375 W ST JAMES ST

<u>Year</u> <u>Uses</u> <u>Source</u>

1957 BRYANT DARRYL R Pacific Telephone

TARGET PROPERTY: ADDRESS NOT IDENTIFIED IN RESEARCH SOURCE

The following Target Property addresses were researched for this report, and the addresses were not identified in the research source.

Address Researched	Address Not Identified in Research Source
201 West Julian Street	2013, 2008, 2006, 2001, 1996, 1991, 1986, 1982, 1978, 1974, 1968, 1965, 1964,
	1962, 1946, 1942, 1936, 1931, 1926, 1925, 1922

ADJOINING PROPERTY: ADDRESSES NOT IDENTIFIED IN RESEARCH SOURCE

The following Adjoining Property addresses were researched for this report, and the addresses were not identified in research source.

Address Researched	Address Not Identified in Research Source
100 JULIAN ST W	2013, 2008, 2006, 2001, 1996, 1991, 1986, 1985, 1982, 1980, 1978, 1975, 1974, 1970, 1968, 1966, 1965, 1964, 1963, 1962, 1960, 1957, 1955, 1950, 1946, 1945, 1942, 1940, 1936, 1935, 1931, 1930, 1926, 1925, 1922
101 JULIAN ST W	2013, 2008, 2006, 2001, 1996, 1991, 1986, 1985, 1982, 1980, 1978, 1975, 1974, 1970, 1968, 1966, 1965, 1964, 1963, 1962, 1960, 1957, 1955, 1950, 1946, 1945, 1942, 1940, 1936, 1935, 1931, 1930, 1926, 1925, 1922
101 OLD W JULIAN ST	2013, 2008, 2006, 2001, 2000, 1996, 1986, 1985, 1982, 1980, 1978, 1975, 1974, 1970, 1968, 1966, 1965, 1964, 1963, 1962, 1960, 1957, 1955, 1950, 1946, 1945, 1942, 1940, 1936, 1935, 1931, 1930, 1926, 1925, 1922
105 JULIAN ST W	2013, 2008, 2006, 2001, 2000, 1996, 1991, 1986, 1985, 1982, 1980, 1978, 1975, 1974, 1970, 1968, 1966, 1965, 1964, 1963, 1962, 1960, 1957, 1955, 1950, 1946, 1942, 1936, 1931, 1926
115 JULIAN ST W	2013, 2008, 2006, 2001, 2000, 1996, 1991, 1986, 1985, 1982, 1980, 1978, 1975, 1974, 1970, 1968, 1966, 1965, 1964, 1963, 1962, 1957, 1946, 1942, 1936, 1931, 1926
129 JULIAN ST W	2013, 2008, 2006, 2001, 1996, 1991, 1986, 1985, 1982, 1980, 1978, 1974, 1968, 1965, 1964, 1963, 1962, 1957, 1946, 1942, 1936, 1931, 1926
129 W JULIAN	2013, 2008, 2006, 2001, 2000, 1996, 1991, 1986, 1985, 1982, 1980, 1978, 1975, 1974, 1970, 1968, 1966, 1965, 1964, 1963, 1962, 1960, 1955, 1950, 1946, 1945, 1942, 1940, 1936, 1935, 1931, 1930, 1926, 1925, 1922
140 JULIAN ST W	2013, 2008, 2006, 2001, 2000, 1996, 1991, 1986, 1985, 1982, 1980, 1978, 1974, 1970, 1968, 1966, 1965, 1964, 1963, 1962, 1960, 1957, 1955, 1950, 1946, 1945, 1942, 1940, 1936, 1935, 1931, 1930, 1926, 1925, 1922
141 JULIAN ST W	2013, 2008, 2006, 2001, 2000, 1996, 1991, 1986, 1985, 1982, 1980, 1978, 1975, 1974, 1970, 1968, 1966, 1965, 1964, 1963, 1962, 1960, 1957, 1955, 1950, 1946, 1945, 1942, 1940, 1936, 1935, 1931, 1926
142 JULIAN ST W	2013, 2008, 2006, 2001, 2000, 1996, 1991, 1986, 1985, 1982, 1980, 1978, 1975, 1974, 1970, 1968, 1966, 1965, 1964, 1963, 1962, 1960, 1957, 1946, 1942, 1940, 1936, 1935, 1931, 1930, 1926, 1925, 1922
148 JULIAN ST W	2013, 2008, 2006, 2001, 2000, 1996, 1991, 1986, 1985, 1982, 1980, 1978, 1974, 1968, 1966, 1965, 1964, 1963, 1962, 1957, 1946, 1942, 1936, 1931, 1930, 1926, 1925, 1922
149 JULIAN ST W	2013, 2008, 2006, 2001, 1996, 1991, 1986, 1985, 1982, 1980, 1978, 1975, 1974, 1968, 1965, 1964, 1963, 1962, 1957, 1946, 1942, 1936, 1931, 1930, 1926, 1925, 1922

Address Researched	Address Not Identified in Research Source
153 JULIAN ST W	2013, 2008, 2006, 2001, 1991, 1986, 1985, 1982, 1980, 1978, 1974, 1968, 1965, 1964, 1963, 1962, 1957, 1946, 1942, 1936, 1931, 1926, 1925, 1922
157 JULIAN ST W	2013, 2008, 2006, 2001, 2000, 1996, 1991, 1986, 1985, 1982, 1980, 1978, 1975, 1974, 1970, 1968, 1966, 1965, 1964, 1963, 1962, 1960, 1957, 1955, 1950, 1946, 1945, 1942, 1936, 1931, 1930, 1926, 1925, 1922
159 JULIAN ST W	2013, 2008, 2006, 2001, 2000, 1996, 1991, 1986, 1985, 1982, 1980, 1978, 1975, 1974, 1970, 1968, 1966, 1965, 1964, 1963, 1962, 1960, 1957, 1955, 1950, 1946, 1945, 1942, 1940, 1936, 1931, 1930, 1926, 1925, 1922
160 JULIAN ST W	2013, 2008, 2006, 2001, 1996, 1991, 1986, 1985, 1982, 1980, 1978, 1974, 1968, 1965, 1964, 1963, 1962, 1957, 1946, 1945, 1942, 1940, 1936, 1935, 1931, 1930, 1926, 1925, 1922
160 W JULIAN	2013, 2008, 2006, 2001, 2000, 1996, 1986, 1985, 1982, 1980, 1978, 1975, 1974, 1970, 1968, 1966, 1965, 1964, 1963, 1962, 1960, 1957, 1955, 1950, 1946, 1945, 1942, 1940, 1936, 1935, 1931, 1930, 1926, 1925, 1922
161 JULIAN ST W	2013, 2008, 2006, 2001, 2000, 1996, 1991, 1986, 1985, 1982, 1980, 1978, 1975, 1974, 1970, 1968, 1966, 1965, 1964, 1963, 1962, 1960, 1957, 1955, 1950, 1946, 1945, 1942, 1936, 1931, 1926, 1925, 1922
162 JULIAN ST W	2013, 2008, 2006, 2001, 2000, 1996, 1991, 1986, 1985, 1982, 1980, 1978, 1975, 1974, 1970, 1968, 1966, 1965, 1964, 1963, 1962, 1960, 1957, 1955, 1950, 1946, 1945, 1942, 1940, 1936, 1931, 1930, 1926, 1925, 1922
165 DEVINE ST	2013, 2008, 2006, 2001, 2000, 1996, 1991, 1986, 1985, 1982, 1980, 1978, 1975, 1974, 1970, 1968, 1966, 1965, 1964, 1963, 1962, 1960, 1957, 1955, 1950, 1946, 1945, 1942, 1936, 1931, 1926
165 JULIAN ST W	2013, 2008, 2006, 2001, 2000, 1996, 1991, 1986, 1985, 1982, 1980, 1978, 1975, 1974, 1970, 1968, 1966, 1965, 1964, 1963, 1962, 1960, 1957, 1955, 1950, 1946, 1945, 1942, 1936, 1935, 1931, 1926, 1925, 1922
170 BASSETT ST	2013, 2008, 2006, 2001, 2000, 1996, 1991, 1986, 1985, 1982, 1980, 1978, 1975, 1974, 1970, 1968, 1966, 1965, 1964, 1962, 1960, 1957, 1955, 1950, 1946, 1945, 1942, 1940, 1936, 1931, 1926, 1925, 1922
175 DEVINE ST	2013, 2008, 2006, 2001, 2000, 1996, 1991, 1986, 1985, 1982, 1980, 1978, 1975, 1974, 1970, 1968, 1965, 1964, 1963, 1962, 1950, 1946, 1945, 1942, 1940, 1936, 1935, 1931, 1930, 1926, 1925, 1922
175 JULIAN ST W	2013, 2008, 2006, 2001, 1991, 1986, 1985, 1982, 1980, 1978, 1975, 1974, 1970, 1968, 1966, 1965, 1964, 1963, 1962, 1960, 1957, 1955, 1950, 1946, 1945, 1942, 1940, 1936, 1935, 1931, 1930, 1926, 1925, 1922
175 W SAINT JAMES ST	2008, 2006, 2001, 2000, 1996, 1991, 1986, 1985, 1982, 1980, 1978, 1975, 1974, 1970, 1968, 1966, 1965, 1964, 1963, 1962, 1960, 1957, 1955, 1950, 1946, 1945, 1942, 1940, 1936, 1935, 1931, 1930, 1926, 1925, 1922
177 BASSETT ST	2013, 2008, 2006, 2001, 2000, 1996, 1991, 1986, 1985, 1982, 1980, 1978, 1975, 1974, 1970, 1968, 1966, 1965, 1964, 1963, 1962, 1960, 1957, 1946, 1942, 1940, 1936, 1935, 1931, 1930, 1926, 1925, 1922
177 DEVINE ST	2013, 2008, 2006, 2001, 1996, 1991, 1986, 1985, 1982, 1980, 1978, 1975, 1974, 1968, 1965, 1964, 1962, 1946, 1942, 1936, 1931, 1926
178 DEVINE ST	2013, 2008, 2006, 2001, 2000, 1996, 1991, 1986, 1985, 1982, 1980, 1978, 1975, 1974, 1970, 1968, 1965, 1964, 1962, 1946, 1942, 1936, 1931, 1926
179 BASSETT ST	2013, 2008, 2006, 2001, 2000, 1996, 1991, 1986, 1985, 1982, 1980, 1978, 1975, 1974, 1970, 1968, 1966, 1965, 1964, 1963, 1962, 1960, 1957, 1955, 1950, 1946, 1942, 1936, 1931, 1926, 1925, 1922
180 DEVINE ST	2013, 2008, 2006, 2001, 1996, 1991, 1986, 1985, 1982, 1980, 1978, 1975, 1974, 1968, 1965, 1964, 1962, 1946, 1942, 1936, 1931, 1926

Address Researched	Address Not Identified in Research Source
180 ST JAMES ST W	2013, 2008, 2006, 2001, 1996, 1991, 1986, 1985, 1982, 1980, 1978, 1974, 1968, 1965, 1964, 1963, 1962, 1957, 1946, 1942, 1936, 1931, 1926, 1925, 1922
180 W ST JAMES	2013, 2008, 2006, 2001, 2000, 1996, 1991, 1986, 1985, 1982, 1980, 1978, 1975, 1974, 1970, 1968, 1966, 1965, 1964, 1962, 1960, 1957, 1955, 1950, 1946, 1945, 1942, 1940, 1936, 1935, 1931, 1930, 1926, 1925, 1922
180 W ST JAMES ST	2013, 2008, 2006, 2001, 2000, 1996, 1985, 1982, 1978, 1974, 1970, 1968, 1966, 1965, 1964, 1963, 1962, 1960, 1955, 1950, 1946, 1945, 1942, 1940, 1936, 1935, 1931, 1930, 1926, 1925, 1922
181 DEVINE ST	2013, 2008, 2001, 1982, 1978, 1974, 1968, 1965, 1964, 1962, 1957, 1946, 1942, 1936, 1931, 1926
181 DEVINE ST	2006, 2001, 2000, 1996, 1991, 1986, 1985, 1982, 1980, 1978, 1975, 1974, 1970, 1968, 1966, 1965, 1964, 1963, 1962, 1960, 1957, 1955, 1950, 1946, 1945, 1942, 1940, 1936, 1935, 1931, 1930, 1926, 1925, 1922
183 ST JAMES ST W	2013, 2008, 2006, 2001, 2000, 1996, 1991, 1986, 1985, 1982, 1980, 1978, 1975, 1974, 1968, 1965, 1964, 1963, 1962, 1957, 1946, 1942, 1936, 1931, 1930, 1926
183 W ST JAMES	2013, 2008, 2006, 2001, 2000, 1996, 1991, 1986, 1985, 1982, 1980, 1978, 1975, 1974, 1970, 1968, 1966, 1965, 1964, 1962, 1960, 1955, 1950, 1946, 1945, 1942, 1940, 1936, 1935, 1931, 1930, 1926, 1925, 1922
183 W ST JAMES ST	2013, 2008, 2006, 2001, 2000, 1996, 1991, 1986, 1985, 1982, 1980, 1978, 1975, 1974, 1970, 1968, 1966, 1965, 1964, 1963, 1962, 1960, 1955, 1950, 1946, 1945, 1942, 1940, 1936, 1935, 1931, 1930, 1926, 1925, 1922
184 ST JAMES ST W	2013, 2008, 2006, 2001, 2000, 1996, 1991, 1986, 1985, 1982, 1980, 1978, 1975, 1974, 1970, 1968, 1966, 1965, 1964, 1963, 1962, 1960, 1957, 1946, 1942, 1936, 1931, 1926
185 DEVINE ST	2013, 2008, 2006, 2001, 2000, 1996, 1991, 1986, 1985, 1982, 1980, 1978, 1975, 1974, 1970, 1968, 1965, 1964, 1963, 1962, 1960, 1957, 1955, 1950, 1946, 1945, 1942, 1940, 1936, 1935, 1931, 1930, 1926, 1925, 1922
185 JULIAN ST W	2013, 2008, 2006, 2001, 1991, 1986, 1985, 1982, 1980, 1978, 1974, 1968, 1965, 1964, 1963, 1962, 1957, 1946, 1942, 1936, 1931, 1926, 1925, 1922
185 W JULIAN	2013, 2008, 2006, 2001, 2000, 1996, 1991, 1986, 1985, 1982, 1980, 1978, 1975, 1974, 1970, 1968, 1966, 1965, 1964, 1963, 1962, 1960, 1955, 1950, 1946, 1945, 1942, 1940, 1936, 1935, 1931, 1930, 1926, 1925, 1922
186 JULIAN ST W	2013, 2008, 2006, 2001, 2000, 1996, 1991, 1986, 1985, 1982, 1980, 1978, 1975, 1974, 1970, 1968, 1966, 1965, 1964, 1963, 1962, 1960, 1957, 1955, 1950, 1946, 1942, 1936, 1931, 1926
188 JULIAN ST W	2013, 2008, 2006, 2001, 1996, 1991, 1986, 1985, 1982, 1980, 1978, 1975, 1974, 1970, 1968, 1966, 1965, 1964, 1963, 1962, 1960, 1957, 1955, 1950, 1946, 1942, 1936, 1931, 1926
189 JULIAN ST W	2013, 2008, 2006, 2001, 1996, 1991, 1986, 1985, 1982, 1980, 1978, 1975, 1974, 1970, 1968, 1966, 1965, 1964, 1963, 1962, 1960, 1957, 1955, 1950, 1946, 1945, 1942, 1940, 1936, 1935, 1931, 1930, 1926, 1925, 1922
190 BASSETT ST	2013, 2008, 2006, 2001, 2000, 1996, 1991, 1986, 1985, 1982, 1980, 1978, 1975, 1974, 1970, 1968, 1966, 1965, 1964, 1963, 1962, 1960, 1957, 1955, 1950, 1946, 1945, 1942, 1940, 1936, 1931, 1926, 1925, 1922
190 JULIAN ST W	2013, 2008, 2006, 2001, 1996, 1991, 1986, 1985, 1982, 1980, 1978, 1975, 1974, 1970, 1968, 1966, 1965, 1964, 1963, 1962, 1960, 1957, 1955, 1950, 1946, 1942, 1936, 1931, 1926
192 JULIAN ST W	2013, 2008, 2006, 2001, 2000, 1996, 1991, 1986, 1985, 1982, 1980, 1978, 1975, 1974, 1970, 1968, 1966, 1965, 1964, 1963, 1962, 1960, 1957, 1955, 1950, 1946, 1945, 1942, 1940, 1936, 1935, 1931, 1930, 1926

Address Researched	Address Not Identified in Research Source
193 ST JAMES ST W	2013, 2008, 2006, 2001, 2000, 1996, 1991, 1986, 1985, 1982, 1980, 1978, 1975, 1974, 1970, 1968, 1966, 1965, 1964, 1963, 1962, 1960, 1957, 1955, 1950, 1946, 1945, 1942, 1940, 1936, 1935, 1931, 1926, 1925, 1922
194 JULIAN ST W	2013, 2008, 2006, 2001, 2000, 1996, 1991, 1986, 1985, 1982, 1980, 1978, 1975, 1974, 1970, 1968, 1966, 1965, 1964, 1963, 1962, 1960, 1957, 1946, 1942, 1936, 1935, 1931, 1930, 1926, 1925, 1922
195 DEVINE ST	2013, 2008, 2006, 2001, 2000, 1996, 1991, 1986, 1985, 1982, 1980, 1978, 1974, 1968, 1965, 1964, 1962, 1957, 1946, 1942, 1936, 1931, 1926
195 JULIAN ST W	2013, 2008, 2006, 2001, 1996, 1991, 1986, 1985, 1982, 1980, 1978, 1975, 1974, 1970, 1968, 1965, 1964, 1963, 1962, 1957, 1946, 1942, 1936, 1931, 1926
195 ST JAMES ST W	2013, 2008, 2006, 2001, 2000, 1996, 1991, 1986, 1985, 1982, 1980, 1978, 1975, 1974, 1970, 1968, 1965, 1964, 1963, 1962, 1957, 1946, 1942, 1936, 1931, 1926
195 W ST JAMES	2013, 2008, 2006, 2001, 2000, 1996, 1991, 1986, 1985, 1982, 1980, 1978, 1975, 1974, 1970, 1968, 1966, 1965, 1964, 1962, 1960, 1957, 1955, 1950, 1946, 1945, 1942, 1940, 1936, 1935, 1931, 1930, 1926, 1925, 1922
195 W ST JAMES ST	2013, 2008, 2006, 2001, 2000, 1996, 1991, 1986, 1985, 1982, 1980, 1978, 1975, 1974, 1970, 1968, 1966, 1965, 1964, 1963, 1962, 1960, 1955, 1950, 1946, 1945, 1942, 1940, 1936, 1935, 1931, 1930, 1926, 1925, 1922
196 JULIAN ST W	2013, 2008, 2006, 2001, 1996, 1991, 1986, 1985, 1982, 1980, 1978, 1974, 1970, 1968, 1965, 1964, 1963, 1962, 1957, 1950, 1946, 1945, 1942, 1940, 1936, 1931, 1926, 1925, 1922
196 ST JAMES ST W	2013, 2008, 2006, 2001, 1996, 1991, 1986, 1985, 1982, 1980, 1978, 1974, 1968, 1965, 1964, 1963, 1962, 1957, 1946, 1942, 1936, 1931, 1926
196 W ST JAMES	2013, 2008, 2006, 2001, 2000, 1996, 1991, 1986, 1985, 1982, 1980, 1978, 1975, 1974, 1970, 1968, 1966, 1965, 1964, 1962, 1960, 1957, 1955, 1950, 1946, 1945, 1942, 1940, 1936, 1935, 1931, 1930, 1926, 1925, 1922
196 W ST JAMES ST	2013, 2008, 2006, 2001, 2000, 1996, 1991, 1986, 1985, 1982, 1978, 1974, 1970, 1968, 1966, 1965, 1964, 1963, 1962, 1960, 1957, 1955, 1950, 1946, 1945, 1942, 1940, 1936, 1935, 1931, 1930, 1926, 1925, 1922
197 BASSETT ST	2013, 2008, 2006, 2001, 1996, 1986, 1985, 1982, 1980, 1978, 1975, 1974, 1970, 1968, 1966, 1965, 1964, 1963, 1962, 1960, 1957, 1955, 1950, 1946, 1945, 1942, 1940, 1936, 1935, 1931, 1930, 1926, 1925, 1922
198 JULIAN ST W	2013, 2008, 2006, 2001, 2000, 1991, 1986, 1985, 1982, 1980, 1978, 1974, 1968, 1965, 1964, 1963, 1962, 1957, 1946, 1942, 1936, 1931, 1926, 1925, 1922
198 W JULIAN	2013, 2008, 2006, 2001, 2000, 1996, 1991, 1986, 1982, 1980, 1978, 1975, 1974, 1970, 1968, 1966, 1965, 1964, 1963, 1962, 1960, 1957, 1955, 1950, 1946, 1945, 1942, 1940, 1936, 1935, 1931, 1930, 1926, 1925, 1922
199 BASSETT ST	2013, 2008, 2001, 1982, 1978, 1974, 1968, 1965, 1964, 1962, 1955, 1950, 1946, 1945, 1942, 1940, 1936, 1935, 1931, 1930, 1926, 1925, 1922
199 BASSETT ST	2006, 2001, 2000, 1996, 1991, 1986, 1985, 1982, 1980, 1978, 1975, 1974, 1970, 1968, 1966, 1965, 1964, 1963, 1962, 1960, 1957, 1955, 1950, 1946, 1945, 1942, 1940, 1936, 1935, 1931, 1930, 1926, 1925, 1922
201 BASSETT LN	2013, 2008, 2006, 2001, 2000, 1996, 1986, 1985, 1982, 1980, 1978, 1974, 1970, 1968, 1966, 1965, 1964, 1963, 1962, 1960, 1957, 1955, 1950, 1946, 1945, 1942, 1940, 1936, 1935, 1931, 1930, 1926, 1925, 1922
201 BASSETT ST	2013, 2008, 2006, 2001, 1996, 1991, 1982, 1978, 1975, 1974, 1970, 1968, 1966, 1965, 1964, 1962, 1960, 1957, 1955, 1950, 1946, 1945, 1942, 1940, 1936, 1935, 1931, 1930, 1926, 1925, 1922
201 ST JAMES ST W	2013, 2008, 2006, 2001, 2000, 1996, 1991, 1986, 1985, 1982, 1980, 1978, 1975, 1974, 1970, 1968, 1966, 1965, 1964, 1963, 1962, 1960, 1957, 1955, 1950, 1946, 1945, 1942, 1940, 1936, 1931, 1930, 1926, 1925, 1922

Address Researched	Address Not Identified in Research Source
201 TERRAINE ST	2013, 2008, 2006, 2001, 2000, 1996, 1991, 1986, 1982, 1980, 1978, 1975, 1974, 1970, 1968, 1966, 1965, 1964, 1963, 1962, 1960, 1957, 1955, 1950, 1946, 1945, 1942, 1940, 1936, 1935, 1931, 1930, 1926, 1925, 1922
203 ST JAMES ST W	2013, 2008, 2006, 2001, 2000, 1996, 1991, 1986, 1985, 1982, 1980, 1978, 1975, 1974, 1968, 1965, 1964, 1963, 1962, 1957, 1946, 1942, 1936, 1931, 1926
203 W ST JAMES	2013, 2008, 2006, 2001, 2000, 1996, 1991, 1986, 1985, 1982, 1980, 1978, 1975, 1974, 1970, 1968, 1966, 1965, 1964, 1962, 1960, 1957, 1955, 1950, 1946, 1945, 1942, 1940, 1936, 1935, 1931, 1930, 1926, 1925, 1922
204 ST JAMES ST W	2013, 2008, 2006, 2001, 2000, 1996, 1991, 1986, 1985, 1982, 1980, 1978, 1975, 1974, 1968, 1965, 1964, 1963, 1962, 1957, 1946, 1942, 1936, 1931, 1926
204 W ST JAMES	2013, 2008, 2006, 2001, 2000, 1996, 1991, 1986, 1985, 1982, 1980, 1978, 1975, 1974, 1970, 1968, 1966, 1965, 1964, 1962, 1960, 1957, 1955, 1950, 1946, 1945, 1942, 1940, 1936, 1935, 1931, 1930, 1926, 1925, 1922
206 ST JAMES ST W	2013, 2008, 2006, 2001, 2000, 1996, 1991, 1986, 1985, 1982, 1980, 1978, 1974, 1968, 1965, 1964, 1963, 1962, 1957, 1946, 1945, 1942, 1940, 1936, 1935, 1931, 1930, 1926, 1925, 1922
206 W ST JAMES	2013, 2008, 2006, 2001, 2000, 1996, 1991, 1986, 1985, 1982, 1980, 1978, 1975, 1974, 1970, 1968, 1966, 1965, 1964, 1962, 1960, 1957, 1955, 1950, 1946, 1945, 1942, 1940, 1936, 1935, 1931, 1930, 1926, 1925, 1922
206 W ST JAMES ST	2013, 2008, 2006, 2001, 2000, 1996, 1991, 1986, 1985, 1982, 1978, 1975, 1974, 1970, 1968, 1966, 1965, 1964, 1963, 1962, 1960, 1957, 1955, 1950, 1946, 1945, 1942, 1940, 1936, 1935, 1931, 1930, 1926, 1925, 1922
207 ST JAMES ST W	2013, 2008, 2006, 2001, 2000, 1996, 1991, 1986, 1985, 1982, 1980, 1978, 1975, 1974, 1968, 1965, 1964, 1963, 1962, 1957, 1946, 1942, 1936, 1931, 1926
207 W ST JAMES	2013, 2008, 2006, 2001, 2000, 1996, 1991, 1986, 1985, 1982, 1980, 1978, 1975, 1974, 1970, 1968, 1966, 1965, 1964, 1962, 1960, 1957, 1955, 1950, 1946, 1945, 1942, 1940, 1936, 1935, 1931, 1930, 1926, 1925, 1922
208 ST JAMES ST W	2013, 2008, 2006, 2001, 2000, 1996, 1991, 1986, 1985, 1982, 1980, 1978, 1974, 1968, 1965, 1964, 1963, 1962, 1957, 1946, 1942, 1936, 1931, 1926
208 W ST JAMES	2013, 2008, 2006, 2001, 2000, 1996, 1991, 1986, 1985, 1982, 1980, 1978, 1975, 1974, 1970, 1968, 1966, 1965, 1964, 1962, 1960, 1957, 1955, 1950, 1946, 1945, 1942, 1940, 1936, 1935, 1931, 1930, 1926, 1925, 1922
208 W ST JAMES ST	2013, 2008, 2006, 2001, 2000, 1996, 1991, 1986, 1985, 1982, 1980, 1978, 1974, 1970, 1968, 1966, 1965, 1964, 1963, 1962, 1960, 1955, 1950, 1946, 1945, 1942, 1940, 1936, 1935, 1931, 1930, 1926, 1925, 1922
210 ST JAMES ST W	2013, 2008, 2006, 2001, 2000, 1996, 1991, 1986, 1985, 1982, 1980, 1978, 1974, 1968, 1965, 1964, 1963, 1962, 1957, 1946, 1942, 1940, 1936, 1935, 1931, 1930, 1926, 1925, 1922
210 W ST JAMES	2013, 2008, 2006, 2001, 2000, 1996, 1991, 1986, 1985, 1982, 1980, 1978, 1975, 1974, 1970, 1968, 1966, 1965, 1964, 1962, 1960, 1957, 1955, 1950, 1946, 1945, 1942, 1940, 1936, 1935, 1931, 1930, 1926, 1925, 1922
210 W ST JAMES ST	2013, 2008, 2006, 2001, 2000, 1996, 1991, 1986, 1985, 1982, 1980, 1978, 1974, 1970, 1968, 1966, 1965, 1964, 1963, 1962, 1960, 1957, 1955, 1950, 1946, 1945, 1942, 1940, 1936, 1935, 1931, 1930, 1926, 1925, 1922
211 ST JAMES ST W	2013, 2008, 2006, 2001, 2000, 1996, 1991, 1986, 1985, 1982, 1980, 1978, 1974, 1968, 1965, 1964, 1963, 1962, 1957, 1946, 1942, 1936, 1931, 1926
211 W ST JAMES	2013, 2008, 2006, 2001, 2000, 1996, 1991, 1986, 1985, 1982, 1980, 1978, 1975, 1974, 1970, 1968, 1966, 1965, 1964, 1962, 1960, 1957, 1955, 1950, 1946, 1945, 1942, 1940, 1936, 1935, 1931, 1930, 1926, 1925, 1922

Address Researched	Address Not Identified in Research Source
211 W ST JAMES ST	2013, 2008, 2006, 2001, 2000, 1996, 1991, 1986, 1985, 1982, 1980, 1978, 1975, 1974, 1970, 1968, 1966, 1965, 1964, 1963, 1962, 1960, 1955, 1950, 1946, 1945, 1942, 1940, 1936, 1935, 1931, 1930, 1926, 1925, 1922
212 ST JAMES ST W	2013, 2008, 2006, 2001, 2000, 1996, 1991, 1986, 1985, 1982, 1980, 1978, 1974, 1968, 1965, 1964, 1963, 1962, 1957, 1946, 1942, 1940, 1936, 1931, 1926
212 W ST JAMES	2013, 2008, 2006, 2001, 2000, 1996, 1991, 1986, 1985, 1982, 1980, 1978, 1975, 1974, 1970, 1968, 1966, 1965, 1964, 1962, 1960, 1955, 1950, 1946, 1945, 1942, 1940, 1936, 1935, 1931, 1930, 1926, 1925, 1922
212 W ST JAMES ST	2013, 2008, 2006, 2001, 2000, 1996, 1991, 1986, 1985, 1982, 1980, 1978, 1975, 1974, 1970, 1968, 1966, 1965, 1964, 1963, 1962, 1960, 1955, 1950, 1946, 1945, 1942, 1940, 1936, 1935, 1931, 1930, 1926, 1925, 1922
214 ST JAMES ST W	2013, 2008, 2006, 2001, 2000, 1996, 1991, 1986, 1985, 1982, 1980, 1978, 1975, 1974, 1968, 1965, 1964, 1963, 1962, 1957, 1946, 1942, 1936, 1931, 1926
214 W ST JAMES	2013, 2008, 2006, 2001, 2000, 1996, 1991, 1986, 1985, 1982, 1980, 1978, 1975, 1974, 1970, 1968, 1966, 1965, 1964, 1962, 1960, 1957, 1955, 1950, 1946, 1945, 1942, 1940, 1936, 1935, 1931, 1930, 1926, 1925, 1922
214 W ST JAMES ST	2013, 2008, 2006, 2001, 2000, 1996, 1991, 1986, 1985, 1982, 1980, 1978, 1975, 1974, 1970, 1968, 1966, 1965, 1964, 1963, 1962, 1960, 1955, 1950, 1946, 1945, 1942, 1940, 1936, 1935, 1931, 1930, 1926, 1925, 1922
215 BASSETT ST	2013, 2008, 2006, 2001, 2000, 1996, 1991, 1986, 1985, 1982, 1980, 1978, 1974, 1968, 1965, 1964, 1962, 1957, 1946, 1942, 1940, 1936, 1935, 1931, 1930, 1926, 1925, 1922
215 ST JAMES ST W	2013, 2008, 2006, 2001, 2000, 1996, 1991, 1986, 1985, 1982, 1980, 1978, 1975, 1974, 1970, 1968, 1965, 1964, 1963, 1962, 1957, 1946, 1942, 1936, 1931, 1926
215 W ST JAMES	2013, 2008, 2006, 2001, 2000, 1996, 1991, 1986, 1985, 1982, 1980, 1978, 1975, 1974, 1970, 1968, 1966, 1965, 1964, 1962, 1960, 1957, 1955, 1950, 1946, 1945, 1942, 1940, 1936, 1935, 1931, 1930, 1926, 1925, 1922
216 ST JAMES ST W	2013, 2008, 2006, 2001, 2000, 1996, 1991, 1986, 1985, 1982, 1980, 1978, 1975, 1974, 1968, 1965, 1964, 1963, 1962, 1957, 1950, 1946, 1945, 1942, 1940, 1936, 1935, 1931, 1930, 1926, 1925, 1922
216 W ST JAMES	2013, 2008, 2006, 2001, 2000, 1996, 1991, 1986, 1985, 1982, 1980, 1978, 1975, 1974, 1970, 1968, 1966, 1965, 1964, 1962, 1960, 1955, 1950, 1946, 1945, 1942, 1940, 1936, 1935, 1931, 1930, 1926, 1925, 1922
216 W ST JAMES ST	2013, 2008, 2006, 2001, 2000, 1996, 1991, 1986, 1985, 1982, 1980, 1978, 1975, 1974, 1970, 1968, 1966, 1965, 1964, 1963, 1962, 1960, 1955, 1950, 1946, 1945, 1942, 1940, 1936, 1935, 1931, 1930, 1926, 1925, 1922
217 JULIAN ST W	2013, 2008, 2006, 2001, 2000, 1996, 1991, 1986, 1985, 1982, 1980, 1978, 1974, 1968, 1965, 1964, 1963, 1962, 1957, 1946, 1942, 1936, 1931, 1926, 1925, 1922
217 W JULIAN	2013, 2008, 2006, 2001, 2000, 1996, 1991, 1986, 1985, 1982, 1978, 1975, 1974, 1970, 1968, 1966, 1965, 1964, 1963, 1962, 1960, 1955, 1950, 1946, 1945, 1942, 1940, 1936, 1935, 1931, 1930, 1926, 1925, 1922
217 W JULIAN ST	2013, 2008, 2006, 2001, 2000, 1996, 1991, 1986, 1982, 1978, 1974, 1970, 1968, 1966, 1965, 1964, 1962, 1960, 1955, 1950, 1946, 1945, 1942, 1940, 1936, 1935, 1931, 1930, 1926, 1925, 1922
218 ST JAMES ST W	2013, 2008, 2006, 2001, 2000, 1996, 1991, 1986, 1985, 1982, 1980, 1978, 1974, 1968, 1965, 1964, 1963, 1962, 1957, 1950, 1946, 1945, 1942, 1940, 1936, 1935, 1931, 1930, 1926, 1925, 1922
218 W ST JAMES	2013, 2008, 2006, 2001, 2000, 1996, 1991, 1986, 1985, 1982, 1980, 1978, 1975, 1974, 1970, 1968, 1966, 1965, 1964, 1962, 1960, 1957, 1955, 1950, 1946, 1945, 1942, 1940, 1936, 1935, 1931, 1930, 1926, 1925, 1922

Address Researched	Address Not Identified in Research Source
218 W ST JAMES ST	2013, 2008, 2006, 2001, 2000, 1996, 1991, 1986, 1985, 1982, 1980, 1978, 1975, 1974, 1970, 1968, 1966, 1965, 1964, 1963, 1962, 1960, 1955, 1950, 1946, 1945, 1942, 1940, 1936, 1935, 1931, 1930, 1926, 1925, 1922
219 JULIAN ST W	2013, 2008, 2006, 2001, 2000, 1996, 1991, 1986, 1985, 1982, 1980, 1978, 1974, 1968, 1965, 1964, 1963, 1962, 1957, 1950, 1946, 1945, 1942, 1940, 1936, 1935, 1931, 1930, 1926, 1925, 1922
219 W JULIAN	2013, 2008, 2006, 2001, 2000, 1996, 1991, 1986, 1985, 1982, 1980, 1978, 1975, 1974, 1970, 1968, 1966, 1965, 1964, 1963, 1962, 1960, 1955, 1950, 1946, 1945, 1942, 1940, 1936, 1935, 1931, 1930, 1926, 1925, 1922
219 W JULIAN ST	2013, 2008, 2006, 2001, 2000, 1996, 1991, 1986, 1985, 1982, 1980, 1978, 1975, 1974, 1970, 1968, 1966, 1965, 1964, 1963, 1962, 1960, 1955, 1950, 1946, 1945, 1942, 1940, 1936, 1935, 1931, 1930, 1926, 1925, 1922
220 ST JAMES ST W	2013, 2008, 2006, 2001, 2000, 1996, 1991, 1986, 1985, 1982, 1980, 1978, 1974, 1968, 1965, 1964, 1963, 1962, 1957, 1946, 1942, 1936, 1931, 1926
220 W ST JAMES	2013, 2008, 2006, 2001, 2000, 1996, 1991, 1986, 1985, 1982, 1980, 1978, 1975, 1974, 1970, 1968, 1966, 1965, 1964, 1962, 1960, 1957, 1955, 1950, 1946, 1945, 1942, 1940, 1936, 1935, 1931, 1930, 1926, 1925, 1922
220 W ST JAMES ST	2013, 2008, 2006, 2001, 2000, 1996, 1991, 1986, 1985, 1982, 1980, 1978, 1974, 1970, 1968, 1966, 1965, 1964, 1963, 1962, 1960, 1957, 1955, 1950, 1946, 1945, 1942, 1940, 1936, 1935, 1931, 1930, 1926, 1925, 1922
221 JULIAN ST W	2013, 2008, 2006, 2001, 2000, 1996, 1991, 1986, 1985, 1982, 1980, 1978, 1974, 1968, 1965, 1964, 1963, 1962, 1957, 1955, 1950, 1946, 1945, 1942, 1940, 1936, 1935, 1931, 1930, 1926, 1925, 1922
221 ST JAMES ST W	2013, 2008, 2006, 2001, 2000, 1996, 1991, 1986, 1985, 1982, 1980, 1978, 1974, 1968, 1965, 1964, 1963, 1962, 1957, 1946, 1942, 1936, 1931, 1926
221 TERRAINE ST	2013, 2008, 2006, 2001, 2000, 1996, 1991, 1986, 1985, 1982, 1980, 1978, 1975, 1974, 1968, 1965, 1964, 1962, 1946, 1942, 1936, 1931, 1926
221 W JULIAN	2013, 2008, 2006, 2001, 2000, 1996, 1991, 1986, 1985, 1982, 1980, 1978, 1975, 1974, 1970, 1968, 1966, 1965, 1964, 1963, 1962, 1960, 1955, 1950, 1946, 1945, 1942, 1940, 1936, 1935, 1931, 1930, 1926, 1925, 1922
221 W JULIAN ST	2013, 2008, 2006, 2001, 2000, 1996, 1991, 1986, 1985, 1982, 1980, 1978, 1974, 1970, 1968, 1966, 1965, 1964, 1962, 1960, 1955, 1950, 1946, 1945, 1942, 1940, 1936, 1935, 1931, 1930, 1926, 1925, 1922
221 W ST JAMES	2013, 2008, 2006, 2001, 2000, 1996, 1991, 1986, 1985, 1982, 1980, 1978, 1975, 1974, 1970, 1968, 1966, 1965, 1964, 1962, 1960, 1955, 1950, 1946, 1945, 1942, 1940, 1936, 1935, 1931, 1930, 1926, 1922
221 W ST JAMES ST	2013, 2008, 2006, 2001, 2000, 1996, 1991, 1986, 1985, 1982, 1980, 1978, 1975, 1974, 1970, 1968, 1966, 1965, 1964, 1963, 1962, 1960, 1955, 1950, 1946, 1945, 1942, 1940, 1936, 1935, 1931, 1930, 1926, 1925, 1922
223 JULIAN ST W	2013, 2008, 2006, 2001, 2000, 1996, 1991, 1986, 1985, 1982, 1980, 1978, 1975, 1974, 1970, 1968, 1966, 1965, 1964, 1963, 1962, 1960, 1957, 1955, 1950, 1946, 1945, 1942, 1940, 1936, 1935, 1931, 1930, 1926, 1925
223 TERRAINE ST	2013, 2008, 2006, 2001, 2000, 1996, 1991, 1986, 1985, 1982, 1980, 1978, 1975, 1974, 1968, 1965, 1964, 1962, 1946, 1942, 1936, 1931, 1926
224 ST JAMES ST W	2013, 2008, 2006, 2001, 2000, 1996, 1991, 1986, 1985, 1982, 1980, 1978, 1975, 1974, 1970, 1968, 1965, 1964, 1963, 1962, 1957, 1946, 1942, 1936, 1931, 1926
224 W ST JAMES	2013, 2008, 2006, 2001, 2000, 1996, 1991, 1986, 1985, 1982, 1980, 1978, 1975, 1974, 1970, 1968, 1966, 1965, 1964, 1962, 1960, 1957, 1955, 1950, 1946, 1945, 1942, 1940, 1936, 1935, 1931, 1930, 1926, 1925, 1922

Address Researched	Address Not Identified in Research Source
224 W ST JAMES ST	2013, 2008, 2006, 2001, 2000, 1996, 1991, 1986, 1985, 1982, 1980, 1978, 1975, 1974, 1970, 1968, 1966, 1965, 1964, 1963, 1962, 1960, 1955, 1950, 1946, 1945, 1942, 1940, 1936, 1935, 1931, 1930, 1926, 1925, 1922
225 BASSETT ST	2013, 2008, 2006, 2001, 2000, 1996, 1991, 1986, 1985, 1982, 1980, 1978, 1975, 1974, 1970, 1968, 1966, 1965, 1964, 1963, 1962, 1960, 1957, 1955, 1950, 1946, 1945, 1942, 1940, 1936, 1931, 1930, 1926, 1925, 1922
225 JULIAN ST W	2013, 2008, 2006, 2001, 2000, 1996, 1991, 1986, 1985, 1982, 1980, 1978, 1975, 1974, 1970, 1968, 1966, 1965, 1964, 1963, 1962, 1957, 1955, 1950, 1946, 1945, 1942, 1940, 1936, 1935, 1931, 1930, 1926, 1925, 1922
225 ST JAMES ST W	2013, 2008, 2006, 2001, 2000, 1996, 1991, 1986, 1985, 1982, 1980, 1978, 1975, 1974, 1968, 1965, 1964, 1963, 1962, 1957, 1946, 1942, 1936, 1931, 1926
225 TERRAINE ST	2013, 2008, 2006, 2001, 2000, 1996, 1991, 1986, 1985, 1982, 1980, 1978, 1975, 1974, 1968, 1965, 1964, 1962, 1946, 1942, 1936, 1931, 1926
225 W ST JAMES	2013, 2008, 2006, 2001, 2000, 1996, 1991, 1986, 1985, 1982, 1980, 1978, 1975, 1974, 1970, 1968, 1966, 1965, 1964, 1962, 1960, 1955, 1950, 1946, 1945, 1942, 1940, 1936, 1935, 1931, 1930, 1926, 1925, 1922
226 TERRAINE ST	2013, 2008, 2006, 2001, 2000, 1996, 1991, 1986, 1985, 1982, 1980, 1978, 1974, 1968, 1965, 1964, 1963, 1962, 1957, 1946, 1942, 1936, 1931, 1926
227 TERRAINE ST	2013, 2008, 2006, 2001, 2000, 1996, 1991, 1986, 1985, 1982, 1980, 1978, 1975, 1974, 1968, 1965, 1964, 1962, 1957, 1946, 1942, 1936, 1931, 1926
228 ST JAMES ST W	2013, 2008, 2006, 2001, 2000, 1996, 1991, 1986, 1985, 1982, 1980, 1978, 1974, 1968, 1965, 1964, 1963, 1962, 1957, 1946, 1942, 1936, 1931, 1926
228 W ST JAMES	2013, 2008, 2006, 2001, 2000, 1996, 1991, 1986, 1985, 1982, 1980, 1978, 1975, 1974, 1970, 1968, 1966, 1965, 1964, 1962, 1960, 1957, 1955, 1950, 1946, 1945, 1942, 1940, 1936, 1935, 1931, 1930, 1926, 1925, 1922
228 W ST JAMES ST	2013, 2008, 2006, 2001, 2000, 1996, 1991, 1986, 1985, 1982, 1980, 1978, 1974, 1970, 1968, 1966, 1965, 1964, 1963, 1962, 1960, 1955, 1950, 1946, 1945, 1942, 1940, 1936, 1935, 1931, 1930, 1926, 1925, 1922
229 JULIAN ST W	2013, 2008, 2006, 2001, 2000, 1996, 1991, 1986, 1985, 1982, 1980, 1978, 1975, 1974, 1970, 1968, 1966, 1965, 1964, 1963, 1962, 1960, 1957, 1955, 1950, 1946, 1945, 1942, 1936, 1931, 1926, 1922
229 N SAN PEDRO	2013, 2008, 2006, 2001, 2000, 1996, 1991, 1986, 1985, 1982, 1980, 1978, 1975, 1974, 1970, 1968, 1966, 1965, 1964, 1962, 1960, 1957, 1955, 1950, 1946, 1945, 1942, 1940, 1936, 1935, 1931, 1930, 1926, 1925, 1922
229 SAN PEDRO ST N	2013, 2008, 2006, 2001, 2000, 1996, 1991, 1986, 1985, 1982, 1980, 1978, 1974, 1968, 1965, 1964, 1963, 1962, 1957, 1946, 1942, 1936, 1931, 1926
229 ST JAMES ST W	2013, 2008, 2006, 2001, 2000, 1996, 1991, 1986, 1985, 1982, 1980, 1978, 1975, 1974, 1968, 1965, 1964, 1963, 1962, 1957, 1946, 1942, 1936, 1931, 1926
229 W ST JAMES	2013, 2008, 2006, 2001, 2000, 1996, 1991, 1986, 1985, 1982, 1980, 1978, 1975, 1974, 1970, 1968, 1966, 1965, 1964, 1962, 1960, 1957, 1955, 1950, 1946, 1945, 1942, 1940, 1936, 1935, 1931, 1930, 1926, 1925, 1922
229 W ST JAMES ST	2013, 2008, 2006, 2001, 2000, 1996, 1991, 1986, 1985, 1982, 1980, 1978, 1975, 1974, 1970, 1968, 1966, 1965, 1964, 1963, 1962, 1960, 1955, 1950, 1946, 1945, 1942, 1940, 1936, 1935, 1931, 1930, 1926, 1925, 1922
230 BASSETT ST	2013, 2008, 2006, 2001, 1996, 1991, 1986, 1985, 1982, 1980, 1978, 1974, 1968, 1965, 1964, 1962, 1957, 1946, 1942, 1936, 1931, 1926, 1925, 1922
230 N SAN PEDRO	2013, 2008, 2006, 2001, 2000, 1996, 1991, 1986, 1985, 1982, 1980, 1978, 1975, 1974, 1970, 1968, 1966, 1965, 1964, 1962, 1960, 1955, 1950, 1946, 1945, 1942, 1940, 1936, 1935, 1931, 1930, 1926, 1925, 1922

Address Researched	Address Not Identified in Research Source
230 N SAN PEDRO ST	2013, 2008, 2006, 2001, 2000, 1996, 1991, 1986, 1985, 1982, 1980, 1978, 1975, 1974, 1970, 1968, 1966, 1965, 1964, 1963, 1962, 1960, 1955, 1950, 1946, 1945, 1942, 1940, 1936, 1935, 1931, 1930, 1926, 1925, 1922
230 SAN PEDRO ST N	2013, 2008, 2006, 2001, 2000, 1996, 1991, 1986, 1985, 1982, 1980, 1978, 1975, 1974, 1968, 1965, 1964, 1963, 1962, 1957, 1946, 1942, 1936, 1931, 1926
230 ST JAMES ST W	2013, 2008, 2006, 2001, 2000, 1996, 1991, 1986, 1985, 1982, 1980, 1978, 1975, 1974, 1968, 1965, 1964, 1963, 1962, 1957, 1946, 1942, 1936, 1931, 1926
230 TERRAINE ST	2013, 2008, 2006, 2001, 2000, 1996, 1991, 1986, 1985, 1982, 1980, 1978, 1975, 1974, 1968, 1965, 1964, 1963, 1962, 1957, 1955, 1946, 1942, 1936, 1931, 1926
230 W ST JAMES	2013, 2008, 2006, 2001, 2000, 1996, 1991, 1986, 1985, 1982, 1980, 1978, 1975, 1974, 1970, 1968, 1966, 1965, 1964, 1962, 1960, 1955, 1950, 1946, 1945, 1942, 1940, 1936, 1935, 1931, 1930, 1926, 1925, 1922
230 W ST JAMES ST	2013, 2008, 2006, 2001, 2000, 1996, 1991, 1986, 1985, 1982, 1980, 1978, 1975, 1974, 1970, 1968, 1966, 1965, 1964, 1963, 1962, 1960, 1955, 1950, 1946, 1945, 1942, 1940, 1936, 1935, 1931, 1930, 1926, 1925, 1922
231 N SAN PEDRO	2013, 2008, 2006, 2001, 2000, 1996, 1991, 1986, 1985, 1982, 1980, 1978, 1975, 1974, 1970, 1968, 1966, 1965, 1964, 1962, 1960, 1955, 1950, 1946, 1945, 1942, 1940, 1936, 1935, 1931, 1930, 1926, 1925, 1922
231 N SAN PEDRO ST	2013, 2008, 2006, 2001, 2000, 1996, 1991, 1986, 1985, 1982, 1980, 1978, 1975, 1974, 1970, 1968, 1966, 1965, 1964, 1963, 1962, 1960, 1955, 1950, 1946, 1945, 1942, 1940, 1936, 1935, 1931, 1930, 1926, 1925, 1922
231 SAN PEDRO ST N	2013, 2008, 2006, 2001, 1996, 1991, 1986, 1985, 1982, 1980, 1978, 1974, 1968, 1965, 1964, 1963, 1962, 1957, 1946, 1942, 1936, 1931, 1926
231 ST JAMES ST W	2013, 2008, 2006, 2001, 2000, 1996, 1991, 1986, 1985, 1982, 1980, 1978, 1975, 1974, 1968, 1965, 1964, 1963, 1962, 1957, 1946, 1942, 1936, 1931, 1926
231 W ST JAMES	2013, 2008, 2006, 2001, 2000, 1996, 1991, 1986, 1985, 1982, 1980, 1978, 1975, 1974, 1970, 1968, 1966, 1965, 1964, 1962, 1960, 1955, 1950, 1946, 1945, 1942, 1940, 1936, 1935, 1931, 1930, 1926, 1925, 1922
231 W ST JAMES ST	2013, 2008, 2006, 2001, 2000, 1996, 1991, 1986, 1985, 1982, 1980, 1978, 1975, 1974, 1970, 1968, 1966, 1965, 1964, 1963, 1962, 1960, 1955, 1950, 1946, 1945, 1942, 1940, 1936, 1935, 1931, 1930, 1926, 1925, 1922
232 ST JAMES ST W	2013, 2008, 2006, 2001, 2000, 1996, 1991, 1986, 1985, 1982, 1980, 1978, 1975, 1974, 1968, 1965, 1964, 1963, 1962, 1957, 1946, 1942, 1936, 1931, 1926
232 W ST JAMES	2013, 2008, 2006, 2001, 2000, 1996, 1991, 1986, 1985, 1982, 1980, 1978, 1975, 1974, 1970, 1968, 1966, 1965, 1964, 1962, 1960, 1955, 1950, 1946, 1945, 1942, 1940, 1936, 1935, 1931, 1930, 1926, 1925, 1922
232 W ST JAMES ST	2013, 2008, 2006, 2001, 2000, 1996, 1991, 1986, 1985, 1982, 1980, 1978, 1975, 1974, 1970, 1968, 1966, 1965, 1964, 1963, 1962, 1960, 1955, 1950, 1946, 1945, 1942, 1940, 1936, 1935, 1931, 1930, 1926, 1925, 1922
233 ST JAMES ST W	2013, 2008, 2006, 2001, 2000, 1996, 1991, 1986, 1985, 1982, 1980, 1978, 1975, 1974, 1968, 1965, 1964, 1963, 1962, 1957, 1946, 1942, 1936, 1931, 1926
233 W ST JAMES	2013, 2008, 2006, 2001, 2000, 1996, 1991, 1986, 1985, 1982, 1980, 1978, 1975, 1974, 1970, 1968, 1966, 1965, 1964, 1962, 1960, 1957, 1955, 1950, 1946, 1945, 1942, 1940, 1936, 1935, 1931, 1930, 1926, 1925, 1922
233 W ST JAMES ST	2013, 2008, 2006, 2001, 2000, 1996, 1991, 1986, 1985, 1982, 1980, 1978, 1975, 1974, 1970, 1968, 1966, 1965, 1964, 1963, 1962, 1960, 1955, 1950, 1946, 1945, 1942, 1940, 1936, 1935, 1931, 1930, 1926, 1925, 1922
234 ST JAMES ST W	2013, 2008, 2006, 2001, 2000, 1996, 1991, 1986, 1985, 1982, 1980, 1978, 1975, 1974, 1968, 1965, 1964, 1963, 1962, 1957, 1946, 1942, 1936, 1931, 1926
234 TERRAINE ST	2013, 2008, 2006, 2001, 2000, 1996, 1991, 1986, 1985, 1982, 1980, 1978, 1974, 1968, 1965, 1964, 1962, 1946, 1942, 1936, 1931, 1926

Address Researched	Address Not Identified in Research Source
234 W ST JAMES	2013, 2008, 2006, 2001, 2000, 1996, 1991, 1986, 1985, 1982, 1980, 1978, 1975, 1974, 1970, 1968, 1966, 1965, 1964, 1962, 1960, 1955, 1950, 1946, 1945, 1942, 1940, 1936, 1935, 1931, 1930, 1926, 1925, 1922
234 W ST JAMES ST	2013, 2008, 2006, 2001, 2000, 1996, 1991, 1986, 1985, 1982, 1980, 1978, 1975, 1974, 1970, 1968, 1966, 1965, 1964, 1963, 1962, 1960, 1955, 1950, 1946, 1945, 1942, 1940, 1936, 1935, 1931, 1930, 1926, 1925, 1922
235 E JULIAN ST	2006, 2001, 2000, 1996, 1991, 1986, 1985, 1982, 1980, 1978, 1975, 1974, 1970, 1968, 1966, 1965, 1964, 1963, 1962, 1960, 1957, 1955, 1950, 1946, 1945, 1942, 1940, 1936, 1935, 1931, 1930, 1926, 1925, 1922
235 ST JAMES ST W	2013, 2008, 2006, 2001, 2000, 1996, 1991, 1986, 1985, 1982, 1980, 1978, 1975, 1974, 1968, 1965, 1964, 1963, 1962, 1957, 1946, 1942, 1936, 1931, 1926
235 W ST JAMES	2013, 2008, 2006, 2001, 2000, 1996, 1991, 1986, 1985, 1982, 1980, 1978, 1975, 1974, 1970, 1968, 1966, 1965, 1964, 1963, 1962, 1960, 1955, 1950, 1946, 1945, 1942, 1940, 1936, 1935, 1931, 1930, 1926, 1925, 1922
235 W ST JAMES ST	2013, 2008, 2006, 2001, 2000, 1996, 1991, 1986, 1985, 1982, 1980, 1978, 1975, 1974, 1970, 1968, 1966, 1965, 1964, 1963, 1962, 1960, 1955, 1950, 1946, 1945, 1942, 1940, 1936, 1935, 1931, 1930, 1926, 1925, 1922
238 JULIAN ST W	2013, 2008, 2006, 2001, 2000, 1996, 1991, 1986, 1985, 1982, 1980, 1978, 1975, 1974, 1970, 1968, 1966, 1965, 1964, 1963, 1962, 1960, 1957, 1955, 1950, 1946, 1945, 1942, 1940, 1936, 1935, 1931, 1930, 1926, 1925
240 BASSETT LN	2013, 2008, 2006, 2001, 2000, 1996, 1991, 1986, 1985, 1982, 1980, 1978, 1975, 1974, 1970, 1968, 1966, 1965, 1964, 1963, 1962, 1960, 1955, 1950, 1946, 1945, 1942, 1940, 1936, 1935, 1931, 1930, 1926, 1925, 1922
240 BASSETT ST	2013, 2008, 2006, 2001, 2000, 1996, 1991, 1986, 1985, 1982, 1980, 1978, 1975, 1974, 1970, 1968, 1966, 1965, 1964, 1962, 1960, 1957, 1955, 1950, 1946, 1942, 1940, 1936, 1931, 1926, 1925, 1922
240 JULIAN ST W	2013, 2008, 2006, 2001, 2000, 1996, 1991, 1986, 1985, 1982, 1980, 1978, 1975, 1974, 1970, 1968, 1966, 1965, 1964, 1963, 1962, 1960, 1957, 1950, 1946, 1945, 1942, 1940, 1936, 1935, 1931, 1930, 1926, 1925, 1922
240 SAN PEDRO ST N	2013, 2008, 2006, 2001, 2000, 1996, 1991, 1986, 1985, 1982, 1980, 1978, 1975, 1974, 1970, 1968, 1966, 1965, 1964, 1963, 1962, 1960, 1957, 1955, 1950, 1946, 1945, 1942, 1940, 1936, 1935, 1931, 1926
241 JULIAN ST W	2013, 2008, 2006, 2001, 2000, 1996, 1991, 1986, 1985, 1982, 1980, 1978, 1974, 1970, 1968, 1966, 1965, 1964, 1963, 1962, 1960, 1957, 1955, 1946, 1942, 1940, 1936, 1935, 1931, 1930, 1926, 1925, 1922
249 N SAN PEDRO	2013, 2008, 2006, 2001, 2000, 1996, 1991, 1986, 1985, 1982, 1980, 1978, 1975, 1974, 1970, 1968, 1966, 1965, 1964, 1963, 1962, 1960, 1955, 1950, 1946, 1945, 1942, 1940, 1936, 1935, 1931, 1930, 1926, 1925, 1922
249 SAN PEDRO ST N	2013, 2008, 2006, 2001, 2000, 1996, 1991, 1986, 1985, 1982, 1980, 1978, 1975, 1974, 1968, 1965, 1964, 1963, 1962, 1957, 1946, 1942, 1936, 1931, 1926
249 ST JAMES ST W	2013, 2008, 2006, 2001, 2000, 1996, 1991, 1986, 1985, 1982, 1980, 1978, 1975, 1974, 1968, 1965, 1964, 1963, 1962, 1957, 1946, 1942, 1936, 1931, 1926
249 W ST JAMES	2013, 2008, 2006, 2001, 2000, 1996, 1991, 1986, 1985, 1982, 1980, 1978, 1975, 1974, 1970, 1968, 1966, 1965, 1964, 1962, 1960, 1957, 1955, 1950, 1946, 1945, 1942, 1940, 1936, 1935, 1931, 1930, 1926, 1925, 1922
250 BASSETT LN	2013, 2008, 2006, 2001, 2000, 1996, 1991, 1986, 1985, 1982, 1980, 1978, 1975, 1974, 1970, 1968, 1966, 1965, 1964, 1963, 1962, 1960, 1955, 1950, 1946, 1945, 1942, 1940, 1936, 1935, 1931, 1930, 1926, 1925, 1922
250 BASSETT ST	2013, 2008, 2006, 2001, 2000, 1996, 1991, 1986, 1985, 1982, 1980, 1978, 1975, 1974, 1968, 1965, 1964, 1963, 1962, 1957, 1955, 1950, 1946, 1942, 1936, 1931, 1930, 1926, 1925, 1922

Address Researched	Address Not Identified in Research Source
250 JULIAN ST W	2013, 2008, 2006, 2001, 2000, 1996, 1991, 1986, 1985, 1982, 1980, 1978, 1975, 1974, 1970, 1968, 1965, 1964, 1963, 1962, 1960, 1957, 1955, 1950, 1946, 1945, 1942, 1940, 1936, 1935, 1931, 1930, 1926, 1925, 1922
252 JULIAN ST W	2013, 2008, 2006, 2001, 2000, 1996, 1991, 1986, 1985, 1982, 1980, 1978, 1975, 1974, 1970, 1968, 1966, 1965, 1964, 1963, 1962, 1957, 1955, 1950, 1946, 1942, 1940, 1936, 1935, 1931, 1930, 1926, 1922
252 W JULIAN	2013, 2008, 2006, 2001, 2000, 1996, 1991, 1986, 1985, 1982, 1980, 1978, 1975, 1974, 1970, 1968, 1966, 1965, 1964, 1963, 1962, 1960, 1955, 1950, 1946, 1945, 1942, 1940, 1936, 1935, 1931, 1930, 1926, 1925, 1922
252 W JULIAN ST	2013, 2008, 2006, 2001, 2000, 1996, 1991, 1986, 1985, 1982, 1980, 1978, 1975, 1974, 1970, 1968, 1966, 1965, 1964, 1963, 1962, 1960, 1955, 1950, 1946, 1945, 1942, 1940, 1936, 1935, 1931, 1930, 1926, 1925, 1922
253 SAN PEDRO ST N	2013, 2008, 2006, 2001, 2000, 1996, 1991, 1986, 1985, 1982, 1980, 1978, 1975, 1974, 1970, 1968, 1966, 1965, 1964, 1963, 1962, 1960, 1957, 1955, 1946, 1945, 1942, 1940, 1936, 1935, 1931, 1930, 1926, 1925, 1922
254 JULIAN ST W	2013, 2008, 2006, 2001, 2000, 1996, 1991, 1986, 1985, 1982, 1980, 1978, 1974, 1968, 1966, 1965, 1964, 1963, 1962, 1957, 1955, 1950, 1946, 1945, 1942, 1936, 1935, 1931, 1926, 1925, 1922
255 BASSETT ST	2013, 2008, 2006, 2001, 1996, 1991, 1986, 1985, 1982, 1980, 1978, 1974, 1968, 1965, 1964, 1963, 1962, 1946, 1942, 1936, 1935, 1931, 1926, 1925, 1922
255 JULIAN ST W	2013, 2008, 2006, 2001, 1991, 1986, 1985, 1982, 1980, 1978, 1975, 1974, 1970, 1968, 1966, 1965, 1964, 1963, 1962, 1960, 1957, 1955, 1950, 1946, 1945, 1942, 1940, 1936, 1935, 1931, 1930, 1926, 1925, 1922
255 W JULIAN	2013, 2008, 2006, 2001, 2000, 1996, 1991, 1985, 1982, 1980, 1978, 1975, 1974, 1970, 1968, 1966, 1965, 1964, 1963, 1962, 1960, 1957, 1955, 1950, 1946, 1945, 1942, 1940, 1936, 1935, 1931, 1930, 1926, 1925, 1922
255 W JULIAN ST	2013, 2008, 2001, 2000, 1996, 1985, 1982, 1980, 1978, 1975, 1974, 1970, 1968, 1966, 1965, 1964, 1963, 1962, 1960, 1957, 1955, 1950, 1946, 1945, 1942, 1940, 1936, 1935, 1931, 1930, 1926, 1925, 1922
255 W JULIAN ST	2006, 2001, 2000, 1996, 1991, 1986, 1985, 1982, 1980, 1978, 1975, 1974, 1970, 1968, 1966, 1965, 1964, 1963, 1962, 1960, 1957, 1955, 1950, 1946, 1945, 1942, 1940, 1936, 1935, 1931, 1930, 1926, 1925, 1922
259 JULIAN ST W	2013, 2008, 2006, 2001, 2000, 1996, 1991, 1986, 1985, 1982, 1980, 1978, 1975, 1974, 1968, 1965, 1964, 1963, 1962, 1957, 1946, 1945, 1942, 1940, 1936, 1935, 1931, 1930, 1926, 1925, 1922
260 BASSETT ST	2013, 2008, 2006, 2001, 2000, 1996, 1991, 1986, 1985, 1982, 1980, 1978, 1975, 1974, 1970, 1968, 1966, 1965, 1964, 1963, 1962, 1960, 1957, 1955, 1950, 1946, 1942, 1936, 1931, 1930, 1926, 1925, 1922
265 BASSETT ST	2013, 2008, 2006, 2001, 1996, 1991, 1986, 1985, 1982, 1978, 1975, 1974, 1970, 1968, 1966, 1965, 1964, 1963, 1962, 1960, 1957, 1955, 1950, 1946, 1945, 1942, 1940, 1936, 1935, 1931, 1930, 1926, 1925, 1922
266 SAN PEDRO ST N	2013, 2008, 2006, 2001, 1996, 1991, 1986, 1985, 1982, 1980, 1978, 1975, 1974, 1970, 1968, 1966, 1965, 1964, 1963, 1962, 1960, 1957, 1955, 1950, 1946, 1945, 1942, 1940, 1936, 1935, 1931, 1930, 1926, 1925, 1922
269 BASSETT ST	2013, 2008, 2006, 2001, 2000, 1996, 1991, 1986, 1985, 1982, 1980, 1978, 1975, 1974, 1970, 1968, 1965, 1964, 1962, 1946, 1942, 1936, 1931, 1926
271 ST JAMES ST W	2013, 2008, 2006, 2001, 2000, 1996, 1991, 1986, 1985, 1982, 1980, 1978, 1975, 1974, 1968, 1965, 1964, 1963, 1962, 1957, 1946, 1942, 1936, 1931, 1926
271 W ST JAMES	2013, 2008, 2006, 2001, 2000, 1996, 1991, 1986, 1985, 1982, 1980, 1978, 1975, 1974, 1970, 1968, 1966, 1965, 1964, 1962, 1960, 1957, 1955, 1950, 1946, 1945, 1942, 1940, 1936, 1935, 1931, 1930, 1926, 1925, 1922

Address Researched	Address Not Identified in Research Source
271 W ST JAMES ST	2013, 2008, 2006, 2001, 2000, 1996, 1991, 1986, 1985, 1982, 1980, 1978, 1975, 1974, 1970, 1968, 1966, 1965, 1964, 1963, 1962, 1960, 1955, 1950, 1946, 1945, 1942, 1940, 1936, 1935, 1931, 1930, 1926, 1925, 1922
273 ST JAMES ST W	2013, 2008, 2006, 2001, 2000, 1996, 1991, 1986, 1985, 1982, 1980, 1978, 1975, 1974, 1968, 1965, 1964, 1963, 1962, 1957, 1946, 1942, 1936, 1931, 1926
273 W ST JAMES	2013, 2008, 2006, 2001, 2000, 1996, 1991, 1986, 1985, 1982, 1980, 1978, 1975, 1974, 1970, 1968, 1966, 1965, 1964, 1962, 1960, 1955, 1950, 1946, 1945, 1942, 1940, 1936, 1935, 1931, 1930, 1926, 1925, 1922
273 W ST JAMES ST	2013, 2008, 2006, 2001, 2000, 1996, 1991, 1986, 1985, 1982, 1980, 1978, 1975, 1974, 1970, 1968, 1966, 1965, 1964, 1963, 1962, 1960, 1955, 1950, 1946, 1945, 1942, 1940, 1936, 1935, 1931, 1930, 1926, 1925, 1922
274 SAN PEDRO ST N	2013, 2008, 2006, 2001, 2000, 1996, 1991, 1986, 1985, 1982, 1980, 1978, 1975, 1974, 1970, 1968, 1965, 1964, 1963, 1962, 1960, 1957, 1955, 1950, 1946, 1945, 1942, 1940, 1936, 1935, 1931, 1930, 1926, 1925, 1922
274 ST JAMES ST W	2013, 2008, 2006, 2001, 2000, 1996, 1991, 1986, 1985, 1982, 1980, 1978, 1975, 1974, 1968, 1965, 1964, 1963, 1962, 1957, 1946, 1942, 1936, 1931, 1926, 1925, 1922
274 TERRAINE ST	2013, 2008, 2006, 2001, 2000, 1996, 1991, 1986, 1982, 1978, 1974, 1968, 1965, 1964, 1963, 1962, 1960, 1957, 1955, 1950, 1946, 1942, 1936, 1935, 1931, 1930, 1926, 1925, 1922
274 W ST JAMES	2013, 2008, 2006, 2001, 2000, 1996, 1991, 1986, 1985, 1982, 1980, 1978, 1975, 1974, 1970, 1968, 1966, 1965, 1964, 1962, 1960, 1957, 1955, 1950, 1946, 1945, 1942, 1940, 1936, 1935, 1931, 1930, 1926, 1925, 1922
274 W ST JAMES ST	2013, 2008, 2006, 2001, 2000, 1996, 1991, 1986, 1985, 1982, 1980, 1978, 1975, 1974, 1970, 1968, 1966, 1965, 1964, 1963, 1962, 1960, 1955, 1950, 1946, 1945, 1942, 1940, 1936, 1935, 1931, 1930, 1926, 1925, 1922
275 SAN PEDRO ST N	2013, 2008, 2006, 2001, 2000, 1996, 1991, 1986, 1985, 1982, 1980, 1978, 1975, 1974, 1970, 1968, 1966, 1965, 1964, 1963, 1962, 1957, 1955, 1950, 1946, 1945, 1942, 1940, 1936, 1935, 1931, 1930, 1926, 1925, 1922
275 ST JAMES ST W	2013, 2008, 2006, 2001, 2000, 1996, 1991, 1986, 1985, 1982, 1980, 1978, 1975, 1974, 1968, 1965, 1964, 1963, 1962, 1957, 1946, 1942, 1936, 1931, 1926
275 TERRAINE ST	2013, 2008, 2006, 2001, 2000, 1996, 1991, 1986, 1985, 1982, 1980, 1978, 1975, 1974, 1968, 1965, 1964, 1962, 1946, 1942, 1936, 1931, 1926, 1925, 1922
276 TERRAINE ST	2013, 2008, 2006, 2001, 1996, 1982, 1978, 1974, 1968, 1965, 1964, 1963, 1962, 1946, 1942, 1936, 1931, 1926
277 SAN PEDRO ST N	2013, 2008, 2006, 2001, 2000, 1996, 1991, 1986, 1985, 1982, 1980, 1978, 1975, 1974, 1970, 1968, 1966, 1965, 1964, 1963, 1962, 1960, 1957, 1955, 1950, 1946, 1945, 1942, 1940, 1936, 1931, 1926
277 ST JAMES ST W	2013, 2008, 2006, 2001, 2000, 1996, 1991, 1986, 1985, 1982, 1980, 1978, 1975, 1974, 1968, 1965, 1964, 1963, 1962, 1957, 1946, 1942, 1936, 1931, 1926, 1925, 1922
278 TERRAINE ST	2013, 2008, 2006, 2001, 1996, 1991, 1986, 1982, 1980, 1978, 1974, 1968, 1965, 1964, 1963, 1962, 1946, 1942, 1936, 1931, 1926
279 SAN PEDRO ST N	2013, 2008, 2006, 2001, 2000, 1996, 1991, 1986, 1985, 1982, 1980, 1978, 1975, 1974, 1970, 1968, 1966, 1965, 1964, 1963, 1962, 1960, 1957, 1955, 1950, 1946, 1945, 1942, 1936, 1931, 1930, 1926
279 ST JAMES ST W	2013, 2008, 2006, 2001, 2000, 1996, 1991, 1986, 1985, 1982, 1980, 1978, 1975, 1974, 1968, 1965, 1964, 1963, 1962, 1957, 1946, 1942, 1936, 1931, 1926
279 W ST JAMES	2013, 2008, 2006, 2001, 2000, 1996, 1991, 1986, 1985, 1982, 1980, 1978, 1975, 1974, 1970, 1968, 1966, 1965, 1964, 1962, 1960, 1955, 1950, 1946, 1945, 1942, 1940, 1936, 1935, 1931, 1930, 1926, 1925, 1922

Address Researched	Address Not Identified in Research Source
279 W ST JAMES ST	2013, 2008, 2006, 2001, 2000, 1996, 1991, 1986, 1985, 1982, 1980, 1978, 1975, 1974, 1970, 1968, 1966, 1965, 1964, 1963, 1962, 1960, 1955, 1950, 1946, 1945, 1942, 1940, 1936, 1935, 1931, 1930, 1926, 1925, 1922
280 BASSETT ST	2013, 2008, 2001, 2000, 1996, 1991, 1986, 1985, 1982, 1980, 1978, 1975, 1974, 1968, 1965, 1964, 1963, 1962, 1955, 1946, 1942, 1936, 1935, 1931, 1926, 1925, 1922
280 SAN PEDRO ST N	2013, 2008, 2006, 2001, 2000, 1991, 1986, 1985, 1982, 1980, 1978, 1975, 1974, 1968, 1965, 1964, 1963, 1962, 1960, 1957, 1955, 1950, 1946, 1945, 1942, 1940, 1936, 1935, 1931, 1930, 1926, 1925, 1922
280 TERRAINE ST	2013, 2008, 2006, 2001, 2000, 1996, 1991, 1986, 1985, 1982, 1980, 1978, 1975, 1974, 1970, 1968, 1966, 1965, 1964, 1963, 1962, 1960, 1957, 1955, 1950, 1946, 1945, 1942, 1940, 1936, 1931, 1926, 1925, 1922
287 N SAN PEDRO	2013, 2008, 2006, 2001, 2000, 1996, 1991, 1986, 1985, 1982, 1980, 1978, 1975, 1974, 1970, 1968, 1966, 1965, 1964, 1962, 1960, 1955, 1950, 1946, 1945, 1942, 1940, 1936, 1935, 1931, 1930, 1926, 1925, 1922
287 N SAN PEDRO ST	2013, 2008, 2006, 2001, 2000, 1996, 1991, 1986, 1985, 1982, 1980, 1978, 1974, 1970, 1968, 1966, 1965, 1964, 1963, 1962, 1960, 1955, 1950, 1946, 1945, 1942, 1940, 1936, 1935, 1931, 1930, 1926, 1925, 1922
287 SAN PEDRO ST N	2013, 2008, 2006, 2001, 2000, 1996, 1991, 1986, 1985, 1982, 1980, 1978, 1975, 1974, 1968, 1965, 1964, 1963, 1962, 1957, 1950, 1946, 1945, 1942, 1940, 1936, 1935, 1931, 1930, 1926, 1925, 1922
288 MARKET ST N	2013, 2008, 2006, 2001, 2000, 1996, 1991, 1986, 1985, 1982, 1980, 1978, 1975, 1974, 1970, 1968, 1965, 1964, 1963, 1962, 1957, 1946, 1942, 1940, 1936, 1935, 1931, 1930, 1926, 1925, 1922
288 TERRAINE ST	2013, 2008, 2006, 2001, 1996, 1991, 1986, 1985, 1982, 1980, 1978, 1974, 1968, 1965, 1964, 1962, 1946, 1942, 1936, 1935, 1931, 1930, 1926, 1925, 1922
289 SAN PEDRO ST N	2013, 2008, 2006, 2001, 2000, 1996, 1991, 1986, 1985, 1982, 1980, 1978, 1974, 1970, 1968, 1966, 1965, 1964, 1963, 1962, 1957, 1946, 1942, 1936, 1931, 1926, 1925, 1922
290 TERRAINE ST	2013, 2008, 2006, 2001, 1996, 1985, 1982, 1978, 1974, 1968, 1966, 1965, 1964, 1963, 1962, 1946, 1942, 1936, 1935, 1931, 1930, 1926, 1925, 1922
292 MARKET ST N	2013, 2008, 2006, 2001, 1996, 1991, 1986, 1985, 1982, 1980, 1978, 1975, 1974, 1970, 1968, 1966, 1965, 1964, 1963, 1962, 1960, 1957, 1955, 1950, 1946, 1945, 1942, 1940, 1936, 1935, 1931, 1930, 1926, 1925, 1922
293 ST JAMES ST W	2013, 2008, 2006, 2001, 2000, 1996, 1991, 1986, 1985, 1982, 1980, 1978, 1975, 1974, 1968, 1965, 1964, 1963, 1962, 1957, 1946, 1942, 1936, 1931, 1926, 1922
293 W ST JAMES ST	2013, 2008, 2006, 2001, 2000, 1996, 1991, 1986, 1985, 1982, 1980, 1978, 1975, 1974, 1970, 1968, 1966, 1965, 1964, 1963, 1962, 1960, 1955, 1950, 1946, 1945, 1942, 1940, 1936, 1935, 1931, 1930, 1926, 1925, 1922
294 MARKET ST N	2013, 2008, 2006, 2001, 2000, 1996, 1991, 1986, 1985, 1982, 1980, 1978, 1975, 1974, 1970, 1968, 1966, 1965, 1964, 1963, 1962, 1960, 1957, 1955, 1950, 1946, 1945, 1942, 1940, 1936, 1935, 1931, 1926
295 MARKET ST N	2013, 2008, 2006, 2001, 1996, 1991, 1986, 1985, 1982, 1980, 1978, 1974, 1968, 1965, 1964, 1963, 1962, 1957, 1950, 1946, 1945, 1942, 1936, 1931, 1930, 1926, 1925, 1922
296 ST JAMES ST W	2013, 2008, 2006, 2001, 2000, 1996, 1991, 1986, 1985, 1982, 1980, 1978, 1974, 1968, 1965, 1964, 1963, 1962, 1957, 1946, 1942, 1936, 1931, 1930, 1926, 1925, 1922
298 MARKET ST N	2013, 2008, 2006, 2001, 2000, 1996, 1991, 1986, 1985, 1982, 1980, 1978, 1975, 1974, 1970, 1968, 1966, 1965, 1964, 1963, 1962, 1960, 1957, 1955, 1950, 1946, 1945, 1942, 1940, 1936, 1935, 1931, 1926

Address Researched	Address Not Identified in Research Source
298 SAN PEDRO ST N	2013, 2008, 2006, 2001, 2000, 1996, 1991, 1986, 1985, 1982, 1980, 1978, 1975, 1974, 1970, 1968, 1966, 1965, 1964, 1963, 1962, 1960, 1957, 1955, 1950, 1946, 1945, 1942, 1940, 1936, 1935, 1931, 1930, 1926
299 MARKET ST N	2013, 2008, 2006, 2001, 2000, 1996, 1991, 1986, 1985, 1982, 1980, 1978, 1975, 1974, 1970, 1968, 1966, 1965, 1964, 1963, 1962, 1960, 1957, 1955, 1946, 1942, 1940, 1936, 1935, 1931, 1930, 1926, 1922
299 SAN PEDRO ST N	2013, 2008, 2006, 2001, 2000, 1996, 1991, 1986, 1985, 1982, 1980, 1978, 1975, 1974, 1970, 1968, 1966, 1965, 1964, 1963, 1962, 1960, 1957, 1955, 1950, 1946, 1942, 1936, 1931, 1930, 1926, 1925, 1922
303 MARKET ST N	2013, 2008, 2006, 2001, 2000, 1996, 1991, 1986, 1985, 1982, 1980, 1978, 1975, 1974, 1970, 1968, 1966, 1965, 1964, 1963, 1962, 1957, 1955, 1950, 1946, 1945, 1942, 1940, 1936, 1935, 1931, 1930, 1926, 1925, 1922
305 MARKET ST N	2013, 2008, 2006, 2001, 2000, 1996, 1991, 1986, 1985, 1982, 1980, 1978, 1975, 1974, 1970, 1968, 1966, 1965, 1964, 1963, 1962, 1957, 1950, 1946, 1945, 1942, 1940, 1936, 1935, 1931, 1930, 1926, 1925, 1922
307 MARKET ST N	2013, 2008, 2006, 2001, 2000, 1996, 1991, 1986, 1985, 1982, 1980, 1978, 1975, 1974, 1970, 1968, 1966, 1965, 1964, 1963, 1962, 1957, 1950, 1946, 1945, 1942, 1940, 1936, 1935, 1931, 1930, 1926, 1925, 1922
307 ST JAMES ST W	2013, 2008, 2006, 2001, 2000, 1996, 1991, 1986, 1985, 1982, 1980, 1978, 1975, 1974, 1968, 1965, 1964, 1963, 1962, 1957, 1946, 1942, 1936, 1931, 1926
307 W ST JAMES	2013, 2008, 2006, 2001, 2000, 1996, 1991, 1986, 1985, 1982, 1980, 1978, 1975, 1974, 1970, 1968, 1966, 1965, 1964, 1962, 1960, 1957, 1955, 1950, 1946, 1945, 1942, 1940, 1936, 1935, 1931, 1930, 1926, 1925, 1922
307 W ST JAMES ST	2013, 2008, 2006, 2001, 2000, 1996, 1991, 1986, 1985, 1982, 1980, 1978, 1975, 1974, 1970, 1968, 1966, 1965, 1964, 1963, 1962, 1960, 1955, 1950, 1946, 1945, 1942, 1940, 1936, 1935, 1931, 1930, 1926, 1925, 1922
311 MARKET ST N	2013, 2008, 2006, 2001, 2000, 1996, 1991, 1986, 1985, 1982, 1980, 1978, 1975, 1974, 1970, 1968, 1966, 1965, 1964, 1963, 1962, 1960, 1957, 1950, 1946, 1945, 1942, 1940, 1936, 1935, 1931, 1930, 1926, 1925, 1922
311 N MARKET ST	2013, 2008, 2006, 2001, 2000, 1996, 1991, 1986, 1985, 1982, 1978, 1975, 1974, 1970, 1968, 1966, 1965, 1964, 1963, 1962, 1960, 1957, 1955, 1950, 1946, 1945, 1942, 1940, 1936, 1935, 1931, 1930, 1926, 1925, 1922
313 ST JAMES ST W	2013, 2008, 2006, 2001, 2000, 1996, 1991, 1986, 1985, 1982, 1980, 1978, 1975, 1974, 1968, 1965, 1964, 1963, 1962, 1957, 1946, 1942, 1936, 1931, 1926
313 W ST JAMES	2013, 2008, 2006, 2001, 2000, 1996, 1991, 1986, 1985, 1982, 1980, 1978, 1975, 1974, 1970, 1968, 1966, 1965, 1964, 1962, 1960, 1957, 1955, 1950, 1946, 1945, 1942, 1940, 1936, 1935, 1931, 1930, 1926, 1925, 1922
315 MARKET ST N	2013, 2008, 2006, 2001, 2000, 1996, 1991, 1986, 1985, 1982, 1980, 1978, 1975, 1974, 1970, 1968, 1966, 1965, 1964, 1963, 1962, 1960, 1957, 1955, 1950, 1946, 1945, 1942, 1940, 1936, 1935, 1931, 1930, 1926
315 ST JAMES ST W	2013, 2008, 2006, 2001, 2000, 1996, 1991, 1986, 1985, 1982, 1980, 1978, 1975, 1974, 1970, 1968, 1966, 1965, 1964, 1963, 1962, 1960, 1957, 1955, 1950, 1946, 1945, 1942, 1940, 1936, 1935, 1931, 1930, 1926, 1925
317 MARKET ST N	2013, 2008, 2006, 2001, 2000, 1996, 1991, 1986, 1985, 1982, 1980, 1978, 1975, 1974, 1970, 1968, 1966, 1965, 1964, 1963, 1962, 1960, 1957, 1955, 1950, 1946, 1945, 1942, 1940, 1936, 1935, 1931, 1930, 1926
319 MARKET ST N	2013, 2008, 2006, 2001, 2000, 1996, 1991, 1986, 1985, 1982, 1980, 1978, 1975, 1974, 1970, 1968, 1966, 1965, 1964, 1963, 1962, 1960, 1957, 1955, 1950, 1946, 1945, 1942, 1940, 1936, 1935, 1931, 1930, 1926
320 N SAN PEDRO	2013, 2008, 2006, 2001, 2000, 1996, 1991, 1986, 1985, 1982, 1980, 1978, 1975, 1974, 1970, 1968, 1966, 1965, 1964, 1963, 1962, 1960, 1955, 1950, 1946, 1945, 1942, 1940, 1936, 1935, 1931, 1930, 1926, 1925, 1922

Address Researched	Address Not Identified in Research Source
320 N SAN PEDRO ST	2013, 2008, 2006, 2001, 2000, 1996, 1991, 1986, 1985, 1982, 1980, 1978, 1975, 1974, 1970, 1968, 1966, 1965, 1964, 1963, 1962, 1960, 1955, 1950, 1946, 1945, 1942, 1940, 1936, 1935, 1931, 1930, 1926, 1925, 1922
320 SAN PEDRO ST N	2013, 2008, 2006, 2001, 1996, 1991, 1986, 1985, 1982, 1980, 1978, 1974, 1968, 1965, 1964, 1963, 1962, 1957, 1946, 1942, 1936, 1931, 1926
321 MARKET ST N	2013, 2008, 2006, 2001, 2000, 1996, 1991, 1986, 1985, 1982, 1980, 1978, 1975, 1974, 1970, 1968, 1966, 1965, 1964, 1963, 1962, 1957, 1946, 1942, 1936, 1931, 1926
321 N MARKET ST	2013, 2008, 2006, 2001, 2000, 1996, 1991, 1986, 1985, 1982, 1980, 1978, 1975, 1974, 1970, 1968, 1966, 1965, 1964, 1963, 1962, 1960, 1955, 1950, 1946, 1945, 1942, 1940, 1936, 1935, 1931, 1930, 1926, 1925, 1922
323 SAN PEDRO ST N	2013, 2008, 2006, 2001, 2000, 1996, 1991, 1986, 1985, 1982, 1980, 1978, 1975, 1974, 1970, 1968, 1966, 1965, 1964, 1963, 1962, 1960, 1957, 1955, 1950, 1946, 1945, 1942, 1940, 1936, 1931, 1926
325 ST JAMES ST W	2013, 2008, 2006, 2001, 2000, 1996, 1991, 1986, 1985, 1982, 1980, 1978, 1975, 1974, 1970, 1968, 1965, 1964, 1963, 1962, 1957, 1946, 1942, 1936, 1931, 1926, 1922
325 W ST JAMES	2013, 2008, 2006, 2001, 2000, 1996, 1991, 1986, 1985, 1982, 1980, 1978, 1975, 1974, 1970, 1968, 1966, 1965, 1964, 1962, 1960, 1957, 1955, 1950, 1946, 1945, 1942, 1940, 1936, 1935, 1931, 1930, 1926, 1925, 1922
328 N SAN PEDRO	2013, 2008, 2006, 2001, 2000, 1996, 1991, 1986, 1985, 1982, 1980, 1978, 1975, 1974, 1970, 1968, 1966, 1965, 1964, 1962, 1960, 1957, 1955, 1950, 1946, 1945, 1942, 1940, 1936, 1935, 1931, 1930, 1926, 1925, 1922
328 SAN PEDRO ST N	2013, 2008, 2006, 2001, 1996, 1991, 1986, 1985, 1982, 1980, 1978, 1974, 1968, 1965, 1964, 1963, 1962, 1957, 1946, 1942, 1936, 1931, 1926
329 MARKET ST N	2013, 2008, 2006, 2001, 2000, 1996, 1991, 1986, 1985, 1982, 1980, 1978, 1975, 1974, 1970, 1968, 1966, 1965, 1964, 1963, 1962, 1957, 1955, 1950, 1946, 1942, 1936, 1931, 1926, 1925, 1922
330 TERRAINE	2013, 2008, 2006, 2001, 2000, 1996, 1991, 1986, 1985, 1982, 1978, 1975, 1974, 1970, 1968, 1966, 1965, 1964, 1963, 1962, 1960, 1957, 1955, 1950, 1946, 1945, 1942, 1940, 1936, 1935, 1931, 1930, 1926, 1925, 1922
330 TERRAINE ST	2013, 2008, 2006, 2001, 1996, 1991, 1986, 1985, 1982, 1978, 1974, 1970, 1968, 1966, 1965, 1964, 1963, 1962, 1960, 1957, 1955, 1950, 1946, 1945, 1942, 1940, 1936, 1935, 1931, 1930, 1926, 1925, 1922
331 TERRAINE ST	2013, 2008, 2006, 2001, 1996, 1991, 1986, 1985, 1982, 1980, 1978, 1974, 1968, 1965, 1964, 1962, 1957, 1955, 1950, 1946, 1945, 1942, 1940, 1936, 1935, 1931, 1930, 1926, 1925, 1922
338 ST JAMES ST W	2013, 2008, 2006, 2001, 2000, 1996, 1991, 1986, 1985, 1982, 1980, 1978, 1974, 1968, 1965, 1964, 1963, 1962, 1957, 1946, 1942, 1936, 1931, 1926
338 W ST JAMES	2013, 2008, 2006, 2001, 2000, 1996, 1991, 1986, 1985, 1982, 1980, 1978, 1975, 1974, 1970, 1968, 1966, 1965, 1964, 1962, 1960, 1957, 1955, 1950, 1946, 1945, 1942, 1940, 1936, 1935, 1931, 1930, 1926, 1925, 1922
338 W ST JAMES ST	2013, 2008, 2006, 2001, 2000, 1996, 1991, 1986, 1985, 1982, 1980, 1978, 1975, 1974, 1970, 1968, 1966, 1965, 1964, 1963, 1962, 1960, 1955, 1950, 1946, 1945, 1942, 1940, 1936, 1935, 1931, 1930, 1926, 1925, 1922
340 SAN PEDRO ST N	2013, 2008, 2006, 2001, 2000, 1996, 1991, 1986, 1985, 1982, 1980, 1978, 1974, 1968, 1965, 1964, 1963, 1962, 1957, 1946, 1942, 1936, 1935, 1931, 1930, 1926, 1925, 1922
340 TERRAINE ST	2013, 2008, 2006, 2001, 1996, 1991, 1986, 1985, 1982, 1980, 1978, 1975, 1974, 1970, 1968, 1966, 1965, 1964, 1963, 1962, 1960, 1957, 1955, 1950, 1946, 1945, 1942, 1936, 1931, 1926, 1925, 1922

Address Researched	Address Not Identified in Research Source
341 TERRAINE ST	2013, 2008, 2006, 2001, 1996, 1991, 1986, 1985, 1982, 1980, 1978, 1974, 1968, 1965, 1964, 1963, 1962, 1960, 1955, 1950, 1946, 1945, 1942, 1940, 1936, 1935, 1931, 1930, 1926, 1925, 1922
345 N SAN PEDRO	2013, 2008, 2006, 2001, 2000, 1996, 1991, 1986, 1985, 1982, 1980, 1978, 1975, 1974, 1970, 1968, 1966, 1965, 1964, 1962, 1960, 1955, 1950, 1946, 1945, 1942, 1940, 1936, 1935, 1931, 1930, 1926, 1925, 1922
345 N SAN PEDRO ST	2013, 2008, 2006, 2001, 2000, 1996, 1986, 1985, 1982, 1978, 1974, 1970, 1968, 1966, 1965, 1964, 1963, 1962, 1960, 1955, 1950, 1946, 1945, 1942, 1940, 1936, 1935, 1931, 1930, 1926, 1925, 1922
345 SAN PEDRO ST N	2013, 2008, 2006, 2001, 1996, 1991, 1986, 1985, 1982, 1980, 1978, 1974, 1968, 1965, 1964, 1963, 1962, 1957, 1946, 1942, 1936, 1931, 1926, 1925, 1922
351 N SAN PEDRO ST	2013, 2008, 2006, 2001, 2000, 1996, 1991, 1986, 1985, 1982, 1978, 1975, 1974, 1970, 1968, 1966, 1965, 1964, 1963, 1962, 1960, 1957, 1955, 1950, 1946, 1945, 1942, 1940, 1936, 1935, 1931, 1930, 1926, 1925, 1922
351 SAN PEDRO ST N	2013, 2008, 2006, 2001, 2000, 1996, 1991, 1986, 1985, 1982, 1980, 1978, 1975, 1974, 1968, 1965, 1964, 1963, 1962, 1960, 1957, 1955, 1950, 1946, 1945, 1942, 1940, 1936, 1935, 1931, 1930, 1926, 1925, 1922
352 ST JAMES ST W	2013, 2008, 2006, 2001, 2000, 1996, 1991, 1986, 1985, 1982, 1980, 1978, 1974, 1968, 1965, 1964, 1963, 1962, 1957, 1946, 1942, 1936, 1931, 1926
352 W ST JAMES	2013, 2008, 2006, 2001, 2000, 1996, 1991, 1986, 1985, 1982, 1980, 1978, 1975, 1974, 1970, 1968, 1966, 1965, 1964, 1962, 1960, 1955, 1950, 1946, 1945, 1942, 1940, 1936, 1935, 1931, 1930, 1926, 1925, 1922
352 W ST JAMES ST	2013, 2008, 2006, 2001, 2000, 1996, 1991, 1986, 1985, 1982, 1978, 1974, 1970, 1968, 1966, 1965, 1964, 1963, 1962, 1960, 1955, 1950, 1946, 1945, 1942, 1940, 1936, 1935, 1931, 1930, 1926, 1925, 1922
353 N SAN PEDRO ST	2013, 2008, 2006, 2001, 2000, 1996, 1991, 1986, 1982, 1980, 1978, 1975, 1974, 1970, 1968, 1966, 1965, 1964, 1963, 1962, 1960, 1955, 1950, 1946, 1945, 1942, 1940, 1936, 1935, 1931, 1930, 1926, 1925, 1922
353 SAN PEDRO ST N	2013, 2008, 2006, 2001, 1996, 1991, 1986, 1985, 1982, 1980, 1978, 1974, 1970, 1968, 1966, 1965, 1964, 1963, 1962, 1957, 1946, 1942, 1936, 1931, 1930, 1926, 1925, 1922
355 N SAN PEDRO	2013, 2008, 2006, 2001, 2000, 1996, 1991, 1986, 1985, 1982, 1980, 1978, 1975, 1974, 1970, 1968, 1966, 1965, 1964, 1962, 1960, 1955, 1950, 1946, 1945, 1942, 1940, 1936, 1935, 1931, 1930, 1926, 1925, 1922
355 N SAN PEDRO ST	2013, 2008, 2001, 2000, 1996, 1991, 1986, 1985, 1982, 1980, 1978, 1975, 1974, 1970, 1968, 1966, 1965, 1964, 1963, 1962, 1960, 1955, 1950, 1946, 1945, 1942, 1940, 1936, 1935, 1931, 1930, 1926, 1925, 1922
355 SAN PEDRO ST N	2013, 2008, 2006, 2001, 1991, 1986, 1985, 1982, 1980, 1978, 1975, 1974, 1968, 1965, 1964, 1963, 1962, 1957, 1946, 1945, 1942, 1940, 1936, 1935, 1931, 1930, 1926, 1925, 1922
356 SAN PEDRO ST N	2013, 2008, 2006, 2001, 2000, 1996, 1991, 1986, 1985, 1982, 1980, 1978, 1975, 1974, 1970, 1968, 1966, 1965, 1964, 1963, 1962, 1960, 1957, 1955, 1950, 1946, 1942, 1936, 1931, 1926
357 MARKET ST N	2013, 2008, 2006, 2001, 2000, 1996, 1991, 1986, 1985, 1982, 1980, 1978, 1975, 1974, 1970, 1968, 1966, 1965, 1964, 1963, 1962, 1957, 1946, 1942, 1936, 1931, 1926, 1925, 1922
357 N MARKET	2013, 2008, 2006, 2001, 2000, 1996, 1991, 1986, 1985, 1982, 1980, 1978, 1975, 1974, 1970, 1968, 1966, 1965, 1964, 1963, 1962, 1960, 1955, 1950, 1946, 1945, 1942, 1940, 1936, 1935, 1931, 1930, 1926, 1925, 1922
358 SAN PEDRO ST N	2013, 2008, 2006, 2001, 2000, 1996, 1991, 1986, 1985, 1982, 1980, 1978, 1975, 1974, 1970, 1968, 1966, 1965, 1964, 1963, 1962, 1960, 1957, 1955, 1950, 1946, 1942, 1936, 1931, 1926, 1922

Address Researched	Address Not Identified in Research Source
359 MARKET ST N	2013, 2008, 2006, 2001, 2000, 1996, 1991, 1986, 1985, 1982, 1980, 1978, 1975, 1974, 1970, 1968, 1966, 1965, 1964, 1963, 1962, 1960, 1957, 1955, 1950, 1946, 1945, 1942, 1936, 1931, 1930, 1926, 1925, 1922
360 TERRAINE ST	2013, 2008, 2006, 2001, 2000, 1991, 1986, 1985, 1982, 1980, 1978, 1975, 1974, 1970, 1968, 1966, 1965, 1964, 1963, 1962, 1960, 1957, 1955, 1950, 1946, 1945, 1942, 1940, 1936, 1935, 1931, 1930, 1926, 1925, 1922
361 N SAN PEDRO ST	2013, 2008, 2006, 2001, 2000, 1996, 1982, 1978, 1974, 1970, 1968, 1966, 1965, 1964, 1963, 1962, 1960, 1957, 1955, 1950, 1946, 1945, 1942, 1940, 1936, 1935, 1931, 1930, 1926, 1925, 1922
361 N SAN PEDRO ST	2008, 2006, 2001, 2000, 1996, 1991, 1986, 1985, 1982, 1980, 1978, 1975, 1974, 1970, 1968, 1966, 1965, 1964, 1963, 1962, 1960, 1957, 1955, 1950, 1946, 1945, 1942, 1940, 1936, 1935, 1931, 1930, 1926, 1925, 1922
361 SAN PEDRO ST N	2013, 2008, 2006, 2001, 1991, 1986, 1985, 1982, 1980, 1978, 1974, 1970, 1968, 1966, 1965, 1964, 1963, 1962, 1960, 1957, 1955, 1950, 1946, 1945, 1942, 1940, 1936, 1935, 1931, 1930, 1926, 1925, 1922
363 MARKET ST N	2013, 2008, 2006, 2001, 2000, 1996, 1991, 1986, 1985, 1982, 1980, 1978, 1975, 1974, 1970, 1968, 1966, 1965, 1964, 1963, 1962, 1960, 1957, 1955, 1950, 1946, 1945, 1942, 1940, 1936, 1931, 1926, 1925, 1922
365 MARKET ST N	2013, 2008, 2006, 2001, 2000, 1996, 1991, 1986, 1985, 1982, 1980, 1978, 1975, 1974, 1970, 1968, 1966, 1965, 1964, 1963, 1962, 1960, 1957, 1955, 1950, 1946, 1945, 1942, 1940, 1936, 1935, 1931, 1926, 1925, 1922
365 ST JAMES ST W	2013, 2008, 2006, 2001, 2000, 1996, 1991, 1986, 1985, 1982, 1980, 1978, 1975, 1974, 1968, 1965, 1964, 1963, 1962, 1957, 1946, 1942, 1936, 1931, 1926
365 W ST JAMES	2013, 2008, 2006, 2001, 2000, 1996, 1991, 1986, 1985, 1982, 1980, 1978, 1975, 1974, 1970, 1968, 1966, 1965, 1964, 1962, 1960, 1957, 1955, 1950, 1946, 1945, 1942, 1940, 1936, 1935, 1931, 1930, 1926, 1925, 1922
366 ST JAMES ST W	2013, 2008, 2006, 2001, 2000, 1996, 1991, 1986, 1985, 1982, 1980, 1978, 1974, 1968, 1965, 1964, 1963, 1962, 1957, 1946, 1942, 1936, 1931, 1926
366 W ST JAMES	2013, 2008, 2006, 2001, 2000, 1996, 1991, 1986, 1985, 1982, 1980, 1978, 1975, 1974, 1970, 1968, 1966, 1965, 1964, 1963, 1962, 1960, 1955, 1950, 1946, 1945, 1942, 1940, 1936, 1935, 1931, 1930, 1926, 1925, 1922
366 W ST JAMES ST	2013, 2008, 2006, 2001, 2000, 1996, 1986, 1985, 1982, 1980, 1978, 1975, 1974, 1970, 1968, 1965, 1965, 1964, 1963, 1962, 1960, 1955, 1950, 1946, 1945, 1942, 1940, 1936, 1935, 1931, 1930, 1926, 1925, 1922
367 MARKET ST N	2013, 2008, 2006, 2001, 2000, 1996, 1991, 1986, 1985, 1982, 1980, 1978, 1975, 1974, 1970, 1968, 1966, 1965, 1964, 1963, 1962, 1957, 1950, 1946, 1942, 1940, 1936, 1935, 1931, 1930, 1926, 1925, 1922
369 MARKET ST N	2013, 2008, 2006, 2001, 1996, 1991, 1986, 1985, 1982, 1980, 1978, 1975, 1974, 1970, 1968, 1966, 1965, 1964, 1963, 1962, 1957, 1946, 1942, 1936, 1931, 1926, 1922
369 N MARKET ST	2013, 2008, 2006, 2001, 2000, 1996, 1991, 1986, 1985, 1982, 1980, 1978, 1975, 1974, 1970, 1968, 1966, 1965, 1964, 1963, 1962, 1960, 1955, 1950, 1946, 1945, 1942, 1940, 1936, 1935, 1931, 1930, 1926, 1925, 1922
371 MARKET ST N	2013, 2008, 2006, 2001, 2000, 1996, 1991, 1986, 1985, 1982, 1980, 1978, 1975, 1974, 1970, 1968, 1966, 1965, 1964, 1963, 1962, 1960, 1957, 1955, 1950, 1946, 1945, 1942, 1940, 1936, 1935, 1931, 1930, 1926, 1925
375 MARKET ST N	2013, 2008, 2006, 2001, 2000, 1996, 1991, 1986, 1985, 1982, 1980, 1978, 1975, 1974, 1970, 1968, 1966, 1965, 1964, 1963, 1962, 1957, 1950, 1946, 1945, 1942, 1940, 1936, 1935, 1931, 1930, 1926, 1925, 1922
375 N MARKET	2013, 2008, 2006, 2001, 2000, 1996, 1991, 1986, 1985, 1982, 1980, 1978, 1975, 1974, 1970, 1968, 1966, 1965, 1964, 1963, 1962, 1960, 1955, 1950, 1946, 1945, 1942, 1940, 1936, 1935, 1931, 1930, 1926, 1925, 1922

Address Researched	Address Not Identified in Research Source
375 ST JAMES ST W	2013, 2008, 2006, 2001, 2000, 1996, 1991, 1986, 1985, 1982, 1980, 1978, 1975, 1974, 1968, 1965, 1964, 1963, 1962, 1957, 1946, 1942, 1936, 1931, 1926
375 W ST JAMES	2013, 2008, 2006, 2001, 2000, 1996, 1991, 1986, 1985, 1982, 1980, 1978, 1975, 1974, 1970, 1968, 1966, 1965, 1964, 1962, 1960, 1955, 1950, 1946, 1945, 1942, 1940, 1936, 1935, 1931, 1930, 1926, 1925, 1922
375 W ST JAMES ST	2013, 2008, 2006, 2001, 2000, 1996, 1991, 1986, 1985, 1982, 1980, 1978, 1975, 1974, 1970, 1968, 1966, 1965, 1964, 1963, 1962, 1960, 1955, 1950, 1946, 1945, 1942, 1940, 1936, 1935, 1931, 1930, 1926, 1925, 1922
380 TERRAINE	2013, 2008, 2006, 2001, 2000, 1996, 1991, 1986, 1982, 1980, 1978, 1975, 1974, 1970, 1968, 1966, 1965, 1964, 1963, 1962, 1960, 1957, 1955, 1950, 1946, 1945, 1942, 1940, 1936, 1935, 1931, 1930, 1926, 1925, 1922
380 TERRAINE ST	2013, 2008, 2006, 2001, 1982, 1978, 1974, 1968, 1965, 1964, 1962, 1946, 1945, 1942, 1940, 1936, 1935, 1931, 1930, 1926, 1925, 1922
390 TERRAINE ST	2013, 2008, 2006, 2001, 1996, 1991, 1986, 1985, 1982, 1980, 1978, 1975, 1974, 1970, 1968, 1966, 1965, 1964, 1963, 1962, 1960, 1957, 1955, 1950, 1946, 1945, 1942, 1940, 1936, 1935, 1931, 1930, 1926, 1925, 1922
4160 JULIAN ST W	2013, 2008, 2006, 2001, 2000, 1996, 1991, 1986, 1985, 1982, 1980, 1978, 1975, 1974, 1968, 1966, 1965, 1964, 1963, 1962, 1960, 1957, 1955, 1950, 1946, 1945, 1942, 1940, 1936, 1935, 1931, 1930, 1926, 1925, 1922
93 JULIAN ST W	2013, 2008, 2006, 2001, 2000, 1996, 1991, 1986, 1985, 1982, 1980, 1978, 1974, 1968, 1966, 1965, 1964, 1963, 1962, 1957, 1946, 1942, 1940, 1936, 1931, 1926
93 W JULIAN	2013, 2008, 2006, 2001, 2000, 1996, 1991, 1982, 1978, 1975, 1974, 1970, 1968, 1966, 1965, 1964, 1963, 1962, 1960, 1955, 1950, 1946, 1945, 1942, 1940, 1936, 1935, 1931, 1930, 1926, 1925, 1922
93 W JULIAN ST	2013, 2008, 2006, 2001, 2000, 1996, 1982, 1978, 1974, 1970, 1968, 1966, 1965, 1964, 1963, 1962, 1960, 1955, 1950, 1946, 1945, 1942, 1940, 1936, 1935, 1931, 1930, 1926, 1925, 1922
99 JULIAN ST W	2013, 2008, 2006, 2001, 1996, 1991, 1986, 1985, 1982, 1980, 1978, 1975, 1974, 1970, 1968, 1966, 1965, 1964, 1963, 1962, 1960, 1957, 1955, 1950, 1946, 1945, 1942, 1940, 1936, 1935, 1931, 1930, 1926, 1925, 1922