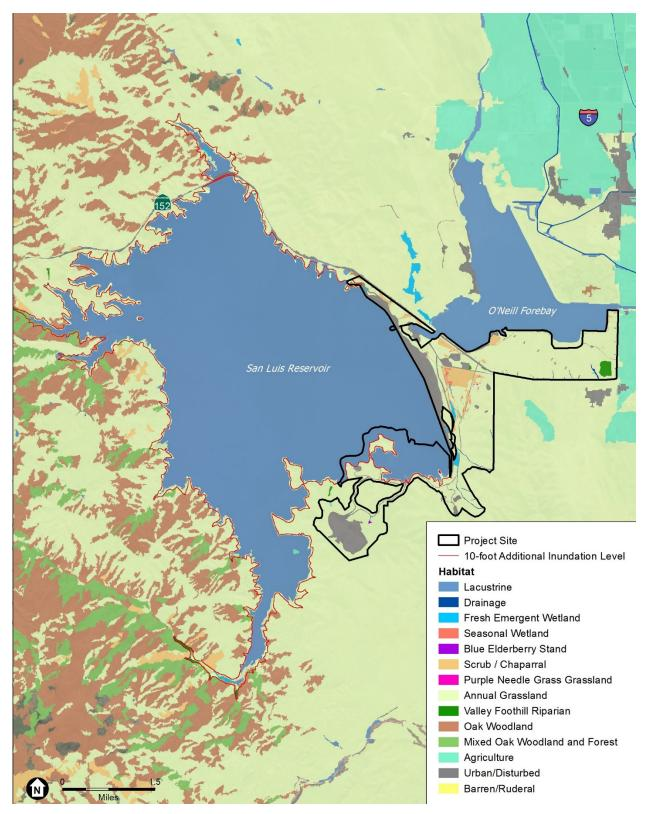
**Appendix M1: Terrestrial Resources Figures** 

This page left blank intentionally.



2 Figure M1-1a. Habitats within the San Luis Reservoir Region

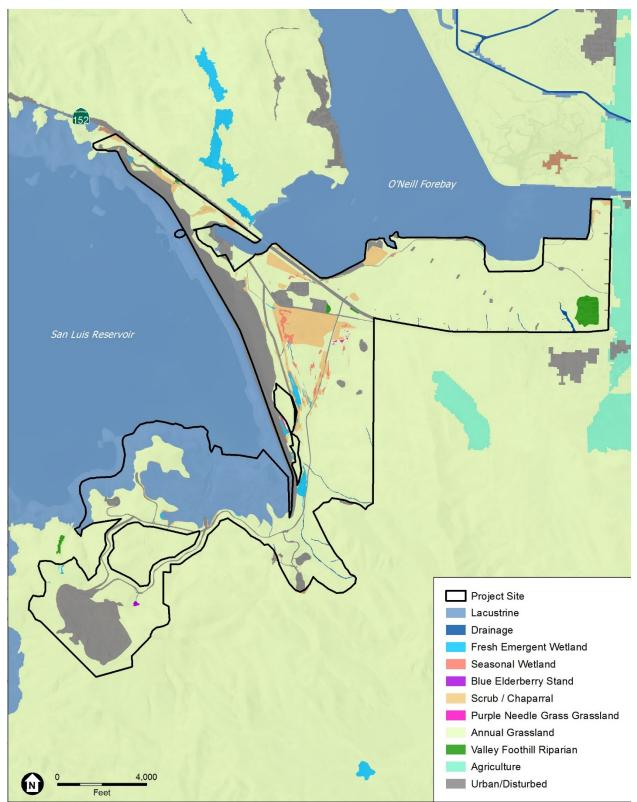
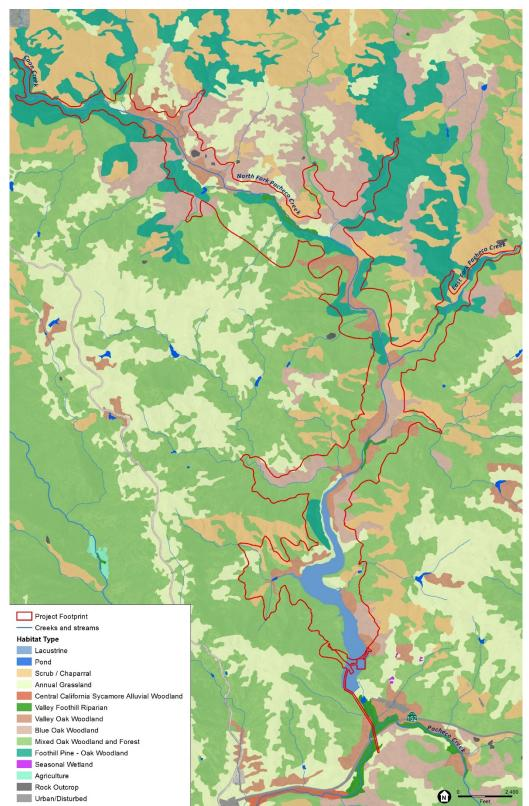
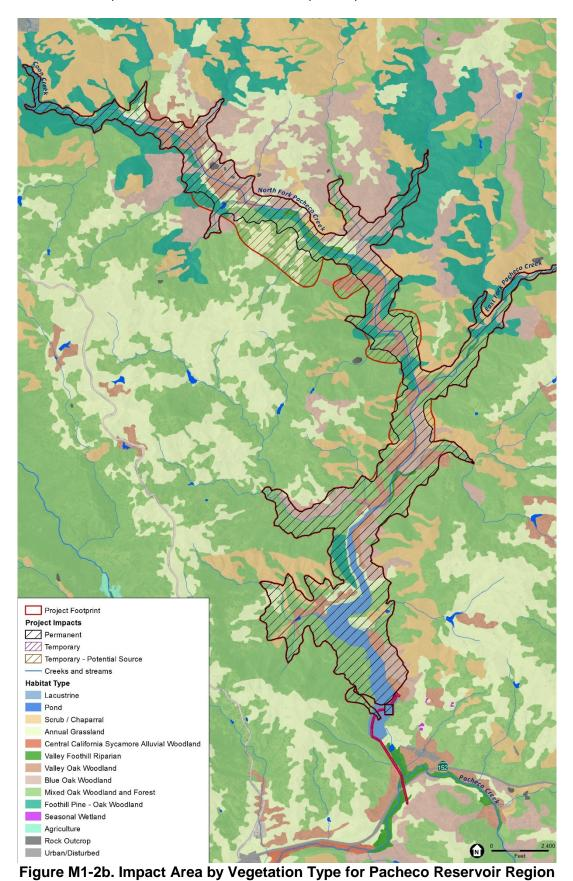


Figure M1-1b. Close-up of Habitats in B.F. Sisk Project Area within the San Luis Reservoir Region



Note: Habitat types from Santa Clara County (2012), with the following terminology adjustment: Reservoir = Lacustrine, Northern Coastal Scrub + Northern Mixed Chaparral = Scrub/Chaparral, California Annual Grassland = Annual Grassland, Willow Riparian Forest + Mixed Riparian Forest = Valley Foothill Riparian, Urban/Suburban = Urban/Disturbed

### Figure M1-2a. Habitats in Pacheco Reservoir Region





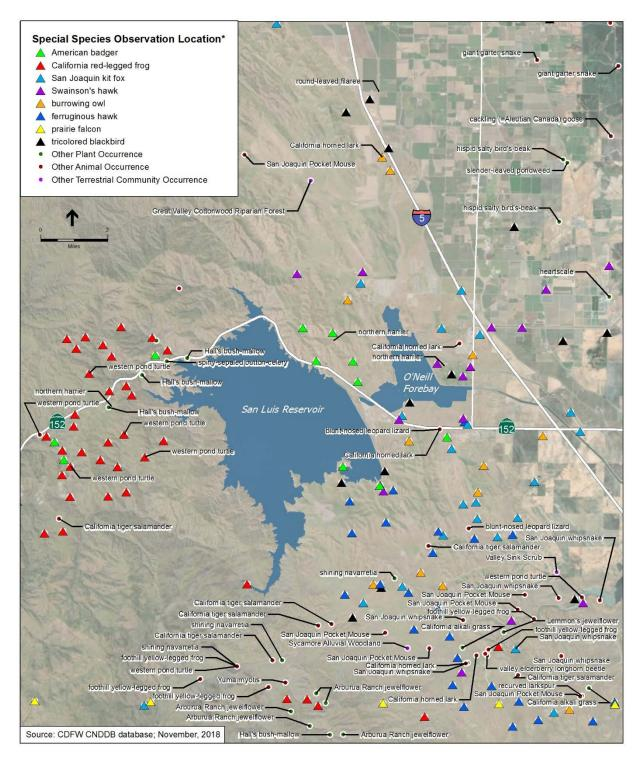
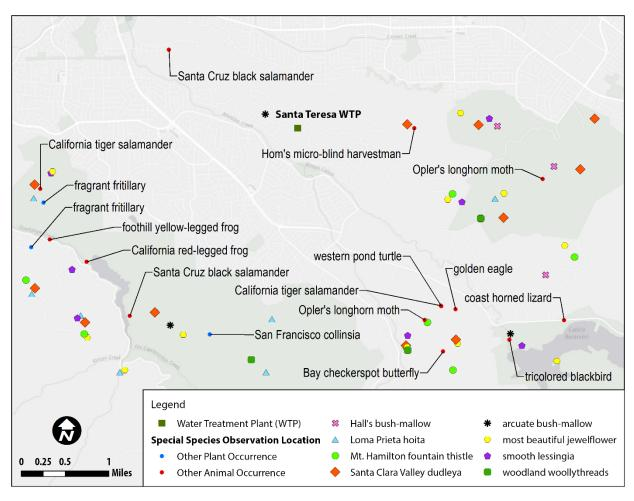


Figure M1-3. Occurrences of Special-Status Species in the San Luis Reservoir Region.



1 2

Figure M1-4. Occurrences of Special-Status Species in the Santa Teresa WTP Area.

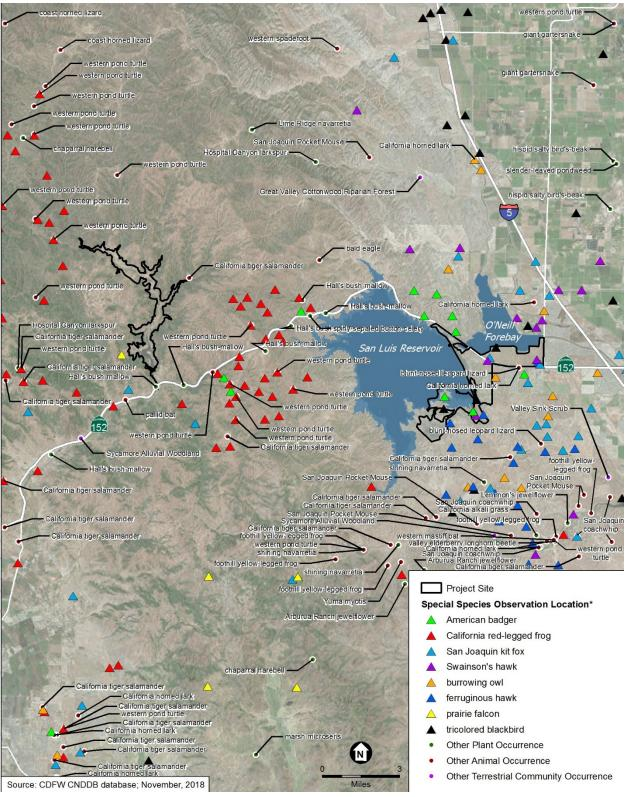
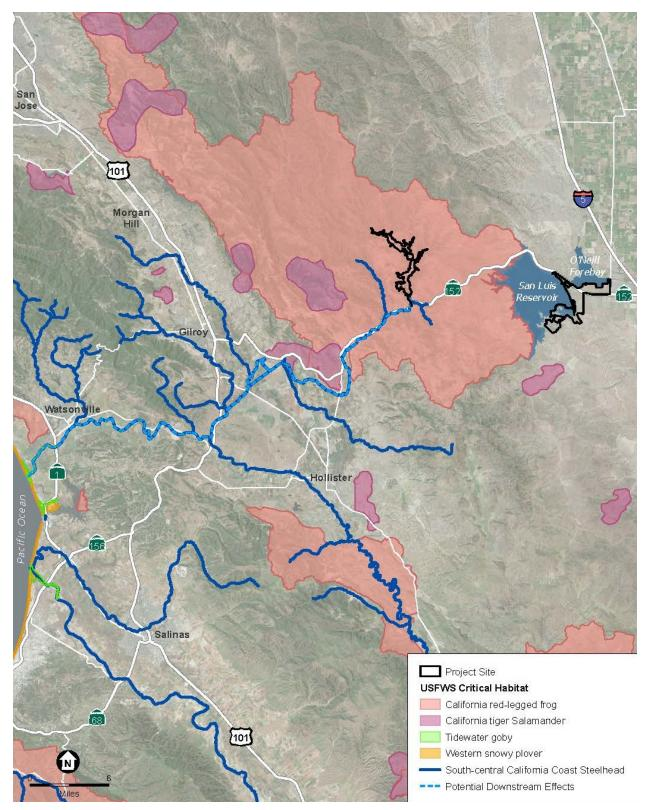


Figure M1-5. Occurrences of Special-Status Species in the San Luis and Pacheco



- Source: USFWS 2010
- 3 Figure M1-6. Critical Habitat in the San Luis Reservoir Area.



2	Source: Photograph taken by Brian Pittman, ESA
5	Figure M1-7. California Red-legged Frog Breeding Site at Willow Spring
Ļ	Pond, north of Basalt Quarry.

1

This page left blank intentionally.